Michigan

LIST OF TABLES

[Page numbers listed here omit the State prefix number which appears as part of the page number for each page. The prefix for this State is 22]

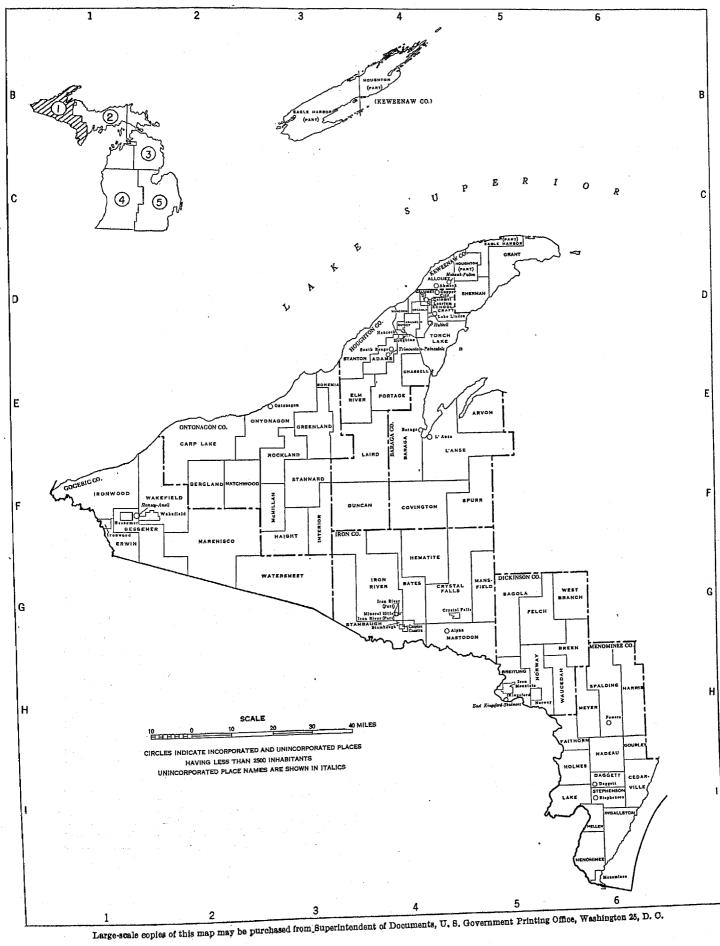
Table	Page
1.—Population of Michigan, urban and rural: 1810 to 1950	ę
2.—Population in groups of places according to size: 1950	g
3.—Population in groups of places according to size: 1900 to 1950	10
4.—Population of urban places of 10,000 or more from earliest census to 1950	11
5.—Area and population of counties, urban and rural; 1930 to 1950	13
6.—Population of counties by minor civil divisions: 1930 to 1950	14
7.—Population of all incorporated places and of unincorporated places of 1,000 or more: 1950 and 1940_	22
8.—Population of cities of 5,000 or more, by wards: 1950	24
9.—Population of urbanized areas: 1950	25
-	

22-1

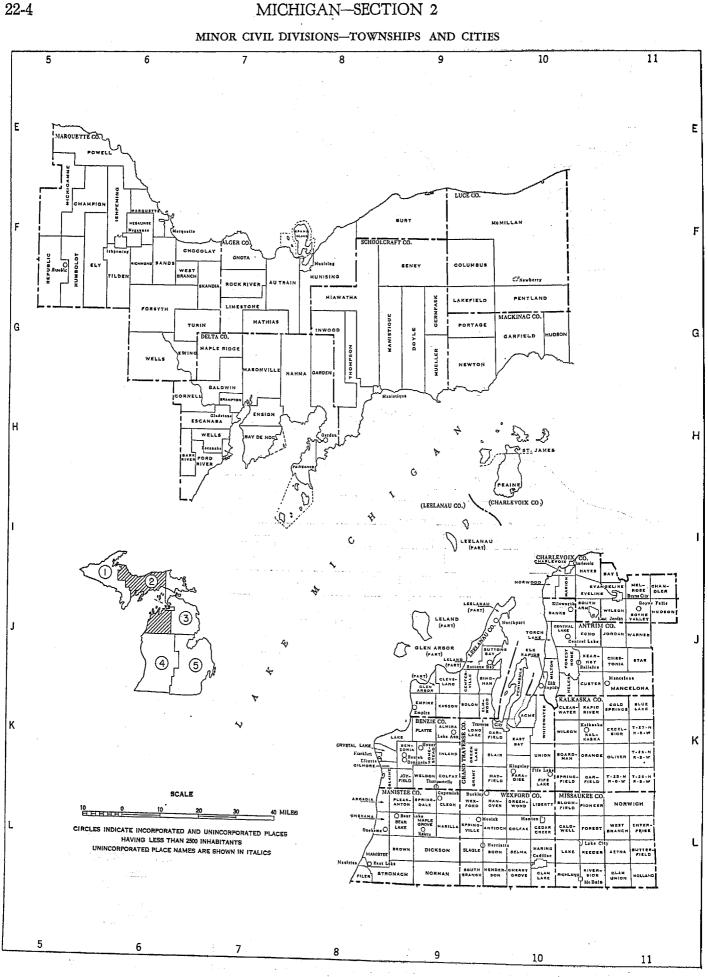
974187---52-----2

MICHIGAN-SECTION 1

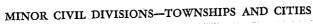


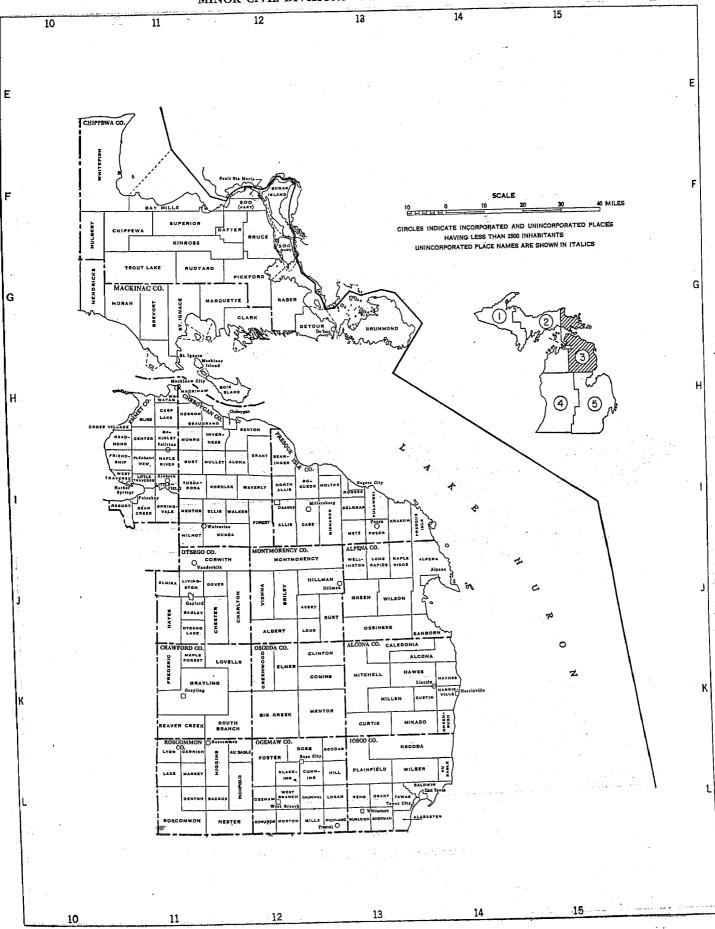


.

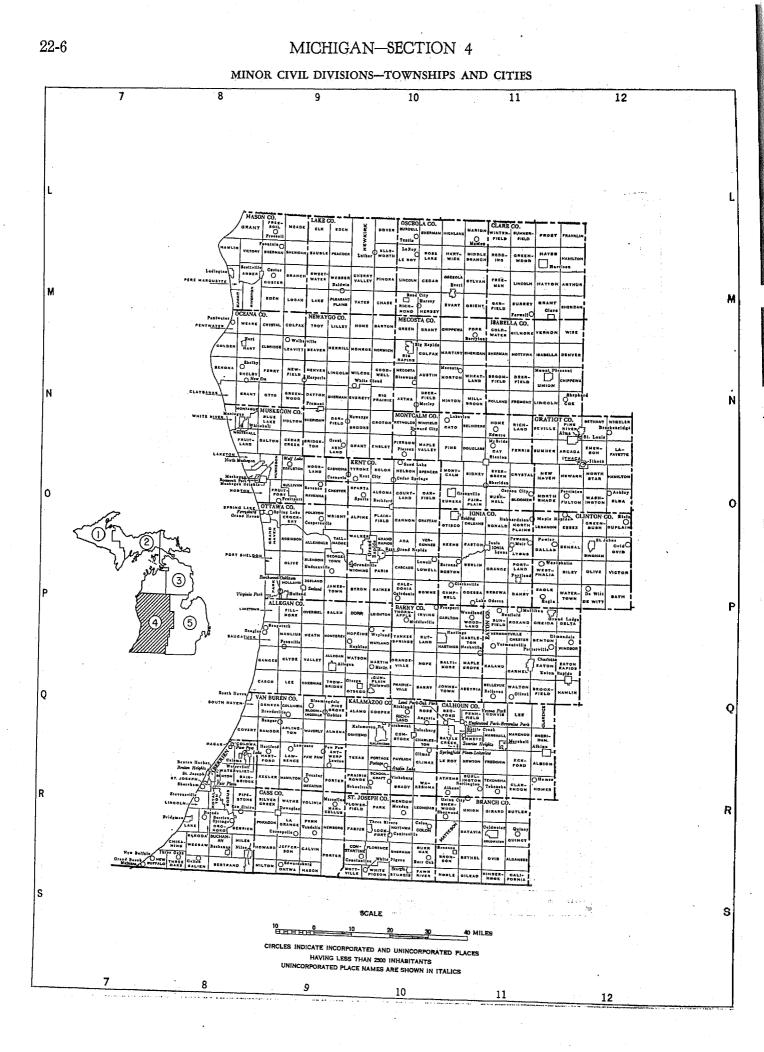


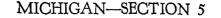
MICHIGAN-SECTION 3

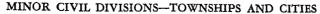




22-5







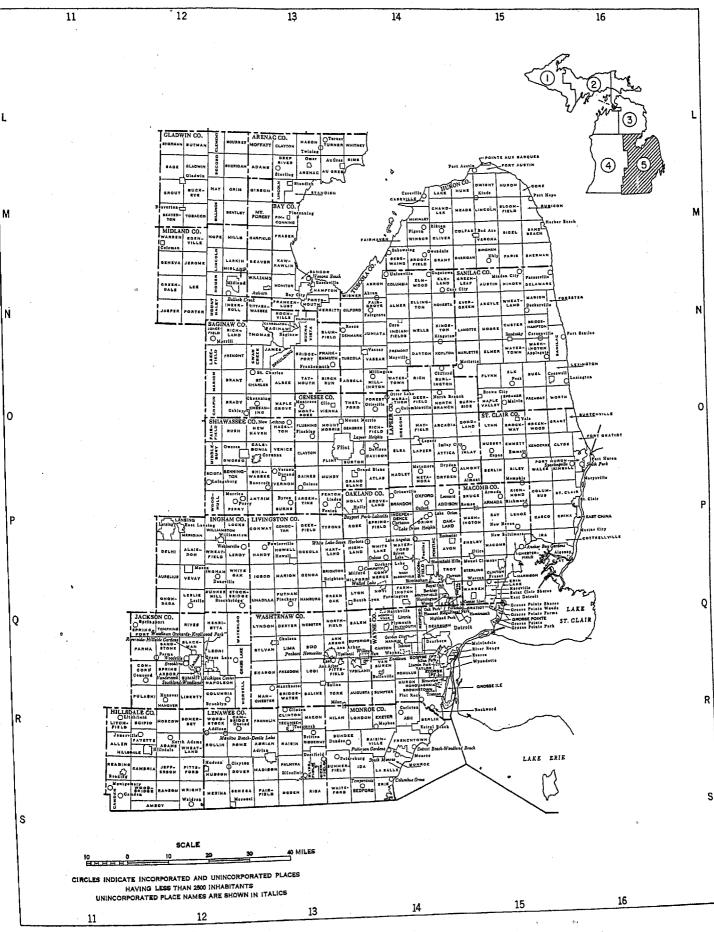


Table 1.-POPULATION OF MICHIGAN, URBAN AND RURAL: 1810 TO 1950

[For description of new and old urban definitions, see text. Minus sign (-) denotes decrease. Percent not shown where base is less than 100]

		The State			Urban	territory		R	ural territory	,	Percent	of total
Consus date	Population	Increase o ceding o	ver pre- ensus	Number of urban	Population	Increase ceding	over pre- census	Population	Increase c ceding c	over pre- census	Urban	Rural
		Number Percent		places ¹	•	Number	Percent		Number	Percent		
New urban definition, 1950 (Apr. 1).	6, 371, 766	1, 115, 660	21.2	150	² 4, 503, 084			1, 868, 682			70.7	29.3
Old urban definition: 1950 (Apr. 1)	6, 371, 766 5, 256, 106 4, 842, 325 3, 668, 412 2, 810, 173	1, 115, 660 413, 781 1, 173, 913 858, 239 389, 191	$21.2 \\ 8.5 \\ 32.0 \\ 30.5 \\ 16.1$	139 125 114 - 93 79	4, 099, 007 3, 454, 867 3, 302, 075 2, 241, 560 1, 327, 044	644, 140 152, 792 1, 060, 515 914, 516 374, 721	18.6 4.6 47.3 68.9 39.3	2, 272, 759 1, 801, 230 1, 540, 250 1, 426, 852 1, 483, 129	471, 520 260, 989 113, 398 56, 277 14, 470	26. 2 16. 9 7. 9 3. 8 1. 0	64.3 65.7 68.2 61.1 47.2	35. 7 34. 3 31. 8 38. 9 52. 8
1900 (June 1) 1890 (June 1) 1880 (June 1) 1870 (June 1) 1860 (June 1)	2, 420, 982 2, 093, 890 1, 636, 937 1, 184, 059	327, 092 456, 953 452, 878 434, 946 351, 459	$15. \ 6 \\ 27. \ 9 \\ 38 \ 2 \\ 58. \ 1 \\ 88. \ 4$	71 63 44 27 13	952, 323 730, 294 405, 412 237, 985 99, 701	222, 029 324, 882 167, 427 138, 284 70, 676	30. 4 80. 1 70. 4 138. 7 243. 5	$\begin{array}{c} 1,468,659\\ 1,363,596\\ 1,231,525\\ 946,074\\ 649,412 \end{array}$	105, 063 132, 071 285, 451 296, 662 280, 783	7.7 10.7 30.2 45.7 76.2	39.3 34.9 24.8 20.1 13.3	60. 7 65. 1 75. 2 79. 9 86. 7
1850 (June 1)	³ 31, 639 3 8, 896	185, 387 180, 628 22, 743 4, 134	87.3 570,9 255.7 86.8	4 1 	20, 025 9, 102	19, 923 9, 102	218.9	368, 629 203, 165 31, 639 8, 896 4, 762	165, 464 171, 526 22, 743 4, 134	81. 4 542. 1 255. 7 86. 8	7.3 4.3	92.7 95.7 100.0 100.0 100.0

A ccording to the new urban definition, the urban population comprises persons residing in urban territory but not necessarily in an urban place, which is defined as an incorporated place of 2,500 or more, or an unincorporated place of 2,500 or more located outside an urbanized area. Under the old definition, incorporated places of 2,500 or more and places urban under special rule are classified as urban places. There were no places urban under special rule in Michigan.
 Includes 345,187 persons in urban territory outside of urban places.
 Population refers to Michigan Territory as constituted at time census was taken. Boundaries changed in 1816, 1818, 1834, and 1836.

Table 2 .--- POPULATION IN GROUPS OF PLACES ACCORDING TO SIZE: 1950

[Percent not shown where less than 0.1]

							1	1	
Type of area and size of place	Number of places	Population	Percent of total popula- tion	Percent of total	Type of area and size of place	Number of places	Population	Percent of total popula- tion	Percent of total
The State		6, 371, 766	100.0		Urban, total—Con. Outside urbanized areas	106	917, 570	14.4	20.4
			70.7	100.0			103,611	1.6 2.1	2.3 2.9
Urban, total	(1)	4, 503, 084		100.0	Places of 25,000 to 50,000	3 21	132, 642 306, 150	4.8	6.8
Within urbanized areas		3, 585, 514	56.3	79.6	Places of 10,000 to 25,000	21 28	193, 732	3.0	4.3
Contral cities, total	· 8	2.554.087	40.1	56.7	Places of 25,000 to 50,000 Places of 25,000 to 50,000 Places of 10,000 to 25,000 Places of 5,000 to 10,000 Places of 2,500 to 5,000	52	181, 435	2.8	4.0
Central elties, total Cities of 1,000,000 or more	1	1, 849, 568	29.0	41.1			1,868,682	29.3	100.0
Cities of 500.000 to 1.000.000					Rural, total		1,000,002		
Cities of 250,000 to 500,000 Cities of 100,000 to 250,000	2	339,658	5, 3	7.5	Places under 2,500	373	361, 362	5.7	19.3
Cities of 50,000 to 100,000		316, 432	5.0	7.0	Places under 2,000	30	67, 375	1.1	3.6 5.0
Cities under 50,000	. 1	48, 429	0.8	1 1.1	Places of 1,500 to 2,000	54	92, 913 88, 425	1.0	4.7
	1	1,031,427	16.2	22.9	Places under 2,500 Places of 2,000 to 2,500 Places of 1,600 to 2,000 Places of 1,600 to 1,500 Places under 1,000 to 1,500 Places under 1,000 Other rural territory	218	112, 649	1.8	6.0
Urban tringes, total Incorporated places of 2,500 or more-	36	686, 240	10.8	15.2	Places under 1,000		1, 507, 320	23.7	80.7
Incorporated places of 50,000 to 100,000.	1	94, 994	1.5 3.6	2.1	Other rural territory				
Incorporated places of 25,000 to 50,000	. 6	232, 477 272, 992	4.3	6.1				1	1
Incorporated places of 10,000 to 25,000.	16	74, 344	1, 2	1.7	Urbanized areas, total	9	3, 585, 514	56.3	100,0
Incorporated places of 5,000 to 10,000 Incorporated places of 2,500 to 5,000	3	11,433	0.2	0.3				41.7	74.2
Incorporated places under 2,500	11	15, 937	0.3	0.4	A reas of 1.000.000 or more	. 1	2, 659, 398	41.7	11.4
Incorporated places of 2.000 to 2,500	_ 3	6,771	0.1	0.2	Areas of 1,000,000 or more Areas of 500,000 to 1,000,000 Areas of 250,000 to 500,000 Areas of 100,000 to 250,000	· • • • • • • • • • • •			
Incorporated places of 1,500 to 2,000	6	7, 441	0.1	0.2	Areas of 250,000 to 500,000	5	664, 966		18.5 7.3
Incorporated places of 1,000 to 1,500		1,725			Areas of 50,000 to 100,000	3	261, 150	4.1	1. 6.3
Unincorporated territory		329, 250	5.2	7.3	Aleas of bo,out to assidestication	<u> </u>	1	1	
	1	1	1	1					

¹ There were 150 places of 2,500 or more.

MICHIGAN

Table 3.—POPULATION IN GROUPS OF PLACES ACCORDING TO SIZE: 1900 TO 1950

n an an an an an an an an ann an an an a	19	50					
Subject and class of place	New urban definition	Old urban definition	1940	1930	1920	1910	1900
NUMBER OF PLACES							
Urban territory	161	139	125	114	93	79	71
Places of 2,500 or more Places of 1,000,000 or more	. 1	139 1	125 1	114 1		79	
Places of 500,000 to 1,000,000 Places of 250,000 to 500,000 Places of 120,000 to 250,000	2	2	2	2	1	1 1	1
Places of 50,000 to 100,000 Places of 25,000 to 50,000	10	7	69	86	3 9	1	1
Places of 10,000 to 25,000 Places of 5,000 to 10,000 Places of 2,500 to 5,000	- 38	35 37 47	25 35 47	23 32 42	14 32 33	15 24 31	14 22 30
Places under 2,500	- 11		350		 989		
Rural territory Places of 1,000 to 2,500		347	118	361	357	357	311
Places under 1,000Cumulative summary:	- 216	218	232	250	251	250	206
Places of 500,000 or more	- 1	1	· 1 1	1	1		
Places of 250,000 or more. Places of 100,000 or more. Places of 50,000 or more.	. 3	1 3 10 20		1 8 11	$ \frac{1}{2} 5 $	1 2	1
Places of 25,000 or more Places of 10,000 or more	- 20	20 55 92		11 17 40	0 14 28	3 9 24	1 2 5 19
Places of 5,000 or more Places of 2,500 or more	- 95 - 150	92 139	78 125	72 114	60 93	48 79	41 71
POPULATION							
Urban territory	- 4, 503, 084	4,099,007	3, 454, 867	3, 302, 075	2,241,560	1, 327, 044	952, 323
Places of 2,500 or more. Places of 1,000,000 or more.	- 4, 157, 897 - 1, 849, 568	4, 099, 007 1, 849, 568	3, 454, 867 1, 623, 452	3, 302, 075 1, 568, 662	2, 241, 560	1, 327, 044	952, 323
Places of 2,000 or more. Places of 1,000,000 or more. Places of 260,000 or more. Places of 260,000 to 560,000. Places of 260,000 to 560,000. Places of 50,000 to 50,000. Places of 50,000 to 50,000. Places of 25,000 to 50,000. Places of 25,000 to 50,000. Places of 2,500 to 5,000. Places of 5,000 to 5,000. Places of 5,000 to 5,000. Places of 5,000 to 5,000. Places of 5,000 to 5,000.	339, 658	839, 658	315, 835	325, 084	993, 678 137, 634	465, 766 112, 571	285, 704
Places of 50,000 to 100,000	- 515,037 - 413,548	515, 037 413, 548	396, 664	493, 598 218, 991	210, 829 372, 480	50,510 211,082	87, 560 95, 155
Places of 5,000 to 10,000. Places of 2,500 to 5,000.	- 579, 142 - 268, 076 - 192, 868	554, 610 261, 916 164, 664	853, 400 240, 333 168, 303	327, 343 213, 702 154, 695	$179,991 \\ 225,476 \\ 121,472$	203,817 160,749 110,549	212, 890 158, 649 112, 365
Other urban territory	- 0.10, 10,						
Places of 1.000 to 2.500	248, 713	2, 272, 759	1,801,239	1,540,250	1, 426, 852	1, 483, 129 157, 049	1, 468, 659
Places under 1,000'	- 112, 649 - 1, 507, 320	114, 374 1, 950, 612	116, 250 1, 502, 747	122, 939 1, 245, 931	122, 595 1, 140, 208	128,900 1,197,174	109, 00, 1, 207, 120
Cumulative summary: Places of 1,000,000 or more	- 1,849,568	1, 849, 568	1, 623, 452	1, 568, 662			
Places of 500,000 or more Places of 250,000 or more Places of 100,000 or more	- 1,849,568	1, 849, 568 1, 849, 568 2, 189, 226	1, 623, 452 1, 623, 452 1, 939, 287	1,568,662 1,568,662	993, 678 993, 678	465, 768	285, 70
Places of 25,000 or more	- 2,704,263 - 3,117,811	2, 189, 220 2, 704, 203 3, 117, 811 3, 672, 427	2, 335, 951 2, 692, 831	1, 893, 746 2, 387, 344 2, 606, 335	1, 131, 312 1, 342, 141 1, 714, 621	578, 337 628, 847 839, 929	285, 70 373, 20 468, 42
Places of 10,000 or more	0,005,000	3, 672, 427 3, 934, 343 4, 099, 007	3, 046, 231 3, 286, 564 3, 454, 867	2, 933, 678 3, 147, 380 3, 302, 075	1, 894, 612 2, 120, 088 2, 241, 560	1,043,746 1,210,495 1,327,044	681, 31 839, 96 952, 32
PERCENT OF TOTAL POPULATION		4,000,007	0, 404, 807	a, au <i>2</i> , 075	2, 241, 000	1, 327, 044	902, 32
Urban territory	- 70,7	64.3	65.7	68,2	61.1	47.2	39,3
Places of 2,500 or more Places of 1,000,000 or more	85.9	64.3	65.7	68.2	61.1	47.2	39.3
Places of 500,000 to 1,000,000		29.0	30.9	32.4	27.1	16, 6	11.1
Places of 50,000 to 250,000 Places of 50,000 to 100,000 Places of 25,000 to 60,000	- 8.1	5.3 8.1	6.0 7.5	6.7 10.2	3.8 5.7	4.0	3,
Places of 5,000 to 25,000	- 9.1	6.5 8.7 4.1	6.8 6.7 4.6	4.5 6,8 4,4	$ \begin{array}{r} 10, 2 \\ 4, 9 \\ 6, 1 \end{array} $	7.5 7.3 5.9	3.9 8.4 6.1
Places of 2,500 to 5,000 Other urban territory	- 5.4	2, 6	3. 2	3. 2	3. 3	4.1	4.
Rural territory		35,7	34.3	31.8	38, 9	52.8	60, 1
Places of 1,000 to 2,500 Places under 1,000 Other rural territory		3.3 1.8	3, 5 2, 2	· 3.5 2.5	4.5	5.6 4.6	6. 4.
Cumulative summary: Places of 1 000 00 or more		30. 6	28, 6	25. 7	31, 1	42, 6	49.1
Places of 250 000 or more	- 29.0	29.0 29.0	30, 9 30, 9	32.4 32.4	27.1		
Places of 100,000 or more Places of 50,000 or more Places of 52,000 or more Places of 52,000 or more	- 34.4	42, 4	36, 9	32, 4 39, 1 49, 3	27.1 30.8 36.6	16.6 20.6 22.4	11. 11. 15.
Places of 5,000 or more	- 58.0	48.9 57,6	51, 2 57, 9	53. 8 60. 6	46.7 51.6	29.9 37.1	19. 28.
Places of 2,500 or more	- 02, 2		62, 5 65, 7	65.0 68.2	57.8 61.1	43.1 47.2	34, 1 39, 1

Table 4.--POPULATION OF URBAN PLACES OF 10,000 OR MORE FROM EARLIEST CENSUS TO 1950

["Unine," designates an unincorporated place. Minus sign (-) denotes decrease. Percent not shown where less than 0.1]

Urban place and consus year Adrian city: 1950	Popula-	Increase o ceding o	ver pre- census	Urban place and census	Popula-	Increase ceding	over pre- census	Urban place and census	Popula-	Increase ceding	over pre- census
year	tion	Number	Percent	year	tion	Number	Percent	year	tion	Number	Percent
1050 1040 1030 1020 1010 1000 1890 1880	18, 393 14, 230 13, 064 11, 878 10, 763 9, 654 8, 756 7, 849	4, 163 1, 106 1, 186 1, 115 1, 109 898 907 -589	$29.3 \\ 8.9 \\ 10.0 \\ 10.4 \\ 11.5 \\ 10.3 \\ 11.6 \\ -7.0 \\ 25.8 \\ 11.6 \\ -7.0 \\ 25.8 \\ 11.6 \\ -7.0 \\ 25.8 \\ 10.2 \\ 1$	Cadillac city: 1950	10, 425 9, 855 9, 570 9, 750 8, 375 5, 997 4, 461 2, 213	570 285 	5.8 3.0 1.8 16.4 39.7 34.4 101.6	Grosse Pointe Park vil- lage—Con. 1930		9, 819 1, 065 7, 576 1, 844	724. 6 367. 2
1870	8,438 6,213 10,400 8,345 8,324 8,354 5,833 4,519	2,225 $2,061$ 21 -30 $2,521$ $1,314$ 756	$\begin{array}{c} 35.8\\\\ 24.7\\ 0.3\\ -0.4\\ 43.2\\ 29.1\\ 20.1\end{array}$	Dearborn city: 1960	844	31, 410 13, 226 47, 888 1, 559 67	49. 4 26. 3 1, 938. 8 171. 1 7, 9	Hamiramck city: 1950 1940 1930 1920 1910		$ \begin{array}{c} -6,484 \\ -6,429 \\ 7,653 \\ 45,056 \\ \hline \end{array} $	13.0 11.4 15.7 1,266.0
1800 1880 Allen Park village: 1960 1940 1930	12, 320 12, 320 3, 487 944	756 1, 047 8, 842 2, 543 	38. 5 253. 6 260. 4 	1960	- 193,018	180, 062 79, 828 80, 536 36, 763 33, 958	13.9 3.5 57.9 113.3 63.0 38.8 77.0 46.2 74.4 117.0	Hazel Park city: 1960	46, 393 50, 810 52, 959 46, 499	$ \begin{array}{c c}4, 417 \\ -2, 149 \\ 6, 460 \\ 42, 379 \\ 3, 693 \\ \end{array} $	-4.1 13.9 1,028.6
Alpena city: 1050: 1040 1930 1920 1910 1000 1800 1880	- 13, 135 12, 808 - 12, 106 - 11, 101 - 12, 706 - 11, 802 - 11, 802 - 11, 802 - 11, 283 - 6, 153	$ \begin{array}{c c} 1,065 \\ -1,005 \\ 904 \\ 510 \\ 5,130 \end{array} $	$ \begin{array}{c} 2.6\\ 5.3\\ 9.6\\ -12.6\\ 7.7\\ 4.6\\ 83.4 \end{array} $	1850 1840 1830 1820 East Detroit city: 1050	$ \begin{array}{c} 21,019\\ 9,102\\ 2,222\\ 1,422\\ 21,461\\ \end{array} $	11, 917 6, 880 2 800 2 12, 877	130. 9 309. 6 56. 3 150. 0	Holland city: 1950	15, 858 14, 616 14, 346	1, 245 27(2, 16; 1, 69; 2, 70(3, 84;	17.8 16.1 34.7 97.5
Ann Arbor city: 1050	48, 251 29, 814 26, 944 19, 516 14, 817 14, 817 14, 500 9, 43 	7,428 4,609 7 308 5,078 1,370 698	61. 8 10. 7 38. 1 31. 7 2. 1 53. 8 17. 0 9. 5	East Lansing city: 1950 1940 1930 1920 1910	20, 32 5, 83 4, 38 1, 88	5 14,480 9 1,450 9 2,500 9 1,087	248, 1 33, 0 132, 3	Inkster village: 1950	16,72 7,04) 30) 3 9, 68 4 2, 60	13.0 13.0 137.5
Battle Creek city:	1 10 00	$\begin{array}{c ccccccccccccccccccccccccccccccccccc$	20. 8	Ecorse city: 1950		9 493 6 8, 322 4 3, 33 3	3 3.9 2 189.4 1 313.4	1940 1930 1920 1910 1900 1890	14, 20 15, 73 12, 82 9, 70	$\begin{array}{c c c c c c c c c c c c c c c c c c c $	$\begin{array}{c cccc} 0 & -6.5 \\ 0 & -9.1 \\ 8 & 22.8 \\ 6 & 32.1 \end{array}$
1950 1940 1920 1910 1890 1880 1870 1850 1850 1850 1850 1850 1850 1850	25, 26 18, 56 13, 19 - 7, 06 -	3 5, 366 7 6, 134 3 1, 225 8	40. 86.	7 1950 8 1940	15, 17 14, 83 14, 52 13, 10 13, 10 6, 80 8, 00	$\begin{array}{c c c c c c c c c c c c c c c c c c c $	$\begin{array}{c ccccccccccccccccccccccccccccccccccc$	Jackson city: 1950 1940 1930 1920	51, 08 49, 60 55, 18 48, 37 48, 37 31, 43 25, 18 20, 74	$\begin{array}{c ccccccccccccccccccccccccccccccccccc$	$\begin{array}{c ccccccccccccccccccccccccccccccccccc$
1950 1940 1930 1920 1910	47, 90 47, 31 47, 51 47, 51 45, 10	$ \begin{array}{c ccccccccccccccccccccccccccccccccccc$	$ \begin{array}{c ccccccccccccccccccccccccccccccccccc$	5 3 Ferndale city: 4 1950 5 1940 5 1930	29, 6	23 1, 66 55 18, 21	8 8.	1860	4, 7 2, 3	17 6,6)9 2,4	48 138.
1000. 1890. 1880. 1870. 1870. 1860. Benton Harbor city:	27, 8 20, 6 7, 0 1, 5	39 7, 146 93 13, 029 84 5, 48 83	8 34. 9 192. 1 346.	5 9 2 1950 1940 1930	163, 1 151, 5 156, 4 91, 5	$\begin{array}{c c c c c c c c c c c c c c c c c c c $	$\begin{array}{c ccccccccccccccccccccccccccccccccccc$	2 1930 8 1920 6 1910 2 1910	57, 7 54, 0 54, 7 48, 4 39, 4 24, 4 17, 8	976 86 6, 2 87 9, 0 37 15, 0 04 6, 5	$\begin{array}{c ccccccccccccccccccccccccccccccccccc$
1950. 1940. 1930. 1920. 1910. 1910. 1900. 1800.	16, 6 15, 4 12, 2 9, 1 6, 5 8, 6	$\begin{array}{c c c c c c c c c c c c c c c c c c c $		0 19002 2 18902 2 1880 0 1870 7 1860 7 2 1860	13, 1 9, 8	03 3, 3 03 1, 3 09 3, 0 86 2, 4 50	$ \begin{array}{c ccccccccccccccccccccccccccccccccccc$	X ind aity	1	37 2,7 81 3,1 70 3,1 607	56 30. 11 51. 563 142.
1880 1870 Berkley city: 1950 1940 1930	1, 2 17, 9 17, 9	$ \begin{array}{c ccccccccccccccccccccccccccccccccccc$	9 86. 25 180	. 1950 1940 1930 0 1920 0 1910 1900	104, 2 168, 6 137, 6 112, 6 87, 4 60, 5	$\begin{array}{c c c c c c c c c c c c c c c c c c c $		6 1950	92, 78, 78, 57, 31, 	$ \begin{array}{c cccccccccccccccccccccccccccccccccc$	356 0. 070 36. 098 83. 744 89. 383 25 783 57 078 58
Birmingham city: 1050	15, 11, 9, 3, 1, 1,	107 4, 27 106 1, 64 539 5, 84 594 2, 05 307 43 170 2'	$ \begin{bmatrix} 57 & 17 \\ 45 & 158 \\ 87 & 129 \\ 37 & 37 \\ 71 & 30 \end{bmatrix} $	1880 1 1870 4 1860 2 1850	32, 4 16, 4 2, 4 ril 13, 13,	016 15, 5 507 8, 4 085 5, 5 686	22 104 199 201	1880 2 1870 1870 1860 Lincoln Park city: 1950 1940 2 1930		241 2, 074 310 14	074 91 900 24

1 Not returned separately.

MICHIGAN

Table 4 .-- POPULATION OF URBAN PLACES OF 10,000 OR MORE FROM EARLIEST CENSUS TO 1950-Con.

Urban place and census	Popula-	Increase ceding	over pre- census	Urban place and census	Popula-	Increase ceding	over pre- census	Urban place and census	Popula- tion	Increase ceding	over pre- census
year	tion	Number	Percent	year	tion	Number	Percent	year	510H	Number	Percent
Livonia city: 1950	17, 534			Muskegon city—Con. 1890. 1880. 1870.	22, 702 11, 262	11, 440 5, 260	101. 6 87. 6	Royal Oak city-Con. 1920 1910	6, 007 1, 071	4, 936	460, 9 128, 8
Marque tie city: 1950. 1940. 1940. 1920. 1910. 1920. 1910. 1930. 1880. 1880. 1870.	$\begin{array}{c} 17,202\\ 15,928\\ 14,789\\ 12,718\\ 11,503\\ 10,058\\ 9,093\\ 4,690\\ 4,000\\ \end{array}$	1, 274 1, 139 2, 071 1, 215 1, 445 965 4, 403 690	8, 0 7, 7 16, 3 10, 6 14, 4 10, 6 93, 9 17, 3	Muskegon Heights city: 1950 1940 1930 1920 1910 1900	6,002 18,828 16,047 15,584 9,514 1,690 1,012	2, 781 463 6, 070 7, 824 678	17. 3 3. 0 63. 8 463. 0 67. 0	1900	468 92, 918 82, 794 80, 715 61, 903 50, 510 42, 345 46, 322 10, 505	10, 124 2, 079 18, 812 11, 393 8, 165 -3, 977 35, 797	12. 2 2. 0 30. 4 22. 0 19. 3 8. 6 340. 1
Menominee city: 1050	11, 151 10, 230 10, 320 8, 907 10, 507 12, 818 10, 630 3, 288	$\begin{array}{r} 921 \\ -90 \\ 1, 413 \\ -1, 600 \\ -2, 311 \\ 2, 188 \\ 7, 342 \\ 1, 691 \end{array}$	$9.0 \\ -0.9 \\ 15.9 \\ -15.2 \\ -18.0 \\ 20.6 \\ 223.3 \\ 105.9$	Niles city: 1950 1940	13, 145 11, 328 11, 326 7, 311 5, 156 4, 287 4, 197 4, 197 4, 630	1,817 2 4,015 2,155 869 90 -433	16. 0 54. 9 41. 8 20. 3 2. 1 -9. 4	1880. 1870	10, 525 7, 460 1, 699 19, 823 10, 405 6, 745	3, 065 5, 761 9, 418 3, 660 	41, 1 330, 1
1870	1, 597 14, 285 10, 329 8, 038 5, 483 2, 527 2, 363	3, 956 2, 291 2, 555 2, 956 164 86 748	38.3 28.5 46.6 117.0 6.9 3.8 48.9	Owosso city: 1950	15,94814,42414,49612,5759,0398,6966,564	1, 524 -72 1, 921 2, 936 943 2, 132 4, 063	$ \begin{array}{r} 10.6 \\ -0.5 \\ 15.3 \\ 30.5 \\ 10.8 \\ 32.5 \\ 162.5 \end{array} $	1050	10, 223 8, 963 8, 349 7, 251 5, 936 5, 155 3, 733 2, 603	1, 260 614 1, 098 1, 315 781 1, 422 1, 130	14. 1 7. 4 15. 1 22. 2 15. 2 38. 1 43. 4
1890 1890 1870 1870 1950 1950 1940 1940 1920 1920 1910 1900	1, 529 1, 160 21, 467 18, 478 18, 110 11, 573 6, 893 5, 043	369 2, 989 368 6, 537 4, 680 1, 850 -215	31. 8 16, 2 2, 0 56, 5 67, 9 36, 7 -4, 1	1880	2, 501 2, 065 1, 160 73, 681 66, 626 64, 928 34, 273 14, 532	436 905 7, 055 1, 698 30, 655 19, 741 4, 763	21, 1 78, 0 10, 6 2, 6 89, 4 135, 8 48, 8	1950	17, 912 15, 847 13, 755 12, 096 12, 615 10, 538 5, 760 1, 047 (¹) 598	2,065 2,092 1,659 519 2,077 4,778 3,813	13. (15.) 13. 3 4. 1 19. 7 83. (195. 8
1900 1890 1890 1870 1870 1850 1850 1840 Mount Clemens city:	5, 258 4, 930 5, 086 3, 892 2, 813 1, 703	328 156 1, 194 1, 079 1, 110	6.7 -3.1 30.7 38.4 65.2	1900	9,769 6,200 4,509 4,867 2,575 1,681 1,904	3, 569 1, 691 358 2, 292 894 223	57. 6 37. 5 -7. 4 89. 0 53. 2 -11. 7	Springfield Place-Lake- view (uninc.): 1950 Traverse City: 1950 1940	13, 161 16, 974 14, 455	2, 519 1, 916	17 15. :
1950	17, 027 14, 389 13, 497 9, 488 7, 707 6, 576 4, 748 3, 057	$\begin{array}{r} 2, 638\\ 892\\ 4, 009\\ 1, 781\\ 1, 131\\ 1, 828\\ 1, 691\\ 1, 289\end{array}$	18.36.642.323.117.238.555.372.9	Port Huron city: 1960	35, 725 32, 759 31, 361 25, 944 18, 863 19, 158 13, 543	2, 966 1, 398 5, 417 7, 081 	$\begin{array}{r} 9.1\\ 4.5\\ 20.9\\ 37.5\\ -1.5\\ 41.5\\ 52.5\end{array}$	1930 1920 1910 1900 1900 1890 Willow Run (uninc.): 1950	12, 539 10, 925 12, 115 9, 407 4, 353 11, 305	1, 614 1, 190 2, 708 5, 054	14, 8 0, 8 28, 8 116,
1870 1860 1850 1850 1950 1940	1, 768 (1) 1, 302 11, 393 8, 413	2, 980 3, 202	35. 4 61. 4	1880 1870 1860 1860 River Rouge city: 1950 1040	8, 883 5, 973 4, 371 20, 549 17, 008	2, 910 1, 602 3, 541 	48.7 36.7 20.8 -1.8	Wyandotte city: 1950	36, 846 30, 618 28, 368 13, 851 8, 287 5, 192	6, 228 2, 250 14, 517 5, 564 3, 104 1, 366	20. 7. 104. 67. 59.
1930 1920 1910 1900 1800 1880	5, 211 4, 819 3, 972 3, 662 2, 701 1, 115	392 847 310 961 1,586	8.1 21.3 8.5 35.6 142.2	1930 1920 1910 1900 Roseville village:	17, 314 9, 822 4, 163 1, 748	7, 492 5, 659 2, 415	76, 3 135, 9 138, 2	1890	5, 183 3, 817 3, 631 2, 731 18, 302	186 900 6, 181	85. 5. 33. (
Muskegon city; 1950 1940 1930 1920 1910 1900	48, 429 47, 697 41, 390 36, 570 24, 062 20, 818	732 6, 307 4, 820 12, 508 3, 244 —1, 884	1.515.213.252.015.6 -8.3	1950 1940 1930 Royal Oak city: 1950 1940 1930	15, 816 9, 023 6, 836 46, 898 25, 087 22, 904	6, 703 2, 187 	75, 3 32, 0 	1940 1930 1020 1910 1900 1800 1880 1870 1870 1870 1870 1870 1870	$\begin{array}{c} 12, 121 \\ 10, 143 \\ 7, 413 \\ 0, 230 \\ 7, 378 \\ 0, 129 \\ 4, 084 \\ 5, 471 \\ 3, 955 \end{array}$	1,978 2,730 1,183 -1,148 1,249 1,145 -487 1,516	51.4 19. 36. 10. -15. 20. -23. -8. 38.

¹ Not returned separately.

Table 5.—AREA AND POPULATION OF COUNTIES, URBAN AND RURAL: 1930 TO 1950

[Figures in italics are shown only for those counties where change in definition affects urban and rural classification. Minus sign (-) denotes decrease. Perce nt not shown where less than 0.1.]

							ess than		11			1				
	Map refer-	Land area in			Total por		1		Urbi	an popul	ation	Ru	ral popula	tion	Percen	t urban
County	ence (see p. 22-3)	square miles, 1950	Total	Per square mile	1940	1930	1940 to 1950	increase 1930 to 1940	1950	1940	Percent increase	1950	1940	Percent increase	1950	1940
The State Old urban defini-		57,022	6, 371, 766	111.7	5, 256, 106	4, 842, 325	21, 2	8,5	4, 503, 084			 1, 868, 682				
tion		677						<u></u>	4,099,007	3,454,867	18.6	2, 272, 759	1,801,239	26.2	64.3	65.7
Alger	F-7	913	5,856 10,007	8.6 11.0	5, 463 10, 167	4, 989 9, 327	7.2 	9,5 9.0	4, 339	4, 409	-1.6	5, 856 5, 668	5, 463 5, 758	7.2 —1.6	43. 4	43.4
Allegan Alpena Antrim Arcnae Baraga	J-10 L-13	829 508 477 368 904	$\begin{array}{r} 47,493\\22,189\\10,721\\9,644\\8,037\end{array}$	57.3 39.1 22.5 26.2 8.9	41, 839 20, 766 10, 964 9, 233 9, 356	38, 974 18, 574 9, 979 8, 007 9, 168	$ \begin{array}{c c} 13.5 \\ 6.9 \\ -2.2 \\ 4.5 \\ -14.1 \end{array} $	$7.4 \\ 11.8 \\ 9.9 \\ 15.3 \\ 2.1$	11, 558 13, 135	7, 954 12, 808 2, 564	45.3 2,6 	35, 935 9, 054 10, 721 9, 644 8, 037	33, 885 7, 958 10, 964 9, 233 6, 792	$ \begin{array}{r} 6.0 \\ 13.8 \\ -2.2 \\ 4.5 \\ 18.3 \end{array} $	24. 3 59. 2	19. 0 61. 7 27. 4
Barry Bay	M~13	549 446	26, 183 88, 461	47.7 198.3	22, 613 74, 981	20, 928 69, 474	15.8 18.0	8.1 7.9	6, 096 55, 690	5, 175 47, 956	17.8 16.1	20,087	17,438 27,025	15.2 21.3	23, 3 63, 0	22, 9 64, 0
Benzie Berrien Old urban definition	K-9 R-8	316 580	8, 306 115, 702	26. 3 199. 5	7,800 89,117	6, 587 81, 066	6.5 29.8	18.4 9.9	58, 182 47, 301	41,015	15.5	32,771 8,300 57,520 68,341	7,800	6.5 	50.3 40.9	46.0
Branch Calhoun	R-11 Q-10	500 709	30, 202 120, 813	59.7 170,4	25, 845 94, 206	23, 950 87, 043	16.9 28.2	7.9 8.2	8, 594 82, 181	7, 343	17.0	21, 608 38, 632	18, 502	16.8	28.5 68.0	40.0 28,4
Old urban definition Cass Charleyoix	R-8	488 414	28, 185 13, 475	57.8 32.5	21, 910 13, 031	20, 888 11, 981	28.6 3.4	4.9 8.8	64, 849 6, 542 5, 723	57, 05! 5, 007 2, 904	13.7 30.7 97.1	55, 964 21, 643 7, 752	37, 155 16, 903 10, 127	50.6 28.0 -23.5	53.0 53.7 23.2 42.5	60.6 22.9 22.3
Cheboygan Chippewa Claro Claro	F-10 L-11	725 1,580 572 571	$\begin{array}{c c} 13,731\\ 29,206\\ 10,253\\ 31,195\end{array}$	$ 18.9 \\ 18.5 \\ 17.9 \\ 54.6 $	13, 644 27, 807 9, 163	11, 502 25, 047 -7, 032	0.6 5.0 11.9	18, 6 11, 0 30, 3	5, 687 17, 912	5, 673 15, 847	0, 2 13, 0	8,044 11,294 10,253	7,971 11,960 9,163	$0.9 \\ -5.6 \\ 11.9$	41, 4 61, 3	41. 6 57. 0
Old urban definition	.				26, 671	24, 174	17.0	10, 3	6, 673 <i>4, 954</i>	4, 422	12.0	24, 522 26, 241	22, 249	17.9	21, 4 15, 9	16,6
Crawford Delta Dickinson Eaton Old urban definition	G-7 G-5	563 1,180 757 567	4, 151 32, 913 24, 844 40, 023	7.4 27.9 32.8 70.6	3,765 34,037 28,731 34,124	3, 097 32, 280 29, 941 31, 728	10.3 3.3 13.5 17.3	21.6 5.4 4.0 7.6	20,001 17,975 15,112 14,621	19, 802 20, 579 12, 503	1.0 12.7 16.9	4, 151 12, 912 6, 869 24, 911 25, 402	3, 765 14, 235 8, 152 £1, 621	$ \begin{array}{c c} 10.3 \\ -9.3 \\ -15.7 \\ 17.5 \\ \end{array} $	60. 8 72. 4 37. 8 36, 5	58.2 71.6 <i>36.6</i>
Emmet. Genesee. Old urban definition	H-11 O-13	461 644	16, 534 270, 963	35.9 420.8	15, 791 227, 944	15, 109 211, 641	4.7	4.5 7.7	6, 468 201, 857	6, 019	7.5	10,066 69,106	9, 772	3.0	39. 1 74. 5	38.1
Old urban definition Oladwin	L-12 F-1	503 1, 112	9, 451 27, 053	18.8 24.3	9, 385 31, 797	7, 424 31, 577	0.7 14,9	26.4 0.7	170, 259 18, 319	154, 920 21, 040	9.9 	100, 704 9, 451 8, 734	7 <i>3</i> , 024 9, 385 10, 757	37.9 0.7 	62.8 67.7	68.0 66.2
Grand Traverse Gratiot. Hillsdale_ Houghton_ Huron	K-9 N-11 R-11 D-4	464 566 601 1,030 822	28, 598 33, 429 31, 916 39, 771 33, 149	61.6 59.1 53.1 38.6 40.3	23, 390 32, 205 29, 092 47, 631 32, 584	20, 011 30, 252 27, 417 52, 851 31, 132	$ \begin{array}{c c} 22.3 \\ 3.8 \\ 9.7 \\ -16.5 \\ 1.7 \end{array} $	$ \begin{array}{c} 16.9\\ 6.5\\ 6.1\\9.9\\ 4.7 \end{array} $	16, 974 11, 688 7, 297 12, 263 2, 973	14. 455 10, 241 6, 381 13, 176 2, 624	$ \begin{array}{r} 17.4 \\ 14.1 \\ 14.4 \\ -6.9 \\ 13.3 \end{array} $	11, 624 21, 741 24, 619 27, 508 30, 176	8, 935 21, 964 22, 711 34, 455 29, 960	$ \begin{array}{c c} 30.1 \\ -1.0 \\ 8.4 \\ -20.2 \\ 0.7 \end{array} $	59, 4 35, 0 22, 9 30, 8 9, 0	61.8 31.8 21.9 27.7 8.1
Ingham Old urban definition	1	559	172, 941	309.4	130, 616	116, 587	32.4	12.0	135, 356	87,459	32.6	37, 585 56, 973		32.0	78.3 67.1	67.0
Ionia Iosco Iron	- O-11 L~13	575 547 1, 197	38, 158 10, 906 17, 692	66.4 19.9 14.8	35, 710 8, 560 20, 243	35, 093 7, 517 20, 805	6.9 27.4 12.6	1.8 13.9 2.7	13,655	10, 481	30.3 -42.6	24, 503 10, 906 13, 644	43, 157 25, 229 8, 560 13, 186	-2.9 27.4 3.5	35. 8 22. 9	29.4 34.9
Isabella Jackson Old urban definition	M-11 Q-12	572 705	28, 964 107, 925	50.6 153,1	25, 982 93, 108	21, 126 92, 304	11.5 15.9	23.0 0.9	11, 393 61, 325 51, 088	8, 413	35, 4	17, 571	17, 569	30.8	39.3 56.8	32.4 53.5
Old urban definition. Kalamazoo Old urban definition.	Q-9	567	126, 707	223, 5	100, 085	91, 368	26.6	9.5	51,088 83,332 57,704	49,656 54,097	2.9 6.7	56, 837 43, 375 69, 003	43, 452 . 45, 988	50.0	47.3 65.8 45.5	54.1
Kalkaska Kent. Old urban definition.	K-10	564 862	4, 597 288, 292	8. 2 334, 4	5, 159 246, 388	3, 799 240, 511	-10.9 17.0	35, 8 2, 4	226, 817 182, 918	169, 191	. 8.1	4, 597 61, 475 105, 374	5, 159 77, 147	-10.9	78.7 63.4	68.7
Koweenaw Lake	_ D-4	544 572	2, 918 5, 257	5.4 9.2	4, 004 4, 798	5, 076 4, 066	-27.1 9.6	-21.1 18.0				2, 918 5, 257	4, 004 4, 798	-27.1		
Lapeer Leelanau Lenawee Llvingston Luce	J-9 R-12 P-13	659 349 754 571 914	35,794 8,647 64,629 26,725 8,147	54, 3 24, 8 85, 7 46, 8 8, 9	32, 116 8, 436 53, 110 20, 863 7, 423	28, 348 8, 206 49, 849 19, 274 6, 528	11.5 2.5 21.7 28.1 9.8	13.3 2.8 6.5 8.2 13.7	6, 143 25, 186 4, 353 2, 802	5, 365 17, 151 3, 748 2, 732	14.5 46.8 16.1 2.6	29, 651 8, 647 39, 443 22, 372 5, 345	26, 751 8, 436 35, 959 17, 115 4, 691	10. 8 2. 5 9. 7 30. 7 13. 9	17. 2 39. 0 16. 3 34. 4	16.7 32.3 18.0 36.8
Mackinac Macomb	G-10 P-15	1, 014 481	9, 287 184, 961	9.2 384.5	9, 438 107, 638	8, 783 77, 146	-1.6 71.8	7.5 39.5	2,946 128,732	2, 669	10.4 75.8	6, 341 56, 229 100, 190	6, 769 59, 412	-6.3	31.7 69.6 45.8	28.3 44.8 47.1
Old urban definition. Manistee Marquette	L-8	558 1, 841	18, 524 47, 654	33, 2 25, 9	18, 450 47, 144	17, 409 44, 076	0.4 1.1	6. 0 7. 0	84,771 8,642 32,636	48, 226 8, 694 32, 232	-0.6	9,882	9,756	1.3	45.8 46.7 68.5	68.4
Mason Mecosta Menomineo Midland Missaukee	_ M-10 _ G-6 _ M-12	493 563 1,032 520 565	20, 474 18, 968 25, 299 35, 662 7, 458	$\begin{array}{r} 41.5\\ 33.7\\ 24.5\\ 68.6\\ 13.2 \end{array}$	19, 378 16, 902 24, 883 27, 094 8, 034	18, 756 15, 738 23, 652 19, 150 6, 992	5.712.21.731.6-7.2	3.3 7.4 5.2 41.5 14.9	9, 506 6, 736 11, 151 14, 285	8,701 4,987 10,230 10,329	9.3 35.1 9.0 38.3	10, 968 12, 232 14, 148 21, 377 7, 458	10, 677 11, 915 14, 653 16, 765 8, 034	-3,4 27,5	46. 4 35. 5 44, 1 40. 1	44.9 29.5 41, 1 38. 1
Monroe	- R-14 N-10	562 712	75, 666 31, 013	$134.6 \\ 43.6$	58, 620 28, 581	52, 485 27, 471	$29.1 \\ 8.5 \\ 7.4$	11.7 4.0 36.5	22, 162 6, 668	18, 478 5, 321	19. 9 25. 3		40, 142 23, 260 3, 840	4.7	29.3 21.5	31.8 18.0
Montmorency Muskegon Old urban definition_	J-12	555 504	4, 125 121, 545	7.4 241.2	3, 840 94, 501	2, 814 84, 630	28.6	11.7	85, 245 67, 257	63,744	5.5	36, 300	30, 757	76.5	70.1 55.5	67.
Newaygo Oakland	M-9	857 877	21, 567 396, 001	25. 2 451, 5	19, 286 254, 068	17, 029 211, 251	11. 8 55. 9	13. 3 20. 3	3, 056 286, 928 227, 629	2,520	21. 3 59. 1	109,073		51.7	. 72.5	
Old urban definition. Oceana Ogemaw	M-8	536	16, 105	30, 0 16, 3	14, 812 8, 720	13, 805 6, 595	8.7 7.2	7.3 32.2	227,629		00.1	- 16, 105	14, 812	8.7		

MICHIGAN .

Table 5.-AREA AND POPULATION OF COUNTIES, URBAN AND RURAL: 1930 TO 1950-Con.

Greeke					Total pop	ulation			Urb	an popul	ation	Ru	ral populat	ion	Percent	urban
County	Map refer- ence	Land area in square	195	0			Percent	increase								
	(see p. 22-3)	miles, 1950	Total	Per square mile	1940	1930	1940 to 1950	1930 to 1940	1950	1940	Percent increase	1950	1940	Percent increase	1950	1940
Ontonagon. Oscoola. Oscoola. Otsego. Ottawa. Old urban definition.	E-2 L-10 K-12 J-11 O-8	1, 321 581 565 530 564	10, 282 13, 797 3, 134 6, 435 73, 751	7.8 23.7 5.5 12.1 130.8	11, 359 13, 309 2, 543 5, 827 59, 660	11, 114 12, 806 1, 728 5, 554 54, 858	$ \begin{array}{r} -9,5\\3.7\\23.2\\10.4\\23.6\end{array} $	2. 2 3, 9 47. 2 4. 9 8, 8	31, 216 28, 469	26, 422	7.7	$\begin{array}{c} 10,282\\ 13,797\\ 3,134\\ 6,435\\ 42,535\\ 45,282\end{array}$	11, 359 13, 309 2, 543 5, 827 <i>33, 238</i>	-9.5 3.7 23.2 10.4 36.2	42, 3 <i>38, 0</i>	44.3
Presque Isle Roscommon Saginaw Old urban definition St. Clair	H-12 L-11	654 521 812 740	11, 996 5, 916 153, 515 91, 599	18.3 11.4 189.1 123.8	12, 250 3, 668 130, 468 76, 222	11, 330 2, 055 120, 717 67, 563	$ \begin{array}{c} -2.1 \\ 61.3 \\ 17.7 \\ 20.2 \end{array} $	8, 1 78, 5 8, 1 12, 8	3, 873 105, 939 <i>92, 918</i> 49, 266	3, 072 82, 794 39, 863	26, 1 12, 2 23, 6	8, 123 5, 916 47, 576 60, 597 42, 333	9, 178 3, 668 47, 674 36, 359	-11.5 61.3 27.1 16.4	32, 3 69, 0 <i>60, 5</i> 53, 8	25. 1 63, 8 52, 3
St. Joseph Sanllac Schoolcraft Shiawassee Tuscola	R-9 N-15 F-8 O-12 N-14	508 961 1, 199 540 816	35, 071 30, 837 9, 148 45, 967 38, 258	69.0 32.1 7.6 85.1 46.9	31, 749 30, 114 9, 524 41, 207 35, 694	30, 618 27, 751 8, 451 39, 517 32, 934	$ \begin{array}{c ccccccccccccccccccccccccccccccccccc$	3.7 8.5 12.7 4.3 8.4	45, 200 14, 571 5, 086 19, 142 5, 994	13, 924	4. 6 -5. 8 9. 1 95. 2	20, 500 30, 837 4, 062 26, 825 32, 264	17, 825 30, 114 4, 125 23, 656 32, 624	15. 0 2. 4 1. 5 13. 4 1. 1	l i	43. 9 56. 7 42. 0 8. 0
Van Buren Washtenaw Old urban definition	Q-8 Q-13	607 710	39, 184 134, 606	64.6 188.0	35, 111 80, 810	32, 637 65, 530	$ \begin{array}{c} 11.6 \\ 66.6 \end{array} $	7.6 23.3	5, 629 86, 698 71, 200	4, 745	18.6 <i>69.8</i>	33, 555 47, 908 <i>63</i> , 400	30, 366 	10. 5 63. 1	14.4 64.4 52.9	13. 1 51. 1
Wayne Old urban definition Wexford	Q-14 L-10	607 563	2, 435, 235 18, 628	4, 011, 9	2, 015, 023 17, 976	1, 888, 946 16, 827	20, 8 3, 6	6.7 6.8	2, 358, 908 2, 268, 447 10, 425	1,929,781	17.5 5.8	76, 332 166, 788 8, 203	85, 842 8, 121	<i>94.8</i> 1,0	.) 96.9 <i>93.2</i> 56,0	85.7 51.8

Table 6.-POPULATION OF COUNTIES BY MINOR CIVIL DIVISIONS: 1930 TO 1950

["Unine." designates an unincorporated place. Figures for 1940 and 1930 not available for unincorporated places and places incorporated since April 1, 1940. Minor civil division figures for 1940 and 1930 do not necessarily add to county totals. Boundary changes between 1940 and 1950 given in footnotes; for changes between 1930 and 1940, see reports of 16th Census (1940), Population, Vol. I, pp. 505-512. Total population of a place located within 2 or more counties or minor civil divisions appears in table 7]

.....

.

÷

33-

ounty and minor civil division	1950	1940	1930	County and minor civil division	1950	1940	1930	County and minor civil division	1950 ·	1940	1930
Alcona County	5, 856	5, 463	4, 989	Allegan County-Con.	0.747	0.404	0.000	Arenac County-Con.	070	733	68
lcona township	363	296	299	Plainwell city 1 Salem township	2, 767 1, 377	2,424 1,519	2, 279 1, 180	Lincoln township	678 724	727	63
aledonia township	592	448	447	Saugatuck township	2,062	1,783	1,704	Twining village (part)	114 337	110	- 11
urtis township	683	644	527	Douglas village	447	421	368	Moffatt township	337	342	- 30
reenbush township	355	223	215	Saugatuck village	770	628	606	Omer city	321	295	21 10
ustin township Lincoln village (part)	683 243	666 <i>210</i>	506 197	Trowbridge township	1,145 329	1,063 363	978	Sims township Standish city	$\frac{242}{1,186}$	149 981	80
arrisville city	243 485	437	438	Valley township Watson township	989	1.031	372 912	Standish township	1,141	995	8
arrisville township	598	555	543	Wayland township	2,835	2, 129	2,138	Turner township	763	813	74
awes township	618	557	452	Wayland village	1,591	1,005	1.013	Turner village	193	182	- 19
Lincoln village (part)	166	85	53			•		Twining village (part)	82	68	
own on township		110	100	Alpena County	22, 189	20,766	18, 574	Whitney township	621	522	31
aynes township likado township	395 557	412 614	476 499	Alnone offer	10 10	10.000	10 100	Data da Carro fa	8,037	9,356	9, 10
illen township	299	291	272	Alpena city Alpena township	13, 135 2, 932	12,808 1,675	12, 166 813	Baraga County	. 8,001	0,000	
itchell township.	228	320	315	Green township	749	796	598	Arvon township	425	426	3:
-	0	5.0		Long Rapids township	811	875	787	Baraga township	2,696	3,140	3, 1
Alger County	10,007	10, 167	9, 327	Maple Ridge township	706	751	646	Baraga village	ʻ 942	1,110	1,0
75 J. ()) (Ossineke township	1,115	1,232	1,122	Covington township	956	1,083	1,1
1 Train township	529	467	536	Sanborn township		852	772	L'Anse township	3,714	4,483 2,564	4,1
urt township and Island township	624 73	570 31	518 24	Wellington township Wilson township		418	366	L'Anse village	2,376	2,004	2, 4
mestone township	535	829	671	winson township	1, 492	1, 359	1, 304	Spurr township	240	241	e.
athias township.	726	827	844	Antrim County	10,721	10,964	9,979	Barry County	26, 183	22,613	20, 9
unising city	4, 339	4,409	3, 956	Santa County	10,.24	10,004		Barry County			
unising township	1,412	1,073	833	Banks township	1, 338	1,299	1,220	Assyria township	1,010	1,029	0
nota township	293	234	212	Ellsworth village		347		Baltimore township	1,035	967	8
ock River township	1, 476	1, 727	1, 733	Central Lake township	1, 237	1,164	1,023	Barry township	1,576	1,189	1,0
Allegan County	47, 493	41,839	90 074	Central Lake village	692	659	607	Carlton township	1,076	1,023 20	1,0
Allegan County	41,405	41,009	38,974	Chestonia township Custer township	363	400 409	368	Freeport village (part)	2.340	2. 105	1,9
legan city	4.801	4, 526	3, 941	Echo township	569	522	340	Castleton township Nushville village (part)	1.385	1,210	Î.Î
legan township	1, 590	1,290	1,065	Elk Rapids township	1,097	818	695	Hastings city	6,096	5,175	5,1
aseo township	1,591	1, 557	1,373	Elk Rapids village	889	690	615	Hastings township	1,152	950	1
heshire township	1,116	1,169	1,005	Forest Home township	715	553	623	Hope township	1,140	977	
yde township	1,131	1,151	1,083	Bellaire village (part)	295	253	206	Irving township Freeport village (part)	1, 313	1,154 385	1,1
Fennville village (part)	369 1.911	381	354 1,691	Holena tawnshin	466	E 70	101	Freeport village (part)	438	300	
illmore township	3. 291	2, 309	2,054	Helena township Jordan township		573 402	424 348	Johnstown township	1, 521	1,090	1 8
anges township	1, 356	1.301	1, 253	Kearney township		785	662	Maple Grove township	923	927	i i
inplain township !	1, 696	1,148	3, 295	Bellaire village (part)	398	399	311	Nashville village (part)	39	69	1
] `	Mancelona township	. 1,850	2,419	2, 275	Orangeville township	1,005	889	
eath township	997	941	870	Mancelona village	1,000	1,178	1,143	Prairieville township	1,110	794	
opkins township	1,616	1, 592	1,546	Milton township	. 669	564	591	Rutland township	996	821	
Hopkins village aketown township	531	455 1,075	584 1,012	Star township. Torch Lake township		460 244	529 254	Thornapple township Middleville village	2,008	833	- ''
be township	1, 290	877	794	Warner township		352	323	Woodland township	1, 292	1,285	1.
eighton township	1, 407	1,179	1, 187	Warner township.	- 401	400	040	Woodland village	7,410	402	
anlius township	1.045	980	1,018	Arenac County.	9,644	9,233	8,007	Yankee Springs township	590	567	
Fennville village (part)	270	262	268	11 ·		-		11			
artin township	1.820	1, 530	1,686	Adams township	371	355	320	Bay County	88,461	74, 981	69,4
Martin village 1	407			Arenac township	614		669		000	i	
onterey township	000	858	010	Au Gres city		317	203	Auburn city 2	869 6.770	3, 253	ī,
tsego city	983 3,990	3, 428	919 3.245	Au Gres township Clayton township	- 530 596	468	861 625	Bangor township		0,200	1,1,1
tsego township	1, 773	1, 348	1,186	Deep River township	1,078	1.077	982	Bay City	52.523	47,956	47,
			1,467	Sterling village	444			Beaver township		1,336	

¹ ALLEGAN.—Part of Plainwell city reverted to Gunplain township in 1940. Martin village incorporated in 1948. ² BAY.—Auburn city incorporated from part of Williams township in 1947.

Table 6.-POPULATION OF COUNTIES BY MINOR CIVIL DIVISIONS: 1930 TO 1950-Con.

		1		1		1		1			
County and minor civil division	1950	1940	1930	County and minor civil division	1950	1940	1930	County and minor civil division	1950	1940	1930
Bay County—Con, Essexville city Frankenlust township Fraser township	3,167 1,145	2, 390 1, 078 1, 448	1,864 1,046 1,389	Branch County—Con. Bronson township Butler township California township	804 941	867 850	2, 470 883	Charlevoix County-Con. Hayes township. Hudson township.	556 199	702 209	699 111
Garnela township	1, 791	797	691	Coldwater olty Coldwater township	621 8, 594	688 7,343	699 6, 735	Hudson township Marion township Melrose township	$504 \\ 635$	523 556	540 490
Gibson township Hampton township Kawkawlin township	770 3, 857 2, 324	912 3,046 1,705	$741 \\ 4,211 \\ 1,532$	Gilead township	3,081	1,406	1,313 482 890	Norwood township Peaine township	255 99	$ \begin{array}{c} 260 \\ 175 \end{array} $	292 170
Merrill township	1.623	1,570	1,532 1,460 1,896	Gilead township Girard township Kinderhook township	1, 252 568 897	1,077 516 856	504	Peaine township St. James township South Arm township	297 760	346 707 528	357 602
Monitor township Mount Forest township		812	723	Matteson township		409	873 413	Cheboygan County	503 13,731	528 13,644	468 11, 502
Pinconning city Pinconning township	1,223 1,605	1,027 1,485	826 2, 258	Ovid township Quincy township Quincy village Sherwood township	1,032 2,708 1,527	876 2,332	791 2,234	Aloha township Beaugrand township		330	276
Portsmouth township Williams township 2	2,068 2,131	1,680 2,212	1,458 1,866	Quincy village Sherwood township	1, 527	1, <i>333</i> 982	<i>1,265</i> 960	Benton townshin	797	454 732	312 750
Benzie County	8, 306	7,800	6,587	Sherwood village Union township Union City village (part)	362 2,591 1,550	281 2,263 1,320	282 1,893 1,092	Burt township Cheboygan city	$ \begin{array}{r} 179 \\ 5,687 \\ 228 \end{array} $	236 5,673 302	187 4, 923 229
Almira township Lake Ann village	373 99	285 <i>3</i> 7	241 31	Calhoun County		94,206	87,043	Ellis township Forest township ⁵ Grant township Hebron township Inverness township.	605 345	622 377	406
Benzonia township Benzonia rillage	1, 848 407	1,567 <i>\$4</i> 0	1,270 623		1 '	8,345	8,324	Hebron township	190 1,084	813 1,055	234 854
Beulah village Blaine township	458 425	378 419	374	Albion township	943 1,688	$727 \\ 1,452$	704	Koehler township	275	307	263 657
Thompsonulle village (mart)	300 81	310 57	333 <i>69</i>	Athens village Battle Creek city 4	768 48,660	$658 \\ 43,453$	622 43, 573	Mackinaw township	686 605	659 <i>596</i>	592 ·
Crystal Lake township Frankfort city	$426 \\ 1,858$	$ \begin{array}{c} 421 \\ 1,642 \end{array} $	$1,781 \\ 1,468$	Albion city	15,105	7,844	6, 334	Mentor township Mullet township	$176 \\ 341$	198 273	165 263
Gilmore township Elberta village	810 597	851 617	738 609	Bedford township	9,213	4, 219	2, 867	Mullet township Munro township Nunda township	345 517 <i>299</i>	361 538 248	346 460 <i>291</i>
Homestead township	815	747.	553 254	Level Park-Oak Park (uninc.)_ Burlington township	1,364	1,008	884	Wolverine village (part) Tuscarora township Walker township	832 212	248 570 205	439 100
Joyfield township	439	429	338 260	Burlington village Union City village (part)	320	207	198 12	Waverly township	239	275	220
Platte township	222 184	102 274	98 234	Clarendon township	14 830 994	712 920	692 859	Wilmot township Wolverine village (part)	$203 \\ 19$	154 9	140 9
Weldon township Thompsonville village (pari)	304 <i>258</i>	414 267	367 226	Convis township Eckford township Emmett township	817 1,046	822 881	639 784	Chippewa County	29, 206	27, 807	25,047
Berrien County	115,702	89, 117	81,066	Emmett township Englewood Park-Brownlee Park (uninc.) (part)	7,362	4, 995	3, 592	Bay Mills township Bruce township	304 1,059	309 1, 110	246 1, 258
Bainbridge township Baroda township		2,046 1,433	1,838 1,443	Sunrise Heights (uninc.)	1,094			Chippewa township	446 852	594 840	1, 200 724 804
Baroda village Benton township ³ Benton Heights (uninc.)	344 15,171	<i>\$02</i> 8,105	291 5, 631	Fredonia township Homer township	990 2,074	$745 \\ 1,942$	$ \begin{array}{r} 656 \\ 1,831 \end{array} $	Detour township De Tour village	804 611	826 595	798 616
	6,160 2,573			Homer village	1.301	1,145 929	1,108 706	Drummond township Hulbert township	448 431	317 526	294 450
Benton Harbor city a Berrien township Eau Claire village (part)	19 780	$16,668 \\ 2,122$	15,434 1,804	Lee township Le Roy township Marengo township	1.430	1,283 1,179	1,076 1,019	Kinross township Pickford township	242 1, 273	278 1, 399	251 1,335
Bertrand township	256 1,342	224 1,072	<i>232</i> 952	Marshall city 4 Marshall township 4	5,777	5, 253 778 861	5, 019 653 692	Raber township	554 1, 392	592 1, 711	605 1, 597
Bridgman city 3 Buchanan city	977 5, 224	774 4,056	848 3, 922	Newton township Pennfield township 4	1,008 4,144	3, 326	2, 380	Rudyard township Sault Ste, Marie eity	17, 912	15, 847 945	13,755
Buchanan city Buchanan township Chikaming township		1,237	4, 916	Englewood Park-Brownlee Park (uninc.) (part)	516	0,010	2,000	Soo township Sugar Island township	6 832	699 889	576 980
Coloma city 3 Coloma township 3 Paw Paw Lake (uninc.) (part)-	1,041 2,267	960 2, 301	826 1,993	Verona Park (uninc.)		1,167	1,056	Superior township Trout Lake township Whitefish township	378 613	533 392	450 160
	1 1 380	1,190	1,069	Tekonsha township Tekonsha village	1,439 647	1,365 <i>636</i>	$1,056 \\ 1,260 \\ 595$	Clare County	10, 253	9, 163	7,032
Galien village 3 Hagar township	610 2,451	567 1,429	488 1, 343	Cass County	28, 185	21, 910	20, 888	Arthur township Clare city Franklin township	433 2, 440	520 1,844	546 1, 491
Lake township 3 Lincoln township	1,432 2,588	1,928 1,949	2,162 1,793	Calvin township	996 6, 542	899 5,007	727 5, 550	Breeman townshin	i 165	171 247	121 91
Now Buffele township	480	382 2,175	271	Dowagiae city Howard township Jefferson township	2, 952	1,451 838	1,147 785	Frost township Garfield township	404 511	247 424	181 319
Grand Beach village 3 Michiana village 3 New Buffalo village Nies dty	105 102			La Grange township Cassopolis village Marcellus township	1. 527	2,296 1,488	2,163 1,448 1,480	Greenwood township	937 327	709 387	626 282
New Buffalo village	<i>1,565</i> 13,145	<i>1,190</i> 11,328	1,051 11,326	Marcellus village	1.014	1,599 <i>992</i>	1,480 944 607	Hamilton township Harrison city	445 884	504 727	282 380 458
Niles dty Niles township Oronoko township Berrien Springs village	5, 732 4, 737	3,000 3,443 1,510	2, 571 3, 281 1, 413	Mason township Milton township	590 1,179	594 619	607 530	Hatton township	$\frac{268}{437}$	299 294	$\frac{234}{165}$
		1, 510	1,413	Newberg township	907 2,020	$\frac{883}{1,145}$	899 969	Hayes township Lincoln township Redding township Sheridan township Summerfield township Farwell village Winterfield township	437 225 293	256 463	105 111 213
Pipestone township Eau Claire village (part) Royalton township		1, 104	1,474 92 1,092	Penn township Vandalia sillage Pokagon township	816 1,164	482	388 1,059	Sheridan township	896 110	785	704 87
St. Joseph city ³ St. Joseph township ³	10, 223	8,963	8,349 1,857	Vandalia village	360	360 1,254	373 1,099	Surrey township	1, 138 694	909 <i>538</i>	712 <i>422</i> 311
St. Joseph city ³ St. Joseph city ³ St. Joseph iownship ³ Fair Plain (uninc.) (part) Shoreham village.	1,561 391	225		Silver Creek township	1,402	1,148 1,177	1,068 1,056			311	1 .
Solus township Three Oaks township Three Oaks village	2, 092 2, 469 1, 572	1,626	1,522 2,047	Volinia township Wayne township	774	766	759 990	Clinton County Bath township	31, 195	26,671	24, 174
Watervliet oftw	1 207	1, <i>351</i>	1, <i>336</i> 1,207	Charlevoix County	13, 475	13,031	11, 981	Bath township Bengal township Bingham township	2, 804 845 1, 153	925 1,058	863
Paw Paw Lake (uninc.) (part)	1,715 693	1, 086	948	Bay township Boyne City	344 3, 028	320 2,904	$322 \\ 2,650$	Dallas township Fowler village De Witt township	$1,686 \\ 675$	1,632	1, 614 561
weesaw township	1,911	1, 663	1, 580	Boyne City Boyne Valley township Boyne Falls village Chandler township	628 236	677 213	697 199	De Witt township De Witt village Duplain township	4,896	3, 210 651	2, 545 <i>476</i> 1, 735
Branch County	30, 202	25,845	23,950	Chandler township Charlevoix city Charlevoix township	144 2, 695	129 2, 299	99 2, 247	Duplain township	1,979 911	1,840 773	1,735 664 1,011
Algansee township Batavia township Bethel township	1,075 951	1,132	1,020 819	East Jordan city Evangeline township	183	$167 \\ 1,725 \\ 271$	148 1, 523	Elsie village Engle township Eagle village Essex township Maple Rapids village	1,089 145 1,348	1,109 147 1,271	1, 011 123 1, 247
Bronson city	944 2, 106	978 1, 871	971 1,651	Eveline township	313 553	533	201 465	Maple Rapids village	645	580	476

² BAY.—For footnote, see preceding page. ³ BERRIEN.—Parts of Benton and St. Joseph townships annexed to Benton Harbor eity in 1946 and in 1944 and 1945, respectively. Bridgman village incorporated as a city and made independent of Lake township in 1949. Coloma village incorporated as a city and made independent of Coloma township in 1942. Part of Galien village reverted to Galien township in 1948. Grand Beach village incorporated in 1934 but not returned separately in 1940. Michiana village incorporated in 1934 but not returned separately in 1940. Michiana village incorporated in 1945. Part of St. Joseph township annexed to Battle Creek city in 1949. Part of Marshall city reverted to Marshall township in 1940 and part of Marshall township annexed to second village returned to Forest township in 1942. ⁴ CHEBOYGAN.—Maple Grove township annexed to Forest township in 1942. ⁶ CHIPPEWA.—De Tour village returned in 1940 as Detour.

MICHIGAN

Table 6 .-- POPULATION OF COUNTIES BY MINOR CIVIL DIVISIONS: 1930 TO 1950-Con.

	1	1		C	1950	1940	1930	County and minor civil division	1950	1940	1930
County and minor civil division	1950	1940	1930	County and minor civil division	1550			Grand Traverse County-			
Clinton County—Con. Greenbush township	1, 253	1, 143	1, 149	Emmet County—Con. Friendship township	297	428 1, 423	336 1, 429	Con. Garfield townshin ⁹	1,676	970	696
Lebanon township Hubbardston village (part)	737	814 35	834 <i>3</i> 7	Harbor Springs city Little Traverse township	010	481	1, 869 691	Grant township	531 594	539 414	557 294
Aliza township	1,142	1.012	945 2, 197	Littlefield township	842 819	835 <i>330</i>	287	Long Lake township	769 743	533 773	468
Ovid township Ovid village Riley township	2,435 1,410	2, 328 1, 248	1,131	Alanson village McKinley township Pellston village (part)	845 419	980 522	1, 121 750	Creen Lake township Long Lake township Mayfield township Paradise township	1,098	1,129	907 302
Riley township	896 4, 954	867 4, 422	875 3, 929	Maple River township	410	540 40	538 60	Kingsley village	425 1,531	385 1,146	1,107
St. Johns city Victor township	976	898	769	Pellston village (part)		6, 019	5, 740	Traverse City	16, 974 47	14, 455 75	12, 539
Waltertown township	1, 585	1, 219	1,196 1,249	Pleasant View township	114	207	165	Kingsley village	566	563	460
Westphalia township Westphalia village	1, 417 <i>459</i>	386	328	Readmond township	352	440 708	362 656	Gratiot County	33, 429	32, 205	30, 252
Crawford County	4, 151	3,765	3, 097	Springvale township	387	708 371 343	298 298	· ·	8, 341	7, 202	6, 734
	377	316	201	Wa-Watam township Mackinaw City village (part)	365	326 245	283 270	Alma city Arcada township Bethany township	$1,047 \\ 1,205$	978 1, 293	884 1, 258
Beaver Creek township	367	345	303	West Traverse township	1				1 405	1, 525 466	1, 563 419
Grayling city	2, 066 700	2, 124 377	2,157	Genesee County	270, 963	227,944	211,641	Emerson township	449 968	1, 085 1, 831	1,088 1,692
Lovells township Maple Forest township	$136 \\ 213$	180 188	114 129	Argentine township Atlas township	1,330	936 1,660	763 1,494	Eloa township Ashley village Emerson township Fulton township Perriton village Hamilton township	1,608 383	385	373
South Branch township	292	235	193	Burton township Lapeer Heights (uninc.)	18,171	10, 909	6, 727	Hamilton township		746	712
Delta County	32, 913	34, 037	32, 280	Clayton township	1,722 2,146	1,818	1, 527	Ithaca township	2, 628 2, 377	2,165	1,932 1,780
Baldwin township	689	887	750	Clayton township Olio city Davison city Davison township	1, 963 1, 745	1, 711 1, 397	1, 548 1, 298	Ithaca village Lafayette township	993 937	1,117	1,176 1,072
Bark River township	1,287 386	1, 377 456	1, 222 411	Davison township	3, 103	2, 372	2, 945	New Haven township	840	982	939
Bay de Noc township Brampton township	555	593 617	497 559	Fenton township	8, 245	6, 018	4, 887	North Shade township	862 1,097	953 1, 229	969 1,247
Cornell township	$538 \\ 446$	552	450	(uninc.)	1,209			North Star township Pine River township ¹⁰ St. Louis city ¹⁰ Seville township	1,459 3,347	1,181 3,039	1,093 2,494
Escanaba city Escanaba township	$15,170 \\ 1,065$	14, 830 1, 014	14, 524 733	Fenton village	4, 226	3, 377 782	3, 171 - 717	Seville township	1, 498	1, 428	1, 315
Fairbanks township	500 976	586 862	523 646	Flint city	163, 143	151, 543 9, 183	156, 492 6, 320	Sumner township	1,192	1,115	961 1.065
	827	982	830	Flushing township	4,707	3,705 1,806	3, 298 1, 7 <i>23</i>	Washington township Wheeler township	982 2, 384	1,086 2,249	2,058
Garden township	399	462	371	Fenton township. Bayport Park-Lakeside (uninc). Fenton village. Linden village. Flint city. Flint township. Flushing village. Forest township. Otisville village.	1, 932 592	1, 745 534	1, 481 450	Wheeler township Breckenridge village	985	868	685
Gladstone city Maple Ridge township	4, 831 1, 166	4, 972 1, 394	5, 170 1, 367	Otisville village Otter Lake village (part)	38			Hillsdale County	31,916	29,092	27,417
Masonville township Nahma township	1, 165 954	1, 470 1, 245	1,323 1,416			2, 132	1, 858	Adams township North Adams village	1,627 <i>499</i>	1,506 <i>496</i>	1,381 457
Wells township	2, 358	2, 200	1, 859	Gaines township	<i>352</i> 12,390	268 8,437	<i>250</i> 5, 889	Allon township	1,231	1,290	1,130
Dickinson County	24, 844	28, 731	29, 941	Grand Blanc city	998 4,687	$1,012 \\ 3,225$	917 1,948	Amboy township Cambria township Camden township	755 1,443	$774 \\ 1,367$	
Breen township	584	825	461	Genesee township Grand Blanc city Grand Blanc township Montrose township	3,156	2,501 675	2, 070 621	Camden township	1, 728 <i>380</i>	1,697 385	1,578 316
Breitung township ' East Kingsford-Skid more (un-	2, 739	8, 708	9, 175			2, 237	1,982	Camden village Montgomery village	<i>397</i> 2, 139	<i>313</i> 1, 795	277 1,771
inc)	$1,279 \\ 678$	848	771	Mount Morris city Mount Morris township Mundy township	10,968		4, 511 1, 552	Fayette township Jonesville village	1, 594	1, 302	1, 316
Felch township fron Mountain city	9,679	11,080	11,652 5,526	Richfield township	3,036	2, 361	1,658	Hillsdale city	7, 297	6, 381	5, 896 459
Kingsford CITY (5,038 3,258	5,771 3,728	4,016	Thetford township	2, 404 3, 993	1,861 3,052	1,405 2,351	Hillsdale township Jefferson township	695 1,761	$\frac{487}{1,544}$	1,371
Norway city.	1, 102	1, 272	1, 453	Gladwin County			7,424	Litchfield township Litchfield village	1, 860 <i>882</i>	$1,609 \\ 717$	1,465 634
Sagola township Waucedah township	1, 184 497	$1,561 \\ 583$	1, 604 670		9,451	9, 385		Moscow township Pittsford township	973 1,447	902 1, 304	788 1,355
West Branch township	85	126	139	Beaverton city Beaverton township Bentley township Billings township	794 658	641 623 531	528 456	Ransom township	846 1,125	904 1,059	910 954
Eaton County	40,023	34, 124	31,728	Bentley township	508 273	531 285 97	353 190	Reading city Reading township	1,125 1,022	830	1, 841
Baton county		1, 893	2,050	Bourret township	121 498	97 882	77 350	Scipio township	859	746	709
	2,122 1,168 1,660	1.011	<i>1,029</i> 1,319	Buckeye township Butman township	497	520 129	501 84	Somerset township Wheatland township	1,300 1,099	1,127 1,026	1,019 1,040
Benton township Potterville village	624	1, 442 547 907	4 <i>92</i> 933	Clement township Gladwin city	$\begin{array}{c}167\\1,878\end{array}$	1,600	1,248	Woodbridge township Wright township	$1,010 \\ 1,699$	1, 013 1, 731	919 1,736
Brookfield township	924 934	875	806	Gladwin township	605	646	679	Waldron village	427	484	397
Charlotte city Chester township	6, 606 1, 067 4, 131	5,544 1,087	5,307 1,011	Grim township Grout township		91 753	80 704	Houghton County	39,771	47,631	52, 851
Delta township	4, 131 958	2, 618 838	1, 921 823	Torr torrachin	350 807	$302 \\ 867$	209 728	Adams township	3, 392	5,177	6,166
	3, 509	3,060	2,822	Sage township Secord township Sheridan township	193 23	177	120	South Range village Trimountain-Painesdale (un-	712	918	1,120
Saton Rapids city ⁸ Saton Rapids township	1,311	1,103	1,033 3,572	Sherman township	411	17 452	435	inc.) Calumet township	<i>1,360</i> 10,283	13,362	16,033
Frand Ledge city 8	4, 506 1, 015	3, 899 919	847	Tobacco township	773	772	669	Calumet village	1,256	1,460	1,557 587
Hamlin township 8 Kalamo township Oneida township 8	$1,036 \\ 1,552$	1,003 1,269	953 1,169	Gogebic County	27,053	31, 797	31, 577	Copper City village Laurium village	3,211	479 3, 929	4, 916 1, 582
Roxand township	1, 410 411	1, 325 <i>338</i>	1, 270 <i>309</i>	Bessemer city Bessemer township	3,509 2,449	4,080 3,568	4, 035 3, 745	Chassell township Duncan township	1, 479 646	1, 592 734	745
unfield township	$1, 452 \\ 400$	$1,324 \\ 348$	1, 329 <i>339</i>	Ramsay-Anvil (uninc.) (part).	1, 408 745	938	757	Elm River township	375	286	300
Sunfield village	.			Erwin township Ironwood city Ironwood township	11,466	13, 369	14.299	Franklin township Hancock city	$1,637 \\ 5,223$	2.362	2, 579 5, 795
Vermontville township	1,455 707	1, 328 564	1, 365 581	Marenisco township	2,652 1,058	2, 818 1, 286	1, 918 1, 366 3, 677	Hancock township	160 812	5, 554 272 988	250 1,090
Valton township Olivet village	1, 747 887	1,576 604	$1,400 \\ 566$	Wakefield city	3, 344 748	3, 591 989	3, 677 949	Laird township	2,200	2, 849	3, 336
Vindsor township Dimondale village	2, 628 774	2, 114 604	1, 798 545	Ramsay-Anvil (uninc.) (part). Watersmeet township	$58 \\ 1,082$	1,158	675	Hubbell (uninc.) (part) Portage township	<i>528</i> 7, 616	7, 286	7, 157 3, 757
	16,534	15, 791	15, 109	Grand Traverse County	28, 598	23, 390	20, 011	Houghton village Quincy township	3, 829 426	<i>3, 693</i> 590	3, 757 734
Laninet County	1,756	1, 204	1, 227	Acme township	1,190	733	560 700	Schoolcraft township Lake Linden village	2,481 1,462	2, 833 1, 631	3,078 1,714
sear Creek township	1,100			Plair township	021	251	7187 11	Dave Dinach Diverge	1,40%		
Bear Creek township Bliss township Barp Lake township	355 524 307	421 431 425	399 374 442	Blair township East Bay township ⁹ Fife Lake township	$931 \\ 1,303 \\ 645$	751 693 616	436 470	Stanton township Torch Lake township Hubbell (uninc.) (part)	1,402 1,639 1,162	1, 769 1, 977	1,966 2,040

7 DICEINSON.—Kingsford village incorporated as a city and made independent of Breitung township in 1947.
 8 EATON.—Part of Hamlin township annexed to Eaton Rapids city in 1946. Part of Oneida township annexed to Grand Ledge city in 1947.
 8 GRAND TRAVERSE.—Parts of East Bay and Garfield townships annexed to Traverse City in 1948.
 10 GRATIOT.—Part of Pine River township annexed to St. Louis city in 1947.

Table 6.--POPULATION OF COUNTIES BY MINOR CIVIL DIVISIONS: 1930 TO 1950-Con.

Countrand miner about at a	1000	10.42	100-	0		1			1.05-	1	
County and minor civil division	1950	1940	1930	County and minor civil division	1950	1940	1930	County and minor civil division	1950	1940	1930
Huron County		·	31, 132	Ionia County-Con. Orleans township	1, 217	1,114	952	Jackson County-Con. Springport township	1, 471	1, 276	1, 212
Bad Axe city ¹¹ Bingham township	1.481	2,624	2, 332 1, 313	Otisco township 13 Portland township	3, 795	949 3,123	984	Springport village	598 10, 215	502 7,177	6,754
Ubly village Bloomfield township	743	<i>597</i> 846	480 773	Portland village Ronald township	2,807	2, 247	1,902 906	Brookline (uninc.) Southland-Woodland (uninc.)	1,504 2,425		
Brookfield township Owendale village	1 1.329	1, 345 296	1,448	Sebewa township	941	929	913	Vandercook (uninc.) Woodlawn Orchards-Knoll-	<i>ŝ</i> , 190		
Caseville township	1 710	636	246 560	Iosco County	10,906	8, 560	7,517	wood Park (uninc.) (part)	707		
Caseville village Chandler township	759	451 922	418 984	Alabaster township	370	323	419	Tompkins township Waterloo township	1,168 924	896 908	877
Collax township "	1, 136	1,005	864	Au Sable township Baldwin township	1,066	309 336	200 241	Kalamazoo County	126.707	100, 085	91, 368
Dwight township Kinde village (part)	1,158 386	1, 217 \$42	1, 228 #85	Burleigh township East Tawas city	644	606 1, 670	533 1,455	Alamo township	1,282	1,060	921
Fairhaven township. Gora township.	1 1 1 77	1,143	1,137	Grant township	397	306	275	Brady township Vicksburg village (part)	2,000	1,551	1, 334 570
Grant township	716	790	122 751	Oscoda township Plainfield township	843 1,301	731 930	642 725	Charleston township	1,129	653 937	935
Harbor Beach city Hume township	681	2,186	1,892	Reno township Sherman township	407	352	333 377	Augusta village (part)	<i>30</i> 1, 546	30 1, 296	37 1,210
Lake township	582	652 398	693 693 317	Tawas City	1, 441	1,075	1,034	Climax village Comstock township	524 6.442	460	441
Lincoln township. Kinde village (part)	963	1,001	923 127	Tawas township Whittemore city	727	763 420	618 361	Cooper township Galesburg city	3,451 1,200	2,067	1,605
McKinley township.	1			Wilber township	250	263	243			1	l
MICE TOWNShin	744	591 845	536 810	Iron County	17,692	20, 243	20, 805	Kalamazoo city ¹⁵ Kalamazoo township ¹⁵	57, 704 27, 252	54, 097 16, 827	54, 786 13, 339
Oliver township Elkton village	1,709	1, 537 <i>539</i>	1, 508 <i>53</i> 8	Bates township	1,109	1, 278	1, 263	Oshtemo township Parchment city	2,551 1,179	1, 802 934	1,620
Pointe Aux Barques township	970	1,067 15	1, 131 24	Caspian city ¹⁴ Crystal Falls city	1,608 2,316	1,797 2,641	1,888 2,995	Parchment city Pavilion township Portage township Austin Lake (uninc.)	1, 794 7, 946	1, 371 4, 250	1, 024 2, 521
Port Austin township	1,068 724	797 517	890	Crystal Falls township	1,437	1,792	1,806	Austin Lake (uninc.)	2,032 1,677		
Rubicon township	751	730	<i>503</i> 688 298	Gaastra city ¹⁴ Hematite township	575 624	889	755 985	Portage (uninc.) Prairie Ronde township	569	670	630
Port Hope village	353	313		Iron River city Iron River township	2,017	4,416	4, 665 1, 833	Richland township	$1,566 \\ 389$	1, 105 327	978
Sand Beach township Sebewaing township	1,231 2,969	1,109 2,846	1,079 2,752	Mineral Hills village	835 211	344 216	482 195	Ross township	3, 157	2, 087	1, 747
Secewaing village	1,911 737	1,598 813	2, 752 1, 441 752	Mastodon township	788	1, 013	1,044	Ross township. Augusta village (part) Schoolcraft township	868 3, 542	755	674 2, 551
Sherman township Sigel township	1 316	1, 262	1,229	Alpha village	378	j 497	560	Schoolcraft village Vicksburg village (part)	1,078	823	883 1,165
Yerona townshin	1 890	830 760	802 759	Stambaugh city Stambaugh township ¹⁴	1,969 990	2,081	2, 400 3, 619	Texas township Wakeshma township	1,448 1,347	1,028	794
Winsor township Pigeon village	2,166 1,015	2, 241 949	2, 147 836	Isabella County	28, 964	25, 982	21, 126		1, 050	983	934
Ingham County	172, 941	130, 616	116, 587	Broomfield township	616	738 1, 191	670	Kalkaska County	4, 597	5,159	3,799
Alaiedon township	1, 486	1,132	1,011	Chippewa township Coe township	1, 151 2, 046	2,128	918 2, 130	Boardman township	380	508	390
Aurelius township Bunker Hill township		1, 316 858	1, 109 736	Shepherd village Coldwater township	<i>899</i> 619	852 628	83 <i>9</i> 677	Clearwater township Cold Springs township	690 187	593 495	459 200
Delhi township East Lansing city ¹² Ingham township	10,077 20,325	6,723 5,839	4, 512 4, 389	Deerfield township Denver township	842 709	882 916	856 775	Excelsior township	320 243	373 302	246 165
Ingham township Dansville village	1, 203 433	1,095 <i>351</i>	995 315	Fremont township	885 566	901 610	825 496	Kalkaska township Kalkaska village	1,525 1,250	1,453 1,182	1, 085 801
Lansing city ¹²	433 92, 129 17, 627	78,753	78, 397	Isabella township	1, 381	1, 456	1, 394	Oliver township	119 320	123 419	129 343
Dansville village	1, 618	14, 274 1, 489	8, 518 1, 361	Lincoln township	1,021	1,097	1,037		• -	{ .	
		508	488	Lincoln township Mount Pleasant eity Nottawa township Rolland township	11,393 1,263	8, 413 1, 358	5, 211 1, 302	Rapid River township	228 393	298 422	229 371
Leslie township Leslie village	2,642	2,234 1, <i>2</i> 81	2,050 1,105	Rolland township	942 682	1,032 887	1,004 720	Wilson township Twp. 25 North, R. 5 West Twp. 25 North, R. 6 West	8 36	24	72 45
Locke township Mason city	1.023	980 2,867	921	Sherman township Union township Vernon township Wise township	2,596 1,092	1,767 1,071	1, 280 955	Twp. 25 North, R. 6 West	37	39 6	33 12
Meridian township	9,108	4, 767	2, 575 2, 878 1, 070	Wise township	1,070	907	876	Twp. 26 North, R. 5 West Twp. 27 North, R. 5 West	37	2	
Onondaga township Stockbridge township	1, 450 2, 142	1,293 1,615	1,252]	Jackson County	107, 925	93, 108	92, 304	Kent County			240,511
Stockbridge village Vevay township	1,098 1,114	8 <i>52</i> 1,035	715 938	Blackman township	12, 903	10, 401	7, 583	Ada township	1,966	1,491	1,368
Wheatfield township	761	821	776	Riverside-Hillside Gardens (uninc.) Woodlawn Orchards-Knoll-	1,012			Algoma township	1, 795 2, 841	1,403 2,116	2,440 2,231 1,030
White Oak township	948	843	808	1 wood Park (upine) (part)	1 180			Bowne township Byron township	1,102 4,088	1, 113 3, 161	1,030 2,940
Williamston city 12 Williamston township 12	$2,051 \\ 1,175$	1,704 2,682	1,458 2,291	Woodville (uninc.)	1,926	1,908	1, 830	Caledonia township	2,053 619	1,605	1,455 469
Ionia County	38, 158	35,710	85,093	Woodville (unic.) Columbia township Brooklyn village Concord township	2, 606 802 1, 570	7 <i>49</i> 1, 353	783	A da township Algoma township Bowno township Byron township Caledonia township Caledonia township Cascade township Courtland township	1,600 1,691	1, 088 1, 266	896 1, 255
Belding city 13	4, 436	4,089	4,140	Concora vulage	730	618	603	Courtland township	1, 259		878
Berlin township	2,296 1,870	2,081 1,729	1,840 1,583	Grass Lake township	2, 111 878	1, 747 810	1, 659 <i>804</i>	East Grand Rapids city	6, 403 3, 202	4, 899 1, 930	4, 024 1, 631
Saranac village Campbell township	885 1,330	849 1, 251	789	Hanover township	1,641	1,408	1,242	Grand Rapids city	176, 515	164, 292	168.592
Danby township	339	309	284	Hanover village	<i>377</i> 2, 265 51, 088	402 1,490	<i>375</i> 1,030	Grandville city 16	2,021	6,069 1,566	5, 460 1, 346
Easion township	1, 093 2, 974	$1,024 \\ 2,957$	900 3, 614	Jackson city Leoni township	51, 088 8, 468	49, 656 5, 918	55, 187 4, 794	Grattan township	1,022 3,534	886 3, 260	802 3,094
Ionia city Ionia township Lyons village (part)	6, 412 2, 152	6,392 1,936	6,562 1,912	Michigan Center (uninc.) Woodlawn Orchards-Knoll-	8,468 5,012			Lowell village	2, 191 2, 024	$1,944 \\ 1,832$	1,919
	15	13	9	Grass Lake township Grass Lake village Hanover township Hanover village Henrietta township Jackson city Leoni township Michigan Center (uninc.) Woodlawn Orchards - K nall- wood Park (uninc.) (part)				East Grand Rapids city Gaines township Grand Rapids city Grand Rapids city Grantan township Grattan township Lowell township Lowell township Cedar Springs village (parl) Sand Lake village	668 394	595 365	654 358
Keene township	785 2, 295	811 2, 130	805 2, 123	Liberty township Napoleon township		889	785 1, 204	0.10.11.1.	998	800	694
Lyons township Lyons village (part) Muir village	668	583	2, 128 583	Norvall township	204	1, 577 748	636	Paris township	9, 578	6,414	5, 527
Pewamo village	466 432	447 415	583 448 892	Parma township Parma village (part) Pulaski township	1, 384 <i>\$50</i>	1, 116 \$40 769	1,066 <i>301</i>	Oakneid township Paris township Plainfield township Rockford eity Solon township Cedar Springs village (part) Sparta township	6, 021 1, 937	3, 876 1, 773	3, 391 1, 613
Pewamo village North Plains township Hubbardston village (part)	1, 030 <i>321</i>	1, 106 356	1, 096 <i>307</i>	Pulaski township Rives township	596 1,529	769 1, 146	725	Solon township Cedar Springs village (part)	1, 835 710	1,440 506	1,391 550
Lake Odessa pillane	2,576 1,596	2, 337 1, 417	2,072 1,220	Rives township Sandstone township Parma village (part) Spring Arbor township	1, 708 <i>330</i>	1, 468 335	1, 251 312	Sparta township	4, 038 2, 327	3,408 1,945	3, 213 1, 939
orange township	786	799	822	Spring Arbor township	1, 874	1, 257	1,073	Sparta village Spencer township	819	719	659
in HURON Part of Colfax to	wnshin	annavad	to Bad Av	a city in 1046							

¹¹ HURON.—Parts of Colfax township annexed to Bad Axe city in 1946.
 ¹² INGHAM.—Parts of Meridian and Lansing township annexed to East Lansing city in 1940 and in 1944 and 1949, respectively. Part of Lansing township annexed to Lansing township annexed to Lansing city in 1949.
 ¹³ INGHAM.—Parts of Meridian and Lansing township annexed to Williamston township in 1945,
 ¹⁴ IRON.—Caspian and Gaastra villages incorporated as a city and made independent of Stambaugh township in 1949.
 ¹⁵ IRON.—Caspian and Gaastra villages incorporated as city in 1949.
 ¹⁶ KALAMAZOO.—Part of Kalamazoo township annexed to Kalamazoo city in 1949.
 ¹⁶ KENT.—Parts of Wyoming township annexed to Grandville city in 1947 and 1948.

974187-52-4

MICHIGAN

Table 6 .--- POPULATION OF COUNTIES BY MINOR CIVIL DIVISIONS: 1930 TO 1950-Con.

	2					 7				1	407.4
County and minor civil division	1950	1940	1930	County and minor civil division	1950	1940	1930	County and minor civil division	1950	1940	1930
Kent County—Con. Tyrone township Casnovia village (part) Kent City village. Vergennes township Walker township Wyoming township ¹⁶	! !	1, 547 114 440 741 6, 237 20, 396	1, 549 <i>102</i> 484 720 5, 274 18, 277	Lenawee County—Con. Clinton township	1, 869 1, 344 1, 547 725 1, 330 254 2, 025 1, 499	1, 563 1, 126 1, 345 569 1, 195 188 1, 790	1,458 1,026 1,345 512 1,182 218 1,739	Macomb County—Con. Erin township Roseville village (part) Harrison township Lake township Grosse Pointe Shores village (part)	19, 567 1, 069 15, 816 8, 052 19, 841 19, 823	10, 992 488 9, 023 4, 531 10, 429 24 10, 405	8, 197 430 6, 836 2, 260 6, 779 34 0, 745
Keweenaw County Allouez township Ahmeek village	2, 918 2, 472 360	4,004 3,332 475	5,076 4,279 624	Franklin township Hudson city Hudson township Clayton village (part)	2, 023 1, 499 2, 778 1, 179 <i>213</i>	1, 107 2, 420 1, 098 <i>18</i> 7	1, 108 2, 361 1, 064 <i>154</i>	St. Clair Shores village Lenox township ²⁰ New Haven village ²⁰ Richmond village (part)	19,823 3,975 1,082 900	10, 405 3, 355 904 741	0, 745 2, 053 774 629
Ahmeek village. Mohawk-Fullon (uninc.) Eagle Harbor township. Grant township. Houghton township Sherman township Lake County Chase township. Cherry Valley township Dover township	1, 181 72 58 145 171 5, 257 657 152 224	475 	83 53 243 418 4,066 664 100 212	Clayton willage (part) Macion township Medina township Morenci city ¹⁸ Ogden township Palmyra township Raisin township Bridgeway township Britton village	1,000 2,990 1,345 1,983 1,249	862 1,773 1,215 1,845 1,372 1,652 1,258 1,306 409 1,607	905 1, 655 1, 359 1, 773 1, 399 1, 551 1, 196 1, 304 <i>\$68</i> 1, 781	Macomb township Mount Clemens elty (part) New Baltimore elty (part) Ray township. Richmond township ²⁰ Memphis village (part) Richmond village (part) Shelby township. Utica elty	2,715 17,027	1, 935 14, 389 1, 379 1, 439 2, 512 <i>376</i> <i>981</i> 2, 946 3, 648 1, 022	$\begin{array}{c} 1,676\\ 13,497\\ 1,108\\ 1,370\\ 2,302\\ 884\\ 884\\ 2,184\\ 2,184\\ 2,462\\ 873\end{array}$
Eden township Elk township. Ellsworth township. Luther village (part) Lake township.	124 228 382 102 261	117 266 476 <i>112</i> 234	96 274 385 <i>126</i> 231	Rollin township Addison village (part) Manitou Beach-Devils Lake (uninc) (part)	2, 229 252 1, 107	1, 421 <i>193</i>	1, 781 1, 353 202 971	Warren township Warren village Washington township Romeo village (pari)	42, 653 727 3, 507 1, 420	22, 126 582 2, 822 1, 215	14, 269 <i>515</i> 2, 468 1, 119
Newkirk township. Lather village (part) Pencock township. Pinora township. Pleasunt Plains township	343 212 127 250 1, 220	427 <i>231</i> 105 204	381 211 115 251 671	Rome township. Seneca township. Tecumsch township. Tecumsch village. Woodstock township. Addison village (parl). Manitou Beach-Devils Lake	1,111 1,262 5,052 4,020 1,802 236	1,017 1,185 3,390 2,921 1,658 272	971 2, 943 2, 801 2, 456 1, 563 250	Manistee County Arcadia township Bear Lake township Bear Lake village	677 1,162	18, 450 691 1, 228 327	17, 409 717 1, 118 525
Baldwin village (parl) Sauble township Sweetwater township Webber township Baldwin village (part)	. 734 115 120 . 625 . 101	898 575 172 116 376 37 87	$ \begin{array}{r} 671 \\ 477 \\ 160 \\ 103 \\ 217 \\ 41 \\ 41 \\ \end{array} $	(uninc.) (part) Livingston County	166 26,725	20, 863	19, 274	Isear Lake bituge. Brown township. Cleon township. Dickson township. Filer township. Filer township. Manistee city. Manistee city. Manistee township. Foot Cake millage.	513 642 <i>\$55</i> 505 1,335	521 714 241 574 1, 251	562 786 266 401 1,127
Yates township	429 35,794	322 32, 116	41 206 28,348	Brighton city Brighton township Cohoetah township Conway township	1, 861 1, 645 1, 015 899	1, 353 927 976 965	$1,287 \\ 654 \\ 1,057 \\ 929$	I These These periodications	1 010	8, 694 1, 390 <i>412</i>	8, 078 1, 314 <i>302</i>
Almont township Almont village Arcadia township Burlington township Clifford village Burnside township Deerfield township Dryden township Dryden village	1, 227	1, 971 924 1, 106 1, 278 1, 152 <i>\$21</i> 1, 235 1, 016 1, 243 <i>A</i> /11	$1,772 \\ 844 \\ 983 \\ 1,114 \\ 1,040 \\ 295 \\ 1,263 \\ 914 \\ 1,103 \\ 885 $	Converse township	1,713 2,429 1,466	789 901 1,049 901 2,059 1,118 733 3,748	605 746 674 662 2,032 1,141 856 3,615	Maple Grove township Kaleva village ¹¹ Marilla township Norman township Onekama township. Onekama village. Pleasanton township. Springdale township. Stronach township.	779 346 322 447 833 435 487 204 382	877 370 399 708 <i>340</i> 451 258 315	877 344 313 687 <i>825</i> 480 218 267
Elba township. Goodland township. Hadley township. Imlay township. Imlay city illage. Lapeer city ¹¹ Lapeer township "	- 5, 140 1, 011 - 1, 021 - 3, 128 - 1, 654 - 6, 143 - 1, 313 - 2, 315	411 4,230 955 1,097 2,694 1,446 5,365 868 2,142	<i>383</i> 3, 143 842 1, 018 2, 505 <i>1, 495</i> 5, 008 753 1, 788	Hartland township. Howell township. Ioseo township. Marion township. Oceola township. Putnam township. Pinckney village Tyrone township. Unadilla township. Luce County.		728 663 1, 396 790	774 581 1, 315 785 928 433 823 861 6, 528	Marquette County Champion township Chocolay township Ely township Ewing township Forsyth township Humboldt township		622 9,491	44,076 034 636 407 249 2,307 558 9,238 1,051
Otter Lake village (part) ¹¹ Mayfield township ¹¹ Metamora township <i>Metamora village</i> North Branch township North Branch village	- 485 - 485 - 1, 275 - 1, 127 - 390 - 1, 826 - 852	664 515 1, 202 915 £81 1, 743 724 083	984 984 866 293 1, 591 658	Columbus township Lakefield township McMillan township Newberry willage Pentland township Mackinac County	615 4,426 <i>2,802</i> 2,770	2, 732 2, 295	433 586 3, 593 2, 465 1, 916	Michigamme township	- 455 - 6,472	780 513 6, 813 508 644	
Oregon township Rich township Leelanau County	8,647	983 921 8, 436	825 836 8, 206	Bois Blanc township Brevort township ¹⁹ Clark township	42 494 1,145	89 618 793	76 618 777	Republic (uninc.)	1,490 1,092 1,197 1,197 . 179 . 634	1,225 172 793	1,182 150
Bingham township. Centerville township. Cleveland township. Elmwood township. Empire township. <i>Empire village</i> . Olen Arbor township. Kasson township.	- 625 317 - 1, 184 - 525 - 251 - 355 - 611	564 733 365 787 591 <i>266</i> 389 606	571 789 422 526 589 <i>302</i> 418 626	Garfield township Hendricks township Hudson township Mackinne Island elty Marquette township Moran township Newton township	- 983 - 147 - 193 - 572 - 524 - 535 - 482	$1,182 \\ 334 \\ 290 \\ 508 \\ 723 \\ 534 \\ 529 \\ 520 \\ 52$	$ \begin{array}{c} 1,100\\ 458\\ 210\\ 566\\ 571\\ 539\\ 615\\ \end{array} $	Tilden township	217 431 256	967 353 491 438	898 461 638 287
Leelanau township Northport village Leland township Solon township	1,495 582 1,170 606	606 1, 529 <i>606</i> 1, 212 553	1, 500 577 1, 117	Portage township St. Ignace city St. Ignace township Macomb County	2, 946 561	604	702 2,109 442	Amherst township	887	833 417 1, 105 237	324 1, 105 281
Solon township Suttons Bay township Suttons Bay village	- 1, 196 - 485	1, 107 470	569 1, 079 <i>439</i> 49, 849	Armada township Armada village Bruce township	- 1,912	1,929	77, 146 1, 929 840 2, 146	Freesoil township	- 503 - 659 - 208 - 379	575 700 <i>230</i> 341	515 785 <i>£30</i> 357
Adrian city	18, 393 2, 600 3, 168 <i>2</i> , 365 1, 567	53, 110 14, 230 2, 728 2, 859 2, 144 1, 208	49,849 13,064 1,759 2,828 2,103 1,070	Bruce township. Romeo village (part). Center Line city. Chesterfield township. Anchor Bay Gardens (uninc.). Clinton township.	- 2,561 - 1,565 - 7,659 - 3,722 - 1,127 - 10,393	2, 197 <i>1, 412</i> 3, 198 2, 004	1, 164 2, 604 2, 352 4, 347	Ludington city Meade township Pere Marguette township	- 9, 506 - 86 - 1, 032	584 234 8, 701 79 777	283 198 8, 898 101 707
Cambridge township Onsted village ¹⁸ KENT.—For footnote, see	-' 486	414	1, 070 <i>375</i>	Fraser village (part) East Detroit city	- 817	8, 584	4, 347 170 5, 955	Riverton township	1, 032 1, 095 1, 142	1,131	1, 152

¹⁸ K ENT.—For footnote, see preceding page.
 ¹⁹ LAPER.—Parts of Lapeer city reverted to Lapeer and Mayfield townships in 1940 and 1941, respectively. Otter Lake village returned in 1940 in Lapeer County only.
 ¹⁹ MACMARC.—Brevort township returned in 1940 as Brevort.
 ²⁰ MACCMB.— Part of Lenox township annexed to New Haven village in 1948. Part of Richmond village reverted to Richmond township in 1942.
 ²⁰ MARNETE.—Part of Ishpeming township annexed to Ishpeming city in 1948.

- 	 1	<u> </u>			1950	1940	1930	County and minor civil division	1950	1940	1930
County and minor civil division	1950	1940	1930	County and minor civil division							<u></u>
Mason County-Con. Sheridan township	321 934 <i>247</i> 563 739 18, 968	433 1,019 <i>235</i> 483 804 16,902	422 971 <i>\$23</i> 466 725 15,738	Monroe County Ash township Carleton village Bedford township Temperance (uninc.). Berlin township Estral Beach village Durdee township.	75,666 3,345 1,039 7,918 1,062 3,559 188	58, 620 2, 679 864 5, 487 2, 692 78	52, 485 2, 433 837 4, 578 2, 259	Muskegon County-Con. Montague city	$\begin{array}{c} 1,\ 530\\ 574\\ 1,\ 063\\ 48,\ 429\\ 12,\ 757\\ 18,\ 828\\ 2,\ 424\\ 10,\ 921 \end{array}$	1,09939287247,6976,06716,0471,6945,613	887 1, 161 836 41, 390 10, 232 15, 584 1, 370 3, 156 1, 208
Mecosta County Aetna township Morley village (part)	815	753	686	Dundee village	3, 838 1, 975 4, 442	3, 489 1, 699 2, 871	2, 955 1, 364 2, 433	Ravenna township Ravenna village	1, 544 551	1, 408 <i>461</i>	1, 208 <i>343</i>
Austin township Big Rapids city ²³ Big Rapids township ²³	$\begin{array}{r} 264\\ 466\\ 6,736\\ 698\\ 522\\ 667\\ 793 \end{array}$	454 4, 987 607 541 673 800	201 421 4, 671 509 510 638 819	Columbus Grove (uninc.) Exctor township Maybee village Frenchtown township Detroit Beach-Woodland Beach	1,013 2,100 428 6,966 1,966	1, 785 <i>390</i> 3, 757	1, 579 <i>346</i> 2, 560	Roosevelt Park city ²⁴ Sullivan township Whitehall city ²⁴ Whitehall township ²⁴ White River township	1, 254 1, 020 1, 819 251 492	660 1, 407 1, 534 389	542 1, 394 1, 472 308
Collax township Deerfield township Morley village (parl) Fork township Barryton village	149 1, 092 445	130 986 342	121 908 381	(unine.)	2, 057 2, 450 1, 591	1,971 1,718 1,278	1, 735 1, 627 1, 119	Newaygo County Ashland township	1, 784	19, 286 1, 499 552	17,029 1,329 485
Grant township Green township Hinton township Martiny township Merest township.	437 1, 034 775 489 932	489 920 818 541 713 182	431 883 784 482 671 <i>160</i>	laa township Lan Salle township London township Milan township Milan village (part) Monroe city Monroe city Patterson Gardens (uninc.)	2, 261 695 21, 467 5, 856 1, 548	1, 273 2, 092 673 18, 478 3, 713	2, 048 620 18, 110 2, 876	Grant village Barton township Beavet township Big Prairie township Bridgeton township Brooks township Newaygo village (part)	961	458 395 451 559 1, 148 758	421 373 916 430 1, 018 742
Stanwood village Millbrook township Morton township Mecosta village	776	844 698 254 682	858 662 262 602	Raisinville township	2, 225	1,990 2,311 789	1,840 2,128 705	Dayton township	1, 523	512 1, 284 966	515 1, 076 779
Sheridan township	1, 404	1, 396	1, 203 23, 652	Petersburg village	1	2, 314	2, 205 27, 471	Denver township Hesperia village (part) Ensley township Everett township	- <i>330</i> 883	262 992 538	223 829 388
Menominee County Cedarville township Daggett township Daggett village. Faithorn township	245 885 341 233	24, 883 923 283 339 336	343 954 <i>291</i> 321 284	Belvidere township Bloomer township Carson City village Bushnell township	1,093 2,152 1,168 932	1,076 2,096 1,112 928 8	969 1,945 972 890 11	Everett township Fremont city	- 1, 598 - 520 - 294	2, 520 1, 462 544 391 1, 091 224	2, 157 1, 395 486 346 792 229
Gourley township Harris township Holmes township. Ingaliston township. Lake township. Mellen township.	878	1, 465 627 948 738 865	1, 344 581 746 571 753	Cato township Lakeview village Crystal township Day township MeBride village	- 1, 756 - 1, 359 - 1, 120 - <i>223</i>	1	1, 621 850 1, 234 1, 212 204 831	Lilley township. Lincoln township. Merrill township. Norwich township. Sheridan township. Sherman township. Troy township. Wilcox township. Wilcox township.	- 335 425 - 301 - 142 - 281	220 449 241 172 306	150 384 131 168 280 1,209
Menominee eity Menominee township Meyer township Nadeau township Spalding township Powers village Stephenson township	1,009 1,572 1,634	1,555 <i>25</i> 8	10, 320 1, 534 1, 561 1, 525 1, 406 <i>360</i> 1, 409	Evergreen township Sheridan village (part) Fairplain township Sheridan village (part)	1, 024 1, 131 550 862 840	826 1, 183 <i>359</i> 877 14 876	784 1,079 <i>384</i> 930 <i>13</i> 760	Sheridan township Sherman township Troy township Wlicox township White Cloud village Onkland County	1,759 855 108 1,395 977 396,001	1, 379 717 120 1, 192 <i>811</i> 254, 068	623 130 961 <i>615</i>
Stephenson village	791	612	447 19, 150	Greenville city.		i 1,896	1,907			1, 015 276	280
Midland County Edenville township Geneva township Greendale township Homer township Hope township Ingersoll township	$ \begin{array}{cccccccccccccccccccccccccccccccccccc$	$\begin{array}{c} 722 \\ 519 \\ 613 \\ 850 \\ 1,467 \\ 2 \\ 674 \\ 1,551 \end{array}$	667 390 620 536 754 607 1, 161	Maple Valley township	1, 213 1, 180 1, 180 161 1, 23 1, 23 1, 23 1, 23 1, 23 1, 23 1, 23 1, 23 1, 21 1, 180 1, 190 1,		873 802 144 1724 1, 182 872	Rochester vittage Berkley city Birmingham city ³⁸ Bloomfield township ²⁸ Bloomfield Hills city Brandon township		$\begin{array}{c c} 3,759\\ 6,400\\ 11,190\\ 1,771\\ 1,281\\ 1,621\end{array}$	3,554 5,571 9,539 10,388 1,127 1,347 2 553
Jasper township Jerome township Larkin township	738 1,628	5 770	704 507 843	Sidney township	1, 11 17	8 08 3 16	5 1, 031	Commerce township		1 2, 95' 5	7 1, 789
Lee township Lincoln township Midland city Midland township Bullock Creek (uninc.)		$ \begin{array}{c ccccccccccccccccccccccccccccccccccc$	35 8.03 1,20	Montmorency County	4,12	2 78 5 3,84	3 781 0 2,814	Walled Lake (uninc.) (Durt). Farmington city 25 4 Farmington township 26 Ferndale city 25 4 Groveland township	11, 22 11, 22 29, 67 98	$egin{array}{cccc} 5 & 1,51 \ 5,69 \ 5 & 22,52 \ 1 & 93 \end{array}$	$\begin{array}{c ccccccccccccccccccccccccccccccccccc$
Mills township Mount Haley township Porter township Warren township	85	3 732 4 1,054	61 66	3 Avery township 0 Briley township 5 Hillman township	88	8 85	$ \begin{array}{c cccccccccccccccccccccccccccccccccc$	1 4 Highland township 9 White Lake-Seven Harbor	2,94	4 1,72	6 1, 206
Missaukee County				 Montmorency township 		$51 18 \\ 11 50$	7 9	3 (uninc.) (part) 7 Holly township	4,03	0 3,37 3 <i>2,3</i> 4	9 3, 170 3 2, 252 5 655
Aetna township Bloomfield township Butterfield township Caldwell township Clani Union township Enterprise township	24 30 51 78	4 279 2 375 6 560 50 846	$egin{array}{ccc} 23 \\ 5 & 29 \\ 3 & 37 \\ 3 & 80 \\ 2 & 13 \end{array}$	Must township 6 Vienna township 7 Muskegon County 1 Dina Laka township	2 121, 5	10 30 45 94,50 21 18	08 28 01 84,63 39 11	Independence townsnip 0 Clarkston village Lyon township 2 Milford township	⁴ , <u>7</u> 2 1, 64	0 2,28 2 61 7 1,32 39 2,51	0 1,803 5 <i>639</i>
Forest township Holland township Lake City Lake township	37	72 378 39 173 19 693	8 20 8 21 8 61	Casnovia township Casnovia village (parl) Cedar Creek township	7	$egin{array}{cccccccccccccccccccccccccccccccccccc$	$11 38 \\ 33 1,08$	Novi township Northville village (part)	4, 0	59 1. 75 43 9	12 87 66 792
McBain city Norwich township Pioneer township Reeder township Richland township Riverside township West Branch township	3 2 5 8	$\begin{array}{c ccccccccccccccccccccccccccccccccccc$	3 2	19 Fruitland township	4,4	$\begin{array}{c ccccccccccccccccccccccccccccccccccc$	$\begin{array}{c ccccccccccccccccccccccccccccccccccc$	Orion township	5, 2 7, 1 2, 3 .)1, 0 .)4, 1	$\begin{array}{c ccccccccccccccccccccccccccccccccccc$	69 1,079 33 2,742 33 <i>1,369</i>

¹³ MECOSTA.—Part of Big Rapids city reverted to Big Rapids township in 1940. ¹⁴ MUSREGON.—Parts of Muskegon township annexed to Muskegon eity in 1942 and 1943. Roosevelt Park city incorporated from part of Norton township in 1946. Whitehall ¹⁵ MUSREGON.—Parts of Muskegon township annexed to Muskegon eity in 1942 and 1943. Roosevelt Park city incorporated from part of Norton township in 1948, part of Fern-¹⁶ MUSREGON.—Parts of Muskegon township annexed to Muskegon eity in 1949 and 1943. Roosevelt Park city incorporated from part of Norton township in 1948, part of Fern-¹⁶ OAKLAND.—Annexations: parts of Bioomfield and Troy townships to Birmingham eity in 1940, parts of Oak Park city to Ferndale eity in 1948, part of Royal Oak township to Ferndale ¹⁶ CartaND.—Annexations: parts of Bioomfield and Troy townships to Ferndale eity in 1940, parts of Oak Park city to Ferndale eity in 1948, part of Oak Park city to Royal Oak township in 1940. ¹⁶ OAKLAND.—Annexations: parts of Bioomfield township in 1944. Roversions: part of Pleasant Ridge eity in 1948, part of Oak Park city to Royal Oak township in 1944. ¹⁶ Roversions: part of Pleasant Ridge incorporated as a city and made independent of Royal Oak township in 1941. Clawson village incorporated as a city and made independent of Royal Oak township in 1945. Sylvan Hazel Park city incorporated from part of Royal Oak township in 1941. Oak Park village incorporated as a city and made independent of Royal Oak township in 1945. Sylvan Lake village incorporated as a city and made independent of Waterford and West Bloomfield townships in 1947.

22 - 19

MICHIGAN

Table 6 .- POPULATION OF COUNTIES BY MINOR CIVIL DIVISIONS: 1930 TO 1950-Con.

County and minor civil division	1950	1940	1930	County and minor civil division	1950	1940	1930	County and minor civil division	1950	1940	1930
Oakland County-Con.				Osceola County-Con.				Roscommon County	5, 916	3, 668	2, 055
Pleasant Ridge city 25	73,681	3, 391 68, 626 3, 581	2, 885 64, 928	Highland township	810 634	937	841 739	Au Sable township 30	77		
Pontiac township	. 6, 292	3, 581 116	2, 696	Le Roy village Lincoln township	245 860	274 658	270	Backus township Denton township		66 461	15 165
Rose township	1, 105	25, 087	661 22, 904	li Marlon Lownshin	1.417	1,334 710	1,092	Gerrish township	610	421 832	259 460
Royal Oak township 25	20,966	24, 958	26, 277	Marion village Middle Branch township	472	430	389	Higgins township Roscommon village	1,150) 619	418
Lake Angelus village (part). Rose township. Royal Oak city ¹⁰ Royal Oak township ¹⁰ Southfield township. South Lyon city. Springfield township.	18,499	1,017	3, 174 844	Orient township Osceola township	426 509	513 591	488	Lake township Lyon township Markey township	270 354	161 102	48
Springfield township	1,825	1, 273	923	Reed City	2, 241	1,845	1,792)	250	125
Sylvan Lake city ²⁸ Troy township ²⁸ Waterford township ²⁸ Lake Angelus village (part) Wort Bloom Beit town to 19	1,165	1, 041 8, 505	799	Richmond township Hersey village (part) 28	1,197	865	2,677	Nester township Richfield township ³⁰ Roscommon township	133 348	160 232	83 281
Waterford township 23 Lake Angelus village (part)	24,316	12, 396	8, 239	Rose Lake township Sherman township	323	362 690	357 734	Roscommon township	1,404	983	528
West Bloomfield township 25 Orchard Lake village	9,410	6, 579 195	4, 202 178	Sylvan township	461	492	396	Saginaw County	153, 515	130, 468	120,717
White Lake township	4, 182	1, 643	1, 114	Oscoda County	3, 134	2, 543	1, 728	Albee township		1,063	912
Orbow (uninc.) White Lake-Seven Harbors	1,722			Big Creek township	978	778	425	Birch Run township Blumfield township	2,503	2,048	1,814
(uninc.) (part)	399			Clinton township Comins township	299 946	258 827 307	231 639	Brady township	[I, 358	1,358 1,300	1,145
Oceana County	16, 105	14,812	13,805	Elmer township. Greenwood township.	302 133	307 64	232 55	Oakley village Brant township Bridgeport township	933 973	270 1,074	218 1,035 2,212
Benona township Claybanks township	692 544	748 551	764	Mentor township	476	309	146	Bridgeport township Buena Vista township	5, 555 6, 938	3, 315 4, 556	2,212
Colfax township Crystal township	292 451	282 557	508 258 506	Oisego County	6, 435	5,827	5, 554	Buena Vista township Carrollton township Chapin township	3,943	3, 239	3, 609 640
Elbridge township Ferry township	928	1 824	897	Bagley township Charlton township	724	376	284				
Golden township	1 794	755	627 716	II Griester township	302	549 344	405	Chesaning township Chesaning village	2.264	2,939	2,744
Grant township New Era village (pari) 26	867 40 490	829	772	Corwith township Vanderbilt village	766 410	344 754 405 319	738	Frankenmuth township	2,563	2,380	2,215
Greenwood township	. 490	402	364	Dottor township	1 <u>Å</u> 00	319 505	450 266 397	Fremont township	1.049	1,114	1, 121
Hart city ²⁸	2,172	1,922 3,080	1, 690 2, 802	Elmira township. Gaylord eity. Hayes township. Livingston township.	2,271	2,055 189	1,627	James township Jonesfield township	1,619	830 1, 421	1,350
Walkerville rillage	708	698 250	1 636	Livingston township	145 713	612	673 591	Merrill village Kochville township	1,047	711 898	616 765
Newfield township Hesperia village (part)	1,155	911	250 780 244 201	Otsego Lake township	205	124	146	Lakefield township	642	680	700
Otto township Pentwater township	430 235	275 199	244 201	Ottawa County		59,660	54, 858	Maple Grove township	1, 550	1, 387	1, 330
Pentwater village	1,251 1,097	913 820	821 778	Allendale township	1,663	1,377	1, 325	Marion township Richland township	533 2,006	576 1,812	507
Shelby township 26	2,848	2,635	2, 409	Chester township	1,849	1,709	1,590	Richland township. Saginaw eity. Saginaw township. St. Charles township. St. Charles village. Spaulding township.	92, 918 5, 878	82, 794 3, 254	80,715 2,222 2,711
Shelby township ²⁴ New Era village (part) ²⁶ Shelby village ²⁶ Weare township	201	1,367	1,152	Georgetown township	1,763	1,412 3,429	1, 243 2, 898	St. Charles township	2,869	2,633	2 711
Weare township	663	697	744	Hudsonville village	1,101	837	645 8,345	Spaulding township	2, 026	1, 513	667
Ogemaw County.	9, 345	8, 720	6, 595	Allendale township Blendon township Chester township Crockery township Georgetown township Hudsonville village. Grand Haven city. Grand Haven township Bolland city.	1,997	1,185	1,049	Swan Oreek township Taymouth township	1 200	728 1,731	079 1,555
Churchill township	$644 \\ 352$	594 365	459	Holland township	7,674	4, 913	14.346	Thomas township	2,867	2,052	1, 421
Cumming township Edwards township Foster township	573 71	597	316 504	Holland township Beechwood-Oaklawn (uninc.) (part)		· .	4,078	Thomas township Tittabawassee township Zilwaukee township	2,378	1,883 1,220	1,548
Goodar township	208	46 272	20 225	Virginia Park (uninc.) (part) Jamestown township	1,450 925					1,000	1,000
Hill township Horton township	537 414	522 292	414 224		2,049 1,460	1,928 1,304	1,848 1,261	St. Clair County	·	76, 222	67,563
Klacking township Logan township Mills township	305 410	281 450	287 291	Park township Beechwood-Oaklawn (uninc.)	3, 412	1,974	1,470	Berlin township Brockway township Burtchville township	1, 291 934	1,209	1,276 879
	305	223	125	(part) Virginia Park (uninc.) (part)	117 1,822			+ Ligeno tournabin	1 200	669 1,505	404
Ogemaw township Richland township	469 717	336 816	276 690	Polkton township	3,130	2,655	{ }	China township Clay township Algonac village	1,361	1,277	1,470
Richland township. Prescott rillage ²¹ Rose City	281 446	355	338	Port Sholdon township	1,371	<i>1,083</i> 416	2,511 1,004	Algonac village	2,639	3,440 1,9 31	1,021 2,852 1,730
	541 2,098	657 1,962	538	Spring Tales township	1,281	1,041	372 816	Clyde township Columbus township	1,265 1,328	870 1,261	614
West Branch elty West Branch township	1,255	952	¹ , 164 724	Spring Lake village	5, 524 1, 824	3,392 1, <i>329</i>	2,827 1,271	Cottrellville township	1, 458	1,125	782
Onionagon County	10, 282	11, 359	11, 114	Spring Lake township Spring Lake village Ferryshurg (uninc.) Tallmadge township Wright township Zeeland eity	1, 824 1, 454 2, 240 2, 139 3, 075 2, 194	1,728	1, 425	East China township Emmett township	915	602 981	465 731
Bergland township Bohemia township	690	503	768	Zeeland city Zeeland township	2, 139	1,653 3,007	1, 425 1, 537 2, 850 1, 815	Emmett village	929 \$30	229	199
Organiand township	$226 \\ 244$	290 319	301 346			1,879	1,815	Fort Gratiot township. Grant township	3, 479 738	1,620 695	1,007 650
Haight township	$1,639 \\ 247$	1,855 281	1,788 301	Presque Isle County		12,250	11, 330	Greenwood township Ira township	$932 \\ 1,675$	876 1, 211	720 1, 124 940
Haight township Interior township McMillan township Matchwood township	953 872	1,098	1,137	Allis township	716	717	495	Ira township Kenockee township Kimball township	$1,178 \\ 4,950$	1, 115 3, 107	946 1, 723
Matchwood township	209	217	310	Allis township Bearinger township Belknap township Bismarek township Case township.	26 897	27 915	147 741	Kimball township Sparlingville (uninc.)	1,393		
Ontonagon township	3, 500 2, 307	3,729	3,012	Distillarck township Case township Millersburg village	293 639	312	290 587	Lynn township	773	769	$704 \\ 3,462$
Ontonagon township Ontonagon village Rockland township Stannard township	503	2,290	1,937 767		<i>281</i> 294	690 . <i>306</i> . 343	297 380	Marysville city	4, 270 2, 534	3,633 1,777	3, 462 1, 405 1, 742
Osceola County		1,396	1,395	Motz township Moltke township North Allis township	450 370	554	552	Marine Oity Marysville city Mussey township Capac village New Baltimore city (part) Port Huron city	2,059 1,104 237	1, 918 <i>920</i>	1,742 837
Burdell townshit	13, 797	13, 309	12,806		415	554 402 418	363 229		35.725	55 32,759	40
Tustin township Cedar township Evart city Bartwick township	698 <i>229</i>	747 232	762 253	Ocqueoc township	395	512	281	Port Huron township South Park (uninc.)	5, 875 <i>2, 391</i>	3, 440	31, 361 2, 709
Evart city	158 1, 578	$203 \\ 1,335$	179 1,301	Onaway city Posen township	1,421 1,099	1, 449 1, 198 <i>259</i>	1,492 1,235		1,398	1 970	1 054
Evart township Hartwick township	544 374	503 481	875	Presque Isle township	274 207 303	153	219 77	Riley township Memphis village (part)	\$15	1,379	1, 257 £45 3, 389
Hersey township Hersey village (part) 25	521 95	615 202	442 701	Rogers City 29 Rogers township 29	303 3, 873	380 3,072	400 3, 278	St Cloir township	4,098 1,798 1,439	8, 471 1, 452 1, 474	3,389 1,088 1,325
²³ OAKLAND For footnote, s		t 303 i ding neg	<i>279</i>	Rogers township 29	598	4, 180	4,061	Wales township Yale city	1,439 1,641	1,474 1,489	$1,325 \\ 1,345$

Herey putage (part) 18 ______ 1 00 ' 2.02 ' 2.05 ' 2.05 '' LUGETS CONTINUE ______ 1 00 '' 2.02 '' 2.05 '' LUGETS CONTINUE ______ 1 00 '' 2.02 '' 2.05 ''' 2.05 ''' 2.05 ''' 2.05 '' 2.05

Table 6 .- POPULATION OF COUNTIES BY MINOR CIVIL DIVISIONS: 1930 TO 1950-Con.

County and minor civil division	1950	1940	1930	County and minor civil division	1950	1940	1930	County and minor civil division	1950	1940	1930
St. Joseph County	35,071	31, 749	30, 618	Shiawassee County	45, 967	41, 207	39, 517	Van Buren County-Con.			
Burr Oak township Burr Oak village Colon township Colon village Constantine township Constantine village Constantine village Fablus township Flowen River township Flowenfield township	1, 783 814 1, 906 1, 000 2, 311 1, 514 900 820 820 821 702	1, 535 706 1, 765 896 2, 178 1, 884 806 742 671 680	1, 416 680 1, 569 781 1, 989 1, 259 747 591 689 712	Antrim township Bennington township. Burns township. Caledonia township ³² Corunna city ³² Durand city. Fairfield township. Hazelton township. New Lothrop village ³²	807 1, 241 1, 317 439 2, 557 2, 358 3, 194 761 1, 614 459	801 1, 146 1, 347 <i>469</i> 1, 870 2, 017 3, 127 733 1, 528	726 1,070 1,241 <i>\$87</i> 1,660 1,936 3,081 739 1,487	Covert township	1, 799 679	1, 677 2, 565 <i>1, 599</i> 1, 433 861 3, 040 <i>1, 694</i> 1, 119 1, 743 <i>679</i>	1,402 2,618 1,582 1,311 793 2,625 1,484 946 1,493 670
Leonidas township Lockport township Centreville ullage (part) Mendon township Mendon village Mottville township Nottawa township Centreville uillage (part) Park township Blerman township	917 1,064 57 1,557 844 660 1,860 889	874 868 19 1, 385 667 484 1, 664 793 933 965	880 835 1, 372 <i>692</i> 475 1, 639 <i>820</i> 893 741	Middlebury township. Now Haven township. Owosso city. Perry township. Morrice village. Perry village. Rush township. Laingsburg village.	817 1, 231 15, 948 1, 776 2, 775 <i>501</i> <i>1, 203</i> 1, 180	808 1, 244 14, 424 1, 400 2, 296 <i>452</i> 879 1, 096 1, 544 896	768 1, 233 14, 496 1, 357 1, 985 <i>\$70</i> <i>835</i> 1, 132 1, 324 767	Paw Paw township ³⁴ Paw Paw village (part) ³⁴ Pine Grove township Gobles village (part) Porter township South Haven eity South Haven township Waverly township Washtenaw County	3, 726 2, 358 1, 593 313 845 5, 629 1, 885 914 134, 606	3,069 1,910 1,340 508 780 4,745 1,450 834 80,810	2,913 1,684 1,244 <i>258</i> 843 4,804 1,347 875 65,530
Sturgis city ³¹ Sturgis township ³¹ Three Rivers city White Pigeon township White Pigeon village	7,786 718 6,785 2,064	7, 214 643 6, 710 1, 632 <i>1, 017</i>	6, 950 582 6, 863 1, 675 <i>966</i>	Shiawassee township ³³ Bancroft village ³² Venice township Vernon township Vernon village Woodhull township	1,797 615 1,435 2,466 678	1,676 581 1,328 1 .35 507 887	1, 471 <i>489</i> 1, 358 4, 909 <i>496</i> 625	Ann Arbor city ³³ Ann Arbor township ³³ Packard Homesides (uninc.) (part) Augusta township Bridgewater township Dexter township	15 2, 778 939	29, 815 2, 414 1, 996 884 564	26, 944 1, 707 1, 671 904 514
Sanilac County	30,837	30, 114	27, 751	Tuscola County	38, 258	35, 694	32, 934	Dexter township East Ann Arbor city ³³ Freedom township	. 890	753	758
Argyla township	- 748 928 126 878 793 1,775 752 1,105 124	838 900 1, 381 890 1, 148 <i>156</i>	$\begin{array}{c} 903\\ 751\\ 939\\ 100\\ 785\\ 852\\ 1,470\\ 899\\ 1,122\\ 74\\ 1,164\end{array}$	Akron township. Akron village (parl). Almet township. Arbela township. Unionville village. Dayton township. Denmark township. Reese village. Eikland township. Cass City village.	1,573 1,235 1,562 5 <i>S1</i> 862 2,042 6 <i>S2</i> 2,606	$\begin{array}{c} 1,859\\ 286\\ 1,231\\ 1,206\\ 1,633\\ 500\\ 897\\ 1,993\\ 569\\ 2,242\\ 1,562\\ \end{array}$	1, 906 <i>322</i> 1, 154 1, 078 1, 731 <i>478</i> 911 1, 881 <i>490</i> 2, 111 <i>1, 261</i>	Lima township. Chelsea village (parl). Lodi township. Manchester township. Manchester village. Northfield township 33. Patkard Homesites (uninc.) (part). Salem township.	1, 101 750 2, 295 1, 388 2, 848 5, 369	926 172 898 722 1,810 1,100 1,707 3,198 1,213	974 160 1,064 449 1,660 1,037 1,090 2,294 1,067
Peck village Peck village Elmer township Evergreen township Flynn township Fremont township Greenleaf township Lamotte township Lexington township Lexington village	- 471 - 785 - 788 - 796 - 556 - 709 - 654 - 771 - 1,761	381 863 924 775 614 765 707 971 1, 292	972 741 750 691 462 738 657 787 1,382	Ellington township Ellinwood township. Gagetown village Akron village (part) Fairgrove township. Frairgrove village Fromont township. Magville village. Gilford township. Indianfields township. Caro village.	- 401 - 1,748 - 155 - 570 - 1,842 - 888 - 1,070 - 6,407	805 1, 337 <i>564</i> 1, 600 <i>127</i> <i>481</i> 1, 691 <i>756</i> 1, 180 5, 236 <i>5</i> , 070	698 1, 348 568 1, 618 <i>119</i> 437 1, 544 654 1, 130 4, 322 2, 554	Saline city Saline township Dezter village ³⁵ Sharon township. Superior township. Willow Run (uninc.) (parl). Sylvan township.	1,533 923 4,511 1,307 670 7,181 5,531 3,378 2,407 975		1,009 1,649 2,457 894 630 988 2,794 <i>2,794</i> <i>2,794</i> <i>87</i>
Maple Valley township Marion township. Deckerville village. Marletto township. Minden township. Minden township. Sandusky city. Sandusky city. Port Sanilae township.	$\begin{array}{c ccccccccccccccccccccccccccccccccccc$	$\begin{array}{c c c c c c c c c c c c c c c c c c c $	1, 330 529 2, 085 990 731 277 984 2 1, 305 937	Juniata township Kingston township Koyiton township. Koyiton township. Kingston village (part) Millington township. Millington village Novesta township. Tuscola township.	- 974 - 1,096 - 500 - 768 - 2,228 - 2,228 - 1,043	251 799 63 1,808 813 1,076	868 1, 115 258 772 73 1, 507 678 1, 005 1, 183 1, 816	Ypsilanti township Eastlawn (uninc.) Willow Run (uninc.) (part) Wayne County	2,078 18,302 14,630 4,127 5,834 2,435,23	1, 667 12, 121 4, 153 	1, 327 10, 143 2, 618 3 1,888,946 758 4, 051
Speaker township. Meivin village. Washington township. Applegate village Carsonville village (part) Watertown township. Whentland township. Worth township.	999 20. 1,31 24 56 54	9 928 4 155 5 1,320 4 25 1 33 9 92 0 63	97(9 168 1,251 1,5511 1,551 1	Vassar township ³³ Watertown township Wells township Wisner township Van Buren County Almena township Anmere township ³⁴	833 39, 18 1, 01 2, 97	1, 138 864 703 4 35, 111 4 949 3 2, 571	1, 039 760 620 32, 637 781 2, 565	Flat Rock willage Rockwood village Canton township Dearborn city Dearborn township Inkster village (part) Detroit city Ecorse city ³	1,931 1,044 3,761 94,994 25,80	1,467 1,147 2,111 63,584 7 11,087	1, 231 953 1, 583 1, 583 1, 583 1, 50, 358 7, 3, 738 5, 2, 393 52, 1,508,062 9, 12, 716 1, 18, 020
Schoolcraft County	9, 14	8 9,52	4 8, 45	- II Arlington township	1, 38	1, 339	1, 278	Garden City		2 4,09 8 85	6 2,08 8 7
Doyle township Germfask township Hiawatha township Inwood township Manistique city Manistique cownship Mueller township Seney township Thompson township	64 67 5,08 58 42 28	3 79 4 58 2 68 6 5,39 7 52 12 32 12 32 12 26	$ \begin{array}{c cccccccccccccccccccccccccccccccc$	Bañgor village (part) Bangor township Bangor village (part) Bloomingdale township Bloomingdale village Gobies village (part) Gobies village (part) Bloomingdale township Bloomingdale village Bloomingda	$ \begin{array}{cccccccccccccccccccccccccccccccccccc$	0 238 2 2, 268 4 1, 171 6 1, 957 5 553 9 808 2 1, 371	2, 12- 1, 05 1, 50 38 26 1, 17 16	4 Grosse Ile township Grosse Pointe city. 3 Grosse Pointe township ³⁴ 4 Grosse Pointe Park village. 5 Grosse Pointe Shores village. 4 Grosse Pointe Woods village.	3, 95 6, 28 24, 47 13, 07 1, 01 10, 38 9, 41	6 2,200 3 6,17 0 23,44 5 12,04 4 77 1 2,80 0 7,21	6 1,47; 9 5,17; 5 21,42; 6 11,17; 7 58; 5 96; 7 3,53

17 nompson township ______ 2061 3591 244 || Breedsville village ______ 359 1 264 ' 167 || Grosse Found Farms city ~_____ 9, 369 1, 247 9, 368 31 ST. JOSEPH. —Parts of Sturgis township annexed to Sturgis city in 1946.
as Stila WASSEE. —Parts of Corunna city reverted to Caledonia township since 1940. New Lothrop village incorporated in 1947. Parts of Bancroft village reverted to Shiawassee township since 1940.
as Utia WASSEE. —Parts of Corunna city reverted to Caledonia township since 1940. New Lothrop village incorporated in 1940 as Indian Fields.
as USSCOLA.—Vassar village incorporated as a city and made independent of Vassar township in 1946. Indianfields township raturned in 1940 as Indian Fields.
as VAN BUREN.—Parts of Ann Arbor and Fittsfield townships annexed to Ann Arbor city in 1940, 1946, 1947, 1948, and 1949 and in 1947, respectively. East Ann Arbor city in 1940. Dexter village returned in 1940 as in Scio and Webster townships. Parts of Yark township annexed to Belleville city in 1946.
as WAYNE.—Belleville village incorporated as a city and made independent of Van Buren township in 1946; parts of Van Buren township annexed to Belleville city in 1941 and 1943. Ecorse village incorporated as a city and made independent of Ecorse township in 1942. Grosse Pointe Farms village incorporated as a city and made independent of Ecorse township in 1942. Grosse Pointe Farms village incorporated as a city and made independent of Grosse Pointe Farms village incorporated as a city and made independent of Grosse Pointe Farms village incorporated as a city and made independent of Ecorse township in 1942. Grosse Pointe Farms village incorporated as a city and made independent of Grosse Pointe Farms village incorporated as a city and made independent of Grosse Pointe Farms village incorporated as a city and made independent of Grosse Pointe Farms village incorporated as a city and made independent of Grosse Pointe Farms village incorporated as a city and made independ

MICHIGAN

Table 6.-POPULATION OF COUNTIES BY MINOR CIVIL DIVISIONS: 1930 TO 1950-Con.

County and minor civil division	1950	1940	1930	County and minor civil division	1950	1940	1930	County and minor civil division	1950	1940	1930
Wayne County—Con. Hamtramek city	40, 393 5, 558 29, 310 17, 534 9, 483 7, 849 1, 432 6, 222	50 810	56, 268 52, 959 2, 532 12, 336 3, 192 4, 053 4, 835 748 4, 022 17, 357	Wayne County—Con. Redford township River Rouge ety Romulus township Sumpter township Taylor township Yan Buren township ³⁸ Wyandotte eity Wexford County	20, 549 12, 311 3, 363 18, 848 5, 705 36, 846	6, 867 17, 008 6, 880 2, 228 8, 862 4, 525 30, 618 17, 976	3, 834 17, 314 2, 979 1, 640 2, 102 2, 666 28, 368 16, 827	Wexford County—Con. Clam Lake township Odfax township Greenwood township Hanover township Buckley village Haring township Henderson township Liberty township Manton city Selma township	459 205 323 <i>194</i> 935 99 320	750 511 254 377 <i>217</i> 629 110 285 1,006 468	670 538 105 372 239 551 115 243 1,008 285
Inkster village (parl) Wayne village Northville township Northville village (part) Northville village (part) Plymouth city Plymouth township	11,156 9,409 7,165 2,981 6,637	4,009 4,223 6,112 2,920 5,360 2,270	2,047 3,423 5,135 2,479 4,484 6,038	Antioch township Boon township Harrietta village (part) Cadillac city Cedar Creek township Cherry Grove township	475 125 10, 425 455	402 037 <i>191</i> 9, 855 498 382	478 505 <i>129</i> 9, 570 436 268	Slagle township <i>Harrietta village (part)</i> South Branch township Springville township <i>Mesick village</i> Wexford township	27 173 673	315 17 238 693 527 506	336 20 105 590 303 474

³⁶ WAYNE.-For footnote, see preceding page.

Table 7.—POPULATION OF ALL INCORPORATED PLACES AND OF UNINCORPORATED PLACES OF 1,000 OR MORE: 1950 AND 1940

"Unine," designates an unincorporated place. Figures for 1940 not available for unincorporated places and places incorporated since April 1, 1940. Asterisk (*) denotes an incor-porated place under 2,600 located in an urbanized area. Specific unincorporated places inside urbanized areas not separately identified and therefore not listed in this table. For 1930 population of incorporated places, see table 6]

						ſ					
City, village, or unin- corporated place	County	1950	1940	City, village, or unin- corporated place	County	1950	1940	City, village, or unin- corporated place	County	1950	1940
Addison Adrian Ahmeck Akron Alanson	Lenawee Lenawee Kewcenaw Tuscola Emmet	488 18, 393 360 431 319	465 14, 230 475 413 330	Brighton Britton Bronson Brookline (uninc.) Brooklyn	Livingston Lenawce Branch Jackson Jackson	1, 861 517 2, 106 1, 504 862	1, 353 409 1, 871 749	Crystal Falls Custer. Daggett. Dansville. Davison	Iron Mason Menominee Ingham Genesee	2, 316 260 341 433 1, 745	2, 641 237 283 351 1, 397
Albion Algonac Allegan Allen Park Alma	Calhoun St. Clair Allegan Wayne Gratiot	10, 406 2, 639 4, 801 12, 329 8, 341	8, 345 1, 931 4, 526 3, 487 7, 202	Brown City Buchanan Buckley Bullock Creek (uninc.) Burlington	Sanilac Berrien Wexford Midland Calhoun	878 5, 224 194 1, 894 329	838 4, 056 217 207	Dearborn Decatur Deckerville Decfield De Tour ¹	Wayne Van Buren Sanilae Lenawee Chippewa	94, 994 1, 664 719 725 611	63, 584 1, 599 647 569 595
Almont Alpena Alpha Anchor Bay Gardens (uninc.).	Lapeer Alpena Iron Macomb	1, 035 13, 135 378 1, 127	924 12, 808 497	Burr Oak Byron Cadillae Caledonia Caledonia	St. Joseph Shiawassee Wexford Kent Houghton	814 439 10, 425 619 1, 256	706 469 9, 855 467 1, 460	Detroit Detroit Beach-Woodland Beach (unine.), De Witt Dexter	Wayne Monroe Clinton Washtenaw	1,849,568 1, 966 824 1, 307	1,623,452 651 1, 087
Ann Arbor Applegate Armada Ashley Athens	Washtenaw Sanilac Macomb Gratiot Calhoun	48, 251 244 961 449 768	29, 815 231 865 466 658	Camden Capac Carleton Caro Carson City	Hillsdale St. Clair Monroe Tuscola Montcalm	380 1, 104 1, 039 3, 464 1, 168	385 920 864 3, 070 1, 112	Dimondale Douglas Dowagiao Dryden Dundeo	Eaton Allegan Cass Lapeer Monroe	774 447 6, 542 476 1, 975	644 421 5, 007 411 1, 609
Auburn Au Gres Augusta Austin Lake (unine.) Bad Axe	Bay Arenac Kalamazoo Kalamazoo Huron	869 442 898 2, 032 2, 973	317 785 2, 624	Carsonville Caseville Casnovia Caspian	Sanilac Huron {Kent Muskegon Iron	$\begin{array}{c} 487 \\ 482 \\ 312 \\ 1,608 \end{array}$	433 451 289 1, 797	Durand Eagle East Ann Arbor East Detroit East Grand Rapids	Shiawassee Clinton Washtenaw Macomb Kent	$3, 194 \\ 145 \\ 1, 826 \\ 21, 461 \\ 6, 403$	3, 127 147 8, 584 4, 899
Baldwin Bancroft Bangor Baraga Baroda	Baraga Berrien	835 615 1, 694 942 344	$\begin{array}{r} 612 \\ 581 \\ 1, 409 \\ 1, 110 \\ 302 \end{array}$	Cass City Cassopolis Cedar Springs Center Line Central Lake	Tuscola Cass Kent Macomb Antrim	$1,762 \\ 1,527 \\ 1,378 \\ 7,659 \\ 692$	1, 362 1, 488 1, 101 3, 198 659	East Jordan East Kingslord-Skid- more (uninc.). East Lake East Lansing	Charlevoix Dickinson Manistee Ingham	1, 779 1, 279 376 20, 325	1, 725 412 5, 830
Barryton Battle Creek Bay City. Bayport Park-Lake- side (uninc.).	Mecosta Calhoun Bay Genesee	445 48, 666 52, 523 1, 209	342 43, 453 47, 956	Centreville Charlevoix Charlotte Cheboygan Chelsca	St. Joseph Charlevoix Eaton Cheboygan Washtenaw	879 2, 695 6, 606 5, 687 2, 580	812 2, 299 5, 544 5, 673 2, 246	Eastlawn (uninc.). East Tawas Eaton Rapids Eau Clairo Ecorse	Washtenaw Iosco Eaton Berrien Wayne	4, 127 2, 040 3, 509 480 17, 948	1, 670 3, 060 328 13, 200
Bear Lake Beaverton Beechwood-Oaklawn (uninc.). Belding	Manistee Gladwin Ottawa Ionia	364 794 1, 567 4, 436	327 041 4, 089	Chesaning Clare Clarkston Clarksville Clarksville	Saginaw Clare Oakland Ionia Oakland	2, 264 2, 440 722 339 5, 196	1, 807 1, 844 653 309 4, 006	Edmore Edwardsburg Elberta Elk Rapids Elkton	Montealm Cass Benzie Antrim Huron	971 616 597 880 854	825 482 617 690 539
Bellaire_ Belleville_ Benton Harbor Benton Heights (uninc.)_		693 1, 722 1, 168 18, 769 6, 160	652 1, 286 1, 011 16, 608	Clayton Clifford Climax Clinton. Clinton.	Lenawee Lapeer Kalamazoo Lenawee Genesee	467 330 524 1, 344 1, 963	375 321 460 1, 126 1, 711	Ellsworth Elsie Emmett Empire Englewood Park-Brown-	Antrim Clinton St. Clair Leelanau Calhoun	369 911 230 251 4, 171	847 775 220 260
Benzonia Berkley Berrien Springs Bessemer. Beulah	Benzie Oakland Berrien Gogebie Benzie	$\begin{array}{r} 407\\17,931\\1,761\\3,509\\458\end{array}$	340 6, 406 1, 510 4, 080 378	Coldwater. Coleman Coloma. Colon. Columbiaville	Branch Midland Berrien St. Joseph Lapeer	8, 594 1, 024 1, 041 1, 000 789	7, 343 722 960 896 664	lee Park (uninc.). Escanaba Essexville Estral Beach Evart	Delta Bay Monroe Osceola	15, 170 3, 167 188 1, 578	14, 830 2, 390 78 1, 330
Big Rapids. Birmingham Blissfield Bloomfield Hills Bloomingdale	van Buren	6, 736 15, 467 2, 365 1, 468 465	$\begin{array}{r} 4,987\\ 11,106\\ 2,144\\ 1,281\\ 553\end{array}$	Columbus Grove (un- inc.). Commerce (uninc.) Concord Constantine	Monroe Oakland Jackson St. Joseph	1, 013 1, 075 780 1, 514	618 1, 384	Fairgrove. Fair Plain (uninc.) Farmington* Farwell Fennville	Tuscola Berrien Oakland Clare Allegan	570 4, 134 2, 325 694 639	481 1, 510 538 643
Boyne City Boyne Falls Breckenridge Breedsville Bridgman	Berrien	3, 028 236 985 239 977	2, 904 213 868 184 774	Coopersville Copemish Copper City Corunna Croswell	Ottawa Manistee Houghton	1, 371 255 336 2, 358	1, 083 241 479 2, 017 1, 381	Fenton Ferndale Ferrysburg (uninc.) Fife Lake.	Gencsce Oakland Ottawa Grand Trav-	4, 226	3, 377 22, 523
¹ De Tour returned in	n 1940 as Detour.						-,		erse.	•	1

¹ De Tour returned in 1940 as Detour.

Table 7.—POPULATION OF ALL INCORPORATED PLACES AND OF UNINCORPORATED PLACES OF 1,000 OR MORE:1950 AND 1940—Con.

	·	<u> </u>	1		· · · · ·			Oltry willows en ambr			
City, village, or unin- corporated place	County	1950	1940	City, village, or unin- corporated place	County	1950	1940	City, village, or unin- corporated place	County	1950	1940
flat Rock flint flushing forestville fountain	Wayne Gonesee Goneseo Sanilae Mason	$1,931 \\163,143 \\2,226 \\124 \\247$	1, 467 151, 543 1, 806 156 235	Kalkaska Kent City Kinde Kingsford Kingsley	Kalkaska Kent Huron Dickinson Grand Trav- erse.	${ \begin{smallmatrix} 1,\ 250 \\ 506 \\ 571 \\ 5,\ 038 \\ 425 \\ \end{smallmatrix} }$	1,132 440 503 5,771 385	Mohawk-Fulton (un- inc.). Monroe Montague Montgomery	Keweenaw Monroe Muskegon Hillsdale	1, 131 21, 467 1, 530 397	18,478 1,099 313
Fowler Fowlerville Frankenmuth Franktort Fraser*	Clinton Livingston Saginaw Benzie Macomb	675 1, 466 1, 208 1, 858 1, 379	$579 \\1, 118 \\1, 100 \\1, 642 \\747$	Kingston Laingsburg Lake Angelus Lake Ann	Tuscola Shiawassee Oakland Benzie	371 942 123 99	314 896 139 37	Montrose Morenci Morley Morrice Mount Clemens	Genesee Lenawee Mecosta Shiawassee Macomb	937 1,983 413 501 17,027	675 1, 845 366 452 14, 389
Freeport Freesoll Fremont Fruitport Ganstra	Barry Mason Newaygo Muskegon Iron	452 208 3, 056 638 575	405 236 2; 520 458 773	Lake City Lake Linden Lake Odessa Lake Orion Lake Orion_Heights	Missaukee Houghton Ionia Oakland Oakland	719 1, 462 1, 596 2, 385 1, 075	693 1, 631 1, 417 1, 933	Mount Morris Mount Pleasant Mulr. Mulliken Munising	Genesce Isabella Ionia Eaton Alger	466 411 4,339	2, 237 8, 413 447 338 4, 409
Gagetown Gaines Galesburg Galien Garden	Genesce Kalamazoo Berrien	1, 200 610	$354 \\ 268 \\ 1,040 \\ 567 \\ 462$	(uninc.). Lakoview L'Anso Lansing Lapeer	Montcalm Baraga Ingham Lapeer	975 2, 376 92, 129 6, 143	824 2, 564 78, 753 5, 365	Muskegon Muskegon Heights Nashville Negaunee Newaygo	Muskegon Muskegon Barry Marquette Newaygo	1,374	47, 697 16, 047 1, 279 6, 813 1, 289
Garden City Gaylord Gladstone. Gladwin Gobles	Dolta Gladwin	2,271 4,831 1,878	4, 096 2, 055 4, 972 1, 600 616	Lapeer Heights (uninc.) - Laurium Lawrence Lawton Leonard	Genesee Houghton Van Buren Van Buren Oakland	1,7223,2116791,206391	3, 929 679 1, 134 276	New Baltimore Newberry New Buffalo New Era	Oceana	2,802 1,565 247	1,434 2,735 1,190
(frand Beach Grand Blanc* Grand Kaven Grand Ledge (frand Rapids	Genesee Ottawa Eaton	908	1, 012 8, 799 3, 899 164, 292	Le Roy Leslie Level Park-Oak Park (uninc.). Lexington	Osceola Ingham Calhoun Sanilac	1,364		New Haven New Lothrop Niles North Adams North Branch	Berrien Hillsdale Lapeer	459 13, 145 - 499 - 832	49 72
Grandville [*] Grant Grass Lake Grayling Greenville	Jackson Crawford	- 640 - 878 - 2,060	552 810	Lincoln Lincoln Park Linden Litehfield Livonia	Genesee Hillsdale	933	15, 236 782 717 8, 728	North Muskegon* Northport Northville Norway	Wayne Dickinson	582 3, 240 3, 258	60 3, 03 3, 72
Grosse Pointe	Wayne Wayne Wayne	9.41	7.217	Lowell Ludington Luther Lyons McBain	Lake Ionia	9,506 314 683	8,701 343 596	Oakley Oak Park Olivet Omer Onaway	Arenac. Presque Isle	5, 267 887 321 1, 42	1, 10 60 29 1, 4
Grosse Pointe Woods Hamtramek Hancock Hanover Harbor Beach	Wayne Wayne Houghton Jackson	10, 38 43, 35 5, 22 37	2,805 5 49,839 3 5,554 7 402	McBride Mackinao Island Mackinaw Oity Mancelona	Cheboygan	- - - - - - - - - - - - - - - - - - -	2 508) 922) 1,173	Onsted Ontonagon Orchard Lake Ortonville	Ontonagon Oakland Oakland	48 2,30 	$\begin{array}{c ccccccccccccccccccccccccccccccccccc$
Harbor Springs Harrietta Harrison Harrisville Hart	Emmet Wexford Clare Alcona	15 88 48	2 208 4 727 5 437	Manchester Manistee Manistique Manitou Beach-Devils Lake (uninc.).	Manistee	8,642 5,080	2 8,694 6 5,399 3	Otter Lake	Allegan Genesee Lapeer Clinton		0 3,4 3 4 0 1,2
Hartlord Hastings Hazel Park Hersey	Van Buren. Barry Oakland Osceola	1,83 6,09 17,77 23	6 5,175 0 202	Maple Rapids Marcellus Marine Olty Marian	Cass St. Clair	64 1,01 4,27 87	5 580 4 999 0 3,633 9 710	 Owosso	Oakland Oakland	15,94 1,72 2,30	8 14, 4 2 5 2, 1
Hesperia Highland Park Hillman Hillsdale Holland	Wayne Montinorenc Hillsdale	46, 39 	3 50, 810 2 363 97 6, 381	Marlette Marquette Marshall Martin Marysville	Calhoun Allegan St. Clair	17, 20 5, 77 40 2, 53	$\begin{array}{c ccccccccccccccccccccccccccccccccccc$	Parchment Parma Patterson Gardens (u inc.).	n- Monroe	1, 5	8
Holly Homer Honor Hopkins Houghton	Oakland Oalhoun Benzie	2, 6 1, 3 2	$39 289 \\ 31 450$	5 Maybee 4 Mayville 5 Mecosta	Ingham Monroe Tuscola Mecosta Sanilac		$\begin{array}{c ccccccccccccccccccccccccccccccccccc$	0 Paw Paw Lake (unit) 6 Peck 4 Pellston 2 Pentwater	Sanilac Emmet Oceana	1,6 4 4 1,0	71 42
Howard City Howell Hubbardston	Montcalm Livingston (Clinton	4,3 } 3	91 839 53 3,749 35 39	9 Melvindale 8 Memphis 1 Mendon	Wayne {Macomb St. Clair St. Joseph		00 63 44 66 51 10, 23	Perry Petersburg Petoskey Pewamo	Monroe Emmet	1, 2 1, 0 1, 0 6, 4 4	01 68 6, 32 69
Hubbell (uninc.) Hudson Hudsonville Huntington Woods Imlay Oity Inkster	Lenawce Ottawa Oakland Lapcer	2,7 1,1 4,9	$\begin{array}{c c c} 73 & 2,42 \\ 01 & 83 \\ 49 & 1,70 \\ 54 & 1,44 \end{array}$	6 Merrill 7 Mesick 6 Metamora 6 Michiana 4 Michigan Center (u	Wexford	3 1	09 7 59 3 90 2 02	27 Pigeon 31 Pinckney Pinconning Plainwell Discorpt Pidge	Oakland.	1, 0 1, 2, 2, 1 3,	15 95 23 1, 67 2 94 3
Inkster Iron Mountain Iron River Ironiwood Ishpenning	Ionia Dickinson Iron Gogebic	6,4 9,6 4,0	12 6, 39 79 11, 08 48 4, 41 66 13, 36	2 Middleville 6 Midland 9 Milan	Barry Midland (Monroe Washtenaw-	} 2,7	285 10,3 768 2,3	 Plymouth Pontiac. Portage (uninc.) Port Austin 	Oakland Kalamazoo Huron	73,	381 66 577 724 353
IthacaJackson Jackson Kalamazoo Kaleya	Gratiot Jackson Hillsdale Kalamazoo	2, 51, 1, 57,	377 2,00)88 49,65 594 1,30	0 Milford 56 Millersburg 20 Millington 37 Minden City	Tuscola	1,0	281 8 043 8 359 8	37 Port Hope 06 Port Huron 13 Portland 121 Port Sanilac 134 Posen	St. Clair Ionia Sanilac	³⁵ , 2,	725 32 807 247 274

MICHIGAN

Table 7.—POPULATION OF ALL INCORPORATED PLACES AND OF UNINCORPORATED PLACES OF 1,000 OR MORE: 1950 AND 1940—Con.

City, village, or unin- corporated place	County	1950	1940	City, village, or unin- corporated place	County	1950	1940	City, village, or unin- corporated place	County	1950	1940
Potterville Powers Prescott Quincy Ramsay-Anvil (uninc.)	Eaton Menominee Ogemaw Branch Gogebic	624 510 281 1, 527 1, 466	547 258 1, 333	Sheridan Sherwood Shoreham South Haven South land-Woodland (uninc.).	Montcalm Branch Berrien Van Buren Jackson	535 362 391 5, 629 2, 425	542 281 225 4, 745	Union City Unionville Utica Vandalia	(Branch Calhoun Tuscola Macomb Cass	} 1, 564 531 1, 196 360	1, 339 500 1, 022 360
Ravenna Reading Reed City Reese. Republic (uninc.)	Tuscola	551 1, 125 2, 241 632 1, 092	451 1, 059 1, 845 569	South Lyon South Monroe (uninc.) South Park (uninc.) South Range	Oakland Monroe St, Clair Houghton	1, 312 2, 275 2, 391 712	1, 017 918	Vanderbilt Vandercook (uninc.) Vassar Vermontville Vermon	Otsego Jackson Tuscola Eaton Shiawassee	410 3, 190 2, 530 707 678	405 2, 154 564 507
Richland Richmond River Rouge Riverside-Hillside Gar- dens (uninc.).	Kalamazoo Macomb Wayne Jackson	389 2, 025 20, 549 1, 012	327 1, 722 17, 008	Sparlingville (uninc.) Sparta Springfield Place-Lake- view (uninc.). Spring Lake	St. Olair Kent Calhoun Ottawa	1, 393 2, 327 13, 161 1, 824	1, 945 1, 329	Verona Park (uninc.) Vicksburg Virginia Park (uninc.) Wakefield Waldron	Calhoun Kalamazoo Ottawa Gogebie Hillsdale	1, 342 2, 171 2, 747 3, 344 427	1, 774 3, 591 424
Riverview* Rochester Rockford Rockwood Rogers City	Wayne Oakland Kent. Wayne Presque Isle	1, 432 4, 279 1, 937 1, 044 3, 873	804 3,759 1,773 1,147 3,072	Springport Stambaugh Standish Stanton Stanwood	Jackson Iron Arenac Montcalm Mecosta	598 1,969 1,186 1,123 189	502 2, 081 981 908 182	Walkerville Walled Lake (uninc.) Warren* Watervliet Wayland	Oceana Oakland Macomb Berrien Allegan	233 2, 788 727 1, 327 1, 591	250 582 1,103 1,005
Romeo Roosevelt Park* Roseommon Rose City Roseville	Macomb Muskegon Roscommon Ogemaw Macomb	2, 985 1, 254 877 446 15, 816	2, 627 619 355 9, 023	Stephenson Sterling Stevensville Stockbridge Sturgis	Menominee Arenac Berrien Ingham St. Joseph	791 444 480 1, 098 7, 786	612 350 382 852 7, 214	Wayne Webberville Wenona Beach (uninc.) West Branch Westphalia	Wayne Ingham Bay Ogemaw Clinton	9, 409 600 1, 295 2, 098	4, 223 508 1, 962 386
Royal Oak Saginaw St. Charles St. Clair St. Clair Shores	Oakland Saginaw Saginaw St. Clair Macomb	46, 898 92, 918 1, 469 4, 098 19, 823	25, 087 82, 794 1, 300 3, 471 10, 405	Sunfield Sunrise Heights (uninc.). Suttons Bay Sylvan Lake* Tawas City	Eaton Calhoun Leelanau Oakland Iosco	400 1,094 485 1,165 1,441	348 470 1,041 1,075	White Cloud Whitehall White Lake-Seven Har- bors (unine.).	Newaygo Muskegon Oakland	459 977 1,819 1,385	811 1, 407
St. Ignace St. Johns St. Joseph St. Louis Saline	Mackinac Clinton Berrien Gratiot Washtenaw	2, 946 4, 954 10, 223 3, 347 1, 533	2, 669 4, 422 8, 963 3, 039 1, 227	Tecumsch Tekonsha Temperance (uninc.) Thompsonville Three Oaks	Lenawee Calhoun Monroe Benzie Berrien	4, 020 647 1, 062 313 1, 572	2, 921 636 	White Pigeon Whittemore Williamston Willow Run (uninc.) Wolf Lake (uninc.)	St. Joseph Iosco Ingham Washtenaw Muskegon	1, 113 452 2, 051 11, 365 1, 591	1,017 420 1,704
Sand Lake Sandusky Saranac Saugatuck Sault Ste, Marie	Kent Sanilae Ionia Allegan Chippewa	394 1, 819 885 770 17, 912	$\begin{array}{r} 365\\1,512\\849\\628\\15,847\end{array}$	Three Rivers Traverse City Trimountain-Painesdale (uninc.).	St. Joseph Grand Trav- erse, Houghton	6, 785 16, 974 1, 360	6,710 14,455	Wooland Woodlawn Orchards- Knollwood Park (uninc.).	Cheboygan Barry Jackson	318 410 . 4, 035	257 402
Schoolcraft Scottville Sebewaing Shelby Shepherd	Kalamazoo Mason Huron Oceana Isabella	1,911	823 1, 162 1, 598 1, 367 852	Trenton Turner Tustin Twining Ubly	Wayne. Arenac. Osceola. Arenac. Huron.	6, 222 193 229 196 743	5, 284 182 232 178 597	Woodvillé (uninc.) Wyandotte Yale Ypsilanti Zeeland	Jackson Wayne St. Clair Washtenaw Ottawa	1, 928 36, 840 1, 641 18, 302 3, 075	80, 618 1, 489 12, 121 8, 007

Table 8.--POPULATION OF CITIES OF 5,000 OR MORE, BY WARDS: 1950

[Other incorporated places of more than 5,000 (Adrian, Alpena, Battle Oreek, Berkley, Big Rapids, Birmingham, Center Line, Clawson, Dearborn, East Detroit, East Lansing, Ecorse, Escanaba, Ferndale, Garden City, Grosse Pointe, Grosse Pointe Farms, Hamtramek, Hazel Park, Highland Park, Ironwood, Kalamazoo, Kingsford, Lincoln Park, Livonia, Manistee, Manistique, Monroe, Mount Clemens, Mount Pleasant, Muskegon, Oak Park, Plymouth, Pontiac, Port Huron, River Rouge, Royal Oak, St. Joseph, Sault Ste. Marie, Traverse City, Wyandotte, Ypsilanti cities; and Allen Park, Grosse Pointe Park, Grosse Pointe Woods, Inkster, Roseville, St. Clair Shores, Trenton, Wayno

City and ward	Popula- tion	City and ward	Popula- tion	City and ward	Popula- tion	City and ward	Popula- tion
Albion Ward 1 Ward 2 Ward 3 Ward 4 Ward 5 Ward 6 Alma Ward 1 Ward 1 Ward 2 Ward 3 Ward 4	10, 406 2, 017 1, 575 1, 622 1, 278 2, 022 1, 892 8, 341 2, 880 2, 937 1, 048 1, 506	Bay City—Con. Ward 5. Ward 6. Ward 7. Ward 8. Ward 9. Benton Harbor. Ward 1. Ward 2. Ward 3. Ward 4. Buchanan.	6, 829 6, 705 4, 982 5, 378 8, 344 18, 769 3, 921 4, 483 6, 400 3, 965 5, 224	Cheboygan	5,687 153 1,826 1,163 1,690 855 8,594 2,120 2,523 2,115 1,836	Detroit—Con. Ward 10. Ward 17. Ward 18. Ward 20. Ward 20. Ward 21. Ward 22. Dowagiac. Ward 2. Ward 2. Ward 2. Ward 3.	172, 542 67, 677 70, 608 54, 635 63, 439 204, 825 278, 277 6, 542 2, 360 1, 578 2, 595
Ann Arbor \$ Ward 1 ````````````````````````````````````	48, 251 5, 029 7, 784 6, 266 5, 889 1, 537 8, 940 12, 806 52, 523 6, 477 3, 105 6, 021 4, 602	Ward 1	1, 452 1, 245 2, 527 10, 425 3, 473 3, 205 2, 303 1, 384 6, 606 1, 042 1, 833 1, 648 2, 083	Detroit	1, 849, 568 70, 536 42, 979 32, 809 36, 664 44, 233 48, 273 20, 824 68, 667 97, 187 59, 806 26, 720 75, 540 86, 723 76, 056	East Grand Rapids	6, 403 808 3, 322 2, 213 163, 143 21, 045 18, 362 18, 132 17, 366 13, 973 17, 085 17, 766 20, 109

Table 8.—POPULATION OF CITIES OF 5,000 OR MORE, BY WARDS: 1950-Con.

R							
City and ward	Popula- tion	City and ward	Popula- tion	City and ward	Popula- tion	City and ward	Popula- tion
Grand Haven	9, 536	Iron Mountain-Con.	1, 242	Marquette-Con.	2, 426	Owosso	15,948
Ward 1	1, 232	Ward 3 Ward 4	1,242	Ward 4. Ward 5.	4,780	Ward 1	2, 521
Ward 2.	1, 880	Ward 5	2, 217 2, 939	mart officeret and and	4,100	Ward 2	3,063
Ward 3	2, 263		-,	Marshall	5,777	Ward 3	3, 707
Ward 4	1, 493	Ishpeming	8, 962			Ward 4	3 056
Ward 5	2,668	Isuberulug	0, 302	Ward 1	1,260	Ward 5	.] 3,601
··		Ward 1	502	Ward 2	1, 482		
Grand Rapids	176, 515	Ward 2	820	Ward 3	1,803	Petoskey	6,468
Ward 1	42,709	Ward 3	1.581	Ward 4	1, 232	W	
Ward 2	42,709 58,821	Ward 4	1,332	Melvindale	9, 483	Ward 1	1,323
Ward 3	74, 985	Ward 5	1,030	Metrindate		Ward 2. Ward 3.	1,997
	14,000	Ward 6	1, 376	Ward 1	2,826	Ward 4	1, 639 1, 509
Greenville	6,668	Ward 7	346	Ward 2	3, 247	<i>malu</i> 1	1,008
		Ward 8	577 750	Ward 3	3, 410	Sagina w.	07 010
Ward 1	1,721	Ward 9 Ward 10	648	· · · · ·		DaRina Mareasessan	92, 918
Ward 2	2,616	Wald 10	010	Menominee	11, 151	Ward 1	6, 578
Ward 3	2, 331			. We-3 1	1 100	Ward 2	2.986
There exels		Jackson	51,088	Ward 1	1,130	Ward 3	1.607
Hancock	5, 223	Word 1	3,035	Ward 2. Ward 3.	1, 236 935	Ward 4	3,584
Ward 1	932	Ward 1	3,035	Ward 4	1,831	Ward 5	2,771
Ward 2	1, 117	Ward 2 Ward 3	8,958	Ward 5	1,814	Ward 6	2,712
Ward 3	1,059	Ward 4	6, 595	Ward 6	2, 565	Ward 7	. 2, 268
Ward 4	2,115	Ward 5	6, 528	Ward 7	1,640	Ward 8	. 3, 921
		Ward 6	6,059			Ward 9. Ward 10.	4,888
Hastings	6,096	Ward 7	5, 180	Midland	14, 285	wara 10	4,488
		Ward 8	7,577			Word 11	F 100
Ward 1	1,481		۱ I	Ward 1	2,448	Ward 11	5,190
Ward 2	1,620	Lansing.	92, 129	Ward 2	2, 263 2, 396	Ward 12 Ward 13	. 6, 331
Ward 3 Ward 4	958	B		Ward 3	2, 590	Ward 14	6, 307
Walu 4	2, 037	Ward 1	11,050	Ward 4 Ward 5	4,016	Ward 15	
Hillsdale	7, 297	Ward 2	6,000	Halu O	1,010	Ward 16	2, 328
~~~~~~~~~~~~~~~~~~~~~~~~~~~~~~~~~~~~~~	1,401	Ward 3	9,911	Muskegon Heights	18,828	Ward 17	1, 762
Ward 1	1, 861	Ward 4	15, 224	muskegon freights	10,040	Ward 18	_ 3.666
Ward 2	1,670	Ward 5	10,665	Ward 1	2,422	Ward 19	7,241
Ward 3	2, 224	Ward 6	27, 131 6, 207	Ward 2	2,972	Ward 20	- 7,938
Ward 4	1, 542	Ward 7 Ward 8	5,941	Ward 3	1,596	Ward 21	9, 439
		11 04 14 Dansansansansansansansansansansansansansa	0,011	Ward 4	1, 771	Couth Waster	F 690
Holland	15,858	Tanaa	0 1 10	Ward 5	2,373	South Haven	5, 629
Ward 1	2, 542	Lapeer	6, 143	Ward 6	3, 318	Ward 1	2,677
Ward 2	2, 542 2, 565	Ward 1	2,576	Ward 7	4, 378	Ward 2	1,952
• Ward 3	2, 505	Ward 2	3, 567	N	6,472	Ward 3	1,000
Ward 4	2,721		1 -1	Negaunee	0,4/2		1
Ward 5	2, 478 2, 840	Tudington	9,506	Ward 1	1,150	Sturgis	7,786
Ward 6	2,840	Ludington	3,000	Ward 2	1, 118		
		Ward 1	2, 138	Ward 3	989	Ward 1	1,870
Ionia	6,412	Ward 2	2,962	Ward 4	2.070	Ward 2	1, 977
Word 1	1.112	Ward 3	1,304	Ward 5	1,145	Ward 3	- 1,494
Ward 1 Ward 2	1, 148 1, 835	Ward 4	1,447			Ward 4	2, 445
Ward 3	1,830	Ward 5	1,655			mines Dimen	0 708
Ward 4	1,432	1		Niles	13,145	Three Rivers	- 6,785
	1,001	Marguette	17, 202	([·	(		[
Iron Mountain	9,679	]]	J	Ward 1	4, 834	Ward 1	1,963
		Ward 1	3, 871	Ward 2	1,630	Ward 2	- 2,226
<b>T1 1 1</b>							
Ward 1 Ward 2	2,053	Ward 2 Ward 3	2, 818 3, 307	Ward 3 Ward 4	4,179 2,502	Ward 3 Ward 4	1,748

### Table 9.---POPULATION OF URBANIZED AREAS: 1950

Area	Population	Area	Population
DETROIT URBANIZED AREA		DETROIT URBANIZED AREA-Con.	
The area	2,659,398	Oakland County (part)-Con.	
Detroit city Outside city	1, 849, 568 809, 830	Farmington township (part) Ferndale city Hazel Park city Huntington Woods city	17, 770 4, 949
The urbanized area includes the following minor civil divisions and parts of minor civil divisions:		Oak Park city	5, 267
Macomb County (part)	3, 907 317 21, 461 17, 532 1, 062 15, 816 1, 729 19, 841 19, 823 17, 027	Pleasant Ridge city	40, 898 18, 496 10, 571 2, 579 2,349,285 1, 430 94, 094 24, 368 5, 572 1, 849, 568 17, 948 20, 874
Warren township (part) Warren village	86, 591 727	Garden City Gratiot township	9,148
Oakland County (part) Berkley city. Birningham.city. Bloomfield township (part). Clawson city. Farmington city.	17, 931 15, 467 269 5, 196	Grosse Pointe its workship Grosse Pointe eity Grosse Pointe township Grosse Pointe Park village Grosse Pointe Shores village (part) Grosse Pointe Woods village.	3,956 6,283 24,470 13,075 1,014

#### Table 9.-POPULATION OF URBANIZED AREAS: 1950-Con.

Area	Pepulation	Area	Populati
DETROIT URBANIZED AREA-Con.		LANSING URBANIZED AREA	
ayne County (part)—Con.		The area	134,0
/ayne County (part)—Con. Grosse Pointe Farms eity	9, 410 43, 355		
Hamtramck city Highland Park city		Lansing city Outside city	92,1
Lincoln Park city	29, 310		
Livonia city	17.534	The urbanized area includes the following minor civil divisions and parts of minor civil divisions:	
Melvindale city	7,654		1 - 1 - 1 - 1 - 1 - 1 - 1 - 1 - 1 - 1 -
Riverview villago	1,432	Clinton County (part) De Witt township (part)	1,
Trenton village	0, 222	Eaton County (part)	1, <b>1</b> ,
Nankin township (part) Inkster village (part)	37, 925	Eaton County (part) Delta township (part)	
Inkster village (part)	11, 156 9, 409	Ingham County (part) Delhi township (part)	1 13 .
Wayne village Redford township (part)	17 199		
River Ronge city Romulus township (part) Taylor township (part)	20, 549	Lansing cov Lansing township (part) Meridian township (part)	92,
Taylor township (part)	3, 677 7, 970	Meridian township (part)	13, 3,
Wyandotte city	36, 846		
		MUSKEGON URBANIZED AREA	
FLINT URBANIZED AREA		The area	85,
The area	197, 631	Muskegon city Outside city	48.
			36,
int eity utside city	34, 488	The urbanized area includes the following minor civil divisions and parts of minor civil divisions:	
he urbanized area includes the following minor civil divisions and parts of minor civil divisions:		Muskegon County (part) Frnitport township (part) Muskegon gitz.	85,
		Fruitport township (part)	·
enesee County (part) Burton township (part)	197,631 10,516	Muskegon township (part)	40
Flint city Flint township (part) Genesce township (part) Grand Blanc city Grand Blanc township (part) Grand Blanc township (part)	163,143		
Flint township (part)	6, 705	North Muskegon eity Norton township (part) Roosevelt Park eity	2 5
Grand Blane city	6, 372 998	Roosevelt Park city	
Grand Blanc township (part)	529	•	-
Mount Morris city Mount Morris township (part)	2,890	PONTIAC URBANIZED AREA	
Mount Months township (part)	6, 478	The area	92
GRAND RAPIDS URBANIZED AREA		Pontiac city	78.
	ſ	Outside eity	18,
The area	226, 817	The urbanized area includes the following minor civil divisions and parts of minor civil divisions:	
rand Rapids city utside city	176, 515	Oakland County (part) A von township (part) Bloomfeid township (part)	92
	50, 302	Avon township (part)	1
he urbanized area includes the following minor civil divisions and parts			
of minor civil divisions:			1 0
ent County (part)	226, 817	Sylvan Lake eity	I
Alpine township (part)	647	West Bloomfield township (part)	93
East Grand Rapids city	655		1 ~
Gaines township (part)	6, 403 828	SAGINAW URBANIZED AREA	
Grand Rapids city	176, 515	The area	
ant County (part)	6, 205 2, 022	The area	1
Grand ville eity Paris township (part)	2,022 5,711	Saginaw city	92
Walker township (part)	1,484	Outside city	13
Walker township (part)	4, 599 21, 748	The urbanized area includes the following minor civil division and parts of minor civil divisions:	
		Saginaw County (part)	105
KALAMAZOO URBANIZED AREA		Bridgenort townshin (part)	
		Buena Vista township (part)	4
The area	83, 332		92
lamazoo city			
tside city	57, 704 25, 628	Spaulding township (part) Thomas township (part) Zilwaukee township (part)	1
e urbanized area includes the following minor civil divisions and parts	AU, 020	Zilwaukee township (part)	1
i minor civil divisions:		SOUTH BEND, IND., URBANIZED AREA	
lamazoo County (part) Comstock township (part) Cooper township (part)	83, 332 2, 374	That part of the area in Michigan 1	1
	856	The part of the urbanized area includes the following part of a minor civil	
	57,704	division:	
Kalamazoo city			
Kalamazoo city		Rerrien County (nort)	· .
		Berrien County (part) Niles township (part)	× .

#### URBANIZED AREA MAPS

The eight urbanized areas having their central cities in Michigan, for which statistics are shown in table 9, are depicted in the following maps. The shaded areas, in combination, comprise the urbanized areas. To assist in locating the exact external boundaries of the areas, each boundary feature (street segment, political boundary, or other) has been assigned a number. The boundary segments thus numbered are shown on the map and the features to which they apply are presented in the following key.

# KEY TO NUMBERED BOUNDARY SEGMENTS

#### Detroit Urbanized Area

Main urbanized part: (1) Corporate limits of Livonia, (2) Middle Belt Rd., (3) Grand River Rd. (U. S. Hwy. 16), (4) cor-porate limits of Farmington, (5) Nine Mile Rd., (6) Shiawassee Rd., (7) Purdue St., (8) Glen St., (9) Middle Belt Rd., (10) Shiawassee Rd., (11) Adams St., (12) Nine Mile Rd., (13) branch of River Rouge, (14) extension of Indian St. and Indian St., (15) Shiawassee Rd., (16) Beech Rd., (17) Oakland-Wayne County line (Base Line Rd.), (18) Oakland-Wayne County line (corporate limits of Detroit), (19) Telegraph Rd. (U. S. Hwy. 24), (20) Hazelhurst St..

limits of Detroit), (19) Telegraph Rd. (0. 5. Rwyl 199) (19)
Hazelhurst St., (22) Nine Mile Rd., (23) Telegraph Rd. (U. S. (21) Prosper St., (22) Nine Mile Rd., (25) Berg Rd., (26) Nine Mile Rd., (27) property line of Duns Scotus College, (28) Evergreen Rd., (29) Midway Rd., (30) Greenview St., (31) Cornell St. and Cornell St. extension, (32) Southfield Rd., (33) Winora Ave., (34) Northwestern Hwy., (35) Oakland-Wayne County line, (36) corporate limits of Oak Park, (37) Royal Oak-Southfield township line, (38) corporate limits of Oak Park, (39) corporate limits of Berkley, (40) Catalpa Rd.

western Hwy., (35) Oakland-Wayne County line, (36) corporate limits of Oak Park, (37) Royal Oak-Southfield township line, (38) corporate limits of Oak Park, (39) corporate limits of Berkley, (40) Catalpa Rd.,
(41) Sutherland Rd., (42) Eleven Mile Rd., (43) Rainbow Dr.,
(44) Red River Dr., (45) Saratoga Dr., (46) Woodworth Way,
(47) Arcadia Ave., (48) Athlone St., (49) California Dr., (50) Southfield Rd., (51) Redwood Dr., (52) Lathrup Dr., (53) Twelve Mile Rd., (54) corporate limits of Berkley, (55) Roselawn Rd.,
(56) Everett Rd., (57) Thirteen Mile Rd., (58) Pierce Rd., (59) Authurst Pl., (60) Springer Rd.,
(61) Glencoe Ave., (62) Beverly Rd., (63) Sheridan St., (64) corporate limits of Boyal Oak, (65) corporate limits of Birmingham, (66) Bates Rd., Bates Rd. extension and Bates Rd., (67) Beverly Rd., (71) Dumblaine St., (72) Riverside St., (73) Beverly Rd., (74) Worchester St., (75) Warwick Ave., (76) Mayfair Ave.,
(77) Bedford St., (78) Riverside Dr., (79) Bloomfield-Southfield township line, (80) corporate limits of Birmingham, (81) Waddington Dr., (82) Tilbury Dr., (83) Pine St., (84) Yarmouth Rd., (85) Oak St., (86) Waddington Dr., (87) Raynale St., (78) Roven Rouge, (90) corporate limits of Birmingham, (91) G. T. & W. R. R., (92) corporate limits of Birmingham, (91) G. T. & W. R. R., (92) corporate limits of Royal Oak, (93) corporate limits of Clawson, (94) Livernois Rd., (102) Big Beaver Creek, (103) John R. Rd., (104) Vermont St., (110) Maryland St., (110) Daley Rd., (101) Big Beaver Rd., (102) Big Beaver, (122) Macomber St., (113) Hanles Rd., (114) Hampden St., (114) John R. St., (112) Barrington St., (1120) Morrissey St., (1121) Maryland St., (1141) John R. St., (1121) Berrington St., (1120) Morrissey St., (127) Ryan Rd., (128) Eleven Mile Rd., (129) Sherwood Rd., (130) corporate limits of Course, (133) Mound Rd., (134) corporate limits of Warren, (135) property line of Bevery Hile Golf Course, (136) Maryland St., (140) Arsenal St., (141)

(140) Arsenal St.,
(141) Gardenia St. and Gardenia St. extension, (142) unnamed
(141) Gardenia St. and Gardenia St. extension, (142) unnamed
road, (143) corporate limits of Center Line, (144) Ten Mile Rd.,
(145) Antoinette Ave., (146) Stephens St., (147) G. T. W. R. R.,
(148) Schoenherr Rd., (149) Frazho St., Frazho St. extension and
Frazho St., (150) Groesbeck Hwy., (151) Ten Mile Rd., (152)
corporate limits of East Detroit, (153) corporate limits of Roseville, (154) Tennessee St., (155) Thirteen Mile Rd., (156) Alabama St., (157) Maryland St., (158) Gratiot Hwy. (U. S. Hwy.
25), (159) Beaconsfield St., (160) Homeland Rd.,
(161) Little Mack St., (162) corporate limits of Roseville, (163)
corporate limits of St. Clair Shores, (164) Lipke St., (165) Quinn
Rd., (166) Marino St., (167) Laurel St., Laurel St. extension and
Laurel St., (168) Morse St., (16a) Quinn Rd., (170) Floyd St.,
(171) corporate limits of St. Clair Shores, (172) Jefferson St., (173)
Jefferson Ct., (174) Clear St., (175) Jefferson St., (176) Crocker

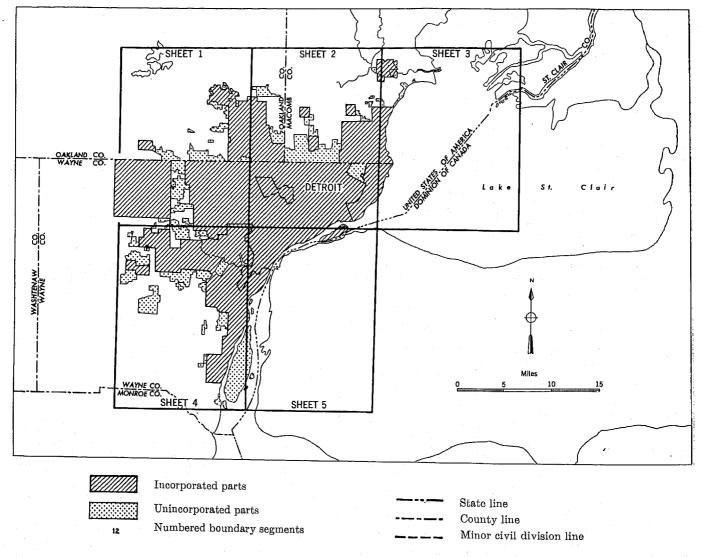
Rd., (177) Acacia St., (178) Hazel St. (Jefferson St.), (179) Clio
Rd., (177) Acacia St., (178) Hazel St. (Jefferson St.), (179) Clio
St., (180) Vandy St. and Vandy St. extension,
(181) International Boundary, (182) Brownstown-Grosse Ile
township line, (183) unnamed channel, (184) Frank and Poet
Drain, (185) South Gibraltar Rd., (186) Young St., (187) Worth
St., (188) South Gibraltar Rd., (180) Stoeftel Bivd., (190) unnamed channel, (191) Brownstown-Grosse Ile township line, (192)
corporate limits of Trenton, (193) West Rd., (194) Hen Rd., (195)
property line of Mobile Refining Plant, (196) West Rd., (197)
Allen Rd., (198) King Rd., (209) corporate limits of Trenton, (200) corporate limits of Wyandotte, (202) Orchard St., (203)
Howard St. (204) Eureka Rd., (205) property line of private airport, (206) Eureka Rd., (217) Mulberry St., (208) Chestnut St., (209) Kennebec Rd., (219) Toldo Hwy., (211) Fordline Rd., (212)
corporate limits of Lincoln Park, (213) corporate limits of Allen Park, (214) Champaign Rd., (215) Huron St., (216) Crowley St., (227)
(210) Corporate limits of Allen Park, (222) Detroit Industrial Expressway, (223) extension of Hipp St. and Hipp St., (224)
Dearborn-Taylor township line, (225) Morroe Bivd., (226) Lehigh St., (227) Clippert St., (231) Parter St., (232) Powers St., (236)
Cypress St., (237) Cornell St., (238) Newcastle St., (239) Telegraph Rd., (240) Annes Hwy.
(241) Galley Rd., (242) Copress St., (243) Troy St. and Troy St.
m Daily Rd., (246) Corporase Rd., (249) WestKaka Rd. and Westlake Rd. extension, (250) Wabash R. R., (251)
Jim Daily Rd., (246) Secores Rd., (249) WestKatension, (244) center of Detroit Industrial Expressway, (245)
Jim Daily Rd., (246) Newcastle Rd., (264) corporast limits of Mayne Rd., (261) Beverly Rd., (253) Haroid St. and Harold St.
Mayne Rd., (264) Beverly Rd., (

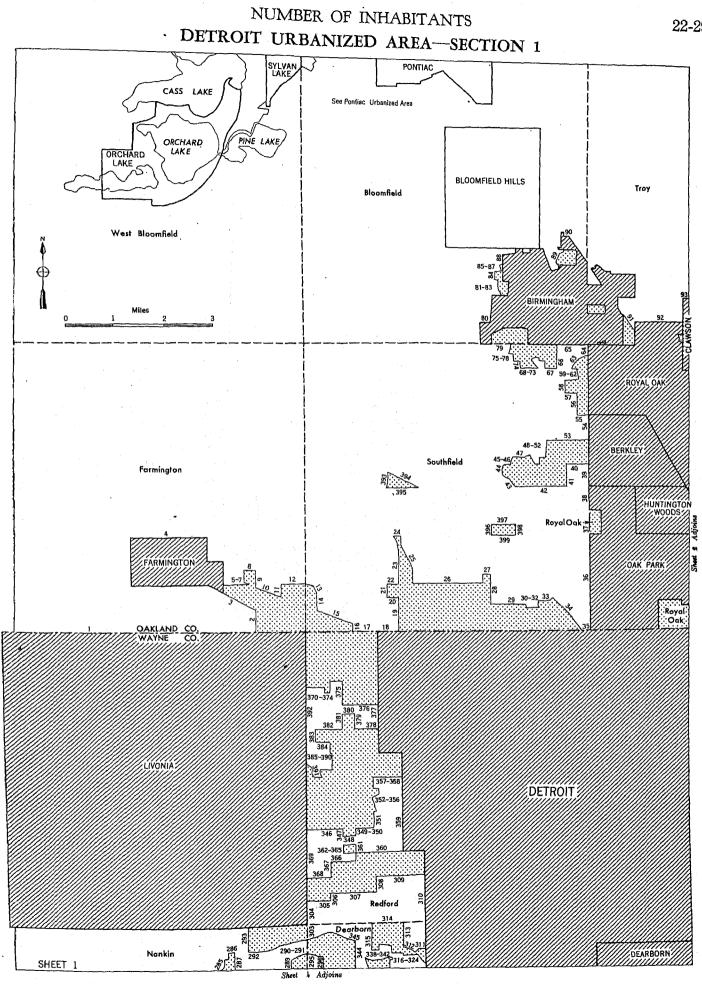
Nonurbanized enclaves: (294) Corporate limits of Garden City (excluding Garden City), (295) Dearborn-Naukin township line, (296) property line of Warren Valley Golf Course (excluding golf course), (297) Warren Rd., (298) unnamed street, (299) Kinloch St., Kinloch St. extension and Kinloch St., (300) Ford Rd., (301) corporate limits of Dearborn (excluding Dearborn), (302) corpo-rate limits of Inkster (excluding Inkster)

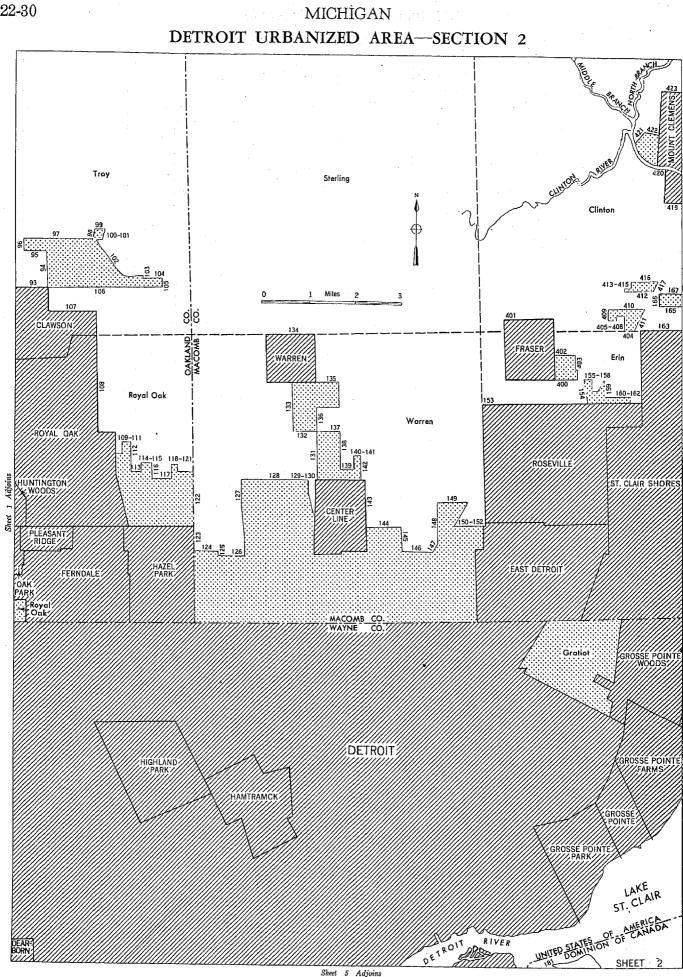
corporate limits of Dearborn (excluding Dearborn), (302) corpo-rate limits of Inkster (excluding Inkster), (303) Dearborn-Nankin township line, (304) corporate limits of Livonia (excluding Livonia), (305) West Chicago St., (306) Hem-ingway St., (307) Orangelawn St., (308) Brady St., (309) Plymouth St., (310) corporate limits of Detroit (excluding Detroit), (311) St., (310) corporate limits of Detroit (excluding Detroit), (314) Tireman St., (312) Ann Arbor Trail, (313) Telegraph Rd., (314) Dearborn-Redford township line, (315) Nightingale St., (316) Tireman St., (317) Silver Lane, (318) Ann Arbor Trail, (319) Fen-ton St., (320) unnamed park road, (321) Telegraph Rd., (322) property line of St. Bernard Brothers Seminary (excluding sem-inary), (323) Ann Arbor Trail, (324) corporate limits of Detroit (excluding Detroit), (325) Ann Arbor Trail, (326) Outer Dr.,

#### MICHIGAN

INDEX MAP FOR DETROIT URBANIZED AREA



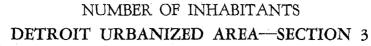


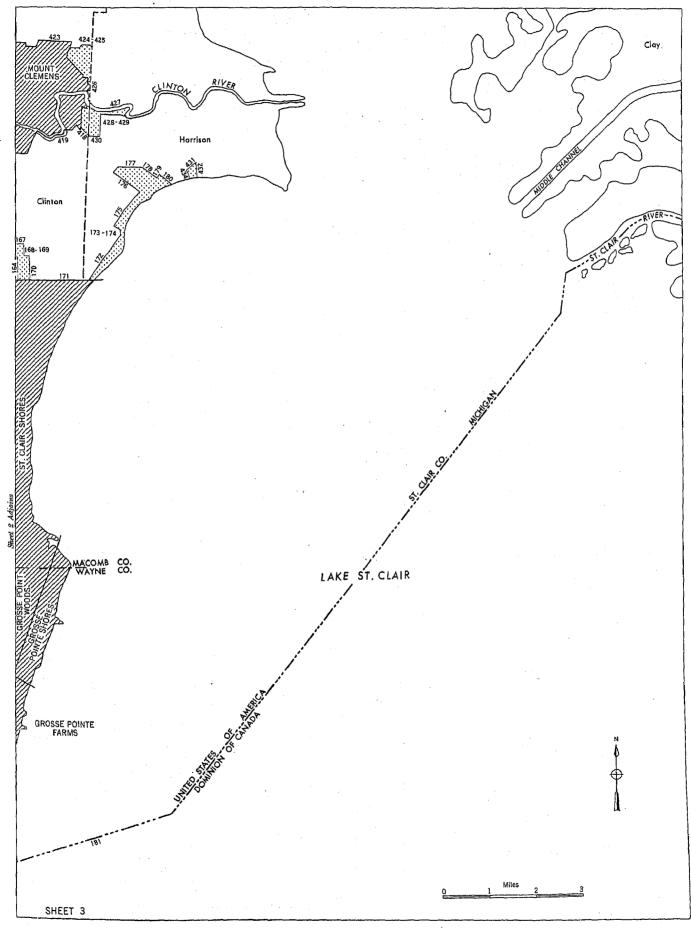


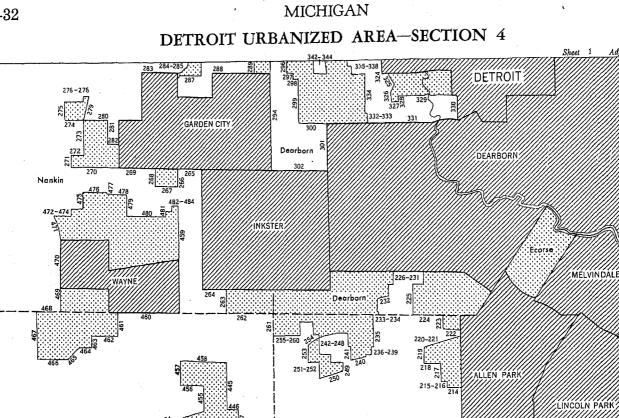
Sheet 3 Adjoins

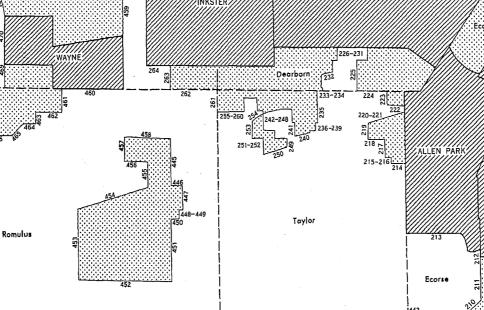
Sheet 5 Adjoins

22-30









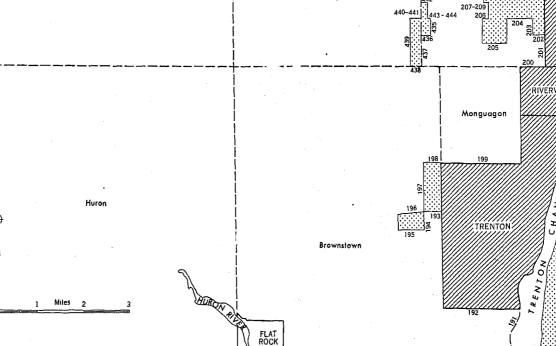
Sheet 5 Adjoins

Grosse lle

Brownstown

185-189

ROCKWOOD



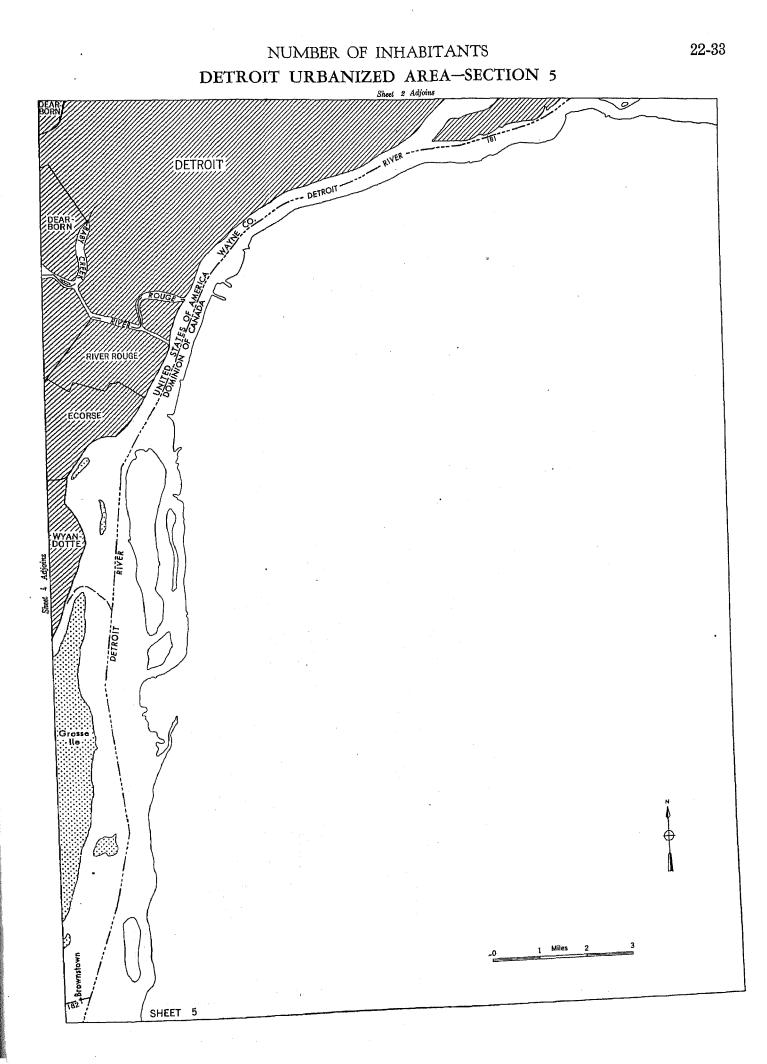
Ð,

8erlin

WAYNE CO. MONROE CO.

Ash

SHEET 4

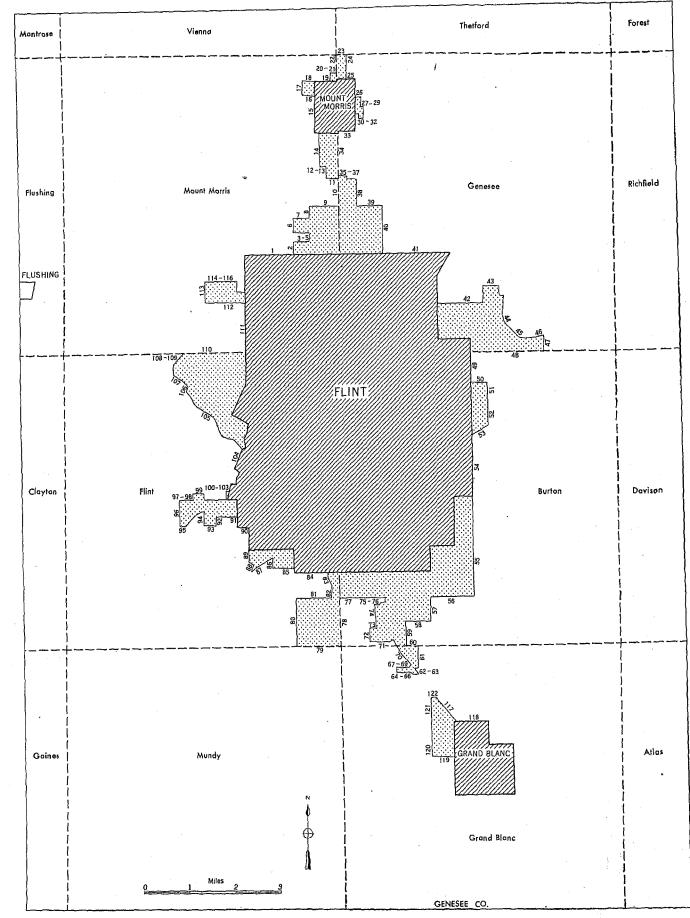




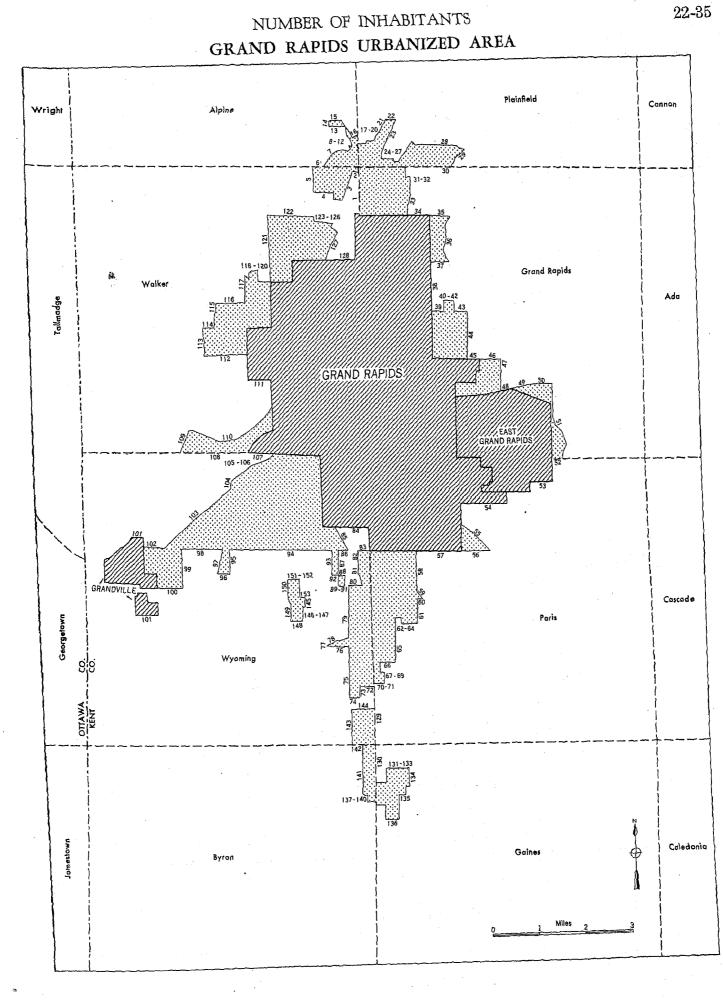
蒙

橋

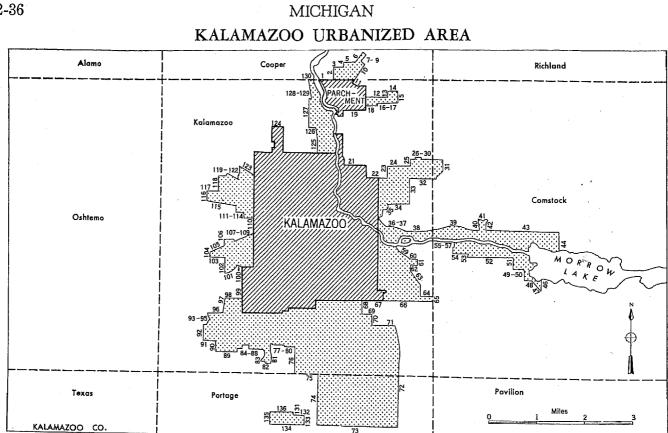
# MICHIGAN FLINT URBANIZED AREA



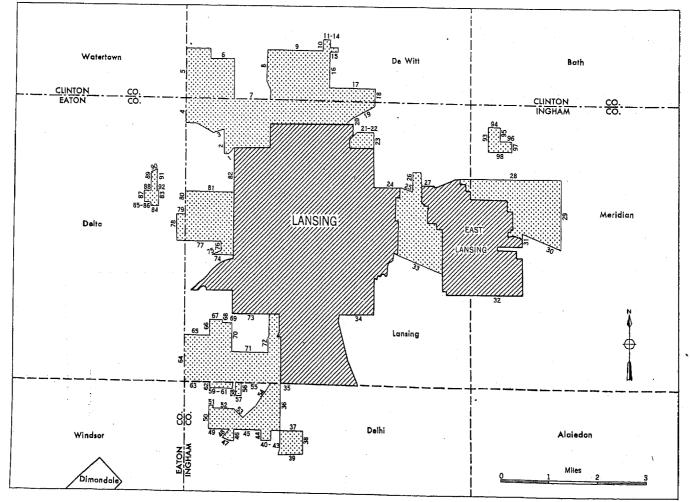
•



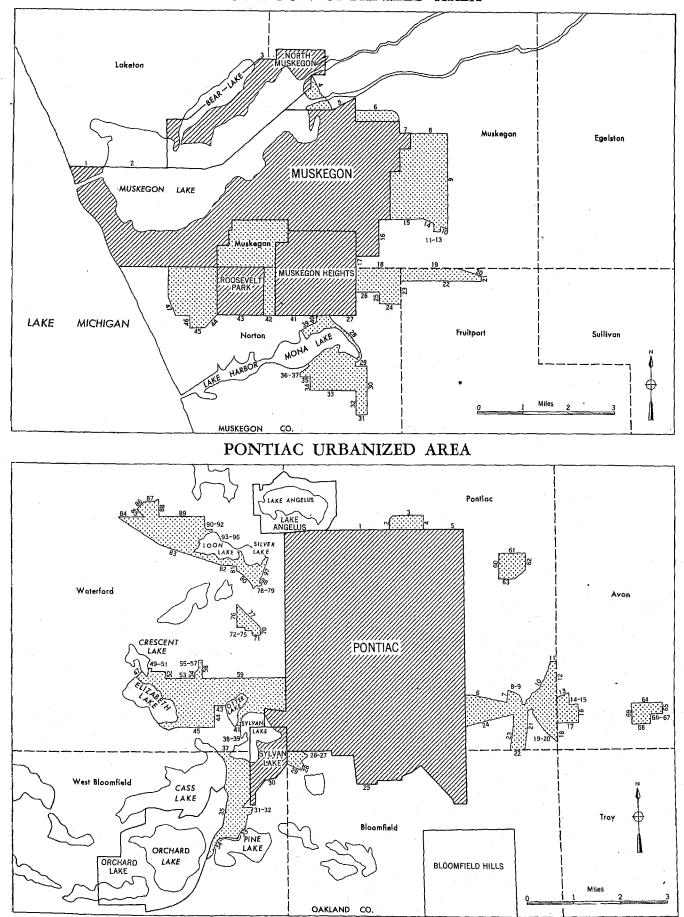
х¹ .



### LANSING URBANIZED AREA

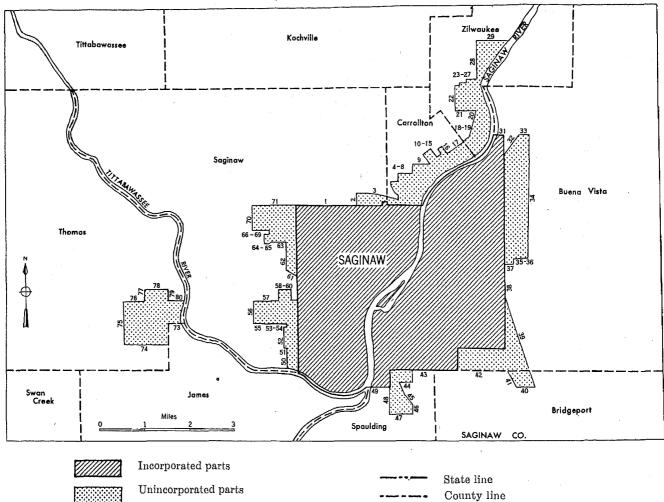


NUMBER OF INHABITANTS MUSKEGON URBANIZED AREA



• . •

## MICHIGAN SAGINAW URBANIZED AREA



Numbered boundary segments

12

(327) property line of Riverside Trailer Park (excluding trailer park), (328) Middle Branch of River Rouge, (329) extension of Ann Arbor Trail and Ann Arbor Trail, (330) corporate limits of Detroit (excluding Detroit), (331) corporate limits of Dearborn (excluding Dearborn), (322) Highland St., (333) Midway St., (334) Waverly St., (335) Warren Rd., (336) Fenton St., (337) Kennedy St., (338) Lafayette St., (339) River Rouge Dr., (340) extension of Fenton St., (341) Middle Branch of River Rouge, (342) Gulley Rd., (343) Warren Rd., (344) property line of Warren Valley Golf Course (excluding golf course), (345) Ann Arbor Trail, (346) Schooleraft St., (347) Kinloch St., (348) Davison St., (349) Beech Rd., (350) Schooleraft St., (351) Garfield St., (352) Acacia St., (353) Brady St., (354) Ross St., (355) property line of Western Golf and Country Club (Pomona St.), (356) Graham St., (357) Garfield St., (358) Five Mile Rd., (359) corporate limits of Detroit (excluding Detroit), (360) P. M. R. R., (361) Beech Rd., (362) Glendale St., (363) extension of Kinloch St., (364) P. M. R. R., (365) Beech Rd., (369) corporate limits of Livonia (excluding University), (369) Corporate limits of Detroit (excluding Detroit), (360) P. M. R. R., (361) Beech Rd., (369) corporate limits of Detroit (excluding Detroit), (360) P. M. R. R., (361) Beech Rd., (363) P. M. R. R., (361) Beech Rd., (363) P. M. R. R., (365) Beech Rd., (369) corporate limits of Livonia (excluding University), (369) Corporate limits of Livonia (excluding Detroit), (360) P. M. R. R., (367) Henningway St., (368) Plymouth St., (369) corporate limits of Livonia (excluding Detroit), (360) Charles St. (367) Henningway St., (368) Plymouth St., (369) corporate limits of Livonia (excluding Livonia), (270) Clarita St. (271) Fey St. (272) Marganete St. (270)

Livonia, (370) Clarita St., (371) Fox St., (372) Margareta St., (373) Delaware St., (374) Seven Mile Rd., (375) extension of Kinloch St. and Kinloch St., (376) extension of Curtis St. and Curtis St., (379) St. St. and Kinloch St., (376) extension of Curtis St. and Curtis St., (377) corporate limits of Detroit (excluding Detroit), (378) Six Mile Rd., (379) Beech Rd., (380) Bennett St., (381) Kinloch St., (382) Six Mile Rd., (383) Negaunee St., (384) property line of Childrens Village, (385) extension of Delaware St., (386) Puritan St., (387) Lexington St., (388) Keeler St., (389) Inkster Rd., (390) Five Mile Rd., (391) Seneca St., (392) corporate limits of Livonia (excluding Livonia).

Outlying urbanized parts: (393) Telegraph Rd. (U. S. Hwy. 24), (394) Northwestern Hwy., (395) Eleven Mile Rd., (396) Ever-green Rd., (397) Filmore Rd., (398) Santa Barbara St., (399) Ten Mile Rd., (400) Thirteen Mile Rd., (401) corporate limits of

Minor civil division line

Fraser, (402) Masonic Rd., (403) property line of Joy Airport, (404) Clinton-Erin township line, (405) Wurfell St., (406) Colman St., (407) Barris St., (408) Broadacres St., (409) Beaconsfield St., (413) Wurfell St., (414) Vermander St., (412) Woodward St., (413) Wurfell St., (414) Vermander St., (415) Little Mack Rd., (416) Fifteen Mile Rd., (417) Gratiot Blvd.,
(418) Crocker St., (419) corporate limits of Mt. Clemens, (420) Clinton River, (421) Moravian Rd., (422) Cass Rd., (423) corporate limits of Mt. Clemens, (424) Henry B. Joy Rd., (425) property line of radio station, (426) Clinton-Harrison township line, (427) Clinton River, (428) extension of Pineridge St., (429) South River Rd., (430) property line of Gowanie Golf Course, (431) Jefferson St., (432) Elm Lane and Elm Lane extension, (435) Lake St. Clair, (436) Orchard St., (437) Ecorse-Taylor township line, (428) Brownstown-Taylor township line, (429) Mayfair Rd., (440) Eureka Rd., (441) Ecorse-Taylor township line, (442) Chestnut St., (443) Flanders St., (444) Eureka Rd., (445) Middle Belt Rd., (446) Wick Rd., (447) fence, (448) Hildebrandt-Rd., (452) North Line Rd., (453) Vining Rd., (454) Mayne, (450) South Rd., (456) Smith Rd., (457) Merriman Rd., (458) Ecorse Rd., (450) South Marriman Rd. (460) accorrecta limits of Klavpe

Ecorse Rd.,

Ecorse Rd.,
(459) South Merriman Rd., (460) corporate limits of Wayne,
(461) Columbus St., (462) Beverly Rd., (463) Washington St.,
(464) Border St., (465) Waynecorse Rd., (466) Ecorse Rd., (467)
property line of Stinson Aircraft Co., (468) Nankin-Romulus township line, (469) P. M. R. R., (470) corporate limits of Wayne,
(471) P. M. R. R., (472) Palmer Rd., (473) Linville St., (474)
Melton St., (475) South Wayne Rd., (476) Avondale St., (477)
South Wildwood St., (478) Fairchild St., (479) South Schuman
St., (480) Palmer Rd., (481) Morris St., (482) Barrington St.,
(483) Elias St., (484) Parkwood St.

#### Flint Urbanized Area

Hint Urbanized Area
Main urbanized part: (1) Corporate limits of Flint, (2) Dupont
St., (3) Downey Ave., (4) Detroit St., (5) Cass Ave., (6) West
St., (7) Princeton Ave., (8) Detroit St., (9) Coldwater Rd., (10)
Genesee-Mount Morris township line, (11) Hartman St., (12)
Summit St., (13) Klein St., (14) Harvard St., (15) corporate limits
of Mount Morris, (16) Benson St. (Roosevelt St.), (17) Benson
St. (Siskiyou St.), (18) Santa Barbara St., (19) corporate limits of
Mount Morris, (20) Washington St.,
(21) Haven St., (22) Genesee-Mount Morris township line, (23)
Genesee-Thetford township line, (24) Walter St., (25) corporate
limits of Mount Morris, (26) Elizabeth St., (27) Leadley St., (28)
Mt. Morris Rd., (29) Brockway St., (30) Brooks St., (31) Braymont St., (32) South St., (33) corporate limits of Mount Morris,
(34) Genesee-Mount Morris township line, (35) Chrysler St., (36)
North St., (37) Bassett Ave., (38) Alfred St., (39) Coldwater Rd.,
(40) Dort Hwy. (U. S. Hwy. 10),
(41) corporate limits of Flint, (42) Hackett Rd., (43) property
line of Kearsley Lake Golf Course, (44) Kearsley Lake, (45)
Kearsley Creek, (46) Richfield Rd., (47) Potter Rd. (Alcott St.),
(48) Burton-Genesee township line, (49) corporate limits of
Flint, (50) Risedorph St., (51) Fairfield St., (52) high tension
power line, (53) G. T. R. R., (54) corporate limits of Flint, (55)
Center Rd., (56) Bristol Rd., (57) Dort Hwy. (U. S. Hwy. 10),
(58) Judd Rd., (59) Fern Ave., (60) Burton-Grand Blanc township line,
(61) Frank St., (62) Helen St., (63) Dixie Hwy. (Saginaw St.,

(58) Judd Rd., (59) Fern Ave., (60) Burton-Grand Blanc township line,
(61) Frank St., (62) Helen St., (63) Dixie Hwy. (Saginaw St.,
U. S. Hwy. 10-A), (64) Greenwood St., (65) Morton St., (66) Russell St., (67) Leroy St., (68) Chapin St., (69) Morton St.,
(70) Dixie Hwy. (Saginaw St., U. S. Hwy. 10-A), (71) Friel Ave.,
(72) Greenly St., (73) Judd Rd., (74) Morrison St., (75) Natalie Dr., (76) Dixie Hwy. (Saginaw St., U. S. Hwy. 10-A), (77) Bristol Rd., (78) Burton-Flint township line, (79) Flint-Mundy township line, (80) Vanslyck Rd.,
(81) Bristol Rd., (82) Tuxedo Ave., (83) unnamed stream, (84) corporate limits of Flint, (85) Pinehurst Ave., (86) John Lee St. and John Lee St. extension, (87) G. T. R. R., (88) Torrey Rd., (89) Rablee Rd., (90) corporate limits of Flint, (91) Herrick St., (92) Utley Rd., (93) Beveridge Rd., (94) Graham Rd., (95) Wilbur Dr., (96) Dutcher St., (97) Corrunna Rd., (103) Orr St., (104) corporate limits of Flint, (105) Flint River, (106) Mill Rd., (107) Flushing Rd., (108) property line of Riverrest Memorial Park Cemetery, (109) property line of Sunset Hills Cemetery, (109) property line of Sunset Hills Cemetery, (110) Flint-Mount Morris township line, (111) corporate limits of Flint, (112) Pierson Rd., (113) Jennings. Rd., (114) Piper Ave., (115) Orgould St., (116) Mott Ave.
Outlying urbanized part: (117) Dixie Hwy. (Saginaw St., U. S. Hwy. 10), (118) corporate limits of Grand Blane, (119) Reid Rd., (120) high tension power line, (121) Dort Hwy., (122) Hill Rd.

### Grand Rapids Urbanized Area

Main urbanized part: (1) Grand Rapids-Walker township line, (2) Greenridge Dr., (3) West River Dr., (4) property line of the Green Ridge Country Club, (5) Alpine Ave., (6) Alpine-Walker township line, (7) Four Mile Rd., (8) extension of Fry St. and Fry St., (9) Childs St., (10) Mabel St., (11) P. M. R. R., (12) Lamoreaux Blvd., (13) Clark Dr., (14) Oriole Ave., (15) Lamoreaux Blvd., (16) Division Ave., (17) Alpine-Plainfield township line, (18) School St., (19) West River Dr., (20) Morrissey St., (21) Abrigador Trail, (22) north line of Section 31, Twp. 8, Range 11, (23) Willow Dr., (24) Canright St., (25) Briggs Blvd., (26) Canright St., (27) Coit Rd., (28) Woodworth Rd., (29) Plain-field Rd., (30) Grand Rapids-Plainfield township line, (31) Eastern Ave., (32) Elmdale St., (33) Cheny Ave., (34) corporate limits of Grand Rapids, (35) Three Mile Rd., (36) unnamed stream, (37) Knapp St., (38) corporate limits of Grand Rapids, (39) Leonard St., (40) Carlton Ave.,

Knapp St., (38) corporate limits of Grand Rapids, (39) Leonard
St., (40) Carlton Ave.,
(41) Spencer St., (42) Ball Ave., (43) Leonard St., (44) Plymouth
Ave., (45) corporate limits of Grand Rapids, (46) Michigan St.,
(47) Maryland Ave., (48) corporate limits of East Grand Rapids,
(49) Robinson St., (50) Fulton St., (51) East Belt Line Ave., (52)
Grand Rapids-Paris township line, (53) corporate limits of East
Grand Rapids, (54) corporate limits of Grand Rapids, (55) P. M.
R. R., (56) 28th St., (57) corporate limits of Grand Rapids, (58)
Eastern Ave., (59) M. C. R. R., (60) 36th St.,
(61) Eastern Ave., (62) 40th St., (63) College Ave., (64) Himes
St., (65) Madison Ave., (66) Montebello St., (67) extension of
Horton Ave. and Horton Ave., (68) 48th St., (69) Jefferson Ave.,
(70) Sluyter St., (71) Paris-Wyoming township line, (72) 50th St.,
(73) Haughey Ave., (74) 52d St., (75) Pennsylvania R. R., (76)
44th St., (77) Ciyde Park Ave., (78) Pennsylvania R. R., spur,
(79) Pennsylvania R. R., (80) extension of 34th St. and 34th St.,

(81) Pennsylvania R. R. spur, (82) Buchanan Ave., (83) 28th
St., (84) corporate limits of Grand Rapids, (85) Pennsylvania
R. R., (86) 28th St., (87) Highgate Ave., (88) 32d St., (89) Charles-gate Ave., (90) 34th St., (91) Highgate Ave., (92) 32d St., (93)
Woodward Ave., (94) 28th St., (95) Byron Center Rd., (96) Prairie
St., (97) M. C. R. R., (98) 28th St., (99) Ivan Rest Ave., (100)
34th St. and 34th St. extension,
(101) corporate limits of Grandville including detached part

34th St. and 34th St. extension, (101) corporate limits of Grandville including detached part, (102) 28th St., (103) Chicago Dr., (104) M. C. R. R., (105) P. M.
R. R., (106) P. M. R. R. siding, (107) corporate limits of Grand Rapids, (108) Walker-Wyoming township line, (109) Maynard Ave., (110) Butterworth St., (111) corporate limits of Grand Rapids, (112) Lake Michigan Dr., (113) Carpenter Ave., (114) 7th St., (115) Fairfield Ave., (116) Leonard St., (117) Covell Ave., (118) Walker Ave., (119) property line of Polish Cemetery, (120) Richmond St.

(121) Bristol Ave., (122) Three Mile Rd., (123) Alpine Ave.,
(124) Nason St., (125) West River Dr., (126) Turner Ave., (127)
P. M. R. R., (128) corporate limits of Grand Rapids.

P. M. R. R., (128) corporate limits of Grand Rapids.
Outlying urbanized parts: (129) Paris-Wyoming township line, (130) Byron-Gaines township line, (131) Willman St., and Willman St. extension, (132) property line of Christian Psychopathic Hospital, (133) Vincennes Dr., (134) Paris Ave., (135) 68th St., (136) property line of Christian Psychopathic Hospital, (137) Byron-Gaines township line. (138) Rawlings St., (139) Interurban Ave., (140) 68th St., (141) high tension power line, (142) Byron-Wyoming township line, (143) Pennsylvania R. R., (144) 54th St., (145) Colby Ave., (146) Oakcrest Dr., (147) Milan Ave., (148) 40th St., (149) Heron Ave., (150) Robin Ave., (151) 33d St., (152) Michael Ave., (153) 36th St.

### Lansing Urbanized Area

Lansing Ordanized Area Main urbanized part: (1) Grand River, (2) extension of Graham Rd. and Graham Rd., (3) Delta River Rd., (4) Eaton-Ingham County line, (5) De Witt-Watertown township line, (6) property line of Capitol City Airport, (7) Clinton-Ingham County line, (8) De Witt Rd., (9) Briggs Rd., (10) Florence St., (11) Pearl St., (12) East St. (U. S. Hwy. 27), (13) Ralph St., (14) Brook St., (15) Briggs Rd., (16) East St., (17) Coleman Rd., (18) Wood St. (Williams Rd.), (19) M. C. R. R., (20) corporate limits of Lansing, (21) High St., (22) Lake Lansing Rd., (23) Wood St., (24) corporate limits of Lansing, (25) Grand River Ave., (26) property line of Touraine Golf Course, (27) corporate limits of East Lansing, (28) East Saginaw St., (29) Park Lake Rd., (30) Grand River Ave. (U. S. Hwy. 16), (31) Hogardorn Rd., (32) corporate limits of East Lansing, (33) P. M. R. R., (34) corporate limits of Lansing, (35) Delhi-Lansing township line, (36) South Washington Ave., (37) Miller Rd., (38) Rosedale Rd., (39) Edgewood Rd., (40) Washington Ave.,

(35) Delhi-Lansing township line, (36) South Washington Ave.,
(37) Miller Rd., (38) Rosedale Rd., (39) Edgewood Rd., (40)
Washington Ave.,
(41) Miller Rd., (42) Daft St., (43) Hillcrest Ave., (44) Yunker
St., (45) Miller Rd., (46) Grovenburg Rd., (47) Kenbrook Rd.,
(48) Eaton Rapids Rd., (49) Miller Rd., (50) Wise Rd., (51)
high tension power line, (52) Horace Rd., (53) Hawes Ave., (54)
high tension power line, (52) Horace Rd., (53) Hawes Ave., (54)
Eaton Rapids Rd., (55) Delhi-Lansing township line, (56) Hughes
Rd., (57) Moffitt St., (58) Turner Rd., (59) Delhi-Lansing township
hine, (60) Pleasant Grove Rd.,
(61) Maple Rd., (62) Wise Rd., (63) Delhi-Lansing township
line, (64) Eaton-Ingham County line, (65) Holmes Rd., (66)
Deerfield Ave., (67) Fauna Ave., (68) Viking Rd., (69) Dunlap
St., (70) Pleasant Grove Rd., (71) Hillcrest St., (72) South Logan
St., (73) corporate limits of Lansing, (74) G. T. W. R. R., (75)
Charlotte Rd. (U. S. Hwy. 27, State Hwy. 78), (76) Bridge St.,
(77) West Saint Joseph St., (78) Dibble Blvd., (79) West Michigan
Ave., (80) Eaton-Ingham County line, (81) West Saginaw St.,
(82) corporate limits of Lansing.
Outlying urbanized parts: (83) Harriet Ave., (84) Hoover St.,
(85) Richard Ave., (86) Ivan St., (87) Iris Ave., (88) West Saginaw
St., (89) Maycroft Rd., (90) Arden St., (91) Robins Rd., (92)
West Saginaw St., (93) Towar Ave., (94) Biber St., (95) Pollard
Ave., (96) Birch Row Dr., (97) Hart St., (98) Lake Lansing Rd.

### Kalamazoo Urbanized Area

Main urbanized part: (1) Corporate limits of Parchment, (2)
Everett St., (3) Regent St., (4) Stemnard St., (5) Harmon St.,
(6) Collingwood St., (7) extension of Bracket St. and Bracket St.,
(8) C. K. & S. R. R., (9) Harmon St., (10) Riverview Dr., (11)
corporate limits of Parchment, (12) Parchmount St., (13) Clarnan
St., (14) Corlot St., (15) Mt. Olivet Rd., (16) Glendale Blvd.,
(17) Onadaga Ave., (18) Walker Ave., (19) corporate limits of
Parchment, (20) Kalamazoo River,
(21) corporate limits of Kalamazoo, (22) Humphrey St., (23)
Wayside Dr., (24) extension of Gertrude St. and Gertrude St.,
(25) Baker Dr., (26) Mulhern St., (27) unnamed street, (28)
Edna Blvd., (29) Nazareth Rd., (30) Francis Ave., (31) Leigh
Ave., (32) East Main St., (33) Ashley Dr., (34) Charles Ave.,

(35) The Dells, (36) Chicago Ave., (37) Schippers Lane, (38) Michigan Ave. (U. S. Hwy. 12-A), (39) M. C. R. R. (40) extension

Michigan Ave. (U. S. Hwy. 12-A), (39) M. C. R. R. (40) extension of School St. and School St.,
(41) Orchard Ave. North, (42) Woodward Ave., (43) Michigan Ave. (U. S. Hwy. 12-A), (44) Lawndale Ave. and Lawndale Ave. extension, (45) Morrow Lake, (46) extension of private road and private road, (47) Cooks Rd., (48) Tuinien Rd., (49) Juday St., (50) Hatfield Rd., (51) Roe St., (52) Celery St., (53) River St., (54) High St., (55) Harway Ave., (56) Lake St., (57) Summer St., (58) Kalamazoo River, (59) Allen Creek, (60) Brookfield St.,
(61) Crossfield Ave., (62) Market St., (63) Olmstead Rd., (64) Franklin St., (65) Comstock-Kalamazoo townshin line, (66) Miller

Franklin St., (65) Comstock-Kalamazoo township line, (66) Miller Franklin St., (65) Collistock-Ratanazdo township file, (66) Miller St., (67) corporate limits of Kalamazoo, (68) Gibson St., (69) Cambridge Dr., (70) Whittier Dr., (71) Cork St., (72) Pennsyl-vania R. R., (73) Milham Rd., (74) N. Y. C. R. R., (75) Kala-mazoo-Portage township line, (76) Westendge Ave. (U. S. Hwy. 131), (77) Parker Ave., (78) Duke St., (79) Parker Ave., (80) Old Colony Rd., (81) Hiller del, Dr. Fert, (80) Hillerdel, Dr. Sand, (80) I.

(81) Hillandale Dr. East, (82) Hillandale Dr. South, (83) Lakeside Dr., (84) property line of Kalamazoo Country Club, (85) Hazel Ave., (86) Ruthin St., (87) Stevens Ave., (88) Oakland Dr.,

Hazel Ave., (86) Ruthin St., (87) Stevens Ave., (88) Oakland Dr.,
(89) Edgewood Dr., (90) Madison St., (91) Springmont Ave. and
Springmont Ave. extension, (92) Wood St., (93) Parkview Ave.,
(94) Wellington Rd., (95) Brooklyn Blvd., (96) LorraineAve.,
(97) Broadway Ave., (98) Winchell Ave., (99) corporate limits of
Kalamazoo, (100) Vande Giessen Rd.,
(101) M. C. R. R., (102) extension of Glenwood Ave. and
Glenwood Ave., (103) Cherry Ave., (104) California Ave., (105)
Michigan Ave., (106) Rankin Ave., (107) Wilbur St., (108)
Gilkison Ave., (109) Michigan Ave., (110) corporate limits of
Kalamazoo, (111) Academy St., (112) Dartmouth St., (113)
Grove St., (114) Gilkison Ave., (115) Main St., (116) Nichols
St., (117) Grace Rd., (118) Coolidge Ave., (119) Maskell St.,
(120) Fletcher Ave.,
(121) Hillsdale Ave., (122) Pinehurst Blvd., (123) Alamo Ave.,

(121) Hillsdale Ave., (122) Pinehurst Blvd., (123) Alamo Ave., (124) corporate limits of Kalamazoo, (125) Pennsylvania R. R., (126) Mosel St., (127) Burdick St. and Burdick St. extension, (128) Allen St., (129) Pennsylvania R. R., (130) Cooper-Kalamazoo township line.

Outlying urbanized part: (131) Westnedge Ave., (132) Boston Ave., (133) Concord St., (134) Milham Rd., (135) Oregon Ave., (136) Idaho Ave.

#### Muskegon Urbanized Area

 Corporate limits of Muskegon, (2) Muskegon Lake (corporate limits of Muskegon), (3) corporate limits of North Muskegon, (4) U. S. Hwy. 31 (Memorial Causeway), (5) corporate limits of Muskegon, (6) Harvey Ave., (7) corporate limits of Muskegon, (8) Marquette Ave., (9) Sheridan Dr., (10) Evanston Ave., (11) Woodward Dr., (12) Keating Ave., (13) Interwood Ave., (14) Evanston Ave., (15) Laketon Ave., (16) corporate limits of Muskegon-Norton township line, (19) Fruitport-Muskegon township line, (20) Pennsylvania R. R., (21) Extension of Griffin St. and Griffin St., (22) Broadway Ave., (23) Fruitport-Norton township line, (24) extension of Cleveland Ave. and Cleveland Ave., (25) Bailey St., (26) Summit Ave., (27) corporate limits of Muskegon Heights, (28) U. S. Hwy. 31, (29) Old Kent Rd., (30) P. M. R. R., (31) Fruitport Rd., (32) U. S. Hwy. 31, (33) Hile Rd. (Ransford Rd.), (34) Martin Rd., (35) Randall Rd., (36) Airport Rd., (37) property line of Muskegon County Airport, (38) Mona Lake, (39) Little Black Creek, (40) Hoyt St., (1) Corporate limits of Muskegon, (2) Muskegon Lake (cor-

Hoyt St.

(41) Corporate limits of Muskegon Heights, (42) Norton Ave.,
(43) corporate limits of Roosevelt Park, (44) Roosevelt Rd.,
(45) Seminole Rd., (46) McCracken St., (47) Lincoln St. (Iroquois Rd.).

#### Pontiac Urbanized Area

Main urbanized part: (1) Corporate limits of Pontiac, (2) Joslyn Rd., (3) Vinewood St., (4) Hazelmary St., (5) corporate limits of Pontiac, (6) Auburn Rd., (7) Rosetta Ct., (8) Churchill

St., (9) Auburn Rd., (10) Clinton River, (11) Hamlin Rd., (12) Avon-Pontiac township line, (13) G. T. W. R. R., (14) York St., (15) Auburn Rd., (16) Eastwood St., (17) Woodcrest St., (18) Avon-Pontiac township line, (19) Grey Rd., (20) G. T. W. R. R., (21) Squirrel Rd., (22) Bloomfield-Pontiac township line, (23) Detroit Edison Co. right-of-way, (24) G. T. W. R. R., (25) cor-porate limits of Pontiac, (26) Telegraph Rd., (27) Dorchester St., (28) Lafayette St., (29) Ward Rd., (30) corporate limits of Sylvan Lake, (31) G. T. W. R. R., (32) property line of Golf Course, (33) Pine Lake Rd., (34) Orchard Lake Rd., (35) corporate limits of Orchard Lake, (excluding Orchard Lake), (36) Cass Lake, (37) Waterford-West Bloomfield township line, (38) corporate limits of Sylvan Lake, (39) corporate limits of Pontiac, (40) Sylvan Lake, Sylvan Lake,

(41) Unnamed stream, (42) Otter Lake, (43) Otter Beach Dr., (44) Cass Lake Rd., (45) Cass Elizabeth Rd., (46) Elizabeth Lake, (47) unnamed stream, (48) Crescent Lake, (49) extension of North St. and North St., (50) Theda St., (51) Division St., (52) Dorothy St., (53) Elizabeth Lake Rd., (54) Davie St., (55) Lake St., (56) Farrington St., (57) Otter St., (58) Frances St., (59) Elizabeth Lake Rd.

Lake Rd.
Outlying urbanized parts: (60) Allerton St., (61) Walton Blvd.,
(62) Joyce St., (63) Pontiac Rd., (64) Auburn Rd., (65) Gilbert
St., (66) Taft St., (67) Crooks Rd., (68) Alice St. and Alice St.
extension, (69) Johns St., (70) Chalmers St., (71) Corey St.,
(72) Nash St., (73) Sinclair St., (74) Tyrone St., (75) PontiacLake
Rd., (76) Scott Lake Rd., (77) Watkins Lake Rd.,
(78) Williams St., (79) property line of Dostal Foundry Co.,
(80) G. T. W. Rwy., (81) Scott Lake Rd., (82) Dixie Hwy. (U. S.
Hwy. 10), (83) G. T. W. Rwy., (84) Williams Lake Rd., (85)
Dixie Hwy. (U. S. Hwy. 10), (86) Woodlawn St., (87) Midland St.,
(88) Meinrad St., (92) unnamed road, (93) Loon Lake Dr., (91)
Cosyburn St., (92) unnamed road, (93) Loon Lake, (94) unnamed
canal, (95) Silver Lake, (96) unnamed canal, (97) Silver Lake
Rd., (98) Dixie Hwy. (U. S. Hwy. 10).

#### Saginaw Urbanized Area

Main urbanized part: (1) Corporate limits of Saginaw, (2) Charles St. and Charles St. extension, (3) P. M. R. R., (4) Her-mansau St., (5) Shattuck Rd., (6) Hanchett St., (7) Meadow Lawn St., (8) Church St., (9) Maple St., (10) Reserve Ave., (11) property line of Michigan Sugar Co., (12) Oak St., (13) Monroe St., (14) Maple St., (15) McKinley St., (16) Hickory St., (17) Jefferson St., (18) Carrollton-Zilwaukee township line, (19) Center St. (20) Westewalt Ave.

Jefferson St., (18) Carrollton-Zilwaukee township line, (19) Center St., (20) Westervelt Ave., (21) extension of Schust Rd. and Schust Rd., (22) Sherman Rd., (23) Tittabawasee St., (24) North Webster St., (25) Shepard St., (26) Adams St., (27) Jones St., (28) Westervelt Ave., (29) Koch-ville Rd. and Kochville Rd. extension, (30) Saginaw River and Buena Vista-Zilwaukee township line, (31) corporate limits of Saginaw, (32) North 23d St., (33) Hack Rd., (34) Outer Dr., (35) Cherry St., (36) 26th St., (37) Burt St., (38) corporate limits of Saginaw, (39) P. M. R. R., (40) extension of Wigen St. and Wigen St..

Saginaw, (39) P. M. R. R., (40) extension of wigen be, and the st.,
(41) Dixie Hwy., (42) Bridgeport-Buena Vista township line,
(43) corporate limits of Saginaw, (44) property line of Mt. Olivet Cemetery, (45) Washington Rd., (46) Jefferson Rd., (47) Huntington Rd., (48) State Hwy. 13, (49) corporate limits of Saginaw, (50) property line of Barry Airport, (51) Michigan Ave., (52) Pacelli Ave., (53) Green St., (54) Albert St., (55) M. C. R. R., (56) North Center Rd., (57) Gratiot Rd., (58) property line of Saginaw, (61) Brockway Rd., (62) Coolidge Ave., (63) Victor St., (64) Westwood Dr., (65) Ironwood St., (66) McArthur St., (67) Wall St., (68) Westwood St. (Golf St.), (69) U. S. Hwy. 10, (70) North Center Rd., (71) Weiss St.
Outlying urbanized part: (72) Saginaw-Thomas township line, (73) James-Thomas township line, (74) Dutch Rd., (75) Miller

(73) James-Thomas township line, (74) Dutch Rd., (75) Miller Rd., (76) Gratiot Rd., (77) Trumbull Rd., (78) McGligott Rd., (79) South River Rd., (80) Gratiot Rd.

# Minnesota

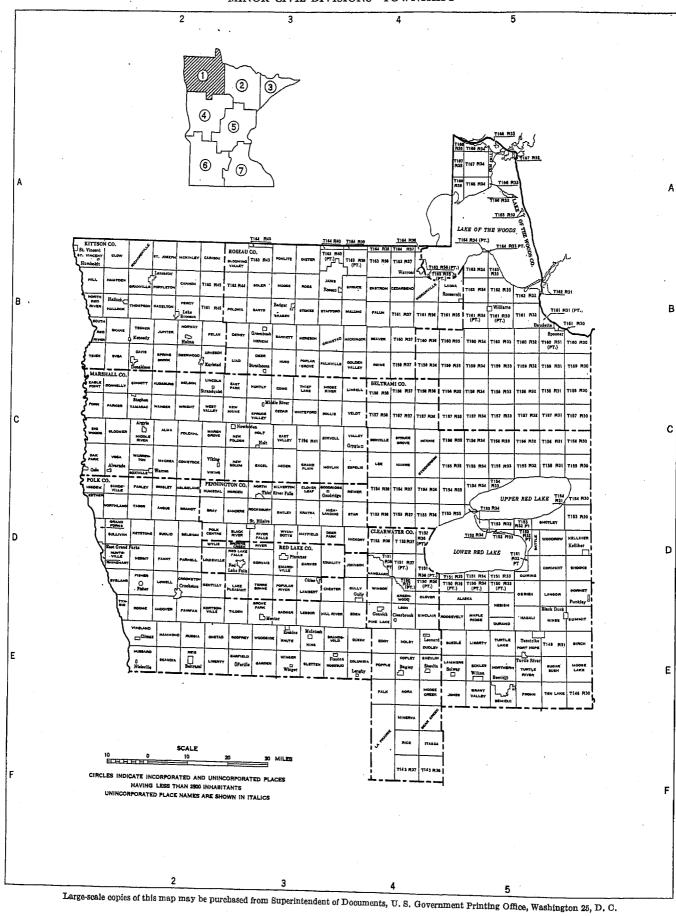
### LIST OF TABLES

### [Page numbers listed here omit the State prefix number which appears as part of the page number for each page. The prefix for this State is 23]

Table	Page
1Population of Minnesota, urban and rural: 1850 to 1950	9
2.—Population in groups of places according to size: 1950	- 9
3.—Population in groups of places according to size: 1900 to 1950	10
4.—Population of incorporated places of 10,000 or more from earliest census to 1950	11
5.—Area and population of counties, urban and rural: 1930 to 1950	12
6.—Population of counties by minor civil divisions: 1930 to 1950	13
6.—Population of all incorporated places and of unincorporated places of 1,000 or more: 1950 and 1940.	26
7.—Population of all incorporated places and of uninter plated places of 1,000 of motor 2000 and 2000	29
8.—Population of cities of 5,000 or more, by wards: 1950	30
9.—Population of urbanized areas: 1950	00

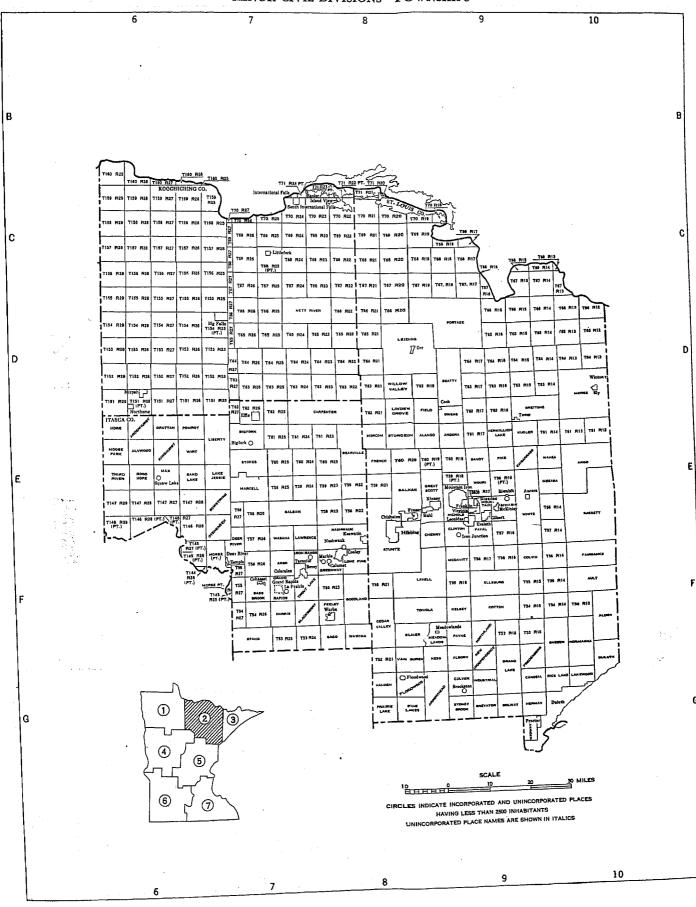
23-1

MINOR CIVIL DIVISIONS-TOWNSHIPS




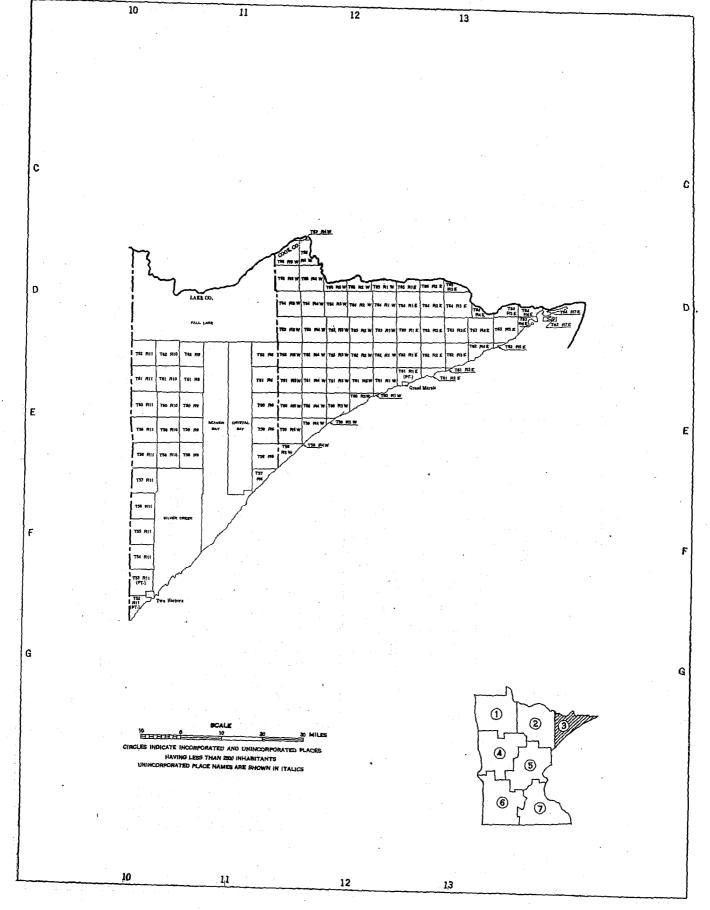
### MINNESOTA—SECTION 2

MINOR CIVIL DIVISIONS-TOWNSHIPS



## MINNESOTA-SECTION 3

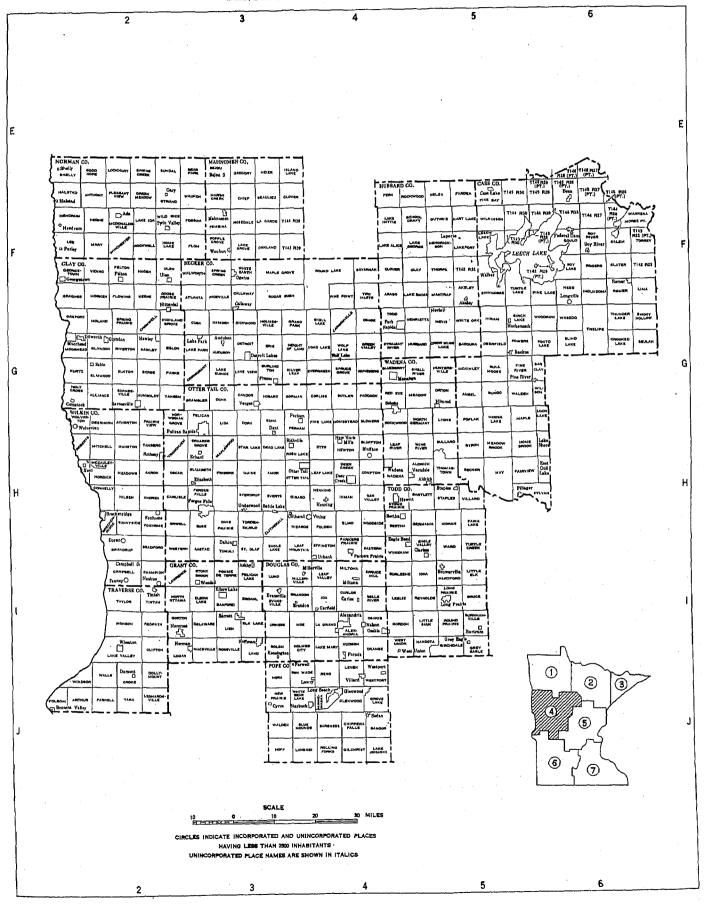




ł

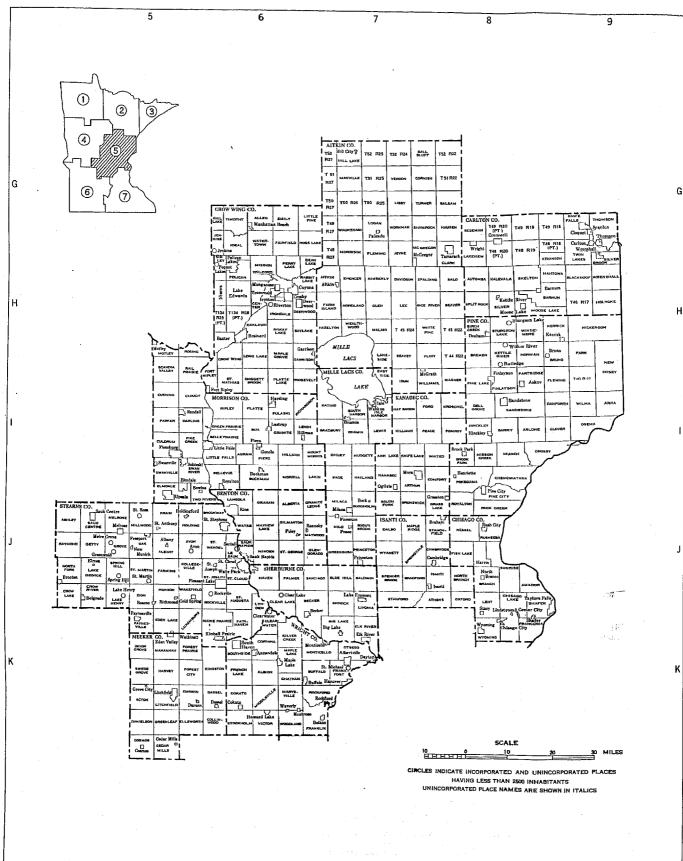
### MINNESOTA—SECTION 4

MINOR CIVIL DIVISIONS-TOWNSHIPS



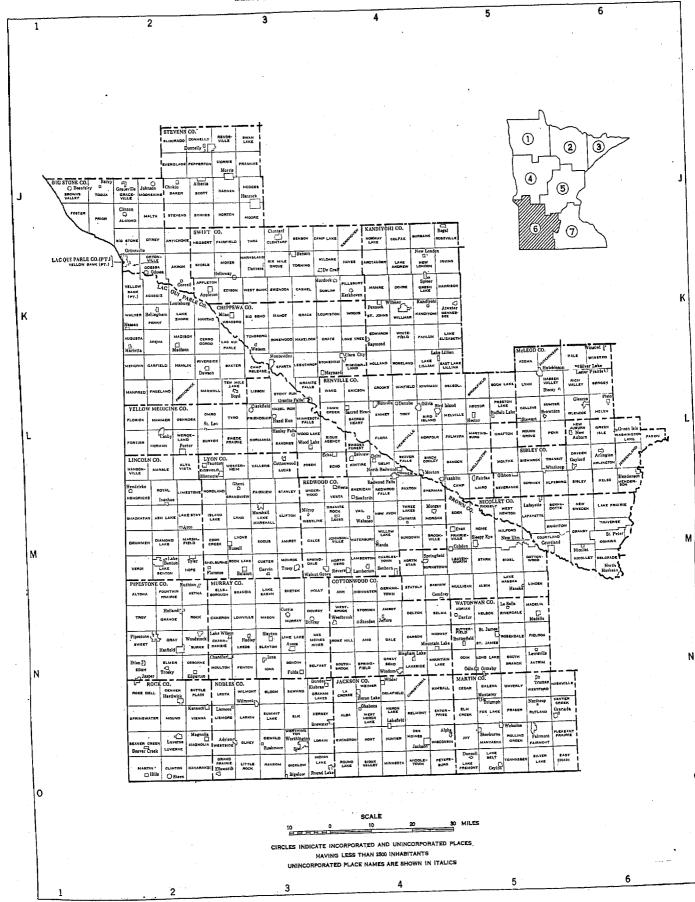
### MINNESOTA—SECTION 5

### MINOR CIVIL DIVISIONS-TOWNSHIPS



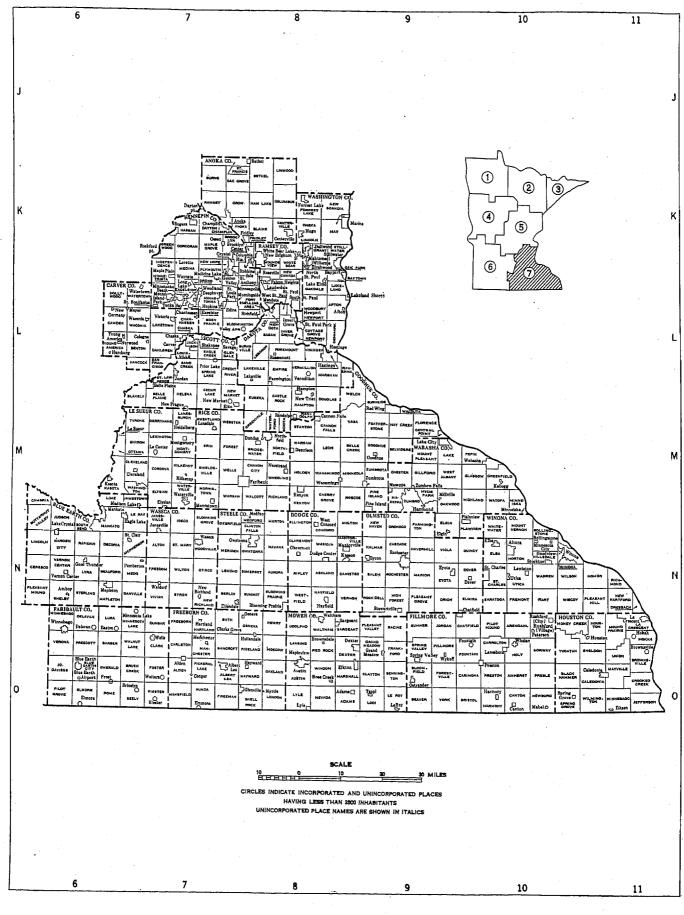
### MINNESOTA-SECTION 6

MINOR CIVIL DIVISIONS—TOWNSHIPS



### MINNESOTA—SECTION 7

#### MINOR CIVIL DIVISIONS-TOWNSHIPS



### Table 1 .- POPULATION OF MINNESOTA, URBAN AND RURAL: 1850 TO 1950

[For description of new and old urban definitions, see text. Minus sign (-) denotes decrease. Percent not shown where base is less than 100]

	,	The State			Urban	territory		R	ural territor:	y	Percent	of total
Census dato	Population	Increase o ceding		Number of urban	Population	Increase ceding		Population	Increase ceding		Urban	Rural
		Number	Percent	places 1		Number	Percent		Number	Percent		
New urban definition, 1950 (Apr. 1).	2, 982, 483	100, 183	6, 8	· 91	² 1, 624, 914			1, 357, 569			54. 5	45.5
Old urban definition: 1960 (Apr. 1)	2, 792, 300 2, 563, 953 2, 387, 125	190, 183 228, 347 176, 828 311, 417 324, 314	6.8 8.9 7.4 15.0 18.5	73	1, 607, 446 1, 390, 098 1, 257, 616 1, 051, 593 850, 294	217, 348 132, 482 206, 023 201, 299 252, 194	$15.\ 6\\10.\ 5\\19.\ 6\\23.\ 7\\42.\ 2$	1, 375, 037 1, 402, 202 1, 306, 337 1, 335, 532 1, 225, 414	$\begin{array}{r} -27,165\\ 95,865\\ -29,195\\ 110,118\\ 72,120\end{array}$	-1.9 7.3 -2.2 9.0 6.3	53. 9 49. 8 49. 0 44. 1 41. 0	46. 1 50. 2 51. 0 55. 9 59. 0
1900 (June 1) 1890 (June 1) 1880 (June 1) 1870 (June 1) 1860 (June 1) 1860 (June 1)	1, 810, 283 780, 773 439, 706	441, 111 529, 510 341, 067 267, 683 165, 946	33.7 67.8 77.6 155.6 2730.7	37 23 14 11 3	598, 100 443, 049 148, 758 70, 754 16, 223	155, 051 294, 291 78, 004 54, 531 16, 223	35. 0 197. 8 110. 2 336. 1	$\begin{array}{c} 1,153,294\\ 867,234\\ 632,015\\ 368,952\\ 155,800\\ 6,077\end{array}$	286,060 235,219 263,063 213,152 149,723	33.0 37.2 71.3 136.8 2463.8	34, 1 33, 8 19, 1 16, 1 9, 4	65. 9 66. 2 80. 9 83. 9 90. 6 100. 0

A ccording to the new urban definition, the urban population comprises persons residing in urban territory but not necessarily in an urban place, which is defined as an incorporated place of 2,500 or more, or an unincorporated place of 2,500 or more located outside an urbanized area.¹ Under the old definition, incorporated places of 2,500 or more and places urban under special rule are classified as urban places. There were no places urban under special rule in Minnesota,
 Includes 17,468 persons in urban territory outside of urban places.
 The Territory of Minnesota in 1850 included a considerable part of the area of the present States of North and South Dakota and a small part of Nebraska.

# Table 2.- POPULATION IN GROUPS OF PLACES ACCORDING TO SIZE: 1950

Type of area and size of place	Number of places	Population	Percent of total popula- tion	Percent of total	Type of area and size of place	Number of places	Population	Percent of total popula- tion	Percent of total
The State	(1)	2, 982, 483	100.0	100.0	Urban, total—Con. Outside urbanized areas Places of 25,000 to 50,000	72 3 12	<b>532</b> , 449 83, 326 171, 505	17.9 2.8 5.8	32.8 5.1 10.6
Within urbanized areas	81	1, 092, 465 937, 578 521, 718	36.6 31.4 17.5	67.2 57.7 32.1	Places of 10,000 to 25,000 Places of 5,000 to 25,000 Places of 5,000 to 10,000 Places of 2,500 to 5,000 Rural, total		164, 726 112, 892 1, 357, 569	5.5 3.8 45.5	10. 1 6. 9 100. 0
Cities of 250,000 to 500,000 Cities of 100,000 to 250,000 Cities of 50,000 to 100,000 Cities under 50,000	1	311, 349 104, 511	10.4 3.5	19.2 6.4	Places under 2,500	686 20	402, 274 43, 975 69, 729 83, 299	13.5 1.5 2.3 2.8	29,6 3,2 5,1 6,1
Urban fringes, total Incorporated places of 2,500 or more Incorporated places of 10,000 to 25,000.	16 4	154, 887 137, 419 67, 344	5.2 4.6 2.3 1.7	9.5 8.5 4.1 3.1	Places of 1,500 to 2,000 Places of 1,500 to 2,000 Places of 1,000 to 1,500 Places under 1,000 Other rural territory	559	83, 233 205, 271 955, 295	6.9 32.1	15.1 70.4
Incorporated places of 5,000 to 10,000- Incorporated places of 2,500 to 5,000- Incorporated places under 2,500- Incorporated places of 2,000 to 2,500	5 6 2	51, 170 18, 905 9, 727 4, 650 3, 371	0.6 0.3 0.2 0.1	1.2	Urbanized areas, total	2		36.6	
Incorporated places of 1,500 to 2,000 Incorporated places of 1,000 to 1,500 Incorporated places under 1,000 Unincorporated territory		1,033 667 7,741	0.3	0.1	A reas of 500,000 to 1,000,000 A reas of 250,000 to 500,000 A reas of 100,000 to 220,000 A reas of 50,000 to 100,000	1	107, 364	3, 6	9.8

¹ There were 91 places of 2,500 or more.

### **23-1**0

### MINNESOTA

### Table 3.-POPULATION IN GROUPS OF PLACES ACCORDING TO SIZE: 1900 TO 1950

	19	50					
Subject and class of place	New urban definition	Old urban definition	1940	1930	1920	1910	1900
NUMBER OF PLACES							
Urban territory Places of 2,500 or more	97	91 91	78	73	<u>59</u> 59	48	<u> </u>
Places of 500,000 to 1,000,000		1 1	2	2	1	1	
Places of 50,000 to 250,000 Places of 50,000 to 100,000 Places of 25,000 to 50,000	1	1	1	1	1	1	21
Places of 10,000 to 25,000 Places of 5,000 to 10,000 Places of 2,500 to 5,000 Places under 2,500 to 5,000	16 31 38 6	16 31 38	11 29 34	11 18 41	8 16 32	5 16 24	3 11 20
Rural territory	686	691	667	655	633	596	414
Places of 1,000 to 2,500 Places under 1,000	127 559	131 5f0	119 548	93 562	105 528	95 501	80 328
Cumulative summary: Places of 500,000 or more Places of 250,000 or more Places of 100,000 or more Places of 50,000 or more	23	1 2 3 3	2 3 3	2 3 3	1 2 3	1 2 3	2
Places of 25,000 or more Places of 10,000 or more Places of 5,000 or more Places of 2,500 or more Places of 2,500 or more	22	6 22 53 91	4 15 44 78	8 14 32 73	3 11 27 59	3 8 24 48	3 3 6 17 37
POPULATION Urban territory	1, 624, 914	1,607,446	1,390,098	1, 257, 616	1,051,593	850, 294	598, 100
Places of 2,500 or more	1,607,446	1, 607, 446 521, 718	1, 390, 098	1, 257, 616	1, 051, 593	850, 294	598, 100
Places of 50,000 to 200,000	104, 511	521, 718 311, 349 104, 511 83, 326	780, 106 101, 065 26, 312	735, 962 101, 463	380, 582 234, 698 98, 917	301, 408 214, 744 78, 466	365, 783 52, 969
Places of 10,000 to 22,000. Places of 5,000 to 10,000. Places of 25,000 to 10,000. Places of 2,500 to 5,000. Other urban territory	238, 849	238, 849 215, 896 131, 797	170, 763 197, 732 114, 120	159, 580 123, 500 137, 111	111, 525 114, 851 111, 020	60, 219 115, 083 80, 374	42, 631 72, 066 64, 651
Rural territory	1,357,569	1, 375, 037	1, 402, 202	1, 306, 337	1, 335, 532	1, 225, 414	1, 153, 294
Places of 1,000 to 2,500	197, 003 205, 271 955, 295	204, 336 205, 938 964, 763	181,875206,6531,013,674	135, 139 205, 208 965, 990	164, 245 204, 024 967, 263	147, 170 178, 996 899, 248	130, 527 132, 515 890, 252
Cumulative summary: Places of 50,000 or more Places of 250,000 or more Places of 250,000 or more Places of 50,000 or more Places of 50,000 or more Places of 25,000 or more Places of 10,000 or more Places of 50,000 or more Places of 50,000 or more Places of 50,000 or more Places of 5,000 or more	- 833,067 937,578 937,578 937,578 1,020,904 1,259,753	521, 718 833,067 937, 578 937, 578 937, 578 1, 020, 904 1, 259, 753 1, 475, 649 1, 607, 446	780, 106 881, 171 881, 171 907, 483 1, 078, 246 1, 275, 978 1, 390, 098	735, 062 837, 425 837, 425 837, 425 997, 005 1, 120, 505 1, 257, 616	380, 582 615, 280 714, 197 714, 197 825, 722 940, 573 1, 051, 593	301, 408 516, 152 594, 618 554, 618 654, 837 769, 920 850, 294	365, 783 418, 752 418, 752 401, 383 533, 449 598, 100
PERCENT OF TOTAL POPULATION							
Urban territory		53.9	49.8	49.0	44.1	41.0	34. 1
Places of 500,000 to 1,000,000 Places of 200,000 to 500,000 Places of 100,000 to 250,000 Places of 50,000 to 100,000	- 17.5 - 10.4 - 3.5	53.9 17.5 10.4 3.5	27.9	49, 0 28, 7 4. 0	44.1 15.9 9.8	41.0 14,5 10.3	34, 1 20, 9 3, 0
Places of 25,000 to 50,000 Places of 10,000 to 25,000 Places of 5,000 to 10,000 Places of 2,500 to 5,000 Places of 2,500 to 5,000 Other urban territory	- 2.8 - 8.0 - 7.2 - 4.4	7.2	6.1	6.2 4.8 5.3	4.1 4.7 4.8 4.7	3.8 2.9 5.5 3.9	2. 4 4. 1 3. 7
Rural territory	1		50,2	51.0	55, 9	59.0	65.9
Places of 1,000 to 2,500 Places under 1,000 Other rural territory	- 6.6	6.9	6.5	5.3 8.0 37.7	6.9 8.5 40.5	7.1 8.6 43.3	7.5 7.6 50.8
Cumulative summary: Places of 500,000 or more. Places of 250,000 or more. Places of 100,000 or more. Places of 25,000 or more. Places of 25,000 or more. Places of 5,000 or more. Places of 5,000 or more. Places of 5,000 or more. Places of 2,500 or more.	- 27.9 - 31.4 - 31.4 - 34.2 - 42.2	27. 9 31. 4 31. 4 34. 2 42. 2 49. 5	27.9 31.6 31.6 32.5 38.6 45.7	28. 7 32. 7 32. 7 32. 7 32. 7 32. 7 32. 7 32. 7 32. 7 32. 7	15.9 25.8 29.9 29.9 34.6 39.4 44.1	14.5 24.9 28.6 28.6 31.5 37.1 41.0	20. 9 23. 9 23. 9 26. 3 30. 5 34. 1

# Table 4 .-- POPULATION OF INCORPORATED PLACES OF 10,000 OR MORE FROM EARLIEST CENSUS TO 1950

[Minus sign (-) denotes decrease. Percent not shown where base is less than 100]

		Increase	over pre-		Denulo	Increase ceding	over pre- census	Incorporated place and	Popula-	Increase of ceding	
Incorporated place and census year	Popula- tion	Number	census Percent	Incorporated place and census year	Popula- tion	Number	Percent	census year	tion	Number	Percent
Albert Lea city: 1950 1940 1930	13, 545 12, 200 10, 169 8, 056	1, 345 2, 031 2, 113 1, 864	11. 0 20. 0 26. 2 30. 1	Hibbing village—Con. 1920 1910 1900	15, 089 8, 832 2, 481	6, 257 6, 351	70. 8 256. 0	Rochester city: 1950 1940 1930 1920 1910	29, 885 26, 312 20, 621 13, 722 7, 844	3, 573 5, 691 6, 899 5, 878 1, 001	13.6 27.6 50.3 74.9 14.6
1920 1910 1900 1800 1880 1870 1870 1860		1, 692 1, 195 1, 339	37. 6 36. 2 68. 1	Mankato city: 1950 1940 1930 1920 1910	18, 809 15, 654 14, 038 12, 469 10, 365	$\begin{array}{c} 3, 155 \\ 1, 616 \\ 1, 569 \\ 2, 104 \\ -234 \\ 1, 761 \end{array}$	$20.2 \\ 11.5 \\ 12.6 \\ 20.3 \\ -2.2 \\ 19.9$	1950	1	1, 522 218 1, 150 2, 529	28.6 4.3 29.1 177.6
Austin city: 1950 1940 1930 1920 1010	23, 100 18, 307 12, 276 10, 118 6, 960	4, 793 6, 031 2, 158 3, 158 1, 486	26, 2 49, 1 21, 3 45, 4 27, 1	1920 1910 1800 1880 1880 1870 Minneapolis city: 1950	FO1 (710	29, 348	59. 2 59. 4 	St. Cloud city: 1940	$\begin{array}{c} 28,410 \\ 24,173 \\ 21,000 \\ 15,873 \\ 10,600 \\ 8,663 \\ 7,686 \end{array}$	$\begin{array}{c} 4,237\\ 3,173\\ 5,127\\ 5,273\\ 1,937\\ 977\\ 5,224\end{array}$	$ \begin{array}{c} 17.5\\ 15.1\\ 32.3\\ 49.7\\ 22.4\\ 12.7\\ 212.2 \end{array} $
1890 1880 1870 1860	5, 474 3, 901 2, 305 2, 039 200	1, 573 1, 596 266 1, 839	40. 3 69. 2 13. 0 919. 5	1950 1940 1930 1920 1910 1900 1890 1880 1870 1870 1870 1870 1860	492, 370 464, 356 380, 582 301, 408 202, 718 164, 738	28, 014 83, 774 79, 174 98, 690 37, 980 117, 851	6.0 22.0 26.3 48.7 23.1 251.4 258.8	man and the strength of the		301 14,907 3,027	13.9 192.7 64.3
Bemidji city: 1950 1940 1930 1920 1910 1900	10,001 9,427 7,202 7,086 5,099 2,183	1, 987 2, 916	30.9 1.8 39.0	Moorhead city: 1950	14, 870	5, 879	409.6	St. Louis Park Vinage:           1950		418 826	106, 5 30, 9 31, 5 165, 5
Brainerd city: 1950	12, 037 12, 071 10, 221	1,850 630 1,065 1,002	18.1 6.6 12.5 13.3	1940 1930 1920 1910 1900 1890		1,931 880 1,110 1,642	33,8 18,2	1930 1920 1910 1900 1900	163,064	16, 130           36, 908           19, 954           51, 679           529, 909           91, 683	221.1
		3 1 3, 440 5	$\begin{array}{c ccccccccccccccccccccccccccccccccccc$	1920	8, 69 7, 65 7, 25 5, 65 5, 56	$egin{array}{cccc} 4 & 1,040 \ 4 & 400 \ 2 & 1,59 \ 8 & 90 \ 1 & 1,71 \ \end{array}$	$ \begin{array}{c ccccccccccccccccccccccccccccccccccc$	1870 1860 1850	1, 11	9, 629 1 9, 289 2 9 4, 068	92.6 835.3 34.3
Duluth city: 1950	78, 46 52, 96 33, 11 33, 48 3, 13	6 25, 49 9 19, 85 5 29, 63 3 35 1 3, 05	$egin{array}{ccccc} 7 & 48.1 \ 4 & 60.0 \ 2 & 850.8 \ 2 & 11.2 \ \end{array}$	1880 1870 Red Wing city: 1950	3, 16 2, 07	1 1,09 0 5 68	3 6.9	7 1940 1930 1920 1910 9 1890	11,84 10,00 6,86 4,51 2,32	9 3, 149 0 2, 350 0 2, 188 2 80	45.9 52.1 94.2
Faribault city: 1950 1940 1930 1920 1910 1900 1890	16, 02 14, 52 12, 76 11, 08 9, 00	$\begin{array}{c ccccccccccccccccccccccccccccccccccc$	$\begin{array}{c c c c c c c c c c c c c c c c c c c $	1920 1910 1900 1800 1880 1880 1870 1870	9,62 8,65 9,04 7,55 6,29 6,29 5,87 4,26	$ \begin{bmatrix} 99\\ 97\\ -41\\ 8\\ 1, 52\\ 55\\ 1, 23\\ 94\\ 41\\ 76\\ 1, 61\\ 30\\ 3, 10 \end{bmatrix} $	$\begin{array}{c ccccccccccccccccccccccccccccccccccc$	5         Virginia city:           5         1950           2         1940	11.96	$\begin{array}{c ccccc} 4 & 30 \\ 3 & -2,05 \\ 2 & 3,54 \\ 3 & 7,51 \end{array}$	$\begin{array}{c ccccccccccccccccccccccccccccccccccc$
1880 1870 Fergus Falls city: 1950 1940 1930	5, 4 3, 0 3, 0 12, 9 10, 8 9, 3	15 2, 37 15 17 2, 06 18 1, 41 39 1, 80	70 77.1 39 19. 59 15. 08 23.	Richfield village:           1950           1940           1940           1930           8           1920	17, 5 17, 5 3, 7 1, 3 1, 3 2, 4	02 13, 75 78 2, 4 01 1, 1	$   \begin{array}{c cccccccccccccccccccccccccccccccccc$	4 1930	22, 40 20, 84 19, 14 18, 55 19, 7 18, 20	$\begin{array}{c ccccccccccccccccccccccccccccccccccc$	0 7.8 17 8.9 10 3.0 115.7 10 8.9 10 8.
1920 1910 1900 1800 1880 Hibbing village:	6, 8 6, 0 3, 7 1, 6	87 81 72 2, 30 72 2, 11 36	15 13. 00 61. 37 130.	4 0 7 <b>Robbinsdale city:</b> - 1950 1940 1930	11, 2 6, 0 4, 4	89 5, 2 18 1, 5 27 3, 0	$     \begin{array}{cccc}       91 & 35. \\       58 & 223. \\       04 & 79. \\     \end{array} $	1880 1870 9 4 4 0		08 3,01 92 4,72 64	
1950 1940 1930	16, 8	85 7	090. 19 4. 77 3.	6    1910	7	65 2 20	45 47	.1			

¹ Not returned separately. ² Includes population of Duluth village (2,645), set apart by act of the legislature, Feb. 23, 1877, but again made a part of the city by act of Mar. 2, 1887 ³ Includes population of Duluth village (2,645), set apart by act of the legislature, Feb. 23, 1877, but again made a part of the city by act of Mar. 2, 1887 ⁴ Figures for 1940 and 1930 corrected by the exclusion of the population (2,672 in 1940, 2,043 in 1930) of Fort Snelling Military Reservation.

## Table 5.—AREA AND POPULATION OF COUNTIES, URBAN AND RURAL: 1930 TO 1950

MINNESOTA

[Figures in italics are shown only for those counties where change in definition affects urban and rural classification. Minus sign (-) denotes decrease. Percent not shown where less than 0.1 or where base is less than 100]

					Total pop	ulation			Urba	n populat	lón	Ru	ral populat	ion	Percent	urban
County	Map refer- ence	Land arca in square	195	0			Percent	increase								
-	(see p. 23-2)	miles, 1950	Total	Per square mile	1940	1930	1940 to 1950	1930 to 1940	1950	1940	Percent increase	1950	1940	Percent increase	1950	1940
The State Old urban defini- tion		80,009	2, 982, 483	37.3	2, 792, 300	2, 563, 953	6.8	8.9	1, 624, 914 1, 607, 446	1, 890, 098	15.6	1, 357, 569 1, <i>375, 03</i> 7	1, 402, 202	-1.9	54, 5 <i>53</i> , 9	 49. 8
Aitkin Anoka Becker Beltrami Benton	J-7 F-3 C-4	1, 824 425 1, 315 2, 517 404	14, 327 35, 579 24, 836 24, 962 15, 911	7.9 83.7 18.9 9.9 39.4	17, 865 22, 443 26, 562 26, 107 16, 106	15,009 18,415 22,503 20,707 15,056	-19.8 58.5 -6.5 -4.4 -1.2	19.0 21.9 18.0 26.1 7.0	19, 367 5, 787 10, 001 6, 383	12, 461 5, 015 9, 427 5, 735	55.4 15.4 6.1 11.3	14, 327 16, 212 19, 049 14, 961 9, 528	17, 865 9, 982 21, 547 16, 680 10, 371	$ \begin{array}{r} -19.8 \\ 62.4 \\ -11.6 \\ -10.3 \\ -8.1 \end{array} $	54.423.340.140.1	55. 5 18. 9 36. 1 35. (
Big Stone Blue Earth Brown Carlton Carver		510 740 613 860 358	9, 607 38, 327 25, 895 24, 584 18, 155	18.8 51.8 42.2 28.6 50.7	10, 447 36, 203 25, 544 24, 212 17, 606	9, 838 33, 847 23, 428 21, 232 16, 936	$-8.0 \\ 5.9 \\ 1.4 \\ 1.5 \\ 3.1$	6.2 7.0 9.0 14.0 4.0	2, 577 18, 809 15, 200 7, 685	15, 654 11, 666 7, 304	20. 2 30. 3 5. 2	7, 030 19, 518 10, 695 16, 899 18, 155	10, 447 20, 549 13, 878 16, 908 17, 606	$\begin{array}{r} -32.7 \\ -5.0 \\ -22.9 \\ -0.1 \\ 3.1 \end{array}$	26.8 49.1 58.7 31.3	43. 2 45. 7 30, 2
Cass Chippewa Chisago Clay Clearwater		2, 053 582 419 1, 050 1, 005	19, 468 16, 739 12, 669 30, 363 10, 204	9.5 28.8 30.2 28.9 10.2	20, 646 16, 927 13, 124 25, 337 11, 153	15, 591 15, 762 13, 189 23, 120 9, 546	$ \begin{array}{c} -5.7 \\ -1.1 \\ -3.5 \\ 19.8 \\ -8.5 \end{array} $	32.4 7.4 -0.5 9.6 16.8	5, 991 14, 870	5, 220 9, 491	14, 8 56. 7	19, 468 10, 748 12, 669 15, 493 10, 204	20, 646 11, 707 13, 124 15, 846 11, 153	$ \begin{array}{c} -5.7 \\ -8.2 \\ -3.5 \\ -2.2 \\ -8.5 \end{array} $	35.8 49.0	30. 1 37.
Cook. Cottonwood. Crow Wing. Dakota. Old urban definition.	D-11 M-4 G-6 L-8	1,403 640 999 571	2,900 15,763 30,875 49,019	2, 1 24, 6 30, 9 85, 8	3, 030 16, 143 30, 226 39, 660	2, 435 14, 782 25, 627 34, 592	-4.3 -2.4 2.1 23.6	24.4 9.2 17.9 14.7	3, 165 15, 414 31, 301 <i>30, 410</i>	2, 807 15, 025 23, 239	12.8 2.6 30.9	2, 900 12, 598 15, 461 17, 718 <i>18, 609</i>	3,030 13,336 15,201 <i>16,421</i>	$ \begin{array}{r} -4.3 \\ -5.5 \\ 1.7 \\ 18.8 \end{array} $	20 1 49.9 63.9 62.0	17. 49. 58.
Dodge Douglas Faribault Fillmore Freeborn	I-3 N-6 N-9	435 637 713 859 702	$\begin{array}{c} 12,624\\ 21,304\\ 23,879\\ 24,465\\ 34,517\end{array}$	29.0 33.4 33.5 28.5 49.2	12, 931 20, 369 23, 941 25, 830 31, 780	12, 127 18, 813 21, 642 24, 748 28, 741	$\begin{array}{r} -2.4 \\ 4.6 \\ -0.3 \\ -5.3 \\ 8.6 \end{array}$	6, 6 8, 3 10, 6 4, 4 10, 6	6, 319 3, 843 13, 545	5, 051 3, 702 12, 200	25. 1 3. 8 11. 0	12, 624 14, 985 20, 036 24, 465 20, 972	12, 931 15, 318 20, 239 25, 830 19, 580	$ \begin{array}{c c} -2.4 \\ -2.2 \\ -1.0 \\ -5.3 \\ 7.1 \end{array} $	29.7 16.1 39.2	24. 15. 38.
Goodhue Grant Hennepin Old urban definition Houston	I-2 K-7	758 557 565 565	32, 118 9, 542 676, 579 14, 435	42.4 17.1 1,197.5 25.5	31, 564 9, 828 568, 899 14, 735	31, 317 9, 558 517, 785 13, 845	$     \begin{array}{r}       1.8 \\       -2.9 \\       18.9 \\       -2.0 \\     \end{array} $	0.8 2.8 9.9 6.4	10, 645 612, 113 <i>606, 040</i>	9, 962 522, 830	6. 9 15, 9	21, 473 9, 542 64, 466 70, 539 14, 435	21, 602 9, 828 46, 069 14, 735	$ \begin{array}{c} -0.0 \\ -2.9 \\ 53.1 \\ -2.0 \end{array} $	33.1 90.5 <i>89.6</i>	31. 
Hubbard Isanti Itasca Jackson Kanabee	J-7 D-6 N-4	932 442 2, 663 698 525	11, 085 12, 123 33, 321 16, 306 9, 192	11.9 27.4 12.5 23.4 17.5	11, 085 12, 950 32, 996 16, 805 9, 651	9, 596 12, 081 27, 224 15, 863 8, 558	$ \begin{array}{c c} -6.4 \\ 1.0 \\ -3.0 \\ -4.8 \end{array} $	15.5 7.2 21.2 5.9 12.8	3, 027 2, 978 6, 019 3, 313	2, 643 4, 875 2, 840	14.5 23.5 16.7	8, 058 9, 145 27, 302 12, 993 9, 192	8, 442 12, 950 28, 121 13, 965 9, 651	-4.5 -29.4 -2.9 -7.0 -4.8	27, 3 24, 6 18, 1 20, 3	23. 14. 16.
Kandiyohi Kittson Koochiching Lac qui Parle Lake	J-4 B-2 C-6 K-2 D-11	824 1, 124 3, 129 773 2, 132	14, 545	34.8 8.6 5.4 18.8 3.6	26, 524 10, 717 16, 930 15, 509 6, 956	23, 574 9, 688 14, 078 15, 398 7, 068	$ \begin{array}{r} 8.0 \\ -10.0 \\ -0.1 \\ -6.2 \\ 11.9 \end{array} $	12.510.620.30.7-1.6	9, 410 6, 269 4, 400	7, 623 5, 628 4, 046	23.4 11.4 8.7	19, 234 9, 649 10, 641 14, 545 3, 381	18, 901 10, 717 11, 304 15, 509 2, 910	$ \begin{array}{c} 1.8 \\ -10.0 \\ -5.9 \\ -6.2 \\ 16.2 \end{array} $	32.9 37.1 56.5	28. 33. 58.
Lake of the Woods Le Sueur Lincoln Lyon McLeod	A-5 M-7 L-2 L-3 K-5	1, 308 441 540 713 498	19,088 10,150 22,253	3.8 43.3 18.8 31.2 44.6	5, 975 19, 227 10, 797 21, 569 21, 380	4, 194 17, 990 11, 303 19, 326 20, 522	$ \begin{array}{ c c c } -17.1 \\ -0.7 \\ -6.0 \\ 3.2 \\ 3.8 \end{array} $	$ \begin{array}{r} 42.5 \\ 6.9 \\ -4.5 \\ 11.6 \\ 4.2 \end{array} $	2, 713 8, 943 7, 491	7, 675	10.5 92.7	4, 955 16, 375 10, 150 13, 310 14, 707	5, 975 19, 227 10, 797 13, 894 17, 493	$ \begin{array}{c c} -17.1 \\ -14.8 \\ -6.0 \\ -4.2 \\ -15.9 \end{array} $	14.2 40.2 33.7	35, 18,
Mahnomen Marshall Martin Meeker Mille Lacs	E-3 C-2 N-5 K-5 H-7	574 1, 800 707 620 568	25, 655 18, 966	12, 3 9, 0 36, 3 30, 6 26, 7	8, 054 18, 364 24, 656 19, 277 15, 558	6, 153 17, 003 22, 401 17, 914 14, 076	$ \begin{array}{c c} -12.4 \\ -12.2 \\ 4.1 \\ -1.6 \\ -2.5 \end{array} $	30.9 8.0 10.1 7.6 10.5	8, 193 4, 608	6, 988 3, 920		7,059 16,125 17,402 14,358 15,165	8, 054 18, 364 17, 668 15, 357 15, 558	_19.4	31.9 24.3	
Morrison Mower Murray Nicollet Nobles	- N-8 - M-2 - M-5 - N-2	1, 136 703 708 459 712	42, 277 14, 801 20, 929	22.7 60.1 20,9 45.6 31.5	27, 473 36, 113 15, 060 18, 282 21, 215	25, 442 28, 065 13, 902 16, 550 18, 618	$ \begin{array}{c c} -6.0 \\ 17.1 \\ -1.7 \\ 14.5 \\ 5.8 \end{array} $	8.0 28.7 8.3 10.5 13.9	6, 717 23, 100 12, 542 7, 923	6, 047 18, 307 9, 387 5, 918	11. 1 26. 2 33. 6 33. 9	19, 115 19, 177 19, 177 14, 801 8, 387 14, 512	21, 426 17, 806 15, 060 8, 895 15, 297	$ \begin{array}{c c} -10.8 \\ 7.7 \\ -1.7 \\ -5.7 \\ -5.1 \end{array} $	26.0 54.6 59.9 35.3	22. 50. 51. 27.
Norman Olmsted Otter Tail Pennington Pine	N-9 G-3 D-2 H-8	885 655 2,000 622 1,412	$\begin{array}{c} 12,909\\ 48,228\\ 51,320\\ 12,965\\ 18,223 \end{array}$	14. 6 73. 6 25. 7 20. 8 12, 9	14, 746 42, 658 53, 192 12, 913 21, 478	14, 061 35, 426 51, 006 10, 487 20, 264	$\begin{array}{c c} -12.5 \\ 13,1 \\ -3.5 \\ 0.4 \\ -15.2 \end{array}$	4.9 20.4 4.3 23.1 6.0	29, 885 12, 917 6, 926	26, 312 10, 848 6, 019	13. 6 19, 1 15. 1	12, 909 18, 343 38, 403 6, 039 18, 223	14, 746 16, 346 42, 344 6, 894 21, 478	$ \begin{array}{c c} -12.5 \\ 12.2 \\ -9.3 \\ -12.4 \end{array} $	62. 0 25. 2 53. 4	61. 20. 46.
Pipestone Polk Pope Ramsey Old urban definition	D-2 J-3 K-8	464 2,012 681 160	14, 003 35, 900 12, 862 355, 332	30, 2 17, 8 18, 9 2, 220, 8	13, 794 37, 734 13, 544 309, 935	12, 238 36, 019 13, 085 286, 721	$ \begin{array}{r} 1.5 \\ -4.9 \\ -5.0 \\ 14.6 \end{array} $	12.7 4.8 3.5 8.1	5, 269 12, 401 2, 666 335, 798 <i>329, 564</i>	4, 682 10, 672 2, 564 <i>\$93, 729</i>	12.5 16.2	8, 734 23, 499 10, 196 19, 534 25, 768	9, 112 27, 062 10, 980	-15.2 -4.1 -13.2 -7.1	37. 6 34. 5 20. 7 94. 5	33. 28. 18.
Red Lake Redwood Renville Rice Reck	L-3 L-4 M-7 N-2	432 874 980 495 485	6, 806 22, 127 23, 954 36, 235 11, 278	15. 8 25. 3 24. 4 73. 2 23. 3	7, 413 22, 290 24, 625 32, 160 10, 933	6, 887 20, 620 23, 645 29, 974 10, 962	$ \begin{array}{c c} -8.2 \\ -0.7 \\ -2.7 \\ 12.7 \\ 3.2 \end{array} $	7.6 8.1 4.1 7.3 -0.3	3, 813 23, 515 3, 650	3, 270 19, 060 3, 114	16. 6 23. 4	6, 806 18, 314 23, 954 12, 720 7, 628	16, 206 7, 413 19, 020 24, 625 13, 100 7, 819	<i>59.0</i> -8.2 -3.7 -2.7 -2.9 -2.4	92, 7 17, 2 64, 9 32, 4	94. 14. 59. 28.
Roseau St. Louis Old urban definition Scott	C-8	1, 676 6, 281	14, 505 206, 062	8.7 32.8	15, 103 206, 917	12, 621 204, 596	-4.0 -0.4	19, 7 1, 1	154, 333			14, 505 51, 729	15, 103	-4.0	74, 9	20
Sherburne	L-7 J-6	352 438	16, 486 10, 661	46. 8 24. 3	15, 585 10, 456	14, 116 9, 709	5.8 2.0	10.4 7.7	154, 173 3, 185 2, 656	152, 562 2, 185	1.1 21.6	51, 889 13, 301 8, 005	54, 355 15, 585 8, 271	-4.5 -14.7 -3.2	74.8 19.3 24.9	78

### Table 5 .- AREA AND POPULATION OF COUNTIES, URBAN AND RURAL: 1930 TO 1950-Con.

	{				Total pop	oulation			Urbs	an populat	ion	Ru	ral populat	ion	Percent urban	
County	Map refer- ence	Land area in square	195	0			Percent	increase								
	(see p. 23-2)	miles, 1950	Total	Per square mile	1940	1930	1940 to 1950	1930 to 1940	1950	1940	Percent increase	1950	1940	Percent increase	1950	1940
Sibley Stearns Steele Stevens Swift	I-5 N-7	*581 1,356 425 570 747	15, 816 70, 681 21, 155 11, 106 15, 837	27.2 52.1 49.8 19.5 21.2	16, 625 67, 200 19, 749 11, 039 15, 469	15, 865 62, 121 18, 475 10, 185 14, 735	$ \begin{array}{c} -4.9 \\ 5.2 \\ 7.1 \\ 0.6 \\ 2.4 \end{array} $	4.8 8.2 6.9 8.4 5.0	25, 921 10, 191 3, 811 3, 398	22, 250 8, 694 3, 214 2, 729	16.5 17.2 18.6 24.5	15, 816 44, 760 10, 964 7, 295 12, 439	16,62544,95011,0557,82512,740	-4.9 -0.4 -0.8 -6.8 -2.4	36.7 48.2 34.3 21.5	33, 1 44, 0 29, 1 17, 6
Todd Traverse Wabasha Wadena Waseca	H-5 I-2 M-9 .G-4 N-7	947 572 521 536 415	25, 420 8, 053 16, 878 12, 806 14, 957	26. 8 14. 1 32. 4 23. 9 36. 0	27, 438 8, 283 17, 653 12, 772 15, 186	26, 170 7, 938 17, 613 10, 990 14, 412	$ \begin{array}{c} -7.4 \\ -2.8 \\ -4.4 \\ 0.3 \\ -1.5 \end{array} $	4, 8 4, 3 0, 2 16, 2 5, 4	2, 782 3, 457 3, 958 4, 927	2, 952 8, 204 2, 916 4, 270	-5.8 7.9 35.7 15.4	22, 638 8, 053 13, 421 8, 848 10, 030	24, 486 8, 283 14, 449 9, 856 10, 916	-7.5 -2.8 -7.1 -10.2 -8.1	10. 9 20. 5 30. 9 32. 9	10.8 18.1 22.8 28.1
Washington Old urban definition Watonwan Wilkin Winona Wright Yellow Medicino	6-2	390 433 752 623 671 758	84, 544 13, 881 10, 567 39, 841 27, 716 16, 279	$\begin{array}{r} 88.6\\ \hline 32.1\\ 14.1\\ 64.0\\ 41.3\\ 21.5 \end{array}$	26, 430 13, 902 10, 475 37, 795 27, 550 16, 917	24, 753 12, 802 9, 791 35, 144 27, 119 16, 625	30.7 -0.2 0.9 5.4 0.6 -3.8	6.8 8.6 7.0 7.5 1.6 1.8	14, 300 10, 190 3, 861 3, 623 25, 031	9, 646 3, 400 2, 745 22, 490	5.6 13.6 32.0 11.3	$\begin{array}{c} 20,244\\ {\it g4},{\it 854}\\ 10,020\\ 6,944\\ 14,810\\ 27,716\\ 14,300 \end{array}$	16, 784 10, 502 7, 730 15, 305 27, 550 16, 917	$\begin{array}{r} 45.1 \\ -4.6 \\ -10.2 \\ -3.2 \\ 0.6 \\ -15.5 \end{array}$	$ \begin{array}{r} 41.4\\ \underline{$29.5}\\ 27.8\\ 34.3\\ 62.8\\ 12.2\\ \end{array} $	<i>30, 5</i> 24, 5 26, 2 59, 5

### Table 6 .- POPULATION OF COUNTIES BY MINOR CIVIL DIVISIONS: 1930 TO 1950

"Uninc." designates an unincorporated place. Figures for 1940 and 1930 not available for unincorporated places or places incorporated since Apr. 1, 1940. Minor civil division figures for 1940 and 1930 do not necessarily add to county totals. Areas for which no population has been reported at any of the last 3 censuses are not shown. Boundary changes between 1940 and 1950 given in footnotes; for changes between 1930 and 1940, see reports of 16th Census (1940), *Population*, Vol. I, pp. 539-550. Total population of a place located in 2 or more minor civil divisions or counties appears in table 7]

County and minor civil division	1950	1940	1930	County and minor civil division	1950	1940	1930	County and minor civil division	1950	1940	1930
Aitkin County	14, 327	17,865	15,009	Aitkin County-Con.				Becker County-Con.		F01	
Aitkin township	1.114	992	734	Twp. 49 North, range 27 West 1. Twp. 50 North, range 25 West	47	91 130	58 107	Lake Park township	457 689	581 654	652 624
Aitkin villago	2,079	2,063	1, 545	Twp. 50 North, range 26 West 1	105	209	226	Lake View township	1,049	808	541
Ball Bluff townshin	) 330	402	331	Twp. 50 North, range 27 West 1_	12	36	53	Maple Grove township	271	320 328	218
Balsam township.	65	137	114	Twp. 51 North, range 22 West		9	7	Ogema village Osage township	249 503	528 520 i	253 477
Beaver township Clark township	102 228	262 316	247 290	Twp. 51 North, range 25 West Twp. 51 North, range 27 West	24 58	102	28 78	Pine Point township	583	690	509
Cormsn township	70	152	168	Two, 52 North, range 22 West.	43	46	46	Riceville township	234	272	170
Davidson township	68	44	88	Twp. 52 North, range 24 West	658	67	67	Richwood township	613	760 347	729
Farm Island township	512	567	514	Twp. 52 North, range 25 West	37 68	100	87 155	Round Lake township	223	347	346
Fleming township	216	314	241	Twp. 52 North, range 27 West 1_	08	104	100	Runeberg township	603	669	669
Glen township	260	383	285	Anoka County	35,579	22,443	18,415	Savannah township	165	282	176
Haugen township	169	236	263	Anoka city	7,396	6.426	4,851	Shell Lake township	309 393	358 480	281 423
Hazelton township	418	459	317 515	Anoka township	2, 563	1.018	670	Silver Leaf township	217	245	203
Hill City village. Hill Lake township	501 272	641 367	237	Bethel township	913	680	668	Spruce Grove township	596	620	509
igun township		275	288 262	Bethel village Blaine township	250 3, 804	188 921	184 506	Wolf Lake village (part) 3	67		
Jevne township	244	405	262	Burns township	806	868	899	Sugar Bush township	338 524	465 543	245 476
Kimberly township Lakeside township	302	418 417	339 332	Centerville township	1, 219	745	704	Toad Lake township	194	299	265
Lee township	358 87	417	352 147	Centerville village	209	195	196	Two milets to waship			
		101		Columbia Heights city ²	8, 175 748	6, 035 658	5, 613 597	Walworth township	318	363	340
Libby township	111	144	115		}	000		White Earth township Wolf Lake township	1,009 334	1,397 398	1, 102 405
Logan township	341	467	429	Fridley township 2	2, 279 3, 796	1,392	693	Wolf Lake village (part) 3	42		100
McGrath village. McGregor township 1	135 111	138 155	141 154	Fridley village 2	3,796 757	656	508	}			<u>.</u>
McGregor Village 1	322	311	216	Grow township Ham Lake township	793	694	544	Beltrami County	24, 962	26, 107	20,707
Macville township	321	438	349	Linwood township	330	317	297	Alaska township	218	267	190
Maimo township	289	345	274	Oak Grove township	624	557	453	Battle township	- 98	139	108
Morrison township Nordland township	275 435	361 482	288 472	Ramsey township St. Francis township	670 447	583	522 510	Bemidii city	10,001	9,427	7, 202
Palisade village	212	202	162	bt. Prancis township	447	010	010	Bemidji township Benville township	931 232	802 265	596 259
				Becker County	24,836	26,562	22,503	Birch township	64	75	57
Pliny township	208	273	270	Atlanta township	308	370	332	Blackduck village	782	753	704
Rice River township Salo township	220	304	297	Audubon township	482	563	584	Buzzle township	355 295	471 320	470 206
Seavey township	239 133	362 168	376 144	Audubon village Burlington township	275 500	312 490	278 458	Cormant township	290	304	288
Shamrock township	371	471	230	Callaway township	385	446	458		(		
Spalding township.	311	368	358 472	Callaway village	193	249	453 230	Eckles township	274	303	284 400
Spencer township. Tamarack village.	453	490 150	472	Carsonville township	613	667	467	Frohn township	358 28	438 26	400
Turner township	87	121	90	Cormorant township	420 366	477 431	512 482	Grant Valley township	440	545	401
Verdon township	89	170	156	Detroit township 3	1, 299	1,035	843	Hagali township	244	\$29	208
	í	( )		· · · ·		í .		Hamre township	114	148 599	131 448
Wagner township	311	365	294	Detroit Lakes city 3	5, 787 573	5,015 577	3, 675 438	Hines township	260	357	269
Waukenabo township Wealthwood township	160	402 192	284 131	Erie township	461	490	408	Jones township	228	308	235
White Pine township	82	78	72	Frazee village	1,021	1.167	1,041	Kelliher township	150	156	136
William's township	152	234	247	Grand Park township	129	227	229	T-lliber willow	336	367	370
Workman township Twp. 44 North, range 22 West_	207	351	302	Green Valley township Hamden township	494 365	566	526 486	Kelliher village Lammers township		408	875
TWD, 45 North, range 22 West	26 113	50 188	81 201	Height of Land township		461	372	Langor township	214	268	169
TWD, 45 North, range 24 West	22	61	53	Holmesville township	340	473	413	Lee township	_[ 106	135	114 283
Twp. 48 North, range 27 West	1 30	52	37	Lake Eunice township	580	697	674	Liberty township	_ 318	360	664

¹ AITEIN.—McGregor village returned in 1940 as dependent in McGregor township; figures revised to exclude population of McGregor village from McGregor township in 1940 and 1930. Four townships (T. 49 N., R. 27 W.; T. 50 N., Rs. 26, 27 W.; T. 52 N., R. 27 W.) returned in 1940 as Esquagamah, Bah, White Elk, and Shovel Lake townships; these civil townships were dissolved in 1942, 1939, 1938, and 1943, respectively. ¹ ANGA.—Part of Fridley township annexed to Columbia Heights city in 1947. Fridley village incorporated from part of Fridley township in 1949. ³ BECKER.—Part of Detroit township annexed to Detroit Lakes city in 1946. Wolf Lake village incorporated in 1949.

999562-52-2

### 23 - 14

### MINNESOTA

### Table 6 .- POPULATION OF COUNTIES BY MINOR CIVIL DIVISIONS: 1930 TO 1950-Con.

ï . . .....

. . ;

County and minor civil division	1950	1940	1930	County and minor civil division	1950	1940	1930	County and minor civil division	1950	1940	1930
Beltrami County-Con. Maple Ridge township Moose Lake township Nebish township Northern township Obrien township Port Hope township Quiring township Shooks township	166 61 117 281 863 78 222 103 308 258	163 76 164 361 745 90 304 138 384 207	$187 \\ 100 \\ 184 \\ 323 \\ 287 \\ 76 \\ 225 \\ 112 \\ 336 \\ 110 \\$	Big Stone CountyCon. Malta township. Johnson village 6	300 312 54 300 283 2,763 \$,677 262 384 228	329 362 101 450 316 181 307 439 312	340 405 96 460 284 144 144 346 499 339	Carlton CountyCon. Moose Lake village Seanlon village Silver township Silver Brook township Split Rock township Thomson township Thomson township Twin Lakes township Wrenshall township	$1, 603 \\ 572 \\ 517 \\ 356 \\ 340 \\ 298 \\ 1, 905 \\ 170 \\ 562 \\ 181$	$1, 432 \\ 460 \\ 638 \\ 359 \\ 374 \\ 408 \\ 1, 704 \\ 104 \\ 588 \\ 241 \\ $	742 435 506 207 325 335 1, 503 70 409 239
Shotley township	147 124	211 136	156 104	Blue Earth County.	38, 327	36, 203	33, 847	Wrenshall village Wright village	148 199	$   \begin{array}{c}     168 \\     201   \end{array} $	186 191
Solway village Spruce Grove township Steenersen township. Sugar Bush township. Tan Lake township. Tenstrike village. Turtie Lake township. Turtie River township.	88 104 245 330	144 112 100 277 363 239 308 222	113 89 95 231 284 201 184 195	Amboy village Beaulord township Cambria township Carabria township Oeresco township Dan villa township Beagle Lake village Garden City township	455 508 656 310 895	576 690 659 378 523 588 695 269 942	593 650 856 377 587 624 693 222 873	Twp. 46 North, range 17 West Twp. 48 North, range 18 West (part)- Twp. 48 North, range 19 West Twp. 48 North, range 20 West (part)- Twp. 49 North, range 18 West Twp. 49 North, range 19 West Twp. 49 North, range 20 West	75 285 183 585 464 40	80 293 190 640 387 58	126 203 171 654 317 93
Turtle River village Wilton village	108	90 139	109 155	Good Thunder village	476	457	452 424	(part)	249 18,155	259 17,606	239 16, 936
Woodrow township Twp. 146 North, range 30 West 4. Twp. 148 North, range 31 West 4. Twp. 161 North, range 32 West (part) Twp. 161 North, range 33 West. Twp. 161 North, range 34 West. Twp. 161 North, range 35 West. Twp. 161 North, range 32 West (part)	641 1, 180 184 68	227 122 177 2 659 1, 141 172 77	189 89 166	Jamestown township Judson township Lake Crystal city Le Ray township Lime township Lincoln township Lyra township McPherson township Madison Lake village Mankato city 7	- 723 1,430 791 494 471 599 - 606 357 18,809	428 780 1, 319 743 501 545 680 653 377 15, 654	786 1, 173 843 450 523 714 697 365 14, 038	Carver County Benton township Carver village Chanhassen township Chanhassen township Chankas city. Chaska township. Cologne village Dahligren township.	1,0239215481,7951822,008185462916	1,0169675191,4831321,9271654271,024	1,057 1,260 427 1,272 128 1,901 178 355 049
Twp. 152 North, range 33 West. Twp. 152 North, range 34 West. Twp. 153 North, range 30 West. Twp. 153 North, range 30 West. Twp. 153 North, range 34 West. Twp. 153 North, range 34 West. Twp. 153 North, range 37 West. Twp. 154 North, range 30 West. Twp. 154 North, range 30 West. Twp. 154 North, range 36 West.	46 61 125 151 4 113 9	217 79 150 97 2 4 143 13 25	70,	Mankato township ' Mapleton township Mapleton village. Medo township '. Pembertan village '. Pleasant Mound township Rapidan township St. Olair village. Shelby township South Bend township	491 1,083 589 152 585 - 585 - 875 324	$\begin{smallmatrix} 1,462\\610\\1,070\\752\\685\\966\\286\\584\\836\end{smallmatrix}$	1, 284 504 862 725 704 1, 030 260 610 667	Hamburg village Haltock township Laketown township Mayer village New Germany village Norwood village San Francisco township Victoria village	957 966 153 286 749 400 302	198 462 1,079 990 146 247 648 437 276 1,315	105 436 1,004 985 138 209 607 407 240 1,291
Twp. 155 North, range 30 West Twp. 155 North, range 31 West Twp. 165 North, range 32 West Twp. 165 North, range 34 West Twp. 165 North, range 35 West	- 23		50 61 3 48	Sterling township Vernon Center township Vernon Center village Brown County	- 507 - 344	533 601 355 25, 544	558 597 306 23, 428	Watertown township Watertown village	. 904 1,040	1, 052 737 1, 064	1, 125 594 1, 279 296
Twp. 156 North, range 30 West Twp. 166 North, range 34 West Twp. 166 North, range 35 West Twp. 167 North, range 37 West Twp. 167 North, range 38 West	4		3 1 28 	Albin township Bashaw township Burnstown township Cobden village	599 488 483	671 562 592	711 570 616	Cass County	19,468	406 20,646 214	15, 591
Twp. 153 North, range 36 West Twp. 158 North, range 37 West Twp. 158 North, range 38 West Benton County		. 6 5	15 11 83 15,056	Confrey village. Cottonwood township Edon township Evan village. Hanska village. Home township	- 642 - 688 - 607	555 764 624 145 461	535 715 685 131 359	Becker township Bena village Beulah township	367 346 319 331 48 330	334 356 383 319 112 367	814 237 265 145 71 318
Alberta township	931	1, 184	1, 231	Lake Hanska township		741	728		103 152 128	126 149 175	82 105 207
Foley village Gilmanton township Graham township Graham township Langola township Mayhew Lake township Maywood township Mixden township Rice village Ronneby village	- 816 - 513 - 596 - 263 - 731 - 916 - 627 - 328 - 72	524 677 457 792 1,060 602 324	1,044	Linden township Milford township New Ulm eity North Star township Sigel township Sleepy Eye city Springfield city	- 593 - 657 - 522 - 9, 348 - 466 - 567 - 527 - 3, 278 - 3, 278	656           690           589           8,743           9,509           7,504           8,743           9,509           7,504           8,2,923           4,2,361	691 706 605 7,308 533 584 624 624 62 62 62 62 62 62 62 62 62 62 62 62 62	<ul> <li>Boy River village</li> <li>Bull Moose township</li> <li>Bungo township</li> <li>Byron township</li> <li>Cass Lake village</li> <li>Crooked Lake township</li> <li>Deerfield township</li> <li>East Gull Lake village *</li> <li>Fairview township</li> </ul>	82 119 210 231 1,936 209 109 238 197	79 174 233 312 1,904 202 134 125 248 269	92 122 168 323 1,409 68 131 75 183
St. Cloud city (part)	. 2, 973 . 806	2,754	2, 300 866	Stately township	47	7 552	2 58	6 Gould township	171	256 264	180
Sauk Rapids township 4 Sartell village (part) Sauk Rapids village 4 Watab township	188 3, 410 254	151 2,981 286	134 2,656 268	Atkinson township Automba township Barnum township	- 241	8 280	6 29 1 39	<ul> <li>Hiram township</li> <li>Home Brook township</li> <li>Inguadona township</li> </ul>	- 171 - 247	187 249 153 363	200 151
Big Stone County	1	_	580	Barnum village Beseman township	34 18 44	4 32 8 26 8 52	7 27 0 22 4 51	6 Lake Shore village ⁸	183	227 233	148
Almond township Artichoke township Barry village Big Stone township Browns Valley township Bardaley village Clinton village	343 800 74 362 793 4 <i>9</i> ( 718	414 957 587 630	399 443 74 400 863 406 537 143	Carlton village Cloquet city Gronnwell village Holyoke township Katlevala township Katile River village Knifo Falls township Lakovjew township	7, 68 19 24 50 22 2, 41 21	0 70 5 7,30 7 21 7 31 8 68 3 22 5 1,95	$\begin{array}{c cccc} 0 & 68\\ 4 & 6,78\\ 4 & 20\\ 0 & 28\\ 1 & 60\\ 1 & 16\\ 5 & 1,60 \end{array}$	7       Lima township         2       Loon Lake township         3       McKinley township         4       Maple township         6       May township         9       Meadow Brook township         5       Moose Lake township         3       Pike Ray township	105 220 219 294 681 681 198 151 678	262 327 383 750 247 180 632	, 190 205 331 728 201 140 320
Foster township Graceville township Graceville villago	962	307 1,020	317 969	Mahtowa township Moose Lake township	43 1, 20	2 47 6 1,06	7 42 3 54	4    Pillager village	362 180	348 231	131

### Table 6 .-- POPULATION OF COUNTIES BY MINOR CIVIL DIVISIONS: 1930 TO 1950-Con.

<u>I</u>						1					
County and minor civil division	1950	1940	1930	County and minor civil division	1950	1940	1930	County and minor civil division	1950	1940	1930
Cass County—Con, Pine River township Pine River villago Ponto Lake township	454 835 332 342	475 574 283 430	294 422 192 331	Clay County Alliance township Barnesville city. Barnesville township	30, 363 434 1, 593 235	25, 337 517 1, 450 238	23, 120 517 1, 279 266	Cook County—Con, Twp. 62 North, range 2 East Twp. 62 North, range 3 East Twp. 62 North, range 4 East Twp. 62 North, range 5 East	$21 \\ 100 \\ 184 \\ 2$	27 286 169 9	*******
Poplar township. Powers township ⁸ . Remer township p. Remer village. Rogers township. Salem township. Salem township. Shingobee township ⁶	$330 \\ 147 \\ 412 \\ 85 \\ 98$	419 197 407 94 183	227 169 263 116 175	Comstock village Cromwell township Dilworth village ¹⁰ Eglon township Elkton township	139 341 1,429 405 385 409	134 419 1,068 470 362 468	157 461 983 525 350 478	Twp. 63 North, range 1 East Twp. 63 North, range 2 East Twp. 63 North, range 3 East Twp. 63 North, range 4 East Twp. 63 North, range 5 East Twp. 63 North, range 6 East	12 7 5 1 39 181	33 2 97 221	176 144
Shingooce township Slater township Smoky Hollow township Sylvan township Thunder Lake township	1, 243 125 04 351 97	1, 531 162 78 384 104	1, 124   142 109 381 82	Elmwood township. Felton township. Flowing township. Georgetown township.	208 208 143 251	214 200 168 288	224 137 162 290	Twp. 63 North, range 7 East Twp. 64 North, range 1 East Twp. 64 North, range 2 East Twp. 64 North, range 4 East	19 5 1		2
Torroy township Trelipe township Trutie Lake township Wahded township Wahnenn township Walden township	$     \begin{array}{r}       102 \\       141 \\       408 \\       190 \\       146 \\       424     \end{array} $	100 144 437 184 178 481	78 105 315 131 145 334	Georgetown village Glyndon township Clyndon village Goose Prairie township Hagen township Hawley township	192 316 411 397 274 306	$193 \\ 363 \\ 405 \\ 414 \\ 299 \\ 397 \\ 1, 122$	183 331 388 443 285 419 958	Twp. 64 North, range 5 East Twp. 64 North, range 6 East Twp. 64 North, range 7 East Twp. 65 North, range 1 East Twp. 58 North, range 5 West 1 Twp. 59 North, range 3 West	1 18 4 16 86 17	10 3 16 117 19	8 4 9
Walker village ⁸ Wilkinson township Wilson township Woodrow township Twp. 142 North, range 25 West.	1, 192 334 295 250 34	939 379 272 226 36	618 264 218 126 8	Hawley village Highland Grove township Hitterdal village. Holy Cross township Humboldt township	1, 196 468 262 287 222 218	1, 122 540 268 311 266 279	622 198 361 290 280	Twp. 59 North, range 4 West Twp. 60 North, range 1 West Twp. 60 North, range 2 West Twp. 60 North, range 3 West Twp. 60 North, range 4 West Twp. 60 North, range 5 West	80 154 2 10	191 67 167	
Twp. 142 North, range 29 West (part) Twp. 143 North, range 30 West Twp. 144 North, range 20 West (part)	19 22	5 35 8 7	14 16 26 4	Keene township Kragnes township Kuriz township Moland township Moorhead elty Moorhead township ¹⁰	260 257 350	356 200 343 9,491 304	333 307 356 7, 651 279	Twp. 61 North, range 1 West Twp. 61 North, range 2 West Twp. 61 North, range 3 West Twp. 61 North, range 4 West	57	157 13 1 34	
Twp. 144 North, range 27 West. Twp. 144 North, range 28 West (part) Twp. 144 North, range 20 West. Twp. 144 North, range 30 West.	14 31 22 13	18 32	18 18 9	Morken township Oakport township Parke township Riverton township	245 561 450 196	234 341 522 207	260 348 485 191	Twp. 61 North, range 5 West Twp. 62 North, range 1 West Twp. 62 North, range 2 West Twp. 62 North, range 3 West Twp. 62 North, range 4 West Twp. 63 North, range 1 West	16 22	3 9 3 4 7	
Twp. 145 North, range 28 West (part) Twp. 145 North, range 29 West. Twp. 145 North, range 30 West. Twp. 146 North, range 27 West	103 45	116 50 19	123 32 9	Sabin village Skree township Spring Prairie township Tansem township Ulen township	214 352 323	210 308 292 448 360	197 308 285 511 362 452	Twp. 64 North, range 1 West. Twp. 64 North, range 2 West. Twp. 64 North, range 3 West. Twp. 65 North, range 1 West.	30 2 1	1	
(part) Twp. 146 North, range 20 West (part)	8 7	11 5	18 8	Ulen village Viding township Clearwater County	219	562 216 11, 153	208 9, 546	Twp. 65 North, range 3 West_ Twp. 65 North, range 4 West_ Twp. 65 North, range 5 West_ Twp. 66 North, range 4 West_		1	
Chippewa County	16,739	16, 927 650	15,762	Bagley village	1,554	1,241 317	885 302	Twp. 66 North, range 5 West. Twp. 67 North, range 4 West.		-	2 
Big Bend township Olara City village Orate township Grace township	531 1,106 534 464	845 542 494	730 550 530	Clearbrook village Clover township Copley township	- 539 - 126 - 702 - 360	176 665	401 92 393 350	Cottonwood County Amboy township Amo township		52	a 544
Granite Falls city (part) Granite Falls township Havelock township Kragero township Leenthrop township	442 405 452	474 477 523 523	415 526 495 560 557	Eddy township Falk township Gonvick village Greenwood township	489 345 375 186	640 489 317	639 388 292 239	Ann township Bingham Lake village Carson township Dale township.		2 50 2 25 78	4 543 1 243 6 817
Lone Tree township Louriston township Mandt township Maynard villago	452 441	486 558		Hangaard township Holst township	- 18 - 430 - 173 - 389 - 519	) 495 3 308 9 380	80 494 198 296 63	Great Bend township	50	3 52 7 57 3 50	5 608
Milan village Montevideo city ⁹ Roiderland township Rosewood township Sparta township ⁹	561 5,459 509 515 1,522	624 5, 220 547 550 2 1, 200	548 4, 319 50 58 1, 01	7 Minerva township 8 Moose Creek township 7 Nora township	34 26 39	3 111 7 319 0 337 5 450	10 33 26 34	Jeffers village           Lakeside township           Midway township           Mountain Lake township           Mountain Lake village           Mountain Lake village			$\begin{array}{c} 9 \\ 6 \\ 72 \\ 5 \\ 5 \\ 1,388 \\ 1 \\ 5 \\ 5 \\ 1 \\ 5 \\ 5 \\ 1 \\ 5 \\ 5 \\ 1 \\ 5 \\ 5$
Stoneham township Tunsberg township Watson village Woods township	322	2 437	49	0 6 Popple township 2 Rice township	54 19 41	2 222 9 430	40	4         Selma township	34	0 38 0 45	0 393 4 407
Chisago County	- 618	3 699	75	4    Winsor township	33	3 359 0 407	34 38 2	4 5 5 5 5 5 5 5 5 5 5 5 5 5	39 51 1,01	2    5     7    8     8	59 54 71 61
Branch township Center City village Chisago City village Chisago Lake township	- 311 703 - 1, 384	$   \begin{bmatrix}     1 & 25 \\     3 & 510 \\     5 & 1,480   \end{bmatrix} $	28 ) 41 1.51	6 Twp. 150 North, range 30 wes	t	2		Crow Wing County	30,8	5 30, 2	26 25,62
Fish Lake township Franconia township Harris village Lont township Lindstrom village	- 60	$   \begin{array}{c cccccccccccccccccccccccccccccccccc$		(part) Twp. 151 North, range 36 We: (part) (part) (part) (part)		6 24 9 30	)	Allen township Baxter village Bay Lake township Brainerd city Center township	1 7	$\begin{array}{c ccccccccccccccccccccccccccccccccccc$	$57   16 \\ 41   32 \\ 71   10, 22 \\ 02   14$
Nessel township North Branch village Rush City village Bushsaha township	77 76 1, 17 63	9 76 5 1,02 2 72	2 69 0 90 7 7	4 (part) 1 Twp. 152 North, range 37 We	it- it-	21 2	3	Crow Wing township Cuyuna yillage	1	10 12 20	189 34 156 1
Shnfer township Shafer village Stacy village Sunrise township Taylors Falls village Wyoming township Wyoming village		27 10 50 13	6 1 8 1 8 8 2 5 5 6	<ol> <li>Grand Marais village</li></ol>	1,0	23 30 51 6		18 Deerwood township		572 388	637 4 570 5 329 1 198 1

CASS.—For footnote, see preceding page.
 CASS.—For footnote, see preceding page.
 OHIPPEWA.—Parts of Sparts township annexed to Moorhead township in 1940.
 CLAY.—Parts of Dilworth village annexed to Moorhead township in 1940.
 CLAY.—Parts of Dilworth village annexed to Moorhead township in 1950, returned in 1940 with township 58 North, range 5 West.
 Coow.—Township 58 North, range 4 West, which had no population in 1950, returned in 1940 with township 58 North, range 5 West.

.

### 23-16

13

1 10

### MINNESOTA

### Table 6 .-- POPULATION OF COUNTIES BY MINOR CIVIL DIVISIONS: 1930 TO 1950-Con.

						1	<u> </u>				
County and minor civil division	1950	1940	1930	County and minor civil division	1950	1940	1930	County and minor civil division	1950	1940	1930
Crow Wing County—Con. Fort Ripley township Fort Ripley village Gall Lake township Garrison township Ideal township Irondale township Riverton village Jankins township Jenkins township Jenkins village	$189 \\ 88 \\ 98 \\ 256 \\ 150 \\ 357 \\ 1,024 \\ 148 \\ 828 \\ 365 \\ 170 \\ 170 \\ 170 \\ 100 \\ 100 \\ 100 \\ 100 \\ 100 \\ 100 \\ 100 \\ 100 \\ 100 \\ 100 \\ 100 \\ 100 \\ 100 \\ 100 \\ 100 \\ 100 \\ 100 \\ 100 \\ 100 \\ 100 \\ 100 \\ 100 \\ 100 \\ 100 \\ 100 \\ 100 \\ 100 \\ 100 \\ 100 \\ 100 \\ 100 \\ 100 \\ 100 \\ 100 \\ 100 \\ 100 \\ 100 \\ 100 \\ 100 \\ 100 \\ 100 \\ 100 \\ 100 \\ 100 \\ 100 \\ 100 \\ 100 \\ 100 \\ 100 \\ 100 \\ 100 \\ 100 \\ 100 \\ 100 \\ 100 \\ 100 \\ 100 \\ 100 \\ 100 \\ 100 \\ 100 \\ 100 \\ 100 \\ 100 \\ 100 \\ 100 \\ 100 \\ 100 \\ 100 \\ 100 \\ 100 \\ 100 \\ 100 \\ 100 \\ 100 \\ 100 \\ 100 \\ 100 \\ 100 \\ 100 \\ 100 \\ 100 \\ 100 \\ 100 \\ 100 \\ 100 \\ 100 \\ 100 \\ 100 \\ 100 \\ 100 \\ 100 \\ 100 \\ 100 \\ 100 \\ 100 \\ 100 \\ 100 \\ 100 \\ 100 \\ 100 \\ 100 \\ 100 \\ 100 \\ 100 \\ 100 \\ 100 \\ 100 \\ 100 \\ 100 \\ 100 \\ 100 \\ 100 \\ 100 \\ 100 \\ 100 \\ 100 \\ 100 \\ 100 \\ 100 \\ 100 \\ 100 \\ 100 \\ 100 \\ 100 \\ 100 \\ 100 \\ 100 \\ 100 \\ 100 \\ 100 \\ 100 \\ 100 \\ 100 \\ 100 \\ 100 \\ 100 \\ 100 \\ 100 \\ 100 \\ 100 \\ 100 \\ 100 \\ 100 \\ 100 \\ 100 \\ 100 \\ 100 \\ 100 \\ 100 \\ 100 \\ 100 \\ 100 \\ 100 \\ 100 \\ 100 \\ 100 \\ 100 \\ 100 \\ 100 \\ 100 \\ 100 \\ 100 \\ 100 \\ 100 \\ 100 \\ 100 \\ 100 \\ 100 \\ 100 \\ 100 \\ 100 \\ 100 \\ 100 \\ 100 \\ 100 \\ 100 \\ 100 \\ 100 \\ 100 \\ 100 \\ 100 \\ 100 \\ 100 \\ 100 \\ 100 \\ 100 \\ 100 \\ 100 \\ 100 \\ 100 \\ 100 \\ 100 \\ 100 \\ 100 \\ 100 \\ 100 \\ 100 \\ 100 \\ 100 \\ 100 \\ 100 \\ 100 \\ 100 \\ 100 \\ 100 \\ 100 \\ 100 \\ 100 \\ 100 \\ 100 \\ 100 \\ 100 \\ 100 \\ 100 \\ 100 \\ 100 \\ 100 \\ 100 \\ 100 \\ 100 \\ 100 \\ 100 \\ 100 \\ 100 \\ 100 \\ 100 \\ 100 \\ 100 \\ 100 \\ 100 \\ 100 \\ 100 \\ 100 \\ 100 \\ 100 \\ 100 \\ 100 \\ 100 \\ 100 \\ 100 \\ 100 \\ 100 \\ 100 \\ 100 \\ 100 \\ 100 \\ 100 \\ 100 \\ 100 \\ 100 \\ 100 \\ 100 \\ 100 \\ 100 \\ 100 \\ 100 \\ 100 \\ 100 \\ 100 \\ 100 \\ 100 \\ 100 \\ 100 \\ 100 \\ 100 \\ 100 \\ 100 \\ 100 \\ 100 \\ 100 \\ 100 \\ 100 \\ 100 \\ 100 \\ 100 \\ 100 \\ 100 \\ 100 \\ 100 \\ 100 \\ 100 \\ 100 \\ 100 \\ 100 \\ 100 \\ 100 \\ 100 \\ 100 \\ 100 \\ 100 \\ 100 \\ 100 \\ 100 \\ 100 \\ 100 \\ 100 \\ 100 \\ 100 \\ 100 \\ 100 \\ 100 \\ 100 \\ 100 \\ 100 \\ 100 \\ 100 \\ 100 \\ 100 \\ 100 \\ 100 \\ 100 \\ 100 \\ 100 \\ 100 \\ 100 \\ 100 \\ 100 \\ 100 \\ 100 \\ 100 \\ 100 \\ 100 \\ 100 \\ 100 \\ 100 \\ 100 \\ 100 $	188 126 108 528 211 305 898 141 827 347 206	171 105 61 415 973 168 1,033 228 148	Douglas County Alexandria elty ¹⁴ Belle River township ¹⁴ Brandon township. Brandon village. Oarlos township. Carlos township. Evansville village. Evansville village. Forada village.	21, 304 6, 319 1, 118 538 551 319 702 233 423 423 478 89	20, 369 5, 051 796 678 692 345 596 187 454 439 96	18, 818 3, 876 807 681 638 311 589 178 456 397 91	Fillmore County—Con. Ostrander village Pitots on village Proble township. Preston township. Preston township. Rushford eity Rushford eity Spring Valley township. Spring Valley township Sumner township.	191 318 474 477 441 1, 399 1, 270 612 669 2, 467 608	163 331 544 630 534 1, 447 1, 182 634 714 2, 133 635	151 201 587 662 583 1, 214 1, 125 647 1, 712 655
Lake Edwards township Little Pine township Long Lake township Manganese village Maple Grove township Mapis Grove township Mission township Nisswa village ¹² Nokay Lake township Oak Lawn township	647 114 559 41 72 316 267 578 398 738	$505 \\ 120 \\ 503 \\ 62 \\ 86 \\ 376 \\ 261 \\ 400 \\ 494 \\ 576$	293 100 519 96 	Garfield village Holmes City township Hudson township Kensington village La Grand township Lack Mary township Leaf Valley township Lund township Millerville township	456 509 354 999	203 741 491 568 337 768 609 586 502 547	180 709 524 608 283 756 624 629 546 534	Whalan village	608 176 509 665 34, 517 13, 545 3, 611 549 668 955	190 521 726 31,780 12,200 2,504 534 544	155 426 743 28,741 10,169 1,581 714 532 867
Pelican township_ Pelican Lakes village Perry Lake township Platte Leke township Robit Lake township Rossvelt township Ross Lake township St. Mathias township Sibley township Peguot Lakes village	389 884 552	57 114 207 271 199 298 180 455 847 <i>514</i>	144 110 185 191 192 107 442 722 488	Millerville village Miltona township Mitona village Nelson village Orange township Osakis township Osakis village (part) Solem township Spruce Hill township	160 301 533 1, 398 468 542	$182 \\ 645 \\ 116 \\ 570 \\ 159 \\ 448 \\ 568 \\ 1, 381 \\ 473 \\ 674 \\ 467 \\ 167 \\ 167 \\ 167 \\ 167 \\ 100 \\ 100 \\ 100 \\ 100 \\ 100 \\ 100 \\ 100 \\ 100 \\ 100 \\ 100 \\ 100 \\ 100 \\ 100 \\ 100 \\ 100 \\ 100 \\ 100 \\ 100 \\ 100 \\ 100 \\ 100 \\ 100 \\ 100 \\ 100 \\ 100 \\ 100 \\ 100 \\ 100 \\ 100 \\ 100 \\ 100 \\ 100 \\ 100 \\ 100 \\ 100 \\ 100 \\ 100 \\ 100 \\ 100 \\ 100 \\ 100 \\ 100 \\ 100 \\ 100 \\ 100 \\ 100 \\ 100 \\ 100 \\ 100 \\ 100 \\ 100 \\ 100 \\ 100 \\ 100 \\ 100 \\ 100 \\ 100 \\ 100 \\ 100 \\ 100 \\ 100 \\ 100 \\ 100 \\ 100 \\ 100 \\ 100 \\ 100 \\ 100 \\ 100 \\ 100 \\ 100 \\ 100 \\ 100 \\ 100 \\ 100 \\ 100 \\ 100 \\ 100 \\ 100 \\ 100 \\ 100 \\ 100 \\ 100 \\ 100 \\ 100 \\ 100 \\ 100 \\ 100 \\ 100 \\ 100 \\ 100 \\ 100 \\ 100 \\ 100 \\ 100 \\ 100 \\ 100 \\ 100 \\ 100 \\ 100 \\ 100 \\ 100 \\ 100 \\ 100 \\ 100 \\ 100 \\ 100 \\ 100 \\ 100 \\ 100 \\ 100 \\ 100 \\ 100 \\ 100 \\ 100 \\ 100 \\ 100 \\ 100 \\ 100 \\ 100 \\ 100 \\ 100 \\ 100 \\ 100 \\ 100 \\ 100 \\ 100 \\ 100 \\ 100 \\ 100 \\ 100 \\ 100 \\ 100 \\ 100 \\ 100 \\ 100 \\ 100 \\ 100 \\ 100 \\ 100 \\ 100 \\ 100 \\ 100 \\ 100 \\ 100 \\ 100 \\ 100 \\ 100 \\ 100 \\ 100 \\ 100 \\ 100 \\ 100 \\ 100 \\ 100 \\ 100 \\ 100 \\ 100 \\ 100 \\ 100 \\ 100 \\ 100 \\ 100 \\ 100 \\ 100 \\ 100 \\ 100 \\ 100 \\ 100 \\ 100 \\ 100 \\ 100 \\ 100 \\ 100 \\ 100 \\ 100 \\ 100 \\ 100 \\ 100 \\ 100 \\ 100 \\ 100 \\ 100 \\ 100 \\ 100 \\ 100 \\ 100 \\ 100 \\ 100 \\ 100 \\ 100 \\ 100 \\ 100 \\ 100 \\ 100 \\ 100 \\ 100 \\ 100 \\ 100 \\ 100 \\ 100 \\ 100 \\ 100 \\ 100 \\ 100 \\ 100 \\ 100 \\ 100 \\ 100 \\ 100 \\ 100 \\ 100 \\ 100 \\ 100 \\ 100 \\ 100 \\ 100 \\ 100 \\ 100 \\ 100 \\ 100 \\ 100 \\ 100 \\ 100 \\ 100 \\ 100 \\ 100 \\ 100 \\ 100 \\ 100 \\ 100 \\ 100 \\ 100 \\ 100 \\ 100 \\ 100 \\ 100 \\ 100 \\ 100 \\ 100 \\ 100 \\ 100 \\ 100 \\ 100 \\ 100 \\ 100 \\ 100 \\ 100 \\ 100 \\ 100 \\ 100 \\ 100 \\ 100 \\ 100 \\ 100 \\ 100 \\ 100 \\ 100 \\ 100 \\ 100 \\ 100 \\ 100 \\ 100 \\ 100 \\ 100 \\ 100 \\ 100 \\ 100 \\ 100 \\ 100 \\ 100 \\ 100 \\ 100 \\ 100 \\ 100 \\ 100 \\ 100 \\ 100 \\ 100 \\ 100 \\ 100 \\ 100 \\ 100 \\ 100 \\ 100 \\ 100 \\ 100 \\ 100 \\ 100 \\ 100 \\ 100 \\ 100 \\ 100 \\ 100 \\ 100 \\ 100 \\ 100 \\ 100 \\ 100 \\ 100 \\ 100 \\ 100 \\ 100 \\ 100 \\ 100 \\ 100 \\ 100 \\ 100 \\ 100 \\ 100 \\ 100 \\ 100 \\ 100 \\ 100 \\ 100 \\ 100 \\ 100 \\ 100 \\ 100 \\ 100 \\ 100 \\ 100 \\ 100 \\ 100 \\ 100 \\ 1$	$141 \\ 579 \\ 89 \\ 607 \\ 147 \\ 408 \\ 616 \\ 1,069 \\ 497 \\ 703 \\ 540 \\$	Alden township	781 542 254 161 356 870 672 915 332 672	958 776 583 203 131 334 852 751 896 313 615	754 666 180 202 870 055 1, 201 245 440
Timothy township Trommald village Watertown township Wolford township Twp. 134 North, range 28 West. Twp. 134 North, range 29 West. Dakota County Burnsville township	49,019	210 166 233 98 495 308 39,660 495	134 242 160 72 224 194 34,592 490	Faribault County Barber township Blue Earth city Brush Creek township Clark township Delavan township Delavan willage	563 3, 843 659 565 687 822 802	23, 941 592 3, 702 682 645 692 850 321	21, 642 543 2, 884 661 658 2, 466 850 299	Hayward township Hayward village Holandale village London township Manchester township Manchester township Manchester township	698 241 360 674 621 113 578	563 224 646 184 219 747 759 619	624 228 050 158 807 785
Castle Rock township Douglas township Eagan township Empire township Eureka township Farmington village Greenvale township Hampton township Hampton village	716 586 1,185 600 1,916 637 512	742 603 915 559 690 1,580 651 531 224	691 599 852 565 682 1,342 652 518 196	Dunbar township Elmore township Elmore village Frost village (part) Foster township Walters village Jo. Daviess township.	631 1, 606 1, 074 608 49 681 139 624	677 1,500 <i>935</i>	633 1, 292 744 704 37 691 <i>105</i> 714 948	Moscow township Myrtio villago Newry township Nakara township Oakland township Pickerel Lake township Riccland township Shell Rock township Goodhue County	942 136 798 665 628 659 922 732	879 133 794 682 647 757 029 704 31, 564	960 804 669 588 679 1,109 676 31,317
Hastings city (part) ¹⁸ Inver Grove township ¹³ Lakeville township Lekeville village Lebanon township Marshan township Mendota township Mendota township Mendota village New Trier village	1, 356 628 377 406 2, 107 243	$\begin{smallmatrix} 5, 662\\ 1, 385\\ 502\\ 1, 268\\ 543\\ 364\\ 451\\ 1, 360\\ 228\\ 79\\ \end{smallmatrix}$	5,086 1,235 382 909 522 380 477 948 173 80	Kiester township Kiester village. Lura township Easton village. Minnesota Lake township Minnesota Lake village Pilot Grove township Preseott township Rome township Prost village (part)	1, 094 609 537 556 813 2077	407 875 332 1,088 526 561 591 925 \$88	286 822 297 964 435 589 536 857 196	Belle Creek township Belvidera township Burnside township Cannon Falls eity Canton Falls township Central Point township Cherry Grove township Dennison villago (part) Featherstone township	551 658 891 1,831 728 195 614 158 601	$\begin{array}{r} 663\\ 687\\ 652\\ 1,544\\ 751\\ 173\\ 731\\ 206\\ 664\end{array}$	689 786 500 1,355 733 169 253 684 755
Nininger township Randolph township Randolph village Revenna township Rosemount village Sciota township South St. Paul city ¹³ Vermillion township Vermillion tillage Waterford township West St. Paul city	149 259 202 808 567 217 15,909 731	$\begin{array}{c} 255\\ 145\\ 236\\ 266\\ 718\\ 364\\ 249\\ 11,844\\ 722\\ 107\\ 296\\ 776\\ 296\\ 776\\ 776\\ 296\\ 776\\ 776\\ 776\\ 296\\ 776\\ 776\\ 776\\ 776\\ 776\\ 776\\ 776\\ 7$	275 146 214 294 294 288 10,009 741 <i>114</i> 360 4,463	Seely township Bricelyn eillage Werona township Walnut Lake township Wells village Winnebago village Winnebago City township Fillmore County A mherst township A mherst township	- $        -$	601 681 623 2, 217 1, 992 526 25, 830 708 580	546 24,748 719	Goodhue village. Hay Creek township Holden township Kenyon township Leon township Minneola township Pine Island township Pine Island township	- 623 - 489 - 627 - 502 - 567 - 1,651 - 686 - 686 - 689	736 707 480 620 698 625 1,530 832 807 636 1,040	651 467 680 741 646 1,382 872 879 691
West St. Paul city Dodge County		5, 733 12, 931	4,463	Beaver township Bloomfield township Bristol township Canton township	444 571 699	649	631 828	Red Wing city	10,645	9, 962 822 471	9,629 845
Ashland township Canisteo township Olaremont township Claremont village. Concord township. Dodge Center village. Ellington township. Hayfield township. Hayfield village. Kasson village.	-547 -559 -426 -750 -1,151 -554 -552 -805	$\begin{array}{c c} -562\\ 640\\ 623\\ 398\\ 818\\ 1,029\\ 596\\ 641\\ 742\\ 1,230\end{array}$	536 674 575 373 843 854 579 576 730 1,019	Canton township. Canton village. Carmona township. Carrolton township. Chatfield city (part). Chatfield township. Fillmore township. Forestville township. Fountain village ¹⁵	- 459 - 430 - 450 - 1,118 - 497 - 635	920 421 572 572 572 572 572 572 572 572 572 572	936 385 535 553 881 520 696 644 854	Vasa township. Wacouta township. Wanamingo township. Warsaw township. Welch township. Zumbrota township. Zumbrota village. Grant County.	- 801 - 167 - 672 - 496 - 622 - 488 - 649 - 1,686	861 93 748 449 732 558 700 1, 386	774 104 717 471 803 652 701 1,350
Mantorville township Mantorville village Milton township Ripley township Vernon township Wastola township West Concord village Westfield township	- 772 - 436 - 685 - 925 - 770	724 486 920 457 738 980 744 603	733 387 951 408 729 937 613 610	Harmony township. Harmony village Holt township. Jordan township. Lanesboro village Mabel village Newburg township Norway township	- 1,022 - 420 - 485 - 1,100 - 788 - 708	890 568 559 1,100 741	821 576 615 1,014 686	Ashby village Barrott village Delaware township Elbow Lake township Elbow Lake village Elk Lake township Erdahl township	- 402 - 281 - 330 - 1, 395 - 396 - 518	384 352 371 1,150 422 619	368 347 395 903 445 628

¹² OROW WING.—Smiley township incorporated in 1946 as Nisswa village.
 ¹³ DAROTA.—Hastings city returned in 1946 as Nisswa village.
 ¹⁴ DOTCLAS.—Parts of Alexandria and La Grand townships annexed to Alexandria city in 1945.
 ¹⁵ DAROTE.—Fountain village returned in 1940 as independent; Fountain township figures adjusted accordingly.
 ¹⁶ FREEBORN.—Parts of Albert Lea township annexed to Albert Lea city in 1945 and 1946. Manchester village incorporated from part of Manchester township in 1947. Freeborn village (population, 268) incorporated in 1949 from part of Freeborn township; information on incorporation received too late to include the village in tabulations.

### Table 6 .- POPULATION OF COUNTIES BY MINOR CIVIL DIVISIONS: 1930 TO 1950-Con.

County and minor civil division	1950	1940	1930	County and minor civil division	1950	1940	1930	County and minor civil division	1950	1940	1930
Grant County—Con. Herman village Hoffman village Land township Lawrence township Logan township Macsville township Norceoss village North Ottawa township Pelican Lake township	752 575 453 251 367 298 329 179 228 407	703 504 485 308 398 318 334 180 316 445	518 468 482 326 431 339 337 163 266 445	Houston County-Con. May ville township Monney Creek township Sheldon township Spring Grove township Spring Grove village Union township Wilmington township Yucatan township	5114764834176691,093345635437460	585 584 566 488 778 967 392 767 690 590	517 631 626 561 728 867 393 841 672 661	Itasca County-Con. Goodland township Grand Rapids township Grant Rapids village. La Prairie village. Gratan township Greenway township Calu met village. Harris township. Iron Range township. Taconite village.	338 7, 415 6, 019 88 65 2, 610 864 667 633 522	437 5, 742 4, 875 69 96 2, 354 946 792 531 668 875	365 563 <i>5,206</i> 4 <i>3</i> 95 1,822 805 788 312 1,903 4,85
Pomme de Terre township Roseville township Sanford township Stony Brook township Wendell village Hennepin County		399 386 381 430 273 568, 899	496 353 424 505 260 517, 785	Hubbard County Akeley township Arago township Badoura township Clay township Clay township Crow Wing Lake township Farden township Farden township		11, 085 400 566 271 257 50 157 144	9,596 360 514 205 223 73 103 159	Keewatin village Kinghurst township Lake Jessie township Lowrence township Liberty township Lone Pine township Marcell township Mark township Syaaw Lake village ¹⁰	$1,807 \\ 134 \\ 270 \\ 487 \\ 74 \\ 373 \\ 357 \\ \end{array}$	1,942 190 351 376 164 177 339	2, 134 236 307 231 109 82 230
Bloomington township Valley Acres (uninc.) Brooklyn township Brooklyn Center village Champlin township " Champlin village " Corcoran township	1,727 3,065 4 284	3, 647 1, 334 1, 870 816	2, 655 1, 107 1, 344 663	Guthrie township	324	144 333 222 400 369	159 279 216 386 370	1 1	434	350 204 512	290 159 326
Garcoran township. Grystal village. Dayton township. Dayton village (part)	5, 713 715 331	1,2252,3737412271,026	1, 252 1, 865 718 195 530	Hart Lake township Helga township. Henrietta township. Hubbard township. Lake Allee township. Lake Allee township.		420 159 518 433 84 320	$350 \\ 115 \\ 426 \\ 435 \\ 98 \\ 197$	Morse township Nashwauk township Nore township Octeneagen township Pomroy township Sand Lake township	2,750 2,029 95 190 63 237 127	2, 918 <i>2, 22</i> 8 146 201 126 296	5, 062 \$, 555 192 158 83 318
Eden Prairie township Bdina village Excelsior township " Excelsior village Golden Vallege village Greenwood township	9, 744 9, 744 2, 467 1, 763 5, 551	1, 221 5, 855 1, 475 1, 422 2, 048 694	1,048 3,138 925 1,072 1,326 688	Lako All cownship Lako All cownship Lako George township Lake Hattie township Lake Hattie township Lakoport township. ¹⁹ Laporte village Mantran township	245 111 289 189 225	202 180 298 213 214	187 139 252 185 197	Spang township Stokes township	$     \begin{array}{c}       127 \\       189 \\       176 \\       63 \\       624     \end{array} $	$175 \\ 212 \\ 182 \\ 109 \\ 569 $	220 147 147 83 525 87
Hanover village (part) Hassan township Hopkins city u Independence township Island Park village	87 639 7, 595 1, 203 1, 357	95 756 4,100 1,207 526	50 736 3, 834 1, 184 206	Laporte village Mantrop township Nevis township Park Rapids village Rockwood township Schoolcraft township Schoolcraft township Straight River township Thorpo township Thorpo township White Oak township	358 332 3,027 131 86 472	351 358 2, 643 215 91 448	299 275 2,081 214 126 398	Thrut River township Trout Lake township Warba village Warba village Wawina township Wirt township Zemple village	124 125 200 170 87	$130 \\ 124 \\ 334 \\ 213 \\ 165$	154 359 197 164
Long Lake village. Loretto village ¹⁷ . Maple Grove township. Maple Plain village ¹⁷ . Medicine Lake village ¹⁷ . Medina township ¹⁷ . Minneapolis city.	399	260 1, 251 360	207 1,113 288	Thorps township Todd township White Oak township. Twp. 142 North, range 32 West Isanti County	25	49 379 319 22 12,950	59 356 297 22 12,081	Twp. 54 North, range 27 West. Twp. 55 North, range 26 West. Twp. 54 North, range 26 West. Twp. 54 North, range 27 West. Twp. 54 North, range 27 West.	$199 \\ 47 \\ 92 \\ 19 \\ 267$	217 57 131 18 243	148 48 83 14 239
Minneapolis city Minnetonka township " Minnetonka Beach city " Minnetrista township		1, 045 492, 370 6, 406 229	990 464, 356 4, 601 112	Athens township	468	467 571 578 2, 285	558 641 579 1,407	Twp. 55 North, range 23 West. Twp. 55 North, range 27 West. Twp. 56 North, range 26 West ²⁰ Twp. 56 North, range 27 West (part). Twp. 67 North, range 20 West.	178 304 97 154	211 291 88 100	207 159 39 100
Mound village New Hope township	1, 699 2, 061 691 4 863	1, 302 1, 282 1, 189 394 2, 780 738	1, 179 903 668 1, 795 561	Braham village. Cambridge township ¹⁹ a Oambridge village ¹⁹ a Dalbo township Isanti township Isanti village ¹⁹ a. Mapie Ridge township North Branch township	888 2, 978 675 755 422 678	1, 592 761 882 354 839	1,183 797 898 371 866	Twp. 58 North, range 22 West. Twp. 58 North, range 23 West. Twp. 58 North, range 26 West. Twp. 58 North, range 27 West.	142 169 74 50	136 117 98 54	133 83 79 54
Ossco village. Plymouth township ¹⁷ Richfield village ¹⁷ Robbinsdale city. Rockford village (part)		2, 989 3, 778 6, 018 3 274	1, 683 1, 301 4, 427 6 222	Oxford township Spencer Brook township Springvale township Stanchfield township	214 429 610 861	773 290 576 690 989	820 315 591 721 955	Twp. 59 North, range 22 West. Twp. 59 North, range 23 West. Twp. 59 North, range 24 West. Twp. 50 North, range 25 West. Twp. 60 North, range 25 West. Twp. 60 North, range 24 West. Twp. 61 North, range 24 West.	72 82 63 22 55 21	96 39 51 10 8 48 71	167 29 40 2 7 15
Robbinsdale eity Rockford village (part) Rogers village St. Anthony village ¹⁷ St. Bonifacius village ¹⁷ St. Louis Park village ¹⁷ Tonka Bay village ¹⁷ Wayzata eity Woodland village ¹⁷ Fort Snelling Area ¹⁷	$\begin{array}{c c} 1,406\\ 438\\ 22,644\\ 899\\ 1,791 \end{array}$	607 363 7, 737 361 1, 473	455 336 4,710 193 1,100	Stanford township Wyanett township Itasca County Alvwood township		851 652 32, 996 261	676 703 27, 224 253	Twp. 60 North, range 25 West. Twp. 61 North, range 23 West. Twp. 61 North, range 24 West. Twp. 61 North, range 24 West. Twp. 61 North, range 25 West.	65 15 4 81	71 17 24 44	50 121 40
Fort Snelling Area 17		2, 972 14, 735	2, 043 13, 845	Arbo township Ardenhurst township Balsam township Bass Brook township	418 208 288 464	343 247 301 416	156 171 214 602	Twp. 62 North, range 25 West. Twp. 62 North, range 26 West ²⁰ . Twp. 62 North, range 27 West. Twp. 143 North, range 25 West	352 58 33	500 200 49	296 147 1
Black Hammer township Brownsville township Brownsville village Caledonia township Caledonia villose	692 330	702 711 <i>298</i> 672	696 641 274 686	Bearville township Bigfork township Bigfork village Blackberry township Bovey village	132 830 <i>463</i> 327 1,320	170 795 <i>38g</i> 334 1,355	150 493 <i>295</i> 275 1, 248	(part) Twp. 144 North, range 26 West (part) Twp. 145 North, range 26 West (part)	26 151 191	29 187 229	25 119 178
Caledonia village. Crooked Creek township Eitzen village ¹⁶ Hokah township <i>Hokah village</i> Houston township.	340 151 045	1,985 407 916 546 509	1, 554 440 759 <i>468</i> 565	Bowstring township Carpenter township Cohasset village. Coleraine village. Cooley village.	174 321 484 1, 321	201 391 389 1,325	132 284 299 1, 243 268	(part) Twp. 146 North, range 26 West Twp. 146 North, range 27 West (part) Twp. 146 North, range 29 West (part)	146 32 14	218 45 41	174 51
Houston township Jefferson township La Crescent township	973 200 530	977 254 371 815	794 298 395 520	Cooley village. Deer River township Effie village ²⁰ Feeley township Good Hope township	113 365 1,033 202 193 211	159 444 987 249 311	368 399 832 191 267	Twp. 147 North, range 26 West- Twp. 147 North, range 27 West- Twp. 147 North, range 28 West- Twp. 147 North, range 29 West-	220 30	248 57 6 7	162 82

La Crescent village_______ I, 229 | 815 | 520 || Good Hope township______ 211 | 311 | 267 || Twp, 147 North, range 20 West. { 2 { 7 } 9 ¹⁷ HENNEPIN.—Ohamplin village incorporated from part of Champlin township in 1946. Woodland village, changed from Maplewoods in 1949, incorporated from parts of Excelsion and Minnetonka townships in 1948. Hopkins city returned in 1940 as a village; parts of Minnetonka township annexed in 1946, 1949, and 1950. Lorento village incorporated from part of Medina township in 1940. Medicine Lake village incorporated from part of Plymouth township in 1944. St. Louis Park village annexed parts of Minnetonka township and Morningside village in 1948 and 1946, respectively; part of St. Louis Park village annexed to Morningside village in 1946. Minnetonka Beach etty returned in 1940 as a village. Figures for Richfeld village revised to exclude population of Fort Snelling Military Reservation, returned as Fort Snelling Area in 1950. St. Anthony village incorporated from St. Anthony township in 1945. ¹⁸ HOUSTON.—Eitzen village incorporated in 1947 from part of Winnebago township. ¹⁹ IBMRARD_Lakeport township scillage in 1940 as Lake Port. ¹⁹ IBMRARD_Lakeport township in 1946 as Cake Port. ¹⁹ ISANTI.—Figure for Cambridge village includes population of Cambridge State School and Hospital (1,188), located in Cambridge and Isanti townships, erroneously ¹⁹ IFANTI.—Figure for Cambridge village. Incorporated too late for correction of totals for village and townships and urban totals for county and State. ²⁰ IFANCA.—Effle village incorporated from part of Township 62 North, range 26 West, in 1940. Squaw Lake village incorporated in 1940. Township 56 North, range 26 West, returned in 1940 as Bass Lake township; civil township dissolved in 1940.

#### 23 - 18

#### MINNESOTA

## Table 6 .-- POPULATION OF COUNTIES BY MINOR CIVIL DIVISIONS: 1930 TO 1950-Con.

	1	1		D.							
County and minor civil division	1950	1940	1930	County and minor civil division	1950	1940	1930	County and minor civil division	1950	1940	1930
Jackson County		16, 805	15, 863	Kittson County	9, 649	10,717	9,688	Koochiching County-Con.			
Alba township Alpha village ¹¹ Belmont township Ohristiania township Des Moines township Enterprise township Ewington township Heron Lake township Heron Lake village	513 506 580 837	$\begin{array}{c} 471\\229\\572\\600\\518\\558\\576\\532\\630\\852\end{array}$	$\begin{array}{r} 426\\ 209\\ 626\\ 556\\ 520\\ 586\\ 564\\ 604\\ 633\\ 786\end{array}$	Arveson township Canhou township Olow township Davis township Deerwood township Granville township Hallock township Hallock village	119 78 113 174 144 224 128 211 142 1,552	205 114 224 197 167 287 120 318 185 1,353	176 93 247 189 207 205 133 295 215 869	Twp. 69 North, range 27 West ²⁴ Twp. 70 North, range 22 West ²⁴ Twp. 70 North, range 23 West Twp. 70 North, range 24 West Twp. 70 North, range 25 West Twp. 70 North, range 26 West ²⁴ Twp. 70 North, range 27 West ²⁴ Twp. 71 North, range 28 West Twp. 71 North, range 28 West ²⁴ Twp. 71 North, range 24 West ²⁴	5 2 55 1,010 113 22 2 2 587 567	77 863 126  436 490	
Hunter township Jackson city ⁹¹ Kimbali township Lakefield village Middletown township Minneota township Okabena village Petersburg township Rost township	$537 \\ 3, 313 \\ 445 \\ 413 \\ 1, 651 \\ 480 \\ 476 \\ 236 \\ 615 \\ 525$	$\begin{array}{r} 625\\ 2,840\\ 531\\ 473\\ 1,609\\ 536\\ 519\\ 210\\ 714\\ 571\end{array}$	636 2, 206 515 498 1, 349 585 488 	Halma villago ²³ Hampden township Hazelton township Humboldt village Jupiter township Karlstad village Kennedy village Lake Bronson village ²³ Lancaster village	177 117 262 131 143 339 804 480 438 536	158 196 320 171 139 428 501 338 350 473	$129 \\ 233 \\ 304 \\ 189 \\ 139 \\ 472 \\ 304 \\ 279 \\ 239 \\ 456 \\$	Twp. 151 North, range 25 West ²⁴ , Twp. 151 North, range 27 West ²⁴ , Twp. 151 North, range 27 West ²⁴ , Twp. 151 North, range 28 West ²⁴ , Twp. 152 North, range 26 West. Twp. 152 North, range 26 West. Twp. 152 North, range 27 West ²⁴ , Twp. 152 North, range 28 West ²⁴ , Twp. 152 North, range 28 West ²⁴ , Twp. 152 North, range 29 West ²⁴ ,	37 97 112 271 161 17 164 168 24	43 127 110 360 145 8 1 213 227 21	21 160 243 93 5 1 205 124 37
Round Lake township Sioux Valley township Weiner township West Heron Lake township Wilder village Wisconsin township ²¹ Kanabec County	488 530 395 436 118 472 9, 192	502 526 382 453 127 559 9,651	522 568 360 718 97 558 8,558	McKinley township North Red River township ²³ Norway township ²³ Pelan township Percy township Poppleton township Stohardville township St. Joseph township	172	113 274 137 325 342 338 215	104 231 100 102 306 319 208	Twp. 153 North, range 25 West. Twp. 153 North, range 26 West Twp. 153 North, range 29 West. Twp. 154, North, range 29 West. Twp. 154 North, range 28 West. Twp. 154 North, range 28 West. Twp. 154 North, range 28 West. Twp. 154 North, range 29 West.	103 10 11	35	1 2 11 4 20
Ann Lake township Arthur township Brunswick township Comfort township Grass Lake township Grasston village Hay Brook township Hillman township Kanabee township	$\begin{array}{c} 218 \\ 565 \\ 759 \\ 641 \\ 172 \\ 742 \\ 154 \\ 115 \\ 286 \\ 431 \end{array}$	211 643 967 828 173 858 144 160 373 493	136 580 957 707 98 861 229 102 356 441	St. Vincent township St. Vincent village Skane township Spring Brook township Syra township Tegner township Teien township Thompson township Twop: 161 North, range 45 West	338 272 161 86 225 95 135 331 314 34	409 327 204 	394 304 203 	Twp. 155 North, range 25 West ⁴ , Twp. 155 North, range 26 West. Twp. 155 North, range 27 West. Twp. 156 North, range 29 West. ⁴¹ , Twp. 156 North, range 25 West. Twp. 156 North, range 28 West. Twp. 156 North, range 28 West. Twp. 157 North, range 28 West. Twp. 157 North, range 28 West.	71 35 11 10 	79 41 31 11 4 102	90  17 10 2 1
Knife Lake township Kroschel township Mora village Peace township. Pomroy township. South Fork township Whited township Kandiyohi County	530 282 2,018 362 400 382 577 558 28,644	560 246 1, 494 438 411 423 566 663 26, 524	564 253 1,014 344 294 382 624 616 23,574	Twp. 162 North, range 45 West.         Koochiching County         Big Falls village 4         International Falls city 4         Island View village 4         Littlefork village 4         Mizpah village 4         Nett River to wnship         Northome village	35 16, 910 441 6, 269 18 671 166 32	43 16, 930 509 5, 626 608 173 37	40 14,078 440 5,036 	Twp. 157 North, range 27 West. Twp. 158 North, range 28 West. Twp. 158 North, range 26 West ²⁴ Twp. 158 North, range 20 West ²⁴ Twp. 158 North, range 20 West. Twp. 158 North, range 28 West ²⁴ Twp. 159 North, range 28 West ²⁴ Twp. 150 North, range 27 West ²⁴ Twp. 150 North, range 27 West ²⁴	266 33 10 107 52 103 14		26 
Arctander township Atwater village. Burbank township. Colfax township. Dovre township. East Lake Lillan township. Edwards township. Fahlun township. Gennessee township. Green Lake township.	520 880 413 415 721 429 458 442 509	599 815 485 473 500 525 405 478 534	23, 574 641 694 450 473 622 529 407 421 580	Ranier village South International Falls vil- lage Twp. 63 North, range 22 West Twp. 63 North, range 25 West Twp. 63 North, range 26 West Twp. 63 North, range 27 West Twp. 63 North, range 27 West Twp. 64 North, range 22 West	349 227 1, 840 197 12 80 28 95	343 228 1, 299 246 3 11 165 48 155	258 205 939  117 25 209	Twp. 159 North, range 29 West. Twp. 160 North, range 26 West *4. Twp. 160 North, range 27 West *4. Twp. 160 North, range 28 West *4. Twp. 180 North, range 29 West *4. Lac qui Parle County Agassiz township	1 15 75 116 199 14,545 383 402	191 15, 509 401 421	13 152 15, 398 419 460
Harrison township Holland township. Irving township. Kandiyohi township. Kandiyohi village Lake Andrew township Lake Elizabeth township	659 508 956 608 534 293 445 383 473	597 556 952 676 531 271 511 429 484 271 527	585 533 961 660 566 192 477 457	Twp. 64 North, range 24 West. Twp. 64 North, range 25 West. Twp. 64 North, range 27 West. Twp. 65 North, range 22 West. Twp. 65 North, range 23 West. Twp. 65 North, range 24 West. Twp. 65 North, range 26 West. Twp. 66 North, range 22 West.	2 6 101 22 10 8 5	105 18 	200 6 76 11 2	Augusta township Baxter township Bollingham village. Boyd village. Camp Release township Carro Gorde township Dawson city Freeland township Garfield township	353 469 388 496 401 417 1, 834 359 384	357 494 456 523 436 529 1,646 436 398	367 594 375 449 563 1, 386 479 437
Lake Lillian township Lake Lillian villago Marne township New London township ²² Now London village ²² Norway Lake township Pennock village Raymond village	358 481 976 726 652	484 271 527 906 578 084 219 487	566 206 502 717 483 697 191 450	Twp. 66 North, range 25 West 4. Twp. 66 North, range 26 West. Twp. 66 North, range 27 West. Twp. 67 North, range 27 West. Twp. 67 North, range 25 West 4. Twp. 67 North, range 20 West. Twp. 67 North, range 27 West. Twp. 68 North, range 22 West 4. Twp. 68 North, range 23 West 4.	43 10 6 84 111 1 1 141 86	1 23 159 3 4	137	Hamlin township Hanthe township Lac qui Parle township Lake Shore township Louisburg village Madison city Madison township Manfred township Manfred township Manfred township	409 254 389 510 93 2, 303 529 285 380	466 351 469 591 94 2,312 509 360 400	495 397 451 695 77 1, 916 519 353 344
Raymond village. Raymond village . Roseland township . Roseville township ? St. Johns township ? Spicer village	610	845 545 471 480 602 7, 623 2, 246	797 519 481 290 590 6, 173	1 wp. 68 North, range 23 west ³⁴ . Twp. 68 North, range 26 West ³⁴ . Twp. 68 North, range 26 West ³⁴ . Twp. 68 North, range 27 West ³⁴ . Twp. 69 North, range 22 West ³⁴ . Twp. 69 North, range 23 West ³⁴ . Twp. 69 North, range 24 West ³⁴ . Twp. 69 North, range 25 West Twp. 69 North, range 26 West ³⁴ .	86 83 266 200 37 71 203 92 121 73	358 270 168	269 171	Maxwell township Mohurin township Perry township Providence township Riverside township Ten Mile Lake township Walter township Vellow Bank township ²⁶	406 317 205 395 436 481 410	441 333 208 452 464 526 476	491 376 170 480 502 546 553
			1,664	Twp. 69 North, range 26 West ³⁴	73			Yellow Bank township 25	405 452	464 496	469 521

# Table 6 .- POPULATION OF COUNTIES BY MINOR CIVIL DIVISIONS: 1930 TO 1950-Con.

1 apie 0		· • • • • • • • • • • • • • • • • • • •		1		<del></del>			1080	10.42	1020
County and minor civil division	1950	1940	1930	County and minor civil division	1950	1940	1930	County and minor civil division	1950	1940	1930
Lake County	7,781	6, 956	7,068	Le Sueur County-Con. Elysian township	677	744	762	McLeod County-Con. Hutchinson township	894 663	915 423	983 442
Beaver Bay township Crystal Bay township	580	381	335 179	Elysian township. Elysian village. Hoidelbarg village. Kasota township ⁸⁸ . Kasota village ²⁸ . Kilkenny township. Kilkenny village Lanesburgh township. Le Center village ²⁸ . Le Sueur city.	402 61	382 71	388 56	Lester Prairie village Lynn township 20 Penn township	794 548	828 633 283 982	793 625
Crystal Bay township	261 249	176 270	220	Kasota township 28	797 600	838 604	797 593	Penn township Plato village	263	283	242
Fall Lake township	640 4,400	581 4,046	451 4, 425	Kilkenny township	$\frac{624}{174}$	689 214	685 227	Rich Valley township Round Grove township Silver Lake village	912 557	632	1,023 679
Two Harbors city Twp. 52 North, range 11 West	710			Lanesburgh township	.772	846 1, 232	887 948	Silver Lake village	603 695	604 636	477 541
(part) ²⁶ Twp. 53 North, range 11 West	569			Le Center village 28	$1,314 \\ 2,713$	2, 302	1, 897	Stewart village Sumter township Winsted township Winsted village	591 1,003	659 1, 125	721 1, 158
(part) ²⁶ Twp. 54 North, range 11 West ²⁶	10			Lexington township 28	1, 010	1, 114	1,041	Winsted village	941	660	482
Twp. 55 North, range 11 West ²⁶ . Twp. 56 North, range 11 West ²⁸ .	40 14			Lexington township ²⁸ Montgomery city Montgomery township New Prague city (part) Ottawa township Sharon township	1, 913 725	1, 741 777	1, 570 768	Mahnomen County	7,059	8,054	6, 153
Twp. 57 North, range 6 West	44			New Prague city (part)	830 283	$704 \\ 315$	647 329 745	Beaulieu township	327	378 252	307 226
Twp. 57 North, range 11 West ²⁶ . Twp. 58 North, range 6 West	78 12			Sharon township	653 707	770 751	773	Bejou township Bejou village Chief township Clover township Gregory township Heier township Island Lake township La Garde township Lake Grove township	230 173	200 377	99 336
Twn. 58 North, ranges 9 and 10				Tyrone township	257 1,627	293 1,600	349 1, 419	Chief township	286 211	267	164
West, and Twp. 59 North, ranges 9 and 10 West ²⁶ Twp. 59 North, range 6 West	24 4	6		Waterville city Waterville township	7 591	636	621	Gregory township	$211 \\ 264$	211 368	165 301
Two, 60 North, range 6 West	5	7.		Lincoln County		10, 797	11, 303	Island Lake township	264 392 257	533 267	370 334
Twp. 60 North, range 9 West Twp. 60 North, range 10 West	37 12	18		Alta Vista township	343	450	471 185	Lake Grove township	418	473	438
Twp. 61 North, range 6 West Twp. 61 North, range 9 West	3			Arco village	178 388	248 418	458	Mahnomen village Marsh Creek township	1,464	1, 429 292	989 193
Twp. 61 North, range 10 West	$\frac{62}{2}$			Alta Vista township Areo village Diamond Lake township Drammen township Hansonville township Hendricks township Hondricks township.	424 420	483 511	480 536	Oakland townshin	229 282	366	237
Twp. 62 North, range 6 West Twp. 62 North, range 11 West	2	2 7		Hansonville township	307 453	309 497	360 628	Pembina township Popple Grove township		707 304	549 264
		5,975	4, 194	Hendricks township	781	740	702 826	Rosedale township Waubun village Twp. 143 North, range 39 West.	314 426	404 438	264 348 337
Lake of the Woods County.	[	1,017	822	Hendricks vinage	682	757 606	556	Twp. 143 North, range 39 West Twp. 144 North, range 39 West.	86 559	153 635	91 405
Baudette village Spooner village Williams village	420	442	214 262 7			429	508		16, 125	18, 364	17,003
Williams village Twp. 157 North, range 30 West.	414	376 15	202	Lake Benton township Lake Benton village Lake Stay township Limestone township	863 416	961 439	903 506	Marshall County			154
Twp. 157 North, range 30 West- Twp. 157 North, range 31 West- Twp. 157 North, range 32 West-	73	108	47 14	Limestone township	377	417 471	494 555	Agder township	271	203	391
Two 157 North, range 33 West,		. 3	13 8	Marble township	477	528	580 569			836	700
Twp. 157 North, range 34 West. Twp. 158 North, range 30 West.	59 245	78 286	46 154	Royal township	448	451	460 905	Augsburg township	243 283	320 380	390
Twp. 158 North, range 31 West.			66	Tyler vinage	1,121	1,005 573	621	Bloomer township	204	276	261
Twp. 158 North, range 32 West. Twp. 158 North, range 33 West.	- 31	52 2	84	Lyon County		21, 569	19, 326	A lyarado village Argyle village Augsburg township Big Woods township Boorer township Cedar township Como township	209 106	224	
Twp. 158 North, range 34 West Twp. 158 North, range 35 West							623				
Twp. 159 North, range 30 West Twp. 159 North, range 31 West	-  80	135 108	62 52 2		705	713	605 476	Donnelly township	. 67	' 116	109
Twp, 159 North, range 32 West	. 3		57	Con Creek township	420	) 502		Eagle Point township	79	265	258 121
Twp. 159 North, range 33 West Twp. 159 North, range 34 West	1	2 153	31	V    Cottonwood village	- 70	5 814	731	I East Valley townsulD			7 160 128
Twp. 159 North, range 35 West				Eidsvold township 29	- 38 56	559	585	Espelie township	128	3 159	9 135 5 410
Twp. 159 North, range 36 West Twp. 160 North, range 30 West ²	138	6 3 147	40	Florence village	13 26		108	Foldahl township	217	250	6 191 1 208
Twp. 160 North, range 31 West (part)	t_ 	3 360	17	Garvin vinage	33		281	Fork township	169	/ 221	200
Two 160 North, range 32 West	t. 228	3 243	7	Ghent village Grandview township Island Lake township Lake Marshall township 29	- 43	8 533	53	E II GIRANA PIAIL LOWLSUID	131 210		6 156 3 147
Twp. 160 North, range 33 West Twp. 160 North, range 34 West		3		3    Island Lake township 8    Lake Marshall township 29	- 38	8 51'	71 564	Grygla village	268	B   370	0 315
Twp. 160 North, range 35 West Twp. 160 North, range 36 West Twp. 161 North, range 30 West	t-		6			0 72	3 66	4 Grygn Vinge 5 Holt township 4 Holt village 8 Huntly township 0 Lincoln township	172	0 15	0 124
Twp. 161 North, range 30 West Twp. 161 North, range 31 Wes	C I	8		Lynd township	41 5,92	3 4.59	0 3,25		310	9   12	2 89
(part)	130	1		Minneota village.	1, 27	4 1,06	5 91 7 51	l at C termobin	04	5 33	0 291
Twp. 161 North, range 32 Wes Twp. 161 North, range 33 Wes	st_ 260	0 336						a state Dimon township	- 21		8 324
(part) Twp. 161 North, range 34 Wes	37	5 440	) 22	Rock Lake township	4	6 45 8 46	3 48	6	- 35	6 32	28 275 19 127
(part)	20	3 260		Shelburne township	49	32 51 10 45	0 55	3 Moose River township	12	1 21	8 167
(part). Twp, 162 North, range 31 Wes Twp, 162 North, range 32 Wes Twp, 162 North, range 33 Wes Twp, 162 North, range 33 Wes Twp, 163 North, range 34 Wes Twp, 163 North, range 34 Wes	st_ 14	0 234	4	Sodue township	44	30 47 )7 43	2 43	34 Nelson Park township	26	6 33	35 319 35 355
Twp. 162 North, range 33 Wes Twp. 162 North, range 34 Wes	st. 15 st. 18	6 18	7   12	20    Taunton village 29	2	17 20 20 3,08	5 2,5	70 Newfolden village	36	37 30	00 244
Twp. 163 North, range 33 Wes Twp. 163 North, range 34 Wes	st. 5 st. 13		6	Vallers township	0	88 40 47 48	5 43	New Maine township	31	11 47	71 414
Twp. 163 North, range 34 Wes Twp. 166 North, range 32 Wes	st		3			- ·		Oak Park township	35		60 612 92 328
Twp. 166 North, range 34 Wes	st-	ī	4	McLeod County			70 7	35		25 1	95 219
Twp. 167 North, range 32 Wes Twp. 167 North, range 33 Wes	st- 3	34   4	0 8	Acoma township		72 1,0		05 Parker township	29	93 3	42 803
Twp. 168 North, range 33 Wes Twp. 168 North, range 34 Wes	st_ 4	41 6	3	Biscay Village	f	90 7		32    Sinnott township	3	36 4	01 41
Twp. 168 North, range 35 We	st-		.5	Collins township	2,8	50 7 01 2,3	10 6 87 1,9	63 Spruce Valley township	8		573 47 180 13
Le Sueur County	19,08			Glencoe township 30		41 8	$\begin{array}{c ccccccccccccccccccccccccccccccccccc$	227 Tamarac township	2	203 2	308 30 167 14
(Ilamalan d tammahin	- E/	00 01	51 I G	08    Hale township			121 772	16    Thief Lake township	·1 🕴		1 00
Cleveland township Cleveland village		67 62 25 31	13 2	90 Hassen Valley township 30 92 Helen township		749 8 307 8		106 Vega township	·  š		411 38 465 45

### 23 - 20

### MINNESOTA

#### Table 6.-POPULATION OF COUNTIES BY MINOR CIVIL DIVISIONS: 1930 TO 1950-Con.

County and minor civil division	1950	1940	1930	County and minor civil division	1950	1940	1930	County and minor civil division	1950	1940	1930
Marshall County-Con. Veldt township Viking township Warger township Warren city Warrenton township West Valloy township Whiteford township Wright township Twp. 166 North, range 41 West.	93 303 130 311 1, 779 189 285 95 275	128 387 146 389 1, 639 218 218 274 101 361	116 316 133 409 1, 472 233 297 133 372 89	Mille Lacs County—Con. Mudgett township. Onamia township. Page township. Prease village Princeton township. Princeton township. South Harbor township. Wahkon village.	147 519 704 480 179 888 2,108 528 202	146 550 619 522 126 857 1, 865 581 273	112 363 514 466 133 898 1,636 399 228	Mower County—Con. Taopi village	118 613 616 212 754 14,801 281 530	151 673 652 172 647 15,060 323 595	102 600 062 190 002 13, 902 285 567
Martin County	25, 655	24, 656	22, 401	Morrison County	25,832	27,473	25, 442	Bondin township Cameron township	530 483	552 454	554 446 494
Cedar township Center Creek township Oeylon village East Chain township Elm Creek township Fairmont city ³¹ Fairmont township ³¹ Fox Lake township	558	579 653 549 239 793 524 6, 988 968 634	550 712 475 237 736 518 5, 521 803 656	Agram township. Belle Prairie township. Belle vuo township. Bowius village. Buckman township. Buckman village. Buh township. Clough township. Culdrum township. Cushing township.	215 692 524 233 744 173 539 189 559 395	237 718 634 304 854 186 603 245 664 560	278 701 682 206 926 212 668 294 757 424	Chanarambie township Chandler village. Ourrie village. Des Moines River township Dovray township Dovray village. Ellsborough township. Fenton township. Fulda village.	404 331 551 428 634 127 516 476 1, 149	525 363 524 502 644 128 534 454 984	250 435 479 602 105 570 483 818
Fraser township Galena township Granada village Jay township Lake Belt township Manyaska township Manyaska township	593 507 403 543 523 549 587 315	618 507 431 609 640 587 622 311	668 560 397 675 585 596 046 183	Darling township Elmdale township ³⁴ Elmdale village ³⁴ Flensburg village Granite township Granite township Granite township Harding village Hillman township	599 940 119 281 79 490 372 124	693 1, 263 275 87 577 437 117	595 1, 152 284 68 622 220	Hadley village. Holly township. Iona township. Iona village. Lake Sarah township. Lake Wilson village. Leeds township. Lime Lake township.	434 413 479	162     491     570     365     464     421     515     468	105 485 508 321 464 329 403 550
Moniforey village Nashville township Northrop village Ormsby village (part) Pleasant Prairie township Rolling Green township Rutland township Sherburne village Silver Lake township	533 157 62 606 589 612 1,221	629 134 85 667 585 662 1,030 739	652 35 682 597 840 860 764	Lakin township. Lakin township. Lastrup village. Leigh township. Little Falls city. Little Falls township.	85 504 158 198 6,717 471	223 110 539 128 199 6,047 587	195 218 118 214 5, 014 510 540	Lowville township Masion township Mouiton township Murray township Shetek township Skandia township Slayton township Slayton village	414 534 544 481 507 421 547 1,887	436 617 555 402 517 421 516 1, 587	308 402 585 537 401 477 552 1,102
Tenhassen township Triumph village Waverly township Welcome village Westford township Mceker County	568 561 1,106 489 712 586	618 480 984 557 630 604 19,277	650 292 730 589 519 613 17, 914	Motiey township Mount Morris township Parker township Pierz township Pierz village Picz creek township Platte township	111 435 121 610	678 98 308 158 663 550 714 1,144	100 397 96 627 564 634 1, 256 444	Nicollet County Belgrade township Brighton township ⁵⁰ Courtland township ⁵⁰ Countland village Granby township Lafayette township Lafayette township	910 503 258 620	18, 282 914 609 270 658 291 456 835	16,550 876 203 696 260 459 809
Acton township Cedar Mills township ³² Cediar Mills village ³² Collinwood township Cosmos village Danielsvillage Danielsvil tage	530 696 99 745 442 382 562	618 868 843 406 357 596	615 856 965 546 239 573	Rail Frairie township Rail Frairie township Randall village Richardson township Ripley township Rosing township	. 326 195 425 340 553 122	457 333 303 362 377 661 139 518	361 227 302 275 642 146 518	Lafayette tvillage Lafayette tvillage Lake Prairie township Neollet township Nicollet township North Mankato city Oshawa township ³⁰ Ridgley township St. Peter city ³⁰	793 553	400 894 617 546 434 3, 517 548	389 907 627 040 434 2, 822 610
Darwin township Darwin village Dassel township Dassel village (part) ³³ Edlew village (part) ³³ Ellsworth township Forest Otty township	273 614 962 510 498	540 224 763 872 443 663	544 156 837 785 362 654	Royalton village Seandia Valley township Sobieski village Swan River township Swanville township Swanville village Two Rivers township Upsala village	189 825 622 373 544	398 171 954 768 417 658 347	280 250 1,022 849 435 714 345	West Newton township	424 631 22,435	285 5,870 475 663 21,215	242 4, 811 441 612 18, 618
Forest Oity township Forest Prairie township Greenleat township Harvey township Kingston township Litchfield toky ³⁷ Manannah township Swede Grove township	889 567 481 527 1,316 4,608	710 958 054 447 587 1, 628 3, 920 530 784	674 1,036 618 372 516 1,718 2,880 506 763	Mower County Adams township Adams village Austin city ³⁵ Bennington township ³⁵ Brownsdale village Clayton township Dexter township	601 663 23,100 2,221 462 403	654 674 18, 307 1, 440 446 355	28,065 637 574 12,276 962 428 273 379	Adrian village. Bigelow township. Bigelow village. Browster village. Dowald township. Dundee village. Elk township. Elk township. Graham Lakes township ³	518 238 474 478 478 494 179 522	$\begin{array}{c} 1,066\\ 555\\ 250\\ 526\\ 467\\ 523\\ 222\\ 540\\ 660\\ 485\end{array}$	396 557 192 535 644
Watkins village	613	546 646 584 15, 558	525 650 518 14,076	Dexter village Elkton village Frankford township	- 316 - 141 - 454	471	560 242 91 478	Grand Prairie township	433	474 464 436 107	473 446 430 115
Bock village Borgholm township Bradbury township. Dailey township. East Side township. Foreston village. Greenbush township.	868 859 200 212 349 301	125 980 983 267 236 333 300 886	109 1,046 1,009 276 234 267 280 930 382	Grand Meadow township. Grand Meadow village. Lansing township ³⁵ LeRoy township ³⁵ Lodi township. Lyle township. Lyle township. Mapleview village ³⁵	- 533 - 766 - 1,690 - 586 - 959 - 429 - 429 - 574 - 609 - 435	700 1, 696 679 752 507 627 513	585 1, 286 651 661 515 597	Kinbrae village Leota township Lismore township Lismore township. Lismore village Little Rock township. Lotain township Olney township Ransom township	496 593 459	498 632 491 311 527 525 501 565	640 506 325 550 468 487 502
Greenblast township       Hayland township       Isle village ²³ Isle Harbor township ³³ Kathio township       Lewis township       Milaca township       Milaca village       Milo township	. 323 . 674 . 372 . 720	461 567 425 756 83 887 1, 627	523 372 513 63 863 1, 318	Marshall township Nevada township Pleasant Valley township Racine township Rock township Rose Creek village ³³	- 545 - 524 - 404 - 742 - 898 - 314 - 472	549 585 442 789 738 261 514	508 555 430 772 666 210 482	Round Lake village Rushmore village Seward township Summit Lake township Westside township Wilmont township Wilmont village Worthington city ³⁷	- 435 - 368 - 465 - 639 - 455	430 423 547 657 515 591 361 5, 918 948	403 332 587 750 510 590 374 3,878

³¹ MARTIN.—Parts of Fairmont township annexed to Fairmont city in 1945, 1946, and 1947.
 ³² MEEKER.—Cedar Mills village incorporated from part of Cedar Mills township since 1940. That part of Eden Valley village in Meeker County returned in 1940 as dependent in Manannah township; Manannah township faures adjusted accordingly. Litchfield city returned in 1940 as a village.
 ³³ MLEL LACS.—Farts of Lasing township annexed to Element city in 1945 and 1947.
 ³⁴ MORRISON.—Elmidale village incorporated from part of Elmidale township in 1947.
 ³⁵ MOWER.—Parts of Austin and Lansing townships annexed to Lustin city since 1940. Parts of Lo Roy township annexed to Le Roy village in 1947. Mapleview village incorporated from part of Elmidale township in newsch to Rose Creek village in 1948.
 ³⁶ MOKELET.—Parts of Courtland township annexed to Brighton township since 1940. Part of St. Peter city annexed to Oshawa township in 1941.
 ³⁶ NICOLLET.—Part of Courtland township annexed to Brighton township since 1940. Part of St. Peter city annexed to Oshawa township in 1941.
 ³⁷ NOBLES.—Graham Lakes township returned in 1940 as Graham Lake. Parts of Worthington township annexed to Worthington city in 1945, 1946, and 1947.

### Table 6 .-- POPULATION OF COUNTIES BY MINOR CIVIL DIVISIONS: 1930 TO 1950-Con.

	1	<u></u>			<u>[</u>	<u></u>					
County and minor civil division	1950	1940	1930	County and minor civil division	1950	1940	1930	County and minor civil division	1950	1940	1930
Norman County Ada city Anthony township Bear Park township Flom township Fossum township Gary village Good Hope township Green Meadow township Halstad township Halstad village	$\begin{array}{r} 12,909\\ \hline 2,121\\ 258\\ 535\\ 550\\ 393\\ 278\\ 175\\ 239\\ 428\\ 635\\ \end{array}$	14,746 1,938 326 662 658 526 300 198 314 584 570	14,061 1,285 349 600 755 546 308 157 298 665 535	Otier Tail County—Con. Elizabeth village Erhard village ³⁰ Erhards Grove township ³⁰ Everts township Fergus Falls city Fergus Falls township Folden township Friberg township Girard township	$168 \\ 520 \\ 145 \\ 478 \\ 348 \\ 12,917 \\ 451 \\ 427 \\ 540 \\ 364$	176 607 715 384 10, 848 470 538 681 414	164 637 762 373 9, 389 550 534 672 318	Pine County—Con. Birch Oreek township Brone Park township Brook Park township Bruno township Bruno township Chengwatana township Clover township Crosby township Danforth township	429 328 346 148 360 <i>193</i> 407 165 125 101	596 409 309 160 481 234 491 189 134 114	679 397 425 159 383 <i>167</i> 515 153 126 122
Hegne township Headrum township Hendrum village Home Lake township Lake Ida township Lockhart township McDonaldsville township Mary township Ferley village	1	268 520 341 304 346 450 345 381 397 246	819 548 326 383 349 470 366 449 394 231	Gorman township	410 498 1,004 385 439 495 610 508 419 614	504 489 948 400 529 588 658 583 440 692	479 521 731 407 552 557 650 631 408 669	Dell Grove township Denham village. Finlayson township. Finlayson village. Henriette village. Hinckley township. Hinckley township. Kerrick township ⁴¹ . Kerrick township ⁴¹ .	537 96 461 195 100 57 629 902 300 81	$710 \\ 90 \\ 517 \\ 225 \\ 103 \\ 148 \\ 685 \\ 873 \\ 465 \\$	624 523 241 92 128 680 682 425
Pleasant View township Rockwell township Shelly township Spring Creek township Sundal township Twin Valley village Walkon township Wild Rice township	341 174 480 329 190 235 322 899 418 571	391 181 594 344 216 209 402 844 496 732	379 107 670 308 261 304 404 657 482 622	Maplewood township New York Mills village Newton township Norwegian Grove township Oak Valley township Orwell township Oscar township Otter Tail township Otter Tail village	878 398 435 576 302 377 163 237	$\begin{array}{c} 726 \\ 771 \\ 1,020 \\ 582 \\ 540 \\ 662 \\ 358 \\ 420 \\ 208 \\ 254 \end{array}$	$\begin{array}{r} 634\\ 667\\ 1,060\\ 504\\ 558\\ 631\\ 405\\ 542\\ 214\\ 221\\ \end{array}$	Kettle River township Rulledge village Willow River village Munch township Now Dosey township " Norman township Ogema township Park township Ductibe downship	746 <i>163</i> 294 513 196 182 117 287 272 119	$1,062 \\ 161 \\ 314 \\ 586 \\ 236 \\ 141 \\ 364 \\ 344 \\ 126 \\ 040 \\ 040 \\ 040 \\ 040 \\ 040 \\ 040 \\ 040 \\ 040 \\ 040 \\ 040 \\ 040 \\ 040 \\ 040 \\ 040 \\ 040 \\ 040 \\ 040 \\ 040 \\ 040 \\ 040 \\ 040 \\ 040 \\ 040 \\ 040 \\ 040 \\ 040 \\ 040 \\ 040 \\ 040 \\ 040 \\ 040 \\ 040 \\ 040 \\ 040 \\ 040 \\ 040 \\ 040 \\ 040 \\ 040 \\ 040 \\ 040 \\ 040 \\ 040 \\ 040 \\ 040 \\ 040 \\ 040 \\ 040 \\ 040 \\ 040 \\ 040 \\ 040 \\ 040 \\ 040 \\ 040 \\ 040 \\ 040 \\ 040 \\ 040 \\ 040 \\ 040 \\ 040 \\ 040 \\ 040 \\ 040 \\ 040 \\ 040 \\ 040 \\ 040 \\ 040 \\ 040 \\ 040 \\ 040 \\ 040 \\ 040 \\ 040 \\ 040 \\ 040 \\ 040 \\ 040 \\ 040 \\ 040 \\ 040 \\ 040 \\ 040 \\ 040 \\ 040 \\ 040 \\ 040 \\ 040 \\ 040 \\ 040 \\ 040 \\ 040 \\ 040 \\ 040 \\ 040 \\ 040 \\ 040 \\ 040 \\ 040 \\ 040 \\ 040 \\ 040 \\ 040 \\ 040 \\ 040 \\ 040 \\ 040 \\ 040 \\ 040 \\ 040 \\ 040 \\ 040 \\ 040 \\ 040 \\ 040 \\ 040 \\ 040 \\ 040 \\ 040 \\ 040 \\ 040 \\ 040 \\ 040 \\ 040 \\ 040 \\ 040 \\ 040 \\ 040 \\ 040 \\ 040 \\ 040 \\ 040 \\ 040 \\ 040 \\ 040 \\ 040 \\ 040 \\ 040 \\ 040 \\ 040 \\ 040 \\ 040 \\ 040 \\ 040 \\ 040 \\ 040 \\ 040 \\ 040 \\ 040 \\ 040 \\ 040 \\ 040 \\ 040 \\ 040 \\ 040 \\ 040 \\ 040 \\ 040 \\ 040 \\ 040 \\ 040 \\ 040 \\ 040 \\ 040 \\ 040 \\ 040 \\ 040 \\ 040 \\ 040 \\ 040 \\ 040 \\ 040 \\ 040 \\ 040 \\ 040 \\ 040 \\ 040 \\ 040 \\ 040 \\ 040 \\ 040 \\ 040 \\ 040 \\ 040 \\ 040 \\ 040 \\ 040 \\ 040 \\ 040 \\ 040 \\ 040 \\ 040 \\ 040 \\ 040 \\ 040 \\ 040 \\ 040 \\ 040 \\ 040 \\ 040 \\ 040 \\ 040 \\ 040 \\ 040 \\ 040 \\ 040 \\ 040 \\ 040 \\ 040 \\ 040 \\ 040 \\ 040 \\ 040 \\ 040 \\ 040 \\ 040 \\ 040 \\ 040 \\ 040 \\ 040 \\ 040 \\ 040 \\ 040 \\ 040 \\ 040 \\ 040 \\ 040 \\ 040 \\ 040 \\ 040 \\ 040 \\ 040 \\ 040 \\ 040 \\ 040 \\ 040 \\ 040 \\ 040 \\ 040 \\ 040 \\ 040 \\ 040 \\ 040 \\ 040 \\ 040 \\ 040 \\ 040 \\ 040 \\ 040 \\ 040 \\ 040 \\ 040 \\ 040 \\ 040 \\ 040 \\ 040 \\ 040 \\ 040 \\ 040 \\ 040 \\ 040 \\ 040 \\ 040 \\ 040 \\ 040 \\ 040 \\ 040 \\ 040 \\ 040 \\ 040 \\ 040 \\ 040 \\ 040 \\ 040 \\ 040 \\ 040 \\ 040 \\ 040 \\ 040 \\ 040 \\ 040 \\ 040 \\ 040 \\ 040 \\ 040 \\ 040 \\ 040 \\ 040 \\ 040 \\ 040 \\ 040 \\ 040 \\ 040 \\ 040 \\ 040 \\ 040 \\ 040 \\ 040 \\ 040 \\ 040 \\ 040 \\ 040 \\ 040 \\ 040 \\ 040 \\ 040 \\ 040 \\ 040 \\ 040 \\ 040 \\ 040 \\ 040 \\ 040 \\ 040 \\ 040 \\ 040 \\ 040 \\ 040 \\ 040 \\ 040 \\ 040 \\ 040 \\ 040 \\ 040 \\ 040 \\ 040 \\ 040 \\ 040 \\ 040 \\ 04$	758 95 \$53 577 188 214 337 202 129
Winchester township Olmsted County Byron village Cascade township ³⁸ Chatfield city (part) Dover township Dover village Elmira township. From township.	48, 228 385 1, 331 487 524 969	483 42, 658 341 956 491 529 269 481 554	444 35, 426 323 795 388 559 272 542 577	Otto township Parkers Prairie township Parkers Prairie township Pelican township. Pelican Rapids village Perham township Perham village. Pine Lake township Richville village	1 800	620 649 556 781 585 1,560 505 1,534 480 233	$\begin{array}{r} 601\\ 684\\ 535\\ 631\\ 2,046\\ 1,365\\ 545\\ 1,411\\ 431\\ 179\end{array}$	Partridge township. Pine City township. Pine City township. Pine City township. Pokegama township. Rock Creek township. Rock Creek township. Sandstone township. Sandstone township. Sturgeon Lake township. Sturgeon Lake township.	562 813 1,937 481 967 892 608 490 1,097 480 189	646 955 1,718 508 1,172 1,033 490 1,559 021 215	$\begin{array}{c} 740\\ 981\\ 1,343\\ 585\\ 1,248\\ 1,043\\ 840\\ 508\\ 1,083\\ 046\\ $210\end{array}$
Boyes vinage       Buris township.       Eyota township.       Eyota village.       Farnington township.       Haverhill township.       High Forest township.       Kalmar township.       Markon township.       New Haven township.       Orion township.       Orion township.	943 825 1,571 902 470 1 014	438 621 684 878 785 789 1,022 585 777	404 629 652 744 720 659 974 564 906	Rothsay village (part). ⁵⁹ Rush Lake township Seambler township Star Lake township Sverdrup township Tordenskjold township Trondhjem township ³⁹ Tumuli township ³⁰	118 407 467 357 497 578 523 382 407 336	514 544 388 585 662 599 515 446 353	523 599 437 481 698 660 587 468 308	Wilma township Windemere township Twp. 43 North, range 17 West 41. Pipestone County Actna township Burka township.	71 392 40	154 489 79 13,794 536 493 490	104 528 121 12,238 525 463 430
Pleasant Grove township Quincy township Rochester city ³⁴ Rock Dell township. ³⁸ Salem township Stewartville village	804 469 29, 885 2, 334	$\begin{array}{c} 777\\ 879\\ 544\\ 26,312\\ 1,486\\ 703\\ 819\\ 1,025\\ 690\\ \end{array}$	824 554 20, 621 836 653 760 793	Urbank village ³⁹ Vorgas village Vining village Western township Woodside township Pennington County	162 301 180 301 434	351 176 332 601 12, 913	323 222 326 573 10, 487	Eder township Elmer township Fountain Prairie township Grange township Aray township Hatfield village	539 961 494 431 436 382 110 263	584 81.6 498 529 469 438 73 303	534 627 557 540 485 453 112 275
Otier Tail County Aastad township Amor township Aurdal township Battle Lake village Blowers township Blowto township	51, 320 364 413 561 714 486 749	53, 192 416 357 609 623 618 831	677 51,006 473 405 650 552 610 809 204	Black River township Bray township	125 120 222 98 144 188	140 164 144 267 122 174 304 401 289 187	$150 \\ 167 \\ 139 \\ 249 \\ 76 \\ 171 \\ 268 \\ 376 \\ 262 \\ 193 \\$	Holen village.         Jasper village (part).         Osborne township	$\begin{array}{c} 135\\723\\527\\5,269\\446\\584\\506\\140\\465\\277\end{array}$	174 777 584 4,682 466 480 503 167 480 253	203 669 562 3,489 487 387 537 130 532 235
Bluffton village Buse township Butler township Candor township	400 355	234 557 472 464	204 499 474 360	Norden township North township ⁴⁰	255 1,089 138	318 1,059 127	262 739 113	Polk County	<b>35, 900</b> 190	37,734 235	36,019
Carlisle township Clitherall township Conternation of the second secon	445 175 563 482 270 425 452 523	328 488 172 650 526 226 531 511 616	379 443 151 687 560 182 543 509 660	Polk Centre township Reiner township River Falls township a Rocksbury township 40 St. Hilaire village Sanders township Silvorton township Smiley township	133 181 260 659 276 296 240 357	158 229 323 685 288 358 256 376	179 193 293 593 280 338 216 379	Angus township Badger township Belgium township Brandsvold township Brandsvold township Brislet township Bygiand township Chester township	244 321 170 199 442 139 132 363 231	286 385 168 213 526 136 174 506 297	307 349 115 226 538 132 178 560 234
Deer Creek village Dent village Dora township Dunn township Eagle Lake township Eastern township Edna township Effington township Effington township Elizabeth township	187 406 454 489 444 418 536 443	405 204 494 519 539 473 515 732 475	337 224 491 415 558 446 515 794 572	Star township	6, 926 199 18, 223 251 190 387 366	· · · ·	854 4, 268 230 20, 264 215 327 298 316		$\begin{array}{c} 7,352\\ 357\\ 5,049\\ 608\\ 234\\ 320\end{array}$	$\begin{array}{c} 253 \\ 774 \\ 7, 161 \\ 425 \\ 3, 511 \\ 541 \\ 581 \\ 291 \\ 349 \end{array}$	•

¹⁸ OLENSTED.—Parts of Cascade township annexed to Rochester city in 1943, 1946, 1947, and 1948. Parts of Rochester township annexed to Rochester city in 1941, 1946, 1947, and 1948.
 ¹⁹ OTTER TAIL.—Urbank village incorporated and made independent of Effington township in 1947. Erhard village incorporated and made independent of Effington township in 1947. Erhard village incorporated and made independent of Erhards Grove township in 1940.
 ⁴⁰ PTENINGTON.—Highlanding township returned in 1940 as High Landing. Parts of North and Rocksbury townships annexed to Thiof River Falls city in 1941 and 1945 and in 1947. Erspectively.
 ⁴¹ PINE.—Kerrick village incorporated from part of Kerrick township in 1946. New Dosey township organized from Dosey township and township 44 North, ranges 15 West (Part) and 16 West, in 1949. Township 43 North, range 17 West, returned in 1940.
 ⁴² PINESTONE.—Parts of Gray township annexed to Pipestone city in 1945.
 ⁴³ POLK.—Parts of Lowell township annexed to Pipestone city in 1945.

and the second second

### MINNESOTA

### 23-22

1

たね

静雨

# Table 6 .--- POPULATION OF COUNTIES BY MINOR CIVIL DIVISIONS: 1930 TO 1950-Con.

County and minor civil division	1950	1940	1930	County and minor civil division	1950	1940	1930	County and minor civil division	1950	1940	1930
Polk County—Con. Fairfax township Fanny township. Farley township. Fisher township. Fisher township. Fisher tillage Gardiet township. Gardiet township. Gardiet township. Gardiet township.	312 166 146 890 566 <i>\$02</i> 1, 614 541 494 421	$376 \\ 204 \\ 160 \\ 907 \\ 740 \\ $33 \\ 1,271 \\ 627 \\ 565 \\ 480 \\ 100 \\ 100 \\ 100 \\ 100 \\ 100 \\ 100 \\ 100 \\ 100 \\ 100 \\ 100 \\ 100 \\ 100 \\ 100 \\ 100 \\ 100 \\ 100 \\ 100 \\ 100 \\ 100 \\ 100 \\ 100 \\ 100 \\ 100 \\ 100 \\ 100 \\ 100 \\ 100 \\ 100 \\ 100 \\ 100 \\ 100 \\ 100 \\ 100 \\ 100 \\ 100 \\ 100 \\ 100 \\ 100 \\ 100 \\ 100 \\ 100 \\ 100 \\ 100 \\ 100 \\ 100 \\ 100 \\ 100 \\ 100 \\ 100 \\ 100 \\ 100 \\ 100 \\ 100 \\ 100 \\ 100 \\ 100 \\ 100 \\ 100 \\ 100 \\ 100 \\ 100 \\ 100 \\ 100 \\ 100 \\ 100 \\ 100 \\ 100 \\ 100 \\ 100 \\ 100 \\ 100 \\ 100 \\ 100 \\ 100 \\ 100 \\ 100 \\ 100 \\ 100 \\ 100 \\ 100 \\ 100 \\ 100 \\ 100 \\ 100 \\ 100 \\ 100 \\ 100 \\ 100 \\ 100 \\ 100 \\ 100 \\ 100 \\ 100 \\ 100 \\ 100 \\ 100 \\ 100 \\ 100 \\ 100 \\ 100 \\ 100 \\ 100 \\ 100 \\ 100 \\ 100 \\ 100 \\ 100 \\ 100 \\ 100 \\ 100 \\ 100 \\ 100 \\ 100 \\ 100 \\ 100 \\ 100 \\ 100 \\ 100 \\ 100 \\ 100 \\ 100 \\ 100 \\ 100 \\ 100 \\ 100 \\ 100 \\ 100 \\ 100 \\ 100 \\ 100 \\ 100 \\ 100 \\ 100 \\ 100 \\ 100 \\ 100 \\ 100 \\ 100 \\ 100 \\ 100 \\ 100 \\ 100 \\ 100 \\ 100 \\ 100 \\ 100 \\ 100 \\ 100 \\ 100 \\ 100 \\ 100 \\ 100 \\ 100 \\ 100 \\ 100 \\ 100 \\ 100 \\ 100 \\ 100 \\ 100 \\ 100 \\ 100 \\ 100 \\ 100 \\ 100 \\ 100 \\ 100 \\ 100 \\ 100 \\ 100 \\ 100 \\ 100 \\ 100 \\ 100 \\ 100 \\ 100 \\ 100 \\ 100 \\ 100 \\ 100 \\ 100 \\ 100 \\ 100 \\ 100 \\ 100 \\ 100 \\ 100 \\ 100 \\ 100 \\ 100 \\ 100 \\ 100 \\ 100 \\ 100 \\ 100 \\ 100 \\ 100 \\ 100 \\ 100 \\ 100 \\ 100 \\ 100 \\ 100 \\ 100 \\ 100 \\ 100 \\ 100 \\ 100 \\ 100 \\ 100 \\ 100 \\ 100 \\ 100 \\ 100 \\ 100 \\ 100 \\ 100 \\ 100 \\ 100 \\ 100 \\ 100 \\ 100 \\ 100 \\ 100 \\ 100 \\ 100 \\ 100 \\ 100 \\ 100 \\ 100 \\ 100 \\ 100 \\ 100 \\ 100 \\ 100 \\ 100 \\ 100 \\ 100 \\ 100 \\ 100 \\ 100 \\ 100 \\ 100 \\ 100 \\ 100 \\ 100 \\ 100 \\ 100 \\ 100 \\ 100 \\ 100 \\ 100 \\ 100 \\ 100 \\ 100 \\ 100 \\ 100 \\ 100 \\ 100 \\ 100 \\ 100 \\ 100 \\ 100 \\ 100 \\ 100 \\ 100 \\ 100 \\ 100 \\ 100 \\ 100 \\ 100 \\ 100 \\ 100 \\ 100 \\ 100 \\ 100 \\ 100 \\ 100 \\ 100 \\ 100 \\ 100 \\ 100 \\ 100 \\ 100 \\ 100 \\ 100 \\ 100 \\ 100 \\ 100 \\ 100 \\ 100 \\ 100 \\ 100 \\ 100 \\ 100 \\ 100 \\ 100 \\ 100 \\ 100 \\ 100 \\ 100 \\ 100 \\ 100 \\ 100 \\ 100 \\ 100 \\ 100 \\ 100 \\ 100 \\ 100 \\ 100 \\ 100 \\ 100 \\ 100 \\ 100 \\ 100 \\ 100 \\ 100 \\ 100 \\ 100 \\ 100 \\ 100 \\ 100 \\ 100 \\ 100 \\ 100 \\ 100 \\ 100 \\ 100 \\ 100 \\ 10$	355 262 173 800 791 <i>297</i> 978 622 592 592 507	Ramsey County Falcon Heights village ⁴⁵ Lauderdale village ⁴⁵ New Brighton village New Canada township New Canada township North St. Paul village Rosseville village ⁴⁵ St. Paul city White Bear township White Bear Lake city	3,884 1,033 6,182 2,218 9,286 4,248 6,437	309, 935  1, 924 058 5, 417 3, 135  287, 736 3, 430 2, 858	286,721    	Renville County—Con. Danube village Ermet township Fricson township Flora township Franklin village Hawk Creek township Hector township Hector village Henryville township	437 453 551 1, 143 464 365 365 574 1, 196 519	$\begin{array}{c} 350 \\ 523 \\ 600 \\ 1, 116 \\ 477 \\ 502 \\ 402 \\ 018 \\ 1, 044 \\ 558 \end{array}$	352 560 032 016 520 535 508 508 568 864 864
Godfrey township. Graud Forks township . Grove Park township. Gully township. Gully village Hammond township. Heigeland township. Higdem township. Higdem township. Hill River township.	358 320 183 88 97 227 409 330	426 375 393 372 164 142 107 289 492 421	436 372 340 402 138 94 272 517 457	Red Lake County Browns Creek township Emardville township. Equality township. Garnes township. Lake Pleasant township. Lambert township. Louisville township.	6,806 110 441 380 357 400 273 435 328 494	7,413 145 557 472 438 438 300 517 371	6,887 134 527 511 471 382 280 402 369 377	Kingman township Martinsburg township Melville township Morton village Norfolk township Olivia village ⁴¹ Oseela township Palmyra township Preston Lake township Renville city	452 482 555 794 464 2, 012 484 528 549 1, 323	486 555 540 904 501 1, 788 525 596 611 1, 256	531 553 614 756 459 1, 475 481 608 584 1, 064
Huntsville township Johnson township Kertsonville township King township King township Knute township Lengby village Lessor township Liberty township Lowell township	431 211 197 192 355 491 206 330 242 720	602 228 208 208 444 586 195 461 282 784	504 254 235 218 484 585 144 500 335 725	Oklee village Plummer village Poplar River township Red Lake Falls city River township Terrehonne township Wylie township	340 551 1, 733 295 117 396 156	$\begin{array}{c} 414\\ 312\\ 703\\ 1,530\\ 404\\ 133\\ 520\\ 159\\ 22,290\end{array}$	377 279 575 1, 386 409 145 512 122 20, 620	Sacred Heart township Sacred Heart village Troy township Wang township Wellington township Winfield township Rice County	620 745 536 513 403 400 36, 235	717 752 593 500 571 516 32, 160	777 685 569 656 529 571 29, 974 815
McIntosh village Mentor village Neshit township. Northland township. Onstad township. Parneli township. Queen township. Reis township. Reis township.	881 321 210 189 363 191 136 489	903 287 236 175 421 215 159 589 250 125	688 265 308 186 437 219 179 572 286 149	Redwood County Belview village 4 Brook ville township Charlestown township Delhi township Delhi village Gales township Granite Rock township Honner township 4 Johnson ville township	381 524 475 239 412 152 373 558	409 581 481 240 449 174 389 588 104	350 640 510 206 420 178 373 585 104	Bridgewater township Cannon City township Dennison village (part) Brin township Faribault city Forest township Honsdale village Morristown township ⁴⁵	$1,276 \\910 \\5 \\469 \\698 \\16,028 \\600 \\510 \\749 \\533$	881 807 10 450 841 14, 527 744 545 769 677	931 9 377 868 12, 767 717 508 811 613
Roome township Rosebud township Russia township Sendsville township Sendia township Sletten township Sullivan township Tabor township Tilden township Tynsid township	321 461 185 134 140 354 240 323 120 124	395 537 271 230 191 453 314 390 163 173	497 471 294 189 168 490 314 385 175 193	Jonnson ville township Lamberton township Lamberton township Lucan village Milroy village Morgan township Morgan village New A von township North Hero township North Hedwood village	370 493 1, 208 246 268 513 949 511	503 399 679 922 226 261 588 846 566 430 211	520 421 680 782 182 197 600 640 539 519	Nerstrand village Northfield city Richland township Shieldsville township Walcott township Wobster township Webster township Webster township Webster township Wheatland township	228 7, 487 601 655 542 834 880 908 820 924 569	251 4, 533 666 003 044 840 812 908 743 1, 030 633	283 4, 153 672 660 888 771 976 768 1, 032 609
Vincland township Winger township Winger village Woodside township Pope County	272 456 283 564 12,862	403 582 301 650 13, 544	497 624 258 616 13, 085	Parton township Redwood Falls city ⁴⁶ Redwood Falls township Ravere village Sanborn village Seaforth village	579 3, 813	677 3, 270 487 197 580 148	668 2,552 479 146 518 124	Rock County Battle Plain township Beaver Oreek township Beaver Oreek village	11, 278 486 612 245 742	10, 933 486 672 254 634	10, 962 504 751 224 730
Bangor township Barsness township Ben Wade township Bine Mounds township Chippewa Falls township Cyrus village Farwell village Gilchrist township	448 396 423 363	331 385 454 440 453 357 132 452	322 384 506 533 407 386 147	Sheridan township Sheriman township Springdale township Sundown township Swedes Forest township Three Lakes township	456 355 445 511 266 519	532 387 481 596	532 355 475 576 303 488	Steen village ¹⁰ Denver township Hardwick village Hills village Jasper village (part) Kanøranzi township	228 416 297 520 117 444	420 273 450 103 452	475 247 407 100 558
Glenwood city **. Glenwood townsdip ** Grove Lake township Hoff township Langhei township Leven township Lorg Beach village	2, 666 583 367 277 304 398 469 181	2,564 604 428 387 308 487 467 119 273	420 2, 220 549 413 414 365 528 400 	Underwood township Vail township Vesta township Wabasso village Wahut Grove village Water bury township Westline township Willow Lake township	447 840 93 890 178 538	546 536 334 604 753 191 615 453	427 564 477 310 482 586 151 594 532 649	Kenneth village ⁴⁹ Luverne eity Magnolia township Mardin township Mardin township Mound township Rose Dell township Springwater township Vienna township ⁴⁹	$\begin{array}{c} 119\\ 3,650\\ 452\\ 397\\ 200\\ 677\\ 418\\ 516\\ 539\\ 376\end{array}$	148 3, 114 483 399 273 750 418 581 578 584	$\begin{array}{c} 118\\ 2,044\\ 503\\ 416\\ 240\\ 875\\ 463\\ 644\\ 634\\ 647\end{array}$
Lowry village Minnewaska township New Prairie township Nora township	.) 371	272 419 448	336 461 503	Renville County			23,645	Roseau County	14, 505	15,103	12,621
Reno township Rolling Forks township Sedan village Villard village Wastport township Westport township White Bear Lake township 4 POLKFor footnote, see	$\begin{array}{c} 413\\ 328\\ 134\\ 1,143\\ 288\\ 354\\ 410\\ 96\\ 464\\ \end{array}$	409 375 126 972 248 422 458 102 556	447 429 125 781 234 453 388 81 581	Bandon township Beaver Falls township Birch Cooley township Bird Island township " Boon Lake township Brookrield township Buffalo Lake village Cairo township Camp township Crooks township	529 480 1,333 597	445 639 496 1, 201 584 527 637 711 482	420 564 535 1,004 661 554 545 706	Badger village         Barnett township         Barto township         Beaver township         Blooming Valley township         Cedarbend township         Deer township         Deer township         Dieter township         Dieter township         Falun township	171 331 337	404 352 345 212 69 240 294 196 410 362 379	203 38 155 235 167 407 270

44 POIX. —For footnote, see preceding page.
49 ROTX. —For footnote, see preceding page.
40 RANSEY. —Falcon Heights and Lauderdale villages incorporated from Rose township in 1949. Roseville village incorporated from part of Rose township in 1948.
48 REDVULE. —Part of Belview village annexed to Bird Island township in 1948.
48 RICE. —Part of Morristown village annexed to Morristown township in 1941.
49 ROCK.—Steen village incorporated in 1942. Kenneth village made independent of Vienna township in 1950.

### Table 6.-POPULATION OF COUNTIES BY MINOR CIVIL DIVISIONS: 1930 TO 1950-Con.

	1										
County and minor civil division	1950	1940	1930	County and minor civil division	1950	1940	1930	County and minor civil division	1950	1940	1930
Roseau County-Con. Golden Valley township. Greenbush village Hereim township. Hereim township. Jadis township ⁵⁰ Laona township. Laona township. Malung township. Malung township.	143	227 556 282 271 290 651 369 181 512 425	$188 \\ 387 \\ 214 \\ 254 \\ 275 \\ 591 \\ 201 \\ 149 \\ 438 \\ 345 \\ 345 \\ 345 \\ 345 \\ 345 \\ 387 \\ 387 \\ 387 \\ 387 \\ 387 \\ 387 \\ 387 \\ 387 \\ 387 \\ 387 \\ 387 \\ 387 \\ 387 \\ 387 \\ 387 \\ 387 \\ 387 \\ 387 \\ 387 \\ 387 \\ 387 \\ 387 \\ 387 \\ 387 \\ 387 \\ 387 \\ 387 \\ 387 \\ 387 \\ 387 \\ 387 \\ 387 \\ 387 \\ 387 \\ 387 \\ 387 \\ 387 \\ 387 \\ 387 \\ 387 \\ 387 \\ 387 \\ 387 \\ 387 \\ 387 \\ 387 \\ 387 \\ 387 \\ 387 \\ 387 \\ 387 \\ 387 \\ 387 \\ 387 \\ 387 \\ 387 \\ 387 \\ 387 \\ 387 \\ 387 \\ 387 \\ 387 \\ 387 \\ 387 \\ 387 \\ 387 \\ 387 \\ 387 \\ 387 \\ 387 \\ 387 \\ 387 \\ 387 \\ 387 \\ 387 \\ 387 \\ 387 \\ 387 \\ 387 \\ 387 \\ 387 \\ 387 \\ 387 \\ 387 \\ 387 \\ 387 \\ 387 \\ 387 \\ 387 \\ 387 \\ 387 \\ 387 \\ 387 \\ 387 \\ 387 \\ 387 \\ 387 \\ 387 \\ 387 \\ 387 \\ 387 \\ 387 \\ 387 \\ 387 \\ 387 \\ 387 \\ 387 \\ 387 \\ 387 \\ 387 \\ 387 \\ 387 \\ 387 \\ 387 \\ 387 \\ 387 \\ 387 \\ 387 \\ 387 \\ 387 \\ 387 \\ 387 \\ 387 \\ 387 \\ 387 \\ 387 \\ 387 \\ 387 \\ 387 \\ 387 \\ 387 \\ 387 \\ 387 \\ 387 \\ 387 \\ 387 \\ 387 \\ 387 \\ 387 \\ 387 \\ 387 \\ 387 \\ 387 \\ 387 \\ 387 \\ 387 \\ 387 \\ 387 \\ 387 \\ 387 \\ 387 \\ 387 \\ 387 \\ 387 \\ 387 \\ 387 \\ 387 \\ 387 \\ 387 \\ 387 \\ 387 \\ 387 \\ 387 \\ 387 \\ 387 \\ 387 \\ 387 \\ 387 \\ 387 \\ 387 \\ 387 \\ 387 \\ 387 \\ 387 \\ 387 \\ 387 \\ 387 \\ 387 \\ 387 \\ 387 \\ 387 \\ 387 \\ 387 \\ 387 \\ 387 \\ 387 \\ 387 \\ 387 \\ 387 \\ 387 \\ 387 \\ 387 \\ 387 \\ 387 \\ 387 \\ 387 \\ 387 \\ 387 \\ 387 \\ 387 \\ 387 \\ 387 \\ 387 \\ 387 \\ 387 \\ 387 \\ 387 \\ 387 \\ 387 \\ 387 \\ 387 \\ 387 \\ 387 \\ 387 \\ 387 \\ 387 \\ 387 \\ 387 \\ 387 \\ 387 \\ 387 \\ 387 \\ 387 \\ 387 \\ 387 \\ 387 \\ 387 \\ 387 \\ 387 \\ 387 \\ 387 \\ 387 \\ 387 \\ 387 \\ 387 \\ 387 \\ 387 \\ 387 \\ 387 \\ 387 \\ 387 \\ 387 \\ 387 \\ 387 \\ 387 \\ 387 \\ 387 \\ 387 \\ 387 \\ 387 \\ 387 \\ 387 \\ 387 \\ 387 \\ 387 \\ 387 \\ 387 \\ 387 \\ 387 \\ 387 \\ 387 \\ 387 \\ 387 \\ 387 \\ 387 \\ 387 \\ 387 \\ 387 \\ 387 \\ 387 \\ 387 \\ 387 \\ 387 \\ 387 \\ 387 \\ 387 \\ 387 \\ 387 \\ 387 \\ 387 \\ 387 \\ 387 \\ 387 \\ 387 \\ 387 \\ 387 \\ 387 \\ 387 \\ 387 \\ 387 \\ 387 \\ 387 \\ 387 \\ 387 \\ 387 \\ 387 \\ 387 \\ 387 \\ 387 \\ 387 \\ 387 \\ 387 \\ 387 \\ 387 \\ 387 \\ 387 \\ 387 \\ 387 \\ 387 \\ 387 \\ 387 \\ 387 \\ 387 \\ 387 \\ 387 \\ 387 \\ 387 \\ 387 \\ 387 \\ 387 \\ 387 \\ 387 \\ 387 \\ 387 \\ 387 \\ 387 \\ 387 $	St. Louis County—Con. Fayal township. Field township. Floodwood township. Ploodwood diwnship. Ploodwood dillage. Franklin village. Franklin village. Fractity. Fredenberg township. French township.	780 381 200 1, 187 115 134 186 150 2, 247	818 389 210 1, 103 <i>571</i> 515 155 155 153 151 2, 504	722 396 188 786 343 625 149 108 72 2, 722	St. Louis County-Con. Twp. 60 North, range 21 West. Twp. 60 North, range 18 West. Twp. 60 North, range 19 West (part). Twp. 60 North, range 20 West 4 Twp. 61 North, range 12 West. Twp. 61 North, range 13 West. Twp. 61 North, range 14 West. Twp. 61 North, range 17 West. Twp. 62 North, range 16 West.	113 237 54 42 34 36 	138 230 81 78 32 46 1 27 188	132 153 90 32 43 37 14 49 140
Moose township	$ \begin{array}{c} 153 \\ 120 \\ 157 \\ 165 \\ 179 \\ 191 \\ 228 \\ 2,231 \\ \end{array} $	$\left \begin{array}{c} 228\\ 617\\ 179\\ 114\\ 175\\ 160\\ 205\\ 220\\ 304\\ 1,775\\ \end{array}\right $	$199 \\ 360 \\ 157 \\ 82 \\ 158 \\ 128 \\ 174 \\ 190 \\ 287 \\ 1,028$	Gnesen township Grand Lake township. Great Scott township. Halden township. Hibbing village a Industrial township. Kelsey township. Kuney village. Kugler township.	430 788 276 . 207 3, 169 16, 276 413 240 336 120	$\begin{array}{c} 437\\695\\377\\390\\2,162\\16,385\\399\\284\\462\\127\end{array}$	$\begin{array}{c} 391 \\ 624 \\ 480 \\ 353 \\ 1, 212 \\ 15, 666 \\ 335 \\ 248 \\ 737 \\ 116 \end{array}$	Twp. 62 North, range 17 West_ Twp. 63 North, range 14 West_ Twp. 63 North, range 14 West_ Twp. 63 North, range 15 West_ Twp. 63 North, range 16 West_ Twp. 63 North, range 17 West_ Twp. 63 North, range 19 West_ Twp. 64 North, range 12 West_ Twp. 64 North, range 12 West_ Twp. 64 North, range 13 West_ Twp. 64 North, range 13 West_ Twp. 64 North, range 13 West_	51 202 1 2 8 57 111 171 7 5 40	$\begin{array}{c} 82 \\ 225 \\ 1 \\ 6 \\ 10 \\ 34 \\ 160 \\ 231 \\ 11 \\ 2 \\ 75 \end{array}$	103 208 1 8 12 35 175 283 1 1 88
Ross township Skagen township Soler township Stafford township Stafford township Stokes township Strathcona village Warroad village ⁶⁰ Twp. 159 North, range 37 West Twp. 160 North, range 37 West	$ \begin{array}{r}     307 \\     257 \\     316 \\     143 \\     1,276 \\   \end{array} $	387 254 205 362 284 320 114 1, 309 19	314 257 252 353 330 297 112 1, 184 189 61	Lakewood township Lavell township Leiding township Linden Grove township McDavitt township McKinley village Meadowlands township Meadowlands village Mesaba township Midway township	1,076 375 480 183 343 196 433 134 20 1,497	917 451 675 248 394 235 573 142 17 1,154	532 561 719 252 393 304 563 121 26 1,010	Twp. 64 North, range 21 West. Twp. 65 North, range 12 West. Twp. 65 North, range 13 West. Twp. 65 North, range 16 West. Twp. 65 North, range 10 West. Twp. 66 North, range 12 West. Twp. 66 North, range 15 West. Twp. 66 North, range 15 West. Twp. 66 North, range 16 West. Twp. 66 North, range 18 West. Twp. 66 North, range 10 West.	53 3 4 302 2 1 4 62	108 12 	95 19 4 17 181
Twp.161 North, range 35 West. Twp.161 North, range 36 West. Twp.162 North, range 37 West. Twp.163 North, range 37 West. (part) ³⁰ Twp.163 North, range 38 West. Twp.163 North, range 38 West. Twp.163 North, range 39 West (part). Twp.163 North, range 40 West	$ \begin{array}{c} 27 \\ 130 \\ 136 \\ 48 \\ 164 \\ 222 \\ 123 \\ 4 \end{array} $	105 140 107 40 179 154 6	151 130 79 31 	Missabe Mountain township Morcom township Morse township Ness township Ness township New Independence township Nichols township Leonidas village (port) Normanna township Northland township	283 181 738 1, 377 123 195 1, 293 88 192 102	427 204 706 1, 492 176 260 1, 678 440 239 139	$\begin{array}{c} 828\\ 195\\ 505\\ 1,349\\ 186\\ 189\\ 1,629\\ \mu 99\\ 203\\ 117\end{array}$	Twp. 66 North, range 21 West Twp. 67 North, range 14 West Twp. 67 North, range 16 West Twp. 67 North, range 16 West Twp. 67 North, range 18 West Twp. 67 North, range 19 West Twp. 67 North, range 20 West Twp. 67 North, range 20 West Twp. 67 North, range 21 West Twp. 68 North, range 14 West	6 2 1 3 85 18 12	2 4 58 1 9 22 94 5	16 3 42 76
(part) Twp. 163 North, range 43 West Twp. 164 North, range 36 West Twp. 164 North, range 37 West Twp. 164 North, range 40 West Twp. 164 North, range 40 West Twp. 164 North, range 43 West St. Louis County	26 10 5 15	34 1 26 27 6 20 	26 1  17 8 204, 596	Orr village Owens township Payne township Pitke township Portage township Proter township Proter village Rice Lake township Rice Lake township Sandy township Solway township	309 461 75 328 207 97 2, 693 2, 838 235 744	234 419 113 390 287 132 2,468 2,300 273 661	364 112 462 237 129 2,521 1,573 270 557	Twp. 68 North, range 15 West. Twp. 68 North, range 17 West. Twp. 68 North, range 18 West. Twp. 68 North, range 19 West. Twp. 68 North, range 20 West. Twp. 68 North, range 21 West. Twp. 69 North, range 17 West. Twp. 69 North, range 18 West. Twp. 69 North, range 18 West. Twp. 69 North, range 20 West.	4 	7 54 56 41 1 2 10 6	76 26 16 
Alango township	$ \begin{array}{r} 286 \\ 125 \\ 269 \\ 117 \\ 171 \\ 105 \\ 1 371 \\ \end{array} $	440 329 126 372 118 205 84 1,528 850 148	454 306 138 418 131 222 104 1,463 930 172	Stoney Brook township Stunz township ⁵¹ Toivola township Toivola township Tower eity Van Buren township Vermilion Lake township Virginia eity Waasa township White township	172 4, 681 181 293 285 12, 486 255 801	275 4, 437 246 427 820 342 317 12, 264 368 1, 000	$\begin{array}{r} 217\\ 4,345\\ 229\\ 410\\ 801\\ 351\\ 260\\ 11,963\\ 369\\ 903\\ \end{array}$	Twp. 69 North, range 21 West. Twp. 70 North, range 18 West. Twp. 70 North, range 19 West. Twp. 70 North, range 21 West. Twp. 71 North, range 20 West. Twp. 71 North, range 21 West. Scott County.	174 5 2 5 16, 486	169 3 2 4 5 15, 585	104 20 41 9 14,116
Beatty township. Biwabik township ⁵¹ Biwabik etiy ⁵¹ Breitung township. Brovator township. Buhl village ⁵¹ Canosia township Cedar Valley township. Cherry township. Chisbolm etiy	236 1, 565 <i>1, 245</i> 852	258 322 1, 304 1, 007 453 1, 600 432 361 406 7, 487	197 353 1, 883 1, 002 337 1, 634 357 317 392 8, 308	Willow Valley township Winton village. Wourt township Twp. 52 North, range 12 West Twp. 53 North, range 16 West Twp. 54 North, range 14 West Twp. 54 North, range 14 West Twp. 54 North, range 14 West Twp. 55 North, range 14 West	181 184 218 121 22 54 45 8 17 1	209 224 267 153 	212 341 294 141 7 73 4 4 39 13	Belle Plaine borough Belle Plaine township Cedar Lake township Cedar Lake township Baglo Creek township Prior Lake village (parl) Biko village ³³ Glendale township Savage village	1,708 828 570 658 393 758 11 111 694 389 942	1,407 892 606 764 348 556 8 1,043 222 1,059	1,236 924 583 758 309 602 464 814
Clinton township si fron Junction mllage Cook village Cotton township Culver township Brookston village Duluth city Duluth township Ellsburg township	728 128 306 482 316 461 180	709 107 337 470 453 418 135 101,065 794 144	$782 \\ 128 \\ 365 \\ 272 \\ 411 \\ 402 \\ 144 \\ 101, 463 \\ 728 \\ 120 \\ 120 \\ 120 \\ 120 \\ 120 \\ 120 \\ 120 \\ 120 \\ 120 \\ 120 \\ 120 \\ 120 \\ 120 \\ 120 \\ 120 \\ 120 \\ 120 \\ 120 \\ 120 \\ 120 \\ 120 \\ 120 \\ 120 \\ 120 \\ 120 \\ 120 \\ 120 \\ 120 \\ 120 \\ 120 \\ 120 \\ 120 \\ 120 \\ 120 \\ 120 \\ 120 \\ 120 \\ 120 \\ 120 \\ 120 \\ 120 \\ 120 \\ 120 \\ 120 \\ 120 \\ 120 \\ 120 \\ 120 \\ 120 \\ 120 \\ 120 \\ 120 \\ 120 \\ 120 \\ 120 \\ 120 \\ 120 \\ 120 \\ 120 \\ 120 \\ 120 \\ 120 \\ 120 \\ 120 \\ 120 \\ 120 \\ 120 \\ 120 \\ 120 \\ 120 \\ 120 \\ 120 \\ 120 \\ 120 \\ 120 \\ 120 \\ 120 \\ 120 \\ 120 \\ 120 \\ 120 \\ 120 \\ 120 \\ 120 \\ 120 \\ 120 \\ 120 \\ 120 \\ 120 \\ 120 \\ 120 \\ 120 \\ 120 \\ 120 \\ 120 \\ 120 \\ 120 \\ 120 \\ 120 \\ 120 \\ 120 \\ 120 \\ 120 \\ 120 \\ 120 \\ 120 \\ 120 \\ 120 \\ 120 \\ 120 \\ 120 \\ 120 \\ 120 \\ 120 \\ 120 \\ 120 \\ 120 \\ 120 \\ 120 \\ 120 \\ 120 \\ 120 \\ 120 \\ 120 \\ 120 \\ 120 \\ 120 \\ 120 \\ 120 \\ 120 \\ 120 \\ 120 \\ 120 \\ 120 \\ 120 \\ 120 \\ 120 \\ 120 \\ 120 \\ 120 \\ 120 \\ 120 \\ 120 \\ 120 \\ 120 \\ 120 \\ 120 \\ 120 \\ 120 \\ 120 \\ 120 \\ 120 \\ 120 \\ 120 \\ 120 \\ 120 \\ 120 \\ 120 \\ 120 \\ 120 \\ 120 \\ 120 \\ 120 \\ 120 \\ 120 \\ 120 \\ 120 \\ 120 \\ 120 \\ 120 \\ 120 \\ 120 \\ 120 \\ 120 \\ 120 \\ 120 \\ 120 \\ 120 \\ 120 \\ 120 \\ 120 \\ 120 \\ 120 \\ 120 \\ 120 \\ 120 \\ 120 \\ 120 \\ 120 \\ 120 \\ 120 \\ 120 \\ 120 \\ 120 \\ 120 \\ 120 \\ 120 \\ 120 \\ 120 \\ 120 \\ 120 \\ 120 \\ 120 \\ 120 \\ 120 \\ 120 \\ 120 \\ 120 \\ 120 \\ 120 \\ 120 \\ 120 \\ 120 \\ 120 \\ 120 \\ 120 \\ 120 \\ 120 \\ 120 \\ 120 \\ 120 \\ 120 \\ 120 \\ 120 \\ 120 \\ 120 \\ 120 \\ 120 \\ 120 \\ 120 \\ 120 \\ 120 \\ 120 \\ 120 \\ 120 \\ 120 \\ 120 \\ 120 \\ 120 \\ 120 \\ 120 \\ 120 \\ 120 \\ 120 \\ 120 \\ 120 \\ 120 \\ 120 \\ 120 \\ 120 \\ 120 \\ 120 \\ 120 \\ 120 \\ 120 \\ 120 \\ 120 \\ 120 \\ 120 \\ 120 \\ 120 \\ 120 \\ 120 \\ 120 \\ 120 \\ 120 \\ 120 \\ 120 \\ 120 \\ 120 \\ 120 \\ 120 \\ 120 \\ 120 \\ 120 \\ 120 \\ 120 \\ 120 \\ 120 \\ 120 \\ 120 \\ 120 \\ 120 \\ 120 \\ 120 \\ 120 \\ 120 \\ 120 \\ 120 \\ 120 \\ 120 \\ 120 \\ 120 \\ 120 \\ 120 \\ 120 \\ 120 \\ 120 \\ 120 \\ 120 \\ 120 \\ 120 \\ 120 \\ 120 \\ 120 \\ 120 \\ 120 \\ 120 \\ 120 \\ 120 \\ 120 \\ 120 \\ 120 \\ 120 \\ 120 \\ 120 \\ 120 \\ 120 \\ 120 \\ 120 \\ 120 \\ 120 \\ 120 \\ 120 \\ 120 \\ 120 \\ 120 \\ 120 \\ 120 \\ 120 \\ 120 \\$	Twp. 55 North, range 15 West. Twp. 55 North, range 18 West. Twp. 55 North, range 18 West. Twp. 56 North, range 14 West. Twp. 56 North, range 16 West. Twp. 56 North, range 17 West. Twp. 57 North, range 14 West. Twp. 58 North, range 14 West. Twp. 58 North, range 14 West. Twp. 58 North, range 17	7 110 77 30 263 187 2 159 24	11 163 113 30 213 201 40	9 182 81 48 311 156 170 47	Helena township Jackson township Jordan eity Louisville township New Market illage New Pragne city (part) St. Lawrence township Sand Creek township Spring Lake township Prior Lake village (part) ¹⁵	942 219 1, 494 266 933 1,085 258 793 3,185 1,591 591 525	$\begin{array}{c} 1,059\\ 218\\ 1,422\\ 270\\ 1,259\\ 941\\ 268\\ 849\\ 2,418\\ 1,205\\ 841\end{array}$	1,096 211 1,119 246 1,258 205 896 242 888 2,023 1,171 266
Elmer township Ely eity Embartass township Eveleth eity Fairbanks township ⁵⁰ ROSEAUPart of Jedis to	5, 872 166	316 5, 970 6, 887 265	264 6, 156 652 7, 484 308	West Twp, 59 North, range 16 West (part) Twp, 59 North, range 18 West (part) illage in 1947. Township 161 Nort	57 77	1 72 95	31 104	Sherburne County Baldwin township Becker township Becker village	10,661 416 610 264	10, 456 538 748 239	9,709 464 815 214

⁵⁰ ROSEAU.—Part of Jadis township annexed to Roseau village in 1947. Township 161 North, range 36 West, returned in 1940 as Clear River township; civil township dissolved in 1941. ⁶¹ Sr. LOUE.—Biwabik city returned as a village in 1940 and made dependent in Biwabik township in 1941. Part of Great Scott township annexed to Bubly utilize in 1940 and made dependent in Biwabik township in 1941. Part of Great Scott township annexed to Bubly and made dependent in Biwabik township in 1941. Part of Great Scott township annexed to Bubly utilize in 1949 and 1949 and 1949 and 1949 and 1949 and 1949 and reverted to Mesaba township. Leetonia village in 1940. Part of Stuntz township annexed to Hibbing village in 1949. Mesaba village dissolved in 1943 and reverted to Mesaba township. Leetonia village in 1940. Part of Stuntz township annexed to Stuntz township. Township 60 North, range 20 West, returned in 1940 as Fern township; civil township dissolved in 1945.

### 23 - 24

### MINNESOTA

### Table 6 .-- POPULATION OF COUNTIES BY MINOR CIVIL DIVISIONS: 1930 TO 1950-Con.

				· · · · · · · · · · · · · · · · · · ·				1			
County and minor civil division	1950	1940	1930	County and minor civil division	1950	1940	1930	County and minor civil division	1950	1940	1930
Sherburne County—Con. Big Lake township. Big Lake village. Biue Hill township. Clear Lake township. Clear Lake village. Elk River township. Bik River village. Haven township. Lake Fremont village. Livonia township.	752480628 $2976831,309427169455$	698 442 414 685 <i>285</i> 710 1, 245 457 188 455	641 417 362 636 <i>242</i> 633 1,026 641 206 564	Stearns County-Con. Raymond township- Richmond village Rockville township ¹⁴ Roscow village ⁴⁴ St. Antbony village St. Anugusta township ⁴⁴ St. Cloud eity (part) ⁴⁴ St. Cloud township ⁴⁴ St. Joseph township ⁴⁴	460 700 920 <i>\$88</i> 182 66 904 22, 781 3, 209 719	463 634 1, 010 <i>346</i> 171 90 068 19, 234 2, 578 736	460 603 912 <i>\$94</i> 202 62 949 17, 102 1, 672 1, 739	Swift County—Con. Pillsbury township Shible township Six Mile Grove township Swenoda township Tara township. Torning township ⁵⁵ West Bank township Todd County	399 336 344 445 356 636 434 25, 420	439 435 372 475 866 660 476 27, 438	469 471 372 479 357 550 544 26, 170 670
Orrock township Palmer township. St. Cloud city (part) Santiago township Sibley County	322 444 2,656 556 15,816	407 472 2, 185 573 16, 625	428 485 1, 598 579 15, 865	St. Joseph village	1, 246 847 <i>195</i> 234 588 3, 140	1, 055 891 <i>183</i> 247 699 3, 016	1, 009 811 <i>165</i> 229 660 2, 716	Bartlett township Bertha township Bertha village. Birobdale township Browerville village. Bruce township. Burnheene township. Burnhem ville township.	474 564	660 708 578 610 786 560 585	717 490 534 709 591 527
Alfsborg township ³³ Arlington city ⁴³ Bismarck township ³⁵ Cornish township Dryden township ⁴⁵ Faxon township	538 500 361	652 1,122 893 598 585 670 407	688 915 787 611 666 692 406	Sank Centre township Spring Hill township Spring Hill village Watefield township Zion township 4 Steele County	792 646 <i>91</i> 1, 639 791 556 21, 155	914 720 87 1, 427 806 599 19, 749	822 762 102 1,318 1,951 556 18,475	Burthamville township Burtrum village Clarissa village Eagle Bend village Eagle Valley township Fawn Lake township Germania township	549 194 650 691 776 363 617	676 297 519 682 853 402 662	645 175 444 575 905 367 658
Gaylord eity ⁵⁵ . Gibbon village ⁸¹ Grafton township Green Isle township Green Isle village Henderson eity	1, 229 830 543 758 332 762	1,049 761 661 804 376 820	812 612 642 784 300 672	Aurora township Berlin township Biooming Prairie township Biooming Prairie village Clinton Falls township Deerfield township	772 655 708 1,442 412 656	806 774 733 1, 205 390 713	808 764 758 1,046 409 741	Gordon township. Grey Eagle township. Grey Eagle village. Hartford township. Hewitt village. Iona township.	574 617 400 770 312 645	664 733 428 817 294 696	693 700 363 845 309 848
Honderson township Jessenland township Keiso township Moltke township. New Auburn township. New Auburn village. Severance township ¹³	602 623 551 588 623 290 553	647 703 569 674 691 263 569	669 702 621 672 745 245 578	Ellendale villago. Havana township. Lemond township. Medford township. Medford villago. Meridan township. Merton township.	476 679 687 377 409 746 608	430 668 730 448 342 755 649	385 664 753 737 808 624	Kandota township. Leslie township. Little Elk township. Little Sauk township. Long Prairie township. Long Prairie township. Moran township. Osakis village (part).	318 656 341 682 725 2, 443 551 90	348 749 454 836 835 2, 311 576 102	340 724 445 821 703 1, 854 616 86
Sibley township Transit township Washington Lake township Winthrop city ⁸³ Stearns County		565 549 802 1,195 67,200	569 631 809 1,037 62,121	Owatoma city Owatoma city Somerset township Summit township Stevens County	10, 191 732 879 726	8, 694 724 947 741 11, 039	7, 654 610 933 781 10, 185	Reynolds township Round Prairie township Staples city Staples township Stowe Prairie township	646 610 2, 782 1, 079 616	820 690 2, 952 1, 069 710	771 667 2, 667 1, 028 741
Albany township ⁵⁴ Albany village ⁵⁴ Ashley township Avon township Belgrade village ⁵⁴ Brockway township	456	2,022 975 476 1,233 $4035531,053$	1, 993 851 491 1, 180 <i>562</i> 1, 239	Alberta village Baker township Choklo village Darnen township Donnelly township Donnelly village Eldorado township	139 384 541 353 318 396	200 406 492 397 376 370	153 372 386 441 375 309	Turtle Creek township Villard township West Union township West Union village Wykeham township	295 384 615 480 100 719	346 456 698 481 78 717	318 393 773 447 132 771
Brotew way township Cold Spring village Collegeville township Crow Lake township den Lake township ⁴ Eden Lake township ⁴	669	1,033 676 1,427 892 434 1,162	1, 239 604 1, 147 869 375 1, 082	Eitorado township Everglade township Framnas township Hancock village Hodges township Horton township	268 291 380 852 341 353	299 360 416 827 331 394	301 331 466 798 342 430	Traverse County Arthur township Browns Valley village Cliiton township Croke township Dollymount township	8,053 299 1,117 220 244 240	8,283 306 1,075 250 357 242	7,938 411 981. 268 360 237
Eden Lake township ⁴ Eden Valley village (part) ⁶ Elrosa village ⁴ Fairhaven township Freeport village. Getty township	852 282 173 630 815 558 519	1, 163 273 187 757 932 548 591	1, 154 250 693 921 456 606	Moore township Morris city Morris township Pepperton township Rendsville township Scott township	369 3, 811 356 348 413 296	382 3, 214 364 379 487 297	865 2, 474 417 355 439 327	Dumont village Folsom township Lake Valley township Leonardsville township Monson township	223 228 577 318 445 318	238 291 674 336 512 365	186- 319- 055- 325- 544 383
Grove township Greenwald village Meire Grove village Holding township. Holdingford village Kimbail Prairie village	951 207 128 1,080	988 233 162 1,375 527 505	1, 032 237 176 1, 056 477 495	Stevens township Swan Lake township Synnes township Swift County Appleton township	333 279 285 15, 837 318	344 348 356 15,469 380	382 341 381 14,735 372	Parnell township Redpath township Tara township Taylor township Tintah township Tintah village Walts township Wheaton village Windsor township	275 337	276 306 448 255 200 291 1,700	283 320 432 249 192 327 1,279
Krain township Lake George township ⁴⁴ Lake Henry township Lake Henry village	1, 012 546 569 97 1, 172	1, 104 611 622 89	1, 285 752 673 95 704	Appleton township Appleton village Benson city ⁴⁵ Camp Lake township Cashel township Clontarf township Clontarf township Danvers village Danvers village Danvers village	2, 256 3, 398 380 495 444 173	1,877 2,729 389 529 415 174	1, 625 2, 095 370 535 433 215	Wabasha County	16,878 610 579	161 17,653 647	1, 275 181 17, 613 706 625
Le Sauk township. Sartél wilage (part) Luxemburg township. Lynden township. Maine Prairie township Melrose city Melrose township Millwood township St. Rose wilage " Munson township "	477 906 367 1, 132 2, 106 723	954 401 1,011 380 1,101 2,015 878 1,101 	704 387 1,055 471 1,650 1,801 852 1,075 	Clontarf village. Danvers village. De Graff village. Dublin township. Edison township ³⁵ Fairfield township. Hayes township. Hegbert township. Kerkhoven township. Kerkhoven village.	365 371 385 429	230 184 291 309 406 439 493 374 579	180 177 274 389 443 457 523 462 603	Elgin township. Elgin village. Gillford township. Greenfield township. Hammond village. Highland township. Hyde Park township. Kellogg village.	438 614 333 469 192 460 254 409	629 468 649 410 582 252 590 247 403	460 661 498 554 184 669 276 409
Network township North Fork township Oak township Paynesville township Paynesville village Pleasant Lake village	277 403 675	305 473 735 645 1, 317	321 468 1, 489 550 1, 121	Kerkhöven village. Kildare township. Marysland township. Moyer township ⁵⁵ Holtaway village (part) ⁶⁵ Murdock village.	348 395 570 264	607 398 386 633	553 411 380 670	Lake City_ Lake township Mazeppa township Mazeppa village Millville village Minneiska township Minneiska township Minneiska village	370 523 168 161 134	3, 204 301 443 545 175 208 187	$\begin{array}{c} 3,210\\ 324\\ 400\\ 450\\ 185\\ 108\\ 192\\ \end{array}$

¹SIBLEY.—Part of Alfsborg township annexed to Winthrop city in 1949. Arlington and Gaylord cities returned in 1940 as villages. Part of Arlington township annexed to ⁴SIBLEY.—Part of Dryden township annexed to Gaylord city in 1949. Arlington and Gaylord cities returned in 1940 as villages. Part of Arlington township annexed to ⁴SIBLEY.—Part of Dryden township annexed to Gaylord city in 1947. Part of Sevenace township annexed to Gibbon village in 1946. ⁴SIBLEY.—Charts of Lake township in 1940. Part of Lake George township annexed to Elrosa village in 1940. St. Rosa village in 1940. St. Rosa village in 1940. Part of Munson and Zion townships in 1944. Pleasant Lake village incorporated from part of Rockville and St. Joseph townships in 1938, but not returned separately in 1940. Part of St. Cloud city annexed to St. Cloud township in 1942. ⁵SWFT.—Parts of Torving township annexed to St. Cloud township in 1943. Helasant Lake village in Edison and Moyer townships returned in 1940 in Moyer township only; that part in Edison township had no population in 1950. Part of Moyer township annexed to Holloway village in 1948.

### Table 6 .- POPULATION OF COUNTIES BY MINOR CIVIL DIVISIONS: 1930 TO 1950-Con.

**************************************	1	1	1		<u></u>	1	<u>.</u>		1	1	
County and minor civil division	1950	1940	1930	County and minor civil division	1950	1940	1930	County and minor civil division	1950	1940 -	1930
Wahasha County-Con. Mount Pleasant township Oakwood township Pejin township Plainview township Plainview township Plainview township	475 433 380 038 1,524 2,468	455 580 425 660 1,500 2,368	564 578 479 700 1, 233 2, 212	Washington CountyCon. Stillwater eity Stillwater township ⁸⁰ Willernie village ⁸⁰ Woodbury township Watonwan County	7, 674 548 592 1, 056 13, 881	7, 013 1, 059 	7, 173 1, 053 	Winona County—Con, St. Charles township Saratoga township Stockton village ⁶ Utica township Utica village Warren township	$518 \\ 480 \\ 235 \\ 682 \\ 194 \\ 684$	531 571 775 179 753	555 593 776 181 740
Plainview village	2,403 352 541 429 172	401 557 555 212	2, 212 417 640 545 186	Adrian township Antrim township Butterfield township Butterfield village	491 586	474 615 646 511	562 636 626 412	Whitewater township Wilson township Winona city ⁶¹ Winona township ⁶¹	332 756	507 766 22, 490 635 494	492 769 20, 850 333 507
Wadena County		12,772	10, 990	Fieldon township	150 545	132 600	101 )	Wright County	27,716	27, 550	27, 119
Aldrich township Aldrich village Bluebery township Bullard township Huntersville township Loaf River township Lyons township Meadow township Meadow township Meadow township Meadow township Meadow township	477 131 422 166 199 594 292 348 849 112	$\begin{array}{c} 564 \\ 152 \\ 575 \\ 252 \\ 365 \\ 588 \\ 352 \\ 485 \\ 768 \end{array}$	700 436 119 297 569 199 441 486	La Salle village Lowisville village Madelia township Madelia township Melson township Odin township Odin village Ormsby village (part)	144 362 508 635 1,790 562 507 208 128	$ \begin{array}{r} 139\\ 301\\ 571\\ 668\\ 1,652\\ 671\\ 522\\ 198\\ 08\\ 08 \end{array} $	589 121 305 538 637 1, 397 669 577 194 72	Albertville village	238 960 899 985 1,914 438 708 224 955	243 1, 031 755 084 1, 695 508 697 241 1, 116	217 1, 086 663 912 1, 409 472 689 212 1, 193
North Germany township Orton township & Red Eye township. Roekwood township. Sebeka village Shell River township. Thomastown township.	481 336 542 543 802 307 651	649 484 672 564 648 397 624	$534 \\ 299 \\ 670 \\ 641 \\ 548 \\ 413 \\ 623$	Wilkin County	$546 \\ 645 \\ 3,861 \\ 561 \\ 603$	98 608 775 3,400 624 697 10,475	72 629 662 2, 808 590 677 9, 791	Cokato village Corinna township Dayton village (part) Delano village Frankfort township St. Michael village Frankfin township	1,403 695 32 1,386 1,341 487 1,227 1,227	1, 175 730 26 1, 094 1, 269 <i>389</i> 1, 331	1, 125 737 10 914 1, 243 <i>\$85</i> 1, 338
Verndale village. Wadena township Wadena village. Wing River township Waseca County	576 526 3, 958 494 14, 957	521 623 2, 916 573 15, 186	424 589 2, 512 490	Akron township Andrea township A therton township Bradford township Brandrup township	262 161 276 240 554 <i>126</i>	306 192 308 280 608 128	354 183 280 266 627 137	Franklin township Franklin township Hanover village (part) Howard Lake village. Maple Lake township Maple Lake village.	861 141 931 728 780	1, 137 146 847 730 637	1, 167 147 763 785 660
Alton township Blooming Grove township Byron township Freedom township Janesville township Janesville township	693 616 548 588 575 581 1, 287	778 751 617 684 635 737 1, 296	14,412 749 725 630 711 611 756 1,184	Doran village Breckenridge township Campbell township Tenney village Campbell village Champion township Naskua village	3, 623 230 398 <i>62</i> 391 423 181	2, 745 244 452 89 328 454 177	2, 264 207 475 80 313 449 161	Marysville township Middleville township Monticello township Montrose village Montrose village Otsege township Rockford township Rockford tillage (part) Silver Creck township	944 913 918 1, 231 300 916 790 352	1, 023 985 968 1, 076 275 944 873 267	1,0061,0431,0069242331,000884281
New Richland township ¹⁸ New Richland village ⁵⁵ Otisoc township St. Mary township Vivian township Waldorf village Waseea city ¹⁸	633 908 771 524 529 266	818 863 809 660 622 240	847 777 832 662 627 183	Connelly township. Deerhorn township. Foxhome township. Foxhome village. Kent village. McCauley ville township	159 273 442 <i>\$17</i> 178 120 218	209 263 504 <i>£40</i> 146 198 215	172 238 468 <i>228</i> 137 167 218	South Haven village South Haven village Southside township Stockholm township Victor township Waverly village Woodland township	921 305 479 862 832 493 838	994 276 518 957 891 458 894	1,002 289 576 1,000 946 458 941
Wilton township Woodville township 58	4, 927 620 891	4, 270 673 733	3, 815 652 651	Meadows township Mitchell township	$\frac{140}{224}$	175 258	182 242	Yellow Medicine County	16, 279	16, 917	16, 625
Washington County Afton township Afton village Bayport village Birchwood village Cottage Grove township Dellwood village ⁹ Denmark township.	34, 544 1, 219 142 2, 502 620 312 883 245 649	26, 430 757 132 2, 633 631 91 764 152 601	24, 753 791 148 2, 590 520 99 683 90 606	Nilsen township Nordick township Prairie View township Roberts township Bothsay villago (part) Sumyside township Tanberg township Wolverton township Wolverton village Winona County	140 237 834 212 419 274 210 429 <i>19</i> 8	150 253 393 260 415 288 294 537 <i>322</i> 37, 795	130 285 405 291 386 254 264 534 <i>206</i> 35, 144	Burton township ⁶² Canby dity Echo township Echo township Florida township Fortier township Friendship township Clarkfeld village Granite Falls dity (part) Hammer township	422 2, 173 451 301 365 1, 460 1, 012 1, 970 423	531 2,099 507 477 399 422 1,481 <i>965</i> 1,886 432	549 1, 738 501 403 418 430 1, 363 <i>809</i> 1, 376 425
Forest Lake village	849 1, 766 704 14 440 386 772 43 1, 056	674 1, 120 602 348 265 562	710 916 631 	Altura village Dresbach township Elba township Elba village Fremont township Goodvlew village ⁶¹ Hart township Hillsdale township ⁶¹ Homer township	269 730	258 612 590 159 571 556 455	256 498 383 152 604 576 474	Hanloy Falls village	320 501 129 432 513 425 421 400 465	336 541 <i>126</i> 494 524 446 495 578 480	288 590 143 547 534 479 569 631 536
Lincoln township ************************************	$     \begin{array}{r}       1, 375 \\       334 \\       561 \\       189 \\       1, 672 \\       899 \\       \\       899     \end{array} $	896 876 338 629 178 872 926	1, 277 297 617 115 541 991	Homer township Lewiston village	786 201	887 761 211 440 715 574 594	821 656 151 471 679 548 677	Porter village ⁶³ Posen township St. Leo village ⁶³ Sandnes township Sioux Agency township Stony Run township Swede Prairie township	291 458 128 398 558 538 408	250 525 440 674 606 449	263 621 486 694 627 512
Oakdale township Oak Park township 59 Oneka township St. Paul Park village	3, 296 580 771 2, 438	1, 578 683 1, 096	1, 151 781 982	Richmond township Rollingstone township Rollingstone village St. Charles city	275 524 315 1, 548	594 306 547 324 1, 507	288 515 289 1, 311	Tyro township Wergeland township ⁶² Wood Lake township Wood Lake village	446 361 468 504	$479 \\ 401 \\ 529 \\ 436$	546 467 641 391

⁴⁴ WABASHA.-Wabasha city returned in 1940 as coextensive with Wabasha township which did not exist.
 ⁴⁵ WADENA.-Nimrod village incorporated from part of Orton township in 1946.
 ⁴⁶ WABECA.-Part of New Richland township annexed to New Richland village in 1948. Fast of Woodville township annexed to Wascca city in 1946 and 1948.
 ⁴⁰ WABERNATON-Part of Lincoln township annexed to Dellwood village and part taken to incorporate Willerule village in 1948. Hastings city returned in 1940 as in Dakota County only. Oak Park township organized from part of St. James city in 1949.
 ⁴⁰ WANNAN-Part of Rosendale township annexed to 8 James city in 1949.
 ⁴⁰ WINONA.-Godview village incorporated from part of Winona township in 1946. Stockton village incorporated from part of Hillsdale township in 1946. Parts of Winona township annexed to Winona city in 1946.
 ⁴¹ WINONA.-Godview village incorporated in 1949. Island No. 72 returned with Winona city in 1950.
 ⁴² YELLOW MEDICINE.-St. Leo village incorporated in 1940 from parts of Burton and Omro townships. Part of Porter village annexed to Wergeland township in 1946.

### MINNESOTA

# Table 7.—POPULATION OF ALL INCORPORATED PLACES AND OF UNINCORPORATED PLACES OF 1,000 OR MORE: 1950 AND 1940

["Unine." designates an unincorporated place. Figures for 1940 not available for the unincorporated place or places incorporated since Apr. 1, 1940. Asterisk (*) denotes an incorporated place under 2,500 located in an urbanized area. Specific unincorporated places inside urbanized areas not separately identified and therefore not listed on this table. For 1930 population of incorporated places, see table 6]

City, village, borough, or unincorporated place	County	1950	1940	City, village, borough, or unincorporated place	County	1950	1940	City, village, borough, or unincorporated place	County	1950	1940
Ada Adams Adrian Afton Aftkin	Norman Mower Nobles Washington Aitkin	2, 121 663 1, 115 142 2, 079	1,938 674 1,066 132 2,063	Bricelyn Brooklyn Center Brook Park Brookston Brooten	Faribault Hennepin Pine St. Louis Stearns	639 4, 284 148 180 669	601 1, 870 160 135 676	Cyrus Dalton Danube Danvers Darfur	Pope Otter Tail Renville Swift Watonwan	363 279 437 162 150	357 226 350 184 132
Akeley Albany Alberta Albert Lea Albertville	Hubbard Stearns Stevens Freeborn Wright	525 1, 196 139 13, 545 238	566 975 200 12, 200 243	Browerville Brownsdale Browns Valley Brownsville Brownton	Todd Mower Traverse Houston McLeod	735 493 1, 117 330 696	786 355 1, 075 298 723	Darwin Dassel Dawson Dayton	Meeker Meeker Lac qui Parle {Hennepin Wright	$\left.\begin{array}{c} 273\\ 962\\ 1,834\\ \end{array}\right\}  363$	224 872 1, 646 253
Alden Aldrich Alexandria Alpha Alfura	Freeborn Wadena Douglas Jackson Winona	668 131 6, 319 230 269	544 152 5,051 229 258	Bruno Buckman Buffalo Buffalo Lake Buhl.	Pine Morrison Wright Renville St. Louis	193 173 1, 914 724 1, 402	234 186 1, 695 637 1, 600	Deephaven Deer Creek Deer River Deerwood De Graff	Hennepin Otter Tail Itasca Crow Wing Swift	1, 823 349 1, 033 572 270	1, 026 405 987 570 291
Alvarado Amboy Annandalo Anoka Appleton	Blue Earth Wright Anoka	317 585 899 7, 396 2, 256	336 576 755 6, 420 1, 877	Burtrum Butterfield Byron Caledonia Callaway	Todd Watonwan Olmsted Houston Becker	194 529 385 2, 243 193	297 511 341 1, 985 249	Delano Delavan Delhi Dellwood Denham	Wright Faribault Redwood Washington Pine	${ \begin{smallmatrix} 1, & 386 \\ & 302 \\ & 152 \\ & 245 \\ & 96 \\ \end{smallmatrix} }$	1,004 321 174 152 90
Arco Argyle Arlington Ashby Askov	Marshall Sibley Grant	178 846 1, 313 443 387	243 857 1,122 384 312	Calumet Cambridge ¹ Campbell Canby Cannon Falls	Itasca Isanti Wilkin Yellow Medi- cine. Goodhue	854 2, 978 391 2, 173 1, 831	946 1, 592 328 2, 099 1, 544	Dennison Dent Detroit Lakes Dexter	Goodhue Rice Otter Tail Becker Mower	<pre>     163     187     5,787     316 </pre>	210 204 5, 015 303
Atwater Audubon Aurora Austin Avoca	Becker St. Louis Mower Murray	880 275 1,371 23,100 281	815 312 1, 528 18, 307 323	Canton Oarlos Carlton Carver Oass Lake	Fillmore Douglas Carlton Carver Cass	459 233 650 548 1, 936	421 187 700 519 1, 904	Dilworth Dodge Center Donaldson Donnelly Doran	Clay Dodge Kittson Stevens Wilkin	1,429 1,151 128 396 126	1,068 1,029 120 370 128
Avon Backus Badger Bagley Balaton	Cass Roscau Clearwater Lyon	386 367 448 1,554 723	403 334 404 1, 241 713	Cedar Mills. Center City Centerville Ceylon. Champlin	Meeker Chisago Anoka Martin Hennepin	99 311 209 618 828	251 195 549	Dover Dovray Duluth Dumont Dundas	Olmsted Murray St. Louis Traverse Rice	223 469	269 128 101, 005 238 450
Barnesville Barnum. Barrett Barry. Battle Lake.	Garlton Grant Big Stone Otter Tail	1, 593 344 402 74 714	$     \begin{array}{r}       1,450 \\       327 \\       384 \\       116 \\       623     \end{array} $	Chandler Chanhassen Chaska Chatfield	Murray Carver Garver Fillmore Olmsted	331 182 2,008 } 1,605	863 132 1, 927 1, 640	Dundee Dunnell Eagle Bend Eagle Lake East Grand Forks	Nobles Martin Todd Blue Earth Polk	179 242 691 310 5,049	222 230 682 260 3, 511
Baudette Baxter Bayport Beardsley Beaver Creek	Woods, Crow Wing Washington	929 507 2, 502 435 245	1,017 357 2,633 537 254	Chisago City Chisholm Chokio Clara City Claremont	Chisago St. Louis Stevens Chippewa Dodge	703 6, 861 541 1, 106 426	510 7, 487 492 845 398	East Gull Lake Easton Echo Eden Valley	Cass Faribault Yellow Medi- cine. (Meeker Stearns	238 379 490 } 792	125 332 477 718
Becker Bejou Belgrade Belle Plaine Bellingham	Sherburne Mahnomen Stearns Scott	264 173 659 1,708 388	239 200 553 1,407 456	Clarissa Clarkfield Clarks Grove Clearbrook	Todd Yellow Medi- cine. Freeborn Clearwater	650 1,012 254 539	519 965 203 425	Edgerton Edina Effie Ritzen Elba	Pipestone Hennepin Itasca Houston Winona	961 9, 744 202 151 147	815 5,855 
Beltrami Belview Bemidji Bena Benson	Beltrami Cass	. 331	213 409 9, 427 319 2, 729	Clear Lake Clearwater Clements Cleveland Climax	Wright Redwood Le Sueur Polk	297 224 239 325 271	285 241 240 313 253 630	Elbow Lake Elgin Elizabeth Elko Elk River	Grant. Wabasha Otter Tail Scott. Sherburne	1, 398 438 168 111 1, 399	468
Bertha. Bethel Bigclow. Big Falls Bigfork	Nobles. Koochiching	577 250 238 441 463	578 188 250 509 382	Clinton Clitherall Clontarf Cloquet Cobden Cobden	Otter Tail Swift Carlton	. 118	172 230 7, 304 136	Elkton Ellendale Ellsworth Elmdale Elmore	Nobles Morrison	470 630 119	431 660
Big Lake Bingham Lake Birchwood Bird Island Biscay	- Washington	480 229 312 1,333 90	442 251 91 1, 201	Cold Spring Cold Spring Coleraino Cologne Columbia Heights	Wright Stearns	$1,403 \\ 1,488 \\ 1,321 \\ 462$	1,175 1,427 1,325 427	Elrosa. Ely. Elysian Emmons. Erhard	Stearns St. Louis Le Sueur Freeborn Otter Tail	5,474 402 356	5, 970 382 334
Biwabik Blackduck Blooming Prairie Blue Earth Bluffton	Beltrami Steele Faribault	1,442 3,843	753	Comfrey Comstock Conger Cook Cooley	Brown Clay	642 139 161 482	555 134 131 470	Erskine Evan Evansville Eveleth Excelsior	Douglas	141 478 5,872	144 439 6,88
Bock Bovey Bowlus Boyd Boyd Boy River	Mille Lacs Itasca Morrison Lac qui Parle. Cass	- 1,320 233 496	304 523	Correll Cosmos Cottonwood Courtland Cromwell	Big Stone	- 382 709 251	357 690 291	Eyota Fairfax Fairmont Falcon Heights Faribault	Martin Ramsey	1,143 8,193 3,884	3 1,11 3 6,98 4
Braham Brainerd Brandon Brøckenridge Brøwster	Crow Wing	319	345 2, 745	Crookston Crosby Crystal Currie	Polk	7, 352 2, 777 5, 713 551 112	7, 161 2, 954 2, 373 524 176	Federal Dam Felton	Cass	- 112	5 20

ł

¹ See footnote 19a, table 6.

# Table 7.—POPULATION OF ALL INCORPORATED PLACES AND OF UNINCORPORATED PLACES OF 1,000 OR MORE: 1950 AND 1940—Con.

City, village, borough, or unincorporated place	County	1950	1940	City, village, borough, or unincorporated place	County	1950	1940	City, village, borough, or unincorporated place	County	1950	1940
Fertile Finlayson Fisher Flonsburg Floodwood	Polk Polk Morrison St. Louis	890 195 302 281 667	907 225 333 275 571	Hector Heidelberg Henderson Hendricks Hendrum	Renville Le Sueur Sibley Lincoln Norman	1, 196 61 762 781 352	1, 044 71 820 740 341	Lancaster Lanesboro Laporte La Prairie La Salle	Kittson Fillmore Hubbard Itasca Watonwan	536 1, 100 189 88 144	473 1, 100 213 69 139
Florence Foley Forada Forest Lake Foreston	Lyon Benton Douglas Washington Mille Lacs	$137 \\ 1,089 \\ 89 \\ 1,766 \\ 301 \\ \end{array}$	149 961 96 1, 120 300	Henning Henriette Herman Heron Lake Hewitt	Otter Tail Pine Grant Jackson Todd	1, 004 57 752 837 312	948 148 703 852 294	Lastrup. Lauderdale* Le Center. Lengby. Leonard	Morrison Ramsey Le Sueur Polk Clearwater	$158 \\ 1,033 \\ 1,314 \\ 206 \\ 88$	128 1,232 195 111
Fort Ripley Fosston Fountain Foxhome Franklin	Crow Wing Polk Fillmore Wilkin Renville	88 1, 614 312 217 546	$126 \\ 1,271 \\ 306 \\ 240 \\ 502$	Hibbing Hill City Hillman Hills Hinckley	St. Louis Aitkin Morrison Rock Pine	16, 276 501 85 520 902	16, 385 641 110 450 873	Leonidas Le Roy Lester Prairie Le Sueur Lewiston	St. Louis Mower McLeod Le Sucur Winona	88 959 663 2, 713 786	440 752 423 2, 302 761
Franklin Fraser Frazee Freeport Fridley	St. Louis St. Louis Becker Stearns Anoka	115 134 1, 021 558 3, 796	515 155 1,167 548	Hitterdal Hoffman Hokal Holdingford Holland	Clay Grant Houston Stearns Pipestone	262 575 643 458 263	268 504 546 527 303	Lewisville Lindstrom Lismore Litchfield Little Falls	Watonwan Chisago Nobles Meeker Morrison	$\begin{array}{r} 362 \\ 729 \\ 317 \\ 4,608 \\ 6,717 \end{array}$	301 637 311 3, 920 6, 047
Frost. Fulda Funkley Garfield Garrison	Douglas Crow Wing	$     \begin{array}{r}       326 \\       1, 149 \\       28 \\       244 \\       150 \\       \end{array} $	278 984 26 203 211	Hollandale Holloway Holt Hopkins Houston	Marshall	860 264 172 7, 595 973	219 286 209 4, 100 977	Littlefork Long Reach Long Lake Long Prairie Longville	Koochiching. Pope Hennepin Todd. Cass	. 399 2, 443	2,311
Garvin Gary Gaylord Geneva Genola	Norman Sibley Freeborn Morrison	1	300 1,040 313 87	Howard Lake Hugo Humboldt Hutchinson Ihlen	McLeod	931 440 143 4, 690 135	847 348 139 3, 887 174	Lonsdale Loretto Louisburg Lowry Lucan	Rice Hennepin Lac qui Parle Pope Redwood	. 179 . 93	94 273
Georgetown Chent Gibbon Gibbon Gibert Glorcoe	Sibley St. Louis McLeod	2, 247 2, 801	193 341 761 2, 504 2, 387	International Falls Inver Grove* Iona Iron Junction Ironton	Dekota Murray St. Louis	6, 269 667 355 128 828	5, 626 502 365 107 827	Luverne Lyle Mabel Mc Grath Mc Gregor		- 788 - 138	513 741 138
Glenville Glenwood Glyndon Golden Valley Gouvick	Clay Clay Hennepin Clearwater	5, 551 - 375	2, 048 317	Island Park Island View Isle	Mille Lacs	422 1,357 18 674 682	526	McIntosh McKinley Madelia Madison Madison Lake	Lac qui Parle	196 1,790 2,300	235 1,652 2,312
Goodhue Goodridge Good Thunder Good vlew Graceville	Pennington Blue Earth Winona Big Stone	- 144 - 476 - 777 - 962	174 457 1,020	Jackson Janesville Jasper	Jackson Waseca Pipostone Rock	- 840	7 1,296 ) 880	Mahtomedi Manchester	Washington Freeborn	1,40	4 1,429 5 876 3
Granada Grand Marals Grand Meadow Grand Rapids	Oook Mower Itasca (Chippewa	1,078 766 6,019	85 70 4, 87	Jenkins Johnson Jordan Kandiyohi	Crow Wing Big Stone Scott Kandiyohi	170 54 1,494 295	$\begin{array}{c c c c c c c c c c c c c c c c c c c $	Mankato Mantorville Maple Lake	Wright	18,80 47 78	9 15,654 7 480 0 63
Granite Falls Grasston Greenbush Green Isle	Kanabec Roseau Sibley		14 3 55 2 37	4 Kosota 6 Kasson 6 Keewatin Kelliher	Le Sueur Dodge Itasca Beltrami	1, 35 1, 80 33	3 1,230 7 1,942 6 357	)    Mapleview 2    Marble 7    Marietta	Itasca Lac qui Parl	43 86 e- 38 33	5 7779 040 1433
Greenwald Groy Eagle Grove City Grygla Gully	Todd Meeker Marshall Polk	40 48 21 18		8 7 Kennedy 3 Kenneth 4 Kensington Kent	Rock	11 35 17	$   \begin{array}{c cccccccccccccccccccccccccccccccccc$	Mayer 7 Maynard	St. Louis		53 14 97 58 23 54 34 14
Hackensack Hadley Hallock Halma Haistad	Kittson Kittson Norman	18 	9 10 2 1,35 7 18 5 57	2 3 Kerkhoven	Swift Pine Carlton	22 54	$\begin{bmatrix} 1 \\ 23 \\ 22 \\ 1 \\ 40 \end{bmatrix}$	Medicine Lake           I         Meire Grove           7         Melrose           4         Menahga	Stearns Wadena	2,10	34 28 16 16 2,01 49 76
Hamburg Hammond Hampton Hancock Hanley Falls	Dakota	10 27 85	2 21 5 25 2 85	24 Kimball Prairie 27 Kimbrae	Stearns Nobles St. Louis Houston	35	35 10 36 46 29 81	7    Mentor 2 Middle River 5    Milaca 0    Milan	Marshall Mille Lacs Chippewa	1,9	21 25 56 31
Hanover Hanska Harding Hardwick	Brown	47 	73 4 24 1 97 2	11     Lake Benton       31     Lake Bronson ² 17     Lake City       73     Lake Crystal       12     Lake Elmo	Lincoln Kittson Wabasha Blue Earth.	3,4 1,4	$\begin{array}{c ccccccccccccccccccccccccccccccccccc$	0 Millville 9 Milloy 5 Minneapolis	Redwood. Douglas Hennepin.	521,	.68 1 968 2 150 1 718 492, 3 134 J
Harmony Harris Hartland Hastings	Freeborn	51	39 6 20 2 30 5,6	20     Lakefield       24     Lake Fremont       24     Lake Henry       62     Lakeland Shores       Lake Lillian	Jackson Sherburne Stearns Washington	1   3	69 18 97 8 43 58 2	38   Minneota 39   Minnesota City Minnesota Lake 71   Minnetonka Beach	Lyon. Winona Faribault. Hennepin	1,	274 1,0 201 5 609 4 376 5 166 5
Hatfield Hawley Hayfield Hayward Hazel Run	Clay	1,1   8 2	06 1,1 05 7 41 1	73	Becker	3 8	26 2 28 5 34 4	54 Mizpah 27 Monterey 43 Montevideo 21 Montgomery 22 Monticello	Martin Chippewa. Le Sueur. Wright	5, 1,	315 459 5, 913 1, 231 1,

² Lake Bronson returned in 1940 as Bronson.

NOTE.-Freeborn village (population, 268) incorporated in 1949; information on incorporation received too late to include the village in tabulations.

### MINNESOTA

### 23-28

# Table 7.—POPULATION OF ALL INCORPORATED PLACES AND OF UNINCORPORATED PLACES OF 1,000 OR MORE: 1950 AND 1940—Con.

City, village, borough, or unincorporated place	County	1950	1940	City, village, borough, or unincorporated place	County	1950	1940	City, village, borough, or unincorporated place	County	1950	1940
Montrose Moorhead Moose Lake Mora Morgan	Wright Clay Carlton Kanabec Redwood	300 14, 870 1, 603 2, 018 949	275 9, 491 1, 432 1, 494 846	Pipestone Plainview Plato Pleasant Lake Plummer	Pipestone Wabasha McLeod Stearns Red Lake	5, 269 1, 524 263 53 340	4, 682 1, 500 283 312	Shafer	Chisago Scott Norman Martin Clearwater	$127 \\ 3,185 \\ 329 \\ 1,221 \\ 242$	106 2, 418 344 1, 030 220
Morningside* Morris. Morristown Morton Motley	Hennepin Stevens Rice Renville Morrison	1, 699 3, 811 533 794 435	1, 282 3, 214 677 904 368	Porter Princeton Prior Lake Proctor	Yellow Medi- cine. Fillmore Mille Lacs Scott St. Louis	291 1, 399 2, 108 536 2, 693	250 1, 447 1, 865 349 2, 468	Silver Lake Slayton Sleepy Eye Sobieski Solway	McLeod Murray Brown Morrison Beltrami	$\begin{array}{r} 603\\ 1,887\\ 3,278\\ 189\\ 124 \end{array}$	604 1, 587 2, 923 171 136
Mound Mountain Iron Mountain Lake Murdock Myrtle	Hennepin St. Louis Cottonwood Swift Freeborn	2, 061 1, 377 1, 733 393 136	1, 189 1, 492 1, 745 334 133	Randall Randolph Raymond Red Lake Falls	Morrison Dakota Koochiching Randiyohi Red Lake	425 259 227 580 1,733	2, 100 362 236 228 487 1, 530	South Haven South International Falls. South St. Paul Spicer	Wright Koochiching Dakota Kandiyohi Lake of the	305 1,840 15,909 566 420	276 1,299 11,844 480 442
Nashua Nashwauk Nassau. Nelson Nerstrand	Wilkin Itasea Lac qui Parle. Douglas Rice	181 2,029 205 160 228	$177 \\ 2,228 \\ 208 \\ 159 \\ 251$	Red Wing Redwood Falls Rogal Remer Renville	Goodhue Redwood Kandiyohi Cass Renville	10, 645 3, 813 64 412 1, 323	9, 962 3, 270 	Springfield Spring Grove Spring Hill Spring Valley	Woods. Brown Houston Stearns Fillmore	2, 574 1, 093 91 2, 467	2, 361 967 87 2, 133
Nevis New Auburn New Brighton* Newfolden New Germany	Hubbard Sibley Ramsey Marshall Carver	332 290 2, 218 367 286	358 263 658 300 247	Revere Rice Richfield Richmond Richwille	Redwood Benton Hennepin Stearns Otter Tail	198 328 17, 502 700 141	197 324 3 3, 778 634 233	Squaw Lake Stacy Staples Starbuck. Steen	Itasca Todd Pope Rock Marshall	132 150 2,782 1,143 228	138 2, 952 972
New London New Market New Munich Newport* New Prague	Kandiyohi Scott Stearns Washington {Le Sucur Scott	726 193 277 1, 672 } 1, 915	578 199 305 872 1, 645	Riverton Robbinsdale Rochester Rockford	Crow Wing Hennepin Olmsted [Hennepin Wright	148 11, 289 29, 885 } 369	141 6, 018 26, 312 270	Stephen Stewart Stewart.ville Stillwater Stockton	McLeod Olmsted Washington Winona	877 095 1, 193 7, 674 235	673 636 1,025 7,013
New Richland New Trier New Ulm New York Mills Nicollet	Waseca Dakota Brown Otter Tail Nicollet	908 73 9, 348 977 493	863 79 8, 743 771 434	Rockville Rogers Rollingstone Ronneby Roosevelt	Stearns Hennepin Winona Benton Roseau	288 268 315 72 228	345 274 324 107 304	Storden Strandquist Stratheona Sturgeon Lake Swanville	Cottonwood Marshall Pine Morrison	308 208 143 189 373	831 180 114 215 417
Nielsville Nímrod Nisswa Norcross North Branch	Polk Wadena Crow Wing Grant Chisago	189 112 578 179 769	175 400 180 762	Roscoe Roseau Rose Creek Rosemount Roseville	Stearns Roscau Mower Dakota Ramsey	182 2, 231 314 567 6, 437	171 1, 775 261 364	Taconite Tamarack Taopi Taunton Taylors Falls Tenney	Itasca Aitkin Mower Lyon Chisago Wilkin	322 132 118 217 520 62	375 150 151 207 552 87
Northfield North Mankato Northome North Redwood Northrop	Rice Nicollet Koochiching_ Redwood Martin	7, 487 4, 788 349 215 157	4, 533 3, 517 343 211 134	Rothsay Round Lake Royalton Rush City	{Otter Tail Wilkin Nobles Morrison Chisago	} 537 435 500 1,175	415 430 518 1, 020	Tenstriko Thief River Falls Thomson Tintah Tonka Bay	Beltrami Pennington Carlton Traverse Hennepin	208 6, 926 170 235 899	239 6,019 104 200 301
North St. Paul Norwood Odessa Odin Ogema	Ramsey Carver Big Stone Watonwan Becker	4, 248 749 283 208 249	3, 135 648 316 198 328		• • • • • • • • • • • • • • • • • • • •	$1,270 \\ 612 \\ 368 \\ 508 \\ 534$	1,182634423464480	Towar Duy Tracy Triumph Trommald Trosky	St. Louis Lyon Martin Crow Wing Pipestone	773 3, 020 561 117 140	820 3, 085 480 100 167
Ogilvie Okabena Okleo Olivia Onamia	Kanabee Jackson Red Lake Renville Mille Lacs	362 236 494 2, 012 704	438 210 414 1, 788 619	Rutledge Sabin Sacred Heart St. Anthony St. Anthony	Pine Clay Renville Hennepin Stearns	163 211 745 1, 406 66	161 210 752 607 90	Truman Twile River Twin Valley Two Harbors Tyler	Martin Beltrami Norman Lake Lincoln	1; 108 57 899 4, 400 1, 121	984 90 844 4, 046 1, 005
Orr Ortonville	St. Louis  Big Stone  Lac qui Parle	} 190 309 } 2, 577	183 234 2, 469	St. Bonifacius St. Charles St. Clair St. Cloud	Hennepin Winona Blue Earth Benton Sherburne Stearns	1, 548 324 28, 410	363 1, 507 286 24, 173	Ulen Underwood Upsala Urbank Utiga	Clay Otter Tail Morrison Otter Tail Winona	525 336 366 162 194	562 353 347 179
Oslo Osseo Ostrander	Douglas Todd Marshall Hennepin Fillmore	) 1,488 440 1,167 191	1, 483 392 738 163	St. Hilaire St. James St. Joseph St. Leo St. Louis Park	Pennington Watonwan Stearns Yellow Med- icine. Hennepin	276 3,861 1,246 128	288 3,400 1,055	Valley Acres (uninc.) Vergas Vermillion Verndale Vernon Center	Hennepin Otter Tail Dakota Wadena Blue Earth	$1,727\\301\\112\\570\\344$	851 107 521 365
Otter Tail Owatonna Palisade Parkers Prairie Park Rapids	Otter Tail Steele Aitkin Otter Tail Hubbard	237 10, 191 212 900 3, 027	254 8, 694 202 781 2, 643	St. Martin St. Michael St. Paul St. Paul Park* St. Peter	Stearns Wright Ramsey Washington Nicollet	22, 644 195 487 311, 349 2, 438 7, 754	7, 737 183 389 287, 736 1, 096 5, 870	Vesta Victoria Viking Villard Villard	Redwood Carver Marshall Pope Otter Tail	340 302 130 288 180	334 278 140 248 176
Paynesville Pease Pelican Lakes Pelican Rapids Pemberton	Stearns Mille Lacs Crow Wing Otter Tail Blue Earth	1, 503 179 154 1, 676 152	1, 317 126 114 1, 560	St. Rosa St. Stephens St. Vincent Sanborn Sandstone	Stearns Stearns Kittson Red wood Pine	69 234 272 613 1,097	247 327 580 1,559	Virginia Wabasha Wabasso Waconia Wadena	St. Louis Wabasha Redwood Carver Wadena	12,486 2,468 693 1,569 3,958	12, 264 2, 368 604 1, 815 2, 916
Pennock Pequot Lakes Perham Perloy Peterson	Kandiyohi Crow Wing Otter Tail Norman Fillmore	238 552 1, 926 204 318	219 514 1, 534 246 331	Sargeant Sartell Sauk Centre Sauk Rapids	Mower {Benton Stearns Stearns Benton	121 662 3,140 3,410	138 532 3, 016 2, 981	Wahkon Waite Park Waldorf Walker Walnut Grove	Mille Lacs Stearns Waseca Cass. Redwood	202 1, 639 266 1, 192 890	273 1,427 240 939 753
Pierz. Pillager Pine City Pine Island. Pine River	Morrison Cass. Pine Goodhue Cass.	850 362 1, 937 1, 298 835	714 348 1, 718 1, 040 574	Savage Scanion Scaforth Sebeka Sedan	Scott Carlton Redwood Wadena Pope	389 572 136 802 134	$222 \\ 460 \\ 148 \\ 648 \\ 126$	Walters Waltham Wanamingo Wanda	Faribault Mower Goodhue Redwood Itasca	139 212 496 178 125	154 172 449 191 124

* Revised; see footnote to table 6.

# Table 7.—POPULATION OF ALL'INCORPORATED PLACES AND OF UNINCORPORATED PLACES OF 1,000 OR MORE: 1950 AND 1940—Con.

City, village, borough, or unincorporated place	County	1950	1940	City, village, borough, or unincorporated place	County	1950	1940	City, village, borough, or unincorporated place	County	1950	1940
Warren Warroad Waseca Watertown Waterville	Roseau Waseca Carver	$1,779 \\ 1,276 \\ 4,927 \\ 837 \\ 1,627$	1, 639 1, 309 4, 270 737 1, 600	Whalan Wheaton White Bear Lake Wilder Willernie	Fillmore Traverse Ramsey Jackson Washington	176 1, 948 3, 646 118 592	190 1,700 2,858 127	Wolverton Wood Lake Woodland Woodstock	Wilkin Yellow Medi- cine. Hennepin Pipestone	198 504 411 277	222 430  253
Watkins Watson Waubun Waverly Wayzata	Chippewa Mahnomen Wright	650 284 426 493 1,791	584 290 438 458 1,473	Williams Willmar Willow River Wilmont Wilton	Pine	414 9, 410 294 473 108	376 7, 623 314 361 139	Worthington Wrenshall Wright Wykoff Wykoff Wyoming	Chisago	148 199 509 325	5, 918 168 201 521 253
Welcome	Grant Cottonwood	2,475	630 2, 217 273 871 744	Windom Winger Winnebago Winona Winsted	Polk Faribault		2,807 301 1,992 22,490 660		Carver Itasca Wabasha Goodhue		406 165 212 1, 386
Westport. West St. Paul West Union	Dakota		102 5, 733 78	Winthrop Winton Wolf Lake	Sibley St. Louis Becker		1, 195 224 		1		

## Table 8.—POPULATION OF CITIES OF 5,000 OR MORE, BY WARDS: 1950

[Other incorporated places of more than 5,000 (Colonial Heights, Duluth, East Grand Forks, and Hopkins cities; Crystal, Edina, Golden Valley, Grand Rapids, Hibbing, Richfield, Roseville, and St. Louis Park villages) have no wards]

City and ward	Popula- tion	City and ward	Popula- tion	City and ward	Popula- tion	City and ward	Popula- tion
Albert Lea	13, 545	Crookston-Con.		Little Falls	6,717	Northfield	7, 487
Albert Lea	10,040	Ward 6	574		0.045	Ward 1	2,449
Ward 1	1,863	Ward 7	922	Ward 1	2, 345 1, 430	Ward 2	1,778
Ward 2	3,057	Ward 8	1,055	Ward 2	1, 450	Ward 3	3, 250
Ward 3	1,405	, i i i i i i i i i i i i i i i i i i i		Ward 3 Ward 4	1, 277	Traca o	
Ward 4	3,095	Detroit Lakes	5,787	ward 4	,	Owatonna	10, 191
Ward 5	2, 174	`	1, 485	Mankato	18,809		
Ward 6	1,951	Ward 1	1,994	Matthato		Ward 1	2,653 2,052
		Ward 2 Ward 3	2,308	Ward 1	1,879	Ward 2	1,830
Alexandria	6,319	ward a		Ward 2	1,732	Ward 3	2, 125
	992	Ely	5,474	Ward 3	2,029	Ward 4 Ward 5	1, 531
Ward 1	1,457	121y		Ward 4		Waru o	_,
Ward 2	1,111	Ward 1	873	Ward 5	1,036		5, 269
Ward 3	1, 369	Ward 2	783	Ward 6		Pipestone	0,200
Ward 5	1, 390	Ward 3	854	Ward 7		Ward 1	3, 184
IT ALLE O	1,000	Ward 4	767	Ward 8 Ward 9	1, 163	Ward 2	2,085
Anoka	7,396	Ward 5	945	Ward 9			
		Ward 6	1, 252	Ward 11	1,915	Red Wing	10,645
Ward 1	2,032		5,872	Ward 12	1, 489	Red wing	
Ward 2	2,556	Eveleth	0,014	1		Ward 1	1,440
Ward 3	2,808		690	Marshall	5,923	Ward 2	3, 373
	1	Ward 1	741	11		Ward 3	2,472
Austin		Ward 2 Ward 3		Ward 1	3, 322	Ward 4.	3, 360
		Ward 3.		Ward 2	2, 601		
Ward 1	6,129	Ward 5-1	014		521,718	Robbinsdale	11, 289
Ward 2	8,915	Ward 5-2	802	Minneapolis			
Ward 3	8,056	Ward 6-1	1 281		40, 136	Ward 1	2, 139
<b>N</b> 1111	10,001	Ward 6-2	. 0/1	Ward 1	10 884	Ward 2	3,005
Bemidji	- 10,001	Ward 7-1	_ 224	Ward 2 Ward 3		Ward 3	2, 798 3, 347
Mand 1	2,574	Ward 7-2	344	Ward 4		Ward 4	0,011
Ward 1			0 109	Ward 5	97 603	7	00.007
Ward 3		Fairmont	- 8,193	Ward 6	38, 339	Rochester	_ 29,885
Ward 4			3,076	Word 7	41, 220	1	10 110
Ward 5	1,550	Ward 1	- o'o=#	Ward 7 Ward 8	38, 136	Ward 1	
India di India		Ward 2		Ward 9 Ward 10	37,718	Ward 2. Ward 3.	
Brainerd	12,637	Ward 3	, •	Ward 10		waru a	
		Faribault	16,028	Ward 11	10 079		28,410
Ward 1		Faribault		Ward 12	10 000	St. Cloud	
Ward 2	2,890		2,748	Ward 13		Ward 1	9, 555
Ward 3	3,888	Word 9			5, 459	il mend o	2,774
Ward 4		Ward 3		Montevideo	0,400	Word 3	5,332
Ward 5	1	Ward 4	- 5,319		1,440	Ward 4	1 21658
Chisholm	6,861			Ward 1		Word 5	
		Fergus Falls	- 14, 917	Ward 2 Ward 3	822	Word 6	
Ward 1			0 510	Ward 3		Ward 7	2,656
Ward 2	1,775	Ward 1	2 731	Ward 5			
Ward 3	1,939	Ward 2	2,731	il water o		St. Paul.	311,349
Ward 4	1,430	Ward 3 Ward 4	1,694		• 14,870	11	00.007
Ward 5		Ward 4		Moorneau			
Cloquet	7,685	Hastings	6,560		2,746	Ward 2	
0104401		riasungs			3,765	iii Word 3	
Ward 1	2, 453	Ward 1	82	JII Word 9		Ward 4	
Ward 2	2,057	Ward 2		1) Word 4	4, 320	Ward 5 Ward 6	22,723
Ward 3	3, 176						37, 701
	7 955	Ward 4	2, 26	1 New Ulm	9, 348	II Word S	28, 72
Crookston	1,004			ali	1 076	Word 9	
Word 1	76	International Falls	0,20	Word I	1, 975	all Word 10	227 223
Ward 1	*		1 00	oli Word 9		Word 11	57, 57
Ward 2 Ward 3				All Word 3			21,43
Ward 4				5 Ward 4	2,30		
	33						

### MINNESOTA

# Table 8.-POPULATION OF CITIES OF 5,000 OR MORE, BY WARDS: 1950-Con.

City and ward	Popula- tion	City and ward	Popula- tion	City and ward	Popula- tion	. City and ward	Popula- tion
St. Peter	7, 998 4, 512 7, 674	Ward 1	6, 926 1, 722 1, 598 1, 095 2, 511 12, 486 2, 725 1, 552 1, 552 1, 638 1, 809	Ward 5	1, 999 2, 673 7, 955 3, 428 2, 077 9, 410 1, 502 3, 202 2, 382 2, 324	Winona	25,031 0,084 4,705 4,579 0,063 7,923 3,340 4,583

### Table 9.—POPULATION OF URBANIZED AREAS: 1950

Area	Population	Агеа	Population
DULUTH (MINN.)—SUPERIOR (WIS.) URBANIZED AREA The area	143, 028	MINNEAPOLIS-ST. PAUL URBANIZED AREA-Con. Dakota County (part)	24,755
In central cities Duluth city Superior city Outside central cities	139, 836 104, 511 35, 325 3, 192	Inver Grove township (part) Inver Grove village Mendota township (part) South St. Paul city West St. Paul city	224 15, 909
The urbanized area includes thefollowing minor civil divisions and parts of minor civil divisions: In Minnesota	707.004	Hennepin County (part) Bloomington township (part) Brooklyn Center village	870 4, 284
St. Louis County (part) Duluth city	107, 364 107, 364 104, 511 10 150 2, 693	Crystal village Edina village. Golden Valley village Hopkins eity. Minneapolis eity Minnetonka township (part) Morningside village.	9,744
In Wisconsin Douglas County (part) Superior city Superior town (part) Superior village	35, 664 35, 664 35, 325 ( ¹ ) 339	Plymouth township (part)	17, 502 11, 280 22, 644
MINNEAPOLIS-ST. PAUL URBANIZED AREA		Ramsey County (part) Falcon Heights village Lauderdale village Mounds View township (part)	332, 152 3, 884 1, 033
In central cities Minneapolis city St. Paul city Outside central cities	833, 067 521, 718 311, 349 152, 034	New Brighton village. New Canada township (part) North St. Paul village. Roseville village. St. Paul city	2, 218 2, 090 4, 248 6, 437
The urbanized area includes the following minor civil divisions and parts of minor civil divisions:	11, 971	Washington County (part) Newport village St. Paul Park village	4,110
Columbia Heights eity. Fridley villago	8, 175 3, 796		

¹ That part of Superior town in the urbanized area had no population. ² That part of Inver Grove township in the urbanized area had no population.

23-30

#### URBANIZED AREA MAPS

The Duluth-Superior and the Minneapolis-St. Paul Urbanized Areas, for which statistics are shown in table 9, are depicted in the following maps. The shaded areas, in combination, comprise the urbanized area. To assist in locating the exact external

#### KEY TO NUMBERED BOUNDARY SEGMENTS

#### Minneapolis-St. Paul Urbanized Area

Manneapons-St. Paul Urbanized Area Main urbanized part: (1) Corporate limits of Brooklyn Center, (2) corporate limits of Fridley, (3) corporate limits of New Brighton, (4) Lake Lane and Lake Lane extension, (5) Lake Johanna, (6) extension of Sandeen Rd. and Sandeen Rd., (7) Jo-hanna Blvd., (8) corporate limits of Roseville, (9) Owasso Blvd. North, (10) Mounds View-White Bear township line, (11) corpo-rate limits of Roseville, (12) corporate limits of St. Paul, (13) M. S. P. & S. S. M. R. R., (14) Edgerton St., (15) County Rd. "A", (16) Lee Ave., (17) extension of Echo St. and Echo St., (18) Kenwood Dr. East, (19) County Rd. "A," (20) Arcade St., (21) Keller Pkwy., (22) State Hwy. 36, (23) U. S. Hwy. 61, (24) County Rd. "B," (25) property line of Keller Golf Course, (26) Keller Pkwy., (27) East Shore Dr. (Phalen Blvd.), (28) Adele Ave., (29) Gordon Ave., (30) Caroline St., (31) Frank St. (Good Ave.), (32) corporate limits of St. Paul, (33) Kennard St., (34) Frost Ave., (35) White Bear Ave., (36) corporate limits of St. Paul, (37) T. C. R. T. Rwy., (38) corporate limits of North St. Paul, (39) East Ave., (40) corporate limits of St. Paul, (41) corporate limits of Newport, (42) corporate limits of St. Paul, (43) corporate limits of Inver Grove, (44) property line of Fleming Municipal Airport, (45) corporate limits of South St. Paul, (46) corporate limits of West St. Paul (47) Wentworth

Paul Park, (43) corporate limits of Inver Grove, (44) property line of Fleming Municipal Airport, (45) corporate limits of South St. Paul, (46) corporate limits of West St. Paul, (47) Wentworth Ave., (48) Jefferson Hwy. (Dodd Rd.), (49) Emerson St., (50) corporate limits of West St. Paul, (51) Jefferson Hwy. (Dodd Rd.), (52) Chippewa Rd., (53) Hiawatha Rd., (54) State Hwy. 13 (Sibley Memorial Hwy.), (55) corporate limits of St. Paul, (56) Dakota-Ramsey county line, (57) Dakota-Hennepin county line, (58) Bloomington township-Fort Snelling area line, (59) corporate limits of Richfield, (60) corporate limits of Edina, (61) corporate limits of Hopkins, (62) Old Street Car Rd. (Lake Rd.), (63) County Rd. 61, (64) corporate limits of Hopkins, (65) corporate limits of St. Louis Park, (66) corporate limits of Golden Valley, (67) West Heeler Blvd. and Heeler Blvd. extension, (68) Medicine Lake, (69) extension of Heinle Ave. and Heinle Ave., (70) corporate limits of Golden Valley, (71) corporate limits of Crystal including detached parts.

Crystal including detached parts.

Nonurbanized enclave: (72) New Brighton Rd., (73) Jerrold Ave., (74) Prior Ave., (75) corporate limits of Roseville (exclud-ing Roseville), (76) corporate limits of Minneapolis (excluding

boundaries of the area, each boundary feature (street segment, political boundary, or other) has been assigned a number. The boundary segments thus numbered are shown on the map and the features to which they apply are presented in the following key.

Minneapolis), (77) corporate limits of Columbia Heights (exclud-ing Columbia Heights), (78) corporate limits of New Brighton (excluding New Brighton).

(excluding New Brighton).
Outlying urbanized parts: (79) Unnamed road, (80) Magnolia Ave., (81) Sterling Ave., (82) State Hwy. 212, (83) Ramsey-Washington county line, (84) Brand St., (85) Ferndale Ave., (86) Harvester Ave., (87) Glenden St., (88) Michael Lane, (89) Sterling Ave., (90) Harvester Ave., (91) S1st St., (92) 1st Ave., (93) 82d St., (94) 2d Ave., (95) 85th St., (96) Nicollet Ave., (97) 86th St., (98) Pillsbury Ave.

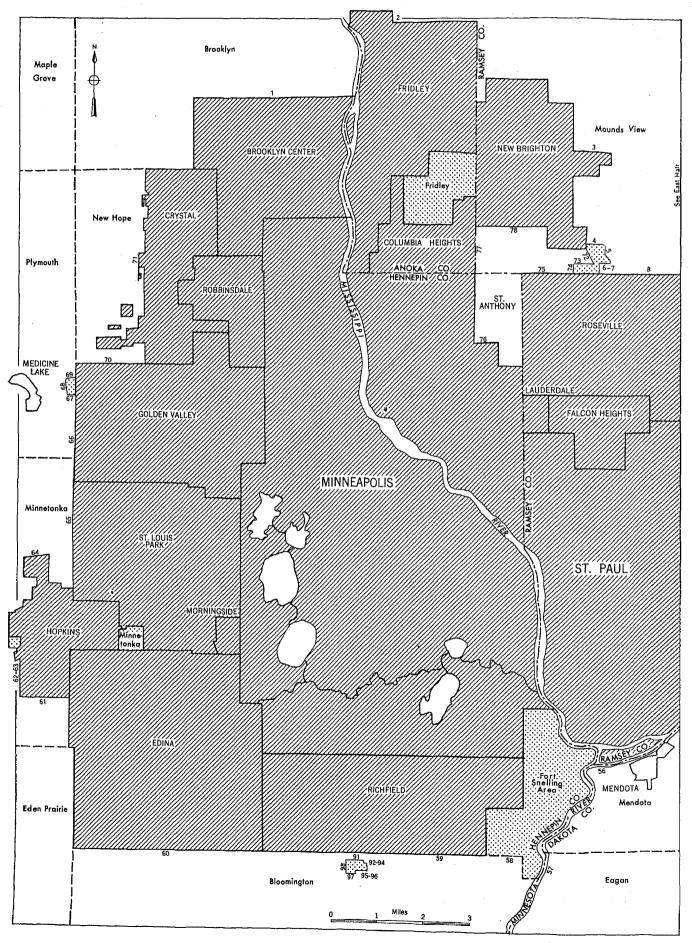
### Duluth (Minn.)-Superior (Wis.) Urbanized Area

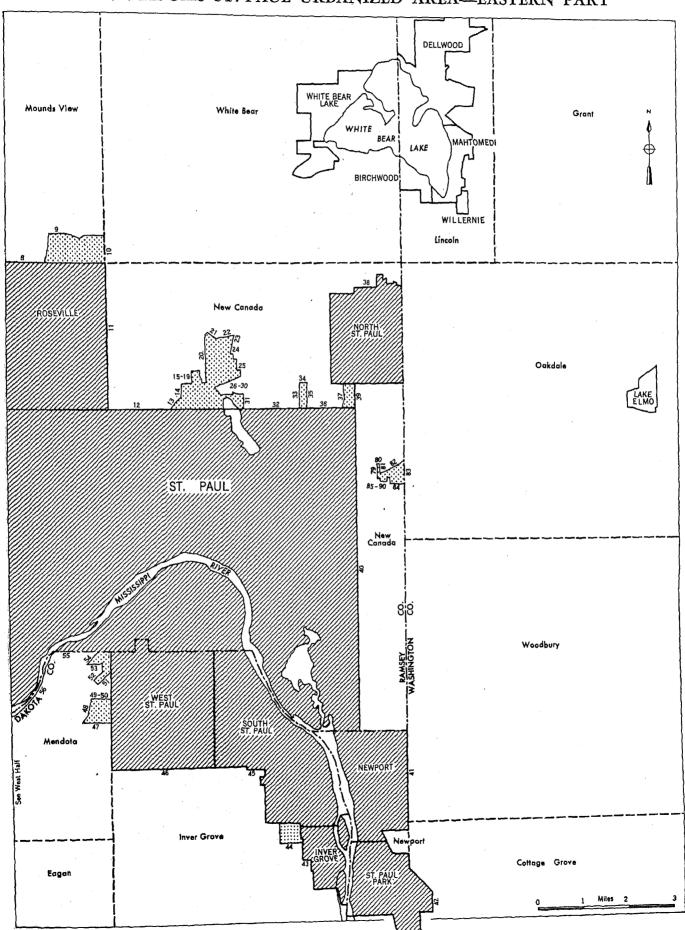
(1) Corporate limits of Duluth, (2) corporate limits of Superior,
 (3) corporate limits of Superior village, (4) corporate limits of Superior, (5) corporate limits of Duluth, (6) corporate limits of Proctor, (7) 4th St., (8) Summit St. and Summit St. extension,
 (9) County Rd. 894, (10) County Rd. 38, (11) southern rail of D. M. & I. R. R. yards, (12) Herman-Midway township line, (13) U. S. Hwy. 2, (14) corporate limits of Proctor, (15) corporate limits of Duluth, (16) property line of Duluth Municipal Airport, (17) Canosia-Herman township line.

		KEY TO SYMBOLS
		Incorporated parts
		Unincorporated parts
	12	Numbered boundary segments
È		State line
ł		County line
-		Minor civil division line

### MINNESOTA

## MINNEAPOLIS-ST. PAUL URBANIZED AREA-WESTERN PART

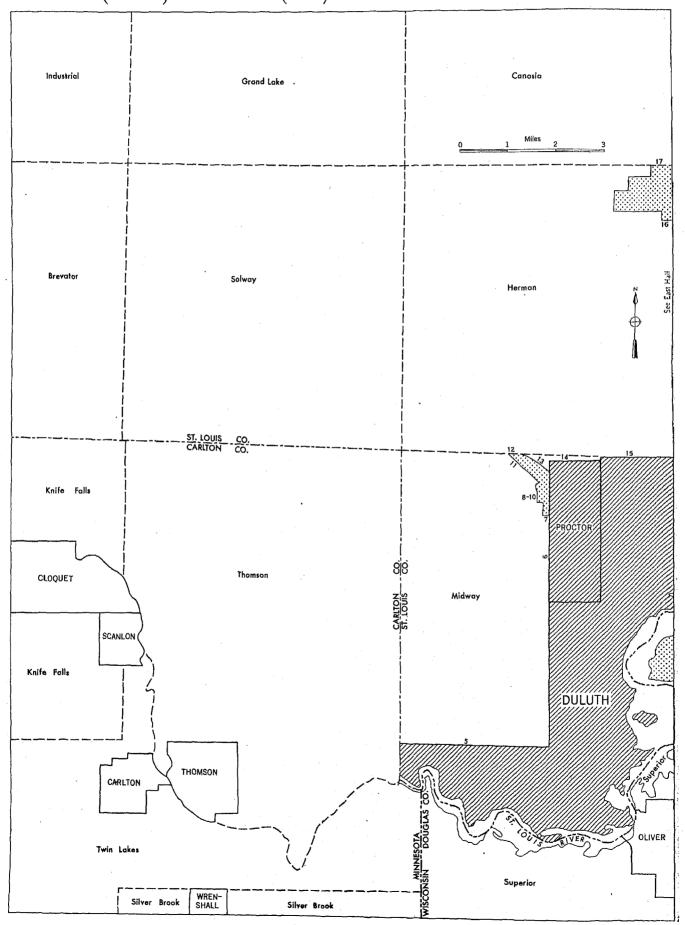




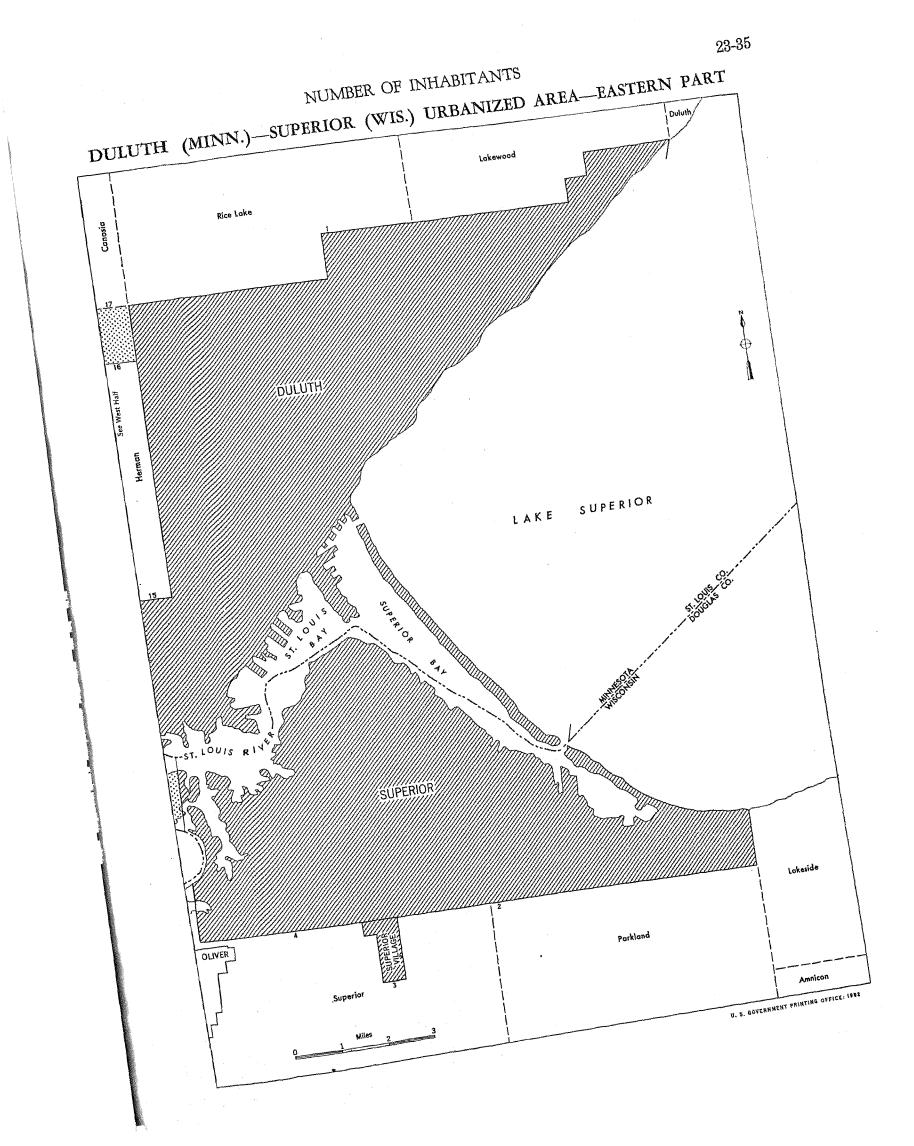
MINNEAPOLIS-ST. PAUL URBANIZED AREA-EASTERN PART

### MINNESOTA

DULUTH (MINN.)-SUPERIOR (WIS.) URBANIZED AREA-WESTERN PART



23 - 34



# Mississippi

### LIST OF TABLES

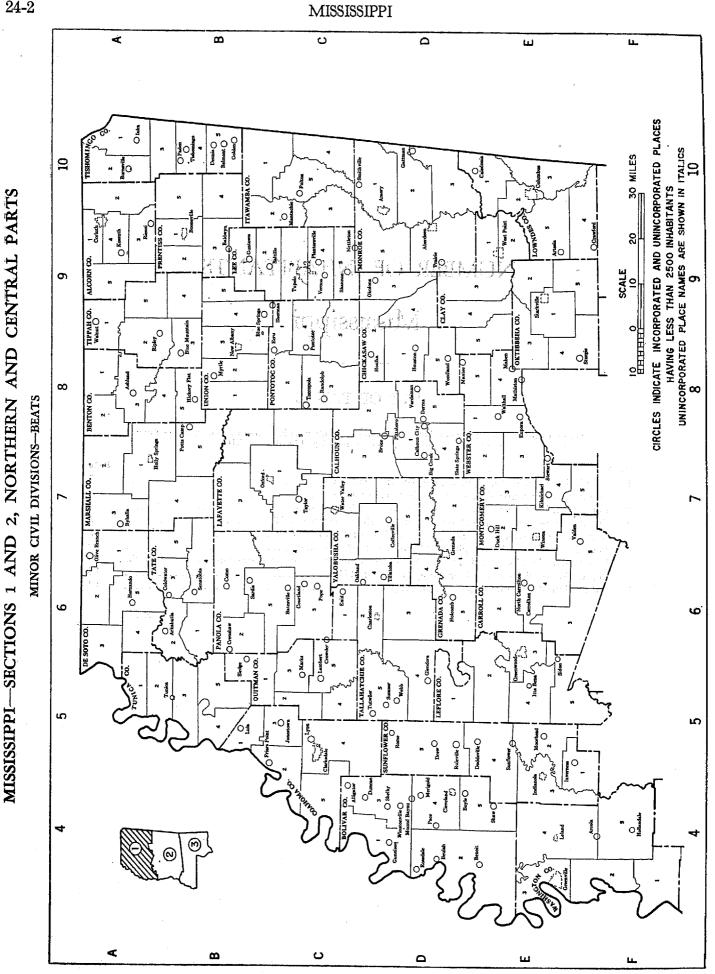
[Page numbers listed here omit the State prefix number which appears as part of the page number for each page. The prefix for this State is 24]

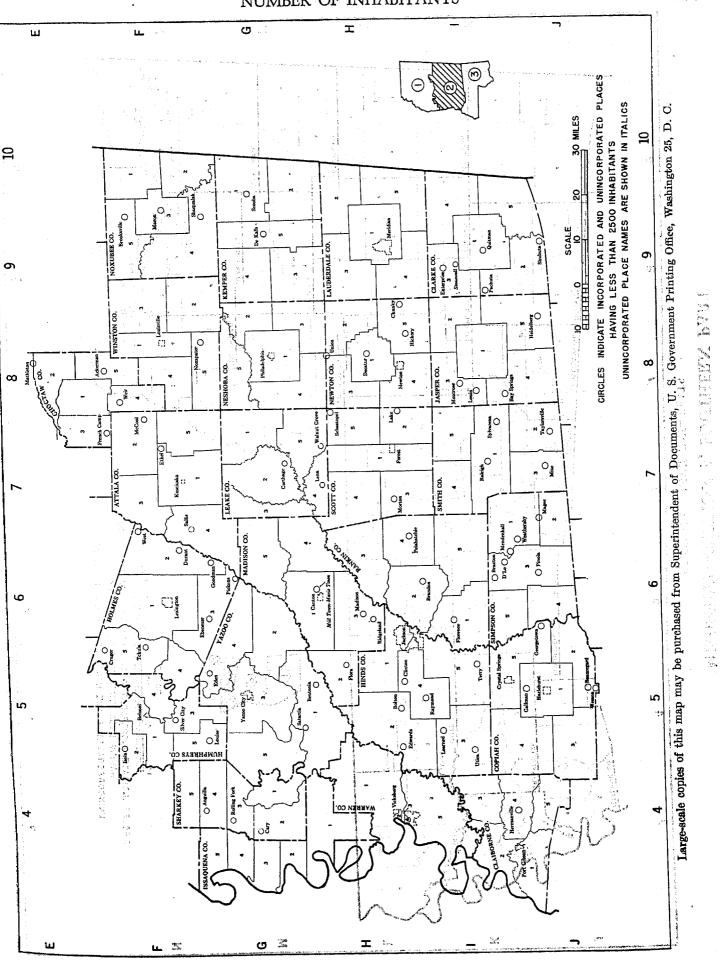
ble	Page
-Population of Mississippi, urban and rural: 1800 to 1950	5
-Population in groups of places according to size: 1950	
-Population in groups of places according to size: 1900 to 1950	6
Population of cities of 10 000 or more from earliest census to 1950	
Area and population of counties urban and rural: 1930 to 1950	1
-Population of counties by minor civil divisions: 1930 to 1950	
-Population of all incorporated places and of unincorporated places of 1,000 or more: 1950 an	d 1940. 12
-Population of cities of 5,000 or more, by wards: 1950	
-Population of cities of 5,000 of more, by wards. 1000	14

hold

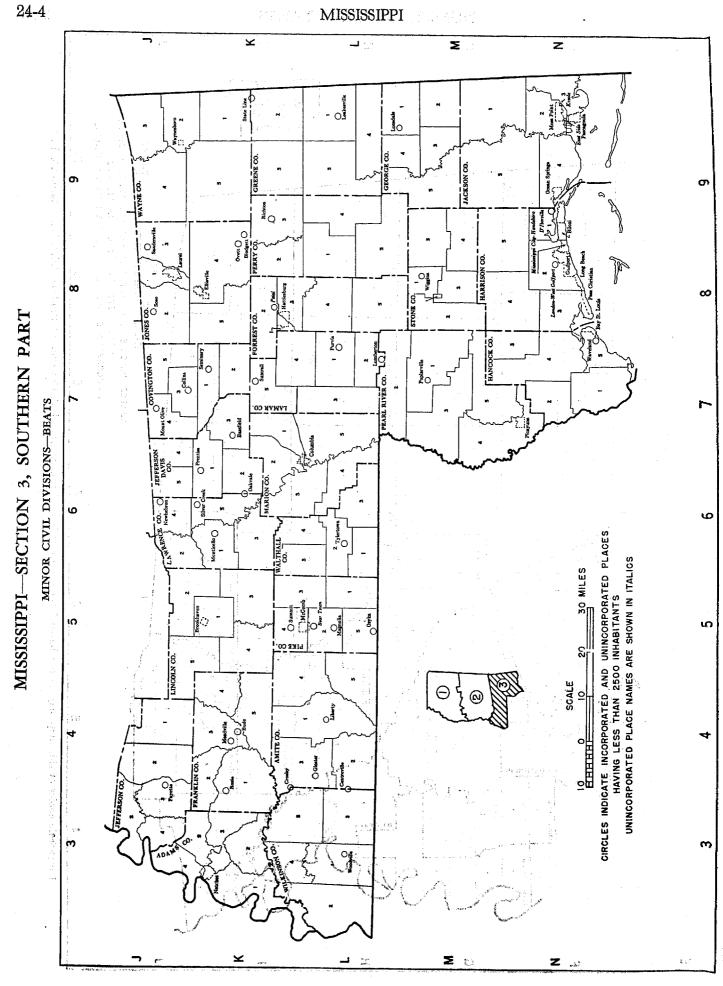
24-1

 $\mathcal{S}_{n,k}^{(i)}$ 





24-3



#### Table 1.-POPULATION OF MISSISSIPPI, URBAN AND RURAL: 1800 TO 1950

[For description of new and old urban definitions, see text. Minus sign (-) denotes decrease. Percent not shown where base is less than 100]

		The State		]	Urban	territory	•	1	Rural territor	У	Percent	t of total
Census date	Population	Increase o ceding o		Number of urban	Population	ceding	over pre- census	Population	ceding	over pre- census	Urban	Rural
	1	Number	Percent	places 1		Number	Percent		Number	Percent	port in a	. i
New urban definition, 1950 (Apr. 1).	2, 178, 914		-0.2	54	2 607, 162			1, 571, 752			27. 9	72.1
Old urban definition: 1950 (Apr. 1)	2, 178, 914 2, 183, 796 2, 009, 821 1, 790, 618 1, 797, 114	4, 882 173, 975 219, 203 6, 496 245, 844	-0.2 8.7 12.2 -0.4 15.8	53 48 39 32 29	601, 772 432, 882 338, 850 240, 121 207, 311	168, 890 94, 032 98, 729 32, 810 87, 276	89.0 27.8 41,1 15.8 72.7	1, 577, 142 1, 750, 914 1, 670, 971 1, 550, 497 1, 589, 803	173, 772 79, 943 120, 474 39, 306 158, 568	9,9 4.8 7.8 2.5 11.1	27.6 19.8 16.9 13.4 11.5	72, 4 80, 2 83, 1 86, 6 88, 6
1800 (June 1) 1890 (June 1) 1880 (June 1) 1870 (June 1) 1880 (June 1)	1 551 970	261, 670 158, 003 303, 675 36, 617 184, 779	20. 3 14. 0 36. 7 4. 6 30. 5	22 12 6 5	120, 035 69, 966 34, 581 33, 255 20, 689	50, 069 35, 385 1, 326 12, 566 9,966	71.6 102.3 4.0 60.7 92.9	1, 431, 235 1, 219, 634 1, 097, 016 794, 667 770, 616	211, 601 122, 618 302, 349 24, 051 174, 813	17.3 11.2 38.0 3.1 29.3	7.7 5.4 3.1 4.0 2.6	92.1 94.0 96.0 96.0 97.4
1860 (June 1) 1840 (June 1) 1830 (June 1) 1820 (Aug. 7) 1810 (Aug. 6) 1800 (Aug. 4)	136, 621	230, 875 239, 030 61, 173 44, 142 23, 706	61. 5 175. 0 81. 1 141. 0 811. 9	3 1 1	10, 723 3, 612 2, 789	7, 111 823 2, 789		595, 803 372, 039 133, 832 75, 448 31, 306 7, 600	223, 764 238, 207 58, 384 44, 142 23, 706	60. 1 178. 0 77. 4 141. 0 311. 9	1.8 1.0 2.0	98. 1 99. ( 98. ( 100. ( 100. ( 100. (

¹ According to the new urban definition, the urban population comprises persons residing in urban territory but not necessarily in an urban place, which is defined as an incorporated place of 2,500 or more, or an unincorporated place of 2,500 or more located outside an urbanized area. Under the old definition, incorporated places of 2,500 or more and places urban under special rule are classified as urban places. There were no places urban under special rule in Mississippi.
 ⁴ Includes 1,900 persons in urban territory outside of urban places.
 ⁴ Population of that part of present State included in Mississippi Territory as then constituted. Population of all of Mississippi Territory: 40,352 in 1810, 8,850 in 1800.

Table 2 .- POPULATION IN GROUPS OF PLACES ACCORDING TO SIZE: 1950

Type of area and size of place	Number of places	Population	Percent of total popula- tion	Percent of total	Type of area and size of place	Number of places	Population	Percent of total popula- tion	Percent of total
The State.		2, 178, 914	100,0		Rural, total		1, 571, 752	72.1	100.0
Urban, total	(1)	607, 162	27.9	100.0	Places under 2,500	233 14	188, 296 31, 003	8.6 1.4	12.0 2.0
Within urbanized areas Central citics, total Citics of 50,000 to 100,000 Citics under 50,000 Urban fringes, total	1 1	100, 261 98, 271 98, 271	4, 6 4, 5 4, 5	16, 5 16, 2 16, 2	Places of 1,500 to 2,000 Places of 1,500 to 2,000 Places under 1,000 Other rural territory	26     32     161	44,709 40,115 72,469 1,383,456	2,1 1,8 3,3 63,5	2.6 2.6 4.6 88.0
ABOULDOLATED DIACES OF 2,400 OF INDEA			0, 1	0. 3					
Incorporated places under 2,500 Unincorporated territory		1, 990	0.1	0.3	Urbanized areas, total	1	100, 261	4,6	100.0
Outside urbanized areas Places of 25,000 to 60,000 Places of 10,000 to 25,000 Places of 5,000 to 10,000	6 8 13	506, 901 191, 714 129, 904 92, 210	23, 3 8, 8 6, 0 4, 2	83,5 31,6 21,4 15,2	Areas of 100,000 to 250,000 Areas of 50,000 to 100,000	1	100, 261	4.6	100.0
Places of 2,500 to 5,000	26	93, 073	4.3	15.3					

¹ There were 54 places of 2,500 or more.

100

di la

MISSISSIPPI .....

## Table 3 -- POPULATION IN GROUPS OF PLACES ACCORDING TO SIZE: 1900 TO 1950

	1	950	3				
Subject and class of place	New urban definition	Old urban definition	1940.	1930	1920	1910	1900
NUMBER OF PLACES	1 a						
Urban territory	- 54	53	48	39	32	29	22
Places of 2,500 or more	54	53	48	39	82	29	22
Places of 25,000 to 50,000. Places of 10,000 to 25,000. Places of 5,000 to 10,000. Places of 2,500 to 5,000 Places under 2,500	- 8 - 13 - 26	6 8 13 25	1 10 11 25	$\begin{array}{c}2\\11\\4\\22\end{array}$	9 8 15	5 10 14	2 4 1/
Rural territory	233	225	247	274	299	311	21
Places of 1,000 to 2,500 Places under 1,000	70	64 161	58 189	55 219	53 246	40 205	3( 18;
Cumulative summary: Places of 50,000 or more. Places of 25,000 or more.		1	1				
Places of 2,500 or more	10 10	7 15 28 53	12 12 23 48	2 13 17 39	9 17 32	5 15 29	2
POPULATION Urban territory	607,162	601, 772	432, 882	338, 850	240, 121	207, 311	120,03
Places of 9 500 on man	605, 172	601, 772	432, 882	338, 850	240, 121	207, 311	120,03
Places of 2,000 to 10,000 Places of 20,000 to 10,000 Places of 20,000 to 25,000 Places of 10,000 to 25,000 Places of 5,000 to 10,000 Places of 2,500 to 5,000 Places of	92, 210	98, 271 191, 714 129, 904 92, 210 89, 673	62, 107 35, 481 175, 522 73, 980 85, 792	80, 236 157, 153 23, 448 78, 013	136, 201 53, 156 50, 764	88, 885 70, 680 47, 746	41,09 27,40 51,53
Rural territory	· ·	1, 577, 142	1,750,914	1,670,971	1, 550, 497	1, 589, 803	1, 431, 23
Places of 1,000 to 2,500 Places under 1,000 Other rural territory	115,827 72,409 1,383,456	103, 263 72, 469 1, 401, 410	87, 805 84, 147 1, 578, 962	87, 678 95, 357 1, 487, 936	81, 474 94, 401 1, 374, 622	74, 328 96, 041 1, 419, 434	47, 43 60, 03 1, 323, 76
Cumulative summary: Places of 50,000 or more Places of 25,000 or more Places of 10,000 or more Places of 5,000 or more Places of 2,500 or more	98, 271 289, 985	98, 271 289, 985 419, 889 512, 099 601, 772	62, 107 97, 588 273, 110 347, 090 432, 882	80, 236 237, 389 260, 837 338, 850	136, 201 189, 357 240, 121		41, 09 08, 50 120, 03
PERCENT OF TOTAL POPULATION Urban territory	27, 9	27.6	19,8	16, 9	13, 4	11.5	7,
Places of 2,500 or more Places of 50,000 to 100,000	27.8	27.6	19.8	16.9	13.4	11, 5	7.
Places of 50,000 to 100,000. Places of 25,000 to 50,000. Places of 25,000 to 50,000. Places of 10,000 to 25,000. Places of 2,000 to 10,000. Places of 2,000 to 0,000. Places of 2,000 to 5,000.	4, 5 8, 8 6, 0 4, 2	4, 5 8, 8 6, 0 4, 2	2.8 1.6 8.0 3.4	4.0 7.8 1.2	7, 6 3, 0	4. 9 3. 9	2. I.
	.) 0.1	4.1	3. 9	3.9	2.8	2, 7	I. 3.
Rural territory	72.1	72.4	80, 2	83, 1	86.6	88. 5	92,
Places of 1,000 to 2,500 Places under 1,000 Other rural territory	5.3 3.3 63.5	4.7 3.3 64.3	4.0 3.9 72.3	4.4 4.7 74.0	4.6 5.3 76.8	4, 1 5, 3 79, 0	3, 3, 85,
Cumulative summary: Places of 60,000 or more Places of 25,000 or more	4.5 13.3 19.3	4,5	2, 8 4, 5	4.0			
Places of 5,000 or more Places of 2,500 or more	23.5	19.3 23.5 27.6	12.5 15.9 19.8	11, 8 13, 0 16, 9	7.6 10.6 13.4	4.9 8.9 11.5	2 4. 7.

#### Table 4.—POPULATION OF CITIES OF 10,000 OR MORE FROM EARLIEST CENSUS TO 1950

<del>ta 2000 ()</del>			<u></u> _		1			<u></u>			
City and census year	Popula- tion	Increase ceding	over pre-	City and census year	Popula- tion	Increase ceding	over pre- census	City and census year	Popula- tion		over pre- census
· · · · ·		Number	Percent			Number	Percent			Number	Percent
Biloxi: 1950 1940 1930 1920 1910	37, 425 17, 475 14, 850 10, 937 8, 049	19, 950 2, 625 3, 913 2, 888 2, 582	114, 2 17, 7 35, 8 35, 9 47, 2	Gulfcort: 1950 1940 1980 1920 1910	22, 659 15, 195 12, 547 8, 157	7, 464 2, 648 4, 390 1, 771	49, 1 21, 1 53, 8 27, 7	Meridian—Con. 1890 1880 1870	10, 624 4, 008 2, 709	6, 616 1, 299	165. 1 48. 0
1900 1890 1880 1880 1870	8,049 5,467 3,234 1,540 954	2, 582 2, 233 1, 694 586	47.2 69.0 110.0 61.4	1900 Hattiesburg: 1950 1940	6, 386 1, 060 29, 474 21, 026	5, 326 8, 448 2, 425	502, 5 	Natchez: 1960 1940 1980 1920 1910	22, 740 15, 296 13, 422 12, 608 11, 791	7, 444 1, 874 814 817 	48.7 14.6 6.5 6.9 3.4
Clarksdale: 1960 1940 1930 1920 1910	16, 539 12, 168 10, 048 7, 552 4, 079	4, 371 2, 125 2, 491 3, 473 2, 306	35, 9 21, 2 33, 0 85, 1 130, 1	1930 1920 1910 1900 1890	18, 601 13, 270 11, 733 4, 175 1, 172	5, 331 1, 537 7, 558 3, 003	40. 2 13. 1 181. 0 256. 2	1900 1890 1880 1870 1870 1860	12, 210 10, 101 7, 058 9, 057 6, 612	2, 109 3, 043 1, 999 2, 445 2, 178	20.9 43.1 22.1 37.0 49.1
1900 1890	1, 773 781	992	127.0	Jackson: 1960 1940 1930 1920	98, 271 62, 107 48, 282 22, 817	36, 164 13, 825 25, 465 1, 555	58. 2 28. 6 111. 6 7. 3	1850 1840 1830 1820 1810	4, 434 2, 612 2, 789 2, 184 1, 511	822 823 605 673	22.8 29.5 27.7 44.5
1980 1940 1930 1920 1910 1910 1940 1960 1860 1880	17, 172 13, 645 10, 743 10, 501 8, 988 6, 484 4, 559 3, 955	3,527 2,902 242 1,513 2,504 1,925 604 857	$\begin{array}{r} 25.8\\ 27.0\\ 2.3\\ 16.8\\ 38.6\\ 42.2\\ 15.3\\ -17.8\end{array}$	1910 1900 1880 1880 1870 1860 1860	21, 262 7, 816 5, 920 5, 204 4, 234 3, 191 1, 881	13, 446 1, 896 716 970 1, 043 1, 310	172,0 32,0 13,8 22,9 32,7 69,6	Pascagoula: 1050	10, 805 5, 900 4, 339 6, 082 3, 379	4, 905 1, 561 1, 748 2, 708 2, 671	83. 1 36, 0 28. 7 80. 0 377, 3
1870	4, 812 3, 308 2, 611 29, 936	1, 504 697	45. 5 26. 7 	Laurel: 1950 1940 1930 1920 1910 1900	25, 038 20, 508 18, 017 13, 037 8, 465 3, 193	4, 440 2, 581 4, 980 4, 572 5, 272	21. 6 14. 3 38. 2 54. 0 165. 1	<b>Tupelo:</b> ³ 1960 1940 1930 1920	708 11, 527 8, 212 6, 361 5, 055	3, 315 1, 851 1, 306 1, 174	40, 4 29, 1 25, 8 30, 2
1930 1920 1910 1900 1890 1880	20, 892 14, 807 11, 560 9, 610 7, 642 6, 658 2, 191	6,085 3,247 1,950 1,968 984 4,467 1,301	41. 1 28, 1 20. 3 25. 8 14. 8 203. 9 146. 2	McComb: 1050 1940 1930 1920	10, 401 9, 898 10, 057 7, 775	503 	5.1 1.6 29.4 24.7	1910 1900 1800 1880 1870	3, 881 2, 118 1, 477 1, 008 618	1, 763 641 469 390	83, 1 43, 4 40, 1 63, 1
1870 Sreenwood: 1950	890		22. 3	1910 1900 1890 1880	6, 237 4, 477 2, 383 1, 982	1, 760 2, 094 401	39.3 87.9 20.2	Vicksburg: 1950 1940 1030 1920 1920	27, 948 24, 460 22, 943 18, 072	3, 488 1, 517 4, 871 2, 742 5, 980	14. 6. 27. -13. 40.
1940	14, 767 11, 123 7, 793 5, 836 3, 026 1, 055 308	3, 644 3, 330 1, 957 2, 810 1, 971 747	32, 8 42, 7 33, 5 92, 9 186, 8 242, 5	Meridian: 1960	41, 893 35, 481 31, 954 23, 399 23, 285 14, 050	6, 412 3, 527 8, 555 114 9, 235 3, 426	18.1 11.0 36.6 0.5 65.7 32.2	1910 1900 1890 1880 1870 1870 1860 1860	20, 814 14, 834 13, 373 11, 814 12, 443 4, 591 3, 678	6,980 1,461 1,559 	40.1 10.9 13.1 -5.1 171.0 24.8

[Minus sign (-) denotes decrease]

Returns incomplete; slave population not reported.
 Estimated.
 East Tupelo town and Tupelo city consolidated and incorporated as Tupelo city in 1946. Combined population for 1940 is 9,820.

#### Table 5.-AREA AND POPULATION OF COUNTIES, URBAN AND RURAL: 1930 TO 1950

[Figures in italics are shown only for those counties where change in definition affects urban and rural classification. Minus sign (--) denotes decrease. Percent not shown where base is less than 100]

				51	Total pop	oulation			Urb	an popul	ation	Ru	ral populat	ion	Percent	t urban
County	Map refer- ence	Land area in square	195	0			Percent	increase	1			1.0 1.54				141.54 131.54
	(see p. 24-2)	miles, 1950	Total	Per square mile	1940	1930	1940 to 1950	1930 to 1940	1950	1940	Percent increase	1950	1940	Percent increase	1950	1940
The State		47,248	2, 178, 914	46.1	2, 183, 796	2,009,821	-0.2	8.7	607, 162			1, 571, 752			27, 9	digter 1
Old urban defini- tion						]			601,772	452, 882	<i>\$9</i> .0	1, 577, 142	1,750,914	9.9	27.8	19.8
Adams	A_0	448 405	32, 256 27, 158	72.0 67.1	27, 238 26, 969	23, 564 23, 653	18.4 0.7	15, 6 14, 0	22,740 9,785	15, 296 7, 818	48.7 25.2	9, 516 17, 373	11,942 19,151	20.3 9.3	70.5 36.0	56. 2 29. 0
Amite Attala Benton	K-4 F-7 A-8	729 724 412	19, 261 26, 652 8, 793	26.4 36.8 21.3	21,892 30,227 10,429	19,712 26,035 9,813	$ \begin{array}{c c} -12.0 \\ -11.8 \\ -15.7 \end{array} $	11.1 16.1 6.3	6,753	4, 291	57.4	19, 261 19, 899 8, 793	21, 892 25, 936 10, 429	$\begin{array}{c c} -12.0 \\ -23.3 \\ -15.7 \end{array}$	25, 3	14.2
Bolivar Calhoun		917 592	63, 004 18, 369	68.7 31.0	67, 574 20, 893	71,051 18,080	-6.8 -12.1	-4.9 15.6	6, 747	4, 189	61.1	56, 257 18, 369	63, 385 20, 893	$-11.2 \\ -12.1$	10.7	6.2
Carroll. Chickasaw. Choctaw	D-6 C-8 E-8	638 506 417	15, 499 18, 951 11, 009	24.3 37.5 26,4	20, 651 21, 427 13, 548	19,765 20,835 12,339	-24.9 -11.6 -18.7	4.5 2.8 9.8				15,499 18,951 11,009	20, 651 21, 427 13, 548	-24.9 -11.6 -18.7		
Claiborne Clarke Clay	1-9	486 697 414	11, 944 19, 362 17, 757	24.6 27.8 42.9	12, 810 20, 596 19, 030	12, 152 19, 679 17, 931	-6.8 -6.0 -6.7	5.4 4.7 6.1	2,920 6,432	2,748	6.3 14.3	9,024 19,362 11,325	10,062 20,596 13,403		24.4	
Coahoma Copiah	C-4 I-4	570 781	49, 361 30, 493	86.6 39.0	48, 333 33, 974	46, 327 31, 614	2.1 -10.2	4.3 7.5	16, 539 7, 073	12,168	35.9 18,3	32, 822 23, 420	36, 165 27, 995	-9.2 -16.3	83.5 23.2	25.2

## Table 5.-AREA AND POPULATION OF COUNTIES, URBAN AND RURAL: 1930 TO 1950-Con.

					Total pop	ulation			Urba	n populs	ation	Ru	ral populat	ion	Percent	urban
County	Map refer ence	Land area in square	195	0			Percent	increase				1				<u></u>
	(see p. 24-2)	miles, 1950	Total	Per square mile	1940	1930	1940 to 1950	1930 to 1940	1950	1940	Percent	1950	1940	Percent increase	1950	1940
Covington De Soto Forrest Franklin George	J-7 A-6 K-8 K-4 L-9	416 443 469 568 481	16,036 24,599 45,055 10,929 10,012	38. 5 55. 5 96. 1 19. 2 20. 8	17, 030 28, 663 34, 901 12, 504 8, 704	15, 028 25, 438 30, 115 12, 268 7, 523	-5.8 -7.7 29.1 -12.6 15.0	18.3 4.8 15.9 1.9 15.7	29, 474	21, 026	40. 2	16, 036 24, 599 15, 581 10, 929 10, 012	17, 030 26, 663 13, 875 12, 504 8, 704	$\begin{array}{r} -5.8 \\ -7.7 \\ 12.3 \\ -12.6 \\ 15.0 \end{array}$	65.4	60.2
Greene Grenada Hancock Harrison Old urban definition	K-9	728 447 485 585	8, 215 18, 830 11, 891 84, 073	11. 3 42. 1 24. 5 143. 7	9, 512 19, 052 11, 328 50, 799	10, 644 16, 802 11, 415 44, 143	13.6 1.2 5.0 65.5	-10.6 13.4 -0.8 15.1	7, 388 4, 621 69, 570 66, 170	5,831 4,138 56,008	26.7 11.7 83.8	8, 215 11, 442 7, 270 14, 503 17, 903	9, 512 13, 221 7, 190 		39, 2 38, 9 82, 7 78, 7	30. 6 30. 5 70. 9
Hinds Old urban definition Holmes Humphroys Issaquena	_ <b>r</b> _v	877 764 410 415	142, 164 33, 301 23, 115 4, 966	162. 1 43. 6 56. 4 12, 0	107, 273 39, 710 26, 257 6, 433	85, 118 38, 534 24, 729 5, 734	$32.5 \\ -16.1 \\ -12.0 \\ -22.8$	$26.0 \\ 3.1 \\ 6.2 \\ 12.2$	100, 261 <i>98, 271</i> 3, 198 4, 071	62, 107 5, 440 3, 789	58.2 -41.2 7.4	41, 903 <i>43, 893</i> 30, 103 19, 044 4, 966	45, 166 34, 270 22, 468 6, 433	2.8 12.2 15.2 22.8	70, 5 69, 1 9, 6 17, 6	67.9 13.7 14.4
İtawamba Jackson Jasper Jefferson Jefferson Davis	B-9 M-9 I-8 J-3 J-6	541 744 683 520 414	17, 216 31, 401 18, 912 11, 306 15, 500	31. 8 42. 2 27. 7 21. 7 37. 4	19, 922 20, 601 19, 484 13, 969 15, 869	18, 225 15, 973 18, 634 14, 291 14, 281	$ \begin{array}{c c} -13.6 \\ 52.4 \\ -2.9 \\ -19.1 \\ -2.3 \end{array} $	$\begin{array}{r} 9.3\\29.0\\4.6\\-2.3\\11.1\end{array}$	17,645	8,942	97.3	17, 216 13, 756 18, 912 11, 306 15, 500	19, 922 11, 659 19, 484 13, 969 15, 869	$ \begin{array}{c c} -13.6 \\ 18.0 \\ -2.9 \\ -19.1 \\ -2.3 \end{array} $	56.2	43.4
Jones. Komper. Lafayette Lamar. Lauderdale	J-8 G-9 B-7 K-7 H-9	706 757 606 500 721	57, 235 15, 893 22, 798 13, 225 64, 171	81, 1 21, 0 37, 6 26, 5 89, 0	49, 227 21, 867 21, 257 12, 096 58, 247	41, 492 21, 881 19, 978 12, 848 52, 748	$ \begin{array}{r} 16.3 \\ -27.3 \\ 7.2 \\ 9.3 \\ 10.2 \end{array} $	$ \begin{array}{r} 18.6 \\ -0.1 \\ 6.4 \\ -5.9 \\ 10.4 \end{array} $	28, 617 3, 956 41, 893	23, 205 3, 433 35, 481	23.3 15.2 18.1	28, 618 15, 893 18, 842 13, 225 22, 278	26, 022 21, 867 17, 824 12, 096 22, 766	$ \begin{array}{c c} 10.0 \\ -27.3 \\ 5.7 \\ 9.3 \\ -2.1 \end{array} $	50.0 17.4 05.3	47. 1 10. 1 60. 9
Lawrence Leake Lee Leflore Lincoln	J-5 G-7 B-9 D-5 J-4	433 586 455 - 588 586	12, 639 21, 610 38, 237 51, 813 27, 899	29, 2 36, 9 84, 0 88, 1 47, 6	13, 983 24, 570 38, 838 53, 406 27, 506	12, 471 21, 803 35, 313 53, 506 26, 357	$ \begin{array}{c c} -9.6 \\ -12.0 \\ -1.5 \\ -3.0 \\ 1.4 \end{array} $	12, 112, 710, 0 $-0, 24, 4$	11, 527 18, 061 7, 801	8, 212 14, 767 6, 232	40. 4 22. 3 25. 2	12, 639 21, 610 26, 710 33, 752 20, 098	$13,983 \\ 24,570 \\ 30,626 \\ 38,639 \\ 21,274$	$\begin{array}{c c} -9.6 \\ -12.0 \\ -12.8 \\ -12.6 \\ -5.5 \end{array}$	30. 1 34. 9 28. 0	21, 1 27, 7 22, 7
Lowndes Madison Marion Marshall Monroe	- G-6 K-6 A-7 C-9	508 751 550 693 769	37, 852 33, 860 23, 967 25, 106 36, 543	74.5 45.1 43.6 36.2 47.5	35, 245 37, 504 24, 085 25, 522 37, 648	29, 987 35, 796 19, 923 24, 869 36, 141	$ \begin{array}{r} 7.4 \\ -9.7 \\ -0.5 \\ -1.6 \\ -2.9 \end{array} $	17.5 4.8 20.9 2.6 4.2	17, 172 7, 048 6, 124 3, 276 10, 280	13, 645 6, 011 6, 064 2, 750 8, 473	25, 8 17, 3 1, 0 19, 1 21, 3	20, 680 26, 812 17, 848 21, 830 26, 263	21, 600 31, 493 18, 021 22, 772 29, 175	$\begin{array}{c c} -4.3 \\ -14.9 \\ -1.0 \\ -4.1 \\ -10.0 \end{array}$	45. 4 20, 8 25. 6 13. 0 28, 1	38.7 10.0 25.2 10.8 22.5
Montgomery Neshoba Newton Noxubee Oktibbeha	D-7 G-8 H-8 F-9 E-8	403 568 580 695 454	14, 470 25, 730 22, 681 20, 022 24, 569	35. 9 45. 3 39. 1 28. 8 54. 1	15, 703 27, 882 24, 249 25, 669 22, 151	15,009 26,691 22,910 25,560 19,119	$ \begin{array}{c c} -7.9 \\ -7.7 \\ -6.5 \\ -22.0 \\ 10.9 \end{array} $	4.6 4.5 5.8 0.4 15.9	3, 441 4, 472 2, 912 7, 107	2, 532 3, 711 4, 900	35, 9 20, 5 45, 0	11, 029 21, 258 19, 769 20, 022 17, 462	$13, 171 \\ 24, 171 \\ 24, 249 \\ 25, 669 \\ 17, 251$	$ \begin{array}{c c} -16.3 \\ -12.1 \\ -18.5 \\ -22.0 \\ 1.2 \end{array} $	23. 8 17. 4 12. 8 28. 9	16. i 13. 3 
Panola Pearl River Perry Pike Pontotog		685 828 653 410 501	31, 271 20, 641 9, 108 35, 137 19, 994	45.7 24.9 13.9 85.7 39.9	34, 421 19, 125 9, 292 35, 002 22, 904	28, 648 19, 405 8, 197 32, 201 22, 034	$ \begin{array}{c c} -9.2 \\ 7.9 \\ -2.0 \\ 0.4 \\ -12.7 \end{array} $	$ \begin{array}{r} 20.2 \\ -1.4 \\ 13.4 \\ 8.7 \\ 3.9 \end{array} $	6,707 10,401	5, 129 9, 898		31, 271 13, 934 9, 108 24, 736 19, 994	34, 421 13, 996 9, 292 25, 104 22, 904	$ \begin{array}{c c} -9.2 \\ -0.4 \\ -2.0 \\ -1.5 \\ -12.7 \end{array} $	32, 5 29, 6	26.8 28.3
Prentiss Quitman Rankin Scott Sharkey	A-9 B-5 H-6 H-7 F-4	418 412 800 615 436	19, 810 25, 885 28, 881 21, 681 12, 903	47. 4 62. 8 36. 1 35. 3 29. 6	20, 921 27, 191 27, 934 23, 144 15, 433	19, 265 25, 304 20, 353 20, 914 13, 877	$ \begin{array}{c} -5.3 \\ -4.8 \\ 3.4 \\ -6.3 \\ -16.4 \end{array} $	8.6 7.5 37.2 10.7 11.2	3, 295 2, 874		5. 1	16, 515 25, 885 28, 881 18, 807 12, 903	20, 921 27, 191 27, 934 20, 409 15, 433	$ \begin{array}{c c} -21.1 \\ -4.8 \\ 3.4 \\ -7.8 \\ -16.4 \end{array} $	13.3	11.8
Sim pson Smith Stone Sunflower Tallahatchie	M-8 D-5 C-5	642 448 693	21, 819 16, 740 6, 264 56, 031 30, 486	87, 2 26, 1 14, 0 80, 9 47, 3	22, 024 19, 403 6, 155 61, 007 34, 166	$\begin{array}{c} 20,897\\ 18,405\\ 5,704\\ 66,364\\ 35,568\end{array}$	-13.7 1.8 -8.2	5.4 5,4 7.9 8.1 3.9	 4, 369 2, 629	3, 604	21. 2	21, 819 16, 740 6, 264 51, 662 27, 857	19, 403 6, 155 57, 403 34, 166	$ \begin{array}{c c} -13.7 \\ 1.8 \\ -10.0 \\ -18.5 \end{array} $	7.8	
Tate Tippah Tishomingo Tunica Union	A-8 A-10 A-5 B-8	451 458	$18,011 \\ 17,522 \\ 15,544 \\ 21,664 \\ 20,262$	34.5 47.3 48.0	19, 309 19, 680 16, 974 22, 610 21, 867	17, 671 18, 658 16, 411 21, 233 21, 268	-8.4	6.5	3, 680	3, 602	2.2	18,011 17,522 15,544 21,664 16,582	16, 974 22, 610 18, 265	-9.2		10, 5
Walthall. Warren Washington. Wayne. Webster	E-4 J-9	566 728 827	15, 563 39, 616 70, 504 17, 010 11, 607	38. 6 70. 0 96. 8 20. 6 27. 9	17, 534 39, 595 67, 576 16, 928 14, 160	54, 310 15, 295 12, 128	$ \begin{array}{c c} 4,3 \\ 0,5 \\ -18.0 \end{array} $	10.7	27, 948 34, 672 3, 442	24, 592	14. 3 41. 0	15, 563 11, 668 35, 832 13, 568 11, 607	16, 928	$ \begin{array}{c c} -11.2 \\ -22.9 \\ -16.6 \\ -19.8 \\ -18.0 \end{array} $	70. 5 49, 2 20, 2	36.4
Wilkinson Winston Yalobusha Yazoo	F-8 C-6	606 504	14, 116 22, 231 15, 191 35, 712	20. 9 36. 7 30.1 38. 1	15, 955 22, 751 18, 387 40, 091	13, 957 21, 239 17, 750 37, 262	$ \begin{vmatrix} -11.5 \\ -2.3 \\ -17.4 \\ -10.9 \end{vmatrix} $	1 8.6	5, 282 3, 213 9, 746	3,451 3,340 7,258	-3.8	14, 116 16, 949 11, 978 25, 966	15, 955 19, 300 15, 047 32, 833	$ \begin{array}{c c} -11.6 \\ -12.2 \\ -20.4 \\ -20.9 \end{array} $	23. 8 21. 2	15.2 18.2 18.1

#### Table 6 .- POPULATION OF COUNTIES BY MINOR CIVIL DIVISIONS: 1930 TO 1950

["Unine." designates an unincorporated place. Figures for 1940 and 1930 not available for unincorporated places and places incorporated since April 1, 1940. Minor civil division figures for 1940 and 1930 do not necessarily add to county totals. Boundary changes between 1940 and 1950 given in footnotes; for changes between 1930 and 1940, see reports of the 16th Census (1940), Population, Vol. I, pp. 570-578. Total population of a place located within 2 or more minor civil divisions appears in table 7]

the 16th Census (1940), Popu	ilation, V	'ol. 1, pp	. 570-573.	Total population of a place locat	eu within			ervit divisions appears in cable /j			
County and minor civil division	1950	1940	1930	County and minor civil division	1950	1940	1930	County and minor civil division	1950	1940	1930
Adams County	32, 256	27, 238	23, 564	Calhoun County-Con.	4 100	1.000	4 141	Copiah County-Con.	4,088	4, 511	4 495
Beat 1 1	12,774	8, 549	7,033	Beat 5 Derma town Vardaman town	4, 100 494 686	4, 323 477 626	4,141 456	Beat 2 Beauregard village	231	223 837	4, 495 203 799
Beat 1 1 Natchez city (part) 1 Beat 2	10, 614 1, 062	4,675 1,276	4, 292 752				627	Wesson town	2,219	2,830	3, 126
Beat3	1,470	1,539	1,883 11,642	Carroll County	15,499	20,651	19,765	Beat 4 Beat 5	3,127	4,900	4, 636 10, 675
Beat 4 1 Natchez city (part) 1 Beat 5	14, 016 12, 126	13, 556 10, 621	9,130	Beat 1	1, 227	1,915	1,852 3,524	Beat 5 Crystal Springs city 1 Georgetown town	3,676 327	2,855 415	2, 257 303
Beat 5	2, 934	2, 318	2, 254	Beat 2	2, 761 3, 040	3, 818 3, 961	4,293		1 1	17,030	15,028
Alcorn County	27, 158	26,969	23,653	Beat 3. Beat 4. Carrollton town North Carrollton town Beat 5. Vaiden town	4,218 475 506	5,628 575	5,256 523	Covington County			
Beat 1 2	9, 560	9,275	7, 564	North Carrollton town	506 4,253	469 5, 329	\$94 4, 840	Beat 1, Seminary	- 2,977 - 345	3, 224 <i>291</i>	2, 698 <i>325</i>
Beat 1 ² Corinih city (part) ² Beat 2	6,711 4,280	5,206 4,325	4, <i>343</i> 3,671	Vaiden town	583	601	648	Seminary town Beat 2, Richmond Beat 3, Collins	2,237 3,876	2,482 3,716	2,546 3,087
Beat 3 Rienzi town	3.220	3,462	8,452 500	Chickasaw County	18,951	21, 427	20,835	Callins town Beat 4, Mount Olive	1,293	1.100	935 3, 576
Beat 4 2	7, 595	458	5,886			5,766	5,067	Mount Olive town	- 02/	4,172	818
Bent 4 ²	3,074	2,612 238	1,877 224	Beat 1 Houston town	- 1,664 - 3,103	5,766 1,729	1,477	Beat 5, Oakohay	3, 233	3, 436	3, 121
Bent 5	2, 498	2,718	3,080	Beat 2	-1 0, 100	3, 536 675	579	De Soto County	24, 599	26, 663	25, 438
Amite County	19, 261	21,892	19,712	Houlka town Beat 3	- 5,586 - 2,167	5,953 2,117	2, 235	Beat 1. Olive Branch village	6, 850 584	6,827 441	5, 919 <i>336</i>
Beat 1	4, 912	5,261	4,855	Beat 4	2,618					4,836	4,937 5,710
Tähertu tonn	. 683	665 3, 251	551 3,193	Woodland village	133		219	Beat 3	5,080	5, 183 3, 715	3, 294
Beat 2 Centreville town (part)	1 8/1	131	142 4,899	Choctaw County	- 11,009	13, 548	12, 339	Beat 2 Beat 3 Beat 4 Beat 5 Hernando lown	5,632 1,206	6,102 1,072	5, 578 <i>938</i>
Crosby town (part) Gloster town. Beat 4.	496	521 1,232	354 1,139	The set 1	1.753	2,303		Flernanao town	45,055		30,115
Gloster town	3, 385	4,176	3,755	Beat 2. Mathiston town (part)			2,109			-1	10,996
430366 0	-,	3, 439	3,010	Beat 3 French Camp village	1,800	2,311	2,200	Beat 1 8	19, 288	12,030	10,551
Attala County	26,652	30,227	26,035	French Camp village	162	5 3,07	L 2,82	Haltiesburg cuy (part) Beat 2	5,902	5, 081	
Beat 1, Kosciusko ³	14, 193	13, 725	10,063 571	Beat 4	570	6 3,22	1 2.69	2 Beat 3	15,443	12,786	11, 329 8, 050
Ethel town Kosciusko city 3 Beat 2, Liberty Chapel	6,753	3 4,291	3.237	Beat 5 Ackerman town	1,468	3 1,52	8 1,16	2 Beat 5	2, 215	5 1,964	1,559
Beat 2, Liberty Chapel McCool town	2,713 300	3   3,990	3,017		11,94	4 12, 81	0 12,15	2 Beat 5	2, 207		1
Beat 3, Zilpha Beat 4, Newport		3, 220	2,980	11		8 5,13					
Sallis town 3	220	8 287	<b>S</b> 64	Port Gioson town	2,92 1,62	0 2,74 8 1,43	7   1.48	2    Beat 1	2, 730	0 2,662	2, 229
Beat 5, Center	2, 23			Beat 3	2.03	8 1,43		9 Roxie village	1,07	7 1,354	1,562
Benton County	8,79	3 10,42	9,81		2,00	5 20	6   21	4 Beat 3	1,19	5 1,20	1.378
Beat 1 ⁴	1, 52	1 1,82		Beat o				Meadville town	52	8 [ 2, 27]	1 2, 542
Beat 24 Beat 34	2,33	6 2,79	3   2.32	5 Clarke County				-    Beat 5	1,97		
Beat 3 4 Ashland village Beat 4	32		6 1.31		5,84 1,81	17 1 1 12	1.8	George County	10,01	2 8,70	
Beat 5 Ilickory Flat village	1,60	)9 1,74 5 35	6   1,73	5 Quitman town	3, 92	23 4,2	19 4,1	88    Best 1	4, 51	0 3,36	
				Pachuta town	27	99 7	56 7	Lucedale town           D4         Beat 2           D9         Beat 3           Beat 4         Beat 4           10         Beat 5	1,63	3 1,56	0 1,374
Bolivar County					5,00		03 4,5 57 7	92 Beat 3	1,40	51   1, 27	5 1,545
Beat 1 Gunnison town	46	58 38	6 48	4 Stonewall (uninc.)	1,01 1,8	15	15 1,8 25 3,5	10    Beat 5	1,03	30 1,19	
Beat 2. Benoit town	44	44 40	16 48	8 Beat 5, Maxville	2,7	07 2,1 91 3,3		Greene County	8,21	15 9,51	2 10,644
Beulah town Rosedale city	2.11	97 2,00	8 2,11	7 Clay County	17,7	57 19,0	30 17,9	31 Beat 1, Leakesville Leakesville town		63 2, 41	1 2,009 4 661
Beat 3		78 14,8	51 16,08 26 21		1.6	54 4,3	25	Leakesville town	93	33 1,57	6 1,487
Alligator town Duncan town		14 2 36 4 56 8	19 8: 08 8:	West Point city (part)	2,6	54 2,5	255	State Line town (part)	2	74 <i>30</i> 76 1,90	3,431
Mound Bayou town (part) _ Shelby town	\$,1	48 1,9	56 1,8	West Point city (part)	3,7	78 3,5	398 2,6	Beat 3, Plave Beat 4, Vernal	1,2		05 998 16 2,725
Winstonville village	3	1	- i	Beat 1.         West Point city (part).           14         Beat 2.           15         Beat 3.           16         Beat 4.	2,0	175 2,8	63 2,8 889 2,1	34    Beat 5, Washington			
Beat 4 5	18,6	12 15,5	36 16,6 89 <i>3.2</i>	in Beau o				Grenada County			
Cleveland city 6 Merigold town	6	47 4, 1 182 7	89 3, 2 04 8					—    Beat 1	12,0 7,5	88 5,8	31 4,84
Mound Bayou town (part) Pace town	4	578 128 4		$\begin{array}{c c} 49\\ 69\\ -Lula \ town \ e_{} \end{array}$	3,9	936 4, 1 788	503 1 .	448    Beat 2	1.0	AS 1.5	94   1,59
Beat 5 5. Boyle town 5.	10, 2	799 7	35 12,0 42 6			546 6,	404 4.	837    Beat 3	1.4	64 1.7	$   \begin{array}{c cccccccccccccccccccccccccccccccccc$
Shaw town		892 1,0	69 1,6			113 6,	453 6,	988 Beat 4 449 Beat 5 506 Holcomb village	*' i	29 2	32 22
Calhoun County	18, 5			80 Jonestown town 6	29,	681 26.	427 26,	056	11,8	891 11,3	128 11,41
Beat 1 Big Creek village	3, 6	616 3, 9 147	F 272 1 3	19 Beat 4	16.	539 12,	\$39	295	1.3		1,62
Calhoun City town	1,8	<b>319   1,</b> 1	171 1.0	40 Clarksdate tuy	4,		956 5,	Beat 2		735 982 9	777 70
Pittsboro village Beat 2	4,	547 5,	)41 3,	Copiah County		493 33,	974 31,	614 Beat 3 Beat 4	1,	849 2,2	$\begin{array}{c ccccccccccccccccccccccccccccccccccc$
Beat 2 Bruce town (part) Beat 3	1,	315 4.	005 3;		10.	187 10,		682 Beat 5, Bay St. Louis	4	621 4.	138 3,7 768 6
Bruce town (part)		545	195 -	67 818 Beat 1		170 397 3	180 124 2	614     Beat 3       682     Beat 5, Bay St. Louis       207     Bay St. Louis city       447     Waveland town		793	1001 0
Beat 4	2,	134 5,	182	535    Gallman village 90    Hazlehurst city	1 0,			110/6			

#### MISSISSIPPI

## Table 6 .- POPULATION OF COUNTIES BY MINOR CIVIL DIVISIONS: 1930 TO 1950-Con.

1940

24, 570

4, 526 7, 113 1, 766 2, 797 2, 972 544 7, 162 653

38, 838

53,406

7, 734 9, 225 20, 383 14, 767 8, 278 1, 705 7, 780

418

27,506

10, 718 6, 232 3, 794 3, 625 4, 793 4, 576

35, 245

4, 202 *240* 

37, 504

15, 550 *6, 011* 

4,820

7, 780

233 4, 240 5, 114

24, 085

6,655 *5,318* 3,843 *55* 4,230 3,192 6,165 *2,711* 

25, 522

7, 704 2, 750 4, 723 5, 233 5, 233 4, 480 3, 382 394

1930

21,803

3,831 5,679 998 2,378 2,945 452 6,970 765

35, 313

5,772 319 524

53, 506

8, 613 9, 608 18, 003 11, 123 7, 914 1, 370 9, 368 320

26,357

0, 396 5, 287 3, 165 3, 382 5, 950 4, 458

29,987 3,709

169 13,088 10,743 4,461 3,710 849 5,020 612

35,796 12,008

5, 055 *818* 8, 181

217

4, 510 5, 052

19,923

****** 3, 235 3, 199 2, 445 -----

24,869

7,800 2,271 4,238 5,120 5,055 4,000 3,555 520

County and minor civil division	n 1950	1940	1930	County and minor civil division	1950 I	1940	1930	County and minor civil division	1950	
Harrison County		8 50, 799	44, 143	Jasper County	- 18, 912	19, 484	18,634	Leake County	21,610	24
Beat 1, Biloxi Biloxi city	- 42, 321 - 37, 421	5 19,532 5 17,475		Beat 1, Center	2,452	2, 781	3, 214	Beat 1	2 609	4
Biloxi city D'Iberbille (uninc.) Beat 2. Gulfnort 19	- 1, 429	9		Beat 2, Northeast Beat 3, Northwest	2,632	3,001 2,095	2,657	Carthage town	1 1 005	7
Beat 2, Gulfport 19 Gulfport city 19 Landon-West Gulfport (un-	- 22, 650		18, 547	Louin town Montrose town		485 278	583 512	Beat 3 Beat 4	2 402	2
				I Deal 4. Somenwest	6 270	6,579 1,228	6,176 <i>92</i> 7	Lena town	0.00	
Mississippi City-Handshoro	- 2,708	1	1,846	Bay Springs town Beat 5, Southeast Heidelberg town	5, 443	5,028	4,804	Beat 5 Walnut Grove town	6,303 517	7
(uninc.) Beat 3, Pass Christian ¹⁰	. 3,400 - 5,593		4, 685			615	053	Lee County	1	38.
Pass Christian city 19 Beat 4	0 000	5, 338	3.004	Jefferson County		13,969	14, 291	Beat 1		
Beat 5	1,897 - 588	7 2,026 3 1,144		Beat 1Beat 2	2 408	1,821 3,252	2, 272 3, 276	Datawyn town (part)	4,804 749 299	4,
Hinds County	142, 164	1 107, 273	85, 118	Beat 3 Fayelle town	4,578	5,051	4,680	Guntown town Beat 2	299 4, 210	4,
Beat 1 11	57. 523		-	Beat 4	1 944	907 1,685	848 1,807			16.
Beat 1 ¹¹ Jackson city (part) ¹¹ Beat 2. Bolt m tourn	- 52, 366	3 29.192	23, 768	Beat 5		2, 160	2, 256	Beat 3 ¹¹ Tupelo city (part) ¹³ Boat 4 ¹⁸ Plantersville village. Tupelo city (part) ¹³	10, 921 6, 810	8,
1000010 00016	-1 741		9, 723 441	Jefferson Davis County		15,869	14, 281	Plantersville village	479	0,
Edwards'town	7 035	8 442	441 456 7, 143	Beat 1 Prentiss town	5,190	4,864	4, 186	Verona town	606 589	
Learned town 11 Utica town	1 120	130	134 652	Beat 2	2.154	989 2, 199	655 1,759	Beat 5.	5,639	6.
Beat 4 11				Oakvale village (part)	3 433	19 3, 584	28 3, 258	Nettleton town (part) Shannon town	524 520	- <b>V</b>
Clinton town Jackson city (part) 11	2,210	27, 321 916	19, 692 912	Beat 4	2 373	£77 2,505				
			12,782 547	Beat 5	2, 350	2,717	2, 285 2, 793	Leflore County	51, 813	53,
Beat 5 11 Jackson city (part) 11	26,346	22, 834 14, 409	17, 641 11, 732	Jones County	57, 235	49, 227	41, 492	Beat 1 19 Beat 2 19	6,409 7,791	7, 9.
10/19 10/0/01-1-1-1-1-1-1-1-1-1-1-1-1-1-1-1-1-	401	401	412	Beat 1, Laurel H	29,622	23, 991		Greenwood city 19	23, 934 18, 061	20,
Holmes County	4	39,710	38, 534	Beat 1, Laurel ¹⁴ Laurel city ¹⁴ Beat 2, Northwest	25,038 7,661	20,598 7,197	18,017	Beat 3 ¹⁰ Greenwood city ¹⁰ Beat 4 ¹⁰ Itla Bena town.	6, 785	14, 8,
Beat 1 ¹² Lexington city ¹²	10,058	12,014	10, 173			235 5,907	214		1,725 6,804	1, 7,
Dout Anna and an and an and an	1 7.996	2, <i>930</i> 9,018	2, 590 8, 707	Beat 3, Northeast Sandersville town Beat 4, Southeast	681	562	565	Sidon town	\$61	
Goodman town	. 2,311	2,510 609	2, 480 608			7, 213 14	58	Lincoln County	27,899	27,
West toging	071	402	370	Ellisville city Ovelt town Beat 5, Southwest	3,579 857	14 2,607 467	2,127 376	Beat 1 Brookhaven city	13, 344	10,
Beat 3. Ebenezer village ¹² Pickens town	5, 089 <i>95</i>	6, 452	6, 750			4, 919		Beat 2	7, <i>801</i> 3, 304	6, 3,
Beat 4	638 2,693	688 3, 340	635 3,319	Kemper County	15, 893	21, 867	21, 881	Beat 3. Beat 4.	2, 919 4, 490	3, 4,
Beat 5	1 ·	8,886	9, 585	Beat 1, Scooba	3,029	5,900	6,462	Beat 5	3, 842	<b>4</b> ,
Cruger town Tchula town	494 927	450	409 907	Scoobatown Beat 2, Oak Grove		606 2,992	923 2,707	Lowndes County	37, 852	35,
Humphreys County			· ·	Beat 3, MOSCOW 15	3,073	3,980 4,769	4,138	Beat 1	4,107	4,
		26, 257	24,729	Beat 5, De Kalb ¹⁵ De Kalb town	3, 889 <i>955</i>	4, 226	4, 628 3, 946	Caledonia village Beat 2 ²⁰	252 21.013	16,
Beat 1 Belzoni city	9,348	10,708 3,789	9,223			860	888	Columbus city 20 Beat 3	17, 172 5, 738	13, i
Isola town	4,071	4,474	2,735 4,588	Lafayette County Beat 1 ¹⁶	10 7/7	21, 257	19,978	Beat 4	3.224	5, 1 3, 1
Beat 3 Silver City town	450 3, 413	449 3, 791	<i>519</i> 4,132	Oxford city ¹⁶ Beat 2	\$.956	8, 403 <i>3, 483</i>	6,711 \$,890	Crawford town Beat 5	374 3,770	4,
Deal 4	<i>\$81</i> 1,611	<i>390</i> 2,197	<i>561</i> 2, 218	Deal a	9 050	1,802 3,703	1,872 4,707	Artesia town	694	1
Beat 5 Louise town	4,743 479	5,087 456	4, 568 514	Beat 4 Taylor village	2,871 125	3,448	3, 178 168	Madison County	33, 860	37, 1
Issaquena County	4,966	6,433	5,734	Beat 5 10	2,786	3, 901	3, 510	Beat 1 ²¹ Canton city ²¹ Mill Town-Maris Town	15, 091 7, 048	15, 8
Beat 1	610			Lamar County		12, 096	12, 848	Mill Town-Maris Town		6,0
Beat 2 Beat 3	431	707 608	714 590	Beat 1 Purvis town	3,172 1,270	2,911 1,000	2,630	(uninc.) Beat 2, Vernon	1,796 4,163	4,8
	780 1,043	911 1, 515	535 1,351	Beat 2	2,911	2,580	881 3, 498	Flora town Beat 3, Livingston ²¹ Madison village ²¹ Ridgeland village ²¹ Beat 4, Sharon	<i>655</i> 6, 733	7,7
Beat 5		2, 692	2, 544	Beat 3	1,241	1, 485 836	2, 374 792	Madison village ²¹ Ridgeland village ²¹	540 526	
Itawamba County	17,216	19,922	18, 225	Beat 3 Beat 5 Sumrall town	2, 491 3, 410	2, 403 3, 366 <i>819</i>	1.886	Beat 4, Sharon Beat 5, Camden	3, 691 4, 182	4, 2
Beat 1 Beat 2 Mantachie village Beat 3 Beat 4	3,624	4,296	3, 869	Sumrati town	868	819	4,042 1,364	Marion County		
Mantachie village	178	4,774 238	3, 869 4, 719 188	Lauderdale County	64,171	58, 247	52, 748	Boot 1 22	23,967 6,068	24,0
Beat 4	1,074	3, 451 9, 380	3,034 2,280	Beat 1. Meridian city Beat 2. Beat 3. Beat 4.	50, 691   41, 893	42, 486 35. 481	38, 278 31, 954	Beat 9 22	3, £49 4, 057	6,6 <i>3,5</i> 3,8
Beat 5 Fulton town	4,814 1,343	5,021 1,154	2, 280 4, 323 <i>927</i>	Beat 3	2,418	35, 481 3, 394 4 670	3, 157 4, 009 3, 242 4, 062	Columbia city (part) 2 Beat 3 Beat 4 Beat 5 Columbia city (part) 2 Columbia city (part) 2	368 L	
Jackson County		20,601	15,973	Beat 4 Beat 5	2,949	4,679 3,067	3, 242	Beat 4	3, 985 3, 166	$\frac{4,2}{3,1}$
Beat 1	2 014		[]	Lawrence County		4, 621	- 11 II	Beat 5 22 Columbia city (nart) 22	6, 691 \$, 507	6, 1 2, 7
Beat 1 Beat 2 13	2, 214 8, 474	1,838 5,897	1,444	Beat 1 17	12,639	13,983		Marshall County		
Beat 2 13 East side (uninc.) Krole (uninc.) Moss Point city 13 Pascagoula city 13 Beat 4, Southwest Ocean Springs town Beat 6	1,215			Beat 1 ¹⁷	1,382	3, 845 802	2, 797 606	Track 1		25,5
Beat 3 13	3,782 12,609	5,042 7 052	2,453 5,024	Beat 3	1,803	2, 213 2, 725 2, 547	1,929	Holly Springs city Beat 2. Beat 3. Bybalia taum	5, 276	7,7 2,7 4,7 5,2
Beat 4, Southwest	10,805	7,052 5,900 3,785 1,881	4, <i>339</i> 3,304	Newhebron village	2,140	2, 547 298	2, 544 2, 603 <i>306</i>	Beat 3	5, 198	5,2
Ocean Springs town	3,058	1,881	3,304	Beat 5 Oakvale village (part)	2,494	2,653	2, 598	Beat 4	1 002	1 1
10 HARRISON Parts of best B	2,335	2,029	1,853	Beat 3 Beat 4 Newhebron village Beat 5 Oakvale village (park) Silver Creek town	275	278	206 341	Beat 5 Potts Camp town	3, 157	8, 8 3
11 HINDS.—Part of beat 1 ann	exed to h	beat 4 sin	port city in ce 1940 and	a 1941 and 1942. Part of Pass Chr 1 parts of beats 1. 4. and 5 anneyed	istian cit	y reverte	d to beat	3 in 1947.	4011	
13 JACKSON, —Part of Lexingto	n city re inexed to	overted to Moss P	beat 1 in	1949. Ebenezer village incorporat	ed in 194	5.	11949. L	earned town returned in 1940 as a	village.	
¹⁴ KEMPER.—Part of beat 1 anne	exed to I	aurel cit	y in 1946.	a 1910. I are or bear 5 annexed to	Pascagou	ila city ir	1943.	(4) The device of the transport of the transport of the second br>second second br>second second br>second second br>second second br>second second s second second sec	an ta	
16 LAFAYETTE, -Part of beat a	annexe	d to beat	1 in 1948 a	nd part of beat 1 annexed to Oxfo	rd citv in	1950		and the second		
18 LEE.—East Tupelo town an	ad Tupe	lo city co	nsolidated	n in 1946. and incorporated as Tunelo elter	in 1044	nd na-1-	of here -			
20 LOWNDES.—Part of beat 2 a	art of be innexed	at 1 to be to Colum	at 2; part bus city i	of beat 2 to beat 3; parts of beat 5 n 1947.	to beat 3	and 4 in	or peats 3 1942; and	Beat 5 Potts Camp town	946. n 1946	
²² MARION.—Part of beat 1 a	nnexed t	to Cantor	1 city in 19	41. Madison village incorporated	l in 1944.	Parts o	beat 3 an	inexed to Ridgeland willows in 104	and 1022	2
			Sitti ma	they in 1800 and 1846, respectively	, and par	t of Colu	mbia city	reverted to beat 5 in 1949.	ang 1845	14

#### Table 6 .-- POPULATION OF COUNTIES BY MINOR CIVIL DIVISIONS: 1930 TO 1950-Con.

Monroe County at 1 ²³	36, 543 10, 151 4, 990 419 3, 337	37, 648 10, 316	36, 141	Perry County	9, 108	9,292	8, 197	Simpson County-Con.			
Smithaille town ³³ ant 2 Galtman village ant 4. Aberdeen city Prairie village	1.990						0, 101	Beat 2	4,231	4,052	3,557
Smithaille town ³³ ant 2 Galtman village ant 4. Aberdeen city Prairie village	4, 990 419 8, 337		9, 894	Beat 1	1,117	1, 531	1,342	Magee town (part)	880 5,556	641 5,661	479 5,957
ant 2 ant 3 Gaitman village at 4 Aberdeen city Prairie village	8,337	8, 727 402	3, 214 401	Beat 2. Beat 3.	1,908 2,858	$1,656 \\ 3,070$	1,297 2,454	Beat 3 Braxion village	206	220	228
Gattman village nat 4 Aberdeen city Prairie village	8,993	4, 121 4, 300	3, 668 4, 256	Richton town Beat 4	2,858 1,158 2,121	<i>956</i> 1,891	950 1,578	D'Lo town	516 14 <b>3</b>	400 229	514 162
Aberdeen city Prairie village	150	186	158	Beat 5	1,104	1,144	1, 526	Beat 4Beat 5	2,067 1,647	2,286 1,897	1, 956 2, 164
Prairie village	12, 783 5, 290	$11,804 \\ 4,746$	11, 663 <i>3, 925</i>	Pike County	35, 137	35,002	32, 201				
Netileion town (part)	654	168	155	•	······	3, 719	3,462	Smith County	16,740	19,403	18, 405
	6, 279 <i>680</i>	7, 107 527	6, 660 515	Beat 1 Beat 2	9.737	9,228	6, 933	Beat 1	4, 317	5, 212 644	5, 108
Montgomery County	14.470	15, 703	15,009	Bear Town (uninc.) McComb city (part) ²⁶ 2	2.002			Raleigh town Sylvarena village ²⁸	580 112		
	·			Magnolia city	1,884	2, 125	1,660 2,563	Beat 2 Taylorsville town	4,532	4,985 955	4,614 <i>805</i>
eat 1, Winona	6,825	6,014 2,532	5, 991 2, 607	Beat 3Beat 4	15,963	15,458	15,541	Beat 3	3,899	4, 549 561	4, 532
Winona city eat 2, Duck Hill	<i>3, 441</i> 2, 298	2, 809	2, 733	McComb city (part) 28 Summit town	9,761 1,558	9,898 1,254	10,057 1,157	Mize town	2,027	2.369	2,066
Duck Hill town	1,641	537 2, 140	553 2, 147	Beat 5	. 3,753	3.974	3, 702 750	Beat 4 Beat 5	1,965	2, 288	2, 085
eat 4, Kilmichael 24	2,566	2,964	2, 782 577	Osyka town	724	769	750	Stone County	6, 264	6,155	5,704
Kilmichael town	\$11	241	205	Pontotoc County	19,994	22, 904	22,034	Beat 1	2,894	2,713	2, 557
eat 5, Poplar Creek	1, 140	1,776	1, 856	Beat 1	2,711	3, 229	3, 184	Wiggins town	1,486	1,141	1,074
Neshoba County	25,730	27,882	26, 691	Ecru town	- 494	601 401	560 417	Beat 2 29 Beat 3 29	1,298	1,147	998
icat 1, Philadelphia	11, 123	10, 930	9, 307	Sherman town (part) Beat 2	3 560	1 3 011	1 3.788	Beat 4 Beat 5	_ 305	273 1,284	332
Philadelphia city	4,472	10, 930 <i>3</i> , 711	2, 560 3, 360	Beat 3 Randolph village	4,289	5, 284 239	4,612				66, 364
leat 2, North Bend	3, 263	3, 111	3.673	Toccopola town	262	552	288	Sunflower County			
Seat 4. Dixon and Waldo	. 5,428	6, 667 138	6, 730 <i>130</i>	Beat 4 Pontotoc city	1.596	1,832	6,279 2,018	Beat 1	. 6,174	6,466	7,543
Union town (part)		3, 292	3, 621	Beat 5		4,055	4,171	Inverness town Beat 2	7.885	9,052	9,610
Newton County			22, 910	Prentiss County	_ 19,810	20, 921	19, 265	Moorhead town	1,749	1,504	530
-		-	-	Beat 1 27	7,131	6, 340	5, 567	Moorhead lown. Sunflower town (part) Beat 3 ⁴⁰ Indianola city ¹⁰ Bent 4	11,205	10,941	
Beat 1. Decatur town	- 4,218 1,225	778	3, 796 654	Booneville town 27	3,295	1,895		Indianola city 30	4,369 11,131	13,112	14,501
3eat 2	3,670	4,497	3, 823 748	Beat 2Beat 3	4.18	5 4,504	4,418			262	
Union town (pari) Beat 3	- 701	4,751	4,176	Baldwyn town (part)	818	3 669	605	Beat 5	19,63	21,436	23 083
Beat 8 Union town (part)	- 739 - 6,931	623	827	Beat 4 Beat 5		3,624		Drew town Rome town	1,001	1,579	250
Beat 4. Newton town	2,912	1,800	2.011	1		5 27, 191	25, 304				3 1,181
Beat 5 Chunky village	- 3,592 258		4,428	Quitman County					30, 48	6 34, 166	3 35,568
Hickory town	614			Beat 1 Sledge town	6, 51 88	3   316	3 587		4 . 00	6 2.218	3 1,719
Noxubee County	20,02	2 25,669	25,560	Beat 2	3,02			Li Enid milane		4 IZ.	1 171
••••••		_		Beat 3 Marks town	2,20	9 1,81	8 1,258	Beat 2 31	2.62	9 2,10	0 2,014
Beat 1 Beat 2	1,66	2 2,516	5 2,677	Beat 4	- 2,99		6 4,260 4 5,510	Deat 2	4,00	1 4,95	
Beat 3 Macon city	5,48 2,24	2 6,274	5,776	() (Stornder tornt (Date)	29	6 26	5 22	Beat 4.	9,00	8 24	7
Beat 4	[ 4,00	1 6.368	3 7,230	Lamoert town	1,02	3 1,01		Beat 5			
Shuanalaktano	1 71	4 74 6 5,00	8 810 9 <b>4,</b> 590		28,88	1 27,93	4 20,35	Tailaniler town	95	9 66	5 878
Beat 5. Brooksville town	81	9 76.	4 870	Beat 1	5,90	5,84	1 5,23	2   Webb town	68		
Oktibbeha County	1	9 22, 15	1 19,11	Потеров ріПале			8 27		18,01	1 19,30	9 17,67
				•    Beat 2	1.82	37   1,18	69	2 Post 1	2, 92	27 3,40	15 2,97 18 3,06
Beat 1 Starkville city		7 4,90	0 L 3.61.	Beat 8	8,30	30   3,37	6 4,02	8 Beat 2 9 Arkabulla village	2,6	זי <i>ר</i> ו אין	20
Beat 2 Beat 3	2,47	78 2,77 39 3,21	1 2,36 9 2,69	Beat 4 Pelahatchie town		37 95	18 1,59 19 3,00	w Doot 2	and Opt	47 3,8f	12 3,65
Maben town (part) Beat 4	2, 50	54	1 57	7    Beat b			1 ·	Coldwater town	5.8	87 5,87	75 5,50
Sturgis town	40	02 48	5 47	Scott County				- Senatooia town		$\begin{array}{c ccccccccccccccccccccccccccccccccccc$	
Beat 5	3, 0	92 3,64	7 3, 57		7,5	23 7,4 74 2,7	30 6,32	Beat 5			
Panola County	31, 27	71   34, 42	28,64	8 Forest town Beat 2	2.5	32   3.0	01   2, 7	Tippah County	17,5		
Bent 1	5, 3	93 6, 84	18 7,49		í <i>S</i>	45 4 31 5,1	57 57 52 5,0	TTT-7-mul doum		81 5.	16
Como town	71	03 81	19 80	1 Beat 3	1.6	64 9	54   8	De Bost 2	2.3	83 2,0.	11 1,4
Beat 2 Crenshaw town	4,4 7	40 . 61	23 57			58 3,6 37 3,8 30 4		Beat 3	3,2	uni 8.3	06 3,5 44 5
Beat 3. Courtland village Crowder town (part) Pope village	6,7 2	75 8.8	57 4,10 87 8	6 Beat 5 6 Beat 5 7 Sebastopol town		30 4	05 5	Blue Mountain town	1,9	10   2, 4	75 2,3
Crowder town (part)	ĩ	90 i 1	91 11 48 1	7 Commenter	12,9	03 15,4		Beat 5	1,9	98 2,8	
Pope village Beat 4		46 2 36 4,7 52 11,0 68 1,8 18 2,0	48 54 3,9	Boot 1	1 8			33 Tishomingo County	15,5		
Beat 5 Batesville town	11.2	52 11,0	08 8,4 15 1,0	Beat 2	"?	741 1,6 390 4	91 4	19	4,2	292 4,3	84 4,0 64 1.4
Sardis town	2,4	13 2,0	22 1,2	Beat 3 Rolling Fork town	2.	531 3, 1	01 2,9		2,8	527 1,6 527 3,3 525 4 525 4 525 4 525 4	64 1,4 30 2,9
Pearl River County				05 Rolling Fork town	1,9	30 4,2	83 3,7	65 Durnenille tourn		525 4 881 2.1	49 2,0
						030 4, 2 901 294 5, 9	95 - 1 29 5,6	67 Beat 3	2,	567 3.0	)14 2, 9 194
Beat 1 25 Poplarville town	3, 7 1, 8 1, 9	723 3,4 352 1,6	70 4,0 64 1,4	Beat 5	1			Paden village		895	423
	1,	231 1,4	891 1.8	67 Gimmson County	21,		128 7,5		3,	915 4.4	483 090 4, 594
Beat 3 23	10.	154 2, 1 322 8, 7	30 7,5	07 75 Beat 1	8,	868 0	580	185 Relmont town		158	194
Picayune city (part)	6, 6	689 5,1 211 3,2	267 4,6 267 3,0	75 Beat 1 98 Magee town (part) 66 Mendenhall town	1,	539   1,: 145		485 Betmont town 919 Dennis village 156 Golden village	!	206 1	540
Beat 3 23 Beat 4 28 Picayune city (part) Beat 5 28 Picayune city (part)	ə,: 	18		Weathersoy village			· · · · · · · · · · · · · · · · · · ·	~ ~ ~			
23 MONROE Parts of be	at 1 ann	exed to A	mory city	in 1945 and 1948. Smithville toy eld. beat 1; part of beat 4 to beat 5 ar	AU LEVULU			1940: part of beat 5 to Picayune	city in 19	41; and I	part of bea
24 MONTGOMERYBeat	4 return	ed in 1940 part of h	eat 5 to	beat 1; part of beat 4 to beat 5 ar	nd part o	i deat 5 t	0 1086 4 1	* to rol have as a second			
to beat 3 in 1942.			on in her	t 4 only.							
to beat 3 in 1942. ²⁶ PIKEMcComb city ²⁷ PRENTISSPart of be	or returne at 1 ann	u 111 1940 exed to E	as in bea	town in 1949.				and the states of the			
28 SMITH,-Sylvarena vi	lage inco	rporated	in 1943.	t 4 only. town in 1949. a city in 1947. eston city in 1948. as a village.							
²⁰ STONE.—Part of beat ³⁰ SUNFLOWER.—Part of	beat 3 a	nnexed to	Indianol	a city in 1947.							
11 TALLAHATCHIEPar	of beat	2 annexed	i to Charl is a town	28 KOH CILY HI 1910.	2						
³³ TISHOMINGO.—Tishor	ningo to	wn return	ied in 1940	as a village.							

ł

#### MISSISSIPPI an an an

#### Table 6.-POPULATION OF COUNTIES BY MINOR CIVIL DIVISIONS: 1930 TO 1950-Con.

County and minor civil division	1950	1940	1930	County and minor civil division	1950	1940	1930	County and minor civil division	1950	1940	1930
Tunica County	21, 664	22, 610	21, 233	Washington County	70, 504	67, 576	54, 310	Wilkinson County—Con. Beat 3	3,952	4,022	4,230
Beat 1 Beat 2 <i>Tunica town</i> Beat 3 Beat 4	3, 459 6, 030 1, <i>354</i> 4, 106 3, 273	3, 836 6, 096 1, <i>822</i> 3, 990 3, 485	3, 733 5, 600 1, 045 3, 393 3, 972	Beat 1 Beat 2 Beat 3 ³⁵ Greenville city ³⁵ Beat 4 ³⁵	3,895	5, 293 3, 708 28, 079 20, 892 18, 552	6, 102 2, 868 19, 889 14, 807 16, 458	Centreville town (part) Beat 4 Beat 5 Crosby town (part)	1, 684 845 2, 168 <i>656</i>	1,032 1,044 3,043 968	1, 203 848 2, 281 361
Beat 5 Union County	4, 796	5, 203 21, 867	4, 535	Arcola town (part) ³⁵ Leland city. Beat 5 ³⁵	191 1.736	3,700 11,854	2, 426 8, 993	Winston County	22, 231	22,751	21, 239
Beat 1	2,502	2, 793 4, 803	2,732 4,853	Arcola town (part) ³⁵ Hollandale city ³⁵	222	1,606	1,211	Beat 1, Louisville ³⁷ Louisville city ³⁷ Beat 2, Southeast Beat 3, Webster	8, 672 5, £8£ 4, 506 2, 378	7, 584 <i>3, 451</i> 5, 056 2, 647	0,710 <i>3,019</i> 4,460 3,038
Myrile town Beat 3 New Albany city Beat 4	9.228	349 9,102 3,602 3,313	318 8,417 8,187 3,431	Wayne County Beat 1. State Line town (part)	3.070	16, 928 3, 131 £34	15, 295 3, 274	Beat 4, Northwest Beat 5, Plattsburg Noxapater town	8, 105 8, 570 <i>615</i>	3, 800 3, 814 <i>569</i>	3, 512 3, 513 520
Blue Springs village Sherman town (part) Beat 5	125 86	188 48 1, 856	171 47 1,835	Beat 2 ³⁰ Waynesboro town ³⁶ Beat 3	5,956 5,442 1,969	284 4, 547 1, 445 2, 153	<i>199</i> 4, 068 <i>1, 120</i> 1, 829	Yalobusha County	15, 191 3, 235	18, 387 3, 679	17,750
Walthall County	15, 563 2, 485	17, 534	13,871	Beat 4 Beat 5	3.500	4, 015 3, 082	3, 291 2, 833	Coffeeville town	739 3,057 1,399	481 3,597 1,458	466 3,054 1,750
Beat 1 Beat 2 Tylerlown lown Beat 3	4, 686 1. <i>331</i>	2,980 5,152 1, <i>376</i> 3,372	2,438 3,708 1,102 3,070	Webster County		14, 160 4, 273	12, 128 3, 365	Water Valley city (part) Beat 3 Water Valley city (part) Beat 4	4,064 1,814 3,136	4,505 1,882 3,907	4,169 1,999 3,624
Beat 4Beat 5	2.331	2, 828 3, 196	2, 264 2, 391	Eupora town Walthall village Beat 2	1,338 149 1,475	1, <i>377</i> 142 2,131	1,092 124 2,090	Oakland town Tillatoba village Bent 5	551 127 1,699	516 140 2,639	428 173 2,031
Warren County Beat 1 ³⁴	<b>39, 616</b> 7, 710	39, 595 9, 194	35,785 6,907	Beat 3 Beat 4 Maben town (part)	1,818 2,741 1/8	2,408 3,132 <i>134</i>	2, 013 2, 686 <i>181</i>	Yazoo County	35,712	40,091	37, 262
Vicksburg city (part) 84 Beat 2	450 8, 810 8, 810	8, 956 8, 956	8, 350 8, <i>350</i>	Mathiston town (part) Bent 5 Maniee village	498 1,745 <i>189</i>	484 2, 216 <i>2</i> 41	. 403 1,974 219	Beat 1 Bentonia town Satartia village	5, 757 496 105	7, 408 440 152	7,030 189
Beat 3. Vicksburg city (part). Beat 4.	9, 170 7, 720	8, 696 8, 696 6, 808	8, 532 8, 532 6, 061	Wilkinson County		15,955	13, 957	Beat 2 Beat 3 ²⁸ Yazoo City ³⁸	9,746	7,008 16,062 7, <i>258</i>	6, 185 14, 023 5, 579
Vicksburg city (part) Beat 5 ³⁴ Vicksburg city (part) ³⁴	6,200	6,808 5,941	6,061 5,935	Beat 1 Woodville town Beat 2	1.609	5, 130 <i>1, 433</i> 2, 716	3, 987 <i>1, 113</i> 2, 611	Beat 4. <i>Eden village</i> Beat 5	5, 104 306 2, 925	6, 328 292 3, 285	6, 445 233 3, 579

³⁴ WARKEN,—Part of beats 1 and 5 annexed to Vicksburg city in 1946.
 ³⁵ WASHINGTON,—Parts of beat 3 annexed to Greenville city in 1941, 1946, and 1948. Arcola town returned in 1940 as in beat 4 only. Hollandale city returned in 1940 as a town.
 ³⁶ WAYNE,—Part of beat 2 annexed to Wayneeboro town in 1947.
 ³⁷ WINSTON.—Part of beat 1 of beat 1 on the second of the second of beat 1 on the second of the second o

#### Table 7.-POPULATION OF ALL INCORPORATED PLACES AND OF UNINCORPORATED PLACES OF 1,000 OR MORE: 1950 AND 1940

["Unine." designates an unincorporated place. Figures for 1940 not available for unincorporated places and places and places incorporated since April 1, 1940. Specific unincorporated places inside urbanized areas are not separately identified and therefore not listed in this table. For 1980 population of incorporated places, see table 6]

					······						
City, town, village, or un- incorporated place	County	1950	1940	City, town, village, or un- incorporated place	County	1950	1940	City, town, village, or un- incorporated place	County	1950	1940
Aberdeen Ackerman Alligator Amory Anguilla	Monroe Choctaw Bolivar Monroe Sharkey	5, 290 1, 463 214 4, 990 601	4, 746 1, 528 206 3, 727 493	Bruce. Bude. Burnsyille. Byhalia. Caledonia.	Calhoun Franklin Tishomingo Marshall Lowndes	1, 719 1, 195 525 581 252	1, 385 1, 207 449 543 240	Dennis Derma D'Iberville (uninc.) D'Lo Doddsville	Tishomingo Calhoun Harrison Simpson Sunflower	158 494 1, 429 510 201	194 477 400 262
Arcola Arkabutla Artesia Ashland Baldwyn	Washington Tate Lowndes Benton {Lee Prentiss	413 207 594 328 } 1,567	444 200 521 354 1, 279	Calhoun City Canton Carrollton Carthage Cary	Calhoun Madison Carroll Leake Sharkey	1, 319 7, 048 475 1, 925 390	1, 171 6, 011 575 1, 766 491	Drew. Duck Hill Duncan Durant East Side (uninc.)	Sunflower Montgomery Bolivar Holmes Jackson	1, 681 537 436 2, 311 1, 215	1, 579 537 410 2, 510
Bassfield Batesville Bay St. Louis	Jefferson Da- vis, Panola Hancock	320 2, 463 4, 621	277 1, 815 4, 138	Centreville Charleston Chunky Clarksdale	Amite Wilkinson Tallahatchie Newton Coahoma	2, 025 2, 629 258 16, 539	1, 163 2, 100 228 12, 168	Ebenezer Ecru Eden Edwards Ellisville	Holmes Pontotoc Yazoo Hinds Jones	95 494 306 1,002 3,579	601 292 1, 110 2, 607
Bay Springs Bear Town (uninc.) Beauregard Belmont Belzoni	Jasper Pike Copiah Tishomingo Humphreys	1, 302 2, 002 231 814 4, 071	1,228 223 594 3,789	Cleveland Clinton Coffeeville Coldwater Collins	Bolivar Hinds Yalobusha Tate Covington	6, 747 2, 255 739 949 1, 293	4, 189 916 481 690 1, 100	Enid Enterprise Ethel Eupora Fayette	Tallahatchie Clarke Attala Webster Jefferson	94 691 723 1, 338 1, 498	121 757 828 1,377 907
Benoit. Bentonia. Beulah. Big Creek. Biloxi.	Boliyar Yazoo Boliyar Calhoun Harrison	444 496 342 147 87, 425	406 440 847 147 17, 475	Columbia Columbus Como Corinth Courtland	Marion Lowndes Panola Alcorn Panola	6, 124 17, 172 703 9, 785 275	6,064 13,645 819 7,818 237	Flora Florence Forest French Camp Friars Point	Madison Rankin Scott Choctaw Ooahoma	655 313 2, 874 162 916	509 368 2,735 172 940
Blodgett Blue Mountain Blue Springs Bolton Booneville	Jones Tippah Union Hinds Prentiss	5 875 125 741 3, 295	14 544 183 627 1, 893	Crawford Crenshaw Crosby Crowder	Lowndes Panola A mite Wilkinson (Panola Quitman	374 740 } 1,152 } 476	380 623 1, 489 454	Fulton Gallman Gattman Georgetown Glendora	Itawamba Copiah Monroe Copiah Tallahatohie	1, 343 170 150 327 178	1, 154 180 186 415 247
Boyle Brandon Braxton Brookbayen Brooksville	Boliyar Rankin Simpson Lincoln Noxubee	799 1, 827 206 7, 801 819	742 1, 184 220 6, 232 764	Cruger Crystal Springs Decatur De Kalb	Holmes Copiah Newton	494 3,676 1,225 953	450 2, 855 773 866	Gloster Golden Goodman Greenville Greenwood	Amite Tishomingo Holmes Washington Leflore	1, 467 200 878 29, 936 18, 061	1,232 340 609 20,892 14,767

## Table 7.—POPULATION OF ALL INCORPORATED PLACES AND OF UNINCORPORATED PLACES OF 1,000 OR MORE: 1950 AND 1940—Con.

									· ·		
City, town, village, or unincorporated place	County	1950	1940	City, town, village, or unincorporated place	County	1950	1940	City, town, village, or unincorporated place	County	-1950	1940
Grenada	Grenada	7,388	5, 831	Mississippi City-Hands-	Harrison	3, 400		Satartia	Yazoo Kemper	105 734	152 606
Gulfport Gunnison	Harrison	22,659	15, 195		Smith	430	561	Scooba Scooba Sebastopol Seminary Senatobia	Scott	830	403
Gunnison.	Bolivar	453 299	396 349	Monticello	Lawrence	1.382	802	Seminary	Covington	345	291
Guntown Hattiesburg	Forrest	29, 474	21, 026	Mize Monticello Montrose Moorhead	Jasper	222	278	Senatobia	Tate	2, 108	1, 757
				Moorhead	Sunflower	1,740	1, 504	Shannon	Lee	520	615
Hazlehurst	Copiah Jasper	3, 397 863	3, 124 615	Morton Moss Point Mound Bayou	Scott	1,664	934	Shaw	( Bolivar	1, 892 2, 148	1,669 1,956
Heidelberg	Claiborne	255	206	Moss Point	Jackson	3,782	3,042 806	Shelby	Bolivar		
Hermanville	De Soto	1,206	1,072	Mound Bayou	Bolivar Covington	1, 828 827	775	Sherman	Union	386	449
Hickory	Newton	614	724	Mount Olive	Union	331	349	Ohuhuto	Clarke	782	756
Hickory Flat	Benton	345	352	Natchez	Adams	22,740	15, 296	Shubuta. Shuqualak. Sidon Silver City Silver Creek	Noxubee	714	743
Holcomb. Hollandale	Grenada	229 2,346	$232 \\ 1,606$		(Lee	1,204	861	Sidon	Leflore Humphreys	$\frac{361}{381}$	418 390
Hollandale	Washington Marshall	3,276	2,750	New Albany	Monroe Union	3,680	3,602	Silver Creek	Lawrence	275	278
Holly Springs Houlka	Chickasaw	.545	675	Newhebron		303	298		Calhoun	134	182
Transfer	Chickasaw	1,664	1,729		4	2,912	1,800	Slate Springs	Quitman	383	316
Houston Indianola	Sunflower	4,369	3,604	Newton North Carrollton	Carroll	506	469	Sledge Smithville Soso Starkville	Monroe	419	402
In verness	Sunflower	1,010	677 449	Noxapater Oakland	Winston	615	569 516	Soso	Jones Oktibbeha	$171 \\ 7,107$	235 4,900
Indianola In verness Isola Itta Bena	Humphreys Leflore	450	1,795			551	1	Starkyme	1		,
		· '		Oakvale	Lawrence	} 136	170	State Line	Greene	} 492	542
Tuka	Tishomingo Hinds	1, 527	$1,664 \\ 62,107$	1		3,058	1,881	Stewart	Wayne Montgomery	311	241
JBCKSON JONESTOWN	Coahoma	98, 271 741	706	Ocean Springs	Chickasaw	2, 167	2.117	Stewart	Olarke Oktibbeha	1,015 402	485
Jackson Jonestown Kilmichael	Montgomery	511	556	Okolona Olive Branch Osyka	De Soto	534	441 769	Sturgis	1	-104	
Kosciusko	Attala	6, 753	4, 291	Osyka	Pike	724	1 1	Summit Sumner Sumrall Sunflower Sylvarena	Pike	1, 558	1, 254
Kossuth	Alcorn	242	238	Ovett	Jones	357	467	Sumner	Lamar	550 853	662 819
Kossuth Kreole (uninc.) Lake	Jackson	1,106	437	Oxford	Lafavatte	3,956 422	3,433 426	Sunflower	Sunflower	639	630
Lake	Quitman	845 1,023	1,016	Pace Pachuta Paden	Clarke	273	313	Sylvarena	Smith	112	
Lambert Landon-West Gulfport	Harrison	1,853		Paden	Tishomingo	158	194	Tavior	Lafayette	125	164
(unine.).		1 1	19 - L	Pascagoula	Jackson	10,805	5, 900	Taylor Taylorsville Tchula Terry Tillatoba	. 8mith	1,116 927	955
Laurel	Jones	25, 038	20, 598	Pass Christian Pelahatchie	Harrison	3, 383 867	3, 338 938	Tehula	Holmes Hinds	497	401
Leakesville Learned Leland	Greene	893	834 130	Pelahatchie	Rankin Forrest		1	Tillatoba	Hinds Yalobusha	127	140
Learned	Hinds. Washington	4,736	3,700	Petal (uninc.) Philadelphia	Neshoba	4,472	3, 711	Tishomingo		335	423
Lena	Leake	353	344	11	1	6,707	5,129	Beegemele	Pontotoc	262	332
Lorington	Holmes	3, 198	2,930	Picayune Pickens	Holmes	638	688	Tunica Tupelo Tutwiler	- Tunica	1,354 11,527	1,322
Liberty.	Amite	683	665	Pinola	Simpson Calhoun	143 246	229 276	Tupelo	Tallahatchie	939	8, 212 665
Lexington Liberty Long Beach Louin Louise	Harrison Jasper	2, 703	1,495 485	Pickens Pinola Pittsboro Plantersville	Lee	479			1	1, 331	1, 376
Louise	Humphreys	479	456			1, 596	1,832	Tyler town	(Neshoba	1 7 550	1, 543
		E 000	3,451	Pontotoc Pope Poplarville Port Gibson Potts Camp	Pontotoc	246	248	Union	-ONewton	824	818
Louisville Lucedale	George	5, 282 1, 631	1, 204	Poplarville	Pearl River	1.852	1,664 2,748	Utica Vaiden	Hinds Carroll	583	601
Lula	Coahoma	488	503	Port Gibson	Claiborne Marshall	2,920	394	11	1	686	626
Lumberton Lyon	Lamar Coahoma	1, 803 386	1,485	11	1	1 I		Vardaman	Lee	589	526
· j 04		1		Prairie Propins	Monroe Jefferson Davi	654 s 1,212	168	Verona Vicksburg Vicksburg Walnut Walnut Grove	Warren	27,948	24,460
Maben	Oktibbeha Webster	- 616	675	Prentiss Purvis	Lamar	1,270	1,000	Walnut	Tippah	481 517	516 653
McComb	Pike	10,401	9, 898	Quitman Raleigh	Clarke			11			1
McCool Macon	Attala	305	373 2, 261					Walthall Water Valley	Webster Yalobusha	149 3,213	142 3,340
	1		2,201	Randolph	Pontotoe	243		Water Valley	Hancock	793	768
Madison	- Madison		1. 221	Raymond	Hinds Perry	1,158	936	Waveland Waynesboro Weathersby	Wayne	3,442	
Magee Magnolia	Simpson Pike	1,984	2,125	Raymond Richton Ridgeland	Madison	- 520	3 233	11	. 1	1	1
Magnolia. Mantachie Mantee	Itawamba	_ 178	238 241	Rienzi	AICOTII	1 .		Webb Weir Wesson	Tallahatchie.	. 680 570	606 552
Mantee				Ripley Rolling Fork	Tippsh	- 2,383	3 2,011	Weir	Choctaw Copiah	1,235	837
Marks	Quitman	2, 209	1,818	Rolling Fork	Sunflower	1,220	1,320	West	Holmes	354	402
Mathiston	- {Choctaw	- ]} 584	549	Rome Rosedale Roxie	Bolivar	2, 197	7 2,063	West Point	Clay	6,432	4 - Star - S
Meadville	Franklin	524	510	Roxie	Franklin	- 521	385	Wiggins	Stone	1, 436	1,141
Mendenhall	_ Simpson	1, 539	1, 282	Ruleville			1,378	Winona Winstonville Woodland	Montgomery. Bolivar	3,441	2, 532 169
Meridian	_ Lauderdale		35, 481	Sallis	Attala	222	3 287 468	Winstonville	Chickasaw	183	193
Merigold Mill Town-Maris Town	Bolivar	. 682	704	Ruleville Sallis Saltillo Sandersville	Jones	- 68	1 562	Woodville	Winsou	1,609	1,433
Mill Town-Maris Town (uninc.),	n Madison	1,796		Sardis	Panola			Yazoo City	Yazoo	- 0, (40	000,0
(			1								

## MISSISSIPPI

21

## Table 8.—POPULATION OF CITIES OF 5,000 OR MORE, BY WARDS: 1950

[Other cities of more than 5,000 (Biloxi, Clarksdale, Cleveland, Greenwood, Gulfport, Kosciusko, Louisville, and Pascagoula) have no wards]

City and ward	Popula- tion	City and ward	Popula- tion	City and ward	Popula- tion	City and ward	Popula- tion
Aberdeen	5, 290	Grenada	7, 388	Jackson-Con.		Natchez	22,740
		1	0.484	Ward 33	1, 104	Ward 1	2, 411
Ward 1	627	Ward 1	2,471 1,710	Ward 34	1, 194	Ward 2	8, 959
Ward 2	1,206	Ward 2 Ward 3	2,072	Ward 35	1, 335	Ward 3	2. 573
Ward 3 Ward 4	1,507 1,066	Ward 4	1, 135	Ward 36	1,068	Ward 4	3, 22
Ward 5	1,000		1, 100	Ward 37	1,003	Ward 5	3, 03/
11 OLU 0		Hattiesburg	29, 474	Ward 38	1,144	Ward 6	1,64
Brookhaven	7, 801			Ward 39 Ward 40	1,902 2,645	1. 目前に 普通	
		Ward 1	11,815	Ward 41	2, 040	Picayune	6,70
Ward 1	1,866	Ward 2	7,015	Ward 41 Ward 42	1,302		
Ward 2.	2, 142	Ward 3	4,085	11 GLU 34	1,004	Ward 1	1,76
Ward 8	2, 392	Ward 4	6, 559	Ward 43	7, 291	Ward 2	1,86
Ward 4	1,401		00 07*	Ward 44	i, 913	Ward 3 Ward 4	2,10
Canton	<b>7</b> 0/0	Jackson	98, 271	Ward 45	1,467	Wald 4	
Canton	7,048	Ward 1	2, 231	Ward 46	1,102	Starkville	7,10
Ward 1	945	Ward 2	2, 201	Ward 47	2, 214	Contra the second secon	
Ward 2	1.614	Ward 3	569	Ward 48	1,822	Ward 1	1,72
Ward 3	3, 047	Ward 4	702	Ward 49	2, 292	Ward 2.	1.04
Ward 4	1, 442	Ward 5	6, 216	Ward 50	1, 699	ward 3	2,95
		Word 8	1,278	<ul> <li>The second /li></ul>	a tab	Ward 4	] 1,37
Columbia	6, 124	Ward 7	4, 310	Laurel	25,038		1
Ward 1	1,846	Ward 8	1, 139			Tupelo	11,52
Ward 2	689	Ward 9	1, 381	Ward 1	2, 926	Ward I	\$, 33
Ward 3	1, 391	Ward 10	1,032	Ward 2	1, 177	Ward 2	1,18
Ward 4	2, 198	Ward 11	1.450	Ward 3 Ward 4	1,505	Ward 3	1,65
		Ward 12	1,480	Ward 5	1, 815 1, 429	Ward 4	3,04
Columbus	17, 172	Ward 13	1,480	Ward 6	1, 429	Ward 5	1,02
Ward 1	1, 552	Ward 14	464	Ward 7	2,096	Ward 6	1,27
Ward 2	1,088	Ward 15	678	Ward 8.	2,954		07.04
Ward 3	5, 278	Ward 16	1, 301	Ward 9	6,716	Vicksburg	27,94
Ward 4	7, 110	Ward 17	1, 263	Ward 10	3, 221	Ward 1	5,78
Ward 5	1, 303	Ward 18	555			Ward 2	3, 02
Ward 6	841	Ward 19	863			Ward 3	4,01
Corinth.	0 70*	Ward 20	1, 719	McComb	10,401	Ward 4	5,15
	9,785	Ward 21	847	Ward 1	3, 185	Ward 5 Cedar Grove ward	7,72
Ward 1	558	Ward 22	2, 342	Ward 2	2, 733	Jonestown ward	1,79
Ward 2	3,002	Ward 23	5, 552	Ward 3	4, 483	Jonestown ward	
Ward 3	3, 344	Ward 24	1,550			West Point	6,43
Ward 4	1,377	Ward 25	3, 426	N.C			
Ward 5	1, 504	Ward 26	4, 587	Meridian	41,893	Ward 1 Ward 2	1,94
Greenville	29, 936			Ward 1	3, 152	Word 2	2, 33
		Ward 27	1, 798	Ward 2	5, 636	Ward 3 Ward 4	1,44
Ward 1	1,745	Ward 28	3, 208	Ward 3	7,647	17 44 U T	1 1 1
Ward 2 Ward 3	14, 941 3, 027	Ward 29 Ward 30	3, 620	Ward 4	8, 093	Yazoo City	9,74
Word 4	8,684	Ward 31	1,306 2,394	Ward 5	5,411		man and a second
Ward 4. Balance of city	1,539	Ward 32	2, 394 2, 525	Ward 6 Ward 7	6,638	Ward 1 Ward 2	2,97
	1,008	,, at u 02	4,020	17 aru /	5, 316	YY 2ra 2	I 0,7

### Table 9.—POPULATION OF URBANIZED AREAS: 1950

· · ·	Ar	a,			Population	Агеа Р	opulation
The area	JACKSON URB	ANIZED	AREA		100, 261	The urbanized area includes the following parts of minor civil divisions: Hinds County (part)	100 801
Jackson city Outside city			22 g E	 	98, 271	Beat 1 (part)	52, 36( 52, 36( 52, 36(
	n far e an an tha Tha an tha an tha Tha an tha an tha		n da da Alexandria Alexandria		1. 4034 1. 1. 1. 1. 1. 1. 1. 1. 1. 1. 1. 1. 1. 1	Jackson alty (part) Beat 5 (part) Jackson city (part)	100, 26 52, 36 52, 36 30, 06 29, 57 17, 83 16, 32

#### JACKSON URBANIZED AREA MAP

The Jackson Urbanized Area, for which statistics are shown in table 9, is depicted in the following map. The shaded areas, in combination, comprise the urbanized area. To assist in locating the exact external boundaries of the area, each boundary feature (street segment, political boundary, or other) has been assigned a number. The boundary segments thus numbered are shown on the map and the features to which they apply are presented in the following key.

#### KEY TO NUMBERED BOUNDARY SEGMENTS

Main urbanized part: (1) Corporate limits of Jackson, (2) Arbor Hills Dr., (3) Crestwood St., (4) Greenwood Ave., (5)

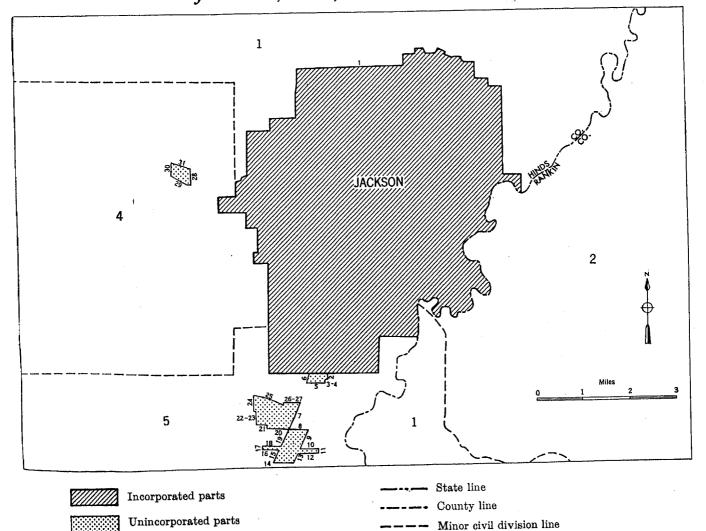
Numbered boundary segments

12

extension of Grand View Circle and Grand View Circle, (6) Terry Rd.

Terry Rd.
Outlying urbanized parts: (7) Terry Rd., (8) Daniel Loop
Blvd., (9) high tension power line, (10) Mason Blvd., (11) Afton
St., (12) Creston St., (13) high tension power line, (14) Savannah
St. (McClure Rd.), (15) Terry Rd. (U. S. Hwy. 51), (16) South
Sunset Dr., (17) Sunset Circle, (18) North Sunset Dr., (19)
Terry Rd. (U. S. Hwy. 51), (20) Dona Ave. (Woodland Ave.),
(21) Cooper Rd., (22) Whitten Rd., (23) Woody Dr., (24) Whitten
Rd., (25) Hardy Creek, (26) Reno St., (27) Santa Clair St., (28)
Bibb St. and Bibb St. extension, (29) A. & Y. R. R., (30) extension of Fitzhough Rd. and Fitzhough Rd., (31) Clinton Rd.
(Capitol St.).

## JACKSON, MISS., URBANIZED AREA

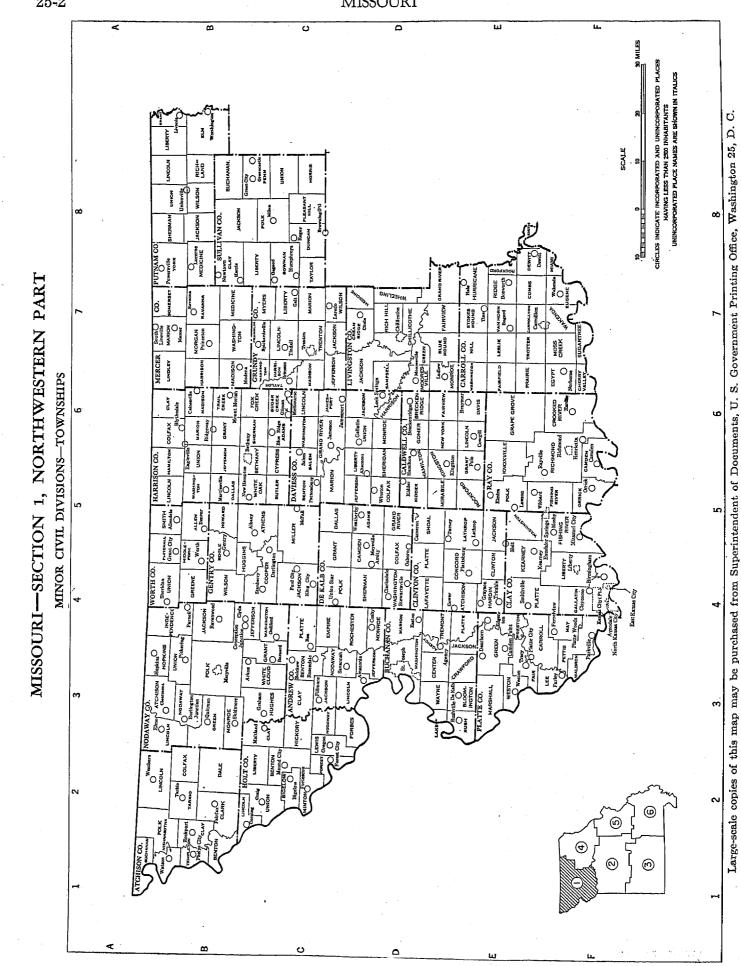


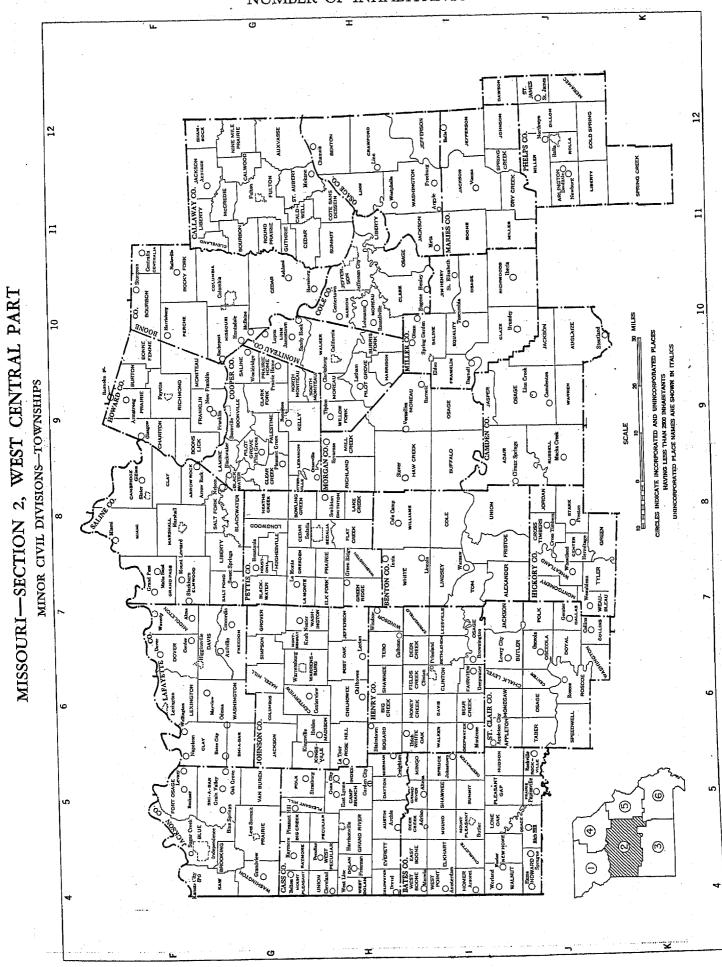
# Missouri

### LIST OF TABLES

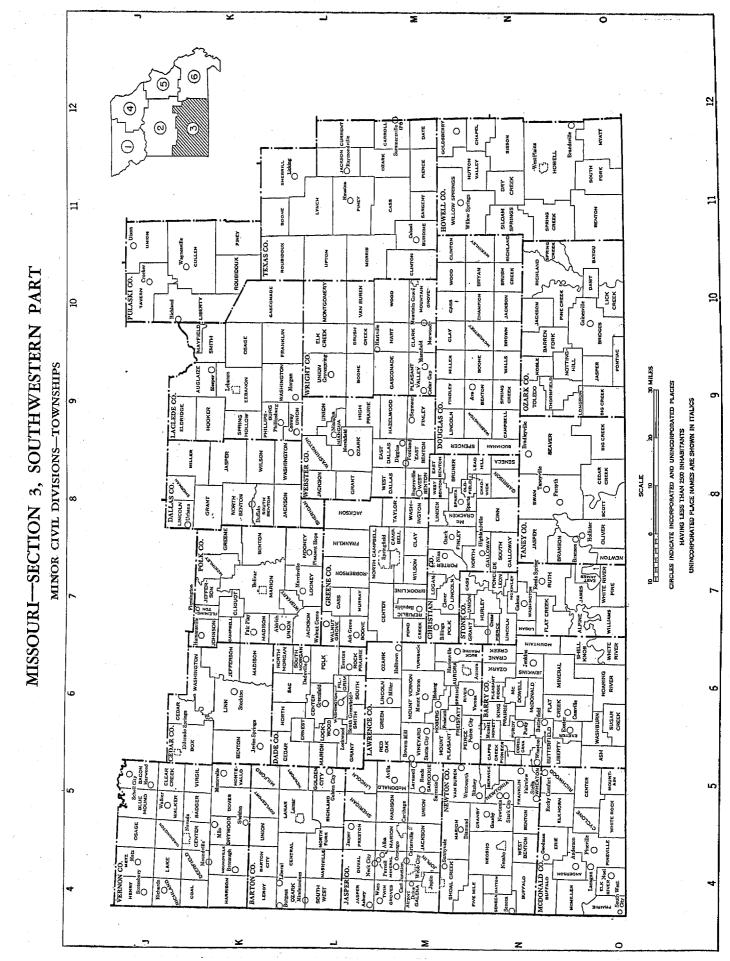
#### [Page numbers listed here omit the State prefix number which appears as part of the page number for each page. The prefix for this State is 25]

Table
1Population of Missouri, urban and rural: 1810 to 1950
2.—Population in groups of places according to size: 1950
3.—Population in groups of places according to size: 1900 to 1950
4.—Population of cities of 10,000 or more from earliest census to 1950
5.—Area and population of counties, urban and rural: 1930 to 1950
6.—Population of counties by minor civil divisions: 1930 to 1950
7.—Population of all incorporated places and of unincorporated places of 1,000 or more: 1950 and 1940.
8.—Population of cities of 5,000 or more, by wards: 1950
9.—Population of urbanized areas: 1950
25-1

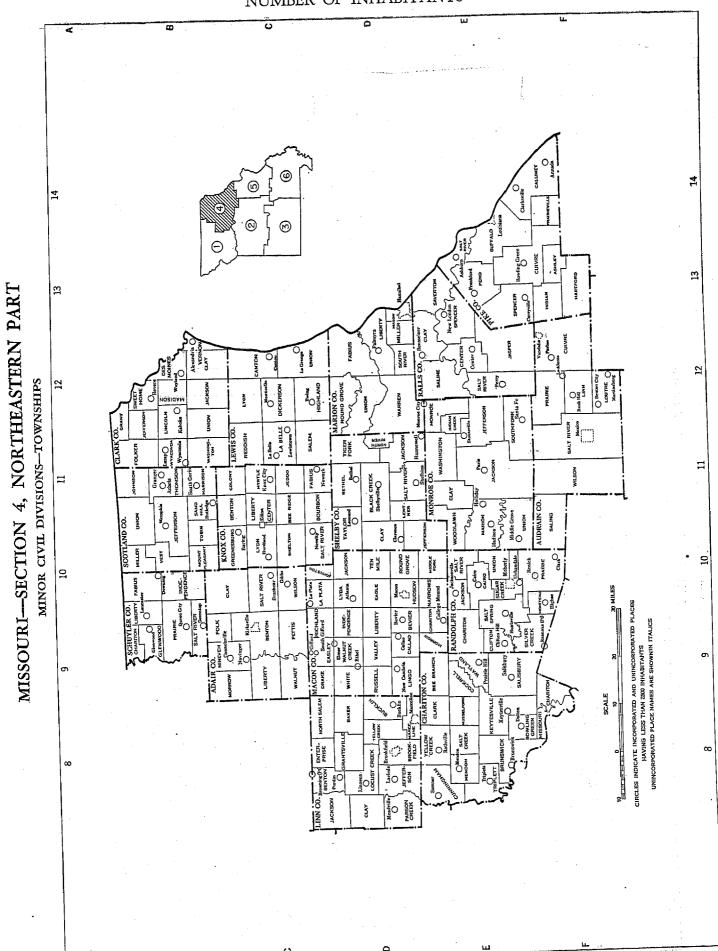




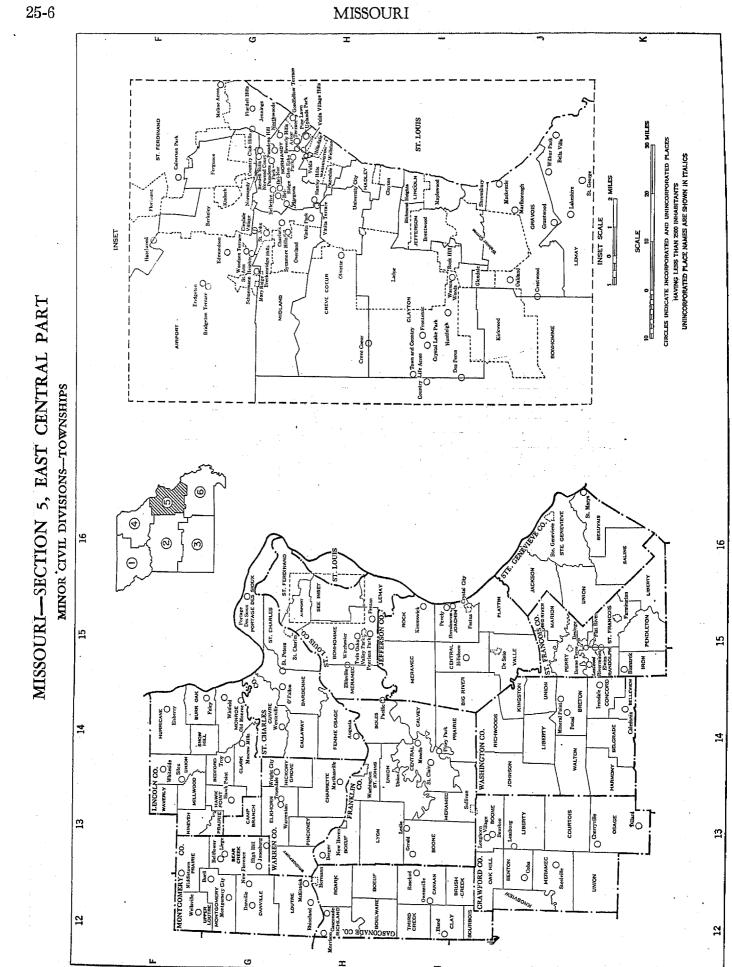
25-3



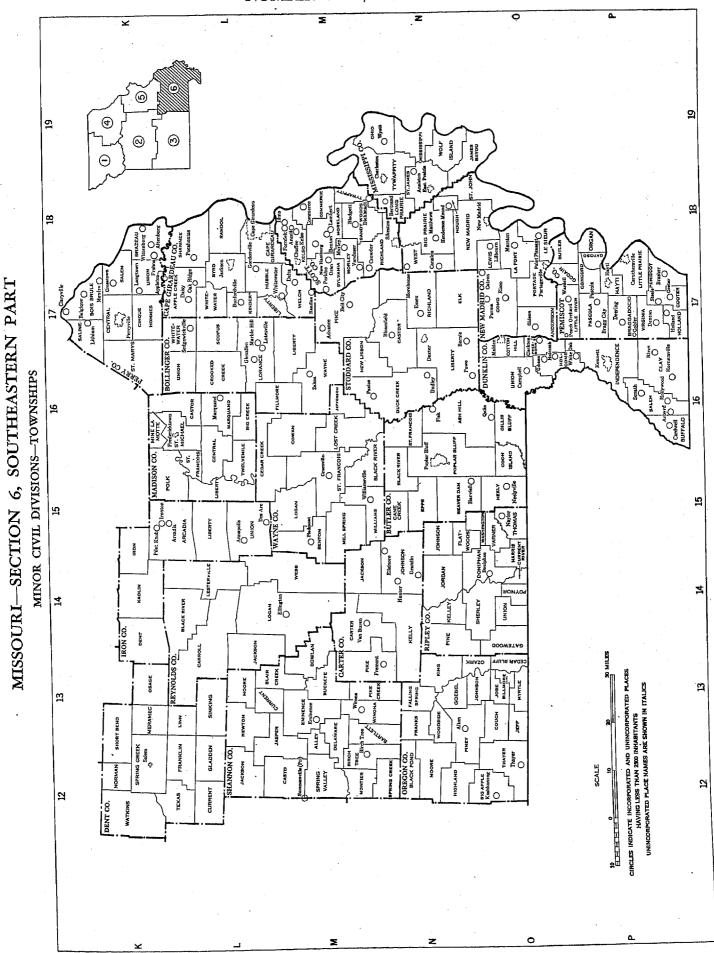
MISSOURI



25-5



## MISSOURI



25-7

#### Table 1.-POPULATION OF MISSOURI, URBAN AND RURAL: 1810 TO 1950

[For description of new and old urban definitions, see text. Minus sign (-) denotes decrease. Percent not shown where base is less than 100]

		The State			Urban	territory		F	lural territor	У	Percent	of total
Census date	Population	Increase of ceding of	ver pre- census	Number of urban	Population	Increase ceding	over pre- census	Population	Increase ceding	over pre- census	Urban	Rural
		Number	Percent	places 1	_	Number	Percent	•	Number	Percent		
New urban definition, 1950 (Apr. 1).	3, 954, 653	16 <b>9, 9</b> 89	4. 5	108	2 2, 432, 715	********		1, 521, 938			61. 5	38.5
Old urban definition: 1960 (Apr. 1)	3 784 664	169, 989 155, 297 225, 312 110, 720 186, 670	4. 5 4. 3 6. 6 3. 4 6. 0	108 87 72 63 61	2, 290, 149 1, 960, 696 1, 859, 119 1, 586, 903 1, 393, 705	329, 453 101, 577 272, 216 193, 198 265, 601	16. 8 5. 5 17. 2 13. 9 23. 5	1, 664, 504 1, 823, 968 1, 770, 248 1, 817, 152 1, 899, 630		8.7 3.0 2.6 4.3 4.0	57. 9 51. 8 51. 2 46. 6 42. 3	42, 1 48, 2 48, 8 53, 4 87, 7
1900 (June 1) 1890 (June 1) 1880 (June 1) 1870 (June 1) 1870 (June 1)	2, 679, 185 2, 168, 380	427, 480 510, 805 447, 085 539, 283 499, 968	16, 0 23, 6 26, 0 45, 6 73, 3	50 44 26 19 11	1, 128, 104 856, 966 545, 993 429, 578 203, 487	271, 138 310, 973 116, 415 226, 091 122, 929	81. 6 57. 0 27. 1 111. 1 152. 6	1, 978, 561 1, 822, 219 1, 622, 387 1, 291, 717 978, 525	156, 342 199, 832 330, 670 313, 192 377, 039	8.6 12.3 25.6 32.0 62.7	36. 3 32. 0 25. 2 25. 0 17. 2	63.2 68.0 74.1 75.0 82.1
1850 (June 1) 1840 (June 1) 1830 (June 1) 1820 (Aug. 7) 1820 (Aug. 6)	000 700	298, 342 243, 247 73, 869 46, 803	77, 8 173, 2 110, 9 236, 6	2 1 1	80, 558 16, 469 4, 977	64, 089 11, 492 4, 977	389, 1 230. 9	601, 486, 367, 233 135, 478 66, 586 19, 783	234, 253 231, 755 68, 892 46, 803	63. 8 171, 1 103. 5 236. 6	11. 8 4. 3 3. 5	88. 95. 100.4 100.4

According to the new urban definition, the urban population comprises persons residing in urban territory but not necessarily in an urban place, which is defined as an incorporated place of 2,500 or more, or an unincorporated place of 2,500 or more located outside an urbanized area. Under the old definition, incorporated places of 2,500 or more and places urban under special rule are classified as urban places. There were no places urban under special rule in Missouri,
 Includes 142,500 persons in urban territory outside of urban places.
 Population of the Territory of Missouri; all this population was in territory now comprising the present State.
 Population of that part of Louisiana Territory constituting present State of Missouri.

#### Table 2.-POPULATION IN GROUPS OF PLACES ACCORDING TO SIZE: 1950

Type of area and size of place	Number of places	Population	Percent of total popula- tion	Percent of total	Type of area and size of place	Number of places	Population	Percent of total popula- tion	Percent of total
The State		3,954,653	100.0		Urban, total-Con. Outside urbanized areas	78	551, 548	13, 9	22,7
Urban, total	(1)	2,432,715	61,5	100.0	Places of 25,000 to 50,000	3	95, 784	2.4	3, 9
Within urbanized areas		1,881,167	47.6	77,3	Places of 10,000 to 25,000 Places of 5,000 to 10,000 Places of 2,500 to 5,000	11	160, 482	4.1	6.6
Central cities, total	4	1,458,737	36.9	60.0	Places of 5,000 to 10,000	22	149,319	3, 8 3, 7	6.1 6.0
Central cities, total Cities of 500.000 to 1,000,000	ī	856,796	21, 7	35.2	1 14005 01 2,000 10 0,000	42	145, 963	0.1	0.0
		480'000		18.8	Rural, total		1,521,938	38.5	100.0
Cities of 100,000 to 250,000 Cities of 50,000 to 100,000 Cities under 50,000									
Cities of 50,000 to 100,000	2	145, 319	3.7	-6.0	Places under 2,500.           Places of 2,000 to 2,500.           Places of 1,500 to 2,000.           Places of 1,000 to 1,600.           Places under 1,000.           Other rural territory.	700	356, 586	9. 0	23.4
Cities under 60,000					Places of 2,000 to 2,500	16	35, 930	0. 9	2.4
Urban fringes, total Incorporated places of 2,500 or more		422, 430	10, 7	17.4	Places of 1,500 to 2,000	43	73, 849	1. 9	4.9
Incorporated places of 2.500 or more	96	279,864	7.1	17.4 11.5	Places of 1,000 to 1,000	50	59, 800 187, 007	1.5 4.7	3.9 12.3
Incorporated places of 25,000 to 50,000	20	76,855	1, 9	3.2	Ather rural territory	091	1, 105, 352	29.5	76.6
Incorporated places of 10,000 to 25,000	8	124, 947	3.2	5.1	o their rurar berrioury		1, 100, 002	20, 0	
Incorporated places of 5,000 to 10,000	6	39, 936	1.0	1.6					
Incorporated places of 2,500 to 5,000	10	38,126	1.0	1.6	Urbanized areas, total	. 4	1,881,167	47.6	100.0
Incorporated places under 2,500	48	43, 656	1.1	1.8	· · · · · · · · · · · · · · · · · · ·				
Incorporated places of 2,000 to 2,500 Incorporated places of 1,500 to 2,000	3	7,024	0.2	0.3	Areas of 1,000,000 or more	1	1, 204, 368	30. 5	64.0
Incorporated places of 1,000 to 1,500	8	13, 453 9, 184	0,3	0.6 0.4	Areas of 500,000 to 1,000,000	1	519, 980	13. 1	27.6
Incorporated places under 1,000	20	13, 995	0.2	0.4	Areas of 1,000,000 or more Areas of 500,000 to 1,000,000 Areas of 250,000 to 500,000 Areas of 100,000 to 250,000 Areas of 100,000 to 250,000				
Unincorporated territory		98, 910	2.5	4.1	Areas of 50,000 to 100,000	2	150,819	•4, 0	8.3
-		-,				-	100,010	1	

¹ There were 108 places of 2,500 or more.

#### Table 3.—POPULATION IN GROUPS OF PLACES ACCORDING TO SIZE: 1900 TO 1950

	1	950	ļ	]	ļ	[	
Subject and class of place	New urban definition	Old urban definition	1940	1930	1920	1910	1900
NUMBER OF PLACES							
Urban territory	156	108	87	72	63	61	50
Places of 2,500 or more Places of 500,000 to 1,000,000 Places of 250,000 to 500,000 Places of 100,000 to 250,000	. 1	108 1 1	87 1 1	72 1 1	63 [~] 1 1	61 1	50
Places of 50,000 to 100,000 Places of 25,000 to 50,000 Places of 10,000 to 25,000 Places of 5,000 to 10,000 Places of 5,000 to 10,000 Places of 2,500 to 5,000	2 5 19 28 52	$     \begin{array}{c}       2 \\       5 \\       19 \\       28 \\       52     \end{array} $	$2 \\ 2 \\ 16 \\ 24 \\ 41$	2 2 10 21 35	1 2 8 16 34	1 2 5 16 35	11
laces under 2,500 Rural territory	48	746	706	701	644	605	50/
laces of 1,000 to 2,500 Jaces under 1,000	109	126 620	113 593	116 585	116 528	· 104 501	
Bunulative summary:           Places of 500,000 or more.           Places of 250,000 or more.           Places of 100,000 or more.           Places of 525,000 or more.           Places of 125,000 or more.           Places of 15,000 or more.           Places of 16,000 or more.           Places of 16,000 or more.           Places of 16,000 or more.           Places of 25,000 or more.           Places of 25,000 or more.	1 2 2 4 9 28 56	1 2 4 9 28 56 108	1 2 4 6 22 46 87	1 2 4 6 16 37 72	1 2 3 5 13 29 63	1 1 2 3 5 10 26 61	24 50
POPULATION Urban territory	2, 432, 715	2, 290, 149	1, 960, 696	1,859,119	1, 586, 903	1, 393, 705	1, 128, 10-
laces of 2,500 or more. Places of 500,000 to 1,000,000. Places of 250,000 to 600,000 Places of 120,000 to 250,000	2, 290, 149 856, 796 456, 622	2, 290, 149 856, 796 456, 622	1, 960, 696 816, 048 399, 178	1, 859, 119 821, 960 399, 746	1, 586, 903 772, 897 324, 410	1, 393, 705 687, 029	1, 128, 10 575, 23
Places of 50,000 to 100,000 Places of 25,000 to 50,000 Places of 50,000 to 25,000 Places of 5,000 to 10,000 Places of 5,000 to 10,000	145,819 172,639 285,429 189,255	145, 319 172, 639 285, 429 189, 255 184, 089	136, 949 70, 167 244, 275 155, 927 138, 152	138, 462 59, 263 165, 060 151, 136 123, 492	77, 939 69, 533 110, 146 109, 337 122, 641	248, 381 77, 403 67, 274 70, 753 115, 826 127, 039	266, 73 26, 02 51, 27 120, 29 88, 54
Other urban territory Rural territory	1, 521, 938	1, 664, 504	1,823,968	1,770,248	1, 817, 152	1,899,630	1, 978, 56
laces of 1,000 to 2,500 laces under 1,000 ther rural territory	169, 579 187, 007 1, 165, 352	196, 158 201, 002 1, 267, 344	178, 384 202, 827 1, 442, 757	178, 685 203, 301 1, 388, 262	184, 461 205, 250 1, 427, 441	166, 983 192, 469 1, 540, 178	153, 76 155, 58 1, 669, 20
Cumulative Aummary: Places of 500,000 or more. Places of 250,000 or more. Places of 100,000 or more. Places of 50,000 or more. Places of 26,000 or more. Places of 10,000 or more. Places of 50,000 or more. Places of 5,000 or more. Places of 5,000 or more. Places of 2,000 or more.	856, 790 1, 313, 418 1, 313, 418 1, 458, 737 1, 631, 376 1, 916, 805 2, 106, 060 2, 290, 149	856, 796 1, 313, 418 1, 313, 418 1, 458, 737 1, 631, 876 1, 916, 805 2, 106, 060 2, 200, 149	$\begin{array}{c} 816,048\\ 1,216,226\\ 1,215,226\\ 1,352,175\\ 1,422,342\\ 1,660,617\\ 1,822,544\\ 1,900,696\end{array}$	821, 960 1, 221, 706 1, 221, 706 1, 360, 168 1, 419, 431 1, 584, 491 1, 735, 627 1, 859, 119	$\begin{array}{c} 772,897\\ 1,097,307\\ 1,097,307\\ 1,175,246\\ 1,244,779\\ 1,354,925\\ 1,464,202\\ 1,586,903 \end{array}$	$\begin{array}{c} 687,029\\ 687,029\\ 935,410\\ 1,012,813\\ 1,080,087\\ 1,150,840\\ 1,266,666\\ 1,393,705 \end{array}$	575, 238 575, 238 841, 969 841, 969 867, 992 919, 270 1, 039, 561 1, 128, 104
PERCENT OF TOTAL POPULATION Urban territory	61.5	57,9	51.8	51,2	46,6	42, 3	36. 1
laces of 2,500 or more. Places of 500,000 to 1,000,000 Places of 250,000 to 500,000 Places of 100,000 to 250,000 Places of 100,000 to 250,000		57.9 21.7 11.5	51. 8 21. 6 10. 5	51. 2 22. 6 11. 0	40, 6 22, 7 9, 5	42, 3 20, 9	36. 18.
Places of 25,000 to 50,000	4.4 7.2	3.7 4.4 7.2	3. 6 1. 9 6. 5	3, 8 1, 6 4, 5	2.3 2.0 3.2	7.5 2.4 2.0 2.1	8. 0. 1. 3.
Places of 5,000 to 10,000 Places of 2,500 to 5,000 Other urban territory	4.8 4.7 3.6	4.8 4.7	4, 1 3, 7	4,2 3,4	3.2 3.6	3,5 3,9	3. 2.
Rural territory	38, 5	42.1	48,2	48.8	53.4	57.7	63.
laces of 1,000 to 2,500 laces under 1,000 Dther rural territory	$\begin{array}{c} 4.3\\ 4.7\\ 29.5\end{array}$	5, 0 5, 1 32, 0	4.7 5.4 38.1	4.9 5.6 38.3	5,4 6,0 41,9	5. 1 5. 8 46. 8	4. 5. 53.
Camulative summary: Places of 500,000 or more Places of 250,000 or more Places of 100,000 or more Places of 20,000 or more Places of 20,000 or more Places of 10,000 or more Places of 2,000 or more Places of 2,000 or more Places of 2,000 or more	33, 2 33, 2 36, 9 41, 3	$\begin{array}{c} 21.\ 7\\ 33.\ 2\\ 36.\ 9\\ 41.\ 8\\ 48.\ 5\\ 53.\ 3\\ 57.\ 9\end{array}$	$\begin{array}{c} 21. \ 6\\ 32. \ 1\\ 35. \ 7\\ 37. \ 6\\ 44. \ 0\\ 48. \ 2\\ 51. \ 8\end{array}$	$\begin{array}{c} 22.\ 0\\ 33.\ 7\\ 37.\ 5\\ 39.\ 1\\ 43.\ 7\\ 47.\ 8\\ 51.\ 2\end{array}$	22. 7 32. 2 34. 5 36. 6 39. 8 43. 0 46. 6	20. 9 20. 9 28. 4 30. 8 32. 8 34. 9 38. 5 42. 3	18. 18. 27. 27. 27. 29. 33. 36.

#### MISSOURI

## Table 4 .--- POPULATION OF CITIES OF 10,000 OR MORE FROM EARLIEST CENSUS TO 1950

[Minus sign (-) denotes decrease]

	Popula-	Increase ceding	over pre-	City and census year	Popula-	Increase ceding	over pre- census	City and census year	Popula-	Increase ceding	OVER DEL.
City and census year	tion	Number	Percent	Oity and census year	tion	Number	Percent		tion	Number	Percent.
Cape Girardeau:           1950           1940           1930           1920           1910           1900           1900           1800           1870           1870           1860	$ \begin{array}{c} 10, 252\\ 8, 475\\ 4, 815\\ 4, 297\\ 3, 880\\ 3, 585\\ 2, 063 \end{array} $	2, 152 3, 199 5, 975 1, 777 3, 660 518 408 804 922	11, 1 19, 7 58, 3 21, 0 76, 0 12, 1 10, 5 8, 5 34, 6	Jennings: 1950	15, 282 38, 711 37, 144 33, 454 29, 902 32, 073 26, 023 9, 943 7, 038	1, 567 3, 690 3, 552 2, 171 6, 050 16, 080 2, 905	4. 2 11, 0 11, 9 6.8 23, 2 161, 7 41, 3	St. Charles: 1950		$\begin{array}{c} 3, 511 \\ 312 \\ 1, 988 \\ -934 \\ 1, 455 \\ 1, 821 \\ 1, 147 \\ -550 \\ 2, 331 \\ 1, 741 \end{array}$	22.3.4 22.3.4 22.5.5 22.5 22.5 22.5 22.5 22.5 22.5
Carthage: 1960	$\begin{array}{c ccccccccccccccccccccccccccccccccccc$	603 849 332 585 67 1,435 3,814	5,7 8,7 -3,3 6,2 0,7 18,0 91,5	Kansas City: 1950 1940 1930 1920 1910 1900 1800 1880 1870	456, 622 399, 178 399, 746 324, 410 248, 381 163, 752 132, 716 55, 785 32, 260	76,029 84,629 31,036 76,931	$ \begin{array}{c} 14,4\\0.1\\23,2\\30,6\\51,7\\23,4\\137,9\\72,9\\630,2\end{array} $	St. Joseph: 1950 1940 1920 1910 1910 1900 1880 1880 1870 1860	- 78, 588 - 75, 711 - 80, 935 - 77, 939 - 77, 403 - 102, 979 - 52, 324 - 32, 431	-25, 576 50, 655 19, 803 12, 866	-21.8 96.8 61.3 65.8
Clay ton : 1950 1940 1930 1920	16, 035 13, 069 9, 613 3, 028	6, 585	22.7 36.0 217.5	1870 1860 Kirksville: 1950 1940	4, 418	1,030	10.2	1870 1860 St. Louis: 1950			
Columbia: 1950	- 31, 974 - 18, 399 - 14, 967 - 10, 392 - 9, 662 - 5, 651 - 4, 000 - 3, 320	3,432 4,575 730 4,011 1,651 674 1,090	44.0 7.6 71.0 41.3 20.3 48.7	1930 1920 1910 1900 1890 1880 1870 1860	- 8, 293 - 7, 213 - 6, 347 - 5, 966 - 3, 510 - 2, 314 - 1, 471	1,080         866           381         381           2,456         1,196           4         843           813         813	15, 0 13, 6 6, 4 70, 0 δ1, 7 57, 3	1940	010 010	-5, 912 49, 063 85, 864 111, 701 123, 468 101, 252 30, 654 150, 09	4.3           12.6           12.6           12.6           12.6           12.6           12.6           12.6           12.6           12.6           12.6           12.8           12.8           12.8           12.8           106.5
<b>**</b>		·	117. 2	Kirkwood: 1950 1940 1030 1920	12, 13 9, 169 4, 42	2 2, 963 9 4, 747 2 251	32.3 107.3 6.0	1850 1840 1830	77,86	) 11,49	
Forguson: 1960 1940 1930 1920 1910 1900	11, 573 5, 72 3, 791 1, 87 1, 653	4 1,926 3 1,924 4 216 3 643	50, 7 102, 7 13, 0	1910 1900 1880 1880 Maplewood: 1950		5 1,048 7 497 0	3 59,0 7 38,8	Sedalia: 1950 1940	20,42	$     \begin{array}{c cccccccccccccccccccccccccccccccc$	8
Fulton: 1950 1940 1930 1930 1910 1900 1880 1880 1870	10,05	7 2, 192 5 51( 5 367 8 341	2 35.9 9.1 7 7.0 5 7.1	1940 1930 1920 1910 Mexico:	12, 87 12, 65 7, 43 4, 97	5 218 7 5, 224 1 2, 45 6	8 1,7 6 70,8 5 49,9	1900 1890 1880 1870	15, 23 14, 06 9, 56 4, 56	$egin{array}{cccc} 1 & 1,10 \ 8 & 4,50 \ 1 & 5,00 \end{array}$	7 47.1 1 109.7
Hannibal:		4 1,900 9 824 5	5 79.1 4 52.0	1940 1980 1920 1910 1900	9, 05 8, 29 6, 01 5, 93 5, 09	3     76       90     2,27       13     7       13     84       19     31	3         9,2           7         37,0           4         1,2           0         16,4           0         6,4	2   1950 9   1940 2   1930 5   1920 5   1910	7, 94 5, 67 3, 61 3, 31	4 2, 20 76 2, 00 3 28 27 2, 21	18 40.0 13 57.1 30 8.7 50 208.1
1950 1940 1930 1920 1910	20, 86 22, 76 19, 30 18, 34	5 -1, 89 1 3, 45 6 96 1 5, 56	6 -8.3 5 17.9 5 5.3 1 43.5	1880 1870 1860	3,83	35 1,23 )2 1,64	3 47.4	4    1890	01	16 44 11	
1900 1880 1880 1870 1860	10 80	7 1,78 4 94 25 3,62 35 4,48	3 16.1 9 9.4 0 55.6	1950 1940 1930	12,99 13,7 12,80 10,99 8,0	$ \begin{array}{c ccccccccccccccccccccccccccccccccccc$	$ \begin{array}{c ccccccccccccccccccccccccccccccccccc$	5 1950 2 1940 5 1930 3 1920 3 1910 5 1910	61, 2 57, 5 39, 6 35, 2 23, 2	$\begin{array}{c ccccccccccccccccccccccccccccccccccc$	11 0, 1 06 45, 1 30 12, 0 34 51, 1 17 0,
Independence: 1950 1940 1030 1020 1910	16,0 15,2 11,6 9,8	16 77 26 3, 61 36 1, 82 59 2, 88	0         5.0           0         30,0           27         18.5           35         41.4	1880 1870 0 <b>Overland:</b> 1950	6,0 1,5	70 4, 58 14 66 8, 65	56 300.	9 1880 - 1870 1860 1850	6,5	22 9	67 17,-
1900 1890 1880 1870 1870	6,9 6,3 3,1	74   59 30 3,23 46	94   9,8 94   102,8	Poplar Bluff:	15, 0 11, 1	64 3, 9 63 3, 6 51 -4	91  6.	8 11 1930	33,0	23 7,2 09 19,0 92 4,3	60 20 14 28 17 280 75 481
Jefferson City: 1960 1940 1930 1920 1910	24, 2 21, 5 14, 4	68 2, 67 96 7, 10 90 2, 64	$\begin{array}{c ccccccccccccccccccccccccccccccccccc$	1920 1 1910 4 1900 1 880 3 1880	8,0 6,9 4,3 2,1	16 2, 5 21 2, 1	26   16. 95   60. 34   97.	8 1910 1 6 5 Webster Groves: 1950	23, 2	90 4,0 94 1,9	196 27.
1910 1900 1890 1880 1870 1860	9,6 6,7 5,2 4,4	$egin{array}{c c} 64 & 2,92 \ 42 & 1,42 \ 71 & 87 \ 20 & 1,38 \ \end{array}$	$\begin{array}{cccccccccccccccccccccccccccccccccccc$	3    Richmond Heights: 9    1950 3    1940	15, 0 12, 8 9, 1 2, 1	045 2, 2 802 3, 6 150 7, 0 136	43 17. 52 39. 14 328.	5 1930 5 1920 9 1910	16,4 9,4 7.0	74 2,2 80 5,1 895 1	10 74

¹ Not returned separately.

# Table 5 .- AREA AND POPULATION OF COUNTIES, URBAN AND RURAL: 1930 TO 1950

[Figures in italics are shown only for those counties where change in definition affects urban and rural classification. Minus sign (-) denotes decrease. Percent not shown where base is less than 100]

					Total pop	ulation	<u></u>		Urba	in populati	on	Ru	al populat	ion	Percent	urban
County	Map refer- ence (see p. 25-2)	Land area in square miles, 1950	1950	Per	1940	1930	Percent	lncrease 1930 to	1950	1940	Percent increase	1950	1940	Percent increase	1950	1940
			Total	square mile			1950	1940		<u>_</u>						
The State Old urban defini-		69, 226	3, 954, 653	57.1	3, 784, 644	3, 629, 367	4.5	4.3	2,432,715 2,290,149	 1,960,696	16, 8	1, 521, 938 1, 664, 504	1, 823, 968		61.5 <i>57.9</i>	 <i>51</i> . 8
tion	B-9	<u></u> 574	19,689	34.3	20, 246	19,436 13,469	-2.8	4, 2 -3, 4	11,110	10,080	10.2	8, 579 11, 727	10,166 13,015	-15.6	56.4	49.8
Adair. Andrew Atchison Audrain	C-3 A-1 F-10 N-6	430 549 692 800	11, 727 11, 127 23, 829 21, 755	27.3 20.3 34.4 27.2	18, 015 12, 897 22, 673 23, 546	13, 421 22, 077 22, 803	-13.7 5.1 -7.6	-3.9 2.7 3.3	14, 247 4, 031	11,725 3,819	21. 5 5. 6	11, 127 9, 582 17, 724	12,897 10,948 19,727	-13.7 -12.5 -10.2	59.8 18.5	51.7 16.2
Barton	K-4	594 841	12, 678 17, 534 9, 080	21, 3 20, 8 12, 2	14, 148 19, 531 11, 142	14, 560 22, 068 11, 708	$ -10.4 \\ -10.2 \\ -18.5$	-2.8 -11.5 -4.8	3, 233 3, 333	2,992 2,958	8, 1 12, 7	9,445 14,201 9,080	11,156 16,573 11,142	-15.3 -14.3 -18.5	25.5 19.0	21. ¥ 15, 1
Benton Bollinger Boone	H-7 K-16 F-10	742 621 683	9,080 11,019 48,432	17.7 70.9	12, 898 34, 991	12,269 30,995	-14.6 38.4	5, 1 12, 9	31,974	18,399	73.8	11, 019 16, 458	12,898 16,592	14.6 0.8	66.0	52.6
Buchanan Old urban definition	D-3	411	96, 826	235. 6 52, 8	94, 067 34, 276	98, 633 23, 697	2.9 10.0	-4.6 44.6	81,270 78,588 15,064	75,711 11,163	3, 8 34, 9	15, 556 18, 238 22, 643	18, <i>356</i> 23,113	-0.6 -2.0	83.9 81.2 40.0	80.5 32.0
Butler Caldwell Callaway	D-5	714 430 835	37, 707 9, 929 23, 316	23, 1 27, 9	11, 629 23, 094	12, 509 19, 923	-14.6 1.0	-7.0 15.9	10, 052	8, 297	21. 2	9,929 13,264	11, 629 14, 797	14.6 10.4	43.1	35. 9
Camden Cape Girardeau Carroll Carter Cass	I-8 K-17 E-6 M-13	655 576 694 506	7, 861 38, 397 15, 589 4, 777 19, 325	12.0 66.7 22.5 9.4 9.4	8, 971 37, 775 17, 814 6, 226 19, 534	9, 142 33, 203 19, 940 5, 503 20, 962	-23.3	$ \begin{array}{c c} -1,9\\ 13.8\\ -10.7\\ 13.1\\ -6.8 \end{array} $	25, 285 4, 380 2, 530	22, 539 4, 070	12. 2 7. 6	7,861 13,112 11,209 4,777 16,795	8,971 15,236 13,744 6,226 19,534	$\begin{array}{c c} -12.4 \\ -13.9 \\ -18.4 \\ -23.3 \\ -14.0 \end{array}$	65. 9 28. 1 13. 1	59. 7 22, 8
		698 496	19, 325 10, 663 14, 944	27.7 21.5	11,697	11, 136	-8.8	5.0				8,045 14,944	11,697 18,084	-31.2	24. 0	
Cedar Chariton Christian Clark Clark Old urban definition.	E-8 M-7 B-11	759 567 509	12,412	19.7 21.9 17.7	18,084 13,538 10,166	19, 588 13, 169 10, 254 26, 811		2.8 -0.9 13.4	28, 982			12,412 9,003 16,239	13, 538 10, 166		64.1	
Old urban definition.	- E-4	413	45, 221	109.5	30, 417	13, 505		-1.8	28, 244	11,150	-1,9	16,977 8,280	19,267 9,749	-11.9 -15.1	62.5 29.4	26.
Clinton Cole Cooper Crawford Dade	D-4 H-10 G-9 J-12 K-6	563 760	11,726 35,464 16,608 11,615 9,324	27.9 92.1 29.5 15.3 18.5	13, 261 34, 912 18, 075 12, 693 11, 248	30, 848 19, 522 11, 287	$ \begin{array}{c c} 1.6 \\ -8.1 \\ -8.5 \end{array} $	13.2 -7.4 12.5	25,099 6,686 381	24, 268 6, 089	3,4	9,922	11,986 12,512	-17.2 -10.2	40.3	33.
Dallas Daviess Do Kalb Dent Douglas		537 563 423	10,392 11,180 8,047	19, 4 19, 9 19, 0	9,751	10,270	-16.6 -17.5	-7.1	124			7,325	13,398 9,648 8,612	-16.6 -17.9 -14.9	1.5	26.
Dent. Douglas	K-12 M-9	809	10, 936 12, 638	14.5 15.6	15,600	13, 959		11.8		9, 008	34, 1	33, 248	35, 949	-7.8	1 26.1	20.
Dunklin Franklin Gasconade Gentry Greene Old urban definition		032 520	45, 329 36, 046 12, 342	83. 5 38. 7 23. 7	33,868	30, 519 12, 172	6.4	11. 0 2. 0	12,40 2,52	5 9,092	36.4	9,819	12,414	4 -20.9	20.4	l
Gentry Greene Old urban definition	B-4 L-7	488 677	11,036 104,823	22.6 154.8		82, 929	15.8			61, 23			29, 30			67.
Grundy Harrison Henry Hickory	B-6	720	13, 220 14, 107 20, 043 5, 387 9, 833	30. 4 19. 6 27. 2 13. 1	16, 525	6,43	$\begin{array}{c c} 3 & -14.6 \\ 1 & -10.2 \\ 0 & -17.2 \end{array}$	-4.1 -2.1 1.1	2,71 7 6,07	1 2,68	2 1, 2	2   11, 393	3 13, <b>8</b> 4 3 16, <b>2</b> 7	$\begin{array}{c ccccccccccccccccccccccccccccccccccc$	7 19, 1 2 30, 1 2	2 16.
Holt	B-2				12,470	12, 72 13, 49	) -9, (	-3.4	4 8, 14	4 2,60		8, 71	3 10, 41	8	4 26.	
Howard Howell Iron Jackson	""  <b>D'</b> "IG	l 920 3 554	11, 857 22, 725 9, 458 541, 035	24, 7 17, 1 897, 2	.   10,440	) 9,64	2 -9.4	8.	504,11	3		9,45	8 10,44	0 -9.	93.	
Old urban definition			79, 106	123. 2	2 78.70	5 73, 81				2 53, 83	3 3.	1 23, 62	4 24, 87	$\begin{bmatrix} 2 \\ -5 \\ 27 \end{bmatrix}$	0 70. 0 37.	0 41
Jasper Jefferson Johnson Knox Laclede		5 667	38,007 20,716 7,617	57.0 25.1 14.9	) 32,023 L 21,617 ) 8,878	3 27,56 7 22,41	3 - 4.2 8 - 14.2	$\begin{array}{c c} 2 & -3, \\ 2 & -8, \end{array}$	6 6,85	7 5,86	8 16.	9 13,85	7 8,87	9 - 12.	0 33. 2	
Lafavette	F-	9 770	19,010 25,272	24.	27.85	6 29, 25		8 -4.	8 8,50	2 8,87	4 -4.	2 16, 77	0 18, 98	$\begin{array}{c c} 32 & -11. \\ -7. \end{array}$	4 20.	
Lawrence. Lewis. Lincoln. Linu.	L	1 508 3 629	10,733	21. 21.	3 11,49 4 14,39	6 29, 25 7 23, 77 0 12, 09 5 13, 92 6 23, 33	9 -6.	$\begin{array}{c c} 6 & -5. \\ 4 & 3. \end{array}$	0			10, 73   13, 47	3 11, 41 8 14, 30	5 - 6.	4	6 48
		6 533	16, 532	31.	0 18,00	0 18,61	$\begin{bmatrix} 5 & -8. \\ -10. \end{bmatrix}$	$ \begin{array}{c c} 2 & -3. \\ 2 & 13. \end{array} $	3 8,69			14, 14	4   15,74	$\begin{array}{c ccccccccccccccccccccccccccccccccccc$	2	
Livingston McDonald Macon Madison Madison	K-1 K-1	9 814 5 490	18,332 10,380	2   22, 20, 20, 20, 20, 20, 20, 20, 20, 20,	5 21,39 9 9,65	6 23,07 6 9,41	$\begin{vmatrix} 0 \\ -14 \\ 8 \\ 7.7 \end{vmatrix}$	5 2.	5 3,69		$\begin{array}{c ccccccccccccccccccccccccccccccccccc$	3 6, 68 7, 42	84 6, 24 23 8, 6	$ \begin{array}{c ccccccccccccccccccccccccccccccccccc$	1 35	6 3
Mation Mercer Miller Mississippi	D-1	1 44 6 45 9 60	29, 76/ 3 7, 23/ 3 13, 73	5 67. 5 15. 4 22.	9 8,76 8 14,79	6 9,30	$ \begin{array}{c c} 50 & -17. \\ 28 & -7. \\ 32 & -2. \end{array} $	$5   -6. \\ 2   -11. \\ 6   46.$	2 5 2,7 9 8,5	36 2,5 34 5,1	30 - B	8 10,96	30         8, 7           68         12, 2           17         17, 9	$\begin{array}{c c c c c c c c c c c c c c c c c c c $	2 20	

### MISSOURI

## Table 4.--POPULATION OF CITIES OF 10,000 OR MORE FROM EARLIEST CENSUS TO 1950

[Minus sign (-) denotes decrease]

				[Minus sign (~	-) uchoicea	deoronael		<u></u>			
City and census year	Popula-	Increase ceding	over pre- census	City and census year	Popula-	Increase ceding	over pre- census	City and census year	Popula- tion	Increase c ceding	over pre- census
eroy and consus year	tion	Number	Percent		tion	Number	Percent	- • • • • • • • • • • • • • • • • • • •		Number	Percent
Cape Girardeau:           1960	21, 578 19, 426 16, 227 10, 252 4, 815 4, 207 3, 889 3, 585 2, 603	2, 152 3, 109 5, 975 1, 777 3, 660 518 408 304 922	11, 1 19, 7 58, 3 21, 0 76, 0 12, 1 10, 5 8, 5 34, 6	Jennings: 1950	15, 282 38, 711 37, 144 33, 454 29, 902 32, 073 26, 023 9, 943 7, 038	1, 567 3, 690 3, 552 -2, 171 6, 050 16, 080 2, 905	4. 2 11, 0 11, 9 6.8 23, 2 161, 7 41, 3	St. Charles:           1960	$\begin{array}{c} 14, 314\\ 10, 803\\ 10, 491\\ 8, 503\\ 9, 437\\ 7, 982\\ 6, 161\\ 5, 014\\ 5, 570\\ 3, 239\\ 1, 498\end{array}$	3, 511 312 1, 988 -934 1, 455 1, 821 1, 147 -550 2, 331 1, 741	32. 5 3. 0 23. 4 0. 9 18. 2 29. 6 22. 9 10. 0 72. 0 116. 2
Carthage: 1950 1940 1930 1910 1910 1900 1800 1880	$\begin{array}{c} 11, 188 \\ 10, 585 \\ 9, 736 \\ 10, 068 \\ 9, 483 \\ 9, 416 \\ 7, 981 \\ 4, 167 \end{array}$	003 849 -332 585 67 1,435 3,814	5.7 8.7 3.3 6.2 0.7 18.0 91.5	Kansas City: 1950 1940 1920 1920 1900 1800 1880 1870 1860		$57, 444 \\ -568 \\ 75, 336 \\ 76, 029 \\ 84, 620 \\ 31, 036 \\ 76, 931 \\ 23, 525 \\ 27, 842 \\ \end{array}$	14. 4-0. 123. 230. 651. 723. 4137. 972. 9630, 2	St. Joseph: 1950	78, 588 75, 711 80, 935 77, 939 77, 403 102, 979 52, 324	$\begin{array}{r} 2,877\\ -5,224\\ 2,996\\ 530\\ -25,570\\ 50,655\\ 19,893\\ 12,866\\ 10,622\end{array}$	3.8 -0.5 3.8 0.7 -24.8 90.8 61.3 65.8
Clayton: 1950 1940 1930 1920	16, 035 13, 069 9, 613	2, 966 3, 456 6, 585	22. 7 36. 0 217. 5	Kirkeville		27,842	10, 2	1880 1870 1860 St. Louis:	1		119.0
1920 Columbia: 1950 1940 1930 1920 1910 1900 1800 1870 1870 1860 1860	31,974	$\begin{array}{c} 13,575\\3,432\\4,575\\7&730\\4&730\\4&4,011\\1,651\\6&74\end{array}$	7.6 71.0 41.3 20.3	1950 1940 1930 1920 1900 1800 1880 1870 1860	5,966	$1,787 \\ 1,080 \\ 866 \\ 381 \\ 2,456 \\ 1,196 \\ 843 \\ 813 \\ 813$	21.5 15.0 13.6 6.4 70.0 51.7 57.3	St.         Louis:           1940	- 856, 796 - 816, 048 - 821, 960 - 772, 897 - 687, 029 - 575, 238 - 451, 770 - 350, 518 - 310, 864 - 160, 773	49,063 85,808 111,791 123,468 101,252 3 39,654 150,091	5.00.7 6.3 12.5 19.4 27.3 28.0 12.8 03.4 106.5
1880 1870 1860 1850	- 3, 326 - 2, 236 - 1, 414 - 651	822	58.1	Kirkwood: 1950 1940 1930	18,640 12,132 9,169	2,063	82.3 107.3	1850 1840 1830	77,860	) 61, 391 11, 492	372.8
Ferguson: 1950	- 11, 572 - 5, 724 - 3, 798 - 1, 874 - 1, 658 - 1, 016	4 1,926 3 1,924 4 216 8 643	50.7 102.7 13.0	1920 1910 1900 1890 1880 Maplewood:	4, 422 4, 171 2, 825 1, 777 1, 280	2 251 1,346 5 1,048 7 497	6.0 47.6 59.0 7 38.8	Sedalia: 1950 1940 1930 1920		$ \begin{array}{c ccccccccccccccccccccccccccccccccccc$	18.6 17.0
Fulion: 1950 1940 1930 1920 1910	10,05 8,29 6,10	2 1,755 7 2,192 5 510 5 367	2 35.9 9,1 7 7,0		- 7,481 - 4,976	5 218 7 5, 226 1 2, 455	3 1.7 1 70.3	1910 1900 1890 1880 1870	17,822 15,23 14,06 9,56 4,56	1 1,163 8 4,507 1 5,001	8.3 47.1
1900 1890 1880 1870	- 4,88	3 569 4 1,905 9 824	9 13.2 5 79.1	1950 1940 1930 1920 1910	11, 62 9, 05 8, 29 6, 01 5, 93 5, 09	3 763 0 2,277 3 74 9 840 9 310	3 9,2 7 37,9 4 1,2 0 16,5 0 6,5	1950 1940 1930 5 1920 5 1920	11, 64 7, 94 5, 67 3, 61 3, 32	4 2, 268 6 2, 068 3 286 7 2, 256	3         40.0           3         57.1           6         8.6           0         208.9
Hannibal: 1950 1940 1930 1920 1910	20,86 22,76 19,30 18,34		$\begin{array}{cccc} 6 & -8.3 \\ 5 & 17.9 \\ 5 & 5.3 \\ 1 & 43.5 \end{array}$	1880 1870 1860	3,83 2,60 96	9 95 5 1,28 2 1,64	4 24.9 3 47.4			7 44 36 44 91	1 69.3 5 233.0
1000 1880 1870 1870 1860 1860 1850 Independence:	12,85 11,07 10,12 6,50 2,02	57   1, 78 74   94 25   3, 62 05   4, 48 20	3 16.1 9 9.4 0 55.6 5 222.0	1950 1940 1930 1920 1920 1910 1910 1900 1890	13,77 12,80 10,92 8,01 8,21	$\begin{array}{c c c c c c c c c c c c c c c c c c c $		5 1950 2 1940 5 1930 8 1920 3 1910 5 1000 8 1 1890	66, 73 61, 23 57, 52 39, 63 35, 20 23, 26 21, 83	$\begin{array}{c ccccccccccccccccccccccccccccccccccc$	$\begin{array}{c ccccccccccccccccccccccccccccccccccc$
1950 1940 1930 1920	16,00 15,29 11,68	36 77 96 3, 61 36 1, 82	0 5.0 0 30.9 7 18.5	1880 1870 Overland:	6, 07 1, 51	14		1860		55	
1910 1900 1890 1880 1870 1860	9,88 6,97 6,38 3,14 3,18	74 59 80 3,23 463 84 2	4 102.8	1940 2 Poplar Bluff: 3 1950 1940 1930	2, 95 15, 00 11, 10 7, 50	84 3, 90 63 3, 61 51 -49	$\begin{array}{c ccccccccccccccccccccccccccccccccccc$	- University City: 1050 9 1040 8 1030 1 1920	33, 0 25, 8 6, 7	23 7,21 09 19,01 92 4,37	4 28.0 7 280.0
Jefferson City: 1950 1040 1930 1920 1910	24, 2 21, 5 14, 4	68 2,67 96 7,10 90 2,64 50 2,18	$\begin{array}{c ccccccccccccccccccccccccccccccccccc$	1920           1910           1910           1900           1890           1880           3	8,0	$\begin{array}{c ccccccccccccccccccccccccccccccccccc$	26 16. 95 60. 34 97.	8 1910 1 6 5 Webster Groves: 1950 1940	2, 4 23, 3 18, 8	17 90 4,90 94 1,90	96 27.2 97 11.6
1910 1900 1890 1880 1870 1860	9,6 6,7 5,2 4,4		22 43. 3 71 27. 9 51 19. 3	B         Richmond Heights:           1950         1940           1940         1940	12,8	02 3,60 50 7,0	52 39.	1930	16,4 9,4 7,0 1,8	74 2,39 80 5,18 95 1	94 33,8

¹ Not returned separately.

•

## Table 5.-AREA AND POPULATION OF COUNTIES, URBAN AND RURAL: 1930 TO 1950

[Figures in italics are shown only for those counties where change in definition affects urban and rural classification. Minus sign (-) denotes decrease. Percent not shown where base is less than 100]

					Total pop	ulation			Urba	ın populat	ion	Ru	ral populat	ion	Percent	urban
County	Map refer- ence (see p. 25-2)	Land area in square miles, 1950	1950 Total	Per square mile	1940	1930	Percent : 1940 to 1950	1930 to 1940	1950	1940	Percent increase	1950	1940	Percent increase	1950	1940
The State Old urban defini-		69,226	3, 954, 653	57.1	3, 784, 644	3, 629, 367	4.5	4.3	2, 432, 715 2, 290, 149	 1, 960, 696	16.8	1, 521, 938 1, 664, 504	1, 823, 968	8.7	61.5 <i>5</i> 7. <i>9</i>	51.8
tion A dair A ndrew A tchison A udrain Barry	A-1	574 430 549 692 800	19, 689 11, 727 11, 127 23, 829 21, 755	34, 3 27, 3 20, 3 34, 4 27, 2	20, 246 13, 015 12, 897 22, 673 23, 546	19, 436 13, 469 13, 421 22, 077 22, 803	$\begin{array}{r} -2.8 \\ -10.0 \\ -13.7 \\ 5.1 \\ -7.6 \end{array}$	4.2 3.4 3.9 2.7 3.3	11, 110 14, 247 4, 031	10, 080 11, 725 3, 819	10. 2 21, 5 5. 6	8,579 11,727 11,127 9,582 17,724	10, 166 13, 015 12, 897 10, 948 19, 727	$\begin{array}{r} -15.6 \\ -9.9 \\ -13.7 \\ -12.5 \\ -10.2 \end{array}$	56.4 59.8 18.5	49.8  51.7 16.2
Barton Bates Benton Bollinger, Boone.	K-4 H-4 H-7	594 841 742 621 683	12, 678 17, 534 9, 080 11, 019 48, 432	21, 3 20, 8 12, 2 17, 7 70, 9	14, 148 19, 531 11, 142 12, 898 34, 991	14, 560 22, 068 11, 708 12, 269 30, 995	-10.4 -10.2 -18.5 -14.6 38.4	-2.8 -11.5 -4.8 5.1 12.9	3, 283 3, 333 	2, 992 2, 958 	8, 1 12, 7 73, 8	9,445 14,201 9,080 11,019 16,458	11, 156 16, 573 11, 142 12, 898 16, 592	$ \begin{array}{c c} -15.3 \\ -14.3 \\ -18.5 \\ -14.6 \\ -0.8 \end{array} $	25.5 19.0 66.0	21. ¥ 15. 1 
Buchanan Old urban definition Butler Caldwell Callaway	D-3	411 714 430 835	96, 826 37, 707 9, 029 23, 316	235.6 52.8 23.1 27.9	94, 067 34, 276 11, 629 23, 094	98, 633 23, 697 12, 509 19, 923	2.9 10.0 -14.6 1.0	-4.6 44.6 -7.0 15.9	81, 270 78, 588 15, 064 	75,711 11,103 8,297		15, 556 18, 298 22, 643 9, 929 13, 264	18, 556 23, 113 11, 629 14, 797	$ \begin{array}{r} -0.6 \\ -2.0 \\ -14.6 \\ -10.4 \end{array} $	83.9 <i>81.2</i> 40.0 43.1	80.5 32.6 35.9
Camden Cape Girardeau Carroll Carter Cass	I-8 K-17 E-6	655 576 694 506 698	7, 861 38, 397 15, 589 4, 777 19, 325	12.0 66.7 22.5 9.4 27.7	8, 971 37, 775 17, 814 6, 226 19, 534	9, 142 33, 203 19, 940 5, 503 20, 962	$\begin{array}{r} -12.4 \\ 1.6 \\ -12.5 \\ -23.3 \\ -1.1 \end{array}$	-1,9 13.8 -10.7 13.1 -6.8	25, 285 4, 380 2, 530	22, 539 4, 070	7,6	4,777	13,744 6,226	$ \begin{array}{c c} -12.4 \\ -13.9 \\ -18.4 \\ -23.3 \\ -14.0 \end{array} $	65.9 28.1 13.1	59.7 22.8
Cedar. Chariton. Christian Clark. Clay. Old urban definition.	J-5 E-8 M-7 B-11	496 759 567 509 413	10, 663 14, 944 12, 412 9, 003 45, 221	21. 5 19. 7 21, 9 17. 7 109. 5	11, 697 18, 084 13, 538 10, 166 30, 417	11, 136 19, 588 13, 169 10, 254 26, 811	$ \begin{array}{c c} -8.8 \\ -17.4 \\ -8.3 \\ -11.4 \\ 48.7 \end{array} $	5.0 -7.7 2.8 -0.9 13.4	2, 618 28, 982 28, 244			8,045 14,944 12,412 9,003 16,239 16,977	18, 084 13, 538 10, 166	$ \begin{array}{c c} -31.2 \\ -17.4 \\ -8.3 \\ -11.4 \\ -11.9 \\ \end{array} $	24. 0 64. 1 62. 5	
Old urban definition Clinton Cols Cooper Crawford Dade	. D-4 H-10	420 385 563 760 504	11, 726 35, 464 16, 608 11, 615 9, 324	27.9 92.1 29.5 15.3 18.5	13, 261 34, 912 18, 075 12, 693 11, 248	13, 505 30, 848 19, 522 11, 287 11, 764	-11, 6 1, 6 -8.1 -8.5 -17.1	-1.8 13.2 -7.4 12.5 -4.4	3, 446 25, 099 6, 686 381	3, 512 24, 268 6, 089	-1.9 3.4 9.8	8, 280 10, 365 9, 922	9,749 10,644 11,986 12,512	-2.6 -17.2 -10.2	3.3	33.
Dallas Daviess De Kalb Dent Douglas	J-8 C-5 C-4	537 563 423	10, 392 11, 180 8, 047 10, 936 12, 638	19.4 19.9 19.0 14.5 15.6	11, 523 13, 398 9, 751 11, 763	10, 541 14, 424 10, 270 10, 974 13, 959	$ \begin{array}{c} -9.8 \\ -10.6 \\ -17.5 \\ -7.0 \\ -19.0 \end{array} $	$ \begin{array}{r} 9.3 \\ -7.1 \\ -5.1 \\ 7.2 \\ 11.8 \end{array} $	124 3, 611			10, 392 11, 180 7, 925 7, 325 12, 635	13,398 9,648 5 8,612	-16.6 -17.9 -14.9	1.5 33.0	1. 26.
Dunklin Franklin Gasconade Gentry Greene Old urban definition	- O-16 H-13 H-12 B-4	932 520 488	45, 329 36, 046 12, 342 11, 036 104, 823	83. 5 38. 7 23. 7 22. 6 154. 8	33, 868 12, 414 13, 359	35, 799 30, 519 12, 172 14, 348 82, 929	$ \begin{array}{c c} 0.8 \\ 6.4 \\ -0.6 \\ -17.4 \\ 15.8 \end{array} $	25.611.02.0-6.99.2	12,081 12,405 2,523 75,549 66,781	9,09	36.4	23, 64 9, 81 11, 03 29, 27	12,414	-4.6 -20.9 -17.4	20.4	26.
Grundy Harrison Henry Hickory Holt	B-6 A-5 H-6 J-7	720 737 410	14, 107 20, 043 5, 387	30, 4 19, 6 27, 2 13, 1 21, 6	16, 525 22, 313 6, 506	16, 135 17, 233 22, 931 6, 430 12, 720	$ \begin{array}{r} -15, 9 \\ -14, 6 \\ -10, 2 \\ -17, 2 \\ -21, 2 \end{array} $	$ \begin{array}{c c}2.6 \\ -4.1 \\ -2.7 \\ 1.2 \\ -1.9 \end{array} $	8, 157 2, 714 6, 075	7,04	-12.6	2   11,39	3 13,843	$ \begin{vmatrix} -17.7\\ -14.2\\ -17.2 \end{vmatrix} $	19. 2 30. 3	2 16.
Howard Howell Iron Jackson Old urban definition	F-9 M-11 K-13	469 920 554	11, 857 22, 725 9, 458	25. 3 24, 7 17. 1 897. 2	13, 026 22, 270 10, 440	13, 490 19, 672 9, 642	-9.0 2.0 -9.4	$\begin{array}{r} -3.4\\ 13.2\\ 8.3\\ 1,6\end{array}$	4, 918	4,02	8 22. 2	2 17,80 9,45 36,92	8 10,440	$\begin{array}{c c} -2.4 \\ -9.4 \\ -9.4 \end{array}$	21, ( 93, 1	18.
Jasper Jefferson Johnson Knox Laclede	L-4 H-15 G-5	667 826 - 512	38, 007 20, 716 7, 617	123. 2 57. 0 25. 1 14. 9 24. 7	32, 023 21, 617 8, 878	73, 810 27, 563 22, 413 9, 658 16, 320	-14.2	-8.1	14, 055 6, 857	5 13, 15 7 5, 86	8 6.8 8 16.9	8 23,95 9 13,85 7,61	9 15,74 7 8,878	$\begin{array}{c ccccccccccccccccccccccccccccccccccc$	) 37. ( ) 33. ] ) 35. ]	41. 27. 3 26.
Lafayette Lawrence Lewis Lincoln Linn	F-6 L-6 C-11 F-13	634 619 505 8 629	25, 272 23, 420 10, 733 13, 478	39. 9 37. 8 21. 3 21. 4	27, 856 24, 637 11, 490 14, 395	29, 259 23, 774 12, 093 13, 929	-4.9 -6.6 -6.4	3, 6 -5, 0 3, 3	4, 89	3 4, 63	2 5.	6 18,52 10,73 13,47 2 9,88	7 20,000 3 11,49 8 14,39 3 12,03	$\begin{array}{c c} 5 & -7. \\ 0 & -6. \\ 5 & -6. \\ 6 & -17. \end{array}$	$ \begin{array}{c ccccccccccccccccccccccccccccccccccc$	9 18.  6
Livingston McDonald Macon Madison Maries		1 540 9 814 5 406	) 14, 144 18, 332 3 10, 380	26. 2 22. 0 20. 9	2 15,749 5 21,396 9 9,656	3 9,418	-14.3   7.5	13.0 7.3 2.0	4, 15 3, 69	2 4, 20 6 3, 41	61. 4 8.	$ \begin{array}{c ccccccccccccccccccccccccccccccccccc$	14         15, 74           10         17, 19           14         6, 24           13         8, 63	$\begin{array}{c c}9 & -10. \\ -17. \\ 2 & 7. \\ 8 & -14. \end{array}$	$ \begin{array}{c ccccccccccccccccccccccccccccccccccc$	
Marion Mercer Miller Mississippi Moniteau	A- I- M-1	6 450 9 603 8 41	3 7, 235 3 13, 734 1 22, 551	15. 22. 54.	9 8,766 3 14,798 9 23,149	3 9,350 3 16,72	$\begin{array}{c c c c c c c c c c c c c c c c c c c $	-6. -11. 46.	2 5 2, 76 8, 53	6 2, 5% 4 5, 18	6. 32 64.	7,2	35 8,70 38 12,20 17 17,90	$\begin{array}{c cccc} 36 & -17. \\ 08 & -10. \\ 07 & -22. \end{array}$	5 2 20. 0 37.	

### MISSOURI

## Table 5.—AREA AND POPULATION OF COUNTIES, URBAN AND RURAL: 1930 TO 1950-Con.

					Total pop	ulation			Urba	in populat	ion	Ru	ral populat	tion	Percent	urban
County	Map refer- ence	Land area in square	195	0			Percent	increase								
County	(see p. 25-2)	miles, 1950	Total	Per square mile	1940	1930	1940 to 1950	1930 to 1940	1950	1940	Percent increase	1950	1940	Percent increase	1950	1940
Monroe Montgomery Morgan New Madrid Newton		669 533 596 679 629	11, 314 11, 555 10, 207 39, 444 28, 240	16, 9 21, 7 17, 1 58, 1 44, 9	13, 195 12, 442 11, 140 39, 787 29, 039	13, 466 13, 011 10, 968 30, 262 26, 959	-14.3 -7.1 -8.4 -0.9 -2.8	2.0 -4.4 1.6 31.5 7.7	5, 399 7, 126	6, 247	 14. 1	11, 314 11, 555 10, 207 34, 045 21, 114	13, 195 12, 442 11, 140 39, 787 22, 792	$-14.3 \\ -7.1 \\ -8.4 \\ -14.4 \\ -7.4$	13, 7 25, 2	21, 5
Nodaway Oregon Osage Ozark Pemiscot	N-12	877 784 601 750 488	24, 033 11, 978 11, 301 8, 856 45, 624	27.4 15.3 18.8 11.8 93.5	25, 556 13, 390 12, 375 10, 766 46, 857	26, 371 12, 220 12, 462 9, 537 37, 284	$\begin{array}{r} -6.0 \\ -10.5 \\ -8.7 \\ -17.7 \\ -2.0 \end{array}$	-3.1 9.6 -0.7 12.9 25,7	6, 834 	5, 700  9, 240	19. 9 	17, 199 11, 978 11, 301 8, 856 33, 708	19, 856 13, 390 12, 375 10, 766 37, 617	$ \begin{array}{r} -13.4 \\ -10.5 \\ -8.7 \\ -17.7 \\ -10.4 \\ \end{array} $	28.4 	22, 3  19, 1
Perry Pettis Phelps Pike Platte	G-7	476 679 677 681 414	14, 890 31, 577 21, 504 16, 844 14, 973	$\begin{array}{r} 31.3 \\ 46.5 \\ 31.8 \\ 24.7 \\ 36.2 \end{array}$	15, 358 33, 336 17, 437 18, 327 13, 862	13, 707 34, 664 15, 308 18, 001 13, 819	$\begin{array}{r} -3.0 \\ -5.3 \\ 23.3 \\ -8.1 \\ 8.0 \end{array}$	$12.0 \\ -3.8 \\ 13.9 \\ 1.8 \\ 0.3$	4, 591 20, 354 9, 354 4, 389	3, 907 20, 428 5, 141 4, 669	$ \begin{array}{c c} 17.5 \\ -0.4 \\ 81.9 \\ -6.0 \\ \end{array} $	10, 299 11, 223 12, 150 12, 455 14, 973	11, 451 12, 908 12, 296 13, 658 13, 862	$ \begin{array}{c c} -10.1 \\ -13.1 \\ -1.2 \\ -8.8 \\ 8.0 \end{array} $	$\begin{array}{c} 30,8\\ 64.5\\ 43.5\\ 26.1\end{array}$	25.4 61,3 29.4 25.4
Polk. Pulaski. Putnam Ralls Randolph	A-7	642 551 518 478 484	16, 062 10, 392 9, 166 8, 686 22, 918	25. 0 18. 9 17. 7 18. 2 47. 4	17, 400 10, 775 11, 327 10, 040 24, 458	$\begin{array}{c} 17,803\\ 10,755\\ 11,503\\ 10,704\\ 26,431 \end{array}$	$\begin{array}{r} -7.7 \\ -3.6 \\ -19.1 \\ -13.5 \\ -6.3 \end{array}$	-2.3 0.2 -1.5 -6.2 -7.5	3, 482 58 13, 115	2, 636	32. 1 	12, 580 10, 392 9, 166 8, 628 9, 803	14, 764 10, 775 11, 327 10, 040 11, 538	$\begin{array}{c c} -14.8 \\ -3.6 \\ -19.1 \\ -14.1 \\ -15.0 \end{array}$	21.7 0.7 57.2	15. 
Ray Reynolds Ripley St. Charles St. Clair	K-13 N-13 G-14	574 822 639 561 699	15, 932 6, 918 11, 414 29, 834 10, 482	27.8 8.4 17.9 53.2 15.0	18, 584 9, 370 12, 606 25, 562 13, 146	19, 846 8, 923 11, 176 24, 354 13, 289	$\begin{array}{ c c } -14.3 \\ -26.2 \\ -9.5 \\ 16.7 \\ -20.3 \end{array}$	$\begin{array}{r} -6.4 \\ 5.0 \\ 12.8 \\ 5.0 \\ -1.1 \end{array}$	4, 335 	4, 240	2. 2 32. 5	11, 597 6. 918 11, 414 15, 520 10, 482	14, 344 9, 370 12, 606 14, 759 13, 146	$ \begin{array}{c} -19.2 \\ -26,2 \\ -9.5 \\ 5.2 \\ -20.3 \end{array} $	27. 2 48. 0	22, 42,
St. Francols St. Louis Old urban definition St. Louis city Ste. Genevieve	H-16	457 497 61 500	35, 276 406, 349 856, 796 11, 237	77. 2 817. 6 14045. 8 22. 5	35, 950 274, 230 816, 048 10, 905	35, 832 211, 593 821, 960 10, 097	-1, 9 48, 2 5, 0 3, 0	0.3 29.6 0.7 8.0	13, 331 347, 572 239, 015 856, 796 3, 992	12, 869 124, 420 816, 048 2, 787	3.6 <i>92,1</i> 5.0 43,2	21, 945 58, 777 167, 334 7, 245	23, 081 <i>149, 810</i> 8, 118	4, 9 11. 7 10. 8	37.8 85.5 58.8 100.0 35.5	35, 45, 100, 25,
Saline Schuyler Scotland Scott Shannon Shelby	B-9 B-10 M-17 L-12	759 306 441 418 999 502	26, 694 5, 760 7, 332 32, 842 8, 377 9, 730	35. 2 18. 8 16. 6 78. 6 8. 4 19. 4	29, 416 6, 627 8, 557 30, 377 11, 831 11, 224	30, 598 6, 951 8, 853 24, 913 10, 894 11, 983	$\begin{array}{c c} -9.3 \\ -13.1 \\ -14.3 \\ 8.1 \\ -29.2 \\ -13.3 \end{array}$	$\begin{array}{c c} -3.9 \\ -4.7 \\ -3.3 \\ 21.9 \\ 8.6 \\ -6.3 \end{array}$	11, 686 14, 763	11, 603 10, 993		15,008 5,760 7,332 18,079 8,377 9,730	17, 813 6, 627 8, 557 19, 384 11, 831 11, 224	$\begin{array}{r} -15.7 \\ -13.1 \\ -14.3 \\ -6.7 \\ -29.2 \\ -13.3 \end{array}$	43. 8 45, 0	
Stoddard Stone Sullivan Tanoy Texas Vernon	- B-7 - N-8 - K-10	837 509 654 056 1, 183 838	33, 463 9, 748 11, 299 9, 863 18, 992 22, 685	40. 0 19. 2 17. 3 15. 0 16. 1 27. 1	33,009 11,298 13,701 10,323 19,813 25,586	27, 452 11, 614 15, 212 8, 867 18, 580 25, 031	$ \begin{vmatrix} 1.4 \\ -13.7 \\ -17.5 \\ -4.5 \\ -4.1 \\ -11.3 \end{vmatrix} $	$ \begin{array}{c c} 20.2 \\ -2.7 \\ -9.9 \\ 16.4 \\ 6.6 \\ 2.2 \end{array} $	4, 624  8, 009			28, 839 9, 748 11, 299 9, 863 18, 992 14, 676	29, 901 11, 298 13, 701 10, 323 19, 813 17, 405	$ \begin{array}{c c} -3.6 \\ -13.7 \\ -17.5 \\ -4.5 \\ -4.1 \\ -15.7 \end{array} $	13, 8 	
Warren Washington Wayne Webster Worth Wright	- I-13 - L-15 - L-8 - A-4	741 590 267	7, 666 14, 689 10, 514 15, 072 5, 120 15, 834	25.5 19.2	$\begin{array}{c} 7,734\\ 17,492\\ 12,794\\ 17,226\\ 6,345\\ 17,967\end{array}$	8, 082 14, 450 12, 243 16, 148 6, 535 16, 741	$ \begin{array}{ c c c } -16.0 \\ -17.8 \\ -12.5 \\ -19.3 \end{array} $	$\begin{array}{c c} -4.3 \\ 21.1 \\ 4.5 \\ 6.7 \\ -2.9 \\ 7.3 \end{array}$				7,666 14,689 10,514 15,072 5,120 12,728	7, 734 17, 492 12, 794 17, 226 6, 345 17, 967	$\begin{array}{r} -0,9\\ -16,0\\ -17,8\\ -12,5\\ -19,3\\ -29,2\end{array}$	19, 6	

### Table 6.-POPULATION OF COUNTIES BY MINOR CIVIL DIVISIONS: 1930 TO 1950

["Unine." designates an unincorporated place. Minor civil division figures for 1940 and 1930 do not necessarily add to county totals. Figures for 1940 and 1930 not available for un-incorporated places and places incorporated since April 1, 1940. Boundary changes between 1940 and 1950 are given in footnotes; for changes between 1930 and 1940, see reports of 16th Census (1940), Population, Vol. I, pp. 587-595. Total population of a place located within 2 or more minor civil divisions appears in table 7]

County and minor civil division	1950	1940	1930	County and minor civil division	1950	1940	1930	County and minor civil division	1950	1940	1930
Adair County	19, 689	20, 246	19, 436	Barry County-Con. Jenkins township	390	493	469	Benton County	9, 080	11, 142	11, 708
Benton township. Kirksville eliy Clay township. Liberty township. Morrow township. Connelsville township. Connelsville township. Poltis township. Polk township.	$12,524 \\ 11,110 \\ 009 \\ 008 \\ 604 \\ 1,613 \\ 115 \\ 784 \\ 044 \\ 413 \\ 13$	11, 682 10, 080 1, 058 900 943 1, 815 108 703 743 482	9,810 8,293 1,180 1,040 1,129 1,962 <i>121</i> 846 791 547	Jenking township Jenking township Liberty township McDowalt township Mineral township Mineral township Monett township Monett city (part) Monta tity (part) Montan township Ozark township	550 558 558 558 329 940 4,546 4,031 247 559	495 598 1,445 1,042 403 1,157 4,234 5,819 404 667	631 1, 196 1, 039 933 4, 577 4, 099 474 657	Alexander township Cole township Fristoe township Warsaw city Tom township Union township White township Ionia township Lincoln city ¹ . Williams township Cole Camp city	687 665 875 1,625 936 535 718 1,770 120 <i>316</i>	932 850 1,154 1,870 957 670 1,101 2,124 110 \$79	999 855 1, 125 2, 047 1, 102 739 1, 005 2, 329 155 558
Salt River township Brashear town Walaut township Wilson township Gibbs town	986 119 487 691 144	1, 162 <i>345</i> 645 816 <i>152</i>	1, 280 438 772 925 158	Pioneer township Pleasant Ridge township Purdy township Roaring River township Shell Knob township	204 408 985 437 504 274	307 501 1, 112 488 692 388 928	298 695 1,088 <i>436</i> 616 345	Bollinger County Crooked Creek township Fillmore township	11, 019 887 507	2,441 755 12,898 1,180 696	2, 609 952 12, 269 1, 212 084
Andrew County Benton township Bosendate town Dlay township Empire township Fillmore town. Fillmore town. Fillmore town. Lingeoin township.	$\begin{array}{c c} 1, 295 \\ \pounds 60 \\ \pounds 45 \\ 559 \\ 608 \\ 817 \\ \pounds 84 \\ 1, 510 \\ 997 \end{array}$	$\begin{array}{r} 13,015\\\hline 1,543\\ 541\\ 500\\ 734\\ 678\\ 958\\ 269\\ 1,573\\ 1,255\\ \end{array}$	$\begin{array}{c} 13,469 \\ \hline 1,689 \\ 353 \\ 328 \\ 765 \\ 706 \\ 1,005 \\ 808 \\ 1,638 \\ 1,282 \end{array}$	Sugar Creek township Washburn township Wheaton township. White River township. Barton County Barton City township Central township.	449 678 431	928 880 834 <i>393</i> 488 14, 148 540 791 508 1, 452	871 869 848 <i>359</i> 569 14, 560 797 546 1, 444	Liberty township. Lorance township. Glenallen town. Lutespille city ⁶ . Scopus township. Union township. Zalma town. Whitewater township. Sedgewickville town.	107 694 454 1,047 1,069 2,003 137 841	1,796 3,296 118 \$81 4,21 1,248 1,043 2,595 169 1,044 100	1,694 3,257 154 584 421 1,276 911 2,166 20,1,056
Amazonia lown Monroe township Coshy town Nodaway township Savannak city Platto township Rea town Rea town Rochester township	- 778 - 778 - 142 - 3,086 - 2,552 - 973	321 881	859 914 161 2, 861 1, 888 1, 264 94 1, 345	Nashville township	$\begin{array}{c} 1,341\\ 839\\ 922\\ 3,233\\ 3,233\\ 3,253\\ 430\\ 442\\ 567\\ 493\end{array}$	867 959 2,992 2,992 626 666 666 528	828 940 2, 381 2, 581 823 691 728 489	Boone County Bourbon township Sturgeon town. Cedar township Ashland town. Hartsburg town. Centralia township. Centralia township. Columbia township ' Columbia city (part) '	1,489 544 3,502 416	454 154 2,351 1 996	51 15 2,38 2,00
Atchison County Benton township Buchanan township Pairfax cily. Clark township. Pairfax cily. Clark township. Rockport city. Colax township. Dale township. Lincoln township.	- 178 293	2,247 1,406 475	13, 421 277 558 2, 208 852 2, 145 1, 162 524 1, 192	Richland township South West township Mindenmines city (parl) Union township	759 137 886 670 288 450	539 1,531 164 771 172 883 915 375 552 19,531	544 1,887 212 848 257 992 1,103 559 22,068	Columbia township 7 Columbia city (part) 7 Columbia city (part) 7 Columbia city (part) 7 Huntsdale town Recherport town Perche township Harrisburg town Rocky Fork township	- 1,980 - 50 - 76 - 76 - 876	18, 399 2, 236 75 151 896 1, 418 108	1 1 4 1,4
Nib township Westboro town. Nishnabotna township. Wateon town. Polk township. Tarkio township. Tarkio city. Templeton township. Phelps City town. Audrain County.	475 196 685 2.728 2.728 2.728 2.728 2.728 2.728 2.728 2.728 2.728 2.728 2.728 2.728 2.728 2.728 2.728 2.728 2.728 2.728 2.728 2.728 2.728 2.728 2.728 2.728 2.728 2.728 2.728 2.728 2.728 2.728 2.728 2.728 2.728 2.728 2.728 2.728 2.728 2.728 2.728 2.728 2.728 2.728 2.728 2.728 2.728 2.728 2.728 2.728 2.728 2.728 2.728 2.728 2.728 2.728 2.728 2.728 2.728 2.728 2.728 2.728 2.728 2.728 2.728 2.728 2.728 2.728 2.728 2.728 2.728 2.728 2.728 2.728 2.728 2.728 2.728 2.728 2.728 2.728 2.728 2.728 2.728 2.728 2.728 2.728 2.728 2.728 2.728 2.728 2.728 2.728 2.728 2.728 2.728 2.728 2.728 2.728 2.728 2.728 2.728 2.728 2.728 2.728 2.728 2.728 2.728 2.728 2.728 2.728 2.728 2.728 2.728 2.728 2.728 2.728 2.728 2.728 2.728 2.728 2.728 2.728 2.728 2.728 2.728 2.728 2.728 2.728 2.758 2.758 2.758 2.758 2.758 2.758 2.758 2.758 2.758 2.758 2.758 2.758 2.758 2.758 2.758 2.758 2.758 2.758 2.758 2.758 2.758 2.758 2.758 2.758 2.758 2.758 2.758 2.758 2.758 2.758 2.758 2.758 2.758 2.758 2.758 2.758 2.758 2.758 2.758 2.758 2.758 2.758 2.758 2.758 2.758 2.758 2.758 2.758 2.758 2.758 2.758 2.758 2.758 2.758 2.758 2.758 2.758 2.758 2.758 2.758 2.758 2.758 2.758 2.758 2.758 2.758 2.758 2.758 2.758 2.758 2.758 2.758 2.758 2.758 2.758 2.758 2.758 2.758 2.758 2.758 2.758 2.758 2.758 2.758 2.758 2.758 2.758 2.758 2.758 2.758 2.758 2.758 2.758 2.758 2.758 2.758 2.758 2.758 2.758 2.758 2.758 2.758 2.758 2.758 2.758 2.758 2.758 2.758 2.758 2.758 2.758 2.758 2.758 2.758 2.758 2.758 2.758 2.758 2.758 2.758 2.758 2.758 2.758 2.758 2.758 2.758 2.758 2.758 2.758 2.758 2.758 2.758 2.758 2.758 2.758 2.758 2.758 2.758 2.758 2.758 2.758 2.758 2.758 2.758 2.758 2.758 2.758 2.758 2.758 2.758 2.758 2.758 2.758 2.758 2.758 2.758 2.758 2.758 2.758 2.758 2.758 2.758 2.758 2.758 2	$\begin{array}{c c} 1,455\\ 368\\ 369\\ 935\\ 2,824\\ \$,114\\ \$,530\\ 195\\ \end{array}$	1, 1592 1, 592 642 <i>\$\$58</i> 1, 107 2, 73t <i>\$\$,016</i> <i>\$\$,016</i> <i>\$41</i> <i>94</i> 22, 077	Charlotte township Deepwater township Deer Creek township East Boone township Filkhart township Grand River township Altona town Homer township	434 440 1, 219 804 431 363 260 13 696 255	565 541 1, 259 778 402 436 347 24 834 \$28	636 638 1,426 534 534 547 379 21 921 <i>\$</i> 44	Hallseille toion         Buchanan County         Agency township         Joomington township         De Kalb town         Center township         Crawford township	- 226 96, 820 23, - 913 - 914 - 914 - 914 - 914 - 914	5 224 5 94,067 781 4 361 5 1,083 0 314 4 2,042 4 984 7 461	2 98,6 8 1,1 1,1 1,1 1,7 1,7 4 1,0
Cuivre township. Farber town. Vandalla city Linn township. Laddonia city (parl). Itush Hill town. Reuton City town. Martinaburg town.	4, 480 358 2, 62) 716 120 120 14 14 290	$ \begin{array}{c ccccccccccccccccccccccccccccccccccc$	4, 755 430 2, 450 871 20 14 1, 42 1, 42 12	Hudson township Sprague town. Hudson township. Lone Oak township. Mingo township. Mound township. Mound township. Mound Pleasant township 4. Buller city 4.	- 474 29 - 452 - 353 - 303 - 578 - 101 - 4,208 - 5,353	624 469 396 037 <i>90</i> 3,633 <i>2,958</i>	454 691 <i>96</i> 3,490 <i>2,706</i>	Rush township Rushville township Tremont township Washington township St. Joseph city		7         1, 241           8         571           9         501           1         704           8         83, 81'           8         75, 71	1 1,4 3 2 5 5 1 1,0 9 2 7 88,3 1 80,9
Prairie township Laddonia city (parl) Saling township Suit River township ! Marice city ! Wilson township Barry County	58. 80 13, 97 11, 62 1, 44 21, 75	6 899 2 12,095 <i>3 9,055</i> 9 1,658 5 23,546	99 10, 99 8, 29 1, 65 22, 80	6     Owner of the second	- 2,338 - 1,820 - 485 - 292 - 582 - 582 - 582 - 582 - 582 - 582	1,994 665 412 7 82 82 84 85 84 85 85 85 85 85 85 85 85 85 85 85 85 85	2,788 2,118 30 412 412 72 41 674 408 2 495 2 495 2 495 2 495 2 495 2 495 2 495 2 495 2 495 2 495 2 495 2 495 2 495 2 495 2 495 2 495 2 412 4 5 4 5 4 5 4 5 4 5 5 4 5 5 5 5 5 5 5	Butler County Ash Hill township Quin town Beaver Dam township Harviell town Black River township	37, 70 7, 28 54 42 2, 11 15 66 20	7 6, 96 2 58 6 35 6 2, 33 0 20 6 89 5 38	8 3, 4 6 7 7 4 1, 4 8 4 5 7
Ash township Butterfield township Butterfield town Capps Creek township Crane Creek township Exeter township Exeter township Exeter township Crassille clip ² Cassille clip ²	64 18 51 37 52 1,02	$ \begin{array}{c ccccccccccccccccccccccccccccccccccc$	67 66 51 60 1,06 52 2,45	3         Summit township		$\begin{array}{c ccccccccccccccccccccccccccccccccccc$	1,330       3     582       5     152       6     643       5     152       8     643       5     152       8     643       5     152       8     81	<ul> <li>Gillis Bluff township</li></ul>	2, 0	1 78 18 1,91 50 2,78 57 <i>21</i> 55 16,00	1 5 2 30 57 12, 57 12, 58 7,

Assente City *______ 1,441 | 1,214 | 1,016 || Amsterdam town.______ 160 | 172 | 179 || St. Frances township......1 A DDRAIN.—Part of Salt River township annexed to Mexico city in 1950. * BARRY.—Part of Flat Creek township annexed to Cassville city since 1940. Parts of Monett township annexed to Monett city in 1945 and 1946. * BARTON.—Part of Flat Creek township annexed to Lamar City in 1940. Parts of Monett township annexed to Mount Pleasant township in 1946. * BARTON.—Part of Lamar township annexed to Batter city in 1946 and 1948 and part of Butler city reverted to Mount Pleasant township in 1946. * BARTS.—Parts of Mount Pleasant township annexed to Batter city in 1946 and 1948 and part of Butler city reverted to Mount Pleasant township in 1946. * BOLINGER.—Linceville and Marble Hill cities returned in 1940 as towns. * BOUNER.—Parts of Columbia township annexed to Columbia city in 1941, 1946, and 1948. Parts of Missouri township annexed to Columbia city in 1946. * BUTLER.—Parts of Poplar Bluff township annexed to Poplar Bluff city in 1947 and 1949.

### MISSOURI /

## Table 6 .-- POPULATION OF COUNTIES BY MINOR CIVIL DIVISIONS: 1930 TO 1950-Con.

			<del>,</del>							<del></del>	
County and minor civil division	1950	1940	1930	County and minor civil division	1950	1940	1930	County and minor civil division	1950	1940	1930
Caldwell County Breckenridge township Barckenridge city Davis township Braymer city Fairview township Gomer township Grant township Brint township Origity	9, 929 993 617 1, 440 965 316 548 1, 024 548	11, 629 1, 261 728 1, 637 975 492 587 1, 140 590	12, 509 1, 453 828 1, 608 033 552 753 1, 226 584	Carroll County—Con. Fairfield township Hurricane township Hate city Leslie township Miami township Moss Creek township Prairie township Ridge township	$\begin{array}{c} 336\\ 354\\ 1,038\\ 452\\ 409\\ 153\\ 343\\ 373\\ 837\end{array}$	$\begin{array}{r} 441\\ 377\\ 1,286\\ 562\\ 539\\ 245\\ 429\\ 416\\ 898\end{array}$	$543 \\ 520 \\ 1, 383 \\ 574 \\ 580 \\ 462 \\ 525 \\ 550 \\ 1, 102 \\ 100 \\ 100 \\ 100 \\ 100 \\ 100 \\ 100 \\ 100 \\ 100 \\ 100 \\ 100 \\ 100 \\ 100 \\ 100 \\ 100 \\ 100 \\ 100 \\ 100 \\ 100 \\ 100 \\ 100 \\ 100 \\ 100 \\ 100 \\ 100 \\ 100 \\ 100 \\ 100 \\ 100 \\ 100 \\ 100 \\ 100 \\ 100 \\ 100 \\ 100 \\ 100 \\ 100 \\ 100 \\ 100 \\ 100 \\ 100 \\ 100 \\ 100 \\ 100 \\ 100 \\ 100 \\ 100 \\ 100 \\ 100 \\ 100 \\ 100 \\ 100 \\ 100 \\ 100 \\ 100 \\ 100 \\ 100 \\ 100 \\ 100 \\ 100 \\ 100 \\ 100 \\ 100 \\ 100 \\ 100 \\ 100 \\ 100 \\ 100 \\ 100 \\ 100 \\ 100 \\ 100 \\ 100 \\ 100 \\ 100 \\ 100 \\ 100 \\ 100 \\ 100 \\ 100 \\ 100 \\ 100 \\ 100 \\ 100 \\ 100 \\ 100 \\ 100 \\ 100 \\ 100 \\ 100 \\ 100 \\ 100 \\ 100 \\ 100 \\ 100 \\ 100 \\ 100 \\ 100 \\ 100 \\ 100 \\ 100 \\ 100 \\ 100 \\ 100 \\ 100 \\ 100 \\ 100 \\ 100 \\ 100 \\ 100 \\ 100 \\ 100 \\ 100 \\ 100 \\ 100 \\ 100 \\ 100 \\ 100 \\ 100 \\ 100 \\ 100 \\ 100 \\ 100 \\ 100 \\ 100 \\ 100 \\ 100 \\ 100 \\ 100 \\ 100 \\ 100 \\ 100 \\ 100 \\ 100 \\ 100 \\ 100 \\ 100 \\ 100 \\ 100 \\ 100 \\ 100 \\ 100 \\ 100 \\ 100 \\ 100 \\ 100 \\ 100 \\ 100 \\ 100 \\ 100 \\ 100 \\ 100 \\ 100 \\ 100 \\ 100 \\ 100 \\ 100 \\ 100 \\ 100 \\ 100 \\ 100 \\ 100 \\ 100 \\ 100 \\ 100 \\ 100 \\ 100 \\ 100 \\ 100 \\ 100 \\ 100 \\ 100 \\ 100 \\ 100 \\ 100 \\ 100 \\ 100 \\ 100 \\ 100 \\ 100 \\ 100 \\ 100 \\ 100 \\ 100 \\ 100 \\ 100 \\ 100 \\ 100 \\ 100 \\ 100 \\ 100 \\ 100 \\ 100 \\ 100 \\ 100 \\ 100 \\ 100 \\ 100 \\ 100 \\ 100 \\ 100 \\ 100 \\ 100 \\ 100 \\ 100 \\ 100 \\ 100 \\ 100 \\ 100 \\ 100 \\ 100 \\ 100 \\ 100 \\ 100 \\ 100 \\ 100 \\ 100 \\ 100 \\ 100 \\ 100 \\ 100 \\ 100 \\ 100 \\ 100 \\ 100 \\ 100 \\ 100 \\ 100 \\ 100 \\ 100 \\ 100 \\ 100 \\ 100 \\ 100 \\ 100 \\ 100 \\ 100 \\ 100 \\ 100 \\ 100 \\ 100 \\ 100 \\ 100 \\ 100 \\ 100 \\ 100 \\ 100 \\ 100 \\ 100 \\ 100 \\ 100 \\ 100 \\ 100 \\ 100 \\ 100 \\ 100 \\ 100 \\ 100 \\ 100 \\ 100 \\ 100 \\ 100 \\ 100 \\ 100 \\ 100 \\ 100 \\ 100 \\ 100 \\ 100 \\ 100 \\ 100 \\ 100 \\ 100 \\ 100 \\ 100 \\ 100 \\ 100 \\ 100 \\ 100 \\ 100 \\ 100 \\ 100 \\ 100 \\ 100 \\ 100 \\ 100 \\ 100 \\ 100 \\ 100 \\ 100 \\ 100 \\ 100 \\ 100 \\ 100 \\ 100 \\ 100 \\ 100 \\ 100 \\ 100 \\ 100 \\ 100 \\ 100 \\ 100 \\ 100 \\ 100 \\ 100 \\ 100 \\ 100 \\ 100 \\ 100 \\ 100 \\ 100 \\ 100 \\ 100 \\ 100 \\ 100 \\ 100 \\ 100 \\ 100 \\ 100 \\ 100 \\ 100 \\ 100 \\ 100 \\ 100 \\ 100 \\ 100 \\ 100 \\ 100 \\ 100 \\ 100 \\ 100 $	Chariton County—Con. Cunningham township Koytesville township Keytesville township Mendon township Missouri township Musselfork township Salispury township	714 309 1, 722 733 719 349 200 458 2, 976	916 <i>338</i> 2, 187 <i>854</i> 807 <i>350</i> 426 647 3, 353	970 348 2, 232 738 900 <i>\$76</i> 421 704 3, 548
Polo city Hamilton township Hamilton city Kidder township Kingston township Kingston city Lincoln township Cowpill town Mirabile township New York township	2, 238 1, 728 726 222 704 338 626 241 485 442 387	2,204 1,655 883 270 916 394 817 338 538 579 525	584 2,107 1.572 992 514 950 595 905 368 673 687 543	Bosworth city Rockford township Smith township Stokes Mound township Trata town Sugartree township Trotter township Van Horn township Bogard town Wakenda township	503 166 50 665 224 202 450 763 285 1,143	505 228 145 786 274 348 599 928 <i>534</i> 1, 235 738	618 223 162 879 289 450 630 1,025 <i>\$29</i> 1,272 737	Salisbury city	1, 676 430 731 501 562 124 667 152 12, 412	1,759 518 937 840 730 147 764 180 13,538	1,768 559 1,121 350 821 151 848 183 13,169
Callaway County Auxvasse township Bourbon township Caldwell township Cedar township Cleveland township Cote Sans Dessein township	23, 316 993 560 200 543 1, 001 436 602	23, 094 1, 214 555 258 582 1, 049 502 880	19, 923 1, 348 587 330 489 843 560 849	Carrollton city (part) Washington township Carter township Carter township Van Buren town Jackson township Johnson township Ellsinore town Grandin town Hunter town	4,777 1,701 708 485 1,481 299 263	517 6, 226 1, 926 458 618 1, 986 267 294	564 5,503 1,348 <i>345</i> 677 1,783 £88 \$09	Bruner township Chadwick township East Benton township <i>Ozark city</i> Garrison township Lead Hill township Lincoln township <i>Clever city</i> ¹³ Linden township	540 358 255 2, 264 1, 087 205 122 1, 094 <i>273</i> 449	704 403 308 2,144 <i>961</i> 285 187 1,210 <i>291</i> 508	550 579 287 1, 961 885 287 193 1, 339 534 539
Fulton township ¹⁰ <i>Fulton city</i> ¹⁰ Juckson township <i>Auxvasse town</i> Liberty township McCredie township Nine Mile Prairie township Round Prairie township St. Aubert township	12, 143 10, 052 257 1, 259 507 423 562 512 330 1, 198	10, 589 8, 297 279 1, 233 490 488 519 664 480 1, 329	7,908 6,105 361 1,260 438 594 525 712 447	Hunter town	134 409 701 207	208 689 1,007 208 19,534 1,141 293 603 1,315	199 709 986 \$51 20,962 1,204 \$53 691	Linn township Logan township McOracken township North Galloway township Highlandville town Oldfield township Polk township Billings city Porter township Nixa city ¹³	372 305 452 802 46 206 1,545	586 318 496 930 76 279 1, 564 452 1, 391 870	527 304 563 873 1, 658 478 1, 272 307
Mokare town	477 414 1,883 7,861 799 151 1,338	544 445 2,019 8,971 1,017	1,288 575 503 1,319 9,142 1,223 1,797 214	East Lynne toom	204 149 805 450 527 798 309	236 169 874 450 566 850 850 802 528	1,426 \$57 162 1,081 553 586 863 \$79 0.003	Nixa cily ¹³ Seneca township Supth Galloway township Sparta township West Benton township Clark County	509 152 753 811 244 205 9,003	370 116 968 844 237 297 10, 166	307 132 886 907 £49 312 10, 254
Stoutland town Jackson township Jasper township Candenton town 11. Linn Creek town Macks Creek town Warren township.	192 418 266 3,061 1,142 162 1,428 108	1, 797 1, 797 1, 797 1, 792	2, 214 750 673 2, 401 	Everett township Grand River township	2, 530 954 441 57 1, 951 1, 233 587 2, 596	3,522 2,522 1,029 430 59 1,581 971 718	$\begin{array}{c} 3, 601 \\ g, g06 \\ 1, 134 \\ 470 \\ 71 \\ 1, 561 \\ g0g \\ 671 \\ 2, 707 \end{array}$	Olay township Des Moines township Wayland town. Polker township Grant township Jackson township Jeffarson township	543 762 <i>\$50</i> 401 259 709 321 2,511	634 807 <i>\$80</i> 532 307 808 353 2,602 <i>1,781</i>	728 815 <i>385</i> 563 331 811 358 2, 238 <i>1, 507</i> 300
Cape Girardeau County Apple Creek township Appleton town Daisy town Oak Ridge town Byrd township Jackson city Cape Girardeau township ¹² Cape Girardeau city ¹²	38, 397 1, 835 120 52 202 5, 055 5, 707 23, 109 21, 678	37, 775 1, 964 <i>119</i> <i>44</i> <i>185</i> 4, 541 <i>5, 113</i> 21, 568 <i>19, 426</i>	33, 203 2, 081 119 47 187 3, 930 8, 465	Pleasant Init city Polk township Strasburg township Raymore township Raymore town Sherman township Creighton township Cleveland township West Dolan township	- 2, 200 - 980 - 180 - 083 - 208 - 098 - 098 - 098 - 098 - 093 - 165 - 351	942 153 683 207 768 272 679 146 434	2, 330 1, 083 144 800 222 934 289 762 159 480	Addison township.         Sweet Home township.         Revere town.         Union township.         Vernon township.         Vernon township.         Washington township.         Wyaconda city (part).         Wyaconda township.	1, 84/ 358 537 180 543 522 465 533 86 1, 004	414 620 191 681 518 734 50 1,096	672 182 808 535 784 44 1, 221
Hildbile township Gordoneille town Whitewater town Burfordeille town Liberty township Randol township	1,453 180 187 623 88 459 1,313 1,776	154 175 746 79 565 1,513 2,339	129 223 719 93 530 1,415	West Line town	68 737 267 10,663	111 763 206 11, 697 1, 502 254 3, 978	106 775 227 11, 136 1, 353 247 3, 444	Luruy town	184 447 45, 221 8, 062 5, 805 814	202 467 30, 417 7, 277 4, 821 528	600 26, 811 6, 820 4, 565 576
Pocahontas town. Welch township. Della town. Randles town. Whitewater township. Carroll County	130 1, 878 453 169 896 15, 589	119 2, 059 <i>\$20</i> 172 860 17, 814	115 1,645 306 183 776 19,940	Box township       Eldorado Springs city       Cedar township       Jefferson township       Linn township       Stockton city       Madison township       Washington township	- 4,096 2,618 - 616 - 688 - 2,270 - 811 - 897 - 860	2, 342 794 891 2, 406 801 1, 110 1, 021	1, 917 773 950 2, 431 647 1, 148 1, 037	Mosby town. Gallatin township ¹⁸ Avondale city Birmingham town. Claycomo village ¹⁸ . Last Kanzas City town	24, 892 532 236 808 206 13, 797	218 218 12, 332 485 160 188 2, 688	200 8,877 452 192 183
Carrollton township Carrollton city (part) Cherry Valley township Combs township. Dewitt township. Egypt township Norborne city. Eugene township. Wakenda town. 10 CALLAWAXParts of Full	106 503 642 254 1,536 1,114 777 255	3, 532 227 602 830 514 1, 733 1, 259 938 255	1,190 1,228 266	Chariton County Bee Branch township Bowling Green township Datton town Brunswick township Chariton township Clark township Cockrell township ulton city in 1940. 1945. 1946. and 1	- 772 570 2,377 2,737 1,653 - 680 - 553 - 453	890 847 342 2,992 1,749 802 616	1,715 862 762	Kearney township Holt town (part) Kearney city Liberty township 18 Juberty city 18 Platte township Smithville town Washington township	1, 611 282 570 7, 436 4, 709 2, 401 947 819	1, 783 262 543 6, 034 3, 598 2, 276 772	1, 944 296 5, 933 3, 516 2, 513 902 718

¹⁰ CALLAWAY.—Parts of Fulton township annexed to Fulton city in 1940, 1945, 1946, and 1948.
 ¹¹ CAMDEN.—Climax Springs town incorporated in 1947. Parts of Osage township annexed to Camdenton town in 1948.
 ¹² CAPE GIRARDEAU.—Part of Cape Girardeau township annexed to Cape Girardeau city in 1947.
 ¹³ CLARE.—Alexandria town incorporated in 1948.
 ¹⁴ CLARE.—Claycomo village incorporated in 1948. Parts of Gallatin township annexed to Kansas City in 1950. Parts of Liberty township annexed to Liberty city in 1941 and 1947.

tehison township	$\begin{array}{c} 11,726\\ \hline 750\\ 350\\ 350\\ 350\\ 350\\ 350\\ 685\\ 64\\ 141\\ 519\\ 58\\ 64\\ 141\\ 519\\ 58\\ 64\\ 141\\ 519\\ 58\\ 64\\ 141\\ 519\\ 58\\ 64\\ 1,502\\ 180\\ 838\\ 1,502\\ 180\\ 27,505\\ 25,464\\ 1,502\\ 180\\ 27,505\\ 25,009\\ 1,888\\ 1,505\\ 25,009\\ 1,888\\ 1,505\\ 25,009\\ 1,888\\ 1,505\\ 25,009\\ 1,888\\ 1,505\\ 25,009\\ 1,888\\ 1,505\\ 25,009\\ 1,888\\ 1,505\\ 25,009\\ 1,888\\ 1,505\\ 25,009\\ 1,888\\ 1,505\\ 25,009\\ 1,888\\ 1,505\\ 25,009\\ 1,888\\ 1,505\\ 25,009\\ 1,888\\ 1,505\\ 25,009\\ 1,888\\ 1,505\\ 25,009\\ 1,888\\ 1,505\\ 25,009\\ 1,888\\ 1,606\\ 84,00\\ 1,304\\ 16,608\\ 10,008\\ 10,008\\ 10,008\\ 10,008\\ 10,008\\ 10,008\\ 10,008\\ 10,008\\ 10,008\\ 10,008\\ 10,008\\ 10,008\\ 10,008\\ 10,008\\ 10,008\\ 10,008\\ 10,008\\ 10,008\\ 10,008\\ 10,008\\ 10,008\\ 10,008\\ 10,008\\ 10,008\\ 10,008\\ 10,008\\ 10,008\\ 10,008\\ 10,008\\ 10,008\\ 10,008\\ 10,008\\ 10,008\\ 10,008\\ 10,008\\ 10,008\\ 10,008\\ 10,008\\ 10,008\\ 10,008\\ 10,008\\ 10,008\\ 10,008\\ 10,008\\ 10,008\\ 10,008\\ 10,008\\ 10,008\\ 10,008\\ 10,008\\ 10,008\\ 10,008\\ 10,008\\ 10,008\\ 10,008\\ 10,008\\ 10,008\\ 10,008\\ 10,008\\ 10,008\\ 10,008\\ 10,008\\ 10,008\\ 10,008\\ 10,008\\ 10,008\\ 10,008\\ 10,008\\ 10,008\\ 10,008\\ 10,008\\ 10,008\\ 10,008\\ 10,008\\ 10,008\\ 10,008\\ 10,008\\ 10,008\\ 10,008\\ 10,008\\ 10,008\\ 10,008\\ 10,008\\ 10,008\\ 10,008\\ 10,008\\ 10,008\\ 10,008\\ 10,008\\ 10,008\\ 10,008\\ 10,008\\ 10,008\\ 10,008\\ 10,008\\ 10,008\\ 10,008\\ 10,008\\ 10,008\\ 10,008\\ 10,008\\ 10,008\\ 10,008\\ 10,008\\ 10,008\\ 10,008\\ 10,008\\ 10,008\\ 10,008\\ 10,008\\ 10,008\\ 10,008\\ 10,008\\ 10,008\\ 10,008\\ 10,008\\ 10,008\\ 10,008\\ 10,008\\ 10,008\\ 10,008\\ 10,008\\ 10,008\\ 10,008\\ 10,008\\ 10,008\\ 10,008\\ 10,008\\ 10,008\\ 10,008\\ 10,008\\ 10,008\\ 10,008\\ 10,008\\ 10,008\\ 10,008\\ 10,008\\ 10,008\\ 10,008\\ 10,008\\ 10,008\\ 10,008\\ 10,008\\ 10,008\\ 10,008\\ 10,008\\ 10,008\\ 10,008\\ 10,008\\ 10,008\\ 10,008\\ 10,008\\ 10,008\\ 10,008\\ 10,008\\ 10,008\\ 10,008\\ 10,008\\ 10,008\\ 10,008\\ 10,008\\ 10,008\\ 10,008\\ 10,008\\ 10,008\\ 10,008\\ 10,008\\ 10,008\\ 10,008\\ 10,008\\ 10,008\\ 10,008\\ 10,008\\ 10,008\\ 10,008\\ 10,008\\ 10,008\\ 10,008\\ 10,008\\ 10,008\\ 10,008\\ 10,008\\ 10,008\\ 10,008\\ 10,008\\ 10,008\\ 10,008\\ 10,008\\ 10,008\\ 10,008\\ 10,$	13, 261 933 886 2, 603 1, 915 7, 61 126 637 64 1, 915 7, 61 126 840 2, 041 1, 041 1, 041 1, 75 64 34, 351 5, 612 34, 912 1, 799 252 87 27, 233 24, 265 1, 223 1, 257 27, 213 1, 018 1, 001 1, 0	13, 505 944 378 417 2, 485 1, 672 870 850 158 678 678 678 678 678 678 678 678 678 67	Dade County-Con. Pilgrim township Polk township Rock Prairie township Everton city Sac township South township South township Dadeville city Washington township Jackson township Jackson township Jackson township Jackson township Jackson township Jackson township South Greenfield town Dallas County Grant township Jackson township Jackson township South different township Backson township South Benton township Sheridan township Sheridan township South Benton township Bufalo city (part). Bufalo city (pa	208 449 186 10, 392 936 1, 141 935 815 <i>\$59</i> 403 2, 116 <i>904</i> 610 530 1, 248	284 704 905 <i>368</i> 854 854 855 <i>248</i> <i>555</i> <i>210</i> 1,007 1,229 1,229 956 627 2,014 <i>615</i> 675 641	, 255 801 1,085 865 865 875 431 664 <i>272</i> 618 <i>253</i> 10,541 902 1,116 964 850 944 850 506 1,745 <i>553</i> 667 611	Douglas County	12, 638 3,000 <i>I</i> , 611 545 244 473 373 305 544 394 431 343 291 531 307 307 307 307 429 255 420 496 393 393	$\begin{array}{c ccccccccccccccccccccccccccccccccccc$	13, 959 2, 079 1, 041 662 336 472 403 320 097 539 458 330 721 543 578 502 504 094 534
Gover city "         Gover city "         Binton township	\$50           348           2,277           1,652           688           64           141           519           58           657           1,630           888           1629           35,464           1,502           180           27,505           25,009           1,560           24,88           1,519           35,464           1,502           1,509           1,509           27,505           57,009           1,503           1,509           1,509           1,500           27,505           57,009           1,500           2,500           1,304	\$866           362           366           366           361           1,916           631           58           631           58           840           2,041           1,049           175           673           4,351           3,512           34,912           1,799           252           27,233           24,828           1,557           271           1,001	378 445 445 487 870 85 158 678 678 678 678 678 678 678 678 678 67	Polk township.         Rock Prairie township.         Everton city.         Sac township.         South township.         South township.         South township.         South township.         Dadeville city.         Washington township.         South Greenfield town.         Dallas County.         Grant township.         Jackson township.         Jackson township.         Jackson township.         Jackson township.         Backson township.         Backson township.         Backson township.         Backson township.         Backson township.         Sheridan township.         Buffalo city (part).         Sherman township.         Sherman township.         Buffalo city (part).         South Benton township.         Buffalo city (part).         Washington township.	579 905 <i>S06</i> 700 302 332 474 <i>208</i> 449 <i>186</i> <b>10, 392</b> <b>936</b> <b>1, 141</b> <b>935</b> <b>815</b> <i>859</i> 403 <b>2, 116</b> <i>904</i> <i>904</i> <i>904</i> <i>904</i> <i>904</i> <i>904</i> <i>905</i> <i>309</i> <i>1, 248</i>	704 905 <i>308</i> 854 373 425 625 <i>248</i> 555 <i>210</i> 11, 523 1,007 1,297 1,297 1,297 1,297 2,014 <i>615</i> 675	801 1,085 <i>308</i> 865 375 431 664 <i>272</i> 618 <i>255</i> 10,541 902 1,116 902 1,116 902 1,745 556 1,745 667	Ara city	1, 611 545 244 473 375 544 394 431 343 291 531 531 531 537 429 496 496 333	$\begin{array}{c} 1,  \$93\\ 804\\ 328\\ 613\\ 437\\ 396\\ 681\\ 532\\ 567\\ 427\\ 280\\ 716\\ 655\\ 615\\ 526\\ 716\\ 555\\ 615\\ 526\\ 716\\ 555\\ \end{array}$	1,041 662 336 472 403 320 697 539 458 498 3300 721 543 578 502 504 094 534
oncord township	$\begin{array}{c} {}^{3}348\\ {}^{2},277\\ {}^{7},655\\ {}^{1},688\\ {}^{6},68\\ {}^{1},41\\ {}^{1},519\\ {}^{5},8\\ {}^{6},68\\ {}^{6},838\\ {}^{1},652\\ {}^{6},64\\ {}^{2},5,464\\ {}^{1},602\\ {}^{1},802\\ {}^{1},602\\ {}^{1},602\\ {}^{1},602\\ {}^{1},602\\ {}^{1},602\\ {}^{1},602\\ {}^{1},602\\ {}^{1},602\\ {}^{1},602\\ {}^{1},602\\ {}^{1},602\\ {}^{1},602\\ {}^{1},602\\ {}^{1},602\\ {}^{1},602\\ {}^{1},602\\ {}^{1},602\\ {}^{1},602\\ {}^{1},602\\ {}^{1},602\\ {}^{1},602\\ {}^{1},602\\ {}^{1},602\\ {}^{1},602\\ {}^{1},602\\ {}^{1},602\\ {}^{1},602\\ {}^{1},602\\ {}^{1},602\\ {}^{1},602\\ {}^{1},602\\ {}^{1},602\\ {}^{1},602\\ {}^{1},602\\ {}^{1},602\\ {}^{1},602\\ {}^{1},602\\ {}^{1},602\\ {}^{1},602\\ {}^{1},602\\ {}^{1},602\\ {}^{1},602\\ {}^{1},602\\ {}^{1},602\\ {}^{1},602\\ {}^{1},602\\ {}^{1},602\\ {}^{1},602\\ {}^{1},602\\ {}^{1},602\\ {}^{1},602\\ {}^{1},602\\ {}^{1},602\\ {}^{1},602\\ {}^{1},602\\ {}^{1},602\\ {}^{1},602\\ {}^{1},602\\ {}^{1},602\\ {}^{1},602\\ {}^{1},602\\ {}^{1},602\\ {}^{1},602\\ {}^{1},602\\ {}^{1},602\\ {}^{1},602\\ {}^{1},602\\ {}^{1},602\\ {}^{1},602\\ {}^{1},602\\ {}^{1},602\\ {}^{1},602\\ {}^{1},602\\ {}^{1},602\\ {}^{1},602\\ {}^{1},602\\ {}^{1},602\\ {}^{1},602\\ {}^{1},602\\ {}^{1},602\\ {}^{1},602\\ {}^{1},602\\ {}^{1},602\\ {}^{1},602\\ {}^{1},602\\ {}^{1},602\\ {}^{1},602\\ {}^{1},602\\ {}^{1},602\\ {}^{1},602\\ {}^{1},602\\ {}^{1},602\\ {}^{1},602\\ {}^{1},602\\ {}^{1},602\\ {}^{1},602\\ {}^{1},602\\ {}^{1},602\\ {}^{1},602\\ {}^{1},602\\ {}^{1},602\\ {}^{1},602\\ {}^{1},602\\ {}^{1},602\\ {}^{1},602\\ {}^{1},602\\ {}^{1},602\\ {}^{1},602\\ {}^{1},602\\ {}^{1},602\\ {}^{1},602\\ {}^{1},602\\ {}^{1},602\\ {}^{1},602\\ {}^{1},602\\ {}^{1},602\\ {}^{1},602\\ {}^{1},602\\ {}^{1},602\\ {}^{1},602\\ {}^{1},602\\ {}^{1},602\\ {}^{1},602\\ {}^{1},602\\ {}^{1},602\\ {}^{1},602\\ {}^{1},602\\ {}^{1},602\\ {}^{1},602\\ {}^{1},602\\ {}^{1},602\\ {}^{1},602\\ {}^{1},602\\ {}^{1},602\\ {}^{1},602\\ {}^{1},602\\ {}^{1},602\\ {}^{1},602\\ {}^{1},602\\ {}^{1},602\\ {}^{1},602\\ {}^{1},602\\ {}^{1},602\\ {}^{1},602\\ {}^{1},602\\ {}^{1},602\\ {}^{1},602\\ {}^{1},602\\ {}^{1},602\\ {}^{1},602\\ {}^{1},602\\ {}^{1},602\\ {}^{1},602\\ {}^{1},602\\ {}^{1},602\\ {}^{$	362 2,603 <i>I</i> ,916 <i>I</i> ,916 <i>I</i> ,916 <i>S</i> <i>S</i> <i>S</i> <i>S</i> <i>S</i> <i>S</i> <i>S</i> <i>S</i> <i>S</i> <i>S</i>	417 2,485 1,672 1,672 870 856 158 678 678 61 023 2,057 940 806 807 4,324 4,324 4,324 1,805 1,805 1,805 1,17 23,445 8,456 2,156 1,217 1,379	Everton city	\$366           700           302           332           474           208           474           208           41           186           10, 392           936           1, 141           9,316           2,116           904           904           904           904           904           904           904           904           904           904           904           904           904           904           904           904           904           904           905	368         854           373         425           625         248           555         \$10           11, 523         1,007           1,297         1,229           956         627           2,014         6175	\$68 865 375 431 664 <i>272</i> 618 <i>255</i> 10,541 902 1,116 944 850 506 1,745 555 667	Boone township Brown township Brush Creek township Bryan township Campbell township Cass township Champion township Clay township Clinton township Findley township Lincoln township McKinley township McKurtey township Miller township Spencer township	545 244 473 373 305 544 394 431 343 291 531 397 429 255 420 496 255 420 333	$\begin{array}{c} 804\\ 328\\ 613\\ 437\\ 396\\ 681\\ 532\\ 567\\ 427\\ 280\\ 716\\ 655\\ 615\\ 526\\ 716\\ 555\\ 615\\ 526\\ 716\\ 555\\ \end{array}$	662 336 472 403 329 697 539 458 408 330 721 543 578 502 504 094 534
Iardin township	688 684 141 519 988 657 1, 630 852 639 4, 209 3, 446 35, 464 35, 464 35, 464 35, 464 1, 502 180 64 27, 505 25, 099 1, 888 1, 566 24, 8 1, 566 25, 609 1, 885 25, 885 1, 885 25, 885 1, 885 1	1,915 767 61 126 638 840 2,041 1,040 175 633 4,351 5,612 34,912 1,799 2525 87 27,233 24,262 1,557 27,13 1,657 27,11 1,010	1,672 870 85 158 678 61 923 2,057 840 807 4,324 3,403 805 805 805 1,805 23,445 1,205 23,445 1,379	South township	302 332 474 208 449 186 10, 392 936 1, 141 935 815 815 815 815 815 815 815 815 815 81	373 425 625 <i>248</i> 555 <i>210</i> 11, 523 1, 007 1, 297 1, 229 956 627 2, 014 <i>615</i> 675	375 431 664 <i>272</i> 618 <i>255</i> 10, 541 902 1, 116 984 850 506 1, 745 <i>563</i> 667	Bryan township Buchanan township Campbell township Champion township Clay township Clinton township Findley township Lincoln township McKinley township McKurtrey township Miller township Spencer township Spencer township	473 373 305 544 394 431 343 291 531 397 429 255 420 420 393	$\begin{array}{r} 437\\ 396\\ 681\\ 532\\ 567\\ 427\\ 280\\ 716\\ 655\\ 615\\ 415\\ 526\\ 716\\ 555\\ \end{array}$	472 403 320 697 539 458 408 330 721 543 578 502 504 694 534
Iardin township	688 684 141 519 988 657 1, 630 852 639 4, 209 3, 446 35, 464 35, 464 35, 464 35, 464 1, 502 180 64 27, 505 25, 099 1, 888 1, 566 24, 8 1, 566 25, 609 1, 885 25, 885 1, 885 25, 885 1, 885 1	767 61 126 631 58 840 2,041 1,040 175 673 4,351 5,612 34,912 1,799 252 87 27,233 84,968 1,323 1,557 27,233 84,668 1,323 1,557 27,1 1,618	870 856 158 678 678 678 678 678 607 805 807 4,324 807 4,324 8,403 80,848 1,804 801 117 23,445 20,566 21,566 21,576 801 1,217 1,379	South township	474 208 449 186 10, 392 936 1, 141 935 815 859 403 2, 116 904 610 530 1, 248	425 625 <i>248</i> 555 <i>210</i> 11, 523 1, 007 1, 297 1, 229 956 627 2, 014 <i>615</i> 675	$\begin{array}{r} 431\\ 664\\ g72\\ 018\\ g55\\ 10, 541\\ \hline 902\\ 1, 116\\ 984\\ 850\\ \hline 506\\ 1, 745\\ 553\\ 667\\ \end{array}$	Bryan township Buchanan township Campbell township Champion township Clay township Clinton township Findley township Lincoln township McKinley township McKinley township McMurtrey township Miller township Spencer township	373 305 544 394 431 343 291 531 397 429 255 420 255 420 496 393	$\begin{array}{r} 437\\ 396\\ 681\\ 532\\ 567\\ 427\\ 280\\ 716\\ 655\\ 615\\ 415\\ 526\\ 716\\ 555\\ \end{array}$	403 329 697 539 458 498 330 721 543 578 502 504 694 534
Correspondence         Trimble lown.         nekson township.         Holt lown (part).         .adhrop township.         .adhrop township.         .adhrop township.         .adhrop township.         .adhrop township.         .adhrop city.         ?latto township.         .adhrop township.         .adhrop township.         Cole County.         Cole County.         Blark township.         .derton township ".         .derton township.         .dertown town.         .doreau township.         .dore	141 519 38 657 1,630 888 162 639 4,209 8,446 35,464 1,502 180 64 27,505 25,009 1,888 25,009 1,888 1,566 24,8 1,566 24,8 1,566 2,48 1,502 1,894	126 631 58 840 2,041 1,040 175 673 4,351 5,512 34,912 1,799 87 27,233 84,802 1,223 1,557 2711 1,018	138 678 61 923 2,057 30,057 30,057 30,057 30,057 30,057 30,057 30,057 30,057 30,057 30,057 30,057 30,057 30,057 30,057 30,057 30,057 30,057 30,057 30,057 30,057 30,057 30,057 30,057 30,057 30,057 30,057 30,057 30,057 30,057 30,057 30,057 30,057 30,057 30,057 30,057 30,057 30,057 30,057 30,057 30,057 30,057 30,057 30,057 30,057 30,057 30,057 30,057 30,057 30,057 30,057 30,057 30,057 30,057 30,057 30,057 30,057 30,057 30,057 30,057 30,057 30,057 30,057 30,057 30,057 30,057 30,057 30,057 30,057 30,057 30,057 30,057 30,057 30,057 30,057 30,057 30,057 30,057 30,057 30,057 30,057 30,057 30,057 30,057 30,057 30,057 30,057 30,057 30,057 30,057 30,057 30,057 30,057 30,057 30,057 30,057 30,057 30,057 30,057 30,057 30,057 30,057 30,057 30,057 30,057 30,057 30,057 30,057 30,057 30,057 30,057 30,057 30,057 30,057 30,057 30,057 30,057 30,057 30,057 30,057 30,057 30,057 30,057 30,057 30,057 30,057 30,057 30,057 30,057 30,057 30,057 30,057 30,057 30,057 30,057 30,057 30,057 30,057 30,057 30,057 30,057 30,057 30,057 30,057 30,057 30,057 30,057 30,057 30,057 30,057 30,057 30,057 30,057 30,057 30,057 30,057 30,057 30,057 30,057 30,057 30,057 30,057 30,057 30,057 30,057 30,057 30,057 30,057 30,057 30,057 30,057 30,057 30,057 30,057 30,057 30,057 30,057 30,057 30,057 30,057 30,057 30,057 30,057 30,057 30,057 30,057 30,057 30,057 30,057 30,057 30,057 30,057 30,057 30,057 30,057 30,057 30,057 30,057 30,057 30,057 30,057 30,057 30,057 30,057 30,057 30,057 30,057 30,057 30,057 30,057 30,057 30,057 30,057 30,057 30,057 30,057 30,057 30,057 30,057 30,057 30,057 30,057 30,057 30,057 30,057 30,057 30,057 30,057 30,057 30,057 30,057 30,057 30,057 30,057 30,057 30,057 30,057 30,057 30,057 30,057 30,057 30,057 30,057 30,057 30,057 30,057 30,057 30,057 30,057 30,057 30,057 30,057 30,057 30,057 30,057 30,057 30,057 30,057 30,057 30,057 30,057 30,057 30,057 30,057 30,057 30,057 30,057 30,057 30,057 30,057 30,057 30,057 30,057 30,057 30,057 30,057 30,057 30,057 30,057 30,057 30,057 30,057 30,057 30,057 30,057 30,057 30,057 30,057 30,057 30,057 30	Dadavitle city	208 449 186 10, 392 936 1, 141 935 815 <i>\$59</i> 403 2, 116 <i>904</i> 610 530 1, 248	248 555 210 11, 523 1, 007 1, 297 1, 297 1, 297 1, 297 2, 014 615 675	272 618 253 10, 541 902 1, 116 984 850 506 1, 745 553 667	Clay township Clinton township Findley township Lackson township McKinley township McKinley township Miller township Miller township Spencer township	544 394 431 343 291 531 397 429 255 420 496 393	681 532 567 427 280 710 655 615 415 526 716 555	697 539 458 498 330 721 543 578 502 504 694 534
nekson township	519 38 657 1,630 162 639 4,209 5,446 35,464 1,502 180 64 27,505 25,009 1,888 1,509 28,48 1,509 1,880 1,509 1,800 1,800 1,502 1,630 1,630 1,630 1,630 1,630 1,630 1,630 1,630 1,630 1,630 1,630 1,630 1,630 1,630 1,630 1,630 1,630 1,630 1,630 1,630 1,630 1,630 1,630 1,630 1,630 1,630 1,630 1,630 1,630 1,630 1,630 1,630 1,630 1,630 1,630 1,630 1,640 1,650 1,650 1,650 1,650 1,650 1,650 1,650 1,650 1,650 1,650 1,650 1,650 1,650 1,650 1,650 1,650 1,650 1,650 1,650 1,650 1,650 1,650 1,650 1,650 1,650 1,650 1,650 1,500 1,500 1,500 1,500 1,500 1,500 1,500 1,500 1,500 1,500 1,500 1,500 1,500 1,500 1,500 1,500 1,500 1,500 1,500 1,500 1,500 1,500 1,500 1,500 1,500 1,500 1,500 1,500 1,500 1,500 1,500 1,500 1,500 1,500 1,500 1,500 1,500 1,500 1,500 1,500 1,500 1,500 1,500 1,500 1,500 1,500 1,500 1,500 1,500 1,500 1,500 1,500 1,500 1,500 1,500 1,500 1,500 1,500 1,500 1,500 1,500 1,500 1,500 1,500 1,500 1,500 1,500 1,500 1,500 1,500 1,500 1,500 1,500 1,500 1,500 1,500 1,500 1,500 1,500 1,500 1,500 1,500 1,500 1,500 1,500 1,500 1,500 1,500 1,500 1,500 1,500 1,500 1,500 1,500 1,500 1,500 1,500 1,500 1,500 1,500 1,500 1,500 1,500 1,500 1,500 1,500 1,500 1,500 1,500 1,500 1,500 1,500 1,500 1,500 1,500 1,500 1,500 1,500 1,500 1,500 1,500 1,500 1,500 1,500 1,500 1,500 1,500 1,500 1,500 1,500 1,500 1,500 1,500 1,500 1,500 1,500 1,500 1,500 1,500 1,500 1,500 1,500 1,500 1,500 1,500 1,500 1,500 1,500 1,500 1,500 1,500 1,500 1,500 1,500 1,500 1,500 1,500 1,500 1,500 1,500 1,500 1,500 1,500 1,500 1,500 1,500 1,500 1,500 1,500 1,500 1,500 1,500 1,500 1,500 1,500 1,500 1,500 1,500 1,500 1,500 1,500 1,500 1,500 1,500 1,500 1,500 1,500 1,500 1,500 1,500 1,500 1,500 1,500 1,500 1,500 1,500 1,500 1,500 1,500 1,500 1,500 1,500 1,500 1,500 1,500 1,500 1,500 1	631 58 840 2,041 1,049 175 673 4,351 3,512 3,512 3,512 3,512 3,512 3,512 3,512 3,552 1,799 252 87 27,233 84,868 1,557 271 1,610 100	678 61 923 2,057 806 807 4,324 3,403 30,848 1,895 201 17 23,445 21,596 1,217 1,379	South Greenfield town Dallas County Jackson township Jaspor township Lincoln township Willer township North Benton township Buffalo city (part). Sheridan township Sheridan township Sheridan township Buffalo city (part). Buffalo city (part). Buffalo city (part).	186 10, 392 936 1, 141 935 815 <i>\$59</i> 403 2, 116 904 610 530 1, 248	565 210 11, 523 1, 007 1, 297 1, 297 1, 229 956 627 2, 014 615 675	618 255 10, 541 902 1, 116 984 850 506 1, 745 553 667	Clay township Clinton township Findley township Lackson township McKinley township McKinley township Miller township Miller township Spencer township	394 431 343 291 531 397 429 255 420 496 393	$532 \\ 567 \\ 427 \\ 280 \\ 710 \\ 655 \\ 615 \\ 415 \\ 526 \\ 716 \\ 555 \\ \end{cases}$	539 458 330 721 543 578 504 504 094 534
Holl lown (part)	657 1, 630 <i>888</i> <i>162</i> 639 4, 209 <i>8</i> , <i>4</i> ,46 <b>35</b> , 464 <b>35</b> , 464 <b>35</b> , 464 <b>35</b> , 464 <b>27</b> , 605 <i>85</i> ,099 1, 888 <b>28</b> ,88 <b>1</b> ,506 <i>84</i> ,8 <b>1</b> ,506 <i>84</i> ,8 <b>1</b> ,506 <b>1</b> ,806 <i>84</i> ,8 <b>1</b> ,506 <b>1</b> ,806 <b>1</b> ,80	840 2,041 1,049 175 673 4,351 5,512 34,912 1,799 252 87 27,233 24,968 1,323 1,557 271 1,618 100	923 2,057 940 205 807 4,324 3,403 30,848 1,895 201 117 23,445 \$1,596 1,217 1,379	Dallas County	10, 392 936 1, 141 935 815 <i>\$59</i> 403 2, 116 <i>904</i> 610 530 1, 248	11, 523 1, 007 1, 297 1, 229 956 627 2, 014 615 675	10, 541 902 1, 116 984 850 506 1, 745 <i>55</i> 3 667	Clay township Clinton township Findley township Lackson township McKinley township McKinley township Miller township Miller township Spencer township	343 291 531 397 429 255 420 496 393	$\begin{array}{r} 427\\ 280\\ 710\\ 655\\ 615\\ 415\\ 526\\ 716\\ 555\end{array}$	498 330 721 543 578 502 504 094 534
Athrop township	1, 630 <i>162</i> 639 4, 200 <i>3</i> , 4/4 35, 4/64 1, 502 <i>180</i> <i>1</i> , 502 <i>180</i> <i>1</i> , 503 <i>1</i> , 566 <i>1</i> , 366 <i>1</i> , 3	2,041 <i>I</i> ,049 <i>I</i> 775 673 4,351 3,612 <i>S</i> ,612 <i>S</i> ,612 <i>S</i> ,929 <i>8</i> 7 27,223 <i>8</i> 7 27,223 <i>8</i> 7 27,223 <i>8</i> 7 27,223 <i>1</i> ,557 <i>8</i> 7 <i>1</i> ,618 <i>100</i>	2, 057 <i>940</i> <i>805</i> 807 4, 324 <i>3</i> , 403 30, 848 1, 895 <i>201</i> <i>117</i> 23, 445 <i>21, 596</i> 1, 217 1, 379	Grant township Jackson township Jasper township Lincoln township Urbana village ²⁰ Miller township Buffalo city (part) Sheridan township Sherman township Sherman township South Benton township Buffalo city (part) Washington township	936 1, 141 935 815 <i>359</i> 403 2, 116 <i>904</i> 610 530 1, 248	1,0071,2971,2299566272,014615675	902 1, 116 984 850 506 1, 745 <i>553</i> 667	McKinley township McKurtey township Miller township Richland township Spencer township	291 531 397 429 255 420 496 393	280 716 655 615 415 526 716 555	330 721 543 578 502 504 094 534
Lathrop eity	888 162 639 4,209 3,446 35,464 1,502 180 27,505 25,009 1,888 1,566 2,488 1,566 2,488 1,566 2,488 1,566 2,488 1,596 1,394	1,040 175 673 4,351 5,612 34,912 1,799 252 87 27,233 24,268 1,323 1,623 271 1,618 100	940 205 807 4,324 3,403 30,848 1,895 201 117 23,445 21,596 1,217 1,379	Jackson township Jaspor township Lincoln township Willer township North Benton township Buffalo city (part) Sheridan township Sherman township South Benton township Buffalo city (part) Washington township	1, 141 935 815 <i>\$59</i> 403 2, 116 <i>904</i> 610 530 1, 248	1, 297 1, 229 956 627 2, 014 <i>615</i> 675	1, 116 984 850 506 1, 745 553 667	McKinley township McKurtey township Miller township Richland township Spencer township	531 397 429 255 420 496 393	$716 \\ 655 \\ 615 \\ 415 \\ 526 \\ 716 \\ 555$	721 543 578 502 504 694 534
Platto township	639 4, 209 8, 446 35, 464 1, 592 180 64 27, 505 \$5, 099 1, 888 1, 569 \$5, 099 1, 888 1, 569 1, 394	175 673 4,351 5,612 34,912 1,709 252 87 27,233 24,268 1,323 1,557 27,1 1,618 100	807 4, 324 3, 403 30, 848 1, 895 <i>201</i> <i>117</i> 23, 445 <i>21, 596</i> 1, 217 1, 379	Jasper township.         Lincoln township.         Urbana village ²⁰ Miller township.         Buffalo city (part).         Sheridan township.         Sherman township.         South Benton township.         Buffalo city (part).         Sherman township.         Sherman township.         Washington township.	935 815 <i>\$59</i> 403 2, 116 <i>904</i> 610 530 1, 248	1, 229 956 627 2, 014 <i>615</i> 675	984 850 506 1,745 <i>553</i> 667	McKinley township McKurtey township Miller township Richland township Spencer township	429 255 420 496 393		578 502 504 694 534
thoul township         Cameron city (part)         Cole County         Blark township         Blark township         Henley town         efferson township         Jefferson City         Aberty township         Cole county         Oreau township         Contextown town         Moreau township         Lohmann town         Sage township         Sage township         Blackwater township	4, 209 <i>S</i> , 446 35, 464 1, 592 <i>180</i> 64 27, 505 <i>25,099</i> 1, 888 1, 588 1, 588 <i>1</i> , 519 <i>123</i> <i>356</i> 1, 394	4, 351 <i>S</i> , <i>612</i> 34, 912 1, 799 <i>252</i> 87 27, 233 <i>24, 208</i> 1, 323 1, 557 <i>271</i> 1, 618 <i>100</i>	4, 324 <i>S</i> , 403 30, 848 1, 895 <i>201</i> <i>117</i> 23, 445 <i>21</i> , <i>596</i> 1, 217 1, 379	Lincoln township Urbana village ²⁰ Miller township Buffalo city (part) Sheridan township Sherman township South Benton township Buffalo city (part) Washington township	815 359 403 2,116 904 610 530 1,248	956 627 2, 014 <i>615</i> 675	850 506 1,745 <i>553</i> 667	Spencer township	420 496 393	526 716 555	504 694 534
Cole County	35, 464 1, 502 180 64 27, 505 \$5,099 1, 888 1, 566 \$48 1, 569 125 556 1, 394	34, 912 1, 799 <i>252</i> 87 27, 233 <i>24, 208</i> 1, 323 1, 557 <i>271</i> 1, 618 <i>100</i>	30, 848 1, 895 201 117 23, 445 21, 596 1, 217 1, 379	Burdia township Sheridan township South Benton township Buffalo city (part) Washington township	610 530 1, 248	2, 014 615 675	1,745 553 667	Spencer township	496 393	716 555	694 534
lark township	1, 592 180 64 27, 505 \$5,099 1,888 1,566 \$48 1,566 \$48 1,519 125 \$56 1,394	1,799 252 87 27,233 24,268 1,323 1,557 271 1,618 100	1,895 201 117 23,445 21,596 1,217 1,379	Burdia township Sheridan township South Benton township Buffalo city (part) Washington township	610 530 1, 248	2, 014 615 675	1,745 553 667	Spencer township		555 606	534
Eugene toron	180 64 27, 505 25, 099 1, 888 1, 506 248 1, 519 125 556 1, 394	232 87 27,233 24,268 1,323 1,557 271 1,618 100	201 117 23,445 21,596 1,217 1,379	Burdia township Sheridan township South Benton township Buffalo city (part) Washington township	610 530 1, 248	675	667 511		700		
Eugene town	180 64 27, 505 25, 099 1, 888 1, 506 248 1, 519 125 556 1, 394	232 87 27,233 24,268 1,323 1,557 271 1,618 100	201 117 23,445 21,596 1,217 1,379	South Benton township Buffalo city (part) Washington township	1,248	641	511				
efferson township ¹⁷	27, 505 25, 099 1, 888 1, 506 248 1, 519 123 556 1, 394	27,233 24,268 1,323 1,557 271 1,618 100	23,445 21,596 1,217 1,379	Buffalo city (part)				Spring Creek township	684 603	886 816	652 748
Aberty township darion township Centertown town Moreau township Lohmann town Russellible town Sago township Cooper County Blackwater township	1,888 1,566 <i>248</i> 1,519 <i>123</i> <i>556</i> 1,394	1,323 1,557 <i>271</i> 1,618 <i>100</i>	1,217 1,379	Washington township		1, 291	1, 216 <i>282</i>	Walls township Washington township	674	828 520	713 471
darion township Centertown town Moreau township Lohmann town Russellville town Sage township Cooper County Blackwater township	248 1, 519 <i>123</i> <i>536</i> 1, 394	1,557 271 1,618 100	1, 379 <i>259</i>	Wushington township	309 756	<i>305</i> 730	<i>282</i> 998	Wood township	377		
Centertown lown	248 1, 519 <i>123</i> <i>536</i> 1, 394	1,618 <i>100</i>	259	Wilson township		1,056	1,046	Dunklin County	45, 329	44, 957	35, 79
Lohmann town Russettville town Dange township Cooper County Blackwater township	123 336 1,394	100		Daviess County	11, 180	13, 398	14, 424	Buffalo township	3,015	3, 612	4,00
Lohmann town Russettville town Dange township Cooper County Blackwater township	<i>556</i> 1, 394		1,646					Cardwell city	952	<i>913</i> 6, 840	861 4, 225
Sage township Cooper County Blackwater township	1,394	\$19	107 313	Benton township Pattonsburg city	1,405 885	1,671 1,017	1,744 1,009	Clay township Hornersville town	875	964	. 87
Cooper CountyBlackwater township		1,382	1,266	Colfax township	. 745	918	936	Rives town 22	166 6,068	4, 985	3, 98
Blackwater township		18,075	19, 522	Winston town Grand River township	- 278	<i>581</i> 938	<i>\$14</i> 1,067	Malden city 23	3,396	2,673	2.02
				Jameson town	. 185	223	260 347	Hornersville town ²² Rives town ³² Cotton Hill township ²³ Malden city ³³ Freeborn township. Clarkton city Holcomb township. Gibson town. Holcomb city ²² Vhite Oak town.	2,270	2, 100 733	1,93
	632 <i>515</i>	850 \$89	990 506	Harrison township	166	257 925	1,063	Holcomb township	2,626	2, 921 144 888	2,68
Blackwaler town	7.679	7,090	7.510	Lock Springs tonn	1 137	191	209	Gibson town	117	144 388	10 34 12
Boonville city	6,686 800	6,089 892	6, 435 969	Jamesport township Jamesport city	- 1,155 - 720	$1,252 \\ 761$	1, 405 <i>839</i>	White Oak town	. 91	136	12
Boonville city Clark Fork township Clear Creek township	635	772	944	11	1	682	668	Independence township 23	14,436	13, 241	8,91
Pleasant (Freen town	24 1,262	<i>39</i> 1, 516	29 1,575	Jefferson township Altamont town (part)	_ 9	7		Kennett city 22	8,685	6, 335 6, 220	4,12
Kelly township Bunceton city	556	648	693	Liberty township Altamont town (part)	- 679	897 267	882 272	Salem township	5,683 679	489	25
Bunceton city Lamine township	501	628	871	Lincoln township	-1 382	495	560	Independence township ²³ Kennett city ²¹ Arbyrd city Hollywood town Senath city Union township Campbell city	- 79 - 1,528	1,261	1.08
Lebanan township	481	635	714	Marion township	- 529	734 495	889 539	Union township	5,098	5,038 1,786	
North Moniteau township Otterville township	326 875	434 932	517 1,027	Colom township	- 670	718	861 275	Campbell city	_ 1,931	1,780	
Olterville city 18	414	430	<i>421</i> 811	Salem township	- 253	245 549	597	Franklin County	_ 36, 046	33, 868	30, 51
Palestine township Pilot Grove township	634 1,232	714	1,338	11		2,322	2, 265	Boouf township	1, 557	1,815	1,8
Pilot Grove cily	635	$1,418 \\ 748 \\ 763$	654 826	Union township	2,217	1,642	1,504	Berger city 23	4,754	£13 4,222	29
Prairie Home township	578 208	251	209	Gallatin city Washington township	- 444	545	601	Pacific city (part)	1,964	1.666	1.40
		1,031	956	De Kalb County		9, 751	10, 270	Boeuf township Berger city ²³ Boles township Pacific city (part) Boone township Gerald town	2,537	2,749	2, 63 8. 10
Saline township	137	178	157	t demonship	744	890	883	Leslie town Calvey township	- 489	130 943	
South Moniteau township	. 315	400	474	Weather by lown			177 1,820	Calvey township		4,037	3,3
Crawford County	11, 615	12, 693	11, 287	Camden township	1,650 128	1,8/1	149	Moselle town	130	80	1
Benton township 19			1,602	Amity town Maysville city	128 973 766	1,026 911	946 963	Piney Park town St. Clair town		1,410	1,1
Cuba city 19	1,301	1,033	814	Collax township.	237	315	\$00	•		1 016	1.9
Boone township Bourbon town	1,904 543 41	1,501 360	\$79	Dallas township Grand River township	512		748 878	Meramee township	. 3,90	1,916 3,637	3,0
Longhorn Village town 19	- 41 - 581	181	154	I = I = I = I = I = I = I = I = I = I =	184	103		Sullivan city (part)	2,63	2,350	
Sullivan city (part)	796	1.318	1,164			834	910	New Haven township New Haven city	1.00	1,001	
Knobview township	_ 528	524 1,272	1 530	I Grant Lownship		1.250	1,295	Prairie township	1,17 1,79		5 1,2
Liberty township		173	1, 239 <i>130</i>	Union Star town	375	855	414 994	Prairie township St. Johns township ²³ Union township	4,85	3,972	2 3.6
Meramee township	2, 210	2, 297	1,896	Union Star town. Sherman township Washington township Clarksdale town. Stewartsville city	1,31	5 1,596	1,779	Union city	6.85	)   6,750	6 5,1
Steelville city	_ 1,15	1,013	804	Clarksdale lown	28	478	520	Washington city 23	6,85	6,75	6 5,8
Oak Hill township	_ 86	5 937 0 1,730					10, 974	11		2 12, 41	4 12,
Cherryville town	_ 20	5   36		Dent County			_	Gascollade Coulity			
Dillard lown Union township	<b>5</b> 3	1 43 9 1,105	1,012	Current township	56 78	1 978	636	Boeur township	(0	2 91	Ō
-				Franklin township		8 700	) I 670	)    Boutware township		6 54	8
Dade County	9, 32			-    Linn fownship	19	6   34	5 37	Brush Creek township	3 36	9 2.82	1 2.
Cedar township		7 784	1 848 5 2,158			2 47		Canaan township Owensville city 2 Rosebud city 24 Clay township Bland city 24	1,94	6 1,45	19 1, 13
Center township	. 1.21	3 1,355	1,30				5 55	Rosebud city 24	28 1,43	$\begin{array}{c c} 4 & 13 \\ 6 & 1,42 \end{array}$	24   1,
Ernest township	24	3 270	5 353 B 610	3    Short Bend township	42			Bland city 24	5	6 50	35
Grant township Lockwood township	1,22	8 1,296	6 1,32	5	5.24	5 4, 57	9 3, 59	4	1	9 1,5	08 1,
Lockwood cliy Marion township	1, 22 79 31	8 588 8 1,296 1 841 4 351	1 82	Solem city	0,02	1 3,15	1 2,25	O Casesonade town	1 4	8 4	94 71
Marion township North township	31 46 26	5 54	9 05	7 Texas township					2	91 I Z	14 1

IN CLINTON.—Gower city returned in 1940 as a town.
If CLINTON.—Gower city returned in 1940 as a town.
If COLE.—Parts of Jefferson township annexed to Jefferson City in 1942, 1947, and 1948.
If COOFER.—Otherville city returned in 1940 as a town.
If COOFER.—Otherville city returned in 1940 as a town.
If CRAWFORD.—Part of Benton township annexed to Cuba city in 1948. Longhorn Village town incorporated in 1948.
If CRAWFORD.—Part of Benton township annexed to Cuba city in 1948. Longhorn Village town incorporated in 1948.
If CRAWFORD.—Osborn town returned in 1940 as in De Kalb and Clinton Counties.
If DE KALB.—Osborn town returned in 1940 as a town. Parts of 2 DUNKIN.—Rives town incorporated in 1947.
If De KALB.—Osborn town returned in 1940, as a town. Parts of 2 DUNKIN.—Rives town incorporated in 1947.
If De KALB.—Osborn town returned in 1940, as a town. Parts of 2 DUNKIN.—Rives town incorporated in 1947.
If De KALB.—Osborn town returned in 1940, as a town. Part of St. Johns township annexed to Washington township, coextensive with Washington city, in 1948.
If RANKLIN.—Berger city returned in 1940 as a town. Part of St. Johns township annexed to Washington township, coextensive with Washington city, in 1948.
If RANKLIN.—Rosobud and Bland cities returned in 1940 as towns.

#### MISSOURI

## Table 6 .- POPULATION OF COUNTIES BY MINOR CIVIL DIVISIONS: 1930 TO 1950-Con.

Generande County- Con- thream aig.         J. 200 2.000         J. 200 2.000 <thj. 200<br="">2.000         <thj. 200<br="">2.000</thj.></thj.>						<del></del>		<del></del>	·			
Auto constitution         Logs         Logs <thlogs< th="">         Logs         Logs<td>County and minor civil division</td><td>1950</td><td>1940</td><td>1930</td><td>County and minor civil division</td><td>1950</td><td>1940</td><td>1930</td><td>County and minor civil division</td><td>1950</td><td>1940</td><td>1930</td></thlogs<>	County and minor civil division	1950	1940	1930	County and minor civil division	1950	1940	1930	County and minor civil division	1950	1940	1930
app treeming         b         b         b         c         c         c         c         c         c         c         c         c         c         c         c         c         c         c         c         c         c         c         c         c         c         c         c         c         c         c         c         c         c         c         c         c         c         c         c         c         c         c         c         c         c         c         c         c         c         c         c         c         c         c         c         c         c         c         c         c         c         c         c         c         c         c         c         c         c         c         c         c         c         c         c         c         c         c         c         c         c         c         c         c         c         c         c         c         c         c         c         c         c         c         c         c         c         c         c         c         c         c         c         c         c <t< td=""><td></td><td></td><td></td><td></td><td></td><td></td><td>1.0**</td><td>1 005</td><td>Drainia township</td><td>t ner</td><td>1 94</td><td>1 900</td></t<>							1.0**	1 005	Drainia township	t ner	1 94	1 900
Inter to remain         100         100         100         100         100         100         100         100         100         100         100         100         100         100         100         100         100         100         100         100         100         100         100         100         100         100         100         100         100         100         100         100         100         100         100         100         100         100         100         100         100         100         100         100         100         100         100         100         100         100         100         100         100         100         100         100         100         100         100         100         100         100         100         100         100         100         100         100         100         100         100         100         100         100         100         100         100         100         100         100         100         100         100         100         100         100         100         100         100         100         100         100         100         100         100	Roark township	2,523	2, 308	2,065	Sugar Creek township	1,064 450	555	535	Armstrong city	±, 004 4\$4	408	548
Line to evaluation         1.000         1.000         1.000         1.000         1.000         1.000         1.000         1.000         1.000         1.000         1.000         1.000         1.000         1.000         1.000         1.000         1.000         1.000         1.000         1.000         1.000         1.000         1.000         1.000         1.000         1.000         1.000         1.000         1.000         1.000         1.000         1.000         1.000         1.000         1.000         1.000         1.000         1.000         1.000         1.000         1.000         1.000         1.000         1.000         1.000         1.000         1.000         1.000         1.000         1.000         1.000         1.000         1.000         1.000         1.000         1.000         1.000         1.000         1.000         1.000         1.000         1.000         1.000         1.000         1.000         1.000         1.000         1.000         1.000         1.000         1.000         1.000         1.000         1.000         1.000         1.000         1.000         1.000         1.000         1.000         1.000         1.000         1.000         1.000         1.000         1.000         1.000 <td>Hermann city Third Creek township</td> <td>360</td> <td>427</td> <td></td> <td>Melbourne town</td> <td>629</td> <td>144 712</td> <td>108 812</td> <td>Righmond township</td> <td>54 3, 932</td> <td>54 3, 536</td> <td>83 3, 516</td>	Hermann city Third Creek township	360	427		Melbourne town	629	144 712	108 812	Righmond township	54 3, 932	54 3, 536	83 3, 516
Land to weaking         Land         Land <thland< th="">         Land         Land</thland<>	Gentry County		1	14, 348	Mount Moriah town	260	276	275	Fayette city	8,144	2,608	
Address of the second	Athens township	2.852	3, 139	3,068	Union township Eagleville town (part)	554 150	739 285	846 207			22, 270	19,672
Carbor Josephinger form         Prof.         Life         Prof.	Albany city Bogle township	1,850 612	2,010 795	1,858 879	Washington township	354	463	530 1,058	-			
Andragen gen,         Inter, Consty,         Particle         Particle </td <td>Gentry town</td> <td>159</td> <td><i>196</i> 3.311</td> <td>202 3, 575</td> <td>White Oak township</td> <td>804 375</td> <td>-, 008 412</td> <td>449</td> <td>Chapel township</td> <td>519</td> <td>594</td> <td>603</td>	Gentry town	159	<i>196</i> 3.311	202 3, 575	White Oak township	804 375	-, 008 412	449	Chapel township	519	594	603
ownerd is ownerd is much in the standard is a st	Darlington town	217	274	254				E EL	I Dur Quash township	0.61	912 1,866	902
After a Chira, in a chira dei grant dei gran	Stanberry city Howard township	1, <i>651</i> 484	736	889		393	515	652	Mountain View lown	892	795	
After a Chira, in a chira dei grant dei gran	Huggins township	418	557	619	Bethlehem township	558	671	772	Brandsville city	204	Ø97.	254
After a Chira, in a chira dei grant dei gran	Jackson township	50		2, 331	Big Creek township Bogard township	390 677	556	629 882	Hutton Valley township	4, <i>918</i> 706	4,026	5, 538
Inter-translation         I. 400         I. 400         I. 400         I. 400         I. 400         I. 400         I. 500	Ford City town	59 1,031	67 1,103	83 1,101	Blairstown town	199 6,712	£14 6,747	6, 437	Myatt township 27	727	708	1
M.G.Pel et y         Protection of the second process of the second proces of the second process	Miller township	1,498	1,958	2,108	Clinton city (part)	6,052	6, 032	5,744	Siloam Springs township		627	L
Greese County.         104.82         98.42         88.22         Description for multip	McFall city		779		Priceland city 25 Davis township	124 450	567	571	Sisson township	$1,176 \\ 640$	1,325	( 1, 15l
Greene Charlow         Proc.         Proc.         Mathewe day         643         377         251         Wilkes Springe evention         7, 52, 54         5, 56         5, 56         5, 56         5, 56         5, 56         5, 56         5, 56         5, 56         5, 56         5, 56         5, 56         5, 56         5, 56         5, 56         5, 56         5, 56         5, 56         5, 56         5, 56         5, 56         5, 56         5, 56         5, 56         5, 56         5, 56         5, 56         5, 56         5, 56         5, 56         5, 56         5, 56         5, 56         5, 56         5, 56         5, 56         5, 56         5, 56         5, 56         5, 56         5, 56         5, 56         5, 56         56         56         56         56         56         56         56         56         56         56         56         56         56         56         56         56         56         56         56         56         56         56         56         56         56         56         56         56         56         56         56         56         56         56         56         56         56         56         56         56         56 <th< td=""><td>-</td><td>ł ł</td><td>1</td><td>1 11</td><td>Deepwater township</td><td>1,059</td><td>1,068</td><td>1,159</td><td>Spring Creek township</td><td>1,130</td><td>1,316</td><td>1</td></th<>	-	ł ł	1	1 11	Deepwater township	1,059	1,068	1,159	Spring Creek township	1,130	1,316	1
$\lambda$ is $\lambda$ for $\lambda$	Boone township	1,782	1,883	2,134	Montrose city				Willow Springs township 27		3,486	1,450
	Ash Grove city Brookline township	970 713	<i>1,101</i> 716	1, 107 655	Fairview township	1,299	1,638	1,817				
$ \begin{array}{c} springed cutor (intro) & 50,716 & 65,89 & 4.717 \\ springed cutor (intro) & 50,716 & 65,89 & 4.717 \\ springed cutor (intro) & 50,716 & 51,80 & 51,70 \\ cutor (intro) & 1,50 & 1,60 & 1,60 \\ cutor (intro) & 1,50 & 1,60 & 1,60 \\ cutor (intro) & 1,50 & 1,60 & 1,60 \\ cutor (intro) & 1,50 & 1,60 & 1,60 \\ cutor (intro) & 1,50 & 1,60 & 1,60 \\ springed cutor (intro) & 1$	Campbell township	1 37, 579	30,800	26,870	Deepwater city	885	956	1,093	-		· · · · · · · · · · · · · · · · · · ·	
Enter toronable         1.68         2.07         Tomos Creek toronable         307         331         420         Total attack if	Springfield city (part) Cass township	<i>30,715</i> 785	26,830 878	24,711 710	Fields Creek township	23	9		Arcadia township 28	4,114	346	273
Turny township.         Tim to wanship.         Tim to wan	Center township	1,938 1,550	2,071 1,400	2,007 1,269	Honey Creek township	307 750	381 933	937	I Ironton city 28 Pilot Frank att as	1,148		974
Turny township.         Tim to wanship.         Tim to wan	Franklin township.	1,849	1,856	1,524	Osage township	616	815	923	Dent township	675	1,002	
$ \begin{array}{c} arts Cnambell termship & 4702 & 371 & 377 & 377 & 377 & 377 & 377 & 377 & 377 & 377 & 377 & 377 & 377 & 377 & 377 & 377 & 377 & 377 & 377 & 377 & 377 & 377 & 377 & 377 & 377 & 377 & 377 & 377 & 377 & 377 & 377 & 377 & 377 & 377 & 377 & 377 & 377 & 377 & 377 & 377 & 377 & 377 & 377 & 377 & 377 & 377 & 377 & 377 & 377 & 377 & 377 & 377 & 377 & 377 & 377 & 377 & 377 & 377 & 377 & 377 & 377 & 377 & 377 & 377 & 377 & 377 & 377 & 377 & 377 & 377 & 377 & 377 & 377 & 377 & 377 & 377 & 377 & 377 & 377 & 377 & 377 & 377 & 377 & 377 & 377 & 377 & 377 & 377 & 377 & 377 & 377 & 377 & 377 & 377 & 377 & 377 & 377 & 377 & 377 & 377 & 377 & 377 & 377 & 377 & 377 & 377 & 377 & 377 & 377 & 377 & 377 & 377 & 377 & 377 & 377 & 377 & 377 & 377 & 377 & 377 & 377 & 377 & 377 & 377 & 377 & 377 & 377 & 377 & 377 & 377 & 377 & 377 & 377 & 377 & 377 & 377 & 377 & 377 & 377 & 377 & 377 & 377 & 377 & 377 & 377 & 377 & 377 & 377 & 377 & 377 & 377 & 377 & 377 & 377 & 377 & 377 & 377 & 377 & 377 & 377 & 377 & 377 & 377 & 377 & 377 & 377 & 377 & 377 & 377 & 377 & 377 & 377 & 377 & 377 & 377 & 377 & 377 & 377 & 377 & 377 & 377 & 377 & 377 & 377 & 377 & 377 & 377 & 377 & 377 & 377 & 377 & 377 & 377 & 377 & 377 & 377 & 377 & 377 & 377 & 377 & 377 & 377 & 377 & 377 & 377 & 377 & 377 & 377 & 377 & 377 & 377 & 377 & 377 & 377 & 377 & 377 & 377 & 377 & 377 & 377 & 377 & 377 & 377 & 377 & 377 & 377 & 377 & 377 & 377 & 377 & 377 & 377 & 377 & 377 & 377 & 377 & 377 & 377 & 377 & 377 & 377 & 377 & 377 & 377 & 377 & 377 & 377 & 377 & 377 & 377 & 377 & 377 & 377 & 377 & 377 & 377 & 377 & 377 & 377 & 377 & 377 & 377 & 377 & 377 & 377 & 377 & 377 & 377 & 377 & 377 & 377 & 377 & 377 & 377 & 377 & 377 & 377 & 377 & 377 & 377 & 377 & 377 & 377 & 377 & 377 & 377 & 377 & 377 & 377 & 377 & 377 & 377 & 377 & 377 & 377 & 377 & 377 & 377 & 377 & 377 & 377 & 377 & 377 & 377 & 377 & 377 & 377 & 377 & 377 & 377 & 377 & 377 & 377 & 377 & 377 & 377 & 377 & 377 & 377 & 377 & 377 & 377 & 377 & 377 & 377 & 377 & 377 & 377 & 377 & 377 & 377 & 377 & 377 & 377 & 377 & 37$	Jackson township Murray township	2,053	2,410	2,333	Brownington town	. 179			II Iron townshin	1 1.408 1	1,356 812	<b>1, 107</b> 746
Serving/file city (cerf.)	North Campbell township	47,923		36, 793	Springfield township	418	525	564	Liberty township	637	720	782
Republic city         Proof	Springfield city (part)	86,016	84,408	32,816	Tebo township	961	1.188	1,296	Annapolis town	2,109 190	2, 747 390	2, 685
Republic city         Proof	Pond Creek township	433	544 1,478	1,566	Calhoun city Walker township	463	521 555	<i>501</i> 640	Des Arc town	376	899	152
obserson (ownship)       1, 488       (1, 600)       1, 490       Uride clay       2, 429       2, 429       2, 677       Jackson Contry       10, 024       61, 007       62, 024       62, 027       Jackson Contry       10, 024       61, 007       62, 024       62, 027       Jackson Contry       10, 024       61, 007       61, 007       62, 007       62, 027       728       Discussion Contry       10, 024       61, 007       62, 007       62, 024       728       Discussion Contry       10, 024       61, 007       62, 024       738       Jackson Contry       10, 024       61, 007       62, 024       738       Jackson Contry       11, 024       61, 000       62, 024       738       Jackson Contry       11, 024       61, 000       12, 025       738       Jackson Contry       2, 025       138       Ja	Republic city Robberson township	965	790	841	White Oak township	. 704 I	839 465	983 507			477, 828	470, 451
$ \begin{array}{c c c c c c c c c c c c c c c c c c c $	Robberson townshin	954	1,020	971	Windsor township	2,952	2,970	2, 628			·	42.652
	Walnut Grove town	. 347	1,175 <i>310</i>	1,398 387	Windsor city	2, 429	2, 373	1 1	Independence city 29	$+\frac{31,027}{86,963}$	16,000	15, 299
	Washington township	815	895	805	li		6,506	6,430	Brooking township	1,858	1,638	] 3,354
	Wilson township	1, 203	1,132	936	li				Fort Osage township	2,677	0 575	2, 696
$ \begin{array}{c c c c c c c c c c c c c c c c c c c $			-		1 Gross I milders township	1 480 E			Levasy town	( 139 ( 139	571 120	215
	Franklin township	517	5.87	569 L	Cross Timbers township	- 480 - 179 - 625		694	Kaw township 29 Kansas City (must) 10	442, 825  442	399, 178 399, 178	399,746 399,746
	Harrison township Jackson township	243		359	Green township	695	279	284	Prairie township	6, 678 1	6, 214	5, 007
	Jefferson township	. 532	689	816	Stark township	374	514 879	532				2,035
$ \begin{array}{c c c c c c c c c c c c c c c c c c c $	Liberty township	. 818 409	997 525	1,001	Preston town 28	109			Soit A Bay township	5 970	4,863	706
fyrest township         300         408         408         10         200         200         200         257         Orthunder Gap	Lincoln township	.   730	876	992		1 1	1	1	Grain Valley town	348	362	358
fyrest township         300         408         408         10         200         200         200         257         Orthunder Gap	Tindall town Madison township	480	125 658	154 700	Weavibleau town	132	1,060	421	Van Buren townshin	2.19	680 1,713	702
fyrest township         300         408         408         10         200         200         200         257         Orthunder Gap	Marion township	. 545	648	711	Wheatland township	948	1,012	959	Washington township 20	10, 890	11,996	9,951
Brimson lawn153163181Holf Conny9, 3312, 47612, 47013, 47612, 47013, 47614, 70514, 70514, 70514, 70514, 70514, 70514, 70514, 70514, 70514, 70514, 70514, 70514, 70514, 70514, 70514, 70514, 70514, 70514, 70514, 70514, 70514, 70514, 70514, 70514, 70514, 70514, 70514, 70514, 70514, 70514, 70514, 70514, 70514, 70514, 70514, 70514, 70514, 70514, 70514, 70514, 70514, 70514, 70514, 70514, 70514, 70514, 70514, 70514, 70514, 70514, 70514, 70514, 70514, 70514, 70514, 70514, 70514, 70514, 70514, 70514, 70514, 70514, 70514, 70514, 70514, 70514, 70514, 70514, 70514, 70514, 70514, 70514, 70514, 70514, 70514, 70514, 70514, 70514, 70514, 70514, 70514, 70514, 70514, 70514, 70514, 70514, 70514, 70514, 70514, 70514, 70514, 70514, 70514, 70514, 70514, 70514, 70514, 70514, 70514, 70514, 70514, 70514, 70514, 70514, 70514, 70514, 70514, 70514, 70514, 70514, 70514, 70514, 70514, 70514, 70514, 70514,	Myers township	. 390	426	468	Wheatland town	- 299	269	237	Granamew cuy	1,000		
$ \begin{array}{c c c c c c c c c c c c c c c c c c c $	Taylor township Brimson town	349 1 <i>89</i>	475 193	441 181		· · · · · · · · · · · · · · · · · · ·		12, 720	Jasper County	79, 106	78, 705	
Vashington township. $^{+}215$ $^{+}225$ $^{+}225$ $^{+}225$ $^{+}225$ $^{+}225$ $^{+}225$ $^{+}225$ $^{+}225$ $^{+}225$ $^{+}225$ $^{+}225$ $^{+}225$ $^{+}225$ $^{+}225$ $^{+}225$ $^{+}225$ $^{+}225$ $^{+}225$ $^{+}225$ $^{+}225$ $^{+}225$ $^{+}225$ $^{+}225$ $^{+}235$ $^{+}235$ $^{+}235$ $^{+}235$ $^{-}226$ $^{+}225$ $^{+}235$ $^{-}235$ $^{-}235$ $^{-}235$ $^{-}326$ $^{-}326$ $^{-}326$ $^{-}326$ $^{-}326$ $^{-}326$ $^{-}326$ $^{-}326$ $^{-}326$ $^{-}326$ $^{-}326$ $^{-}326$ $^{-}326$ $^{-}326$ $^{-}326$ $^{-}326$ $^{-}326$ $^{-}326$ $^{-}326$ $^{-}326$ $^{-}326$ $^{-}326$ $^{-}326$ $^{-}326$ $^{-}326$ $^{-}326$ $^{-}326$ $^{-}326$ $^{-}326$ $^{-}326$ $^{-}326$ $^{-}326$ $^{-}326$ $^{-}326$ $^{-}326$ $^{-}326$ $^{-}326$ $^{-}326$ $^{-}326$ $^{-}326$ $^{-}326$ $^{-}326$ $^{-}326$ $^{-}326$ $^{-}326$ $^{$	Trenton township Trenton city	. 6, 809 6, 157	7,811 7,046	7,832 6,992	Benton township	2,045	2, 391	2, 519	Duval township	602	740	762
Laredo city       480 $644$ $7678$ Chapteno town       1752       1753       1758       Airport Drive village 30       2256	Washington township	.218	245	284	Mound City	- 1,412	1,606	<i>1,525</i> 520			29 36, 857	28
$ \begin{array}{c c c c c c c c c c c c c c c c c c c $	wilson township	. 860	1,042	1,106	Bigelow town	- 132	143	138	Airport Drive village 30	225	84 685	
$ \begin{array}{c c c c c c c c c c c c c c c c c c c $		1	1. 1		Maitland city	- 983 450	539	1,243	Jackson township 30_	1, 539	34,685 1,546	
$ \begin{array}{c c c c c c c c c c c c c c c c c c c $	Adams township	378	484	573	Forest township	412	747	775 1.082	Jasper township	184	goo	8/9
$ \begin{array}{cccccccccccccccccccccccccccccccccccc$	Blue Ridge town	2 460	3, 362	2 812	Forest City	. 484	548	-, 082 504	Asbury town	725 £10	580 252	
$ \begin{array}{c c c c c c c c c c c c c c c c c c c $	Bethany city	2,714	3, 362 2, 682	2,812 2,209							12.688	12 602
$ \begin{array}{c c c c c c c c c c c c c c c c c c c $	Clay township	75	616	638 680	Cregon city	1,535	978	922	Carterville city (part)	1,506	1,580	1,600
$ \begin{array}{c c c c c c c c c c c c c c c c c c c $	Collax township	832	935	964 )	Liberty township	608	621	922 792	Webb City	1,877 6,919	1,680	I I. 195
$ \begin{array}{c c c c c c c c c c c c c c c c c c c $	Eagleville town (part)	<b>238</b> 15	266 27	253	Corning town	- 433 18'	666 269	611	McDonald township	418	525 988	1.013
$ \begin{array}{c c c c c c c c c c c c c c c c c c c $		1	443	497	Minton township	402	779	803	II Amilia town	1 1/2	178	165
$ \begin{array}{c c c c c c c c c c c c c c c c c c c $	Dallas township Martinsville town	. 90	595	707	Nodaway township	451	492	141	Madison township	1, 147 12, 794	1.159	979 11, 546
$ \begin{array}{c c c c c c c c c c c c c c c c c c c $	Martinsville town	- 90 - 245	445	120	Craig city	1,149 570	1,500	1,374			10, 585	9,736
$ \begin{array}{c c c c c c c c c c c c c c c c c c c $	Grant township Ridgeway city (part)	- 772	961 510	1,056 <i>511</i>	Howard Country	11 000			Mineral township	2 649	2, 829	2, 621
$ \begin{array}{c ccccccccccccccccccccccccccccccccccc$	Hamilton township	- 395	534	649					Carterville city (nort)	- 352 1.P	318	
$ \begin{array}{c ccccccccccccccccccccccccccccccccccc$	Lincoln township	421 370	558 504	542 608	Boons Lick township	- 434	963	925	11 Oronogo city	519	695	97 551
$1,042 \mid 1,007 \mid 1,007 \mid 1,200 \mid 30$	Cainesville e it	1,008	1,247	1.313	Burton township	. 323	100	473	Oronogo city Purcell city	519	598 201	362
$1,042 \mid 1,007 \mid 1,007 \mid 1,200 \mid 30$	1	4	765	765	Glasgow city	2,388	2,739 1,490	2,658	Preston township	_ 776	1,525	1,433
$1,042 \mid 1,007 \mid 1,007 \mid 1,200 \mid 30$	Marion township Eagleville town (part)	900	91	766	Franklin township	- 2,266	325	2, 603 <i>346</i>	Sarcoxie township	2,274	2, 555	2,429
$1,042 \mid 1,007 \mid 1,007 \mid 1,200 \mid 30$	KICAPIDAN CIFN (MARI)	101	159	165	New Franklin city	324 1,060	325	346 1,210	Reeds town	_ 82	161 162	165
²⁵ HENRY.—Priceland city incorporated in 1948	Sherman townshipl	1 376 1	401	472	II ALOIIIteati township	-1 747	1,077	1, 290	II Sarcoxie city	1,042		

²⁵ HENRY.—Priceland eity incorporated in 1948.
 ²⁵ HENRY.—Priceland eity incorporated in 1948.
 ²⁶ HEKORY.—Hermitage, Cross Timbers, and Preston towns incorporated in 1947, 1948, and 1947, respectively.
 ²⁷ HOWEIL.—Parts of Howell township annexed to West Plains eity in 1945. Part of Myatt township annexed to Howell township in 1945. Part of Willow Springs townsbly
 ²⁸ JACKSON.—Part of Blue township annexed to Independence eity in 1948. Part of Washington township annexed to Kansas City in 1947; that part of Washington township in
 ²⁹ JACKSON.—Part of Blue township in 1948.
 ³⁰ JASPER.—Airport Drive village incorporated in 1947. Parts of Jackson and Marion townships annexed to Carthage eity in 1947, and in 1946 and 1947, respectively.

# Table 6 .-- POPULATION OF COUNTIES BY MINOR CIVIL DIVISIONS: 1930 TO 1950-Con.

	I				1050	1940	1930	County and minor civil division	1950	1940	1930
County and minor civil division	1950	1940	1930	County and minor civil division	1950						
Jasper County-Con.	510	535	632	Lafayette County	25,272	27,856	29, 259	Lincoln County—Con. Union township Silex town	1, 210 <i>188</i>	1, 279 240	1,329 261
Sheridan township Twin Groves township	2,040 1,006	2,166 1,059	2, 340 1, 042	Clay township Bates City town (part) 33	2, 964 81	3, 219 <i>103</i>	3, 518 94 131	Whiteside town Wayerly township	93 402	<i>122</i> 458	119 426
Carl Junction city Waco town Union township	1,000	237 1,227	289	Napoleon town	143 501	132 532 656	568 756	Linn County	18, 865	21, 416	23, 339
Jefferson County	38,007	32, 023	27, 563	Wellington city Davis township	649 4,107 2,874	4,313 2,917	4, 424 2, 817	Baker township	537	689	768
Big River township	1,272	1,339	1 120	Higginsville city (part) Dover township ³³ Corder city	2,624	3, 222 630 233 616	3, 463 610	Benton township Browning city (part) Purdin town	994 <i>373</i>	1, 218 <i>409</i>	1, 294 484
Central township Hillsboro town	1,833 <i>590</i>	1,377 256	1, 329 <i>255</i>	Corder city Dover town Higginsville city (part) ²³	173 554	233	252 522	Brookfield township	255 6,436	303 6, 915	841 7,131 6,428
Joachim township Crystal City	3,499	12, 839 3, 417 4, 620	10,982 3,057	Freedom township			3, 128	Brookfield city Bucklin township Bucklin city	5,810 1,344 785	6,174 1,471	1,654 932
Festus city Herculaneum (uninc.)	5,199 1,603		4,085	Aullville town	123	2,889 178 1,077	128 1,140	Bucklin city Clay township Enterprise township	560 245	842 673 323	812 340
Pevely town Meramec township	410	$\frac{311}{2,681}$	274 1,941	Lexington township ³³ Lexington city ³³ Middleton township	6,760 5,074	1 7 519	7, 488 <i>4, 595</i>	Grantsville township	449	554	626
Plattin township	1	1,653	1, 353 3, 931	Almo city	100	5,341 2,253 366	2,441 361	I Teakson township	599	804 1,339	958 1,520
Rock township	6, 673 207 8, 104	4, 801 172 7, 333	172 6,907	Wanerla toann	809 2, 229	876 2, 208	941 2, 324	Jefferson township Laclede city Locust Creek township	544	642	644 1,471
Valle township De Solo city	5, 357	5,121	5,069	Sni-A-Bar township Bates City town (part) ³³ Odessa city (part)	1,427	1,332	1, 263			704 3,646	760 4,099
Johnson County	20, 716	21, 617	22, 413	Washington township	1, 837	2, 233 <i>325</i>	2, 473 <i>322</i>	Marceline township Marceline township Marceline city North Salem twp	3,172 460	<i>3,206</i> 651	3,555 761
Centerview township	928 179	1,038 198	1,094 175	Mayview town Odcssa city (part)		27	50	Barson Greek two	979	1, 182 509	1, 302 540
Centerview town Chilhowee township Chilhowee town	1,080 335	$1,343 \\ 415$	1, 539 414 686	Lawrence County	23, 420	24,637	23, 774	Meadville city Yellow Creek township	446	523	603
Chilhowee town Columbus township Grover township Hazel Hill township	511 605	585 734	869	Aurora township	5, 269 4, 153	5, 164 4, 056 2, 460	4, 775 3, 875	Livingston County	16, 532		18,615
Hazel Hill township Jackson township Jefferson township	654 983	724 1,045	827 1,147 931	Buck Prarie township	2,394	1,127	2, 640 1, 227	Blue Mound township Chillicothe township ¹⁶ <i>Chillicothe city</i> (part) ³⁶ Cream Ridge township	093 9,331	887 8, 810	907 9,006 7, <i>966</i>
Kingsville township	713	795 750 212	911 237	Freistatt township	512	522 152	535 128	Chillicothe city (part) ³⁸ Cream Ridge township	- 8, <i>501</i> - 840	7,722	1, 093 388
Kingsville town		2,354		Green township	487	660 444	711 487 95	Chula town Fairview township Grand River township	- <i>314</i> - 614 - 543	489 751 751	892 755
Madison township Holden city Montservat township	2,291 1,765 508	1,818	2,456 1,807 674	Hoberg town	- 80	83	1,616	II Groon fownship	- 40/	582	655
Post Oak township	1 1,400	1,478	1,619 416	Miller city ³⁴	615	864	964		276	391	437
Lecton city ³¹ Rose Hill township La Tour town	844	1,046	1,173	Mount Vernon township	2.057	1,982	1.342	Tudlow town		261	: 299
La Tour town Simpson township Warrensburg township	1 7,930	7,018	795 6, 267	Userk township	- 1, 240	168	114			170	187
Warrensburg city Washington township	6,857		5,146 1,425	Il Pierce township	. 3,046	576		Chillicothe city (part)	- 193	3 29	211
Knob Noster city	- 085	1	683	Ded Oals township	602	715	723	Wheeling to what p	661		
Knox County		_	9,658	Spring River township	396	3 405	i   <i>390</i>	McDonald County			
Bee Ridge township Benton township	329	437	485	Turnback township	- 8/2	3   1,190	1,310	Anderson township	2, 38 1, 07 87	3 93	8 857
Bourbon township Center township	1,607	1,637	1,532	Bowers Mill town		5 260		Anderson township Anderson etty Buffalo township Center township Cyclone township Elk Horn township Buk River township	45	õ 61	7 654 9 290
Edina city Colony township Fabius township	370	) 445	478	Lewis County	10,73			Elk Horn township		4 1,15	4 1.216
Newark town Greensburg township	156	$5   187 \\5   906$	202 1,021	Canton township	3,04 2,49 74	8 2,79 0 <i>2,12</i>	5 2,04	Noel town Erie township	68	$\begin{bmatrix} 5 \\ 4 \end{bmatrix} = \begin{bmatrix} 51 \\ 1, 91 \end{bmatrix}$	5 481 2 1,635
Baring town	27.	4 250	4	Monticello town 36	74	1 19	8 20	g    Goodman town	41	7 82	
Jeddo township Liberty township	434	4 471	54		1, 25	6 30	91 34	Mountain township	42	8 5	7 391
Lyon township. Hurdland town	26	8 31	1 28				3 82	0 Tanagan town		8 3.	0 347 4 422
Myrtle township. Knox City town	36		9 40	Lyon township	00	5 73	4 78	Prairie township		1, 2 5 5	34 1,072 25 484 74 890
Salt River township Novelty town	18	8 20	7 24	8 Reddish township	1 04	51 65	4 80	1 Richwood township	23	0 2	74 890 84 <i>261</i> 47 703
Shelton township				Union township	2.00	14 2,28 06 1,22		White Rock township	1		
Auglaize township	89	1 98	5 91	Lincoln County	13, 4'			- 11	18, 3 1, 60	_	11 2,384
Sleeper village ³²		Q 1 92	9 I 78		2,6	38   1,4	93 1,4	19 Bevier city		80 I.8	85 1,033
Franklin township	97 1,00	6 1,41	1 1,23 8 1,32	1 Foley town	8	37 8i 09 1	97 2	00 Callao cuy	5	54 7	98 468 75 856 84 110
Heaker township	50	NO 1 7 08	01 536	4 Clark township Moscow Mills town	1,2	07 1,2 50 3 68 8	37 1,3 47 <i>3</i> 71 8	og il Drake township			84 110 68 518 65 597
Lebanon city Mayfield township	· 32	24 35	21 40	Hawk Point town	2	54 2	79 3	11 Eagle township	·	36	62 712
Osage township			,u 81	Elsberry city	1,5	65 1 5	48 1,2	04 Elmer town (part)37		56 16	25 51
Phillipsburg township ³³ Phillipsburg town ³³ Smith township		77 70 64 60	94 <b>2</b> 11 5'	70 II Monroe township	2,2			46 South Gifford town	5.0	28 )51 4,	163 181 979 4,889 206 3,851
Spring Hollow township Union township ²⁰ Conway city ³²	7	$\begin{array}{c c} 49 & 71 \\ 35 & 1.98 \end{array}$	18 6 32 2,3	35 Old Monroe town 18 Winfield town	8	208 2 174 4 127 1	84 3	Macon cuy	41	152 4, 403	545 548
Conway city 32 Washington township	5 1,0	14 51 81 1,38	$\begin{array}{c ccccccccccccccccccccccccccccccccccc$	52 Prairie township		257 3	307	102 Johnston township		326 163	455 496 204 213
Morgan town		55	76		•			mship in 1934 but not returned ser		n 1940.	Phillipsburg

972835-52---4

#### MISSOURI

## Table 6 .- POPULATION OF COUNTIES BY MINOR CIVIL DIVISIONS: 1930 TO 1950-Con.

							1	1	<del></del>	1	
County and minor civil division	1950	1940	1930	County and minor civil division	1950	1940	1930	County and minor civil division	1950	1940	1930
Macon County-Con.	_			Mississippi County	22, 551	23, 149	15, 762	New Madrid County-Con.		ا _{مع} ا	
La Plata township	1,783 1, <i>381</i>	1, 919 1, 421	1, 977 1, 406	James Bayou township	1,146	1 401	657	Hough township Henderson Mound town	238 <i>22</i>	397 81	170 11
La Plata city Liberty township	1, <i>331</i> 390	1, 421 450	569 1	Long Prairie township	1,535	1, 385	1, 174 <i>322</i>	La Font township Marston city	3,000 610	3, 319 468	2, 164 350
New Cambria town	841 <i>295</i>	996 318	1,067 <i>360</i>	Bertrand town Mississippi township	<i>390</i> 1,211	1,850	1,129	Le Sieur township	2,025	2, 253	1,739
Lyda township	808	973 507	1, 021 497	Ohio townshin	2,888	3,044	1, 745 <i>199</i>	Point Pleasant town	101 2.938	$114 \\ 2,332$	83 1,891
Atlanta city Middle Fork township	438 468	532	582	Wyatt townSt. James township	5,766	417 5, 139 379	3, 691	Lilbourn city New Madrid township	1, <i>361</i> 6,282	1,378	1,154
Morrow township Narrows township	267 558	413 769	426 766	Ammistan taun l	1 377 1	379 2,469 8,716	378 1,385	New Madrid city	2,726	6, 629 2, 460 5, 060	2,509
-	401	469		East Prairie city Tywappity township ⁵⁹ Charleston city ³⁹ Wolf Island township	8,646 5,501	8, 716 <i>5, 182</i>	6, 278 <i>3, 35</i> 7	Portage township Portageville city	6.067	5,060 2,107	2,902 1,202
Richland township Round Grove township	410	512	537 497	Wolf Island township	<i>b, 601</i> 1, 359	<i>b</i> , <i>182</i> 1, 614	<i>3,357</i> 1,088			2, 107 944	504
Russell township	350 415	421 523	487 567	Moniteau County	10, 840	11, 775	12, 173	West township	576 3, 903	3, 683	2,011
Valley township Walnut Creek township	379 639	551 755	624 894	Burris Fork township	608	676	775	St. John township West township Canalou city Morehouse city	438 1,635	419 1,598	359 1,105
Elmer town (part) ³⁷	239	238	894 <i>846</i> <i>81</i>	Harrison township	585	671	714				· ·
Ethel town (part) White township	56 542	· 684	810	Linn township Jamestown town	245	1,790 <i>269</i>	1, 969 <i>273</i>	Newton County		29,039	26, 959
Ethel town (part)	170	243	\$10	Lupus town Sandy Hook town	57	127 67	185 70	Benton township Berwick township	380 292	$1,122 \\ 432$	1,077 407
Madison County	10, 380	9, 656	9, 418	Moreau township	57 750 866	991	1,040	Buffalo township	1,360	1,484	1,448
Big Creek township	292	372	319	Morean township Clarksburg city Pilot Grove township	566 1,075	<i>393</i> 1,036	<i>\$94</i> 1, 130	Berwick township Buffalo township Dayton township Five Mile township Franklin township Fairpiew town	864 927	912 841	864
Castor township	708	673 455	594 548	Latham town	172	148	181	Franktin township	1,696 <i>259</i>	1,637 <i>304</i>	1, 895 315
Liberty township	480 303 970	569	550	Walker township	4,245	4, 424 2, 525	4,400	Stella town.	209 177 2 841	221	226 2,811
Marquand township Marquand town Mine La Motte township	369	1,019 403 320	1,050 <i>429</i> 573	California city Willow Fork township	2,627 2,156	2,187	2, 384 2, 145 1, 067	Stella town Granby township Granby city	2,841 1,670	2,794 1,455	2, 811 1, 445
Polk township	314 848	969	880	Tipton city	1,234	1,219	1			1,918	1,946
St. Francois township	336 5, 658	394 4,458	380 4, 141	Monroe County	11, 314	13, 195	13, 466	Marion township Diamond town ⁴¹ Nosho township ⁴¹ Nesho city ⁴¹ Newtonia township	405 9,171	8, 586	7. 281
St. Michael township Fredericktown city Twelvemile township	5,658 <i>3,696</i> 275	4, 458 <i>3</i> , 414 427	2,954	Clay township.	531	702	850	Neosho city 41	9,171 5,790	5,318	7, 284 4, 485 847
		·	383	Indian Creek township	228	$\frac{282}{3,515}$	385 3, 577			1,120 195	203
Maries County		8, 638	8, 368	Paris city	1,407	1, 473	1,867	Stark City town	154 1,714	172 1,798	140
Boone township	729	1,065	1,060	Sloutsville town	938	179	1, 274 153	Stark City town Seneca township Seneca city	1,714	1,091	1.063
Jackson township	1,798	674 1.981	744	Holliday town	1, 572 196	1,875 207	1, 985 <i>220</i>	Snoai Creek township Joplin city (part)	1,336	3, 604 <i>929</i>	2, 851 7£4
Jefferson township	471	4 <i>33</i> 2, 108	2,044 2,047	Madison city Monroe township	571 2,294	625	664	Joplin city (part) Sunnyvale town 41	1,330		
Belle town. Johnson township	2,145 906 1 029	621	630	Stoutsville lown. Marion township. Holliday town. Madison city Monroe township. Monroe City (part)	2, 294 1, 896	2, 384 1, 840	2, 220 1, 719	Van Buren township	1, 595	1,682	1, 875
Miller township	1,032 901	1, 217 1, 112	1, 197 951	South Fork township	736	875	885	Ritchey town	187 212	152 253	108
Miller township Spring Creek township		481	465	Santa Fe town Union township	. 88	116 919	78 906	Wentworth village 4. West Benton township	541	1, 109	1, 141
Marion County	-	31, 576	33, 493	Middle Grove town	48	63	62	Nodaway County	24, 033	25, 556	26, 371
Fabius township	1,112	1, 245	1, 264 3, 024	Washington township Woodlawn township	574 548	714 690	669 715	Atchison township	1,049	1,082	1, 276
		3,238 2,285	1,967	Montgomery County		12, 442	13, 011	Clearmont township	283 995	248	327 1,206
Mason township 374 Hannihal city (contrast	2, 295 21, 383 20, 386	22,477 1	24,402 22,761				·	Barnard town	275	341	325
Palmy city Mason township **	20, 386 652 700	20, 865 770	717	Bear Creek township	. 226	2,174	2, 481 <i>\$46</i>	Croon township	830 <i>135</i>	968 195	
Round Grove township	790 411	950 473	978 452	11 High Flill togen	001	188	246 244 432	Quinman town       Hopkins township       Hopkins city       Hughes township       Graham town	1, 375 825	1,491	144 1, 537 815
Union township	821 1,324	997 1,426	1,053	Jonesburg town Liege town Danville township	488	422 83 1 778	84	Hughes township	1,059	834 1,278 886	1, 293 847
Monroe city (part)	1,324 197	1,426	1,603 101	Danville township Danville town New Florence town	1,510	1,778 63	1, 769 77		1 1	336	
Mercer County		8, 766	9, 350	II LOUTE LOWISHID	1 1 744	565	571 2,345	Independence township 42 Parnell city 42	$^{1,122}_{\it 562}$	1, 410 450	1, 491 490
Harrison township	457	639	714	McKittrick town Rhineland town	100	2, 149 124 204	151	Parnell city ⁴³ Jackson township Ravenavood town	1,237	1, 371	1,546
Lindley township	653	805	922	11 .	1		194	Jefferson township		386 1,707	536 1,829
Madison township: Modena town Marion township Mercer town	533 95	702 95	674 79	Montgomery township Buell town	2, 663 <i>69</i>	2, 840 88	2, 659 88	Clyde town Conception Junction town	115 285	148 441	184
		1, 280 430	1.312	Buell town Montgomery City Prairie township		1 671	1.510	Lincoln township	1,088	1, 391	1, 572 <i>318</i> 1, 257
South Lineville town. Medicine township	92 570	430 82 704	, 364 70 772	Middletown town Upper Loutre township	1,157	1, 368 <i>249</i> 2, 133	1,300	Elmo town Monroe township	258 1,050	318 1,142	1, 257
Morgan township Princeton city	570 2,079 1,506	2.315	2,326	Upper Loutre township Wellsville city	2,280 1,519	2, 133 1, <i>314</i>	2, 457 1, 525	Skidmore city	485	498	533
	1 1	1, 584	1,509	Morgan County	1	11, 140	10, 968	Nodaway township Burlington Junction city	1, 348 740	1,529 858	1, 585 813
Ravanna township		855 177	1,023 \$18	Buffelo township	000		· · · · · · · · · · · · · · · · · · ·	Polk township	1 8 846	7,964	813 7, 504 5, 217
Somerset township	472	559	629	II Haw Creek townshin	2 366	876 2, 505	990 2, 297	Maryville city	6, 834 831	5,700 1,086	] 1,119
washington township	742	907	978	Stover city	693	584	<i>517</i> 1, 211	Pickering town Washington township	756	<i>815</i> 972	<i>S16</i> 979
Miller County		14, 798	16, 728	Mill Creek township. Syracuse town Moreau township. Barnett town. Versailles city Osage township Richland township	<i>221</i> 4,170	1,272 262 4 168	1 499.8	Guilford town	756 164 792	227	201
Equality township	1 601	1,238	1,289	Barnelt town	4,170	4, 168 239	4.125	White Cloud township Arkoe town	792 48	991 73	1, 095 <i>99</i>
Franklin township	221	<i>269</i> 1,555	282 3, 124	Osage township	<i>1,929</i> 904	1.781	242 1,662 1,027	Oregon County	11, 978	13, 390	12, 220
Glaza townshim	74	118 2, 158	<i>449</i> 1, 948			1, 095 1, 224	1, 027	1		·	
Brunley township Jim Henry township St. Elizabeth village 38	1,000	100	121	New Madrid County		39, 787	30, 262	Big Apple township Koshkonong town	1,020 333	1,042	1, 269 <i>\$58</i>
St. Elizabeth village 38	1,041	1, 185	1, 202	Anderson township	4 358	4,727	3, 370	Billmore township Black Pond township	206 314	256 295	264
Richwoods township		$1,080 \\ 2,735$	993 2, 836	Big Prairie township 40	. 1,754 3,360	1,006	1,315	Cedar Bluff township	209 741	315	339
100110 100011	090	480	2, 830	Matthews town	. 498	3, 557 448	3, 501 <i>359</i>	Couch township Falling Spring township	177	930 168	247
Saline township	5, 102	4,847	5, 336	Como township	8,699	6, 886	5,732	Franks township	23 406	42 475	112 447
Eldon city Olean town Spring Garden town	2,766 165	2,590 151	3,171 160	Catron town	278	259 1,187	152	II Highland townshin	400 489 391	566	532
spring Garden town	46	30	20	Parma city Risco city ⁴⁰	495	1,187 429	1,051 272	Jeff township Jobe township		484 339	478
	'	,	•	••• ••	•	•	• •	u	1	L.	1

³⁷ MACON.—For footnote, see preceding page.
³⁷ MARDON.—Parts of Mason township annexed to Hannibal city in 1942, 1945, 1946, 1947, 1949, and 1950.
³⁸ MILLER.—St. Elizabeth village incorporated in 1948.
³⁹ MISSISSIFT.—Parts of Tywappity township annexed to Charleston city in 1949.
⁴⁰ N EW MADRD.—Part of Big Prairie township annexed to Sikeston city in 1949. Sikeston city returned in 1940 as in Scott County only. Risco city returned in 1940 as a town.
⁴¹ N EWTON.—Diamond town incorporated in 1949. Parts of Neosho township annexed to Neosho city in 1942. Sunnyvale town incorporated in 1948. Wentworth village returned in 1940 as a town.
⁴² NODAWAY.—Part of Parnell city annexed to Independence township in 1947.

## Table 6 .- POPULATION OF COUNTIES BY MINOR CIVIL DIVISIONS: 1930 TO 1950-Con.

County and minor civil division	1950	1940	1930	County and minor civil division	1950	1940	1930	County and minor civil division	1950	1940	1930
Oregon County—Con. Johnson township. King township. Myrtle township. Ozark township. Piney township. Alton city ¹³ Thayer township. Thayer township. Woodside township.	451 233 627 641 139 1,702 <i>871</i> 3,436 <i>1,639</i>	529 226 959 649 149 1,844 <i>576</i> 3,516 <i>1,692</i>	480 229 874 694 1,04 1,351 <i>439</i> 2,972 <i>1,632</i>	Perry County-Con. Cinque Hommes township St. Marys township Salem township Crosstown town Saline township Lithium town Union township Longtown town	1, 165 993 914 <i>66</i> 1, 066 <i>5</i> 7 1, 399 <i>139</i>	1, 355 1, 178 1, 165 <i>189</i> 1, 130 <i>91</i> 1, 507 <i>158</i>	1, 198 1, 086 987 1, 069 61 1, 558 150	Platte CountyCon. Potkis township. Parkville city. Platte Woods village (part) ¹⁸ Preston township. Edgeron city. Weston township. Weston city. Polk County	5, 145 1, 186 110 984 408 352 1, 652 1, 067 16, 062	3, 312 671 1, 158 456 390 1, 801 1, 121 17, 400	2, 572 686 1, 192 427 411 1, 600 1, 028 17, 803
· · · · · · · · · · · · · · · · · · ·	467	606	500	Pettis County	31,577	33, 336	34,664		1, 264	1, 475	1, 574
Osage County Benton township Chamois city Crawford township Linn city Jackson township Meta town Jefferson township Linn township Washington township	$11, 301 \\ 1, 963 \\ 621 \\ 2, 648 \\ 758 \\ 1, 387 \\ 553 \\ 1, 224 \\ 1, 583 \\ 2, 496 \\ 1, 583 \\ 2, 496 \\ 1, 583 \\ 2, 496 \\ 1, 583 \\ 2, 496 \\ 1, 583 \\ 2, 496 \\ 1, 583 \\ 2, 496 \\ 1, 583 \\ 2, 496 \\ 1, 583 \\ 2, 496 \\ 1, 583 \\ 2, 496 \\ 1, 583 \\ 2, 496 \\ 1, 583 \\ 2, 496 \\ 1, 583 \\ 2, 496 \\ 1, 583 \\ 2, 496 \\ 1, 583 \\ 2, 496 \\ 1, 583 \\ 2, 496 \\ 1, 583 \\ 2, 496 \\ 1, 583 \\ 2, 496 \\ 1, 583 \\ 2, 496 \\ 1, 583 \\ 2, 496 \\ 1, 583 \\ 2, 496 \\ 1, 583 \\ 2, 496 \\ 1, 583 \\ 2, 496 \\ 1, 583 \\ 2, 496 \\ 1, 583 \\ 2, 496 \\ 1, 583 \\ 2, 496 \\ 1, 583 \\ 2, 496 \\ 1, 583 \\ 2, 496 \\ 1, 583 \\ 2, 496 \\ 1, 583 \\ 2, 496 \\ 1, 583 \\ 2, 496 \\ 1, 583 \\ 2, 496 \\ 1, 583 \\ 2, 496 \\ 1, 583 \\ 2, 496 \\ 1, 583 \\ 2, 496 \\ 1, 583 \\ 2, 496 \\ 1, 583 \\ 2, 496 \\ 1, 583 \\ 2, 496 \\ 1, 583 \\ 2, 496 \\ 1, 583 \\ 2, 496 \\ 1, 583 \\ 2, 496 \\ 1, 583 \\ 2, 496 \\ 1, 583 \\ 2, 496 \\ 1, 583 \\ 2, 496 \\ 1, 583 \\ 2, 496 \\ 1, 583 \\ 2, 496 \\ 1, 583 \\ 2, 496 \\ 1, 583 \\ 2, 496 \\ 1, 583 \\ 2, 496 \\ 1, 583 \\ 2, 496 \\ 1, 583 \\ 2, 496 \\ 1, 583 \\ 2, 496 \\ 1, 583 \\ 2, 496 \\ 1, 583 \\ 2, 496 \\ 1, 583 \\ 2, 583 \\ 2, 583 \\ 2, 586 \\ 1, 583 \\ 2, 496 \\ 1, 583 \\ 2, 496 \\ 1, 583 \\ 2, 496 \\ 1, 583 \\ 2, 496 \\ 1, 586 \\ 2, 586 \\ 1, 586 \\ 2, 586 \\ 1, 586 \\ 2, 586 \\ 1, 586 \\ 2, 586 \\ 1, 586 \\ 2, 586 \\ 1, 586 \\ 2, 586 \\ 1, 586 \\ 2, 586 \\ 1, 586 \\ 2, 586 \\ 2, 586 \\ 2, 586 \\ 2, 586 \\ 2, 586 \\ 2, 586 \\ 2, 586 \\ 2, 586 \\ 2, 586 \\ 2, 586 \\ 2, 586 \\ 2, 586 \\ 2, 586 \\ 2, 586 \\ 2, 586 \\ 2, 586 \\ 2, 586 \\ 2, 586 \\ 2, 586 \\ 2, 586 \\ 2, 586 \\ 2, 586 \\ 2, 586 \\ 2, 586 \\ 2, 586 \\ 2, 586 \\ 2, 586 \\ 2, 586 \\ 2, 586 \\ 2, 586 \\ 2, 586 \\ 2, 586 \\ 2, 586 \\ 2, 586 \\ 2, 586 \\ 2, 586 \\ 2, 586 \\ 2, 586 \\ 2, 586 \\ 2, 586 \\ 2, 586 \\ 2, 586 \\ 2, 586 \\ 2, 586 \\ 2, 586 \\ 2, 586 \\ 2, 586 \\ 2, 586 \\ 2, 586 \\ 2, 586 \\ 2, 586 \\ 2, 586 \\ 2, 586 \\ 2, 586 \\ 2, 586 \\ 2, 586 \\ 2, 586 \\ 2, 586 \\ 2, 586 \\ 2, 586 \\ 2, 586 \\ 2, 586 \\ 2, 586 \\ 2, 586 \\ 2, 586 \\ 2, 586 \\ 2, 586 \\ 2, 586 \\ 2, 586 \\ 2, 586 \\ 2, 586 \\ 2, 586 \\ 2, 586 \\ 2, 586 \\ 2, 586 \\ 2, 586 \\ 2, 586 \\ 2, 586 \\ 2, 586 \\ 2, 586 \\ 2, 586 \\ 2, 586 \\ 2, 586 \\ 2, 586 \\ 2, 586 \\ 2, 586 \\ 2, 586 \\ $	12,375 2,407 771 2,814 676 1,389 581 1,436 1,684 2,645	$\begin{array}{c} 12,462\\ \hline 2,390\\ 675\\ 2,620\\ 555\\ 1,478\\ 422\\ 1,459\\ 1,713\\ 2,802\\ \end{array}$	Blackwater township Bowling Green township Cedar township Dresden township Elk Fork township Flat Creek township Green Ridge township Heaths Creek township Houstonia township IJoustonia town	568 554 659 618 432 740 979 <i>835</i> 559 637 <i>809</i>	$710 \\ 720 \\ 668 \\ 685 \\ 531 \\ 839 \\ 1,046 \\ 350 \\ 805 \\ 742 \\ 326 \\ 825 \\ 742 \\ 326 \\ 825 \\ 742 \\ 326 \\ 825 \\ 742 \\ 326 \\ 825 \\ 825 \\ 825 \\ 825 \\ 825 \\ 825 \\ 825 \\ 825 \\ 825 \\ 825 \\ 825 \\ 825 \\ 825 \\ 825 \\ 825 \\ 825 \\ 825 \\ 825 \\ 825 \\ 825 \\ 825 \\ 825 \\ 825 \\ 825 \\ 825 \\ 825 \\ 825 \\ 825 \\ 825 \\ 825 \\ 825 \\ 825 \\ 825 \\ 825 \\ 825 \\ 825 \\ 825 \\ 825 \\ 825 \\ 825 \\ 825 \\ 825 \\ 825 \\ 825 \\ 825 \\ 825 \\ 825 \\ 825 \\ 825 \\ 825 \\ 825 \\ 825 \\ 825 \\ 825 \\ 825 \\ 825 \\ 825 \\ 825 \\ 825 \\ 825 \\ 825 \\ 825 \\ 825 \\ 825 \\ 825 \\ 825 \\ 825 \\ 825 \\ 825 \\ 825 \\ 825 \\ 825 \\ 825 \\ 825 \\ 825 \\ 825 \\ 825 \\ 825 \\ 825 \\ 825 \\ 825 \\ 825 \\ 825 \\ 825 \\ 825 \\ 825 \\ 825 \\ 825 \\ 825 \\ 825 \\ 825 \\ 825 \\ 825 \\ 825 \\ 825 \\ 825 \\ 825 \\ 825 \\ 825 \\ 825 \\ 825 \\ 825 \\ 825 \\ 825 \\ 825 \\ 825 \\ 825 \\ 825 \\ 825 \\ 825 \\ 825 \\ 825 \\ 825 \\ 825 \\ 825 \\ 825 \\ 825 \\ 825 \\ 825 \\ 825 \\ 825 \\ 825 \\ 825 \\ 825 \\ 825 \\ 825 \\ 825 \\ 825 \\ 825 \\ 825 \\ 825 \\ 825 \\ 825 \\ 825 \\ 825 \\ 825 \\ 825 \\ 825 \\ 825 \\ 825 \\ 825 \\ 825 \\ 825 \\ 825 \\ 825 \\ 825 \\ 825 \\ 825 \\ 825 \\ 825 \\ 825 \\ 825 \\ 825 \\ 825 \\ 825 \\ 825 \\ 825 \\ 825 \\ 825 \\ 825 \\ 825 \\ 825 \\ 825 \\ 825 \\ 825 \\ 825 \\ 825 \\ 825 \\ 825 \\ 825 \\ 825 \\ 825 \\ 825 \\ 825 \\ 825 \\ 825 \\ 825 \\ 825 \\ 825 \\ 825 \\ 825 \\ 825 \\ 825 \\ 825 \\ 825 \\ 825 \\ 825 \\ 825 \\ 825 \\ 825 \\ 825 \\ 825 \\ 825 \\ 825 \\ 825 \\ 825 \\ 825 \\ 825 \\ 825 \\ 825 \\ 825 \\ 825 \\ 825 \\ 825 \\ 825 \\ 825 \\ 825 \\ 825 \\ 825 \\ 825 \\ 825 \\ 825 \\ 825 \\ 825 \\ 825 \\ 825 \\ 825 \\ 825 \\ 825 \\ 825 \\ 825 \\ 825 \\ 825 \\ 825 \\ 825 \\ 825 \\ 825 \\ 825 \\ 825 \\ 825 \\ 825 \\ 825 \\ 825 \\ 825 \\ 825 \\ 825 \\ 825 \\ 825 \\ 825 \\ 825 \\ 825 \\ 825 \\ 825 \\ 825 \\ 825 \\ 825 \\ 825 \\ 825 \\ 825 \\ 825 \\ 825 \\ 825 \\ 825 \\ 825 \\ 825 \\ 825 \\ 825 \\ 825 \\ 825 \\ 825 \\ 825 \\ 825 \\ 825 \\ 825 \\ 825 \\ 825 \\ 825 \\ 825 \\ 825 \\ 825 \\ 825 \\ 825 \\ 825 \\ 825 \\ 825 \\ 825 \\ 825 \\ 825 \\ 825 \\ 825 \\ 825 \\ 825 \\ 825 \\ 825 \\ 825 \\ 825 \\ 825 \\ 825 \\ 825 \\ 825 \\ 825 \\ 825 \\ 825 \\ 825 \\ 825 \\ 825 \\ 825 \\ 825 \\ 825 \\ 825 \\ 825 \\ 825 \\ 825 \\ 825 \\ 825 \\ 825 \\ 825 \\ 825 \\ 825 \\ 825 \\ 825 \\ 825 \\ 825 \\ 825 \\ 825 \\ 825 \\ 825 \\ 825 \\ 825 \\ 825 \\ 82$	863 785 727 702 600 878 1,135 <i>858</i> 1,020 761 <i>846</i>	Benton township	1, 204 367 299 332 <i>181</i> 714 785 280 1, 317 <i>805</i> 1, 333	1, 373 520 374 415 821 998 342 1, 366 786 1, 631	1, 671 408 391 887 1, 041 403 1, 628 1, 022 1, 672
Argyle town Freeburg town Westphalla town Ozark County	370 319 8, 856	209 395 374 10, 766	213 480 482 9, 537	Hughesville township Lake Creek township La Monte township La Monte city Longwood township	596 389 920 502 514	627 489 983 <i>491</i> 670	653 478 1, 042 <i>515</i> 728	Looney township Morrisville town McKinley township Mair Play city Marion township Roling city	296 565 957 383 5, 591	1, 231 329 773 1, 173 451 5, 022 2, 636	540 794 1,222 464 4,315 2,256
Barren Fork township Bayou township. Big Creek township Bridges township. Gainesville city 4 Dawt township	<i>\$09</i> 237	707 1, 562 493 1, 364 <i>255</i> 355	599 1, 199 526 1, 025 <i>235</i> 280	Prairie township	491 21, 336 20, <i>354</i> 991 <i>339</i> 594	546 21, 396 20, 428 1, 119 404 670	601 21, 800 20, 806 1, 154 340 737	Marfoli downship Bolian city Mooney township Pleasant Hope town ⁴⁰ Union township Aldrich town Wishart township	3,482 1,247 174 587 198 424	1, 296 760 £39 - 534	1, 403 1, 403 840 283 594
Jackson township Jasper township Lick Creek township Longrun township	355 451 403 125	016 542 428 165 625	613 419 471 241 543	Phelps County Arlington township Doolitile town ⁴¹ Neuburg city	21, 504 2, 033 257 949	17,437 2,077 1,056	15, 308 2, 087 1, 086	Pulaski County Cullen township ⁵⁹ Waynesville city ⁵⁹ Liberty township Richland city	10, 392 3, 170 1, 010 2, 608 1, 189	10, 775 2, 488 468 2, 559 985	10, 755 2, 220 <i>392</i> 2, 652 <i>945</i>
Noble township Notlinghill township Pine Oreek township Richland township Spring Creek township Thornfield township Toledo township	402 216 1,008 191 531	$\begin{array}{r} 338\\622\\233\\1,480\\273\\674\\289\end{array}$	298 542 205 1,350 386 583 257	Cold Spring township Dawson township Dillon township Liberty township Meramee township Miller township 4 ⁻ Northwye town Rolla city (part) 4 ⁻	445 1,580 327 642 1,113	838 521 1,369 483 679 964 <i>59</i>	837 537 1, 390 459 638 1, 027	Piney township Roubidoux township Tavern township <i>Grocker city</i> Union township <i>Dixon city</i>	233 125 1, 944 718 2, 312 988	$810 \\ 711 \\ \cdot 2, 116 \\ 458 \\ 2, 091 \\ 741 \\ \end{cases}$	820 695 2, 318 <i>522</i> 2, 050 721
Pemiscot County	45, 624	46, 857	37, 284	Rolla township 47	1	5,979	4, 436	Putnam County		11, 327	11,503
Braggadocio township Deering town Gobier town to Butler township Concord township Cooter township Cooter township Cooter township Gayoso township Godair township	138 116 1,240 1,702 4,812 490 2,360	4,656 187 1,418 1,781 4,251 4,66 1,585 91 2,125	2,364 963 1,836 4,368 4,53 1,219 74 1,855	Rolla city (par) ⁴⁷ Rolla city (par) ⁴⁷ St. James township Spring Creek township Pike County Ashley township Louisiana city	9, 532 2, 902 1, 811 1, 465 16, 844 616 5, 822	5,141           2,807           1,812           1,720           18,327           678           6,371           4,669	3,670 2,390 1,294 1,507 18,001 716 5,380 3,746	Elm township Worthington town Grant township Liwonla town. Liberty township Lincoln township Madicine township Riceland township	528 193 450 694 673 653 227	2,011 220 694 220 625 869 900 775 268 655	1, 954 <i>289</i> 671 <i>257</i> 636 857 1, 059 835 <i>282</i> 628
Hayti township ⁴⁵ Hayti city ⁴⁶ Holland township Holland township Little Prairie township ⁴⁶ Caruthersville city ⁴⁶ Little River township	5,711 3,302 2,341 12,114 8,614	4, 287 2, 628 2, 326 590	3,247 1,620 2,256 2,89 9,367 4,781 2,759	Calumet township. Annada town. Clarksville city. Cuivre township. Bouling Green city. Hartford township. Indian township.	2,005 93 702 3,901 2,396 2,396 770	2, 581 110 879 3, 524 1, 975 974 707	2,522 72 739 3,569 1,855 1,121 796	Sherman township Union township Unionwille city (part) Wilson township Unionwille city (part) York township Powersville town	2,272 1,785 817 2,865 867 867 2,827	423 2, 422 1, 822 832 250 1, 121 294	566 2,275 1,619 833 192 1,189 285
Wardell town Organ township Pascola township Bragg City town	- 454 - 59 - 3, 459	450 111 4,723	272 95 2; 382 205	Peno township. Frankford city. Prairieville township. Salt River township. Ashburn town. Spencer township.	- 449 - 700 - 322 - 153 - 1.056	471 762 395 159 1,100	1, 361 546 789 702 281 1, 045	Ralls County         Center township         Center city         Clay township ³¹ Hannibal city (part) ³¹ Rensealeer town ⁶¹	965	10,040 1,047 488 1,604	10,704 1,125 516 1,516
Pascola lown Pemiscot township Brasher town Virginia township Denton town	2,016 2,016 152 2,802	\$45 2, 240 135 3, 315	262 2,700 112 3,018	Curryville town	14, 973	13,862	250 13,819 1,779 587	Hannoat city (pat) * Renseslaer town * Jasper township Salt River township Perty city	1,031 815 1,570	1, 180 978 1, 589 830	i 1, 186 1, 033 1, 946 976
Perry County	14,890	15, 358		Fair township	1 706	000	934	Saverton township	1, 355	1,845 1,797 1,005	2,059
Bois Brule township Belgique town Claryville town Margar town	66	78	69 107	Dearborn city	1 393	140 456 575	549	New London city	- 858	1	26, 431
Menfro town. Brazean township Altenburg town Frohna town ¹⁸ Willenberg town Central township Perryville city	- 272 - 208	1, 741 204 	1, 881 280 	Farley town         Marshall township         May township	1, 149	111 1,354 8 866 7 154	111 1,601 884	Cairo township Cairo town Chariton township	- 264 - 622	254 927 649	688
⁴³ OREGON — Alton gity ret											

#### MISSOURI

## Table 6.-POPULATION OF COUNTIES BY MINOR CIVIL DIVISIONS: 1930 TO 1950-Con.

-											
County and minor civil division	1950	1940	1930	County and minor civil division	1950	1940	1930	County and minor civil division	1950	1940	1930
Randolph County-Con.				St. Clair County	10, 482	13, 146	13, 289	St. Louis County—Con. Clayton township—Con.			
Jackson township	. 370 177	510 181	564 177	Appleton township	1,621	1,787	1,823	Des Peres town (part)	967		
Jacksonville town		1, 297	1,428	Annleton City	1 150	1,188	1,136	k krontenac milade 🕫	1.099		
Highee city	674	877	915	Lowry City	1,258	1, 392	1,491	Glendale city (part) 58	1,857		79
Prairie township	1,376	1,658	1, 922	Lowry City	<i>493</i> 265	488 379	549 407	Huntleigh town 58 Kirkwood city (part) 58	180 4,028	168	79
Clark city	276 157	273 155	<b>33</b> 4 195	Chalk Level township	327	413	477	Ladue city (part) ⁸⁸ Rock Hill city (part) ⁸⁸ Town and Country village ⁵⁸ Warson Woods village ⁵⁸	5, 825		
Renick town Salt River township	351	493	557	Collins township	747	748	805	Rock Hill city (part) 88	3, 823		
Salt Spring township	1 2,502	2,864 1,739	3,084	Collins town	199	193	243	Town and Country village 58	162		
Huntsville city	1,520	1,739	1,897	Dallas township	376	527 108	555 99	Warson Woods village	520	103	
Silver Creek township	545	642	732	Gerster town Doyal township	47 600	690	700	Creve Coeur township	25, 381		
Roanoke town (part)	Ĩ	21	20					Crene Coeur city (nart) 58	1,708		
Roanoke town (part) Sugar Creek township 52 Moherly city 53	14, 381	14,117	15,123	Jackson township	317	572	511	Ladue city (part) ba Olivette town	61 1,761		
Moherly city ³² Urbandale town	. 13, 115 	12,920	13, 772 48	Monegaw township	519	718	799	Operland city (part) 58	1,701	907	
Union township		44 459	451	Osage township	348	496 2,127	519 1.895	Overland city (part) 58 University City (part) 58	19, 548		
-				Osage township Osceola township Osceola city	1,730 1,082	1,190	1,048				
Ray County	15, 932	18, 584	19, 846	Polk township	259	379	316	Gravois township Crestwood city (part) ⁵⁵ Glendale city (part) ⁶⁵ Grantwood ioum Kirkwood city (part) ⁶⁵ Mackenzie village ⁶⁸ Mariborough village ¹⁸ Oakland city ⁸⁵ Website Grouge citu (part) ⁵⁵	28, 683 1, 641		
Camden township	1, 119	1,494	1, 548	Polk township Roscoe township	769	1,004	1,029	Glendale city (part) 38	3,073		
Camden city		399	407	Roscoe town Speedwell township Taber township Washington township	128 616	1 <i>26</i> 859	126 873	Grantwood town	133	80	
Crooked River township	1,601	2,085	407 2, 216	Taber township	350	547	616	Kirkwood city (part) 58	26.		
Hardin city Fishing River township ³²	747	805	821	Washington township	380	508	473	Macken 216 village 08	247 219		
Excelsion Springs city (parl) 13.	1, 211	1, 296	1, 481					Oakland city 58	1,041	789	
Vibbard town	88	65	114	St. Francois County	35, 276	35, 950	35, 832	Webster Groves city (part) 58	11, 425		
Grane Grove townshin	1, 360	1,925	2,053	•							
Knoxville township Orrick township Orrick city	738	1,059	1,332	Big River township	446	552 2, 382	512	Hadley township Clayton city (part) University City (part) ⁵⁸ Jefferson township	26, 558		
Orrick township	675	1,600	1,760 689	Iron township Bismarck city Liberty township Marion township Pendleton township. Perry township. Bonne Terre city	2, 233 1, 244	1,802	2,170 1,185	Clayton city (part)	4,711 20,344		
				Liberty township	1, 218	1,492	1,337	University City (part) 58	20, 344		
Polk township Elmira town Lawson city Richmond township	1, 389	1, 517 <i>159</i>	1, 803 187	Marion township	544	755	765	Rrentwood city	27, 221 7, 504	4. 585	2, 81
Elmira town	128	511	187 590	Pendleton township	1,309	1,329	1,225 5,771	Brentwood city Richmond Heights city (part) Rock Hill city (part) ⁵⁸ Shrewshury city Webster Groves city (part) ⁵⁸	4, 346		
Richmond township	486 6, 995	7,608	7, 653	Ronne Terre city	5, 143 3, 533	5, 391 <i>5, 780</i>	4,021	Rock Hill city (part) 58	24		
Flentieua cuy	1 402	544 242	7, 653 632			0,700	4,041	Webster Groves city (part) 58	3,382 11,965	2, 182	1, 52
Rayville town Richmond city	193	242 4,240	248 4, 129	Randolph township	8,032	9,016	9,131	WEDBLEF GIDDES CHIP (PAIL) 4	11,000		
Richmona cuy	4, 299	4, 240	4, 128	Randolph township Desloge city (part) ⁵⁷ Elbins city (part) Leadwood (uninc.) Rivermines town (part) St. Francois township ⁵⁷ Desloge city (part) ⁵⁷ Elbins city (part) ⁵⁷ Farmington city ⁵⁷ Flat River city ⁵⁷ Rivermines town (part)	1,767			Lamen township	41, 733		
Reynolds County	6, 918	9, 370	8, 923	Elvins city (part)	1,596	1,825	1,911	Lemay township Bella Villa city ⁸⁵ Lakeshire village ⁸⁵ St. George village ⁸⁵ Wilbur Park village ⁸⁵ Lincoln township Manlangod city	557		
			·	Rivermines (own (nart)	1,479	122		Lakeshire village 58	295		
Black River township	680	1,037 2,003	908	St. François township 57	16, 351	15, 033	14, 921	St. George village 58	64 <b>2</b> 743		
Jackson township	664	809	2, 221 757	Desloge city (part) si	190			Lincoln township	24,115		
Carroll township	858	1.254	1, 221 2, 750	Elvins city (part)	381	542 3,738	492 8,001		10,410	12, 875	
Logan township	2, 685	3,004 849	2,750	Flat River city 57	4, 490 5, 808	5,738	0,001	Richmond Heights city (part)	10,699		
Logan township Ellington city 44 Webb township	482	1,263	655 1,066	Rivermines town (part)	377	5,401 434	721	Meramee township	6, 446 <i>392</i>	4, 927	4, 22
			1					Meramee township Ellisville town (part) Pacific city (part)	21	21	
Ripley County		12,606	11, 176	St. Louis County 58	L	274, 230	211, 593				
Current River township	. 150	240	304	Airport township ⁵⁸ Berkeley city (part) ⁵⁸ Bridgeton town	40, 808			Midland township Breckenridge Hills village 58	33,498		
Doniphan township	3, 285	3, 199 1, 604	2,752 1,398	Berkeley city (part) 58	4, 491			Charlack pillage ¹⁸	1. 528		
Doniphan city Flatwoods township	380	415	362	Bridgeton Terrace village 53	202	169			75		
Gatewood township	. 549	668	731 655	Edmundson village 58	691			Overland city (part) 33	11,411		
Harris township Johnson township	- 702	798	655	Elmdale Village town (part) 58	566			Overland city (part) ⁸⁵ St. John village (part) ⁸⁸ Sycamore Hills village ¹⁸	2,000		
Jordan township	. 146 - 806	286 759	294 615	Elmdale Village lown (part) 58 Ferguson city (part) 58 Hazelwood village (part) 58	10,988			Vinita Park village 58	1,801		
Kelley township	. 175	227	235	Jennings city (part) ¹⁵ Jennings city (part) ¹⁵ Kinloch city ³⁵ Mary Ridge village ¹⁸ St. Ann city ³⁵ St. John village (part) ¹⁸ Schuer mann. Heights village ¹⁸ Voodson Terrace village ¹⁸	216 2			Vinita Terrace village (part) 58.	229		
Pine township		623	488	Kinloch city 58	5,957						
Poynor township	314	496	461	Mary Ridge village	528			Normandy township 58 Arbor Terrace town	29, 821	111	.]
Sherley township	1, 146	1,048	839	St. Ann city 38	4,557			Arbor Terrace town	1,150 180	909	
Thomas township Naylor city	1,307	1,760 507	1, 575 553	Schuermann Heights nillage 58	100			Bellerive town. Bel-Nor town ⁵⁸ Bel-Ridge village ⁵⁸ Berdell Hills village ⁵⁸	1,290	987	
Union township	479	567	558	Woodson Terrace tillage 58	616			Bel-Ridge village 58	1,116		
Varner township	- 836	940	772					Berdell Hills village 88	583		
Washington township	- 672	580	535	Bonhomme township 58	31,908				800 217	212	
St. Charles County	29, 834	25, 562	24, 354	Country Life Acres village 58. Crestwood city (part) 58	57			Goodfellow Terrace village 8	603	A10	
Callaway township			-	1 Des Perestonn Inort	1 000			Glen Echo Park town Goodfellow Terrace village ⁸⁸	2.219		
Cuivre township	3, 658	1,185	1, 143 2, 758			113		Hillsdale village (part) 38	<i>398</i>		
Wentzville city	1.227	3, 084 752	2, 100	Fenton town (part) Fenton town Kirkwood city (part) 58 Peerless Park town	207	171	287		73 306	280	
Dardenne townshin	1 3 602	3,433	3, 299	Rirkwood city (part) 58	14,586		1	Margona town Normandy town ¹⁸ Northwoods city ¹³ Norwood Court village ¹⁸	2,306	200	
O'Fallon city	- 789	618	594	Twin Oaks town	. 119 . 81	47 65		Northwoods city 58	1,602	733	
Femme Osage township	1 579	<i>£93</i> 1,918	233 1,959	Twin Oaks town Valley Park city Winchester town	2,956	2,091	1,772	Norwood Court village 58	72		
Augusta town	_ 218	050	1,909	Winchester town	176	108	1,778	Pasaaena Hills lown	1,102	839 059	
Portage Des Sioux fownshin	1 1 0 2 5	2.127	2,151		1.1			Pasadena Park town. Pine Lawn city (part) 58	682 5,009	009	
Portage Des Sioux town St. Charles township	- 264	254 13,815	248 13,044	Clayton township 38	30, 865			Velda town	480	495	
St Charles city 54	14.81	10,805	13,044	Clayton township ⁸⁸ Clayton city (part) Creve Coeur city (part) ⁸⁸ Crystal Lake Park town	11,524			Velda town Velda Village Hills village	· ·	1.	
St Charles city 38 St. Peters town (part)	37	10,000	10,401	Crystal Lake Park tomo	- 272 107	95		(part) 58 Vinita Terrace village (part) 58	44		·
B Distance Deut and					. 107	90		v viina 's errace village (part) 18_	. 100		******

#### Table 6 .-- POPULATION OF COUNTIES BY MINOR CIVIL DIVISIONS: 1930 TO 1950-Con.

County and minor civil division	1950	1940	1930	County and minor civil division	1950	1940	1930	County and minor civil division	1950	1940	1930
St. Louis County—Con. St. Ferdinand township ¹⁸	38, 216			Scott County	32, 842	30, 377	24,913	Stone County	9, 748	11, 298	11, 614
Harbeley oith (mart) 38	777			Commerce township	955	1,172	1,108	Alpine township	169	226	220 51(
Calverion Park town Country Club Hills village (part) ¹⁸ Ferguson city (part) ¹⁸ Flordell Hills village ¹⁵ Flordell Hills village ¹⁵ Hardewood village (part) ¹⁸	514	139		Commerce town Kelso township	<i>360</i> 8,694	418 8,537	351 7,675	Cass township East James township	336 75	334 99	
(part) 56	1, 781			Ancell town	295	306	221	East James township Flat Creek township	513 663	608 795	595 671
Flordell Hills village 58	585 1,214			Chaffee city Fornfelt city	3,134 1,539	3,049 1,504	2,902 1,500	Grant Oreek township Grant ownship Hurley township balance James township balance Lincoln township	113	40	
Florissant city 58	3,737	1,869	[	Illmo city Kelso town	1,247	1.224	1,129	Hurley township	890 372	1,017 250	1,08
Hazelwood village (part) 58 Jennings city (part) 58	120 15,207			Moreland township	276 1,998	223 2,124	<i>221</i> 1,657	Lincoln township	747	858	63
Moline Acres village 58	99			Benton town	546	408	345	Logan township	160	182	27
Washington township	21, 096			Lambert town New Hamburg town	- <i>39</i> 156	32 137	46 107	McKinley township	230	296	30
Washington township Beverly Hills city (part) 58	138			Morley township	2,014	0 000	1,941	Pierce township Crane city (part)	1,177 826	1, 391 <i>973</i>	1,49
Hillsdale village (part) 38 Pagedale city 38	3,800			Morless toann	101	2, 320 <i>522</i>	478	Pine township	727	753	35
Pagedale cily ⁵⁶ Pine Lawn city (part) ⁵⁸ Uplands Park village ⁵⁸	1,418			Vanduser town	<i>281</i> 14, 197	<i>291</i> 11, 287	<i>236</i> 7,890	Ponce de Leon township	388 1,409	$\frac{552}{1,467}$	1,38
Veltin Villano Lililo villano				Nanduser town Richland township ⁶⁰ Crowder town Sikeston city (part) ⁶⁰	133	144	130	Ruth township 62 Reeds Spring city 62 Union township	<i>313</i> 319	853 352	31
(part) ⁵⁸ Wellston city ⁵⁸	1,483 9,396			Sikeston city (part) 60	<i>11,629</i> 1,175	144 7,944 1,369	5,676 1,212	Washington township	1,097	1,305	1, 29
		1 .	ļ	Sandywoods township 60 Blodgett town	218	263	252	Galena city 62 White River township	439 47	507 69	50
St. Louis city	856, 796	816,048	821,960	Sylvania township Oran city	2,901 1,156	2,921 1,106	2, 612 940	Williams township	429	581	64
Ste. Genevieve County	11, 237	10,905	10,097	Perkins town	164	194 647	141	• • •			
Beauvais township	1, 696	1,840	1,775	Tywappity township Diehlstadt town	908 165	159	818 <i>16</i> 3	Sullivan County.	11, 299	13, 701	15, 21
St. Marus citu	635	605	554	Shannon County	8,377	11,831	10, 894	Bowman township	935	1,105	1,24
Jackson township Ste. Genevieve township 50	1, 233 6, 489	1, 213 5, 744	996 5, 274					Humphreys town	185	247 183	2
Ste. Genevieve city 59	3,992	2.787	2,662	Alley township Bartlett township	$\frac{130}{351}$	260 526	297 434	Osgood town Buchanan township	173 561	185 883	1,01
Saline township Union township	865 954	990 1,118	949 1,103	Birch Tree township	975	1.123	1,080	Clay township	985	1,200	1,27
-		} .	} .	Birch Tree city Blair Creek township	409 198	495 458	505 386	Harris town Newtown town	181 231	263 285	1 28
Saline County	26, 694	29,416	30, 598	Bowlan township	211	368	667	Duncan township Browning city (part)	800	986 122	1,12
Arrow Rock township	1, 221	1, 567	1,795	Buckeye township Casto township	400 358	492 650	409 542	Browning city (parl)	119 103	115	1
Arrow Rock town Nelson city	170 297	247 334 780	304 337	] Summersville city (part) "	7	433	398		1,178	1,501	1,68
mackwater township	602	780	817	Current township	59			Jackson township	577	762	8
Cambridge township Gilliam town		4, 606 308	5, 228 104	Delaware township Eminence township	142 1,550	177 1,794	171 1,120	Morris township	534	675 1,843	1.98
Slater city	2.836	3,070	404 5,478 1,215	Eminence city ⁶¹ Jackson township	5£7			Penn township Greencastle city	287	342	37
Clay township Elmwood township	798 1, 371	1,093	1, 215	Jackson township	264 301	433 591	578 246	Green City Pleasant Hill township	673 528	697 636	78
Blackburn town Mount Leonard town	306	314 150	292	Jasper township Montier township	570	687	764 639	Polk township	2,770	3,005	3,12
Mount Leonard town	142	100	160	II Moore township	011	687 368 472	600	Milan city Taylor township	1,97 <b>2</b> 363	2,016	2,00
Grand Pass township	1, 341	1,708	1, 965 <i>168</i>	Newton township Pike Creek township Spring Creek township	237	327 648	360 385	Union township	443	682	77
Grand Pass town Malta Bend town		115 355	1.29	11						] .	1
Liberty township	752	944	1,066 11,219	Spring Valley township	421 19	756	578	Taney County	9, 863	10, 323	8,8
Marshall city	12, 353 8, 850	12,243 8,533	8,105	Summersville city (part) 61 Winona township	1,245	1,268	1,108	Beaver township 43	1,083	1, 264	1, 2
Marshall courship Marshall courship Marshall city Miami township Adjami city	1, 281	1,828	2, 076 547	Winona city	475	1	442	Bradleyville town Big Creek township 43	69 557	60 891	
Miami city	471	535	577	Shelby County	9,730	11, 224	11,983	Branson township	2,104	1,774	1, 5
Salt Pond township	2,471	2,508	2,825 1.641	Bethel township	692	848	1,019	Branson city Cedar Creek township 63	1,314	1,011	4
Sweet Springs city	1,439	1,410	1,041	Bathel tonno	194 1,431	<i>£17</i> 1, 588	251 1,709	Jasper township	8/9	1,015	9
Schuyler County.	5,760	6,627	6,951	Black Creek township	635	756	1 704	Newton township Oliver township	242 1,995	1,802	
Chariton township	1	421	488	Clay township.	1,000	1,749	1,880	Hollister city		370	4
P adus cownsnin	1,120	1, 220	1,238	I Jackson township	859	1,163	1 257	Scott township	209	220	1
Glenwood township	405	507 648	<i>514</i> 714	Hunnewell city Jefferson township	<i>293</i> 618	312 756	842 924	Swan township	2,431	2,669	2, 1
Glenwood town	258	315	333	Lentner township		425	497	Forsyth town	1 200	150	
Liberty township	_ 0/0			North River township	226	287	309	•	· ·		
Lancaster city_	856	886	807	Salt River township	2,878 2,118	2,942 2,107	2,733	Texas County	18, 992	19, 813	18, 5
Prairie township Queen City	561		619	Taylor township	696	867 143	983	Boone township	326	398	4
Salt River township	_ 629	656	677	Leonard town Tiger Fork township	165 408	599	672	Burdine township	2,472	2,125	1,7 9
Greentop town	281	204	200	Stoddard County	1	33, 009	27, 452	Cabool city Carroll township	. 858	1,035	1,0
Scotland County	7.332	8,557	8,853			4, 280	3, 656	Summersville city (part) 64	_ 280	1, 721	1.1.1
•		953	1,105	Castor township	1 1.382	1,208	1 623	Cass township Clinton township	1,185	1,227 952	1,2
Harrison township South Gorin town	1 303	314	388	Duck Creek township	3,752	3,885	3, 413 271	1 Comment township	1 604	399	
Jafferson township	1 2 849	3 3,043 5 1,957	2,844 1,728	Dudley town	749	792	766	Date township Jackson township Raymondville town ⁶⁴	1,179	1,200	
Memphis city Johnson township		3   417	7   459	Elk township	3, 987 10, 069	4, 511 8, 937	3, 463 7, 764	Raymondville town 64	- 175		-
Miller township Mount Pleasant township	_  39)		545	Bernie Citil		1,160	1,031		825	908	
Sand Hill township	60	3 696	3 807	Derter city	- 4,024	3,108	2,714	Lynch township Morris township	1.027	1,375	5   1,
Rutledge town	2 \$11	r 24	260	11	-	1 730	1,663	Ozark township	+ 000	530	1
	67	1 850 7 <i>90</i>	854	Dileo townshin	5,144	4, 981	4, 320	Pierce township Piney township	3, 188	2,582	2 2,
Thomson township					1	614	1 579	H THOY LOW MANPAUP	1 6 600	820	21
Thomson township Arbela town	. 8		) 106 ) 142	Advance city	- 733	800		1) Houston city	- 1,41	9.53	3 1
Thomson township Arbela town Granger town Tobin township Union township		8 180 L 291	) 142 ) 322	Advance city Bell City	- 733 - 482 - 4,537 - 549	4,685	256 3, 167	Houston city	788	953	3

#### MISSOURI

#### Table 6 .- POPULATION OF COUNTIES BY MINOR CIVIL DIVISIONS: 1930 TO 1950-Con.

									·		
County and minor civil division	1950	1940	1930	County and minor civil division	1950	1940	1930	County and minor civil division	1950	1940	1930
Texas County—Con. Sherrill township ⁶⁴ Licking city ⁶⁴ Upton township	2, 416 7 <i>33</i> 889	2, 363 <i>598</i> 1, 214	2, 049 <i>435</i> 1, 138	Warren County-Con. Hickory Grove township Wright City ⁶⁶ Pinckney township.	1, 497 <i>543</i> 336	1, 359 <i>436</i> 532	1, 401 <i>429</i> 597	Webster County-Con. Hazelwood township. High Prairie township. Jackson township.	932 871 871	1, 153 1, 022 1, 093	1, 104 079 084
Vernon County	22, 685	25, 586	25, 031	Washington County	14, 689	17, 492	14, 450	Niangua township 67 Niangua city 67	925 <i>344</i>	766 293	990 253
Bacon township Harwood town Schell City Badger township	1,025 141 400 485	1,174 167 454 570	1, 202 <i>169</i> <i>413</i> 519	Belgrade township Belleview township Caledonia town Breton township	876 729 143 4,936	1,022 831 <i>189</i> 4,585	979 874 143 3, 346	Ozark township Marshfield city Union township Washington township	3, 383 <i>1, 925</i> 824 688	3, 610 <i>1, 764</i> 1, 150 824	2,990 1, <i>878</i> 891 839
Blue Mound township Center township ⁶⁵ Nevada city ⁶⁵ Clear Creek township	377 8, 817 8, <i>009</i> 595	418 9,033 <i>8,181</i> 696	502 8, 261 7, 448 673	Mineral Point town Potosi city Concord township Irondale town	304 2,359 1,393 443	2,000 2,017 1,422 446	347 1, 279 1, 241 395	West Benton township Rogersville town West Dallas township	1, 073 <i>321</i> 670	1, 258 <i>430</i> 946	1, 160 <i>461</i> 901
Coal township Deerfield township Moundville town (part)	403 686	478 834	573 794 9	Harmony township	704	1, 201	988	Worth County	5,120	6, 345	6, 535
Dover township Drywood township Milo town Sheldon city Harrison township	4 597 1, 204 124 427 575	750 1, 317 <i>129</i> 403 720	9 701 1, 290 <i>111 456</i> 943	Johnson township Kingston township Liberty township Richwoods township Union township Walton township	$593 \\ 723 \\ 717 \\ 1, 123 \\ 2, 283 \\ 612$	790 1, 131 1, 102 1, 657 2, 958 793	725 940 754 1, 284 2, 497 822	Allen township Denver town Fletchell township Greene township Middlefork township	649 144 1,659 1,184 414 525	1,005 213 1,817 1,209 556 719	1, 051 203 1, 741 1, 126 602 788
Henry township Stotesbury town	529 71	716 102	827 113	Wayne County	10, 514	12,794	12, 243	Worth town Smith township Allendale town	141 663 142	229 877 212	241 890 169
Lake township Metz township Metz town	315 659 178	432 841 <i>\$23</i>	478 878 186	Benton township Piedmont city Black River township	2, 559 1, 548 370	2, 229 1, 177 746	1,725 <i>916</i> 1,061	Union township Sheridan town	1, 210 <i>370</i>	1, 371 <i>3</i> 77	1,457 341
Montevallo township Montevallo town Moundville township Bronaugh town Moundville town (part)	437 53 955 \$14 164	568 <i>69</i> 1, 228 <i>265</i> <i>245</i>	524 78 1, 172 <i>192</i> 284 741	Cedar Creek township Cowan township Jefferson township Logán township Lost Creek township Mill Spring township	674 842 479 1,124 603 1,078	847 921 743 1, 322 1, 107	932 899 567 1,218 1,010	Wright County Boone township Brush Creek township Clark township. Norwood town (part)	15,834 905 572 1,201 325	17,967 1,193 717 1,248 <i>379</i>	16,741 1,109 733 1,192 831
Osage township. Richland township. Richards town. Virgil township. Walker township.	488 190 504 586	245 770 636 246 585 768	733 <i>255</i> 618 810	St. Francois township Greenville city Williams township Williams township	1,770	1,339 2,382 <i>572</i> 1,158 <i>511</i>	1, 477 2, 283 <i>506</i> 1, 071 <i>428</i>	Elk Creek township Gasconade township Hartville city (part) Hart township Hartville city (part)	663 1, 134 <i>49</i> 1, 154 <i>477</i> 891	966 1,374 <i>55</i> 1,159 <i>388</i>	851 1,397 67 1,329 580
Walker town. Washington township	204 2, 901	265 3,052	258 2, 732	Webster County		17, 226	420	Montgomery township	891 4.343	1, 248 3, 825	1,158 3,463
Warren County		7,734	8, 082	East Benton township	912	1,037	1,091	Mountain Grove city	3,106 20	2,431	2,225
Bridgeport township Camp Branch township Charrette township Marthasville town	1,990 347	627 561 2, 231 <i>581</i>	584 628 2, 427 <i>394</i>	Fordland city (part) East Dallas township ⁶⁷ Diggins village ⁶⁷ Fordland city (part) ⁶⁷	941 126 6	381 1,129 128	\$27 1,050 133	Pleasant Valley township Cedar Gap town Mansfield city Union township	1,910 45 963 1,103	2, 308 185 922 1, 354	2,002 84 831 1,080
Elkhorn township Truesdale town Warrenton city	2, 871 235 1, 584	2, 424 199 1, 254	2,445 185 1,250	Finley township 67 Seymour city 67 Grant township	1, 914 <i>1, 015</i> 1, 073	2,098 <i>751</i> 1,140	1,992 <i>681</i> 1,087	Grovespring town Van Buren township Wood township	104 754 1, 204	<i>135</i> 949 1, 626	10. 99 1,43

⁶⁴ TEXAS.—For footnote, see preceding page.
 ⁶⁵ VERNON.—Part of Center township annexed to Nevada city in 1949.
 ⁶⁶ WAREN.—Wright City returned in 1940 as a town.
 ⁶⁷ WEBSTER.—Parts of East Dallas township annexed to Fordland city in 1941. Diggins village returned as a town in 1940. Part of Finley township annexed to Seymour city in 1940. Part of Niangua township annexed to Niangua city in 1947.

#### Table 7.-POPULATION OF ALL INCORPORATED PLACES AND OF UNINCORPORATED PLACES OF 1,000 OR MORE: 1950 AND 1940

["Uninc." designates an unincorporated place. Figures for 1940 not available for unincorporated places and places incorporated since April 1, 1940. Asterisk (*) denotes an incorpor-rated place under 2,600 in an urbanized area. Specific unincorporated places inside urbanized areas not separately identified and therefore not listed in this table. For 1930 [**]-ulation of incorporated places, see table 6]

City, town, village, or unincorporated place	County	1950	1940	City, town, village, or unincorporated place	County	1950	1940	City, town, village, or unincorporated place	County	1950	1940
A drian A dvance Agency Airport Drive Alba		905 733 234 225 352	868 614 361 318	Appleton City Arbela Arbor Terrace* Arbyrd Arcadia	Scotland	1, 150 87 1, 150 679 414	1,188 90 909 489 346	Barnett Bates City Belgique Bella Villa* Bell City	Morgan Lafayette Perry St. Louis Stoddard	200 87 66 557 482	239 103 78 309
Albany. Aldrich Alexandria Allendale. Alma	Polk. Clark Worth	198	2, 010 239 212 366	Archie Argylo Arkoe Armstrong Arrow Rock	Osage Nodaway Howard	300 162 48 424 170	293 209 73 468 247	Belle Bellerive* Bellflower Bel-Nor ¹ * Bel-Ridge*	Maries St. Louis Montgomery St. Louis St. Louis St. Louis	$900 \\ 180 \\ 220 \\ 1,290 \\ 1,110 \\ 1,110 \\ 1,00 \\ 1,10 \\ 1,00 \\ 1,00 \\ 1,00 \\ 1,00 \\ 1,00 \\ 1,00 \\ 1,00 \\ 1,00 \\ 1,00 \\ 1,00 \\ 1,00 \\ 1,00 \\ 1,00 \\ 1,00 \\ 1,00 \\ 1,00 \\ 1,00 \\ 1,00 \\ 1,00 \\ 1,00 \\ 1,00 \\ 1,00 \\ 1,00 \\ 1,00 \\ 1,00 \\ 1,00 \\ 1,00 \\ 1,00 \\ 1,00 \\ 1,00 \\ 1,00 \\ 1,00 \\ 1,00 \\ 1,00 \\ 1,00 \\ 1,00 \\ 1,00 \\ 1,00 \\ 1,00 \\ 1,00 \\ 1,00 \\ 1,00 \\ 1,00 \\ 1,00 \\ 1,00 \\ 1,00 \\ 1,00 \\ 1,00 \\ 1,00 \\ 1,00 \\ 1,00 \\ 1,00 \\ 1,00 \\ 1,00 \\ 1,00 \\ 1,00 \\ 1,00 \\ 1,00 \\ 1,00 \\ 1,00 \\ 1,00 \\ 1,00 \\ 1,00 \\ 1,00 \\ 1,00 \\ 1,00 \\ 1,00 \\ 1,00 \\ 1,00 \\ 1,00 \\ 1,00 \\ 1,00 \\ 1,00 \\ 1,00 \\ 1,00 \\ 1,00 \\ 1,00 \\ 1,00 \\ 1,00 \\ 1,00 \\ 1,00 \\ 1,00 \\ 1,00 \\ 1,00 \\ 1,00 \\ 1,00 \\ 1,00 \\ 1,00 \\ 1,00 \\ 1,00 \\ 1,00 \\ 1,00 \\ 1,00 \\ 1,00 \\ 1,00 \\ 1,00 \\ 1,00 \\ 1,00 \\ 1,00 \\ 1,00 \\ 1,00 \\ 1,00 \\ 1,00 \\ 1,00 \\ 1,00 \\ 1,00 \\ 1,00 \\ 1,00 \\ 1,00 \\ 1,00 \\ 1,00 \\ 1,00 \\ 1,00 \\ 1,00 \\ 1,00 \\ 1,00 \\ 1,00 \\ 1,00 \\ 1,00 \\ 1,00 \\ 1,00 \\ 1,00 \\ 1,00 \\ 1,00 \\ 1,00 \\ 1,00 \\ 1,00 \\ 1,00 \\ 1,00 \\ 1,00 \\ 1,00 \\ 1,00 \\ 1,00 \\ 1,00 \\ 1,00 \\ 1,00 \\ 1,00 \\ 1,00 \\ 1,00 \\ 1,00 \\ 1,00 \\ 1,00 \\ 1,00 \\ 1,00 \\ 1,00 \\ 1,00 \\ 1,00 \\ 1,00 \\ 1,00 \\ 1,00 \\ 1,00 \\ 1,00 \\ 1,00 \\ 1,00 \\ 1,00 \\ 1,00 \\ 1,00 \\ 1,00 \\ 1,00 \\ 1,00 \\ 1,00 \\ 1,00 \\ 1,00 \\ 1,00 \\ 1,00 \\ 1,00 \\ 1,00 \\ 1,00 \\ 1,00 \\ 1,00 \\ 1,00 \\ 1,00 \\ 1,00 \\ 1,00 \\ 1,00 \\ 1,00 \\ 1,00 \\ 1,00 \\ 1,00 \\ 1,00 \\ 1,00 \\ 1,00 \\ 1,00 \\ 1,00 \\ 1,00 \\ 1,00 \\ 1,00 \\ 1,00 \\ 1,00 \\ 1,00 \\ 1,00 \\ 1,00 \\ 1,00 \\ 1,00 \\ 1,00 \\ 1,00 \\ 1,00 \\ 1,00 \\ 1,00 \\ 1,00 \\ 1,00 \\ 1,00 \\ 1,00 \\ 1,00 \\ 1,00 \\ 1,00 \\ 1,00 \\ 1,00 \\ 1,00 \\ 1,00 \\ 1,00 \\ 1,00 \\ 1,00 \\ 1,00 \\ 1,00 \\ 1,00 \\ 1,00 \\ 1,00 \\ 1,00 \\ 1,00 \\ 1,00 \\ 1,00 \\ 1,00 \\ 1,00 \\ 1,00 \\ 1,00 \\ 1,00 \\ 1,00 \\ 1,00 \\ 1,00 \\ 1,00 \\ 1,00 \\ 1,00 \\ 1,00 \\ 1,00 \\ 1,00 \\ 1,00 \\ 1,00 \\ 1,00 \\ 1,00 \\ 1,00 \\ 1,00 \\ 1,00 \\ 1,00 \\ 1,00 \\ 1,00 \\ 1,00 \\ 1,00 \\ 1,00 \\ 1,00 \\ 1,00 \\ 1,00 \\ 1,00 \\ 1,00 \\ 1,00 \\ 1,00 \\ 1,00 \\ 1,00 \\ 1,00 \\ 1,00 \\ 1,00 \\ 1,00 \\ 1,00 \\ 1,00 \\ 1,00 \\ 1,00 \\ 1,00 \\ 1,00 \\ 1,00 \\ 1,00 \\ 1,00 \\ 1,00 \\ 1,00 \\ 1,00 \\ 1,00 \\ 1,00 \\ 1,00 \\ 1,00 \\ 1,00 \\ 1,00 \\ 1,00 \\ 1,00 \\ 1,00 \\ 1,00 \\ $	621 182 218 937
Altamont Altenburg Alton Altona Amazonia	Perry Oregon	272	274 264 576 24 321	Asbury Ashburn Ash Grove Ashland Atlanta	Pike	153 970	252 159 1,101 434 507	Belton Benton Benton City Berdell Hills* Berger	Scott	516	971 408 136 213
Amity Amoret Amsterdam Ancell Anderson	Bates Bates Scott	160	172 328 172 300 938	Augusta Auliville Aurora Auxvasse Ava	Lafayette Lawrence Callaway	218 123 4,153 507 1,611	252 178 4,056 490 1,393	Berkeley Bernie Bertrand Bethany Bethel	St. Louis Stoddard Mississippi Harrison Shelby	5, 208 1, 308 390 2, 714 194	2, 577 1, 160 377 2, 682 217
Annada Annapolis Anniston Appleton	Iron Mississippi	93 490 377 120	110 390 379 119	Avilla. Avondale* Bagnell. Baring. Barnard.	Clay Miller Knox	532 74 274	178 435 118 259 341	Beverly Hills* Bevier Bigelow Billings Birch Tree	Holt Christian		687 1, 105 143 452 495

¹ Information received too late to include population (394) in Bel-Nor; see note to St. Louis County, table 6.

# Table 7.—POPULATION OF ALL INCORPORATED PLACES AND OF UNINCORPORATED PLACES OF 1,000 OR MORE: 1950 AND 1940—Con.

				1750 1111				·			
City, town, village, or unincorporated place	County	1950	1940	City, town, village, or unincorporated place	County	1950	1940	City, town, village, or unincorporated place	County	1950	1940
Birmingham Bismarek Nlackburn Blackwater Blairstown	Clay St. Francois Saline Cooper Henry	236 1, 244 306 313 199	160 1, 302 314 389 214	Chilhowee Chillicothe Chula Clarence Clark	Johnson` Livingston Livingston Shelby Randolph	335 8, 694 314 1, 123 276	415 8,012 439 1,157 273	Edmundson* Eldon Eldorado Springs Ellington Ellisville	St. Louis Miller Cedar Reynolds St. Louis	621 2, 766 2, 618 777 628	2, 590 2, 342 849 288
Bland. Blodgett. Bloomfield Blue Ridge Blue Springs	Gasconade Scott Stoddard Harrison Jackson	596 218 1,382 27 1,068	565 253 1,208 58 788	Clarksburg Clarksdale Clarksville Clarkton Claryville	Moniteau De Kalb Pike Dunklin Perry	366 282 702 1,004 16	303 307 879 733 101	Ellsinore Elmdale Village* Elmer Elmira Elmo	Carter St. Louis Macon Ray Nodaway	299 641 295 128 258	267 238 159 318
Nlythedale Bogard. Bolekow Bolivar. Bonno Terre	Harrison Carroll Andrew Polk St. Francois	238 285 250 3, 482 3, 533	266 334 341 2, 636 3, 730	Claycoma Clayton Clearmont Cleveland Clever	Clay St. Louis Nodaway Cass Christian	808 16, 035 283 163 273	13,069 243 146 291	Elsberry Elvins Eminence Essex Ethel	Lincoln St. Francois Shannon Stoddard Macon	1, 565 1, 977 527 549 226	1, 548 2, 367 639 317
Boonvillo Bosworth Bourbon Bowers Mill Bowling Green	Cooper Carroll Crawford Lawrence Pike	6, 686 503 543 29 2, 396	6, 089 505 360 59 1, 975	Clifton Hill Olimax Springs Clinton Olyde Cole Camp	Randolph Camden Henry Nodaway Benton	262 151 6, 075 115 813	278 6, 041 148 753	Eugene Everton Ewing Excelsior Springs	Cole Dade Lewis Clay Ray	180 306 316 } 5,888	232 368 309 4, 864
Bradløyville Bragg City Brandsvillo Branson Brashear	Taney Pomiscot Howell Taney Adair	69 294 204 1, 314 119	$\begin{array}{r} & 60 \\ & 318 \\ & 224 \\ 1,011 \\ & 345 \end{array}$	College Mound Collins Columbia Commerce Conception Junction	Macon St. Clair Boone Scott Nodaway	89 199 31, 974 360 285	84 193 18, 399 413 441	Exeter Fairfax Fair Play Fairview Farber	Audrain	355 806 383 259 358	249 813 431 304 386
Brasher Braymer Breckenridgo Breckenridge Hills Brentwood	Pemiscot Caldwell Oaldwell St. Louis St. Louis	152 955 617 4,063 7,504	135 975 728 4, 383	Concordia Connelsville Conway Cooter Corder	Lafayette Adair Laclede Pemiscot Lafayette	1, 218 113 514 490 541	$1,077 \\ 108 \\ 516 \\ 466 \\ 630$	Farley Farmington Fayette Fenton Ferguson		98 4,490 3,144 207 11,573	111 3,738 2,608 171 5,724
Bridgeton* Bridgeton Terraco* Brimson Bronaugh Brookfield	_ Grunay	202 578 139 214 5, 810	169 193 265 6, 174	Corning Cosby Country Club Hills* Country Life Acres Cowgill	Holt Andrew St. Louis St. Louis Caldwell	184 142 1, 731 57 241	338	Ferrelview Festus Fillmore Fisk Flat River	Butler St. Francois	126 5, 199 284 542 5, 308 181	
Browning Brownington Brumley Brunswick	Linn Sullivan Henry Miller Chariton		531 261 100 1,749	Craig Crane Creighton Crestwood* Creve Coeur		578 939 269 1,645 2,040	1, 013 272	Flemington Flordell Hills* Florissant 2 Foldy Ford City	St. Louis	$ \begin{array}{c ccccccccccccccccccccccccccccccccccc$	197 67
Bucklín Buckner Buell Buffalo Bunceton	Jackson Montgomery Dallas		842 571 88 920 648	Crocker Cross Timbers Crosstown Crowder Crystal City	Pulaski Hickory Perry Scott Jefferson	66 133 3, 499	139 144 3, 417	Fordland Forest City Fornfelt Forsyth Fortescue	Holt Scott Taney Holt	- 484 1,539 - 354	548 1, 504 290 175
Burfordville Burgess Burlington Junction Butter Butterfield	Barton Nodaway	123 746 3,333	79 164 838 2, 958 150	Crystal Lake Park Cuba Ourryville Dadeville Daisy	St. Louis Crawford Pike Dade Cape Girardeau		1, 033 266 248 248	Foster Frankford Franklin Fredericktown Freeburg	Pike. Howard Madison Osage	449 32 3, 690 370	471 325 3, 414 395
Cabool Cainesville Cairo Caledonia Caledonia	washington	618 264 143	1,0697652541392,525	Dalton Danville Darlington Dearborn Deepwater	- Platte	- 217 - 391 - 885	63 7 274 1 456 5 956	Freeman Freistatt Fremont Froina Frontenac*	Carter Perry St. Louis	- 138 - 201 - 208 - 1,099	5 132 7 208 3
Calhoun Callao Calverton Park* Camden Camden Point	Henry Macon St. Louis Ray	- 370 - 514 - 383	398 139 399	Deering De Kalb Deltu Denton	Cape Girar- deau. Pemiscot	- 300 453 - 120	$\begin{array}{ccc} 3 & 314 \\ 3 & 320 \\ 3 & 144 \\ \end{array}$	Gainesville Galena Gallatin Galt	Ozark Stone Daviess Grundy	- 30 - 43 - 1,63 - 40	$\begin{array}{c ccccccccccccccccccccccccccccccccccc$
Camdenton Cameron Campbell Canalou	{Clinton De Kalb Dunklin	-  } 3,570 1,981	3, 615 1, 786	Denver Des Arc Desloge De Soto Des Peres*	St. Francois Jefferson St. Louis	- 376 - 1,957 - 5,357 - 1,175	$   \begin{bmatrix}     6 \\     7 \\     7 \\     7 \\     2 \\     641   \end{bmatrix}   $	Gasconade Gentry Gerald Gerster	Gasconade Gentry Franklin St. Clair	44 15 42 - 42	8 494 9 196 9 371 7 108 4 152
Canton Cape Girardeau Cardwell Carl Junction Carrollton	Lewis Cape Girardea Dunklin Jasper	2,490 21,578 952 1,000	19,426 913 1,039	Dewitt Dexter Diamond Dichlstadt Diggins	Newton Scott Webster	4,62 40 16 12	$\begin{array}{c ccccccccccccccccccccccccccccccccccc$	Gibson. Gideon Gifford Gilliam	Dunklin New Madrid Macon Saline	11 1,75 1 30	$\begin{array}{c ccccccccccccccccccccccccccccccccccc$
Carterville Carthago Caruthersville Cassville Oatron	Jasper Jasper Pemiscot Barry	1,552 11,188 8,614	10, 585 6, 612 1, 214	Doniphan Doolittle	Ripley	98 1,61 23 17		Glenallen Glendale Glen Echo Park*	Howard Bollinger St. Louis St. Louis	1,44 10 4,93	$\begin{array}{c ccccccccccccccccccccccccccccccccccc$
Cedar Gap Center Centertown Centerview Centralia	Wright Ralls Cole Johnson	41 - 41 - 24 - 17	5 488 8 271 9 198	Drexel Dudley Eagleville	Harrison Clay	45 31 36 20	i0 45 19 33 i0 35 i0 35 i0 18	9 Gobler 9 Golden City 3 Goodfellow Terrace*_ 6 Goodman	Pemiscot Barton St. Louis McDonald.	1 8 5 4	$ \begin{array}{c ccccccccccccccccccccccccccccccccccc$
Chaffee Ohanois Oharlack* Charleston Oherryville	Scott Osage St. Louis Mississippi	3, 13 62 1, 52 5, 50	1 771 8	East Prairie	Mississippi	3, 03	73 20 33 2,40 08 45	3 9 Gower 6 Graham	deau. Clinton Nodaway	8	850 386 811 330 848 360

* Florissant returned in 1940 as St. Ferdinand.

## MISSOURI

# Table 7.—POPULATION OF ALL INCORPORATED PLACES AND OF UNINCORPORATED PLACES OF 1,000 OR MORE: 1950 AND 1940—Con.

	,		1							1	
City, town, village, or unincorporated place	County	1950	1940	City, town, village, or unincorporated place	County	1950	1940	City, town, village, or unincorporated place	County	1950	1940
Granby Grandin Grand Pass Grandview Granger	Saline Jackson	$1,670 \\ 263 \\ 124 \\ 1,556 \\ 122$	1,455 294 115 596 180	Jerico Springs Johnstown Jonesburg Joplin	Cedar Bates	235 24 433 }38, 711	254 30 422 37, 144	Maplewood Marble Hill Marceline Margona* Marionville	St. Louis Bollinger Linn St. Louis Lawrence	13,4164543,1723061,167	12, 875 421 3, 206 286 1, 127
Grant City Grantwood Grayson Greencastle Green City	Clinton	$1,184 \\ 133 \\ 64 \\ 287 \\ 673$	1,209 86 51 342 697	Kahoka Kansas City Kearney Kelso	Clark {Clay Jackson Clay Scott	1,847 456,622 570 276	1, 781 399, 178 543 223	Marlborough Marquand Marshal Marshfield Marshfield	St. Louis Madison Saline Webster New Madrid	219 369 8, 850 1, 925 610,	403 8, 533 1, 764 468
Greenfield Green Ridge Greentop Greenville Grovespring	l'ettis	1,213 335 281 270 104	1,353 350 254 572 133	Kennett Keytesville Kidder Kimmswick King City	Chariton Caldwell Jefferson Gentry	8, 685 733 222 207 1, 031	6, 335 854 270 172 1, 103	Marthasvillo. Martinsburg. Martinsville Mary Ridge* Maryville.	Warren Audrain Harrison St. Louis Nodaway	347 296 90 528 6, 834	321 422 119 5,700
Guilford Gunn City Hale Hallsville Hallsville	Carroll. Boone Lawrence	164 57 452 225 99	227 59 562 224 168	Kingston Kingsville Kinloch Kirksville Kirkwood		338 207 5, 957 11, 110 18, 640	394 212 10, 080 12, 132	Matthews Maysville Mayview Meadville Melbourne	New Madrid De Kalb Lafayette Linn Harrison	498 973 208 446 102	448 1,026 325 509 144
Hamilton Hanley Hills* Hannibal Hardin	St. Louis {Marion Ralls Ray	1, 728 2, 219 }20, 444 747	1,655 20,865 805	Knob Noster Knox City Koshkonong La Belle Laclede	Knox Oregon Lewis Linn	585 362 333 840 544	640 419 282 833 642	Memphis Mendon Menfro Mercer Mercer	Scotland Chariton Perry Mercer Bates	2, 035 349 80 377 88	1,935 350 93 430 75
Harris Harrisburg Harrisonville Hartsburg Hartsburg	Boone Cass Boone Wright	181 · 117 2,530 171 526	263 108 2, 322 154 393	Laddonia Ladue La Grange Lakeshire* Lamar	Lewis St. Louis Barton	599 5, 386 1, 106 295 3, 233	588 3, 981 1, 222 2, 992	Meta Metz. Mexico Miami. Middle Grove	Osage Vernon Audrain Saline Monroe	353 178 11,623 217 48	381 223 9, 053 275 - 63
Harviell • Harwood Hawk Point Hayti Hazelwood*	Lincoln	190 141 254 3, 302 336	208 167 279 2, 628	Lambert La Monte Lanagan Lancaster La Plata	Pettis McDonald Schuyler Macon	39 502 368 850 1, 331	32 491 340 886 1,421	Middletown Milan. Miller. Milo. Mindenmines	Montgomery Sullivan Lawrence Vernon Barton	240 1, 072 615 124 425	243 2, 016 519 129 550
Henderson Mound Henley Henrietta Herculancum (uninc.) Hermann	Cole Ray Jefferson Gasconade	22 64 462 1,603 2,523	81 87 544 2, 308	Laredo. Larussell Latham. Lathrop. La Tour	Jasper Moniteau Clinton	426 82 172 888 80	544 161 148 1,049 101	Mineral Point Missouri City Moberly. Modena. Mokane	Washington Clay Randolph Mercer Callaway	304 314 13, 115 95 477	350 323 12, 920 95 544
Hermitage Higbee Higginsville High Hill Highlandville		204 674 3, 428 224 46	877 3, 533 188 76	Lawson. Leadwood (uninc.) Leasburg. Lebanon Lees Summit.	St. Francois Crawford	486 1, 479 178 6, 808 2, 554	511 173 5, 025 2, 263	Moline Acres Monett Monroe City	St. Louis {Barry Lawrence {Marion Monroe	99 } 4,771 } 2,093	4, 395 1, 978
Hillsboro Hillsdale Hoberg Holcomb Holden	St. Louis Lawrence Dunklin Johnson	390 2, 902 90 505 1, 765	256 83 388 1, 818	Leeton Leonard Leslie Levasy Lewistown	Franklin	372 165 114 139 415	436 143 130 126 415	Montevallo Montgomery City Monticello Montrose Mooresville	Vernon Montgomery Lewis Henry Livingston	53 1,679 154 518 134	69 1, 671 198 487 170
Holland Holliday Hollister Hollywood Holt	Monroe Taney	409 196 542 79 270	390 207 370 140 320	Lexington Liberal. Liberty. Licking. Liege.	Barton Clay Texas Montgomery	5, 074 739 4, 709 733 77	5, 341 771 3, 598 598 83	Morehouse Morgan Morley Morrison Morrisville	New Madrid Laclede Scott Gasconade Polk	1, 635 55 494 201 296	1, 598 76 522 271 329
Hopkins Hornersville Houston Houstonia	Nodaway Dunklin Texas. Pettis	825 875 1,277 309	834 964 820 326	Lilbourn Lincoln Linn Linn Creek Linn Creek	Benton Osage Camden Linn	1, 361 316 758 162 513	1, 378 379 676 202 704	Mosby Moscow Mills Moselle Mound Oity Mound ville	Clay Lincoln Franklin Holt Vernon	213 350 130 1, 412 108	218 347 80 1, 606 247
Humansville Humo Humphreys Hunnewell Hunter	Bates Sullivan Shelby Carter	803 474 185 293 134	786 487 247 312 208	Lithium Livonia Lock Springs Lockwood Lohmann	Putnam Daviess Dade Cole	57 193 137 791 123	91 220 191 841 100	Mountain Grove Mountain View Mount Leonard Mount Moriah Mount Vernon	Wright Howell Saline Harrison Lawrence	3, 106 892 142 200 2, 057	2, 431 725 150 276 1, 082
Huntleigh. Huntsdale Huntsville. Hurdland. Iberia.	Randolph Knox Miller	180 50 1,520 268 595	168 75 1,739 311 486	Longhorn Village Longtown Louisiana Lowry City Lucerne	Perry Pike St. Clair Putnam	41 139 4, 389 493 227	138 4, 669 488 258	Napoleon Naylor Neck City Neelyville Nelson	Lafayette Ripley Jasper Butler Saline	143 520 117 457 297	132 507 358 280 334
Illmo Independence Ionia Irondale Ironton	Jackson Benton Washington Iron	1,247 36,963 120 443 1,148	1,224 16,066 116 446 1,083	Ludlow Lupus Luray Lutesville McBaine	Moniteau Clark Bollinger Boone	260 97 184 694 75	265 127 202 581 131	Neosho Nevada Newark Newburg New Cambria	Newton Vernon Knox Phelps Macon	5, 790 8, 009 156 949 295	5, 318 8, 181 187 1, 056 318
Jackson Jacksonville Jameson Jamesport Townstorm	deau. Randolph Daviess Daviess	3,707 177 185 720	3, 113 181 223 761	McFall_ McKittrick Mackenzie* Macks Creek Macon	St. Louis Camden Macon	255 100 247 108 4, 152	393 124 147 4, 206	New Florence New Franklin New Hamburg New Hampton New Haven	Montgomery Howard Scott Harrison Franklin	522 1,060 156 375 1,009	565 1, 144 137 412 1, 002
Jamestown Jasper Jefferson City Jenkins Jennings	Jasper Cole Barry	39	269 804 24, 268 52	Madison Maitland Malden Malta Bend Mansfield	Holt. Dunklin Saline	571 456 3, 396 414 963	625 539 2, 673 355 922	New London New Madrid Newtonia Newtown Niangua	Sullivon	858 2, 720 190 231 344	1, 005 2, 450 195 285 293

# Table 7.—POPULATION OF ALL INCORPORATED PLACES AND OF UNINCORPORATED PLACES OF 1,000 OR MORE: 1950 AND 1940—Con.

City, town, village, or unincorporated place	County	1950	1940	City, town, village, or unincorporated place	County	1950	1940	City, town, village, or unincorporated place	County	1950	1940
Nixa. Nocl. Norborne. Normandy* North Kansas City	Christian McDonald Carroll St. Louis Clay	509 685 1,114 2,306 3,886	370 515 1, 239 2, 688	Puxico Queen City Quitman Qulin Randles	Stoddard Schuyler Nodaway Butler Cape Girar- deau,	749 554 135 426 169	792 646 195 357 172	Smithville South Gifford South Gorin South Greenfield South Lineville	Mercer	$947 \\ 128 \\ 303 \\ 186 \\ 92$	772 163 314 210 82
Northwoods* Northwye Norwood Norwood Court* Novelty	Pheins	$egin{array}{c} 1, 602 \\ 99 \\ 345 \\ 72 \\ 188 \end{array}$	733 59 398 207	Ravanna. Ravenwood Raymond ville Raymore	Mercer Nodaway Texas	132 319 175 208	177 336 207	South West City Sparta Spickardsville Sprague Springfield	Grundy Greene	595 244 517 29 66,731	525 237 587 42 61, 238
Novinger Oak Grove Oakland [*] Oak Ridge	Adair Jackson St. Louis Cape Girar- deau.	734 761 1,041 202	703 680 789 185	Rayville Rea Reeds Reeds Spring Roger	_ Stone	.] 313	$     \begin{array}{r}       242 \\       128 \\       162 \\       353 \\       115     \end{array} $	Spring Garden Stanberry Stark City Steele Steelville	Newton Pemiscot Crawford	l I	$     \begin{array}{r}       30 \\       1,893 \\       172 \\       1,585 \\       1,013 \\       221     \end{array} $
Odessa O'Fallon Old Monroe Olean Olivette*	Lafayette St. Charles Lincoln Miller St Louis	268	1, 881 618 272 151 987	Renick Rensselaer Republic Revere Rhineland	- Ralis	965	790	Stella Stewartsville Stockton Stotesbury Stotts City	Vernon Lawrence	177 414 811 71 285 192	221 478 801 102 268 244
Oran Oregon Oronogo Orrick Osborn	Holt	870	1, 106 978 593 666 3 315	Richards Rich Hill Richland Richmond Richmond Heights	- Bates Pulaski	4,299	1,994 985	Stoutland Stoutsville Stover Strasburg Sturgeon	Cass	146 693 180 - 544	179 584 153 571 1,638
Osceola Osgood Otterville Overland Owensville	St. Clair Sullivan Cooper	. 173	$1,190\\183\\430\\2,934\\1,439$	Risco	New Madrid. Newton	137	5 429 7 152 5 556	Dummerb,	{Crawlord Franklin Shannon Texes	- - - - - - - - - - - - - - - - - - -	2, 517 306
Ozark Pacific Pagedale Palmyra	St. Louis	- } 1, 985 3, 866		Rocheport	Boone. St. Louis Atchison	37 3,84 1,51	$\begin{array}{ccc} 6 & 390 \\ 7 & 1,821 \\ 1 & 1,400 \end{array}$	Sweet Springs Sycamore Hills* Syracuse	Newton Saline St. Louis Morgan	1,439 	1,413 262 2 150
Papinsville Paris Parkville Parma Parmal	Platte New Madrid	1,40 1,18 1,18	1,47 67 1,18	Rocky Comfort Rogersville Rolla	MCDonalo	9, 35 12	$\begin{array}{c cccc} 0 & 28 \\ 1 & 430 \\ 4 & 5, 14 \\ 28 & 12 \end{array}$	4       Tarkio         5       Thayer         6       Tina	Atchison Oregon Carroll Grundy	$\begin{array}{c ccccccccccccccccccccccccccccccccccc$	9 1, 692 4 274 2 125 4 1, 219
Pasadena Hills* Pasadena Park* Pascola Pattonsburg Peach Orchard	St. Louis St. Louis Pemiscot Daviess	68 24 88	2 65 2 34 3 1,01	9    Rosendale 5    Rothville 7    Rush Hill	Andrew		15 30 52 18 27 13 19 30	0 Town and Country 0 Tracy 6 Trenton 9 Trimble	St. Louis Platte Grundy Clinton	16 20 6,15 14 30	$\begin{array}{c c} 2 \\ 230 \\ 7 \\ 7 \\ 1 \\ 126 \\ 1 \\ 340 \\ 340 \\ \end{array}$
Peculiar Peciless Park Peirce City Perkins Perry	CassSt. Louis LawrenceScott	11 11 1;12 16	9 6 1,20 4 19	7   Rutledge 8 St. Ann	Scotiand	2 4,5 14,3 1,7	14 10,80 79 1,41	9 Troy Truesdale 3 Turney	Lincoln Warren Clinton Miller St. Louis		21 269 31 65
Perryville Pevely Phelps City Philipsburg Pickering	Perry Jefferson Atchison Laclede	4,50	6 3 39 1 70 1	D7         St. Elizabeth           11         St. George*	St. Louis Phelps St. Louis Buchanan	1,8 2,4 78,8	588 75,7	Union Star Union Star Unionville University City	Franklin De Kalb Putnam St, Louis St, Louis	2,9 3' 2,0 39,8 5	73 411 50 2,052 92 33,023 63
Piedmont Pilot Grove Pilot Knob Pine Lawn Pine ville	Wayne Cooper Iron St. Louis	1,5 6 5 6,4	35 7 82 25	77         St. Louis	Ste. Genevi	eve 3,	335   6 377   3 992   2,7 253   2	05 Urbana 05 Urbandale 87 Urich 45 Valley Park	Randolph Henry St. Louis Carter	2,9	
Piney Park Platte City Platte Woods Platts burg Plats burg	Franklin Platte	7 7 1,0	59	Salem Salisbury Sandy Hook Is Santa Fe 39 Sarcoxie		1,	83 1 042 1,0	59 Vandalla 67 Vanduser 16 Velda* Velda* Velda Village Hills*	Scott St. Louis St. Louis Lawrence.	2 1, t	81 291
Pleasant Hill Pleasant Hope Pocahontas	Cass Polk Cape Gir deau,	2, i	130	118 Savannah Schell City 119 Schuermann Height Sedalia 114 Sedgewickvflle	s* St. Louis Pettis Bollinger	20,	400 306 354 20, 92	Versailles Vibbard 428 Vienna 100 Vinita Park*	Maries	1,	83 65 471 433 801
Point Pleasant Polo Poplar Bluff Portage Des Sioux Portageville	Caldwell_ Butler St. Charles New Madu	15,	549 064 11, 264 662 2.	500         Senath	Dunklin Newton Webster Shelby Shelby	1 1 2	195 1, 015 113 2, 635	091    Waco 751    Wakenda 107    Walker 756    Walnut Grove	Carroll Vernon Greene		389         237           177         237           255         253           204         265           347         310           454         430           957         5 988
Potosi Powe Powersville Prairie Hill Prairie Home	Stoddard. Putnam. Chariton. Cooper		95 227 124 208	127     Sheldon       294     Sheridan       147     Shrewsbury       251     Sikeston	Vernon Worth St, Louis	rid	,640 7	463 Wardell. 377 Warrensburg 182 Warrenton 944 Warsaw Warsaw Warson Woods !*	St. Louis	1, 1,	857         5,868           584         1,254           936         957           529         153           5,850         6,756           199         269
Preston Priceland Princeton Purcell Purdin Purdy	Hickory	1,	$\begin{array}{c ccccccccccccccccccccccccccccccccccc$	Silex_,           584         Skidmore	Lincoln Nodaway Saline Laclede Pettis	·	188 485 2,836 131 339	240         Washington	Atchison Lafayette		199 269 809 876 350 380 1,010 468

Purdy_____Barry____

³ Revised to exclude population reported in Clinton County.
 ⁴ Warson Woods returned in 1940 as Royal Oak.

### MISSOURI

# Table 7.—POPULATION OF ALL INCORPORATED PLACES AND OF UNINCORPORATED PLACES OF 1,000 OR MORE: 1950 AND 1940—Con.

City, town, village, or unincorporated place	County	1950	1940	City, town, village, or unincorporated place	County	1950	1940	City, town, village, or unincorporated place	County	1950	1940
Weatherby Weatherby Webb City Webster Groves Wellington Wellston	De Kalb Hickory Jasper St. Louis Lafayette St. Louis	156 432 6, 919 23, 390 649 9, 396	208 439 7,033 18,394 656	West Plains. Wheatland White Oak White Oak Whiteside	Howell Hickory Barry Dunklin Lincoln Cape Girar- deau	4, 918 299 394 91 93 187	4,026 269 303 136 122 175	Winona Winston Wittenberg Woodson Terrace [*] Wooldridge Worland	Shannon Daviess Perry St. Louis Cooper Bates Worth	473 278 54 616 137 40 141	480 381 84 178 115 223
Wellsville Wentworth Wentzville Westboro	Montgomery Newton St. Charles Atchison	1, 519 212 1, 227 297	1, 314 253 752 368	Wilbur Park* Williamsville Willow Springs	St. Louis Wayne Howell	743 492 1, 914	511 1, 530	Worthington Wright City	Putnam Warren	186 543 483	220 430 517
West Line Weston Westphalia		68 1,067 319	111 1,121 374	Winchester Windsor Winfield	St. Louis Henry Lincoln	176 2, 429 474	108 2, 373 484	Wyaconda Wyatt Zalma	Mississippi Bollinger	345 137	417 169

#### Table 8.-POPULATION OF CITIES OF 5,000 OR MORE, BY WARDS: 1950

[ Other cities of 5,000 or more (Berkeley, Brentwood, Excelsior Springs, Jennings, Joplin, Kinloch, Kirkwood, Maplewood, Mexico, Overland, Pine Lawn, Richmond Heights, Webster Groves, and Weilston) have no wards]

City and ward	Popula- tion	City and ward	Popula- tion	City and ward	Popula- tion	City and ward	Popula- tion
Boonville	6, 686	Clinton	6,075	Independence-Con.		Lexington	5,074
Ward 1.	1,003	Ward 1	1, 730	Ward 4	4, 445 8, 971	Word 1	778
Ward 2	1,073	Word 2	855	Ward 5 Ward 6	8,501	Ward 1 Ward 2	1, 151
Ward 3	2.224	Ward 3	1,652	Watu O	0,001	Ward 3	1,873
Ward 4	2, 386	Ward 4	1, 838	Jefferson City	25,099	Ward 4	1, 272
Brookfield	5, 810	Columbia	31, 974	Ward 1	6, 682	Marshall	8, 850
Ward 1	1, 294	Ward 1	7,809	Ward 2 Ward 3	2,044 4,821	Ward 1	2, 411
Ward 2	1,882	Ward 2	6, 614	Ward 4	4,820	Ward 2	2,000
Ward 3.	1,036	Ward 3	6, 786	Ward 5	6,732	Ward 3	1, 626
Ward 4	1, 598	Ward 4	6, 786 10, 765		0,102	Ward 4	1, 823
Cape Girardeau	· 21, 578	De Soto	5, 357	Kansas City	456, 622	Maryville	6, 834
77F	<u> </u>			Ward 1	27,061		
Ward 1	1, 814	Ward 1	1, 588	Ward 2	27, 338	Ward 1	1, 225
Ward 2 Ward 3	1,541 2,647	Ward 2	1,189	Ward 3	29, 565	Ward 2. Ward 3. Word 4	1, 891
Ward 4	2, 047 2, 964	Ward 3 Ward 4	1,469	Ward 4	25, 903	Ward 3	1,689
Ward 5	2,053	Watu 4	1, 111	Ward 5	18, 412	Ward 4	2, 029
Ward 6	1, 379	Ferguson	11, 573	Ward 6	21,020		
Ward 7	2, 389	1 Ciguson	11, 573	Ward 7	18,977	Moberly	13, 115
Ward 8	1,715	Ward 1	3,065	Ward 8 Ward 9	16,087		
Ward 9	3, 419	Word 2	1,451	Ward 10	15, 491 18, 994	Ward 1	2,857
Ward 10	895	I Ward 3	1,692	Wald 10	10,994	Word 2	3, 354
Ward 11	762	Waru 4	3, 217	Ward 11	24, 931	Ward 3	3, 071
		Ward 5	2, 148	Ward 12	20,072	Ward 4	3, 833
Carthage	11,188	1		II Ward 13	23, 247		1
Tilond t		Festus	5,199	Ward 14	22, 789	Neosho	5,790
Ward 1	2,076			YY HIG 10	22,482		
Ward 2. Ward 3.	2,170	Ward 1	1,130	Ward 16	22,988	Ward 1	3, 268
Ward 4	1,796	Ward 2	902	Ward 17	21,493	Ward 2	8, 268 2, 522
Ward 5	2, 592 2, 554	Ward 3 Ward 4	2,100	Ward 18	22,765		
haid offerences	2,001	Watu 4	1,067		19, 749	Neva da	8,009
Caruthersville	8,614	Flat River	5, 308	Ward 20 Ward 21	23, 461 13, 797		
Mond t				ξĮ.	10,101	Ward 1	2, 300
Ward 1	1, 340	Ward 1	1,608	Kennett	8,685	Ward 2	1, 521
Ward 2 Ward 3	2, 145 2, 911	ward 2	1,430			Ward 2 Ward 3	815
Ward 4	2,911 2,218	Ward 3	1,302	Ward 1	2, 323	Ward 5	2,048
	4, 410	Ward 4	968	Ward 2	1,365	wara o	1, 289
Charleston	5,501	Fulton	10,052	Ward 3	1,765		
			10,002	Ward 4 Ward 5	2,014	Poplar Bluff	15,064
Ward 1	1,090	Ward 1	1,633	TT GLU D	1, 218	Minud 1	0.010
Ward 2	1,340	Ward 2	2,310	Kirksville	11, 110	Ward 1 Ward 2	2, 948 8, 021
ward 3	2,050	ward 3	1, 584		11, 110	Ward 2	3, 021
Ward 4	1,021	Ward 4	4, 525	Ward 1	1,826	Ward 4	2, 482
Chillicothe	0.001	77		ward 2	1, 997	Ward 5	2,753
Ofumoulli Caracteria Caracteria	8,694	Hannibal	20,444	waru a	3,091		21,00
Ward 1	2.371	Ward 1		Ward 4	4, 196	ID-11-	0.0
Ward 1	2, 371 2, 181	Word 9	5,148	<b>T 1</b>		Rolla	9, 354
ward 3	2, 131	Ward 2 Ward 3	2,052	Ladue	5,386	Word 1	1 177
Ward 4	2,007	I Ward 4	1,775 3,244	Ward 1	1, 224	Ward 1 Ward 2	4, 175
		Ward 5	4, 520	Ward 2	2, 348	Ward 3	2,454
Clay ton	16,035	Ward 6	4, 520	Ward 3	1,814		4, 404
Ward 1	2 402	Independence	00.000	Lebanon	6,808	St. Charles	14, 314
Ward 2	2,408 1,330	andependence	36, 963				
Ward 3	5, 592	Ward 1	6,769	Ward 1	1,009	Ward 1	5, 417
ward 4	1,994	Ward 1	3, 167	Ward 2	2,217	Word 9	5, 417 2, 727 2, 557
Ward 5	4,711	Ward 3	5,050	Ward 3	1,216	ward 3	2, 567
			- 0,000	Ward 4	2,366	Ward 4	8,613

## Table 8.--POPULATION OF CITIES OF 5,000 OR MORE, BY WARDS: 1950-Con.

City and ward	Popula- tion	City and ward	Popula- tion	City and ward	Popula- tion	City and ward	Popula- tion
St. Joseph	78, 588	St. Louis-Con. Ward 19	33,775	Springfield—Con. Ward 6	2, 640	University City	39, 892
Ward 1 Ward 2 Ward 3 Ward 4 Ward 4	8, 177 10, 931 6, 832 8, 500 6, 450	Ward 20 Ward 21 Ward 22 Ward 22 Ward 23 Ward 24	27,061 23,409 31,984 38,572 31,264	Ward 7 Ward 8 Ward 9 Ward 9 Ward 10	2, 040 1, 851 1, 574 1, 831 2, 579	Ward 1 Ward 2 Ward 3	$     \begin{array}{r}       10,497 \\       14,343 \\       15,052     \end{array} $
Ward 6	11,840	Ward 25 Ward 26	27,232	Ward 11	2,662	Warrensburg	6,857
Ward 8 Ward 9 Ward 10	9,995 7,175	Ward 27 Ward 28	25, 203 27, 309	Ward 12 Ward 13 Ward 14 Ward 15	2, 311 3, 044 2, 117 1, 969	Ward 1 Ward 2 Ward 3	1,388 2,647
St. Louis		Ward 1	20, 354	Ward 16 Ward 17	2,924	Ward 4	1, 373
Ward 1	28,712	Ward 2 Ward 3	2, 565	Ward 18 Ward 19 Ward 20	2.088	Washington	}
Ward 3 Ward 4 Ward 5	. 32,439	Ward 4	6, 941 11, 640	Ward 21	2.070	Ward 1 Ward 2 Ward 3 Ward 4	1.802
Ward 8	- 29,741	Ward 1	3, 202	Ward 22 Ward 23 Ward 24	2,101	Ward 4	1,840
Ward 8 Ward 9 Ward 10	33.666	Ward 2 Ward 3 Ward 4		Ward 26 Ward 26 Ward 26 Ward 27	2,645	Webb City	
Ward 11. Ward 12.	30,661	Springfield	66,731	Ward 27	{	Ward 1 Ward 2 Ward 3 Ward 4	1,088
Ward 13. Ward 14. Ward 15.	- 28, 320	Ward 1	3,540	Ward 1 Ward 2	1, 175	Ward 5. Ward 6.	1,167
Ward 16 Ward 17 Ward 18	1 29.754	Ward 4	3,118	Ward 3 Ward 4	1,481	<u>}</u>	

## Table 9.--POPULATION OF URBANIZED AREAS: 1950

Area	Population	Area	Population
KANSAS CITY, MO., URBANIZED AREA		ST. JOSEPH URBANIZED AREA	82, 290
The area	698,350		
Kansas Olty, Mo Outside eity	456, 622 241, 728	St. Joseph city	78, 588 3, 702
The urbanized area includes the following minor civil divisions and parts of minor civil divisions:		The urbanized area includes the following parts of minor civil divisions: In Missouri	81, 270
In Missouri	519,980	Buchanan County (part)	81, 270
Clay County (part) Gallatin township (part) Avondale diy	18, 421 18, 421 532	Center township (part) Washington township (part) St. Joseph city	545 80, 725 78, 588
Fost Vanges Oity fown	200	In Kansas	1,020
Kansas City (part)	3, 886	Doniphan County (part) Washington township (part) Elwood city	1,020 1,020 1,020
Jackson County (part) Blue township (part) Independence eity	36, 963	CT TOTILS URBANIZED AREA	1,000
		The area	1,400,058
Brooking township (part)	442, 825	The area	858, 796
Kansas City (part)	2,488	St. Louis city Outside city	543, 262
In Kansas	1	The urbanized area includes the following minor civil divisions and parts of minor civil divisions:	
Johnson County (part) Mission township (part) Fairway city	29,550 1,816	In Missouri	1,204,368
		St. Louis County (part)	35,059
		Airport township (part) Berkeley city (part)	4,491
Mission Woods city Westwood city			
		Bridgeton Terrace village	(4)
Shawnee cownship (part)	-	Elmdale Village town (part)	10,988
Niteria Julia Consulta (mark)	143,444	]] Ferguson city (part)	216
Wyandotie County (part) Kansas Olty		Hazelwood village (part)	5,957
		Kinloch city	528
Quindaro township (part) Shawnee township (part) W yandotte township (part)		Kinloch elty Mary Ridge village	

1 That part of Country Club Hills village in Airport township had no population.

## MISSOURI

## Table 9.—POPULATION OF URBANIZED AREAS: 1950-Con.

Area	Population	Area	Popul 3
ST. LOUIS URBANIZED AREA-Con.		ST. LOUIS URBANIZED AREA-Con.	
In Missouri-Con.		In Missouri–Con.	
t Towig Clawsty (nont) Claw		St. Louis County (nart)—Con	
Airport township (part)—Con. St. Ann elty St. John village (part) Schuermann Heights village Woodson Terrace village	4 557	Normandy township—Con. Norwood Court village	
St. John village (part)	4, 557 163	Pasadena fullis fown	
Schuermann Heights village	306	Pasadena Park town	
Woodson Terrace village	616	Pine Lawn olty (nort)	
Bonhomme township (nart)	19, 595	Velda town Velda town Velda Village Hills village (part) Vinita Terrace village (part)	- 4
Bonhomme township (part) Orestwood city (part)	4	Vinita Terrace village (part)	1
Des Peres town (part) Kirkwood city (part)	205		
Valley Park city	14, 586 2, 956	St. Ferdinand township (part) Berkeley city (part)	
Valley Park ofty Clayton township (part)	28, 997	Calverton Park town Country Club Hills village (part) Forguson city (part) Forguson city (part)	
Clayton city (part) Des Peres town (part)	11, 324	Country Club Hills village (part)	- 1-
Frontenac village	967 1,099	Flordell Hills village	 1. 2
Frontena village. Glendale city (part). Kirkwood city (part).	1,857	Flotissant city Hazelwood village (part) Jennings city (part)	
Kirkwood city (part)	4,028	Hazelwood village (part)	15.2
Ladue city (part) Rock Hill city (part) University City (part) Warson Woods village	5, 325 3, 823	1	
University City (part)	(2)	Washington township Beverly Hills city (part) Hillsdale village (part)	. 21.0
warson woods village	529	Beverly Hills city (part)	
Creve Coeur township (part)	22, 965	Pagedalo city	3
		Pagedale city Pine Lawn city (part) Uplands Park village Velda Village Hills village (part) Wellston city	] ដូ
Olivette town	1, 761	Uplands Park village	
Olivetto town. Overland eity (part) University City (part) Gravois township (part) Crestwood eity (part)	155	Wellston city	- <u> </u>
Gravois township (part)	26, 361		
Crestwood city (part)	1, 641	St. Louis city	. 856,7
Glendale eity (part) Kirkwood eity (part) Mackenzie village	3, 073	In Illinois	195.6
Mackenzie village	247		
Oakland city	1,041	(houttoon township (next)	46,
webster Groves city (part)	11, 425	Granite City township	2.1
Hadley township	98 550	Granite City (part)	25
Hadley township Clayton dty (part) University City (part) Jefferson township	26, 558 4, 711	Madison County (part)         Chouteau township (part)         Granite City township         Granite City (part)         Nameoki township (part)         Madison city (part)         Granite City (part)         Wenice township (part)         Venice township (part)         Venice township (part)         Venice city (part)         Venice city	. 6,
University City (part)	20, 344 27, 221 	Granite City (part)	4.0
Brentwood city	27, 221	Venice township (part)	13.6
Richmond Heights city (part) Rock Hill city (part)	7, 804	Madison city (part)	6,5
Rock Hill city (part)	24		
Shrewsbury dty	3, 382 11, 965	St. Clair County (part)	. 149, 5
		Belleville township	32 32
Lemay township (part) Bella Villa city	24,066	Canteen township (part)	12
Bella Villa city	557	Fairmont City village	. 2.1
Lakeshire village St. George village	1 040	National City village (part)	
Wilhur Park village	7/2	Caseyville township (part)	
Lincoln township	1 04 115	Centreville township (part)	11,
Maplewood city Richmond Heights city (part)	13, 416 10, 699	Cahokia village	. 4
		Monsanto village	
Midland township (part) Breekenridge Hills village Charlaek village Elmdale Village town (part) Overland eity (part) St. John village (part) Sycamore Hills village Vinita Park village	31, 698	Fast St Tonis township	5.9 *
Charlack village	4,063 1,528	East St. Louis township	. 82, 3 82, 3
Elmdale Village town (part)	1, 528	East St. Louis city	3,6
Overland city (part)	11, 411		
St. John village (part) Sycamore Hills village	2, 336 989	Stites township Brooklyn village	
Vinita Terrace village (part)	1,801	Stos township Brooklyn village National City village (part) Stookey township (part) Sugar Loaf township (part) Dupo village.	-
Vinita Terrace village (part)	229	Stookey township (part)	. 3.1
		Dupo village	
Normandy township Arbor Terrace town	29, 821 1, 150		
Bellerive town	180	SPRINGFIELD URBANIZED AREA	
Bel-Nor town	1, 290		1
Bel-Ridge village Berdell Hills village	593	The area	75,5
Beverly Hills city (part)	800	Springfield city	
Gien Echo Park town	217	Outside city	8.8
Goodfellow Terrace village	503 2, 219		
Hillsdale village (part)	398	The urbanized area includes the following parts of minor civil divisions:	
		Greene County (part)	75.5
Jennings city (part)	73	Campbell township (part)	
Margona town Normandy town	306 2, 306 1, 602	Springfield city (part) North Campbell township (part)	- 30.7
Northwoods city		Springfield city (part)	. 36,0

² That part of University City in Clayton township had no population.

#### URBANIZED AREA MAPS

The four urbanized areas in Missouri, for which statistics are shown in table 9, are depicted in the following maps. The shaded areas, in combination, comprise the urbanized areas. To assist in locating the exact external boundaries of the areas, each boundary feature (street segment, political boundary, or other) has been assigned a number. The boundary segments thus numbered are shown on the map, and the features to which they apply are presented in the following key.

#### KEY TO NUMBERED BOUNDARY SEGMENTS

#### Kansas City, Mo., Urbanized Area

 BARNE DE LA DELANDARIA DELANDARIA DELANDARIA DE LA DELANDARIA DELANDARIA DE LA DELANDARIA DELANDARIA DE LA DELA

(121) 57th St., (122) Glenwood St., (123) 55th St., (124) Barkley St., (125) 54th St., (126) Riggs Ave., (127) 53d Ter., (128) Glen-wood St., (129) Raymond Ave. and Raymond Ave. extension, (130) Walmer St., (131) 53d St., (132) Strang Dr., (133) 51st St., (134) Nall Ave., (135) extension of 49th St. and 49th St., (136) Briar St., (137) 51st St., (138) Roc Ave. (Proebstel Rd.), (139) Johnson-Wyandotte County line, (140) Fromholtz Rd., (141) 44th Ave., (142) Mill St. (142) 42d Ave. (144) Wolff

(139) Jonnson- Wyandotte County line, (140) Fromholtz Ra.,
(141) 44th Ave., (142) Mill St., (143) 42d Ave., (144) Wolff
St., (145) Foster Rd., (146) corporate limits of Kansas City, Kans.,
(147) M. K. & T. R. R., (148) Proebstel Rd., (149) Southwest
Blvd. (U. S. Hwy. 169, State Hwy. 10), (150) 18th St., (151)
Shawnee Rd., (152) 22d St., (153) corporate limits of Kansas
City, Kans., (154) Hester Rd. (Metropolitan Ave.), (155) unnamed creek, (156) Strong Ave., (157) 47th St., (158) Argentine
Ave., (159) 44th St., (160) John Swartz Rd.,
(161) A. Kev Rd. (162) Gaither Ave. and Gaither Ave. extended

Ave., (159) 44th St., (160) John Swartz Rd.,
(161) A. Key Rd., (162) Gaither Ave. and Gaither Ave. extension, (163) Davis Creek, (164) A. T. & S. F. R. R., (165) north track of A. T. & S. F. R. R. yards, (166) corporate limits of Kansas City, Kans., (167) A. T. & S. F. R. R. spur, (168) Dan Wilson Rd. (Kaw Valley Rd., State Hwy. 132), (169) corporate Wilson Rd. (Kawa Valley Rd., State Hwy. 132), (169) corporate to Kansas City, Kans., (170) State Ave. (U. S. Hwy. 73, 100) (171) Braddish Rd., (172) Quindaro-Wyandotte township line (Parallel Rd.), (173) Kerr Rd., (174) Sharp Rd., (175) Joyce Rd., (176) Kimball Rd., (177) Nearman Rd., (178) Kimball Ave., (179) branch of Brenner Heights Creek, (180) extension of Webster Ave. and Webster Ave.,

(181) Brenner Heights Rd., (182) branch of Brenner Heights Creek, (183) Quindaro Blvd. (State Hwy. 5), (184) Fairdale St., (185) Long Rd. (Taylor St.), (186) Powell Rd., (187) abandoned R. R. bed, (188) Quindaro Blvd. (State Hwy. 5), (189) 37th St., (190) Smith Rd. (Farrow Ave.).

(185) Long Rd. (Taylor St.), (186) Powell Rd., (187) abandoned R. R. bed, (188) Quindaro Bivd. (State Hwy. 5), (189) 3rth St., (190) Smith Rd. (Farrow Ave.).
Outlying urbanized parts: (191) Sterling Ave., (192) 39th St., (193) Ridge Bivd., (194) U. S. Hwy. 40, (195) Lane Ave., (196) Biue St. (66th St.), (197) Little Blue Rd., (198) Raytown Rd., (199) 59th St. (Cassell Rd.), (200) Bristol St., (201) 59th Ter., (202) Blue Ridge Bivd., (203) 62d St., (204) Hadley St., (205) Little Blue Rd., (206) Vildwood Rd., (207) 66th St., (208) Northern Bivd., (206) 67th St. (Watterman Ave.), (210) unnamed road, (211) Lakeview Bivd. (Coles St.), (212) 67th St. and 67th St. (arbsin, (213) C. R. 1. & P. R. R. (214) Raytown Rd., (215) Gregory Rd., (216) porperty line of Ong Airport, (217) extension of Blue Ridge Bivd., (222) 54th Street Ter., (223) Sterling St., (224) Blue Ridge Bivd., (225) Wooton Rd., (226) 56th Street Ter., (227) Davis St., (223) 69th St. (Cassell Rd.).
(210) Northern Bivd., (222) 54th Street Ter., (223) Sterling St., (224) Blue Ridge Bivd., (225) Wooton Rd., (226) Stell Street Ter., (227) Davis St., (223) 79th St., (233) Colonial Dr., (232) 80th St., (234) Blust St., (235) Riggs Lane, (236) S2d St., (239) Marty St., (240) 86th St., (241) Metcalf Ave., (242) S7th St., (243) Grant St., (244) 85th St., (245) Mission–Shawnee township line (Antioch Rd.), (250) 79th St., (240) 86th St., (247) Hemlock St., (248) Elm St. (80th St.), (250) 79th St., (240) Stat St., (254) 75th St..
(257) Antone Rd. (State Hwy. 58), (258) Poplar Ave., (260) Suth Rd., (260) Suth Rev., (260) Suth Rev., (260) Suth Rev., (260) Suth Rev., (261) State Hwy. 58), (258) Poplar Ave., (261) State Hwy. 58 (Corystale Rd.), (270) Merriam Blvd.), (201) Stine Rd., (262) S.L. S. F. R. R., (263) Mission–Shawnee township line, (Antioch Rd.), (220) State Hwy. 58 (Crowsdale Rd.), (270) Merriam Blvd.), (201) State Rd., (267) Hardy St., (265) Stad St., (260) Stath Fer., (271) Mission–Shawnee township line, (260) Southwest B

#### St. Joseph Urbanized Area

Main urbanized part: (1) Corporate limits of St. Joseph, (2) C. B. & Q. R. R., (3) U. S. Hwy. 59, 71, and 169 (37th St.), (4) Seneca Ave., (5) extension of 40th St. and 40th St., (6) Mitchell Ave., (7) 42d St., (8) Pacific St., (9) 39th St., (10) Mitchell Ave., (11) corporate limits of St. Joseph, (12) South 16th St., (13) South 11th St., (14) corporate limits of St. Joseph, (15) East Ayr Lawn St., (16) Riverview Ave., (17) Springwood Ave., (18) corporate limits of St. Joseph, (19) King Hill Rd., (20) Walter L. Rd., (Continued on page 25-38)

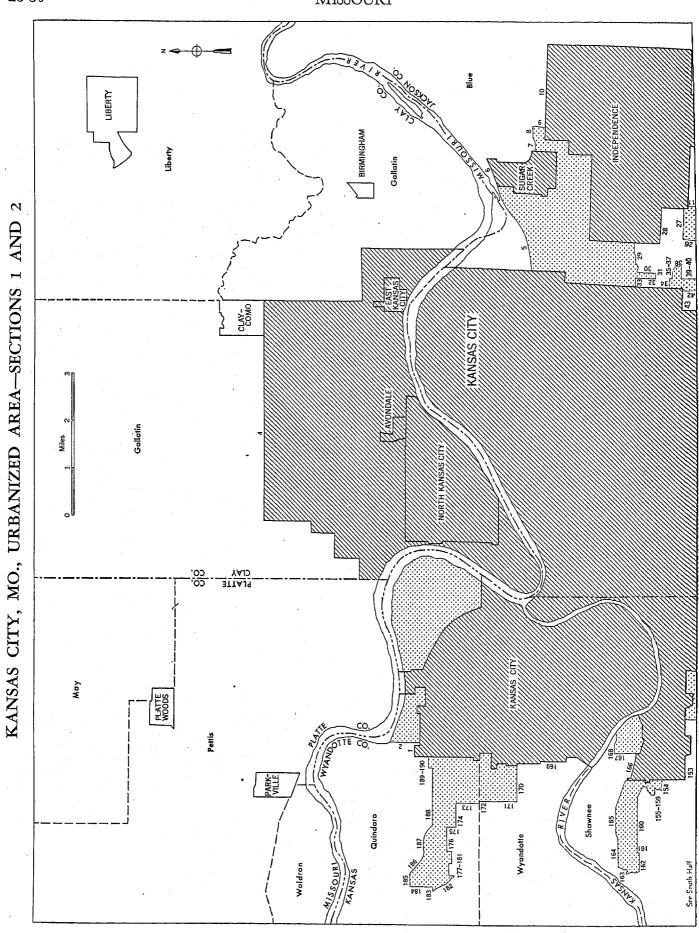
KEY TO SYMBOLS Incorporated parts Unincorporated parts Numbered boundary segments 12 State line

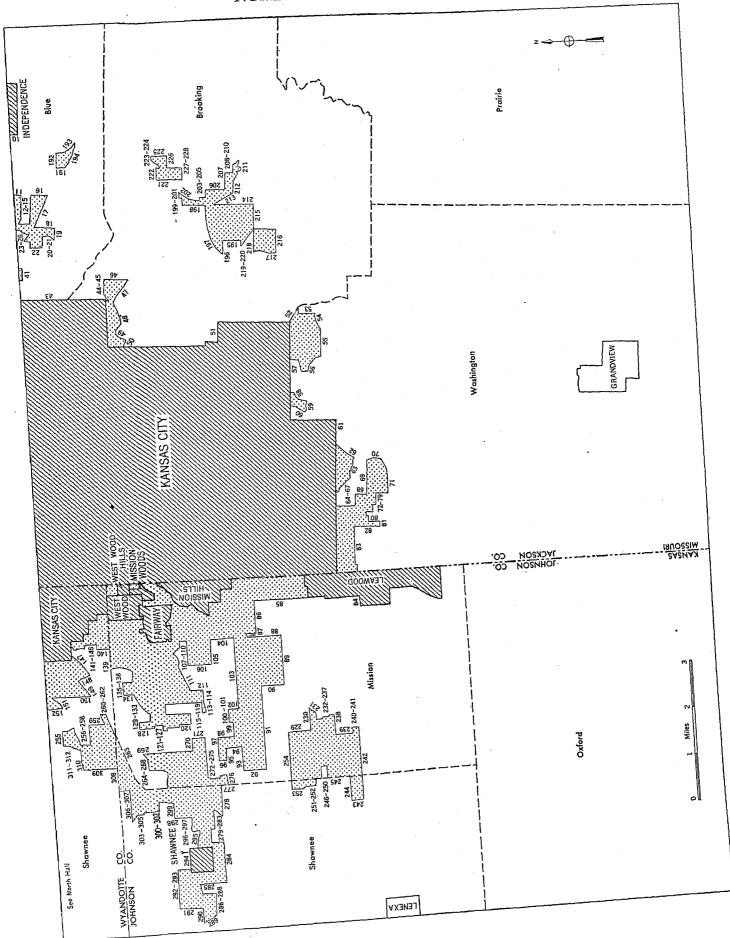
County line

Minor civil division line

25 - 29

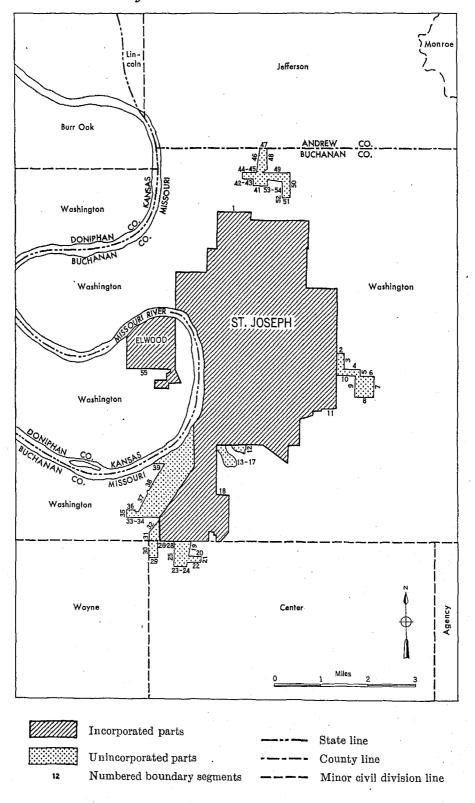




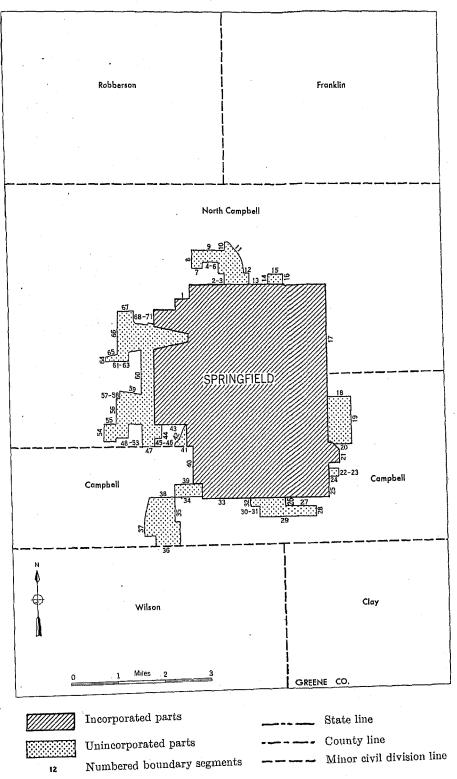


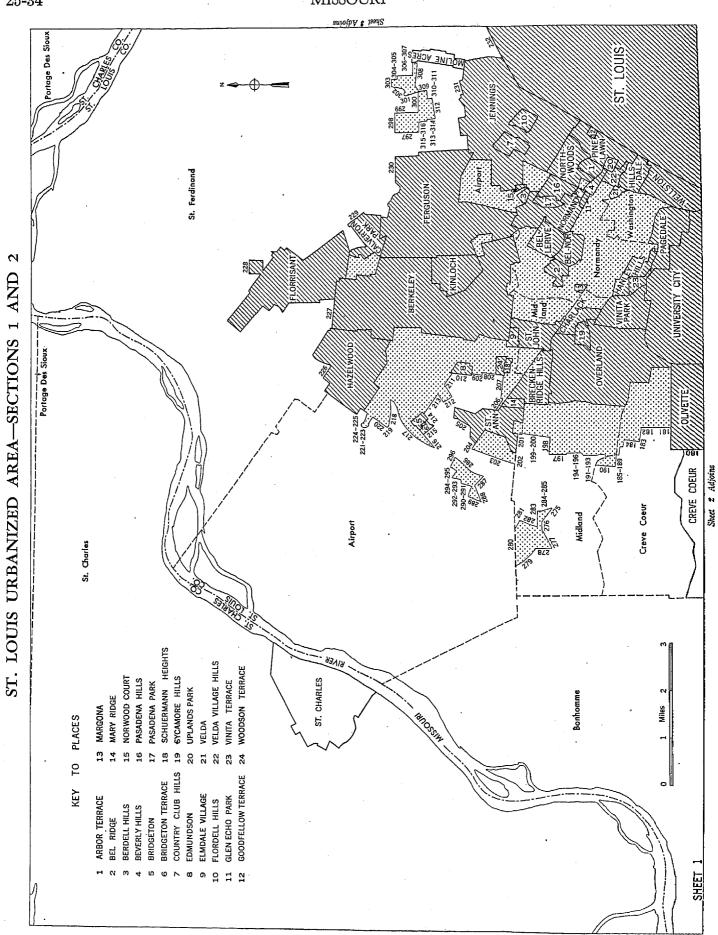
25 - 31

ST. JOSEPH URBANIZED AREA

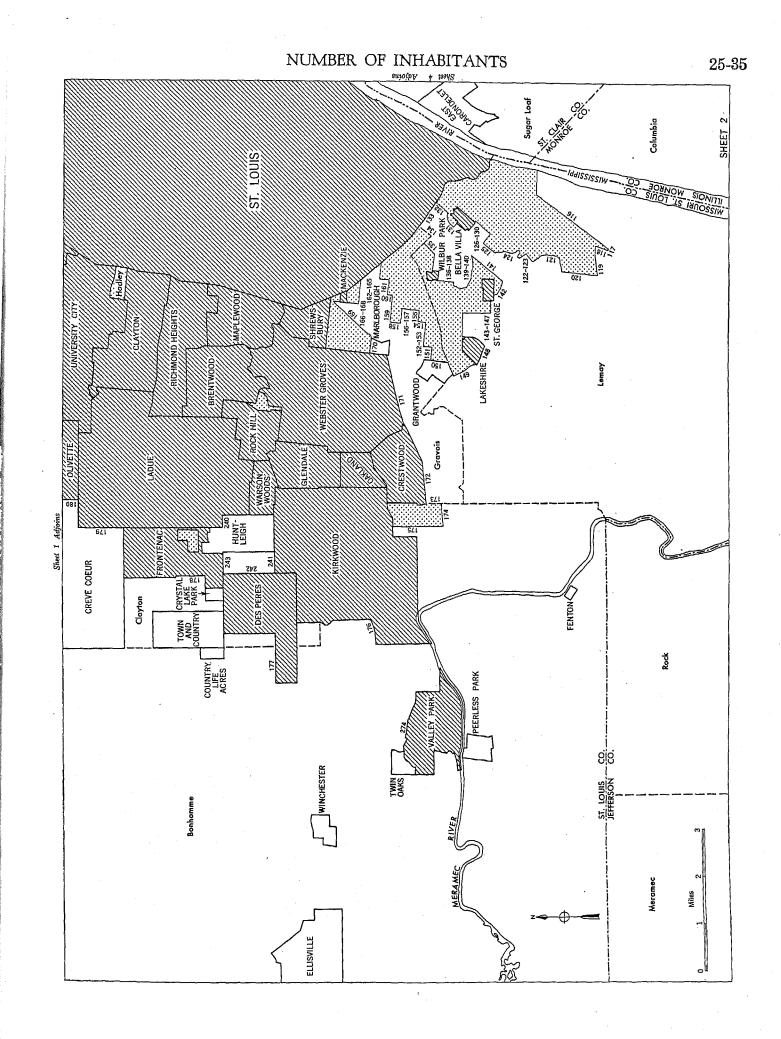


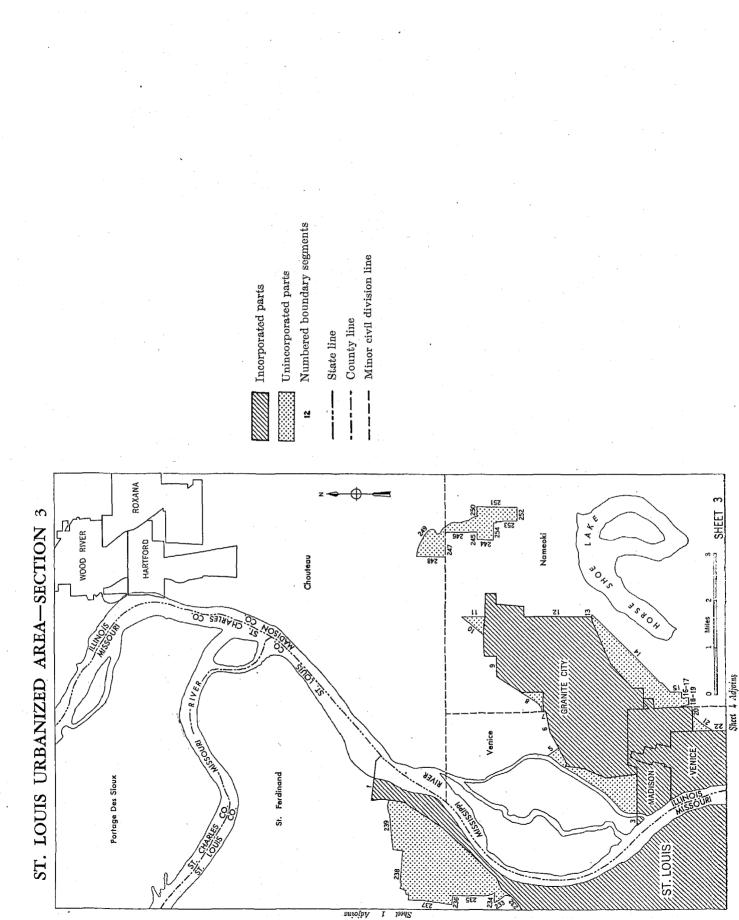
## SPRINGFIELD, MO., URBANIZED AREA





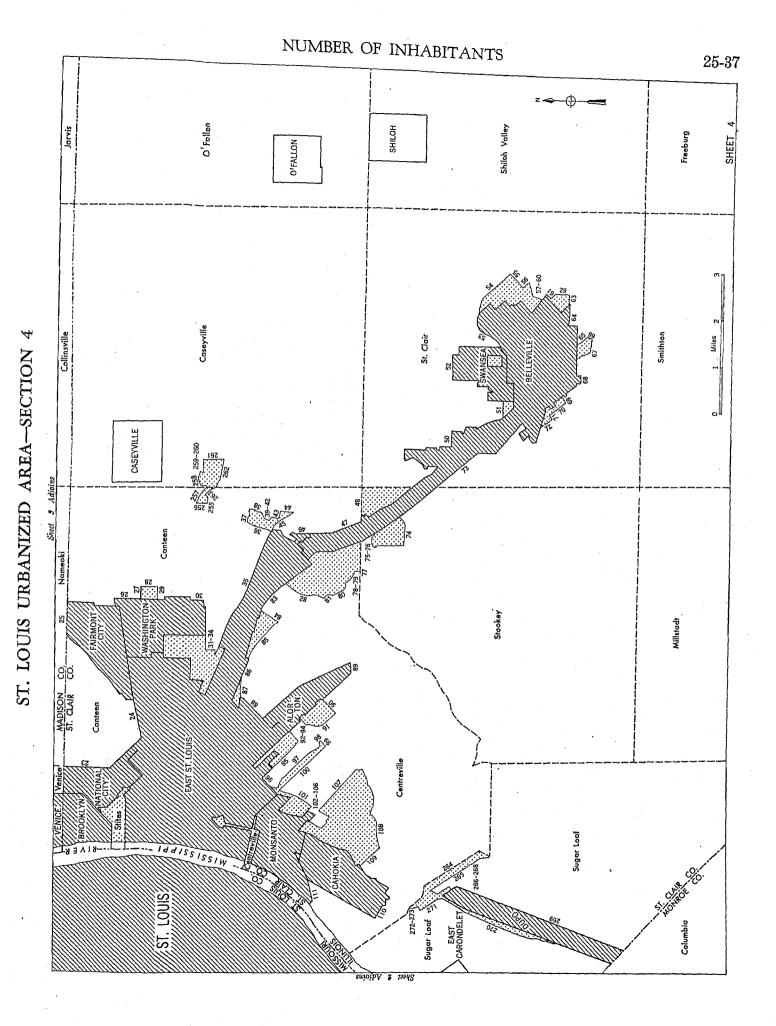
MISSOURI





MISSOURI

25-36



(21) 1st St., (22) Gideon J. Rd., (23) King Hill Rd., (24) un-named road, (25) Sherman Rd., (26) corporate limits of St. Joseph. (27) Center-Washington township line, (28) Esther St.,

Joseph, (27) Center-Washington township line, (28) Esther St.,
(29) Ollmeda Ave., (30) Center-Wayne township line, (31) unnamed road, (32) C. R. I. & P. R. R. and M. P. R. R., (33) corporate limits of St. Joseph, (34) Lake Rd. (Park View St.), (35) private road, (36) James St., (37) Diagonal St., (38) Lower Lake Rd., (39) Beaver St., (40) Kansas-Missouri State line.
Outlying urbanized parts: (41) Extension of Oscar St., and Oscar St., (42) Rte. "K", "(43) Shirley St., (44) Arcadia St., (45) Blackwell Rd., (46) C. C. W. R. R., (47) Andrew-Buchanan County line, (48) Savannah Rd., (49) Blackwell Rd., (50) Miller Rd., (51) Cook Rd., (52) Orchard St., (53) Green Valley Hwy., (54) Clara St., (55) corporate limits of Elwood.

#### St. Louis Urbanized Area

Main urbanized part: (1) Corporate limits of St. Louis, (2) Mississippi River, (3) corporate limits of Madison, (4) Gabaret Slough, (5) Rock Rd., (6) corporate limits of Granite City, (7) Nameoki-Venice township line, (8) U. S. Hwy. 67 (Main St.), (9) corporate limits of Granite City, (10) U. S. Hwy. 66 (Gonterman Rd.), (11) Wabash Ave., (12) corporate limits of Granite City, (13) Edwardsville Rd., (14) SE track of I. C. R. R. and T. S. L. & W. R. R. yards, (15) power line, (16) Hildebrand Ave., (17) Central Ave., (18) Troy Ave. and Troy Ave. extension, (19) U. S. Hwy. 66, (20) corporate limits of Madison, (21) I. C. R. R., (22) corporate limits of Madison, (21) I. C. R. R., (22) corporate limits of Fast St. Louis, (25) corporate limits of Fairmont, (26) corporate limits of Washington Park, (27) East Blvd. (Forest St.), (28) private road, (29) Audubon Ave., (30) corporate limits of Washington Park, (31) A. & S. R. R., (32) property line of Hill Brick Co., (33) Rock Rd., (34) L. & N. R. R., (35) corporate limits of East St. Louis, (36) State Hwy. 157, (37) Hillside Ave., (38) Parr Rd. (Pontiae Ave.), (39) Highland Dr., (40) Madalena St., (41) South Ave., (42) 3d St., (43) U. S. Hwy. 50, (44) St. Clair Ave., (45) S. A. Rd. 23 and U. S. Hwy. 50, (44) St. Clair Ave., (45) S. A. Rd. 23 and U. S. Hwy. 50, (46) corporate limits of East St. Louis, (50) corporate limits of Belleville, (51) North 28th St. (52) Main urbanized part: (1) Corporate limits of St. Louis,

Canteen-Stookey township line, (49) St. Clair-Stookey township line, (50) corporate limits of Belleville, (51) North 28th St., (52) corporate limits of Swansea, (53) corporate limits of Belleville, (54) North Blvd., (55) Orchard Dr., (56) State Hwy. 161, (57) Carlyle Rd., (58) McClintock Blvd., (59) corporate limits of Belleville, (60) L. & N. R. R.,

(60) L. & N. R. R.,
(61) extension of Prairie Ave. and Prairie Ave., (62) Garden Blvd.,
(63) State Hwy. 158, (64) corporate limits of Belleville,
(65) State Hwy. 13 (Freeburg Rd.),
(66) private road, (67) Richland Creek,
(68) corporate limits of Belleville, (69) State Hwy. 158, (70) State Hwy. 13, (71) South 11th St.,
(72) extension of unnamed road and unnamed road,
(73) corporate limits of Belleville, (74) property line of Golf Course,
(75) Country Club Dr.,
(76) corporate limits of Belleville,
(77) centreville-Stookey township line,
(78) unnamed road,
(79) old road cut,
(80) S. A. Rd. 42.

Rd. 42, (81) S. A. Rd. 15, (82) drainage ditch, (83) corporate limits of East St. Louis, (84) drainage ditch, (85) Lakeview Rd. (Grand Blvd.), (86) corporate limits of East St. Louis, (87) Louisiana Ave., (88) corporate limits of East St. Louis, (89) corporate limits of Alexten (10) extension of South 48th St. South 48th St. and Ave., (88) corporate minus of East St. Louis, (89) corporate minus of Alorton, (90) extension of South 48th St., South 48th St., and extension of South 48th St., (91) Alton R. R., (92) 39th St. (Owens St.), (93) corporate limits of Alorton, (94) 36th St. and 36th St. extension, (95) southwestern track of Alton R. R. yards,

(Owens St.), (93) corporate limits of Alorton, (94) 36th St. and 36th St. extension, (95) southwestern track of Alton R. R. yards, (96) corporate limits of East St. Louis, (97) northeastern track of I. C. R. R. yards, (98) Church Rd., (99) extension of 39th St.
(Owens St.), (100) southwestern track of I. C. R. R. yards, (101) M. P. R. R., (102) high tension power line, (103) corporate limits of Monsanto, (104) high tension power line, (105) Walnut Grove Ave., (106) M. P. R. R., (107) property line of Curtis-Steinberg Airport, (108) Range Lane, (109) State Hwy. 157, (110) corporate limits of Cahokia, (111) corporate limits of Monsanto, (112) Mississippi River, (113) corporate limits of Monsanto, (114) corporate limits of St. Louis, (115) Illinois-Missouri State line, (116) property line of Jefferson Barracks Military Reserva-tion, (117) unnamed road, (118) Telegraph Rd., (119) Lindbergh Blvd. (U. S. Hwy. 61), (120) Buckley Rd., (121) branch of Gravois Creek, (122) Lemay Ferry Rd. (State Hwy. 67), (123) Reavis Barracks Rd., (124) Gravois Creek, (125) Avenue "H" (Gloria Rd.), (126) Mount Olive Ave., (127) Zeiss Ave., (128) Hoffmeister Ave., (129) corporate limits of Bella Villa, (130) Bayless Rd., (131) M. P. R. R., (132) Avenue "H" (Gloria Rd.), (133) corporate limits of St. Louis, (134) Gravois-Lemay township line, (135) Hildeshime Rd., (136) Weber Rd.,

(137) corporate limits of Wilbur Park, (138) Donovan Ave. (Dana Ave.), (139) extension of Forman Spring Dr., (140) Mackenzie Creek

Creek, (141) Union Rd., (142) Reavis Barracks Rd., (143) corporate limits of St. George, (144) Reavis Barracks Rd., (145) Continental Rd., (146) Reavis Barracks Rd., (147) Tesson Ferry Rd., (148) corporate limits of Lakeshire, (149) M. P. R. R., (150) corporate limits of Grantwood, (151) Alabama St., (152) Vermont Ave., (153) Weber Rd., (154) extension of Ivy St., (155) pole line, (156) Mackenzie Rd., (157) extension of Staley Dr., Staley Dr. and extension of Staley Dr., (158) New Hampshire Rd., (159) Heege Rd. (160) La Belle St. (160) La Belle St., (161) extension of Faber Ave. and Faber Ave., (162) Genesta

(161) extension of Faber Ave. and Faber Ave., (162) Genesta St., (163) 3d Ave. and 3d Ave. extension, (164) corporate limits of St. Louis, (165) Loughborough Ave. (Foxcroft Dr.) and Lough-borough Ave. extension, (166) Mackenzie Rd., (167) corporate limits of Mackenzie, (168) Mackenzie Rd., (169) Watson Rd., (170) corporate limits of Marlborough, (171) corporate limits of Webster Groves, (172) corporate limits of Crestwood, (173) Bon-homme-Gravois township line, (174) Watson Rd., (175) U. S. Hwy. 61 (State Hwy. 77), (176) corporate limits of Kirkwood, (177) corporate limits of Des Peres, (178) corporate limits of Frontenac, (179) corporate limits of Ladue, (180) corporate limits of Olivette, of Olivette.

of Ohvette, (181) property line of Indian Meadows Golf Club, (182) Apple Pl., (183) C. R. I. & P. R. R., (184) Fairview Ave., (185) Trenton Ave., (186) Ashby Rd., (187) Liberty Ave., (188) Link Rd. (War-son Rd.), (189) Page Ave., (190) Ruckert St., (191) Creve Coeur-Midland township line, (192) Lackland Ave., (193) Eugene Ave., (194) street railway, (195) Bellcote Ave., (196) Ridge Ave., (197) extension of Bellcote Ave., Bellcote Ave. and extension of Bellcote Ave., (198) Clarendon Ave., (199) Ashby Rd., (200) Airport-Midland township line Midland township line,

Midland township line, (201) corporate limits of St. Ann, (202) Airport-Midland town-ship line, (203) Adie Rd., (204) St. Charles Rock Rd., (205) cor-porate limits of St. Ann, (206) St. Charles Rock Rd. and Geräldine Ave., (207) Loraine St. and Loraine St. extension, (208) corporate limits of Woodson Terrace, (209) Edmundson Rd., (210) corporate limits of Woodson Terrace, (209) Edmundson Rd., (210) corporate limits of Edmundson, (211) Natural Bridge Rd., (212) property line of U. S. Naval Air Station, (213) Natural Bridge Rd., (214) corporate limits of Bridgeton, (215) corporate limits of Bridgeton Terrace, (216) Long Rd., (217) State Hwy. 77, (218) Wabash R. R., (219) McHatton Rd. (Bottom Rd.), (220) Florissant Ave. (Fee Fee Rd.), (221) Laurel Ave., (222) Glenwood Ave. (223) Edgewood Ave.

(Fee Fee Rd.),
(221) Laurel Ave., (222) Glenwood Ave., (223) Edgewood Ave.,
(224) Fairmount Ave., (225) Florissant Ave. (Fee Fee Rd.), (226)
corporate limits of Hazelwood, (227) corporate limits of Berkeley,
(228) corporate limits of Florissant, (229) corporate limits of
Calverton Park, (230) corporate limits of Ferguson, (231) corporate limits of Jennings, (232) corporate limits of St. Louis, (233)
Marline Creek, (234) St. Cyr Rd., (235) C. B. & Q. R. R., (236)
Chambers Rd., (237) Bellefontain Rd., (238) Bellefontain Church
Rd., (239) State Hwy. 77.
Nonurbanized enclave: (240) Corporate limits of Huntleigh
(including Huntleigh), (241) corporate limits of Kirkwood (ex-

Nonurbanized enclave: (240) Corporate limits of Huntleigh (including Huntleigh), (241) corporate limits of Kirkwood (ex-cluding Kirkwood), (242) corporate limits of Des Peres (excluding Des Peres), (243) corporate limits of Frontenac (excluding Frontenac)

University of the second seco Rd.

Rd.,
(255) Mulberry St., (256) Progress St. and Progress St. extension, (257) New Bunkum Rd., (258) Summit St., (259) Glenwood Dr., (260) Lynwood Dr., (261) Highland Rd., (262). Old Bunkum Rd., (263) State Hwy. 157,
(264) Centreville-Sugarloaf township line, (265) drainage ditch, (266) M. P. R. R., (267) unnamed road, (268) unnamed road, (269) corporate limits of Dupo, (270) westernmost track of M. P. R. R., yards, (271) M. P. R. R., (272) Road 38, (273) State Hwy. 3, (275) New Dorsett Rd., (276) Old Dorsett Rd., (277) Fee Fee

(274) corporate limits of valley rark, (275) New Dorsett Rd., (276) Old Dorsett Rd., (277) Fee Fee Church Rd., (278) extension of Edgeworth Ave. and Edgeworth Ave., (279) C. R. I. & P. R. R., (280) Airport-Midland township line, (281) Midland Blvd., (282) Fee Fee Church Rd., (283) Grape Ave. and Grape Ave. extension, (284) unnamed road, (285) Old

Ave., (280) State Hwy. 77, (287) Old St. Charles Rd., (288) Welland Ave., (289) Falcon Ave., (290) Old St. Charles Rd., (291) Midview Ave., (292) Oak St., (293) Raymond Ave., (294) St. Charles Rock Rd. (U. S. Hwy. 40 and 61), (295) Kenneth St., (296) Elrath Ave.,

(297) Bon Oak Dr., (298) extension of Crown Point Dr. and Crown Point Dr., (299) extension of Cloverdale Dr. and Clover-dale Dr., (300) Chambers Rd., (301) Halls Ferry Rd., (302) unnamed stream, (303) extension of Duchess Dr. and Duchess Dr., (304) Lord Dr., (305) Princess Dr., (306) Earl Dr., (307) Walker Dr., (308) Chambers Rd., (309) Halls Ferry Rd., (310) Kappel Dr., (311) Gardner Dr., (312) abandoned R. R. right-of-way, (313) Balboa Dr., (314) Herman Dr., (315) unnamed road, (316) Chambers Rd.

#### Springfield Urbanized Area

(1) Corporate limits of Springfield, (2) Grant Ave., (3) Kerr St., (4) Missouri Ave., (5) Morton St., (6) Fort Ave., (7) property line of Zoo Park, (8) Bolivar Rd., (9) property line of Zoo Park and Fair Grounds, (10) Grant Ave., (11) Pullers Branch, (12) property line of Doling Park, (13) corporate limits of Springfield, (14) Kellet Ave., (15) Nora St., (16) National Ave., (17) corporate limits of Springfield, (18) Mill St., (19) Barnes Rd., (20) Grand St., (21) corporate limits of Springfield, (22) Shady Valley Rd., (23) Wildan Ave., (24) Cinderella Rd., (25) corporate limits of

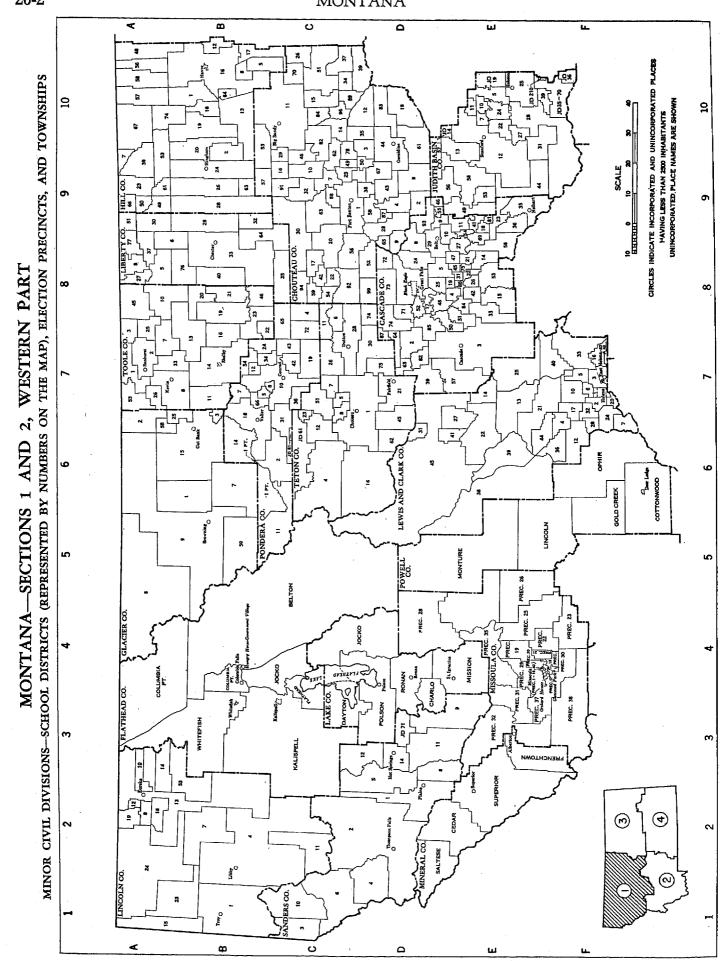
Springfield, (26) National Ave. (Latoka St.), (27) Cherokee St. (National Blvd.), (28) Congress Ave., (29) Seminole St., (30) Holland Ave., (31) Cherokee St., (32) Jefferson Ave., (33) cor-porate limits of Springfield, (34) Sunshine St. (State Hwy. 123), (35) property line of U. S. Medical Center, (36) Campbell-Wilson township line, (37) property line of U. S. Medical Center, (38) Sunshine St. (State Hwy. 123), (39) property line of St. De Chantal Academy, (40) corporate limits of Springfield, (41) Campbell-North Campbell township line, (42) Jordan Creek, (43) corporate limits of Springfield, (44) Park St., (45) Madison St., (46) West Ave., (47) Campbell-North Campbell township line, (48) Scenic Drive (U. S. Hwy. 60), (49) Mt. Vernon Ave., (50) Glenn Ave., (51) Southern St., (52) Golden Ave., (53) Page St., (54) Overhill Ave., (55) Mt. Vernon Ave., (56) Golden Ave., (57) U. S. Hwy. 66 (State Hwy. 123), (58) Hillerest Ave., (59) Frisco Rwy. (S. L.-S. F. Rwy.), (60) Fulbright Ave., (61) Frisco Rwy. (S. L.-S. F. Rwy.), (62) McArthur Ave., (63) Calhoun St., (64) power line, (65) Frisco Rwy.. (S. L.-S. F. Rwy.), (66) Hutchinson Ave., (67) High St., (68) property line of Frisco Tie-Treating Plant, (69) northern track of Frisco Rwy. yard, (70) Clifton Ave., (71) Atlantie St.

## Montana

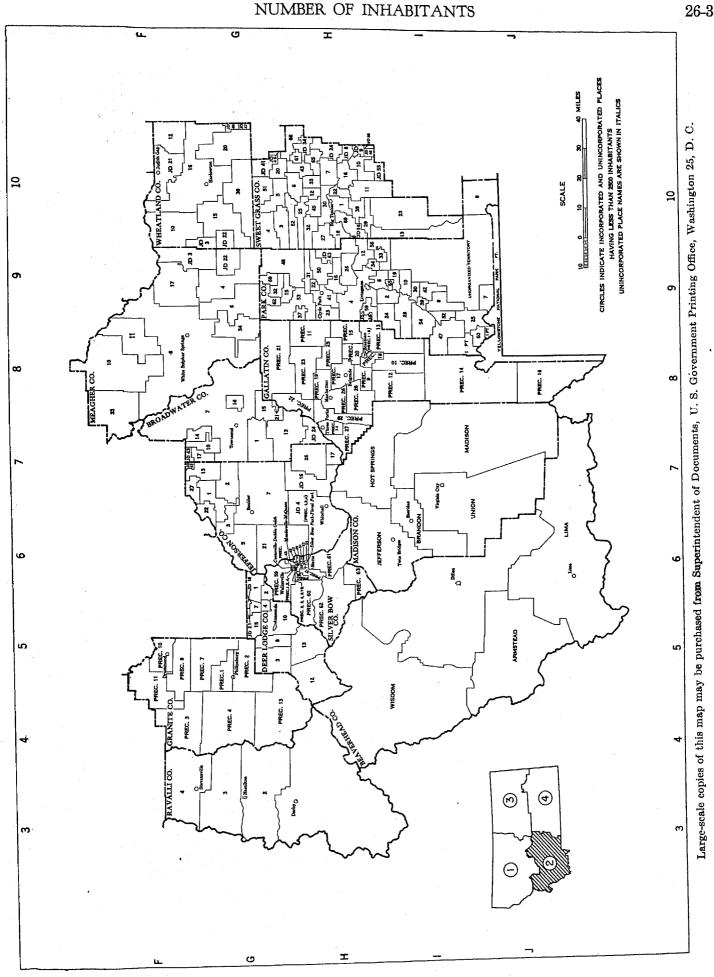
## LIST OF TABLES

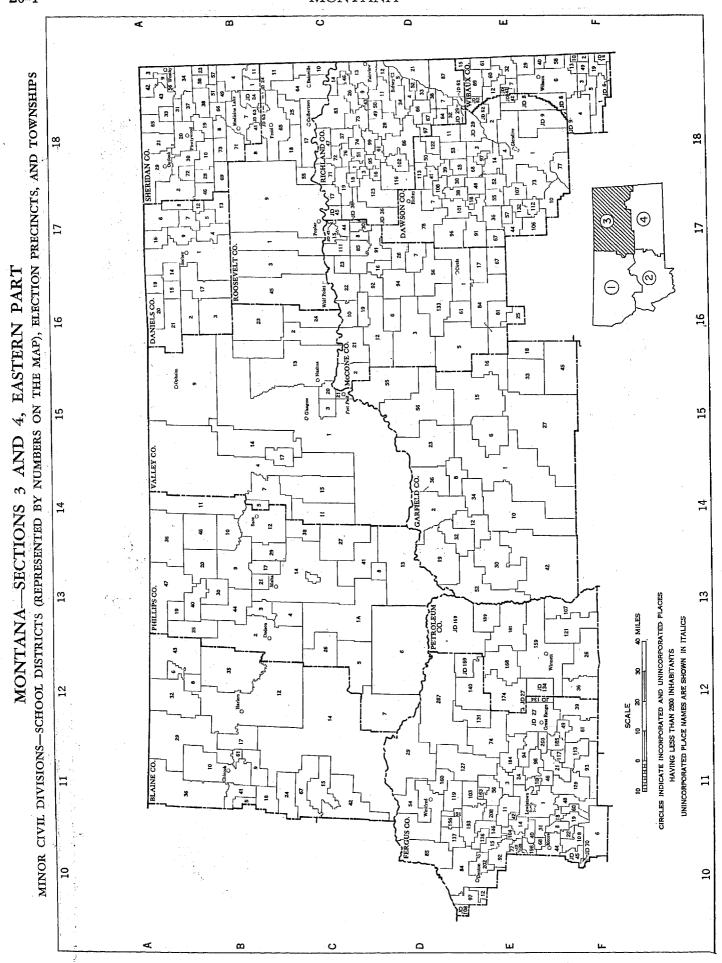
[Page numbers listet here omit the State prefix number which appears as part of the page number of each page. The prefix for this State is 26]

Table	Page
1.—Population of Montana, urban and rural: 1870 to 1950	6
2.—Population in groups of places according to size: 1950	6
3.—Population in groups of places according to size: 1900 to 1950	6
4.—Population of cities of 10,000 or more from earliest census to 1950	7
5.—Area and population of counties, urban and rural: 1930 to 1950	8
6.—Population of counties by minor civil divisions: 1930 to 1950	9
7.—Population of all incorporated places and of unincorporated places of 1,000 or more: 1950 and 1940	16
8.—Population of cities of 5,000 or more, by wards: 1950	16
9.—Population of urbanized areas: 1950	-
26-1	

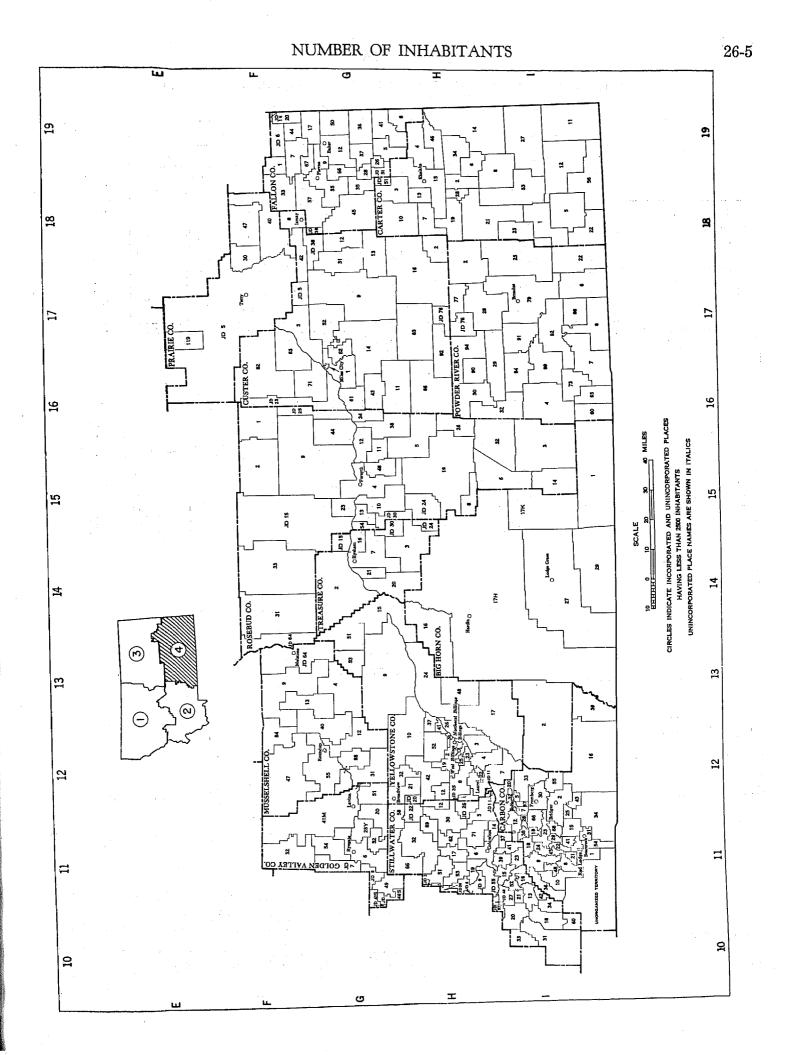


MONTANA





MONTANA



## MONTANA

#### Table 1.-POPULATION OF MONTANA, URBAN AND RURAL: 1870 TO 1950

[For description of new and old urban definitions, see text. Minus sign (--) denotes decrease]

		The State	1		Urban	territory		F	lural territor	Percent of total		
Census date	Population	Increase o ceding o	ver pre- ensus	Number of urban	Population	Increase ceding	over pre- census	Population	ceding	over pre- census	Urban	Rural
:	5. 	Number	Percent	places 1		Number	Percent		Number	Percent	· •	
New urban definition, 1950 (Apr. 1) .	591, 024	31, 568	5.6	26	258, 034			332, 990			43.7	56.3
Old urban definition: 1950 (Apr. 1)	559,456	31, 568 21, 850 11, 283 172, 836 132, 724	5.6 4.1 2.1 46.0 54.5	25 23 18 17 14	252, 906 211, 535 181, 036 172, 011 133, 420	41, 371 30, 499 9, 025 38, 591 48, 866	19.6 16.8 5.2 28.9 57.8	338, 118 347, 921 356, 570 376, 878 242, 633	9, 803 8, 649 20, 308 134, 245 83, 858	2.8 2.4 5.4 55.3 52.8	42, 8 37, 8 33, 7 31, 3 35, 5	57, 2 62, 2 66, 3 68, 7 64, 6
1900 (June 1) 1890 (June 1) 1880 (June 1) 1870 (June 1)	142,924 39,159	100, 405 103, 765 18, 564	70. 3 265. 0 90. 1	10 6 2 1	84, 554 38, 787 6, 987 3, 106	45, 767 31, 800 3, 881	118.0 455.1 125.0	158, 775 104, 137 32, 172 17, 489	54, 638 71, 965 14, 683	52. 5 223. 7 84. 0	34.7 27.1 17.8 15.1	65, 8 72, 1 82, 2 84, 1

¹ According to the new urban definition, the urban population comprises persons residing in urban territory but not necessarily in an urban place, which is defined as an incorporated place of 2,600 or more, or an unincorporated place of 2,500 or more located outside an urbanized area. Under the old definition, incorporated places of 2,500 or more and places urban under special rule are classified as urban places. In Montana there were no places urban under special rule.

#### Table 2.-POPULATION IN GROUPS OF PLACES ACCORDING TO SIZE: 1950

Type of area and size of place	Number of places	Population	Percent of total popula- tion	Percent of total	Type of area and size of place	Number of places	Population	Percent of total popula- tion	Percent of total
The State		591, 024	100. 0		Rural, total		332, 990	56. 3	100, 0
Urban, total	26	258, 034	43. 7	100.0	Places under 2,500.	104	93, 506	15.8	28.1
Places of 25,000 to 50,000 Places of 10,000 to 25,000 Places of 5,000 to 10,000 Places of 2,500 to 5,000	1.4	104, 299 62, 645 51, 704 39, 386	17, 6 10, 6 8, 7 6, 7	40, 4 24, 3 20, 0 15, 3	Places of 2,000 to 2,600           Places of 1,600 to 2,000           Places of 1,000 to 1,600           Places under 1,000           Other rural territory	15 15 67	15, 566 25, 870 17, 781 34, 289 239, 484	2. 6 4. 4 3. 0 5. 8 40. 5	4.7 7.8 5.3 10,3 71,9

## Table 3 .- POPULATION IN GROUPS OF PLACES ACCORDING TO SIZE: 1900 TO 1950

	19	950					
Subject and class of place	New urban definition	Old urban definition	1940	1930	1920	1910	1900
NUMBER OF PLACES						-	
Urban territory	26	25	23	18	17	14	10
Places of 25,000 to 50,000	4	3 4 6 12	2 4 6	2 4 6	1 5 6	1 5 8	122
Rural territory		95	11 92	6 98	90 90	5 43	16
Places of 1,000 to 2,500 Places under 1,000		28 67	25 67		24 66	40 12 31	
Cumulative summary: Places of 25,000 or more Places of 10,000 or more Places of 5,000 or more Places of 2,600 or more Places of 2,600 or more POPULATION	7	3 7 13 25	2 6 12 23	2 6 12 18	1 6 12 17	1 6 9 14	1 3 4 10
Urban territory		252, 906	211, 535	181, 036	172, 011	133, 420	84, 554
Places of 25,000 to 50,000 Places of 10,000 to 25,000 Places of 2,600 to 10,000 Places of 2,600 to 5,000	62, 645 51, 704 30, 386	104, 299 62, 645 46, 576 39, 386	67,009 67,770 43,166 33,590	68, 354 55, 334 38, 245 19, 103	41, 611 75, 594 37, 127 17, 679	39, 165 59, 497 16, 015 18, 743	30, 470 25, 700 9, 453 18, 931
Rural territory	332, 990	338, 118	347, 921	356.570	376, 878	242, 633	158, 775
Places of 1,000 to 2,500 Places under 1,000 Other rural territory	59, 217	44, 079 34, 289 259, 750	39, 394 34, 273 274, 254	36, 270 34, 109 286, 191	36, 462 33, 237 307, 179	18, 835 16, 351 207, 447	11, 354 4, 351 143, 070

### Table 3 .- POPULATION IN GROUPS OF PLACES ACCORDING TO SIZE: 1900 TO 1950-Con.

and a set of the set of the set of the	19	150	,		.			
Subject and class of place	New urban definition	Old urban definition	1940	1930	1920	1910	1900	
POPULATION—Con. Cumulative summary: Places of 2,000 or more Places of 5,000 or more Places of 5,000 or more Places of 2,500 or more	104, 299 166, 944 218, 648 258, 034	104, 299 166, 944 213, 520 252, 906	67, 009 134, 779 177, 945 211, 535	68, 354 123, 688 161, 933 181, 036	41, 611 117, 205 154, 332 172, 011	39, 165 98, 662 114, 677 183, 420	30, 470 56, 170 65, 623 84, 554	
PERCENT OF TOTAL POPULATION	43.7	42.8	37, 8	33.7	31, 3	35.5	34.7	
Places of 25,000 to 50,000 Places of 10,000 to 25,000 Places of 5,000 to 10,000 Places of 2,500 to 5,000		17.6 10.6 7.9 6.7	12.0 12.1 7.7 6.0	12.7 10.3 7.1 3.6	7.6 13.8 6.8 3.2	10. 4 15. 8 4. 3 5. 0	12.5 10.6 3.9 7.8	
Rural territory	. 56, 3	57,2	62, 2	66.3	68.7	64.5	65.3	
Places of 1,000 to 2,500 Places under 1,000 Other rural territory	10.0	7.5 5.8 43.9	7.0 6.1 49.0	6.7 6.3 53.2	6.6 6.1 56.0	5.0 4.3 55.2	4.7 1.8 58.8	
Cumulative summary: Places of 25,000 or more Places of 10,000 or more Places of 5,000 or more Places of 2,500 or more	17. 6 28. 2 37. 0 43. 7	17. 6 28. 2 36. 1 42. 8	12.0 24.1 31.8 37.8	12.7 23.0 30.1 33.7	7.6 21,4 28.1 31.3	10. 4 26, 2 30. 5 35. 5	12.5 23.1 27.0 34.7	

## Table 4.--POPULATION OF CITIES OF 10,000 OR MORE FROM EARLIEST CENSUS TO 1950

Increase over pre-ceding census Increase over pre-Increase over pre-ceding census Popula-tion ceding census Popula-tion City and census year Popula-tion City and census year Oity and census year Percent Number Number Percent Number Percent Helens: 1950-----1940------1930------Bozeman—Con, 1910..... 1900..... 1890..... 1880.... 17, 581 15, 056 11, 803 12, 037 12, 515 10, 770 13, 834 3, 624 3, 106 2, 525 3, 253 --234 --478 1, 745 --3, 064 10, 210 518 16.8 27.6 --1.9 --3.8 16.2 --22.1 281.7 16.7 1,688 1,276 1,249 Anaconda: 2.3 --11.9 7.1 15.1 7.2 137.8 5, 107 3, 419 2, 143 894 49. 4 59. 5 139. 7 250 -1, 490 826 1, 534 681 5, 478 11, 254 11, 004 12, 494 11, 668 10, 134 9, 453 3, 975 1950_____ 1940_____ 1930_____ 1920_____ 1910_____ 1900_____ ----1920. 1910. Butte: 1950_____ 1940_____  $\begin{array}{r} -10.3 \\ -6.2 \\ -5.0 \\ 6.2 \\ 28.5 \\ 184.2 \\ 218.9 \end{array}$ -3, 830 -2, 451 -2, 079 2, 446 8, 695 19, 747 7, 360 33, 251 37, 081 39, 532 41, 611 39, 165 30, 470 10, 723 3, 363 1900_____ 1890_____ 1890 ..... 1930..... 1920..... 1910..... Billings: 31, 834 23, 261 16, 380 15, 100 10, 031 3, 221 836 36.9 42.0 8.5 50.5 211.4 285.38, 573 6, 881 1, 280 5, 069 6, 810 2, 385 1950_____ 1940_____ 1930_____ Missoula: 22, 485 18, 449 14, 657 12, 668 12, 869 4, 366 3, 426 21.9 25.9 15.7 --1.6 194.8 27.4 4, 036 3, 792 1, 989 --201 1900_____ 1950..... 1940..... 1890..... 1920_____ 1910_____ 1880..... 1930 1920_____ 1910_____ 1900_____ 1900_____ Great Falls: 31.03.819.572.9-6.6275.28, 503 39, 214 29, 928 28, 822 24, 121 13, 948 14, 930 3, 979 9, 286 1, 106 4, 701 10, 173 -982 1890 -----.... 1950_____ 1940_____ 1930_____ 1890_____ Bozeman: 11, 325 8, 665 6, 855 6, 183 30.7 26.4 10.9 21.1 2,660 1,810 672 1920_____ 1950..... 1940..... 1910..... 10,951 1900_____ ..... 1930_____ 1, 076 1920.....

[Minus sign (-) denotes decrease]

### MONTANA

### Table 5.-AREA AND POPULATION OF COUNTIES, URBAN AND RURAL: 1930 TO 1950

[Figures in italies are shown only for these counties where change in definition affects urban and rural classification. Minus sign (-) denotes decrease. Percent not shown where base is less than 100]

<u></u>					· •,	ulotion				an populs				·	Barroom	
	Map	Land			Total pop	unation				an popus 	ation	Ru	ral populat	1011	Percen	
County	refer- ence (see p. 26-2)	area in square miles, 1950	195  Total	Per square	1940	1930	Percent 1940 to	1930 to	1950	1940	Percent increase	1950	1940	Percent increase	1950	1940
				mile		· · · ·	1950	1940								
The State Old urban defini- tion		145, 878	591, 024	4.1	559, 456	537, 606	5.6	4.1	258, 034 <i>252, 906</i>	211,535	19.6	332, 990 <i>558, 118</i>	347,921	2. 8	43.7 42.8	 \$7, 8
Beaverhead Big Horn Blaine Broadwater Carbon	H-4 H-13 A-11	5, 558 5, 033 4, 267 1, 243 2, 070	6, 671 9, 824 8, 516 2, 922 10, 241	1.2 2.0 2.0 2.4 4.9	6,943 10,419 9,566 3,451 11,865	6, 654 8, 543 9, 006 2, 738 12, 571	$\begin{array}{r} -3.9 \\ -5.7 \\ -11.0 \\ -15.3 \\ -13.7 \end{array}$	4.3 22.0 6.2 26.0 -5.6	3, 268 2, 730	3, 014 2, 950	8.4 	3,403 9,824 8,516 2,922 7,511	3, 929 10, 419 9, 566 3, 451 8, 915	-13.4-5.7-11.0-15.3-15.7	49. 0  26. 7	43, 4
Carter Cascade 1 Chouteau Custer Daniels	G-18 D-8 C-8 F-16 A-16	3, 313 2, 659 3, 920 3, 765 1, 443	2, 798 53, 027 6, 974 12, 661 3, 946	0.8 19.9 1.8 3.4 2.7	3, 280 41, 999 7, 316 10, 422 4, 563	4, 136 41, 146 8, 635 11, 242 5, 553	$\begin{array}{c} -14.7\\ 26.3\\ -4.7\\ 21.5\\ -13.5\end{array}$	$\begin{array}{r} -20.7\\ 2.1\\ -15.3\\ -7.3\\ -17.8\end{array}$	39, 214 9, 243	29, 928 7, 313	31. 0 26. 4	2, 798 13, 813 6, 974 3, 418 3, 946	3, 280 12, 071 7, 316 3, 109 4, 563	-14.714.4-4.79.9-13.5	74. 0 73. 0	71, 3
Dawson Deer Lodge Fallon Fergus Flathead	D-17 G-5 F-18 D-10 A-3	2, 358 738 1, 633 4, 244 5, 177	9, 092 16, 553 3, 060 14, 015 31, 495	3.9 22.4 2.2 3.3 6.1	8, 618 13, 627 3, 719 14, 040 24, 271	9, 881 16, 293 4, 568 16, 531 19, 200	5.521.5-1.6-0.229.8	-12.8 -16.4 -18.6 -15.1 26.4	5, 254 11, 254 6, 573 13, 005	4, 524 11, 004 5, 874 10, 847	16. 1 2. 3 11. 9 19. 9	3, 838 5, 299 3, 660 7, 442 18, 490	4. 094 2, 623 3, 719 8, 166 13, 424	$\begin{array}{r} -6.8\\ 102.0\\ -1.6\\ -8.9\\ 37.7\end{array}$	57.8 68.0 46.9 41.3	52. 5 80. 8 41. 8 44. 7
Gallatin Garfield Glacier Golden Valley Granite ²	G-8 D-14 A-4 F-11 F-4	2, 517 4, 595 2, 974 1, 178 1, 733	21, 902 2, 172 9, 645 1, 337 2, 773	8.7 0.5 3.2 1.1 1.6	18, 269 2, 641 9, 034 1, 607 3, 401	16, 124 4, 252 5, 297 2, 126 3, 013	$ \begin{array}{r}     19.9 \\     -17.8 \\     6.8 \\     -16.8 \\     -18.5 \end{array} $	13.3 37.9 70.5 24.4 12.9	11, 325 3, 721	8, 665 2, 509	30. 7 48. 3	10, 577 2, 172 5, 924 1, 337 2, 773	9, 604 2, 641 6, 525 1, 607 3, 401	$10.1 \\ -17.8 \\ -9.2 \\ -16.8 \\ -18.5$	51.7 38.6	47. 4 
Hill Jefferson Judith Basin Lake Lewis and Clark ¹	A-9 G-6 D-9 C-3 D-5	2, 926 1, 651 1, 880 1, 500 3, 477	14, 285 4, 014 3, 200 13, 835 24, 540	4.9 2.4 1.7 9.2 7.1	13, 304 4, 664 3, 655 13, 490 22, 131	13, 775 4, 133 5, 238 9, 541 18, 224	7.4-13.9-12.42.610.9	8.4 12.8 30.2 41.4 21.4	8, 086  17, 581	6, 427  15, 056	25, 8  16, 8	6, 199 4, 014 3, 200 13, 835 6, 959	6, 877 4, 664 3, 655 13, 490 7, 075	$\begin{array}{r} -9.9 \\ -13.9 \\ -12.4 \\ 2.6 \\ -1.6 \end{array}$	56. 6  71. 6	48, 8
Liberty Lincoln McCone Medison Meagher	A-8 A-1 C-15 H-6 F-8	1, 459 3, 715 2, 594 3, 530 2, 354	2, 180 8, 693 3, 258 5, 998 2, 079	1.5 2.3 1.3 1.7 0.9	2, 209 7, 882 3, 798 7, 294 2, 237	2, 198 7, 089 4, 790 6, 323 2, 272	$\begin{array}{c} -1.3 \\ 10.3 \\ -14.2 \\ -17.8 \\ -7.1 \end{array}$	$\begin{array}{r} 0.5 \\ 11.2 \\ -20.7 \\ 15.4 \\ -1.5 \end{array}$				2, 180 8, 693 3, 258 5, 998 2, 079	2, 209 7, 882 3, 798 7, 294 2, 237	-1.3 10.3 -14.2 -17.8 -7.1		
Mineral Missoula ² Musselsheil Park Petroleum	D-1 E-4 F-12 G-9 D-13	1, 223 2, 613 1, 886 2, 627 1, 651	2, 081 35, 493 5, 408 11, 999 1, 026	$     \begin{array}{r}       1.7 \\       13.6 \\       2.9 \\       4.6 \\       0.6 \\     \end{array} $	2, 135 29, 038 5, 717 11, 566 1, 083	$1,626 \\ 21,782 \\ 7,242 \\ 10,922 \\ 2,045$	$\begin{array}{c} -2.5 \\ 22.2 \\ -5.4 \\ 3.7 \\ -5.3 \end{array}$	31.333.3-21.15.9-47.0	22, 485 2, 856 7, 683	18, 449 2, 644 6, 642	21, 9 8, 0 15, 7	2, 081 13, 008 2, 552 4, 316 1, 026	2, 135 10, 589 3, 073 4, 924 1, 083	-2.5 22.8 -17.0 -12.3 -5.3	63.4 52.8 64.0	63. 5 46. 2 57. 4
Phillips Pondera Powder River Powell Prairie	A-13 B-5 H-16 D-5 E-17	5, 229 1, 643 3, 285 2, 337 1, 727	6, 334 6, 302 2, 693 6, 301 2, 377	$ \begin{array}{c} 1, 2\\ 3, 9\\ 0, 8\\ 2, 7\\ 1, 4 \end{array} $	7, 892 6, 716 3, 159 6, 152 2, 410	8, 208 6, 964 3, 909 6, 202 3, 941	$ \begin{array}{c}19.7 \\4.8 \\ -14.8 \\ 2.4 \\ -1.4 \end{array} $	$\begin{array}{r} -3.8 \\ -3.6 \\ -19.2 \\ -0.8 \\ -38.8 \end{array}$	3, 779	3, 278	15.3	6, 334 6, 392 2, 693 2, 522 2, 377	7, 892 6, 716 3, 159 2, 874 2, 410	-19.7 -4.8 -14.8 -12.2 -1.4	60.0	53, 3
Ravalli Richland Rosevelt Rosebud Sanders	F-3 C-18 B-16 F-13 C-1	2, 384 2, 065 2, 385 5, 032 2, 811	13, 101 10, 366 9, 580 6, 570 6, 983	5.5 5.0 4.0 1.3 2.5	12, 978 10, 209 9, 806 6, 477 6, 926	10, 315 9, 633 10, 672 7, 347 5, 692	$\begin{array}{c} 0.9 \\ 1.5 \\ -2.3 \\ 1.4 \\ 0.8 \end{array}$	25.86.0-8.1-11.821.7	2, 678 3, 987 2, 557	2, 978	33. 9 	10, 423 6, 379 7, 023 6, 570 6, 983	12, 978 7, 231 9, 806 6, 477 6, 926	-19.7-11.8-28.41.40.8	20, 4 38, 5 26, 7	29, 2
Sheridan Silver Bow Old urban defini-	A-17 H-5	1,700 716	6, 674 48, 422	3.9 67.6	7, 814 53, 207	9, 869 56, 969	-14.6 -9.0	-20.8 -6.6	38, 379			6, 674 10, 043	7, 814	—14. 6	70.3	
tion Stillwater Sweet Grass	G-11 G-10	1, 797 1, 846	5, 416 3, 621	3.0 2.0	5, 694 3, 719	6, 253 3, 944	-4.9 -2.6	8.9 5.7	<b>\$</b> \$, 251	.57,081	10.3	15, 171 5, 416 3, 621	16, 126 5, 694 3, 719	-5.9 -4.9 -2.6	<i>Ģ</i> 8.7	69.7
Teton Toole Treasure Valley Wheatland	C-6 A-7 G-14 A-14 F-10	2, 294 1, 965 984 4, 961 1, 422	7, 232 6, 867 1, 402 11, 353 3, 187	3.2 3.5 1.4 2.3 2.2	6, 922 6, 769 1, 499 15, 181 3, 286	6, 068 6, 714 1, 661 11, 181 3, 751	$ \begin{array}{r} 4.5 \\ 1.4 \\ -6.5 \\ -25.2 \\ -3.0 \end{array} $	14, 1 0, 8 9, 8 35, 8 12, 4	3, 058 3, 821	2, 538 3, 799	20.5	7, 232 3, 809 1, 402 7, 532 3, 187	6, 922 4, 231 1, 499 11, 382 3, 286	$\begin{array}{r} 4.5 \\ -10.0 \\ -6.5 \\ -33.8 \\ -3.0 \end{array}$	44.5	37. 5 25. 0
WibauxYellowstoneYellowstone National Park (part) 3	ļ	889 2, 635 269	1, 907 55, 875 58	2.1 21.2 0.2	2, 161 41, 182 43	2, 767 30, 785 52	11.8 35.7	21.9 33.8	85, 497	26,015	36.4	1, 907 20, 378 58	2, 161 15, 167 43	-11. 8 34, 4	63.5	63, 2

Part of Lewis and Clark annexed to Cascade and part of Cascade annexed to Lewis and Clark in 1941.
 Part of Missoula annexed to Granite and part of Granite annexed to Missoula in 1943.
 Yellowstone National Park geographically located within limits of Idaho, Montana, and Wyoming. Total population: 411 in 1950, 459 in 1940, and 253 in 1930.

## Table 6 .- POPULATION OF COUNTIES BY MINOR CIVIL DIVISIONS: 1930 TO 1950

"Unine." designates an unincorporated place. "Precincts" shown here are election precincts; "townships" are civil townships; "districts" are school districts; "joint districts" are sobool districts situated in 2 or more counties. Comparative figures shown wherever possible in counties redistricted between 1940 and 1950, and between 1930 and 1940. Fig-ures for 1940 and 1930 not available for unincorporated places or places incorporated since Apr. 1, 1940. Areas for which no population has been reported in any of the last 3 consuses are not shown. Boundary changes between 1940 and 1950 given in footnotes; for changes between 1930 and 1940, see reports of 16th Census (1940), Population, Vol. I, pp. 618-627. Total population of a place located within 2 or more minor civil divisions appears on table 7]

County and minor civil division	1950	1940	1930	County and minor civil division	1950	1940	1930	County and minor civil division	1950	1940	1930
Beaverhead County	6,671	6, 943	6,654	Carbon Country Con				Cascade County-Con.			
Armstead township Dillon township 1 Dillon city 1 Lima township Lima township Wisdom township Big Horn County 2	428 4, 373 <i>3, 268</i> 1, 056 483 819 9, 824	428 4, 417 <i>\$, 014</i> 1, 192 <i>554</i> 906 10, 419	2, 422 459 8, 543	Dist. 19, Selmes Dist. 20, Silesia Dist. 21, Draper Dist. 22, Fox Dist. 23, Roberts ⁵ Dist. 24, North Willow Creek Dist. 25, New Prospect Dist. 25, New Prospect	$\begin{array}{r} 80\\ 225\\ 76\\ 182\\ 401\\ 72\\ 93\\ 117\\ 66\end{array}$	$\begin{array}{r} 60\\ 273\\ 76\\ 184\\ 388\\ 107\\ 100\\ 134\\ 69\end{array}$	93 235 95 207 446 137 132 116 83	Dist. 17, Flood Dist. 18, Nason Dist. 19, Red Butte Dist. 21, Houskin Dist. 22, Betts Dist. 22, Betts Dist. 23, Monarch Dist. 24, Swift Dist. 26, Ross Dist. 26, Meisenbach Dist. 27, Neil Creek Dist. 29, Belt Dist. 29, Belt	55 33 23 27 43 101 1,471 70 35	76 27 33 53 127 127 121 87 40	67 36 31 38 57 190 34
Dist. 1, Decker Dist. 2, Pryor Dist. 16, Nine Mile Dist. 17 H, Hardin	230 436	309 347	538 487	Dist. 20, Plainview Dist. 30, Fromberg ⁵ Fromberg town	<b>1,</b> 013 442	1, 155 533	983 446	Dist. 27, Nell Creek Dist. 29, Belt Belt city	35 954 702	61 1,027 744	810
Dist. 17 K, Kirby Dist. 27, Lodge Grass ² Lodge Grass town ² Dist. 29, Wyola Blaine County ²	8, 516	523 1, 886 839 9, 566	583 1, 169 	District 31. Bearcreek town. Dist. 32, Rockvale. Dist. 33, Edgar. Dist. 34, Belfry ⁶ . Dist. 36, Roseoc ⁶ . Dist. 37, Elbow. Dist. 38, Bailey ⁶ . Dist. 39, Dryhead. Dist. 41, Clear Creek.	$\begin{array}{c} 237 \\ 162 \\ 114 \\ 479 \\ 752 \\ 174 \\ 122 \\ 60 \\ 12 \end{array}$	496 <i>324</i> 128 550 614 151 147 80 37	776 472 106 348 597 149 108 74 65	Dist. 31, Fleming Dist. 33, Spanish Coulee Dist. 35, Neihart Neihart town Dist. 36, Belt Park Dist. 39, Simms Dist. 41, Swan Dist. 42, Boston Coulee Dist. 42, Cooney Dist. 46, Burlingame	45 55 299 289 26 484 22 44	81 81 551 466 39 543 34 47	66 <i>169</i> 459 53 69
Dist. 5, Sprague Dist. 6, North Fairview	23 44	27 51	67	Dist. 41, Olear Creek	88 51	92 105	112 90	Dist. 45, Cooney Dist. 46, Burlingame	51 34	63 59	89 43
Dist. 5, Sprague Dist. 6, North Fairview Dist. 8, Wing Dist. 9, Colo Dist. 10, Chinook <i>Chinook lown</i> 3 Dist. 12, Harlem <i>Harlem town</i> Dist. 14, Clevoland	38 144 2, 603 <i>2, 307</i> 2, 191 <i>1, 107</i> 1, 263	100 2, 051 1, 106 1, 684	147 	Dist. 43, Tucker Dist. 45, North Willow Creek Dist. 44, Ton § Dist. 54, Washoe Dist. 55, Bluewater Dist. 66, Vietory § Dist. 68, Loyning Balance of county	88 73 136 27 45 39 8	80 86 313 18 36 30 5	95 67 672 25 54 60	Dist. 47, New Century Dist. 48, Truly ⁷ Dist. 50, Travis ⁷ Dist. 51, Castner Falls ⁷ Dist. 52, First Sun River Bench. Dist. 52, Calvert Dist. 55, Calvert Dist. 55, Nelson Dist. 55, St. Peters Mission Dist. 58, Tiger Butte	35 42 61 71 89 22 23 46	33 - 31 45	57 
Dist. 15, T. U. Dist. 17, Zurich	58 392 53	643 64	69	Carter County	2,798 82	3,280 40	4, 136	Dist. 57, St. Peters Mission Dist. 58, Tiger Butte	60 22	93 35	219 32
Dist. 15, T. U. Dist. 17, Zurich Dist. 18, Ada. Dist. 24, Lloyd Dist. 29, Bast Ohinook Dist. 32, Hogeland Dist. 35, Savoy Dist. 36, North Yantic. Dist. 41, Lohman ⁸	181 115	329		District 1 ⁶ District 2 District 3 District 4 ⁶ . District 5. District 6 District 7. District 7. District 7. District 10 ⁶ .	24 47 62 48 24 62 70	31 67 83 80 42 59 89	63 84 100 137 71 84 115	Dist. 63, Ashuelot Dist. 64, Crow ⁷ . Dist. 69, Riceville Dist. 71, New Manchester ⁷ Dist. 72, Portage. Dist. 73, Benton Lake Dist. 74, Vaughn	$134 \\ 256 \\ 19 \\ 119 \\ 48 \\ 59 \\ 317 \\ 46$	$ \begin{array}{r} 119\\ 259\\ 28\\ 89\\ 55\\ 104\\ 271\\ 39\\ \end{array} $	68 107 41 104 125 54
Dist. 42, Golden Valley Dist. 43, Turner Dist. 61, North Fork Dist. 67, Peoples Creek	64 389 134 67	111			101	39 117 91	58 109 79	Dist. 72, Portage Dist. 73, Benton Lake Dist. 74, Vaughn Dist. 75, Selstrom Dist. 81, King Dist. 82, Fort Shaw 7		29	48
Broadwater County 4	2, 922	3, 451		District 11. District 12. District 13. District 14. District 15. Ekalaka town. District 19.	41 218 1,076	72 343 859 719	94 479 722 475	Dist. 84, Orr Dist. 85, Uim ? Dist. 87, Prairie Dell Dist. 88, Eden Dist. 93, Willow Creck ?	42 173 35 37	119 40 34	56 52
Dist. 1, Radersburg Dist. 7, Townsend Townsend town Dist. 10, Winston	148 2,116 1, <i>816</i> 117	<i>1, 309</i> 157	7 <i>35</i> 164	Ekalaka town District 19 District 21 ⁶ District 22 District 25 ⁶	904 55 60 71 55	65 42 130 40	63 80 168 96	Chouteau County	6, 974	7,316	8, 635
Dist. 10, Winston Dist. 13, Crow Oreek Dist. 14, Beaver Oreek Dist. 16, Toston Dist. 16, Mountain Glen Dist. 17, Placer Dist. 21, Lombard	101	27 41 32	59 38 25	District 20 District 27. District 28. District 34. District 46. District 53. District 56. Joint district 51.	115 41 89 83 63	$     190 \\     41 \\     111 \\     124 \\     74 \\     120   $	236 51 145 210 127 179	Dist. 1. Fort Benton ⁴ Fort Benton city Dist. 2, Upper Highwood Dist. 3, Olear Lake Dist. 4, Big Sag Dist. 7, Loma Dist. 8, Upper Shonkin Dist. 8, Waltham Dist. 10, North Loma	1, 658 1, 528 64 40 73 207 56	1,298 1,227 63 59 88 193 72	1, 210 1, 109 111 86
Joint district 24 Joint district 43	. 19	49 19	52 25			. 9	29	Dist. 9, Waltham Dist. 10, North Loma	70 83	96 78	119 111
Carbon County 7	2,859	11,865 3,117	12,571 3,187	Cascade County 7		41, 999 33, 395	41, 146 31, 697	Dist. 11, Big Sandy ⁸ Big Sandy town Dist. 12, Graceville	1,150 7.43 63	1,238 596 64	67
District 1 Red Lodge city District 2 ^b Dist. 5, Wilsey Dist. 7 Jolict ^b Jolict town Dist. 8, Hogan Dist. 9, Jackson ^b	1, 288 854 146 570	2,950 1,105 783 132 623 476 91 93	3,026 1,026 567 196 502 359 111 103	Dist. 1, Great Falls ⁷ Black Eagle (uninc.) Great Falls city ⁷ Dist. 2, Sun River ⁷ Dist. 3, Oascade ⁷ Cascade town Dist. 4, McCumber Dist. 6, Stockett-Sand Coulee Dist. 8, Fife		29, 928 320 828 419 82 1, 273 127	28, 828 520 1, 564	Dist. 14, Eagle Butte Dist. 15, Hopp § Dist. 16, Kenilworth Dist. 17, Samples Flat Dist. 18, Nelson Dist. 20, Upper Teton Dist. 22, Prairie View	47 63 59 33 114 113 20	46 94 84 39 103 87 22	109 48 32 34
Dist. 10, Luther ⁸ Dist. 12, Lone Tree ⁸ Dist. 15, Dry Creek Dist. 16, Warren ⁸ Dist. 18, Wilson	134 56 45	60 44 84 112 74	76 48 35 78 79	Dist. 9, Little Belt Dist. 10, Armington Dist. 11, Briggeman Coulee Dist. 14, Evans Dist. 15, Millegan	28 154 45 20 28	55 176 36 53 50	72 209 66	Dist. 25, Grand View Dist. 20, Warrick. Dist. 28, Highwood ⁸ . Dist. 29, Mountain View Dist. 30, Goosebill ⁸	12 44 347 49 105	65 259 54	34 96 317 40

#### MONTANA

### Table 6.-POPULATION OF COUNTIES BY MINOR CIVIL DIVISIONS: 1930 TO 1950-Con.

Centres         Centres         Date if a Construction         Partial Construction				1		<del></del>	1	(1. s. 1	I 1		1	
Dir. 5. Johnson Max.         Dir. 5. J	County and minor civil division	1950	1940	1930	County and minor civil division	1950	1940	1930	County and minor civil division	1950	1940	1930
Dir. 5. Junit         Signal	Chouteau County-Con.								Failon County-Con.	110		
Date d. direct.         Gal Statust.         Gal Statust.         Gal Statust.         Fig. 10         None         Statust.         Fig. 10         None           Gardadia taron.         77         456         77         70         10         10         10         10         10         10         10         10         10         10         10         10         10         10         10         10         10         10         10         10         10         10         10         10         10         10         10         10         10         10         10         10         10         10         10         10         10         10         10         10         10         10         10         10         10         10         10         10         10         10         10         10         10         10         10         10         10         10         10         10         10         10         10         10         10         10         10         10         10         10         10         10         10         10         10         10         10         10         10         10         10         10         10		53	80 64	83	Dist. 16, Geonardt	67	99	150	Dist. 44, Big Hill	48	50	67
Date d. direct.         Gal Statust.         Gal Statust.         Gal Statust.         Fig. 10         None         Statust.         Fig. 10         None           Gardadia taron.         77         456         77         70         10         10         10         10         10         10         10         10         10         10         10         10         10         10         10         10         10         10         10         10         10         10         10         10         10         10         10         10         10         10         10         10         10         10         10         10         10         10         10         10         10         10         10         10         10         10         10         10         10         10         10         10         10         10         10         10         10         10         10         10         10         10         10         10         10         10         10         10         10         10         10         10         10         10         10         10         10         10         10         10         10         10         10	Dist 35 Center	28 22			Dist. 17, Chicoine ¹⁰				Dist. 50, Fertile Prairie	84	112	148
Date d. direct.         Gal Statust.         Gal Statust.         Gal Statust.         Fig. 10         None         Statust.         Fig. 10         None           Gardadia taron.         77         456         77         70         10         10         10         10         10         10         10         10         10         10         10         10         10         10         10         10         10         10         10         10         10         10         10         10         10         10         10         10         10         10         10         10         10         10         10         10         10         10         10         10         10         10         10         10         10         10         10         10         10         10         10         10         10         10         10         10         10         10         10         10         10         10         10         10         10         10         10         10         10         10         10         10         10         10         10         10         10         10         10         10         10         10         10	Dist. 38, Mountain View	. 17	16		Dist. 20, Carbert	78	126	182	Dist. 55, Plevna		 891	258
Date 4.5         Disc 5.5	1)19E, 42, (Jenoli	33	66	60		-			Dist. 57. Westmore	126		
Dip 4. Add /	Dist. 43, Shonkin	62 537		497	Dawson County 11	9,092	8,618	9,881	Dist. 66, Prairie Park	38		103
Date & April         To         Description         To         Description         To         Description         To         To <thto< th=""> <thto< th=""></thto<></thto<>	Geraldine town	374			District 1		4. 524	4. 629	Joint dist. 6, Eureka and Slater.	. 68		
Dist. 15: Director         Director <thdirector< th="">         Director         <thdirector< td="" th<=""><td>Dist. 46, Inga</td><td>75</td><td></td><td></td><td>District 2</td><td>- 38</td><td></td><td></td><td>Joint district 16</td><td></td><td></td><td></td></thdirector<></thdirector<>	Dist. 46, Inga	75			District 2	- 38			Joint district 16			
Dat. 6, Superson.         Sail (1)         Sail (1) <td>· Dist. 50. Harwood Lake</td> <td>32</td> <td>62</td> <td></td> <td>District 4</td> <td>59</td> <td>96</td> <td>74</td> <td>Joint dist. 51, Medicine Rock</td> <td></td> <td></td> <td></td>	· Dist. 50. Harwood Lake	32	62		District 4	59	96	74	Joint dist. 51, Medicine Rock			
Dit. 5. Lossiona Praide A.         101         113         109         Dit. 6. Average         100         113         100         100         100         100         100         100         100         100         100         100         100         100         100         100         100         100         100         100         100         100         100         100         100         100         100         100         100         100         100         100         100         100         100         100         100         100         100         100         100         100         100         100         100         100         100         100         100         100         100         100         100         100         100         100         100         100         100         100         100         100         100         100         100         100         100         100         100         100         100         100         100         100         100         100         100         100         100         100         100         100         100         100         100         100         100         100         100         100	Dist. 51, Eagleton 8			177	District 7	106	110	139	Fergus County ¹⁴	14, 015	14,040	16, 531
Dist. 5: Dist. 6: Dist. 7	Dist. 53, Lonesome Prairie 4		113	109	District 11		35	59	Dist. 1, Lewistown 14	7,859		
Dist. 63, Nine Mina.         97         41         Dist. 63, Nine Mina.         97         41         Dist. 63, Nine Mina.         96         130         170         Dist. 64, Nine Mina.         130         170         Dist. 64, Nine Mina.         130         170         Dist. 64, Nine Mina.         130         170         130         170         130         170         130         170         130         170         130         170         130         170         130         170         130         170         130         130         170         130         130         170         130         130         170         140         130         170         140         130         170         140         130         170         140         130         130         130         130         130         130         130         130         130         130         130         130         130         130         130         130         130         130         130         130         130         130         130         130         130         130         130         130         130         130         130         130         130         130         130         130         130         130	Diet 58 Cartor	161	204				80	109	Lewistown city 14	6,573	5,874 99	
Date 4, Process         Ge         Ge         Detect is 3	Dist. 57, Prairie City				District 30	90	129	179	Dist. 6, Garneill ¹⁴	150		
Date A. Source Butto.         220         146         Destroy Butto.         230         36         36         36         36         36         36         36         36         36         36         36         36         36         36         36         36         36         36         36         36         36         36         36         36         36         36         36         36         36         36         36         36         36         36         36         36         36         36         36         36         36         36         36         36         36         36         36         36         36         36         36         36         36         36         36         36         36         36         36         36         36         36         36         36         36         36         36         36         36         36         36         36         36         36         36         36         36         36         36         36         36         36         36         36         36         36         36         36         36         36         36         36         36         36         36	Dist. 59. The Knee	62	66		District 36 District 38	108	108		Dist. 10. Moore	67	66	77
Dist. 6;         Piesant Valloy         S3         S6         Term         Dist. 6;         Piesant Valloy         170         140         260           Dist. 6;         Prime         150         160         160         160         160         160         160         160         160         160         160         160         160         160         160         160         160         160         160         160         160         160         160         160         160         160         160         160         160         160         160         160         160         160         160         160         160         160         160         160         160         160         160         160         160         160         160         160         160         160         160         160         160         160         160         160         160         160         160         160         160         160         160         160         160         160         160         160         160         160         160         160         160         160         160         160         160         160         160         160         160         160	Dist 61 Square Butta	123 16			District 39	28 96			Dist. 11, Brooks	46	53	
Date of Montegene         S2         S0         Lit         District Montegene         District Montegene<	Dist. 63, Pleasant Valley	83	80		District 44	42			Dist. 14, Hanover	170	140	235
Datis 25, Crow Coulies         36         46	Dist. 67. Montague	52	59	111	District 50	94			Dist. 15, Danvers	104		
Datis 25, Crow Coulies         36         46	Dist, 70, Dog Creek	28 22	36	42					Dist. 19, Paradise 14	44	42	52
Dist. 61, Frantised Land.         63         72         64         73         74         75         75         76         77         77         77         77         77         77         77         77         77         77         77         77         77         77         77         77         77         77         77         77         77         77         77         77         77         77         77         77         77         77         77         77         77         77         77         77         77         77         77         77         77         77         77         77         77         77         77         77         77         77         77         77         77         77         77         77         77         77         77         77         77         77         77         77         77         77         77         77         77         77         77         77         77         77         77         77         77         77         77         77         77         77         77         77         77         77         77         77         77         77         77	Dist. 78. Enterprise	15 36						79	Dist. 21, Forest Grove	93 25	108	- 50
Dist. 61, Frantised Land.         63         72         64         73         74         75         75         76         77         77         77         77         77         77         77         77         77         77         77         77         77         77         77         77         77         77         77         77         77         77         77         77         77         77         77         77         77         77         77         77         77         77         77         77         77         77         77         77         77         77         77         77         77         77         77         77         77         77         77         77         77         77         77         77         77         77         77         77         77         77         77         77         77         77         77         77         77         77         77         77         77         77         77         77         77         77         77         77         77         77         77         77         77         77         77         77         77         77         77		!			District 57	21		32	Dist. 24, Gilt Edge	27 70	101	96
Dist. 61, Frantised Land.         63         72         64         73         74         75         75         76         77         77         77         77         77         77         77         77         77         77         77         77         77         77         77         77         77         77         77         77         77         77         77         77         77         77         77         77         77         77         77         77         77         77         77         77         77         77         77         77         77         77         77         77         77         77         77         77         77         77         77         77         77         77         77         77         77         77         77         77         77         77         77         77         77         77         77         77         77         77         77         77         77         77         77         77         77         77         77         77         77         77         77         77         77         77         77         77         77         77         77	Dist. 84, Lone Tree.	24	48	87	District 68	34		98	Dist. 31, Glengarry	92		
Dist. 61, Frantised Land.         63         72         64         73         74         75         75         76         77         77         77         77         77         77         77         77         77         77         77         77         77         77         77         77         77         77         77         77         77         77         77         77         77         77         77         77         77         77         77         77         77         77         77         77         77         77         77         77         77         77         77         77         77         77         77         77         77         77         77         77         77         77         77         77         77         77         77         77         77         77         77         77         77         77         77         77         77         77         77         77         77         77         77         77         77         77         77         77         77         77         77         77         77         77         77         77         77         77         77	Dist. 88. Vimy Ridge	3			District 77	106			Dist. 40, Lewistown	116	106	70
Dist. 65, Tuscenin 4	Dist. 89, Cantigny	33 52			District 78. Rickey town ¹¹				Dist. 42, Phillips ¹⁴	18	16	. 24
Dist. 65, Tuscenin 4	Dist. 92. Promised Land	93 01	72	97	District 91	79			Dist. 44, Moore		241	288
Conster County         12,651         10,422         11,24         District 101         60         66         66         66         66         66         66         66         66         66         66         66         66         66         66         66         66         66         66         66         66         66         66         66         66         66         66         66         66         66         66         66         66         66         66         66         66         66         66         66         66         66         66         66         66         66         66         66         66         66         66         66         66         66         66         66         66         66         66         66         66         66         66         66         66         66         66         66         66         66         66         66         66         66         66         66         66         66         66         66         66         66         66         66         66         66         66         66         66         66         66         66         66         66         66	Dist. 96, Tuscania	36	30		District 96		40		Dist. 46, Great Divide ¹⁴	48	58	71
$ \begin{array}{c c c c c c c c c c c c c c c c c c c $	•				District 101	50			Dist. 49, Grass Range	28	31	38
$ \begin{array}{c c c c c c c c c c c c c c c c c c c $					District 107	24			Dist. 56, Hilger	127		
$ \begin{array}{c c c c c c c c c c c c c c c c c c c $	Dist. 1, Miles City •	10,540		8,164 7,175	District 108				Dist. 60, Lewistown			
Dist. 5; framay.       200       242       341       District 122	Dist. 2, Powder River 9	33	36	36	District 113			•••••		48	40	43
Dist. 1, Grandressen       99       14       142       142       Dist. 3, Grandressen       90       142       142       Dist. 3, Grandressen       90       146       90       90       146       90       90       146       90       90       146       90       90       146       90       90       146       90       90       146       90       90       146       90       90       161       90       90       161       90       90       161       90       161       90       161       90       161       90       161       90       161       90       161       90       161       90       161       90       161       90       161       90       161       90       161       90       161       90       161       90       161       90       161       90       161       90       161       90       90       161       90       90       161       90       161       90       90       161       90       90       90       161       90       90       90       90       90       90       90       90       90       90       90       90       90       90       <	Thet & Temov	209	242	341	District 122		36	45	Dist. 74, Roy			
Dist. 13. Trail Greek*	Dist. 9, Mizpah	89	114	148	District 132	40			[] Dist. 84, Denton.	693		
Dist. 13. Trail Greek*	Dist. 11, Garland	42	43		Joint district 9				Dist. 85, Denton	62		
$ \begin{array}{c c c c c c c c c c c c c c c c c c c $		E Contraction	27	56	Joint district 42		18	21	Dist. 92, Danvers			
$ \begin{array}{c c c c c c c c c c c c c c c c c c c $			77		Joint district 62	16	35		Dist. 94, Chippewa			
Dist. 71, Sunday Oreek	Dist. 31, Knowlton	45	80	154	Deer Lodge County	16,553	13,627	16, 293	Dist. 98, Cheadle			
Dist. 71, Sunday Oreek	Dist. 43, Moon Creek	34	38	74					Dist. 103, Christina	116		
Dist. 71, Sunday Oreek	Dist. 62, Meadowbrook		56	63	Dist. 2, Sliver Deer	45 128	40 833	151	Dist. 1104, Hanover	26 64		35 63
Dist. 71, Sunday Oreek	Dist. 62, Weaver Dist. 63, Kinsey	69 435	93 71		Dist. 4, Warm Springs	2,749	638 104		Dist. 113, Forest Grove	44 385		
Dist, 92, Volborg *		1			Dist. 8, Blue Eyed Nellie	230	12 064	124	Winifred town	£17 30		
Dist, 92, Volborg *	Dist 90 Manudith	50	57	98	Anaconda city	11, 254	11,004	12, 494	Dist. 119, Suffolk	89	87	186
$\begin{array}{c c c c c c c c c c c c c c c c c c c $	Dist. 86, Lay Creek	50	67	128	Dist 12 Delater	01			Dist. 129, Lewistown	87		
Joint fist. 38, North Cotton- Joint dist. 76, Coalwood 9	Joint dist. 6, Terry	- 29	13	30	Dist. 15, Spring Gulch	24 38		39	Dist. 131, Roy	88		
Dist. 4, Line Coulee       54       83       138       Baker city       1,772       1,504       1,812       Dist. 196, RosElder       49         Dist. 5, Smoke Creek       72       59       119       Dist. 17, O'Donnell       54       71       84       Dist. 196, RosSfork       52         Dist. 7, Flaxville       374       469       515       122       159       213       Dist. 202, Denton       75	JOIGE OISE, 38. INDELL COLOU*				Joint dist. 16, Strickland	34 29	22 21	22 25	Dist. 136, Danvers Dist. 137, Bear Springs	24		
Dist. 4, Line Coulee       54       83       138       Baker city       1,772       1,504       1,812       Dist. 196, RosElder       49         Dist. 5, Smoke Creek       72       59       119       Dist. 17, O'Donnell       54       71       84       Dist. 196, RosSfork       52         Dist. 7, Flaxville       374       469       515       122       159       213       Dist. 202, Denton       75	wood Joint dist. 76, Coalwood	44					1.11	1 · ·	Dist. 140, Roy	66		
Dist. 4, Line Coulee       54       83       138       Baker city       1,772       1,504       1,812       Dist. 196, RosElder       49         Dist. 5, Smoke Creek       72       59       119       Dist. 17, O'Donnell       54       71       84       Dist. 196, RosSfork       52         Dist. 7, Flaxville       374       469       515       122       159       213       Dist. 202, Denton       75		1						· · · · · ·	Dist. 156, Suffolk	20	32	48
Dist. 4, Line Coulee       54       83       138       Baker city       1,772       1,504       1,812       Dist. 196, RosElder       49         Dist. 5, Smoke Creek       72       59       119       Dist. 17, O'Donnell       54       71       84       Dist. 196, RosSfork       52         Dist. 7, Flaxville       374       469       515       122       159       213       Dist. 202, Denton       75			-		Dist. 5, Fletcher Creek	39			Dist. 161, Suffolk	45	31	28
Dist. 4, Line Coulee       54       83       138       Baker city       1,772       1,504       1,812       Dist. 196, Box Elder       49         Dist. 5, Smoke Creek       72       59       119       Dist. 17, O'Donnell       54       71       84       Dist. 196, BoxSfork       52         Dist. 7, Flaxville       374       469       515       122       159       213       Dist. 202, Denton       75       76         Dist. 7, Flaxville       374       469       515       137       Dist. 26, Wills       33       35       47       Dist. 202, Denton       75	Scobey city	1,628	1,811	1,259	Dist. 8, Knobs	26			Dist. 163, Hilger Dist. 184, Fort Maginnes	28		
Dist. 4, Line Coulee       54       83       138       Baker city       1,772       1,504       1,812       Dist. 196, Box Elder       49         Dist. 5, Smoke Creek       72       59       119       Dist. 17, O'Donnell       54       71       84       Dist. 196, BoxSfork       52         Dist. 7, Flaxville       374       469       515       122       159       213       Dist. 202, Denton       75       76         Dist. 7, Flaxville       374       469       515       137       Dist. 26, Wills       33       35       47       Dist. 202, Denton       75	Dist. 3, West Fork	271	1 147	261	Dist. 9, Tonquin Dist. 12, Baker	61 1,887	1		Dist. 185, Becket	. 33	43	68
Dist. 13, Westby ¹⁰ 87 88 104 Dist. 36, Myhre 59 73 132 Joint dist. 45, Straw 81 81 81 81 134 Dist. 14, Middle Fork 11 78 121 Dist. 37, Willard 100 114 163 Joint dist. 70, Buffalo 113 121 134	Dist. 4, Line Coulee Dist. 5, Smoke Creek	- 54	83 59	138	Baker city Dist, 17, O'Donnell	1,772	1,304	1, 212	Dist. 193, Box Elder	49		
Dist. 13, Westby ¹⁰ 87 88 104 Dist. 36, Myhre 59 73 132 Joint dist. 45, Straw 81 81 81 81 134 Dist. 14, Middle Fork 11 78 121 Dist. 37, Willard 100 114 163 Joint dist. 70, Buffalo 113 121 134	Dist. 6, Whitetail	- 264	385	491	Dist. 20, Ollie	122	159	213	Dist. 202, Denton	75		
Dist. 13, Westby ¹⁰ 87 88 104 Dist. 36, Myhre 59 73 132 Joint dist. 45, Straw 81 81 81 81 134 Dist. 14, Middle Fork 11 78 121 Dist. 37, Willard 100 114 163 Joint dist. 70, Buffalo 113 121 134	Dist. 8, Navajo	41	67		Dist. 26, Wills	33	35	47	Dist. 207, Roy	28 54		
Dist. 13, Westby ¹⁰ 87 88 104 Dist. 36, Myhre 59 73 132 Joint dist. 45, Straw 81 81 81 81 134 Dist. 14, Middle Fork 11 78 121 Dist. 37, Willard 100 114 163 Joint dist. 70, Buffalo 113 121 134					Dist. 33, Dry Forks	29 54	27	37	Joint dist. 27, Grass Range	28		
	Dist. 12, Fagle Creek	-  23 -  87	88	104	II Dist. 35. Lame Jones	65		132	Grass Range town	284 81	206	
					Dist. 37, Willard	100			Joint dist. 70, Buffalo	113	121	134

## Table 6.-POPULATION OF COUNTIES BY MINOR CIVIL DIVISIONS: 1930 TO 1950-Con.

County and minor civil division         1950         1940         1930         County and minor civil division         1950         1940         1930         County and minor civil division         1950           Fergus County—Con. Joint dist, 108, Coffee Creek         14         24         55         Glacier County	43 1, 528 <i>818</i>	4         4, 133           44
Fergus County—Con.       Grader County—Con.         Joint dist. 108, Offee Creek       14       24       55       Joint dist. 108, Offee Creek       18       19       16       Dist. 1, Blackfoot	324 118 68 557 1,416 510 81 153 139 38 66 43 1,528 818	4
Joint dist, 108, Coffee Creek	$\left \begin{array}{c} 118\\ 68\\ 557\\ 1,416\\ 81\\ 53\\ 139\\ 38\\ 66\\ 43\\ 1,528\\ 8/8\\ 8/8\\ \end{array}\right $	8
Flathead County         81,495         24,271         19,200         Dist. 8, Babh         381         478         Babh         101         101         101         101         101         101         101         101         101         101         101         101         101         101         101         101         101         101         101         101         101         101         101         101         101         101         101         101         101         101         101         101         101         101         101         101         101         101         101         101         101         101         101         101         101         101         101         101         101         101         101         101         101         101         101         101         101         101         101         101         101         101         101         101         101         101         101         101         101         101         101         101         101         101         101         101         101         101         101         101         101         101         101         101         101         101         101	$\begin{smallmatrix} 557\\ 1,416\\ 610\\ 81\\ 153\\ 139\\ 38\\ 66\\ 43\\ 1,528\\ 818\\ \end{smallmatrix}$	31 53 39 38 36
Flathend County         31,495         24,271         19,200         Dist. 8, Babb         381         478         2,906         3,014         581         478         2,907         Boundary         Boundary         1,017           Belton township         3,318         873         758         Dist. 9, Browning         1,691         1,885         1,172         Dist. 1, Witchell Gulch         49           Just. 9, Browning town         1,691         1,885         1,175         3,735         1,107         Dist. 21, Trask         44           Village (uninc.)         1,835	510 81 53 139 38 66 43 1, 528 818	31 53 39 38 36
Helion township.         3,318         873         708         Browning town         1,031         1,037         1,107         Dist. 17, Willow Creek.         44           Hungry Horse-Government         1,825         Encounting town         4715         3,735         1,107         Dist. 12, Willow Creek.         44           Lungry Horse-Government         1,825         Cut Bank.         3,721         2,609         Dist. 21, Trask.         846         Dist. 21, Trask.         846         Dist. 21, Trask.         846         105         200         846         Dist. 20, Trask.         846         105         21, 21, 21, 21, 21, 21, 21, 21, 21, 21,	53 139 38 66 43 1, 528 818	31 53 39 38 36
	38 66 43 1,528 8/8	39   38   36
	66 43 1, 528 818	36
Flathead township         1,464         1,765         1,675         Dist. 50, Glacier Park         473         538         525         Dist. 27, Montana City         36           Jocko township         2,723         2,752         1,965         Dist. 58, Winkler         181         201         45         Joint dist. 4, Whitehall         1,553	1, 528	10-1
	818	1.29
Jocko township         27 723         27 752         1,965         Dist. 58, Winkler         181         201         46         Joint dist. 4, Whitehall         1,553           Kallspell township ¹⁵ 16,300         13,298         9,189         6094         Golden Valley County ¹⁸ 1,337         1,607         2,126         Joint dist. 16, Cardwell         9,757	219	28 1,29 18 88 19
Kalispell vity 16       9,787       8,245       6,094       Golden Valley County 18       1,337       1,607       2,126       Joint dist. 16, Cardwell       170         Whitefieh city       5,338       4,237       4,223       Dist. 6, Ryegate       426       Joint dist. 43, Classil       14		14
Description $339$ $348$ $292$ [] Indith Basin County "] 3.20		55 5,23
Dist. 28 Y. Cushman 78 64 Dist. 6 Modesating	28	28 6
Dist 11 Dist 1	47	47 3
Bozeman city (part) 1, 514 1, 251 950 05 Dist. 40, Kuehn	529	
Bozeman city (part)		
Bozeman city (part)         390         302         757         Dist. 66, Golden Valley         16         37         Hobson town         20           Bozeman city (part)         396         862         757         Dist. 66, Golden Valley         55         1         Hobson town         20	5 239	39 24
Boreman city (part)         Bob         Goz         701         Joint dist, 7, Barber,         55          Bob         Size		46 9
Biozenia: city (part) 704 705 816 Joint dist. 46 S, Cherry Creek 33 Dist. 31 Sapphire 22	7 35	35 7
Bozeman city (part)         1, 246         1, 098         816           Precinct 8         2, 766         1, 227         818         Granite County 19         2, 773         3, 401         3, 013         Dist. 44, Hughesville         2           Precinct 8         766         1, 227         818         Granite County 19         2, 773         3, 401         3, 013         Dist. 44, Hughesville         2	2 47	47 40
Bozeman city (part)	9 56	
Prec. 10, Middle Oreek	1 41	41 4
Prec. 3, Quigley 19 27 27 02 111 Trint digt 14 Arrow Creek	· (	41
Prec. 13, Gordon         397         476         Prec. 4, Rock Oreek         69         99         111         Joint dist. 14, Arrow Oreek         69           Prec. 14, Basin         54         110         35         Prec. 7, Stone         140         203         178         Joint dist. 19, Kolin         805           Drec. 14, Basin         104         100         Prec. 7, Stone         338         403         305         Joint dist. 36-70         Buffalo         111	2	
Prec. 15, Bridger 194 109 Prec. 9, Hall	6 43	43
Belarade town 663 618 588 Drummond town 19		490 9,5
Prec. 18, Linerty 1082 000 Prec. 11, Dear 101 000 000 79 (Charlo township 22, 1, 56	4	
Dean 00 Molean 1 268 367 292 1	9 562	562 2
Pres 22 Trident 189 132 minute Carlinbet 75 minute 77 mi	1 768	376 4,4
Prec. 23, Menard         119         132         Dist. 2, Pride of the Prairie 20         75         69         106         Polson township         4, 22           Prec. 24, Three Forks         1, 250         963         937         Dist. 2, Pride of the Prairie 20         75         69         106         Polson township         4, 22           Three Forks         1, 14         876         884         Dist. 2, Pride of the Prairie 20         22         21         27         Polson township         3, 50	4 4,021 0 2,156	021 2,6 156 1,4
Three Forks town         1, 114         876         884         Dist. 7, Border         23         21         27         Ronan township ¹³ Prec. 25, Springhill         186         290          Dist. 8, Eagle Rock         38         29         43         Ronan township ¹³ 1, 12	1 1 034	038 5
Prec. 25, Springbill       186       290       Dist. 8, Eagle Rock       20       20       43       Ronan city ³³ Prec. 26, Manbattan       1,179       1,219       Dist. 12, Davey       44       60       61       Ronan city ³³ 1,39         Manhattan tow       716       646       601       Dist. 12, Davey       44       60       61       Lewis and Clark County ⁴² 24,5         Prec. 27, Willow Creek       468       447       401       Dist. 13, Box Elder       10, 74       26, 76       91       12, 83         Dist. 10, Havre ⁴² 10, 74       10, 74       10, 74       10, 74       10, 74       10, 74         Prec. 27, Willow Creek       608       447       401       Dist. 16, Havre ⁴² 10, 74       27, 87       Dist. 1, Helena         Prec. 27, Willow Creek       700       76       648       447       401       Dist. 10, Havre ⁴² 10, 743       27, 87       Dist. 1, Helena	10 22, 131	131 18, 2
FIEC, 25, HUIISING	5 15, 383	
Prec, 29, Logan       329       426       Image: Application of the second se	15 1,059	059   9
Garneid County 15 2, 112 2, 041 4, 202 Dist 18, Fresho 53 83 97 Dist 4, Trinity		108
District 2 64	1 827	827 68
District 8	90   1,301	301 1,2 145 1,0
District 10		
District 15. 80 Dist 28 Inverness	47 25	177 1 254 1
District 18	32 31	286 37
District 19	37 5	177 1 254 2 286 3 37 56 56 56 1 156 61 53 81
District 27 160	66 6	156 61
District 68 Staten Coulder and 11 Dist, 23 Datendard Staten		53 81
		141
Dist. 28, Butler	41 6	63 64
District 45 ¹⁶ 70 102 111 Dist. 87 Spring Coules 95 January 10 Dist. 31, Gliman	45 6	141 63 64 117 51 270
District 52	82 27	270

A to at wind.

31

#### MONTANA

#### Table 6.—POPULATION OF COUNTIES BY MINOR CIVIL DIVISIONS: 1930 TO 1950-Con.

1	·										
County and minor civil division	1950	1940	1930	County and minor civil division	1950	1940	1930	County and minor civil division	1950	1940	1930
Lewis and Clark County-				Madison County	5, 998	7, 294	6, 323	Missoula County-Con.			
Con. Dist. 36, Little Prickly Pear	82 350	116	73	Brandon township	1, 034	1,052	1, 025	Prec. 32, Huson and Stark Prec. 35, Evaro and Arlee Prec. 37, Cold Springs Prec. 38, Lolo, Woodman, and			
Dist. 38, Lincoln Dist. 39, Flesher	350 119	284 49	116 22 70	Sheridan lown Hot Springs township	572 1,047	<i>597</i> 1, 539	<i>521</i> 1, 237 1, 714	Prec. 37, Cold Springs Prec. 38, Lolo, Woodman, and			
Dist 40 Beaver Creek I	7 26	47 70	48	Jefferson township Twin Bridges town	1, 615 <i>49</i> 7 1, 334	2, 159 534	671	Carlton Prec. 40 ³⁰ Missoula city (part)	1,636		
Dist. 41, Barrett Dist. 44, Wilborn Dist. 45, Augusta	30 733	134 826	60 858	Madison township	968	1, 298 1, 246	1, 383 964		1,686		
Dist. 45, Augusta Joint dist. 43, Clasoil	20	23	45	Virginia City town	323	880	242	Musselshell County ³¹	5,408	5,717	7, 242
Liberty County 23	2, 180	2, 209	2, 198	Meagher County	2,079	2,237	2,272	Dist. 4, Mountain Home Dist. 9, Musselshell	132 254	113	129
Dist. 5, Wickum Dist. 6, Fairview	43 51	64	71	Dist. 4, Lennep Dist. 6, Loweth Dist. 8, White Sulphur	70 70	115 80		Dist. 12, Klein Dist. 13, Delphia and Chimney Butto			
Dist. 8, Bear Gulch Dist. 27, Whitlash ²⁵	48 32	81 400	53	Springs 28 White Sulphur Springs town	1, 427 1, 025	1, 132 858	575	Butte Dist. 31, Bloom Dist. 40, Pine Echo and New ton. Dist. 47, Signe. Dist. 55, Roundup ³¹ . Roundup city ³¹ .			
Dist. 30, Tingdahl	373 111	400	453	Dist. 10, Fort Logan	36	71	82 30	Dist. 47, Signe	130 3, 521		
Dist. 32, Polish Dist. 33, Chester 23	41 979		59	Dist. 10, Fort Logan Dist. 11, Sheep Creek Dist. 17, East Copper ²⁸ Dist. 33, Twin Firs ²⁸	60 15	66 37		Roundup city ⁸¹	2, 856	2, 844	2,57
Dist. 24, Virland Dist. 29, Voltan Dist. 30, Tingdahl Dist. 32, Polish Dist. 33, Chester 23 Chester town 24 Dist. 35, Selma	733 42	548	\$87		124	148		Dist. 84, Dovils Basin	24 99		
Dist. 37. Osler	48			Dist. 34, Ringling Joint dist. 3, Martinsdale ⁷⁸ Joint dist. 22, Lebo	204	266	39	Dist, 84, Devils Basin Dist, 88, Goulding Creek Joint dist, 64, Melstone Melstone town	300	203	81
Dist. 40, Lothair Dist. 51, Burke	144 46	48	58		44				195		
Dist. 64, Erickson Dist. 76, Eagle Creek	121 68			Mineral County	2,081	2, 135	1,626	Park County ²²	11,999	11,566	10,92
Dist. 77, Laird	33	41	66	Cedar township Frenchtown township	391 454	325 402	201 409	Dist. 1, Miner Dist. 2, Richland Dist. 4, Livingston Livingston city Dist. 6, Suce Creek Dist. 7, Gardiner Dist. 9, Cooke City Dist. 9, Cooke City Dist. 9, Rosodale	117 8,404		
Lincoln County	8, 693	7,882	7,089	Alberton town Saltese township	<i>326</i> 275	283 351	276 287 729	Livingston city Dist. 6. Suce Greek	7, 683 67	6, 642 74	6,39
Dist. 1, Troy ²⁶ Troy town Dist. 4, Libby ²⁶ Libby city Dist. 7, Warland Dist. 7, Warland	1,418 770	1, 229 7 <i>9</i> 8	869 <i>49</i> 8	Saltese township Superior township Superior town 2 ⁸	961 <i>626</i>	1,057	729	Dist. 7, Gardiner	505 77	952 98	42
Dist. 4, Libby 26	4, 217 2, 401 214	3, 242 1, 837	2,947 1,752	Missoula County 30	35, 493	29,038	21, 782	Dist. 9, Cooke City Dist. 10, Rosedale	126 53	113 65	5
Dist. 7, Warland Dist. 8, Rexford Dist. 10, Glen Lake	248	$   \begin{array}{r}     153 \\     274   \end{array} $	240 329	Precinct 1 30	1, 612 1, 612	1,289	954	Dist. 12, Elton	65		
Dist. 10, Glen Lake	78 47	79 73	87 48	Precinct 1 ³⁰ Missoula city (part) Precinct 2	1,612 978	<i>1,289</i> 903	<i>954</i> 760	Dist. 15, Elk Creek	51 161	45 156	8
Dist. 11, Cabinet Dist. 12, Iowa Flats Dist. 13, Eureka ²⁶	36 1, 391	75 1, 173	55 1, 057	Missoula city (pdrt) Precinct 3	978 727	<i>903</i> 965	760 547	Dist. 16, Cowan Dist. 19, Pine Creek	105		
Eureka lown	929	912	860	Missoula city (part)	727	965 1,239	547 1,118	Dist. 22, Sumner Dist. 23, Brackett Creek Dist. 24, Hoffman	42 51	53	3 5 2
Dist. 14, Fortine Dist. 15, McCormack	285 149	218 194	236 182	Missoula city (part) Precinct 5 Missoula city (part)	1,166	1,239	1,118	L Dist 25, Electric	60	51	
Dist. 18, Pinkham Dist. 19, Sheldon	47 103	89 133	75	Missoula city (part)	988	1, 025	692	Dist. 26, Palmer Dist. 28, Nesbit Dist. 30, Elbow Creek	130 40	51	4
Dist. 13, Pinkham Dist. 19, Sheldon Dist. 23, Sylvanite Dist. 24, Yaak Dist. 53, Trego	62 113	88 89	46	Precinct 6 Missoula city (part)	952 952	1,057 1,057	943		52	- 65	8
Dist. 53, Trego	285	258	194	Precinct 7 Missoula city (part)	845 845	824	943 700 700	Dist. 31, Cottonwood Dist. 32, Porcupine	62 41		
McCone County	3, 258	3, 798	4, 790	Precinct 8 Missoula city (part)	1,184			Dist. 33, Gordon	32	51	e
District 1 27 Circle town	999 <i>856</i>	836 685	701 519	Precinct 9. Missoula city (part)	1,808	1,585 1,585	1,356 1,356	Dist. 37, Myersburg Dist. 39, Mill Creek Flat Dist. 41, Clyde Park	61 94	53 107	13
District 2 District 3 27	24 86	266 128	40 135	Precinct 10 Missoula city (part)	1,273	1,246	1,094	Dist. 41, Clyde Park Clyde Park town	383 280	334 216	80
District 5 District 6	46	53	40	11	1	1,246	1,094	Clyde Park town Dist. 42, Upper Mill Creek Dist. 47, Dailey	63 51	114	•
District 7 District 8	45	31 63	78	Precinct 11 Missoula city (part)	1,883	1,395 1,395	536 536		45	48	
District 10	42	53	63	Missoula city (part)	2,074	1,681 1,681	1,358 1,358	Dist. 50, Pleasant View Dist. 52, Six Mile	48	32 437	
District 12 27 District 15	39	41	45 101	Precinct 13. Missoula city (part)	- 847 847	905 905	799 7 <i>99</i>	Dist. 48, Horse Creek Dist. 50, Pleasant View Dist. 52, Six Mile Dist. 53, Wilsall Dist. 54, Emigrant Dist. 56, Work Daylder	481	437	41
District 16 District 17 ²⁷	92	80 68 34	71 52	Missoula city (part) Precinct 14 ³⁰ Missoula city (part)	2,466			Dist. 56, West Boulder Dist. 59, Haymond	26 49		
District 19 District 21	. 35	54 95	68	Precinct 15 Missoula city (part)	- 1.161	1,143		Dist. 60, Cinnabar Basin	1 30	40 75	
District 22. District 23.	153	172	246		1 '	819	795	Dist. 62, Antelope Dist. 65, Deep Creek Dist. 69, Pepper	51 27	43	1 1 4
District 25 District 25	. 50	128	81	Precinct 16. Missoula city (part) Prec. 17, Orchard Homes Orchard Homes (uninc.)	- 885	819	795		· ·	22	1
District 30	1	44 63	95	Orchard Homes (uninc.)	2,724 1,545 3,478	2,173	1, 123	Joint dist. 36, Muir ³² Joint dist. 63, Springdale Balance of county	92	3	
District 30 District 44 District 56 27	32	61	46	Great Process (uninc.) Prec. 18, Pattee ³⁰ Glenwood Park (uninc.) Prec. 20, East Missoula Prec. 21, Milltown Prec. 22, Bonner	- 3,478 - 1,889	1,617	477	Petroleum County 33		1.083	
District 61	28	50 44	139	Prec. 20, East Missoula	545 499 892	397	111	District 26	56		
District 67 District 81	. 53	55	66	Proc. 22, Bonner	- 892 - 637			District 36 District 107	51 34	33 49	
District 84 ²⁷ District 85 District 91 ²⁷		200 85	271 112	Prec. 23, Clinton and Bonita	- 339			District 121 District 159	53 639		
L'istrict 91 "	. 247	137	165 113	Prec. 25, Potomac Prec. 26, Greenough	144			Winnell lown	407	399	
District 02	. 64	10	1 110	D of Gul							
District 94 27	. 64	94	138	Prec. 27. Seeley Take	959			District 174 District 181	52		
	. 64	94	1	Prec. 27, Seeley Lake Prec. 28, Swan River. Prec. 29, Flynn and Grass Val- ley. Prec. 30, Glonwood Park.	- 258 - 179			District 36. District 107. District 121. District 159. Winnetl lown. District 188. District 174. District 181. District 181. District 189. Joint district 134. Joint district 134.			

#### Table 6.-POPULATION OF COUNTIES BY MINOR CIVIL DIVISIONS: 1930 TO 1950-Con.

Gounty and minor airclast	1950	1940	1930	County and minor civil division	1950	1040	1930	County and minor civil division	1050	1940	1020
County and minor civil division					1990	1940	1300		1950	1940	1930
Phillips County District 1A ³⁴ Dotaton town District 3 District 4 District 5 ³⁴ District 5 ³⁴ District 5 ³⁴ District 7 District 8	6, 334 116 618 <i>\$\$0</i> 74 230 243 96 153 46	7,892 789 807 92 357 506 126 351 45	8,208 642 <i>249</i> 129 218 494 224 190 48	Powder River County— Con. Dist. 32, Willow Crossing Dist. 60, Bear Creek ³⁶ Dist. 73, Indian Creek Dist. 77, Oross-S ³⁶ Dist. 79, Broadus ³⁶ Broadus town ³⁶ Dist. 84, Mitchell Dist. 84, Baking Powder ³⁶	60 38 47 42 43 914 <i>617</i> 75 50	77 43 58 59 85 670 121 64	131 79 108 81 102 361 	Bichland County—Con.         District 61.         District 64.         District 67.         District 71.         District 72.         District 73.         District 74.         District 74.         District 74.         District 74.         District 74.         District 74.	24 59 42 32 54 27 73 47 46 108	31 36	36 54
District 0 District 10 District 11. District 12. Saco town District 13. District 13. Malta city Malta city	115	49 156 164 736 452 61 2, 762 <i>\$</i> , <i>\$</i> 15 160 34	120 121 278 799 <i>506</i> 118 1,727 <i>1,842</i> 153 91	Dist. 80, Bottles ⁸⁸ Dist. 90, Stacy ³⁶ Dist. 91, Epsie ³⁶ Dist. 92, Turret Butte ³⁶ Joint dist. 76, Coalwood Powell County Cottonwood township	46 64 60 118 58 6, 301 4, 348	52 69 109 35 132 70 6,152 4,070	75 81 148 47 169 123 6, 202 4, 282	District 86 District 87 District 97 District 97 District 102 District 102 District 116 District 123 Joint district 29 Joint district 28	$342 \\ 74 \\ 44 \\ 27 \\ 58 \\ 40 \\ 39 \\ 76 \\ 4 \\ 121$	57 45 42 52 10	68 77 55 120 
District 10 District 20 District 21 District 26 District 26 District 28 District 28 District 28	137     26     74     47     13     13	178 30 104 47 21 83	53 111 93 39 203	Deer Lodge city         Gold Creek township           Lincoln township         Monture township           Ophir township         Prairie County ³⁷	4, 348 <i>3, 779</i> 540 336 334 743 2, 377	4,070 8,278 583 417 361 721 2,410	3, 510 577 418 320 605 3, 941	Joint district 45 Roosevelt County District 1 District 8.	36 9,580 151 300 49	60 9,806 221 358 78	58 10, 672 277 449 129
District 30. District 35 District 38 ⁹⁴ District 38. District 40.	26 24 78 30 44	31 51 79 79 62 38	31 60 218 151 133 70	Dist. 30, Fallon Dist. 40, Mildred Dist. 47, Bossert ³⁷ Dist. 119, Sunshine ³⁷ Joint dist. 5 ^k Terry Terry town	329 117 152 50	357 166 60 1,012	374 371 77 779	District 9. Poplar city District 10. District 11. District 17. ⁵⁹ <i>Culbertson town</i> . District 18.	1,169	2, 345 1, 442 102 173 974 585 138	$2,472 \\ 1,046 \\ 149 \\ 303 \\ 1,013 \\ 586 \\ 271$
District 41 District 44 ³⁴ District 46 ³⁴ District 46 ³⁴ District 47 ³⁴	6, 392	81 68 80 6, 716	95 166 89 6,964	Twp. 1, Edwards Darby town. Twp. 2, Ward Hamilton city	415 5,930 2,678	12,978 1,527 481 5,348 2,532	10, 315 1, 109 285 3, 711 1, 839 2, 562	District 65 District 64 ³⁹ Bainville town	. 3,465 2.557	$234 \\ 2,980 \\ 1,960 \\ 405 \\ 403 \\ 575 \\ 575 \\ 1,960 \\ 575 \\ 575 \\ 1,960 \\ 1,960 \\ 1,960 \\ 1,960 \\ 1,960 \\ 1,960 \\ 1,960 \\ 1,960 \\ 1,960 \\ 1,960 \\ 1,960 \\ 1,960 \\ 1,960 \\ 1,960 \\ 1,960 \\ 1,960 \\ 1,960 \\ 1,960 \\ 1,960 \\ 1,960 \\ 1,960 \\ 1,960 \\ 1,960 \\ 1,960 \\ 1,960 \\ 1,960 \\ 1,960 \\ 1,960 \\ 1,960 \\ 1,960 \\ 1,960 \\ 1,960 \\ 1,960 \\ 1,960 \\ 1,960 \\ 1,960 \\ 1,960 \\ 1,960 \\ 1,960 \\ 1,960 \\ 1,960 \\ 1,960 \\ 1,960 \\ 1,960 \\ 1,960 \\ 1,960 \\ 1,960 \\ 1,960 \\ 1,960 \\ 1,960 \\ 1,960 \\ 1,960 \\ 1,960 \\ 1,960 \\ 1,960 \\ 1,960 \\ 1,960 \\ 1,960 \\ 1,960 \\ 1,960 \\ 1,960 \\ 1,960 \\ 1,960 \\ 1,960 \\ 1,960 \\ 1,960 \\ 1,960 \\ 1,960 \\ 1,960 \\ 1,960 \\ 1,960 \\ 1,960 \\ 1,960 \\ 1,960 \\ 1,960 \\ 1,960 \\ 1,960 \\ 1,960 \\ 1,960 \\ 1,960 \\ 1,960 \\ 1,960 \\ 1,960 \\ 1,960 \\ 1,960 \\ 1,960 \\ 1,960 \\ 1,960 \\ 1,960 \\ 1,960 \\ 1,960 \\ 1,960 \\ 1,960 \\ 1,960 \\ 1,960 \\ 1,960 \\ 1,960 \\ 1,960 \\ 1,960 \\ 1,960 \\ 1,960 \\ 1,960 \\ 1,960 \\ 1,960 \\ 1,960 \\ 1,960 \\ 1,960 \\ 1,960 \\ 1,960 \\ 1,960 \\ 1,960 \\ 1,960 \\ 1,960 \\ 1,960 \\ 1,960 \\ 1,960 \\ 1,960 \\ 1,960 \\ 1,960 \\ 1,960 \\ 1,960 \\ 1,960 \\ 1,960 \\ 1,960 \\ 1,960 \\ 1,960 \\ 1,960 \\ 1,960 \\ 1,960 \\ 1,960 \\ 1,960 \\ 1,960 \\ 1,960 \\ 1,960 \\ 1,960 \\ 1,960 \\ 1,960 \\ 1,960 \\ 1,960 \\ 1,960 \\ 1,960 \\ 1,960 \\ 1,960 \\ 1,960 \\ 1,960 \\ 1,960 \\ 1,960 \\ 1,960 \\ 1,960 \\ 1,960 \\ 1,960 \\ 1,960 \\ 1,960 \\ 1,960 \\ 1,960 \\ 1,960 \\ 1,960 \\ 1,960 \\ 1,960 \\ 1,960 \\ 1,960 \\ 1,960 \\ 1,960 \\ 1,960 \\ 1,960 \\ 1,960 \\ 1,960 \\ 1,960 \\ 1,960 \\ 1,960 \\ 1,960 \\ 1,960 \\ 1,960 \\ 1,960 \\ 1,960 \\ 1,960 \\ 1,960 \\ 1,960 \\ 1,960 \\ 1,960 \\ 1,960 \\ 1,960 \\ 1,960 \\ 1,960 \\ 1,960 \\ 1,960 \\ 1,960 \\ 1,960 \\ 1,960 \\ 1,960 \\ 1,960 \\ 1,960 \\ 1,960 \\ 1,960 \\ 1,960 \\ 1,960 \\ 1,960 \\ 1,960 \\ 1,960 \\ 1,960 \\ 1,960 \\ 1,960 \\ 1,960 \\ 1,960 \\ 1,960 \\ 1,960 \\ 1,960 \\ 1,960 \\ 1,960 \\ 1,960 \\ 1,960 \\ 1,960 \\ 1,960 \\ 1,960 \\ 1,960 \\ 1,960 \\ 1,960 \\ 1,960 \\ 1,960 \\ 1,960 \\ 1,960 \\ 1,960 \\ 1,960 \\ 1,960 \\ 1,960 \\ 1,960 \\ 1,960 \\ 1,960 \\ 1,960 \\ 1,960 \\ 1,960 \\ 1,960 \\ 1,960 \\ 1,960 \\ 1,960 \\ 1,960 \\ 1,960 \\ 1,960 \\ 1,960 \\ 1,960 \\ 1,960 \\ 1,960 \\ 1,960 \\ 1,960 \\ 1,960 \\ 1,960 \\ 1,960 \\ 1,$	291 2, 658 1, 539 451 471 597
Dist. 1, Heart Butte Dist. 2, Dupuyer ³⁵ Dist. 4, Faris Dist. 5, Munyon Dist. 7, Lono Tree Dist. 8, Manson Dist. 8, Manson	- 341 - 100 - 68 - 61	$\begin{array}{c c} 403\\ 253\\ 124\\ 63\\ 67\\ 80\\ 2,469\\ 1,471\end{array}$	$285 \\ 115 \\ 79 \\ 78 \\ 116 \\ 2,300$	Richland County ³⁸	2,851 772 10,366 63	3,006 3,097 703 10,209 68	2, 933 <i>692</i> 9, 633 95	Froid town Joint district 24 Joint district 63 Rosebud County 40	555 20 11 - 6,570	441 21 28	484 30 59
Dist. 1, Manson Dist. 10, Conrad ³⁵ <i>Conrad city</i> ³⁵ Dist. 11, Fish Lake Dist. 12, Pioneer Dist. 14, Badger-Fisher ³⁵ Dist. 18, Valier ³⁵ Valier town	- 133 - 1,203	1,471 57 62 213 1,130 641	2, 300 1, 499 317 64 1, 104 575	District 5 ³³ Sidney city ³⁸ District 7 District 9	- 115 4,709 3,987 475 - 34	23 3,790 2,978 579 42	2, 516 2, 010 2, 010 453 65	Dist. 1, Rock Springs Dist. 2, Matdlin ⁴⁰ Dist. 3, Birney ⁴⁰ Dist. 4, Forsyth Forsyth city	1,906	45 175 <i>1,690</i>	78 203 1,591
Dist. 19, Brady Dist. 24, Higgins ³⁵ Dist. 31, Brownell ³⁵ Dist. 34, Ledger Dist. 86, Erickson ³⁶ Dist. 42, Midway Dist. 43, Berland	- 308 - 69 - 218 - 64 - 167 - 84	396 52 120 106 149 89	442 58 96 137 283 117 174	B         District 12           District 13         District 13           B         District 14           District 14         District 14	- 439 - 1,405 - 942 - 128 - 24 - 17	901 37 39	576 45	Dist. 9, Carterville ⁴⁰ Dist. 10, Anderson Dist. 11, Pleasant Hill Jist. 12, Rosebud	- 134 - 38 - 239	34 238 56 260 164	35 244 50 351 157
Dist. 54, Fowler Dist. 65, Sollid Dist. 66, Williams Dist. 72, Strauss. Joint district 61	57 101 96 93 4	141 103 6	7.	District 21           District 26           District 28           District 32	- 58 - 236 - 110 - 77 - 77	19	1 12	Dist. 14, Salverson. Dist. 19, Colstrip. Joist. 23, Hammond Valley ⁴⁰ . Dist. 26, Brandenberg. Dist. 31, Sumatra. Dist. 32, Asbland ⁴⁰	43 553 94 56 150 434		119 90
Powder River County Dist. 2, Powderville ³⁶ Dist. 4, Otter ³⁶ Dist. 6, Biddlo ³⁶ Dist. 7, Moorhead Dist. 28, Bay Horse ³⁶ Dist. 22, Belle Creek ³⁶ Dist. 23, Hay Creek ³⁶ Dist. 29, Irion ³⁶ Dist. 29, Camps Pass ³⁶ Dist. 29, Camps Pass ³⁶		3         52           0         08           1	8 13 9 6 32 17 25 14	District 34	64 85 183 14 44 33 24 3	5 5: 5 4: 7 13	$\begin{array}{c ccccccccccccccccccccccccccccccccccc$	<ul> <li>Dist. 38, Sweeney Creek ⁴⁰</li> <li>Dist. 44, Thurlow</li> <li>Dist. 44, West Fork</li> <li>Dist. 54, Finch</li> <li>Joint dist. 15, Vananda ⁴⁰</li> <li>Joint dist. 24, Trail Creek</li> <li>Joint dist. 25, Calabar</li> <li>Joint dist. 30, Marcy</li> <li>Joint district 64</li> </ul>		5 - 76 - 76 - 76 - 76 - 76 - 76 - 76 - 7	2 149 7 68 5 285 7 77 0 34 9 29 2 130

Fu I diversion

(HA)

#### MONTANA

#### Table 6.--POPULATION OF COUNTIES BY MINOR CIVIL DIVISIONS: 1930 TO 1950-Con.

County and minor civil division	1950	1940	1930	County and minor civil division	1950	1940	1930	County and minor civil division	1950	1940	1930
Sanders County	6, 983	6, 926	5,692	Silver Bow County-Con.			· ····································	Silver Bow County-Con.			
District 1 41 Plains town	1, 194 714	895 624	775 522	Prec. 10, Northwest Centerville_ Precinct 11	554	601 1,536	697 1, 431	Butte city (part)	752 752	804 804	818 878
District 2 Thompson Falls town	1, 326	1,073	706	Butte city (part) Precinct 12 Butte city (part)	761	1,536 786 780	1,431 852 852	Prec. 51, Daily Addition and Wilson Park ⁴³ Silver Bow Park-Floral Park	1, 581	1, 417	1, 229
District 3 District 4	206 255	290 278	468 183 254	Precinct 13 Butte city (part)	604 604	843 848	913 913	(uninc.) (part)	1,577 1,118	1, 129	1, 144
District 5.	422	97 405	145 254	Butte city (part)	508	612 612	669 669	Precinct 52 Butte city (part) Prec. 53, Floral Park	1,118	1,129	1,144
District 8.	425 601	419 792	402 817	Precinct 15 Butte city (part)	1,047 1,047	1, 339 <i>1, 889</i>	1, 472 1, 472	Silver Bow Park-Floral Park (uninc.) (part)	1,399		
District 10	399 356	467 336	334 406	Precinct 16 Butte city (part)	645 645	694 694	763 763	Precinct 54 Butte city (part)	769 769	819 <i>819</i>	799 709
District 12 ⁴¹ District 14 ⁴¹	363 1, 323	506 1, 208	427 785	Butte city (part)	1, 271	1,647 1,647	1,852 1,852	Prec. 55, Lake Avoca Silver Bow Park-Floral Park	1, 197	1,041	1,019
Hot Springs town 41 Joint district 11	788	663 51	447 69	Precinct 18 Butle city (part) Percent 19	831 851 824	858 858 1,019	952 952 1.017	(uninc.) (part) Precinct 56	949 503	450	427
Sheridan County	6, 674	7, 814	9,869	Butte city (part) Precinct 20 Butte city (part)	891	1,019	1,017	Precinct 56 Butte city (part) Prec. 57, Williamsburg	503 1,048 205	450 1, 234 210	427 1, 176 168
District 1 District 2 42	51 182	70 230	98 339		1	671	736	Prec. 58, Rocker Prec. 59, Browns Gulch	141	168	156
District 3 ⁴² Westby town District 4	446 <i>396</i> 148	369 <i>369</i> 230	336 £87 296	Precinct 21 Butte city (part) Precinct 22	1, 232 1, 252 791	630 650 1,103	924 924 1,209	Precinct 61	340 292	426	492 329
District 7 42. Medicine Lake town	667	626 396	700 584	Precinct 23	7 <i>91</i> 630	<i>1,103</i> 697	1.209	Precinct 62 Precinct 63	$   \begin{array}{r}     116 \\     239   \end{array} $	133 243	199 236
District 8 District 9 District 10	454 237 37	284 47	234 94	Butte city (part) Precinct 24 Butte city (part)	630 557 557	697 802	774 774 848	Stillwater County 4	5,416	5, 694	6, 253
	45	85	119	Precinct 25 Butte city (part)	968	802 1,185 1,185	848 1,342 1,342	Dist. 5, Park City Dist. 6, Columbus	804 1,434		
District 11 District 19 District 20 ⁴²	43 241 2, 051	54 301 1,746	75 340 1,397	Precinct 26	527	746	818	Columbus town Dist. 12, Molt Dist. 13, Fishtail	1,097 71 193	962	
Plentywood city District 21 42	1,862	1, 574	1, 226	Precinct 27	612	746	818 808	Dist. 14, Rapids Dist. 15, Beaver Creek	79		*
District 23 District 28	23 33	40 75	· 78 · 127	Butte city (part) Precinct 28 Butte city (part)	612 633 635	733 736 736	808 781 781	Dist. 16, East Rosebud Dist. 17, Pershing	79 26		
District 29 ⁴² Outlook town	409 <i>£35</i> 86	463 208 100	637 <i>302</i> 167	Bulle city (part)	1,330	1,515 1,515	1,598 1,598	Dist. 18, Dean Dist. 19, Springtime	82 39	94 64	101 50
District 31	51 41	64	106	Precinct 30 Butte city (part)	441 441	470 470	591 <i>591</i>	Dist. 20, Beehive Dist. 21, Hudson	60 29	42	52
District 33 District 34 District 37 ⁴²	172	133 256 59	223 318	Precinct 31 Butte city (part)	787 787	917 <i>917</i>	936 <i>936</i>	Dist. 23, Upper White Bird Dist. 27, Spring Creek	67 79		
District 38 District 41	73 148 134	215 155	93 282 214	Precinct 32 Butte city (part)	631 631	556 550	560 560	District 30 ⁴⁴ Dist. 31, Nye Dist. 32, Rapelje	125 154 234	123 102	227 140
District 42 District 43 ⁴⁴	79 182	105 201	166 231 124	Precinct 33 Butte city (part) Precinct 34	1,471 1,471 579	1, 193 1, 193 929	1,360 <i>1,360</i> 834	Dist. 33, Limestone	50	73	50
District 46 District 49 ⁴²	63 145	81 129	124 156	Butte city (part) Precinct 35 Butte city (part)	579 1,082	929 929 1,134	834 1,166	Dist. 34, Bedford Dist. 37, Tut Creek Dist. 39, Lower White Bird	37 16	40	54 
District 51 District 56	78 57	121 54	153 66		1,082	1,184	1,166	1 Dist. 41. Shane Oreek	90 56 45	65	62
District 67 District 58	47 106	72 116	125 188	Precinct 36- Butte city (part) Precinct 37 ¹³	645 <i>645</i> 1, 390	746 746 1, 231	790 <i>790</i>	Dist. 42, West Rosebud Dist. 51, Fairvlew Dist. 52, Absarokee	35 654	50	45
District 65 District 66 District 69	77 88 65 24	99 121 109	229 205 135	Precinct 38	1, <i>390</i> 671	1, 231 1, 231 760	1, 312 1, <i>312</i> 857	Dist. 53, Independence Dist. 58, Jefferson Dist. 60, Mystic Lake	33 76	34 86	46 71
District 71 District 72	44	38 47	133 77 94	Butte city (part) Precinct 39 Butte city (part)	671 1,674	760 1,356	857 857 1, 312		32	25	25
District 73 Joint district 24 ⁴²	69 29	92 25	122 37	Precinct 40. Butte city (part)	1,674 1,033 1,0 <b>3</b> 5	1, <i>356</i> 1,151 1,151	1,812 1,165 1,165	Dist. 62, Pioneer Dist. 66, Prairie Belle Dist. 69, Wheat Basin Dist. 71, Lone Tree	25 80 42	51	71
Joint district 63	11	4	7	Prec. 41, Eastside	511	568	740		28	31. 4	37
Silver Bow County Prec. 1, East Walkerville	48, 422	·	56, 969 893	Meaderville-McQueen (uninc.) (part) Predinet 42	3			Joint dist. 8, Osten Joint dist. 9, Reed Point	310	10 288 98	6 263 71 55
Walkerville city (part) Prec. 2. North Walkerville	683 487	835 <i>835</i> 549	89 <i>3</i> 633	Precinct 42 Butte city (part) Prec. 43 Meaderville	725 7 <i>25</i> 637	803 803 755	966 <i>966</i> 908	Joint dist. 11, Trewin Joint dist. 22, Lost Creek Joint dist. 26, Coombs Flat	73 27 29	26 37	55 44
Walkerville city (part) Proc. 3, East Centerville Centerville Dy blin Gylch	487 621	<i>549</i> 739	633 687	(part) Meaderville-McQueen (uninc.)	607					6	13
Centerville-Dublin Gulch (uninc.) (part) Prec. 4, South Walkerville	<i>556</i> 461	496	526	Precinct 44. Butte city (part) Proc. 45, McQueen Addition	1,079 1,079 842	1, 195 1, <i>195</i> 978	1,348 1,348	Joint dist. 28, Homestead Joint dist. 48, Kent Joint dist. 55, Mountain View Joint dist. 57, Stockade	14 47 6	20 11	36 28
Walkerville city (part)	461	496	5 <b>2</b> 6	Meaderville-McQueen (uninc.) (part)	778	8/0	497	Sweet Grass County	3,621	3,719	3, 944
Prec. 5, Dublin Gulch Centerville-Dublin Gulch (uninc.) (part)	605 444	713	949	Precinct 46 Butte city (part)	554	808 808	776	Dist 1 Big Timber 45	1,892	1,739	1.388
Prec. 6, West Centerville. Centerville-Dublin Gulch	444 542	620	703	Prec. 47, Pittsmont Meaderville-McQueen (uninc.)	<i>554</i> 868	808 895	776 1, 847	Big Timber city Dist. 3, Settlement	1,679 42 66	1,538 47 52	1, 224 52 45
(uninc.) (part) Precinct 7. Butte city (part)	542 563	732 7 <i>32</i>	884	(part) Silver Bow Park-Floral Park	\$16			Dist. 4, Basin Dist. 5, Molville	110	116	.82
Butte city (part) Butte city (part) Prec. 8, West Centerville Centerville-Duhlin Gulch	<i>563</i> 607	7 <i>82</i> 633	884 781	(uninc.) (part) Precinct 48 Butte city (part)	87 718	838	844	Dist. 6, Glasston Dist. 7, Howie 45	41 48	96 56	92 81
(uninc.) (part) Precinct 9 Butte city (part)	<i>283</i> 582	908	884	Butte city (part) Prec. 49, Silver Bow Park Silver Bow Park-Floral Park	718 1, 117	858 1, 013	844 1,045	Dist. 6, Glasston Dist. 7, Howie ⁴³ Dist. 10, Kent Dist. 11, Uppør Deer Oreek Dist. 12, Otter Oreek Dist. 13, McLeod	68 20 48	89 53	92 81 94 24 49
⁴¹ SANDERS.—Districts 7 and	58£	<i>908</i> I	884	(uninc.) (part)	1,116		[	Dist. 12, Otter Creek.	48 36	45 58	49 70

## Table 6.—POPULATION OF COUNTIES BY MINOR CIVIL DIVISIONS: 1930 TO 1950-Con.

County and minor civil division	1950	1940	1930	County and minor civil division	1950	1940	1930	County and minor civil division	1950	1940	1930
Sweet Grass County-Con. Dist. 16, Grey Cliff ⁴⁵	243	111	146	Toole County-Con. Dist. 13, Fairview	107			Wibaux County	1, 907	2, 161	2,767
Dist. 18, Orley Chill 4 Dist. 18, Duck Creek Dist. 20, Oromer Dist. 22, Dry Creek Dist. 23, East Boulder Dist. 26, Wormser 4 Dist. 26, Wormser 4	56 7 95	61 14 87 72	60 54 108	Dist, 14, Shelby " Shelby city " Dist, 16, Dunkirk Dist, 19, Devon Dist, 20, Green Hill Dist, 21, Galata Dist, 22, Control	3, 214 <i>3, 058</i> 96	2, 538	2,004	District 1 District 2 District 3	66 36 52	73 30 48	98 51 57
	69 41 16	72 -61 40 71	128 32 31	Dist. 19, Devon Dist. 20, Green Hill Dist. 21, Galata	198 65 91			District 4	23 33 1,043	31 38 986	62 81
Dist. 29, Loasby Dist. 30, Rapstad ⁴⁶ Dist. 32, Swamp Oreek ⁴⁶	51 107 31	71 94 43	82 104 40	Dist. 22, Central Dist. 23, Union Dist. 25, Toole	49 71 41	53		District 6 6 Wibaux town District 7 District 10	759 7 12	625 9 29	1,098 619 24 47
	12 36	18 64 21 39	23 50	Dist. 26, Mountain View Dist. 33, Oilmont	31 410			District 12 District 13	7 69	31 93	23 120
Dist. 33, Hamilton Creek Dist. 39, Dutton Dist. 43, Sour Dough Dist. 45, Wild Rose Dist. 45, Wild Rose	31 47 18	21 39	23 50 38 58 31	Dist. 26, Mountain View Dist. 33, Oilmont Dist. 46, Gold Butte Dist. 46, Pondera Dist. 53, Border Oil Fiold 47	64 63 85	134		District 15 District 19 District 29	14 48 74	13 76 80	30 97 83
Dist. 61, Headley Dist. 62, Wheeler Butte 4 Dist. 61, Willard Dist. 66, Lower Dry Fork Dist. 66, Knob Hill	10 27 7	15 32 12 39	$27 \\ 16$	Treasure County ⁴⁸		1.499	1,661	District 32 District 40 District 49	47 35 49	46 38 57	30 97 83 20 60 57 163 35
Dist. 65, Lower Dry Fork Dist. 66, Knob Hill Dist. 69, Bridge 45	42 53 87	39 68 57	10 30 56	District 2 District 3	236 87			District 58 District 60	98 37	173 35	163 35
Joint dist. 8, White Beaver Joint dist. 9, Reed Point Joint dist. 24, Homestead Joint dist. 34, Moffett	20 45	15 43	42 23	District 7 <i>Hysham town</i> District 10 District 20 District 21	621 <i>410</i> 161	<i>\$92</i> 271	258 266	District 61	19 19 33	18 18 29	45 48 42
Joint dist. 24, Homestead	24 8 37	21 25 30 19	23 21 22 26		146 87	101	86	District 03. District 89. Joint district 6 st	8 8 60	7	92
Joint dist, 43, Molect. Joint dist, 41, Pine Hills ⁴⁴ Joint dist, 48, Kent Lake Joint dist, 55, Stockade ⁴⁵ Joint dist, 56, Springdale Joint district 58.	17 10 2	19 23 4	30 40 26	Joint district 15 Joint district 24 Joint district 30	27 10 27	32 13 28	$31 \\ 12 \\ 45$	Joint district 16 Joint district 42 Joint district 62	10	133 14	173 29 2
		3	8	Valley County	11, 353	15, 181	11, 181	Yellowstone County 52		41, 182	30,785
Teton County " Dist. 1, Choteau		6, 922	6,068			5, 277 5, 799	3, 744 2, 216	Dist, 2, Billings ⁵² Billings city ⁵² Northeast Billings (uninc.)	41,600 \$1,8\$4 9 198	23, 261	18, 380
Choteau city Dist. 4. Blackleaf	1,618	1, 181		Dist. 1, Glasgow ⁴⁹ Glasgow city ⁴⁰ Dist. 2, Frazer Dist. 3, Tiger Butto Dist. 4, Hinsdale Rural ⁴⁹ Dist. 4, Honsdale Rural ⁴⁹	489	541 90	588 83	West Billings (uninc.) Dist. 3, Blue Creek. Dist. 4, Canyon Creek.	2, 128 2, 049 141 290	216	205
Dist. 5, Burton. Dist. 6, Habol Dist. 7, Eyraud-Liberty Center. Dist. 8, Farmington.	74 34 58		89	Dist. 7. Hinsdale	520	334 87 699	650 129 570	Dist. 4, Canyon Creek	4.925	2,754	2, 558
Dist. 8, Farmington Dist. 11, Doheny Dist. 12, Bynum	103 40 326	118 45		Dist. 9, Opheim Opheim town	1, 101 <i>383</i>	1, 246 \$44	2, 166 424	Dist. 9. Huffine	109		
Dist. 16, Belleview Dist. 21, Fairfield				Dist. 11, Larb Creek Dist. 13, Nashua Nashua town	35 1, 182 <i>691</i>	38 1, 502	55 1, 012 <i>351</i>	Dist. 10, Scandia. Dist. 12, Molt Lake Basin	68	298 61 593	168 99 532
Fairfield town 46	693	52	118	Dist. 14, Tampico Dist. 15, South Bench Dist. 17, Vandalia Dist. 20, Center Consolidated	235 20 66	948 255 49	371 79 115	Dist. 12, Not District Distriction Dist. 17, Reservation Dist. 19, Baseline ³³ Dist. 21, Broad view	158 186 220	270 72	169 152
Dist. 23, Porter Bench Dist. 26, Collins Dist. 28, Dutton Dutton town	1 487			Dist. 17, Vandana Dist. 20, Center Consolidated	00 107	73 220	110	Broadview town	104	140 215	260 209
Dist. 30, Power Dist. 45, Spring Valley Dist. 61, Agawam	451 724 254 163	53	40	Dist. 21, South Galpin Fort Peck (uninc.)	1,214	2,935	58 589	Dist. 23, Elysium Dist. 24, Project	384 2, 862	338 2, 873 270	330 2, 730 220
Dist. 62. Pleasant Valley	108	36	63	Dist. 23, Lustre Dist. 24, Oswego	387 275	876 177	313	Dist. 23, Elysium Dist. 24, Project Dist. 25, Shiloh Dist. 26, Central ³⁴ Dist. 32, Progressive Dist. 32, Shopherd	288 1,044 76	455	324
Dist. 74, Pleasant Ridge Dist. 75, Greenfield Joint dist. 61, Pendroy	. 588	46	83	Wheatland County 80	3, 187		3,751	Dist. 37, Shephera-Progressive 3	273	460 266	467 253
Toole County 47	1	6,769		Dist. 10, Olaf Dist. 12, Bercail Dist. 15, Two Dot Dist. 16, Harlowton	82 241 2, 135			Dist. 42, Acton Dist. 48, Trask Dist. 50, Hawthorne No. 2	- 67 1,008	59 436	106 269
Dist. 1, Sweet Grass Dist. 2, Sunburst	337 1,034	709				1, 547	1, 478	Dist. 51, Weed Creek Dist. 52, Independent Dist. 53, Cold Springs	18 144 31	146	63
Dist. 2, Sunburst. Sunburst town. Dist. 3, West Butte Dist. 7, Ferdig.	. 168	709 63	) 81	Dist. 20, Shawmut Dist. 38, Langston Joint dist. 3, Martinsdale Joint dist. 21, Judith Gap	85 35 349	60		Joint district 11	20	25 30	36 27 2
Dist. 8, Kevin Kevin town Dist. 10, Grandview	512	\$60		Julit dist. 21, Julit Gap	. 175 9 11	19	288 15 15	Joint district 35 Yellowstone National Park			
Dist, 11, Ethridge	101			Joint dist. 49, Barber	. 16	6	11	(part) 53	- 58	43	52

⁴⁵ SwEET GRASS.—For footnote, see preceding page.
⁴⁶ TETON.—County partially redistricted since 1940; comparative figures shown wherever possible. Fairfield town incorporated in 1940.
⁴⁷ TOOLE.—County partially redistricted since 1940; comparative figures shown wherever possible. Part of district 14 annexed to Sheiby city in 1946. District 53 returned in 1940 as Jay⁴⁸ TREASURE.—County partially redistricted since 1940; comparative figures shown wherever possible.
⁴⁹ TREASURE.—County partially redistricted since 1940; comparative figures shown wherever possible.
⁴⁰ TREASURE.—County partially redistricted since 1940; comparative figures shown wherever possible.
⁴¹ TALESURE.—County partially redistricted since 1940; comparative figures shown wherever possible.
⁴² VALLEY.—Districts 6, West Galpin; 8, Rose Hill; 10, Gibson; 12, Victory; and 22, Lone Pine, annexed to district 1 since 1940; parts of district 1 annexed to Glasgow city in 1945, ⁴⁰ VALLEY.—Districts 6, Barnard; 18, Thoony; and 19, Nott, annexed to fistrict 4 since 1940.
⁵⁰ WHEATLAND.—County partially redistricted since 1940; comparative figures shown wherever possible.
⁵⁰ WHEATLAND.—County partially redistricted since 1940; comparative figures shown wherever possible.
⁵¹ WIBAUX.—District 68 annexed to district 6 in 1945. Joint district 72 annexed to joint district 6 in 1940.
⁵² WILLOWSTONE.—County partially redistricted since 1940; comparative figures shown wherever possible. Parts of district 2 annexed to Billings city in 1940 and in every year
⁵³ YELLOWSTONE_County partially redistricted since 1940; comparative figures shown wherever possible.
⁵⁴ YELLOWSTONE NATIONAL PARK.—Geographically located within limits of Idaho, Wyoming, and Montana. Total population: 411 in 1950, 459 in 1940, and 253 in 1930.

### MONTANA

# Table 7.—POPULATION OF ALL INCORPORATED PLACES AND OF UNINCORPORATED PLACES OF 1,000 OR MORE: 1950 AND 1940

["Uninc." designates an unincorporated place. Figures for 1940 not available for unincorporated places or places incorporated since April 1, 1940. For 1930 population of incorporated places, see table 6]

· · · · · · · · · · · · · · · · · · ·											
City, town, or unin- corporated place	County	1950	1940	City, town, or unin- corporated place	County	1950	1940	City, town, or unin- corporated place	County	1950	1940
Alberton Anaconda Balnville Baker Bearcreek	Mineral Deer Lodge Roosevelt Fallon Carbon	326 11, 254 356 1, 772 162	$283 \\11,004 \\403 \\1,304 \\324$	Fort Benton Fort Peck (uninc.) Froid Fromberg Geraldine	Chouteau Valley Roosevelt Carbon Chouteau	$1,522 \\ 1,214 \\ 555 \\ 442 \\ 374$	1, 227 441 533 262	Neihart Northeast Billings (un- inc.). Opheim Orchard Homes (un- inc.).	Cascade Yellowstone Valley Missoula	289 2, 128 383 1, 545	460  344 
Belgrade Belt Big Sandy Big Timber Billings	Gallatin Cascade Chouteau Sweet Grass Yellowstone	663 702 743 1, 679 31, 834	618 744 596 1, 533 23, 261	Glasgow Glendive Glenwood Park (uninc.) Grass Range Great Falls	Valley Dawson Missoula Fergus Cascade	3, 821 5, 254 1, 889 234 39, 214	3, 799 4, 524 206 29, 928	Ontlook Philipsburg Plains Plentywood Plevna	Sheridan Granite Sanders Sheridan Fallon	235 1, 048 714 1, 862 247	208 1, 304 624 1, 574 291
Black Eagle (uninc.) Boulder. Bozeman Bridger. Broadus.	Cascade Jefferson Gallatin Carbon Powder River.	1, 449 1, 017 11, 325 854 517	510 8, 665 783	Hamilton Hardin Harlem Harlowton Havre	Ravalli Big Horn Blaine Wheatland Hill	2,678 2,306 1,107 1,733 8,086	$\begin{array}{c} 2,332\\ 1,886\\ 1,166\\ 1,547\\ 6,427\end{array}$	Polson Poplar Red Lodge Richey Ronan	Lake Roosevelt Oarbon Dawson Lake Musselshell	2, 280 1, 169 2, 730 595 1, 251	2, 156 1, 442 2, 950 1, 032
Broadview Browning Butte Cascade Centerville-Dublin	Yellowstone Glacier Silver Bow Cascade Silver Bow	164 1, 691 33, 251 447 1, 825	140 1,825 37,081 419	Helena Hingham Hobson Hot Springs	Lewis and Clark. Hill Judith Basin Sanders	17, 581 214 205 733	15, 056 205 239 663	Roundup Ryegate Saco St. Ignatius Scobey Shelby	Musselshell Golden Valley. Phillips Lake Daniels Toole	2, 850 339 539 781 1, 628 3, 058	2, 644 348 452 768 1, 311 2, 538
Gulch (uninc.), Chester Chinook Choteau Oircle	Liberty Blaine Teton McCone	733 2, 307 1, 618 856	548 2,051 1,181 685	Hungry Horse-Govern- ment Village (uninc.). Hysham Ismay Joliet	Flathead Treasure Custer Carbon	1, 335 410 182 410	$392 \\ 176 \\ 476$	Sheridan Sidney Silver Bow Park-Floral Park (uninc.). Stanford	Madison Richland Silver Bow Judith Basin	5,035 572 3,987 5,128	597 2,978 529
Clyde Park Columbia Falls Columbus Conrad Culbertson	Park Flathead Stillwater Pondera Roosevelt	280 1, 232 1, 097 1, 865 779	$216 \\ 637 \\ 962 \\ 1,471 \\ 585$	Judith Gap Kalispell Kevin. Laurel. Laurel.	Wheatland Flathead Toole Yellowstone Golden Valley.	175 9, 737 351 3, 663 195	$212 \\ 8, 245 \\ 360 \\ 2, 754 \\ 199$	Stevensville Sunburst Superior Terry Thompson Falls	Ravalli Toole Mineral Prairie Sanders	7728456261, 191851	703 709 1,012 736
Cut Bank Darby Deer Lodge Denton Dillon.	Glacier	$\begin{array}{c} 3,721 \\ 415 \\ 3,779 \\ 435 \\ 3,268 \end{array}$	2,509 481 3,278 406 3,014	Lewistown Libby Lima Livingston Lodge Grass	Fergus Lincoln Beaverhead Park Big Horn	0, 573 2, 401 483 7, 683 536	5,874 1,837 554 6,642 839	Three Forks Townsend Troy Twin Bridges Yalier	Gallatin Broadwater Lincoln Madison Pondera	1, 114 1, 316 770 497 710	870 1,309 796 534 641
Dullon Drummond Dutton East Helena	Phillips Granite Teton Lewis and	330	3, 014 397 447 1, 143	Malta Manhattan Meaderville-McQueen (uninc.).	Phillips Gallatin Silver Bow	2,095 716 1,704	2, 215 646	Virginia City Walkerville West Billings (uninc.) Westby Whiteish Whiteish	Madison Silver Bow Yellowstone Sheridan Flathead Jefferson	323 1, 631 2, 049 396 3, 268 929	880 1,880 369 2,602 818
Ekalaka Eureka Fairfeld Fairfeld Forsyth	Lincoln Teton		719 912 901 1,696	Medicine Lake Melstone Miles City Missoula Moore Nashua	Sheridan Musselshell Custer Missoula Fergus Valley	454 195 9, 243 22, 485 224 691	396 203 7, 313 18, 449 241 943	Whitehall White Sulphur Springs Wibaux Winfred Winnett Wolf Point	Meagher Wibaux Fergus Petroleum Roosevelt	929 1,025 739 217 407 2,557	813 858 025 300 399 1, 960

### Table 8 .- POPULATION OF CITIES OF 5,000 OR MORE, BY WARDS: 1950

[Other cities of 5,000 or more (Bozeman and Missoula) have no wards]

City and ward	Popula- tion	City and ward	Popula- tion	City and ward	Popula- tion	City and ward	Popula- tion
Anaconda           Ward 1           Ward 2           Ward 3           Ward 4           Ward 5           Ward 6	11, 254 2, 539 1, 256 1, 631 1, 537 1, 491 2, 800	Butte-Con. Ward 4 Ward 5 Ward 6 Ward 7 Ward 8	3, 580 4, 266 3, 653 7, 734 5, 493	Havre	8,086 2,459 3,031 2,596 17,581	Ward 1         Ward 2         Ward 3	6, 573 2, 664 1, 817 2, 092
Billings Ward 1 Ward 2 Ward 3 Ward 4	31, 834 7, 168 6, 367 10, 151 8, 148	Glendive Ward 1 Ward 2 Great Falls	5, 254 2, 465 2, 789 39, 214	Ward 1 Ward 2 Ward 3 Ward 4 Ward 5 Ward 6 Ward 6 Ward 7	1, 252 1, 834 1, 357 2, 737 3, 911 3, 297 3, 193	Livingston Ward 1 Ward 2 Ward 2 Ward 4	7,683 2,309 1,092 2,722 1,470
Butte Ward 1 Ward 2 Ward 3	33, 251 2, 201 3, 402 2, 922	Ward 1 Ward 2 Ward 3 Ward 4 Ward 5	9 955	Kalispell Ward 1 Ward 2 Ward 3 Ward 4	9,737 2,394 2,663 2,441 2,239	Miles City Ward 1	9, 243 2, 622 2, 165 2, 090 2, 366

(Table 9 of the standard series is omitted as there are no urbanized areas in the State)

# Nebraska

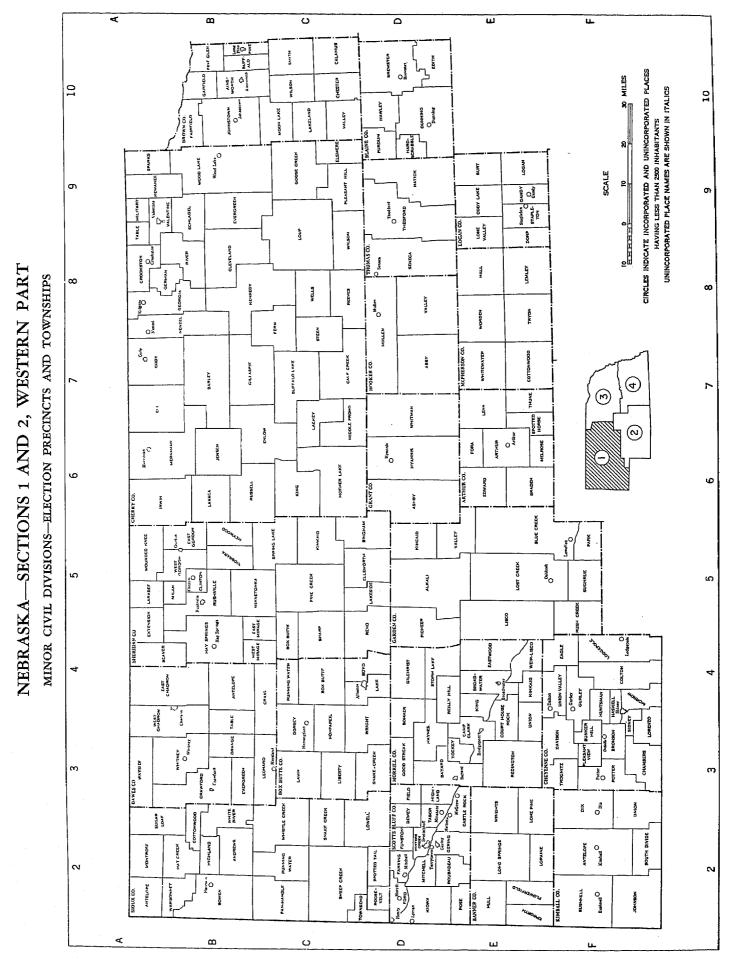
# LIST OF TABLES

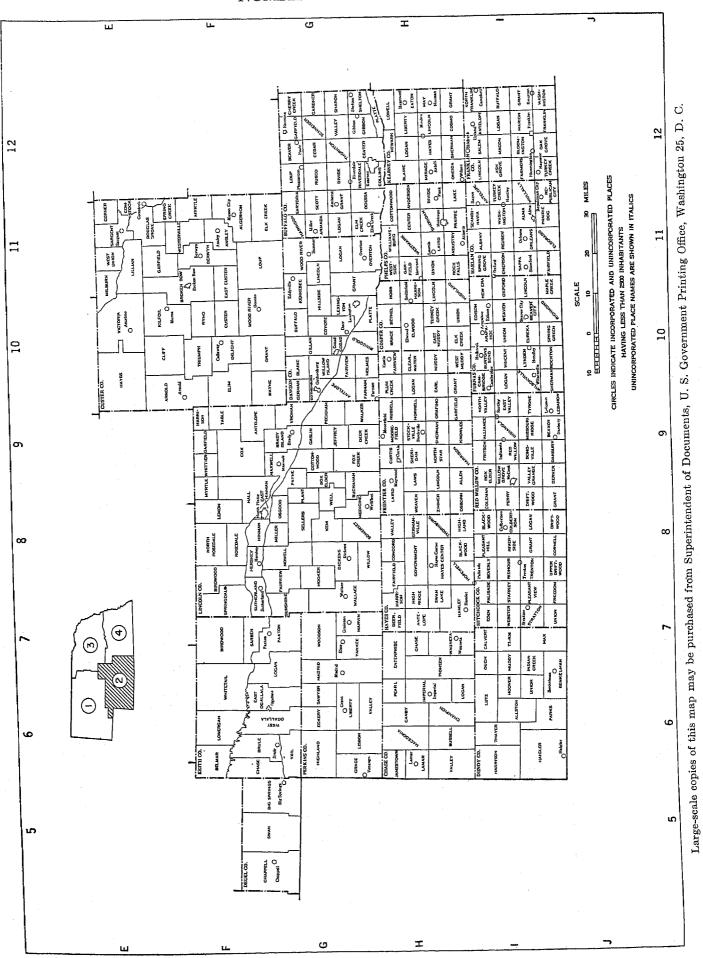
[Page numbers listed here omit the State prefix number which appears as part of the page number for each page. The prefix for this State is 27]

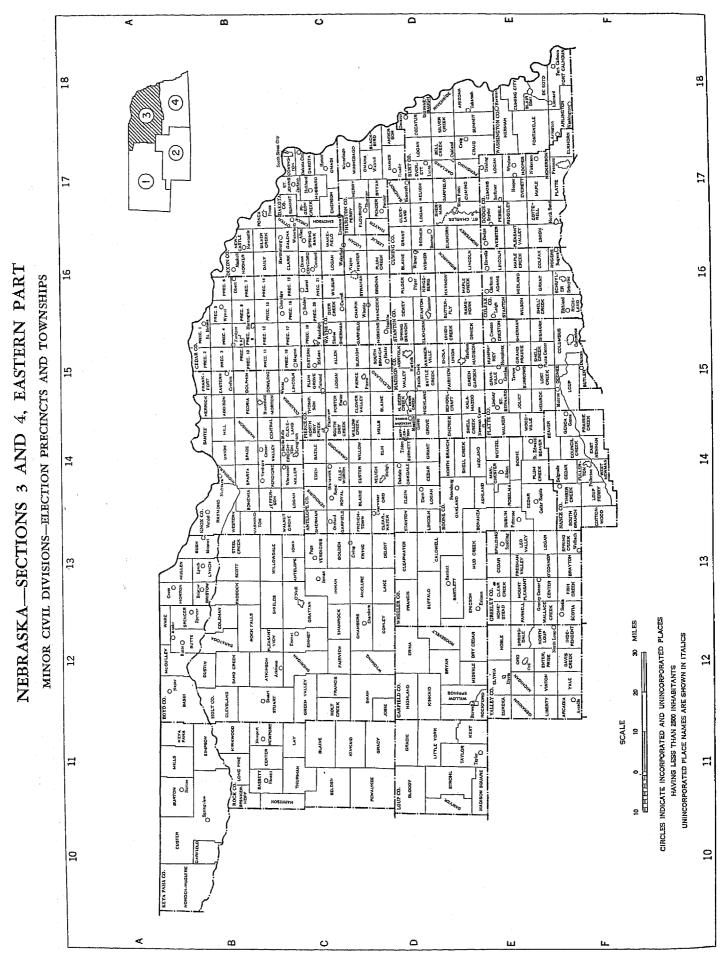
	rage
1.—Population of Nebraska, urban and rural: 1860 to 1950	6
2.—Population in groups of places according to size: 1950	6
3.—Population in groups of places according to size: 1900 to 1950	7
4 — Population of cities of 10.000 or more from earliest census to 1950	8
5.—Area and population of counties, urban and rural: 1930 to 1950	8
6 — Population of counties by minor civil divisions: 1930 to 1950	10
7 — Population of all incorporated places and of unincorporated places of 1,000 or more: 1950 and 1940	19
8 — Population of cities of 5,000 or more, by wards: 1950	21
9.—Population of urbanized areas: 1950	22

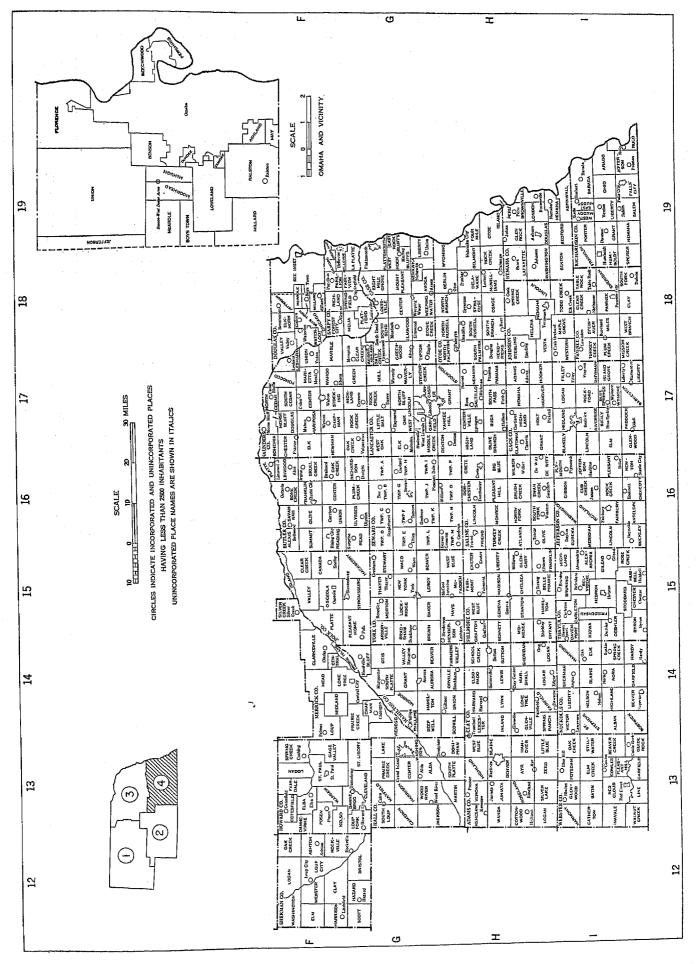
27-1

**D** = ==









### Table 1.-POPULATION OF NEBRASKA, URBAN AND RURAL: 1860 TO 1950

[For description of new and old urban definitions, see text. Minus sign (-) denotes decrease. Percent not shown where base is less than 100]

a Marine a M		The State			Urban	territory		R	ural territor;	9	Percent of total		
Census date	Population	Increase o ceding c			Population	Increase ceding		Population	Increase ceding	over pro- census	Urban	Rural	
		Number	Percent	places 1		Number Percent			Number	Percent			
New urban definition, 1950 (Apr. 1).	2 1, 325, 510	9, 676	0.7	41	³ 621, 905			703, 605			46. 9	53.1	
urban definition: 1950 (Apr. 1)	$\begin{array}{c}1,315,834\\1,377,963\\1,296,372\end{array}$	9, 676 62, 129 81, 591 104, 158 125, 914	$\begin{array}{r} 0.7 \\ -4.5 \\ 6.3 \\ 8.7 \\ 11.8 \end{array}$	40 36 35 31 27	606, 530 514, 148 486, 107 405, 293 310, 852	92, 382 28, 041 80, 814 94, 441 58, 150	18. 0 5. 8 19, 9 30. 4 23. 0	718, 980 801, 686 891, 856 891, 079 881, 362		-10.3 -10.1 0.1 1.1 8.3	45, 8 39, 1 35, 3 31, 3 26, 1	54, 2 60, 9 64, 7 68, 7 73, 9	
1900 (June 1) 1800 (June 1) 1880 (June 1) 1870 (June 1) 1860 (June 1)	1,066,300 1,062,656 452,402 122,993 4 28,841	3, 644 610, 254 329, 409 94, 152	0.3 134.9 267.8 326.5	$\begin{array}{c}21\\16\\7\\2\end{array}$	252, 702 291, 641 61, 307 22, 133	-38, 939 230, 334 39, 174 22, 133	13, 4 375, 7 177, 0	813, 598 771, 015 391, 095 100, 860 28, 841	42, 583 379, 920 290, 235 72, 019	5. 5 97. 1 287. 8 249. 7	23, 7 27, 4 13, 6 18, 0	78, <b>3</b> 72, 6 86, <b>4</b> 82, 0 100, 0	

According to the new urban definition, the urban population comprises persons residing in urban territory but not necessarily in an urban place, which is defined as an incorporated place of 2,500 or more, or an unincorporated place of 2,500 or more located outside an urbanized area. Under the old definition, incorporated places of 2,500 or more and places urban under special rule.
 Parts of Otee and Sarpy Counties acquired by Iowa and part of Iowa acquired by Burt County in 1943.
 Includes 12,655 persons in urban territory outside of urban places.
 Exclusive of population of areas taken to form parts of Colorado and Dakota Territories in 1861, but inclusive of population of areas taken to form part of Idaho Territory in 1863.

### Table 2 .- POPULATION IN GROUPS OF PLACES ACCORDING TO SIZE: 1950

Type of area and size of place	Number of places	Population	Percent of total popula- tion	Percent of total	Type of area and size of place	Number of places	Population	Percent of total popula- tion	Percent of total
The State		1, 325, 510	100, 0		Rural, total		703, 605	53, 1	100 <b>, Ö</b>
Urban, total	(1)	621, 905	46.9	100.0	Places under 2,500	495	252, 074	19.0 2.1	85. 8 4. 0
Within urbanized areas.           Central etites, total.           Cities of 250,000 to 500,000.           Cities of 100,000 to 250,000.	2 1	368, 216 350, 001 251, 117	27.8 26.4 18.9	<b>59.2</b> 56.3 40.4	Places of 2,000 to 2,500 Places of 1,500 to 2,000. Places of 1,000 to 1,500. Places under 1,000. Other rural territory	420	28, 307 32, 417 51, 770 139, 580 451, 531	2.4 2.4 3.9 10.5 34.1	4.0 4.0 7.4 10.8 04.2
Cities of 50,000 to 100,000 Urban fringes, total Incorporated places of 2,500 or more Incorporated places of 5,000 to 10,000.	1	98, 884 18, 215 5, 557 5, 557	7.5 1.4 0.4 0.4	15.9 2.9 0.9 0.9	Urbanized areas, total		368, 216	27, 8	7100.0
Incorporated places of 1,000 to 1,500 Incorporated places of 1,000 to 1,500 Unincorporated territory	1	1, 300 1, 300 11, 358	0, 4 0, 1 0, 1 0, 9	0,9 0,2 0,2 1,8	Areas of 250,000 to 500,000	1 2	263, 150 105, 066	19. 9 7. 9	71. <b>5</b> 28. <b>5</b>
Outside urbanized areas Places of 10,000 to 25,000 Places of 5,000 to 10,000 Places of 2,500 to 5,000	8	253, 689 121, 209 55, 169 77, 311	19.1 9.1 4.2 5.8	40.8 19,5 8.9 12.4					

1 There were 41 places of 2,500 or more.

# Table 3 .-- POPULATION IN GROUPS OF PLACES ACCORDING TO SIZE: 1900 TO 1950

	19	50					
Subject and class of place	New urban definition	Old urban definition	1940	1930	1920	1910	1900
NUMBER OF PLACES							
Urban territory	- 42	40	36	35	31	27	21
Places of 2,500 or more	41	40 1	36	35	31	27	21
Places of 2,500 or more Places of 250,000 to 500,000 Places of 100,000 to 250,000 Places of 50,000 to 100,000 Places of 50,000 to 500,000	1	i		1	1	1	1
	8	8	7	6	3	2 1 0	2
Places of 5,000 to 10,000	22	9 21	8 19	9 18	17	14	11
Places under 2,500		494	495	494	482	427	346
		74	69		78	64	44
Places of 1,000 to 2,500 Places under 1,000	420	420	426	421	404	363	302
Cumulative summary: Places of 250,000 or more	. 1	1		1	1	······	1
Places of 20,000 or more Places of 100,000 or more	- 4			22	$\overline{2}$	1 3	1 3 3
Places of 25,000 or more Places of 10,000 or more	10	10	9	8 17	5 14	4 13	10
Places of 2,600 or more Places of 2,600 or more	- 4ĩ			35	31	27	21
POPULATION		000 500	514, 148	486, 107	405, 293	310, 852	252, 702
Urban territory				486, 107	405, 293	310, 852	252, 702
Places of 2,500 or more Places of 250,000 to 500,000 Places of 100,000 to 250,000	251, 117			214,006	191,601	124,096	102, 555
Places of 100,000 to 250,000			81, 984	75,933	54, 948	70, 232 10, 326	68, 170
Places of 10,000 to 25,000	60, 72	121, 209 60, 720 74, 594	91, 996 3 54, 912	78, 013 62, 216 55, 939	36,060 65,035 57,649	61, 670 44, 528	48, 004 35, 973
Places of 2,500 to 10,000	77, 31	1 74, 894 3	61, 412	00, 009			
Rural territory		5 718, 98	0 801,686	891,856	891,079	881, 362	813, 598
Places of 1,000 to 2,500	112,49	0   139,58	0 158,042	107, 172	169, 264	95, 295 147, 997 638, 070	65, 577 123, 378 624, 643
Places under 1,000 Other rural territory	451, 53	1 468, 83	0 537, 647	622, 023	010,011	000,010	
Cumulative summary: Places of 260,000 or more	251, 11	7 251, 11 7 251, 11	7 223, 844	214,006	191, 601	124,096	102, 55
Places of 100,000 or more	350,00	1 350,00	1 305, 828 1 305, 828	289, 939 289, 939	) 248, 549	124,096 194,328 204,654	102, 55 102, 55 168, 72 168, 72 216, 72
Places of 25,000 or more	471, 21	0 471, 21	0 397,824 6 452,730	367, 952 430, 168	347, 644	266, 324 310, 852	216, 72
Places of 10,000 or more Places of 6,000 or more Places of 2,600 or more	609,24	7 606, 53	514, 148	486, 107	400, 200	010,000	}
PERCENT OF TOTAL POPULATION	46.	9 45.	.8 39.1	35, 5	31, 3	26. 1	23.
Urban territory		0 45.	8 39.1		3 31.3	26.1	23.
Places of 2,500 or more Places of 250,000 to 500,000 Places of 100,000 to 250,000	18	9 18.	17. (	15.			
Places of 50,000 to 100,000			.5 6.3			5.9	
Places of 10,000 to 25,000	4	6 4	6 4. 6 4.		5 5.0		
Places of 5,000 to 10,000 Places of 2,500 to 5,000 Other urban territory	0	.0			7 68.7	73.9	76.
Rural territory	53			-1	8 9.0	8.0	6.
Places of 1,000 to 2,500 Places under 1,000 Other rural territory	10		. 3 8. . 5 12. . 4 40.	0 11.	8 12.8	3 12.4	
	1		3.9 3.9 17.	0 15.			4
Cumulative summary: Places of 250,000 or more Places of 50,000 or more Places of 50,000 or more	20	4 26	3.4 23. 3.4 23.	2 21. 2 21.	0 19.	0 16.3	3 15
Places of 25,000 or more	3	5.5 38	5.5 30. 0.1 34.	2 26. 4 31.	2 26.	8 22.	3 20
Places of 10,000 or more Places of 6,000 or more Places of 2,500 or more	4	5.0 4	5, 8 39	1 35.	ð <u>ð</u> 1.	20.	

### Table 4.-POPULATION OF CITIES OF 10,000 OR MORE FROM EARLIEST CENSUS TO 1950

City and consus	Popula-	Increase ccding	over pre- ; census	City and census year	Popula- tion	Increase ceding	over pre- census	City and census year	Popula- tion	Increase ceding	
year	tion	Number	Percent	ycai		Number	Percent	year		Number	Percent
Beatrice: 1950 1940 1930 1920 1010 1000 1900	10, 883 10, 297 9, 664 9, 356 7, 875 13, 836	930 586 633 308 1,481 5,961 11,389	8.5 5.7 6.6 3.3 18.8 -43.1 465.4	Hastings—Con. 1920 1910 1900 1890 1880	11, 647 9, 338 7, 188 13, 584 2, 817	2, 309 2, 150 6, 396 10, 767	24. 7 29. 9 47. 1 382. 2	Norfolk—Con. 1910 1900 1890 North Platte: 1950 1940	6, 025 3, 883 3, 038 15, 433 12, 429	2, 142 845 3, 004 368	55. 2 27. 8 
1880 Fremont: 1950 1940 1980 1920 1910 1910	2,447 14,762 11,862 11,407 9,592 8,718	2, 900 455 1, 815 874 1, 477 494	24. 4 4. 0 18. 9 10. 0 20. 4 7. 3	Kearney: 1950	12, 115 9, 643 8, 575 7, 702 6, 202 5, 634 8, 074 1, 782	$\begin{array}{c} 2,472\\ 1,068\\ 873\\ 1,500\\ 568\\ -2,440\\ 6,292 \end{array}$	25.612.511.324.210.1-30.2353.1	1930 1920 1910 1900 1890 1880	12, 061 10, 466 4, 703 3, 640 3, 055 303	1, 595 5, 673 1, 153 585 2, 692	15.2 118.4 31.7 19.1 741.6
1890 1880 1870 Grand Island: 1950 1940 1930 1920 1910	6,747 3,013 1,195 22,682 19,130 18,041 18,947 10,326	3, 734 1, 818 3, 552 1, 089 4, 094 3, 621 2, 772	123. 9 152. 1 	Lincoln: 1950	98, 884 81, 984 75, 933 54, 948 43, 973 40, 169 55, 154	16, 900 6, 051 20, 985 10, 975 3, 804 14, 985 42, 151	20. 6 8. 0 38. 2 25. 0 9. 5 -27. 2 324. 2	1950	$\begin{array}{c} 251,117\\ 223,844\\ 214,006\\ 191,601\\ 124,096\\ 102,555\\ 140,452\\ 30,518\\ 16,083\\ 1,883\end{array}$	$\begin{array}{c} 27,273\\ 9,838\\ 22,405\\ 67,505\\ 21,541\\ -37,897\\ 109,934\\ 14,435\\ 14,200\\ \end{array}$	12, 24, 011, 754, 421, 027, 0360, 280, 8754, 1
1900	7, 536 2, 963 20, 211 15, 145	18 4, 573 5, 066 345 3, 843	$ \begin{array}{r} 0.2 \\ 154.3 \\$	1880 Norfolk: 1960 1940 1930 1920	11, 335 10, 490 10, 717	845 227 2,083 2,609	8.1-2.124.143.3	Scottsbluff: 1950 1940 1030 1020 1910	12,858 12,057 8,465 6,912	801 3, 592 1, 553 5, 166	6. 6 42. 4 22. 5 295. 9

[Minus sign (-) denotes decrease]

### Table 5.-AREA AND POPULATION OF COUNTIES, URBAN AND RURAL: 1930 TO 1950

[Figures in italics]are shown only for these counties where change in definiton affects urban and rural classification. Minus sign (-) denotes decrease. Percent not shown where base is less than 100]

							15 1055 01									
					Total pop	oulation			Urb	an popul	ation	Ru	ral populat	ion	Percent	urban
County	Map refer- enco	Land area in square	195	0			Percent	increase								
	(see p. 27-2)	miles, 1950	Total	Per square mile	1940	1930	1940 to 1950	1930 to 1940	1950	1940	Percent increase	1950	1940	Percent increase	1950	1940
The State Old urban defini- tion		76, 663	1, 325, 510	17.3	1, 315, 834	1, 377, 963	0.7	-4.5	621, 905 606, 530	511 118	18.0	703,605 718,980	801, 686		46.9 45.8	
Adams Antelope Arthur Banner Blaine	C-13 E-6 E-2	562 853 706 738 711	28, 855 11, 624 803 1, 325 1, 203	51.3 13.6 1.1 1.8 1.7	24, 576 13, 289 1, 045 1, 403 1, 538	26, 275 15, 206 1, 344 1, 676 1, 584	$\begin{array}{r} 17.4 \\ -12.5 \\ -23.2 \\ -5.6 \\ -21.8 \end{array}$	$-6.5 \\ -12.6 \\ -22.2 \\ -16.3 \\ -2.9$	20, 211	15, 145	33, 4	8, 644 11, 624 803 1, 325 1, 203	9, 431 13, 289 1, 045 1, 403 1, 538	$-8.3 \\ -12.5 \\ -23.2 \\ -5.6 \\ -21.8$	70.0	61.
Boone Box Butte Boyd Brown Buffalo	C-3 A-12	683 1,066 538 1,218 952	10, 721 12, 279 4, 911 5, 164 25, 134	$ \begin{array}{c} 15.7\\ 11.5\\ 9.1\\ 4.2\\ 26.4 \end{array} $	12, 127 10, 736 6, 060 5, 962 23, 655	14, 738 11, 861 7, 169 5, 772 24, 338	$ \begin{vmatrix} -11.6 \\ 14.4 \\ -19.0 \\ -13.4 \\ 6.3 \end{vmatrix} $	-17.7-9.5-15.53.3-2.8	7, 891	6, 253 	26. 2 25. 6	10, 721 4, 388 4, 911 5, 164 13, 019	12, 127 4, 483 6, 060 5, 962 14, 012	-11, 6-2, 1-19, 0-13, 4-7, 1	64.3 	58. 40.
Burt 1 Butler Cass Cedar Chase	F-16 G-18 B-15	484 582 554 743 894	11, 536 11, 432 16, 361 13, 843 5, 176	23.8 19.6 29.5 18.6 5.8	12, 546 13, 106 16, 992 15, 126 5, 310	13, 062 14, 410 17, 684 16, 427 5, 484	$ \begin{array}{c} -8.1 \\ -12.8 \\ -3.7 \\ -8.5 \\ -2.5 \end{array} $	$ \begin{array}{r} -4.0 \\ -9.0 \\ -3.9 \\ -7.9 \\ -3.2 \end{array} $	4, 874	4, 268	14. 2	11, 536 11, 432 11, 487 13, 843 5, 176	12, 546 13, 106 12, 724 15, 126 5, 310	$ \begin{array}{r} -8.1 \\ -12.8 \\ -9.7 \\ -8.5 \\ -2.5 \\ \end{array} $	29.8	25.
Cherry Cheyenne Clay Colfax Cuming	- F-3 - H-14 E-16	5, 982 1, 186 570 405 571	8, 397 12, 081 8, 700 10, 010 12, 994	$ \begin{array}{c} 1.4\\ 10.2\\ 15.3\\ 24.7\\ 22.8 \end{array} $	9, 637 9, 505 10, 445 10, 627 13, 562	10, 898 10, 187 13, 571 11, 434 14, 327	$\begin{vmatrix} -12.9\\27.1\\-16.7\\-5.8\\-4.2 \end{vmatrix}$	$\begin{array}{r} -11.6 \\ -6.7 \\ -23.0 \\ -7.1 \\ -5.8 \end{array}$	2, 700 4, 912 2, 883 2, 658	3, 388 2, 808 2, 510	45.0 2.7 5.9	5, 697 7, 169 8, 700 7, 127 10, 336	9, 637 6, 117 10, 445 7, 819 11, 052	-40.9 17.2 -16.7 -8.9 -6.5	82. 2 40, 7 28. 8 20, 5	35. 26. 18.
Custer Dakota Dawes Dawson Deuel	- C-17 A-3	255 1,389 979	19, 170 10, 401 9, 708 19, 393 3, 330	7,5 40,8 7,0 19,8 7,7	22, 591 9, 836 10, 128 17, 890 3, 550	26, 189 9, 505 11, 493 17, 875 3, 992	$ \begin{array}{c c} -15.1 \\ 5.7 \\ -4.1 \\ 8.4 \\ -7.0 \end{array} $	-13.7 3.5 -11.9 0.1 -10.3	3, 396 5, 557 4, 687 10, 955	2, 968 4, 556 4, 262 3, 688	14.4 22.0 10.0 197.0	15, 774 4, 844 5, 021 8, 438 3, 330	19, 623 5, 280 5, 866 14, 202 3, 580	$ \begin{array}{r} -19.6 \\ -8.3 \\ -14.4 \\ -40.6 \\ -7.0 \end{array} $	17.7 53.4 48.3 56.5	13. 46. 42. 20.
Dixon Dodge Douglas Old urban definition	E-17 F-18	529 333	9, 129 26, 265 281, 020	19.0 49.7 843.9	10, 413 23, 799 247, 562	11, 586 25, 273 232, 982	12.3 10.4 13.5	$-10.1 \\ -5.8 \\ 6.3$	14,762 262,271 251,117	11,862	24.4	9, 129 11, 503 18, 749	10, 413 11, 937	12.3 3.6	56. 2 93. 3	49.
Dundy		921	4, 354	4.7	5, 122	5, 610	-15.0	-8,7	AU1,117	223, 844	12.2	29, 903 4, 354	28,718 5,122	26.1 -15.0	89.4	90.

¹ Burt acquired part of Monona County, Iowa, in 1943.

## Table 5.-AREA AND POPULATION OF COUNTIES, URBAN AND RURAL: 1930 TO 1950-Con.

					Total popu	lation			Urba	n popula	ition	Rura	al populat	ion	Percent	urban
County	Map refer- ence	Land area in square	1950			·	Percent	ncrease								
	(see p. 27-2)	miles, 1950	Total	Per square mile	1940	1980	1940 to 1950	1930 to 1940	1950	1940	Percent increase	1950	1940	Percent increase	1950	1940
Fillmore Franklin Frontier Furnas Gago	H-8	577 578 966 722 858	9, 610 7, 096 5, 282 9, 385 28, 052	$16.7 \\ 12.3 \\ 5.5 \\ 13.0 \\ 32.7$	11, 417 7, 740 6, 417 10, 098 29, 588	12, 971 9, 094 8, 114 12, 140 30, 242	-15.8 -8.3 -17.7 -7.1 -5.2	$\begin{array}{r} -12.0 \\ -14.9 \\ -20.9 \\ -16.8 \\ -2.2 \end{array}$		10, 883	8.5	9, 610 7, 096 5, 282 9, 385 16, 239	11, 417 7, 740 6, 417 10, 098 18, 705	$-15.8 \\ -8.3 \\ -17.7 \\ -7.1 \\ 13.2$	42. 1	36.8
Garden Garfield Gosper Grant Greeley	D-4 D-12 H-10 D-6 E-12	$1, 685 \\ 570 \\ 402 \\ 762 \\ 570$	4, 114 2, 912 2, 734 1, 057 5, 575	2.4 5.1 5.9 1.4 9.8	4, 680 3, 444 3, 687 1, 327 6, 845	5, 099 3, 207 4, 287 1, 427 8, 442	$\begin{array}{c} -12.1 \\ -15.4 \\ -25.8 \\ -20.3 \\ -18.6 \end{array}$	$\begin{array}{r} -8.2 \\ 7.4 \\ -14.0 \\ -7.0 \\ -18.9 \end{array}$				4, 114 2, 912 2, 734 1, 057 5, 575	4, 680 3, 444 3, 687 1, 327 6, 845	$\begin{array}{c} -12.1 \\ -15.4 \\ -25.8 \\ -20.3 \\ -18.6 \end{array}$		
Hall Hamilton Harlan Hayes Hitchcock	G-13 G-14 I-11 H-7	540 541 575 711 722	32, 186 8, 778 7, 189 2, 404 5, 867	$59.6 \\ 16.2 \\ 12.5 \\ 3.4 \\ 8.1$	27, 523 9, 982 7, 130 2, 958 6, 404	27, 117 12, 159 8, 957 3, 603 7, 269	$ \begin{array}{c c} 16.9 \\ -12.1 \\ 0.8 \\ -18.7 \\ -8.4 \end{array} $	$ \begin{array}{c} 1, 5 \\ -17, 9 \\ -20. 4 \\ -17, 9 \\ -11. 9 \end{array} $	22, 682			9, 504 8, 778 7, 189 2, 404 5, 867	8, 393 9, 982 7, 130 2, 958 6, 404	13. 2 -12. 1 0. 8 -18. 7 -8. 4		
Holt. Hooker Howard Jofferson Johnson	D-7 F-13 I-16	2, 408 722 506 577 377	14, 859 1, 061 7, 226 13, 623 7, 251	$\begin{array}{r} 6.2 \\ 1.5 \\ 12.8 \\ 23.6 \\ 19.2 \end{array}$	16, 552 1, 253 8, 422 15, 532 8, 662	16, 509 1, 180 10, 020 16, 409 9, 157	$ \begin{vmatrix} -10.2 \\ -15.3 \\ -14.2 \\ -12.3 \\ -16.3 \end{vmatrix} $	$\begin{array}{c} 0.3 \\ 6.2 \\ -15.9 \\ -5.3 \\ -5.4 \end{array}$	3, 027 6, 395	2, 532 6, 304	19.5 1.4	11, 832 1, 061 7, 226 7, 228 7, 251	14, 020 1, 253 8, 422 9, 228 8, 662	$ \begin{array}{c} -15.6 \\ -15.3 \\ -14.2 \\ -21.7 \\ -16.3 \end{array} $	20.4 	15.3 40.6
Kearney Keith Keya Paba Kimball. Knox	F-6 A-10 F-2	512 1, 072 709 953 1, 124	6, 409 7, 449 2, 160 4, 283 14, 820	12.5 6.9 2.8 4.5 13.2	6, 854 8, 333 3, 235 3, 913 16, 478	8, 094 6, 721 3, 203 4, 675 19, 110	$\begin{array}{c c} -6.5 \\ -10.6 \\ -33.2 \\ 9.5 \\ -10.1 \end{array}$	$ \begin{array}{c c} -15.3 \\ 24.0 \\ 1.0 \\ -16.3 \\ -13.8 \end{array} $	3, 456			6, 409 3, 993 2, 160 4, 283 14, 820	6, 854 5, 174 3, 235 3, 913 16, 478	-22.8		
Lancaster Old urban definition Lincoln Logan Loup	F-7 E-8	845 2, 523 570 574	110, 742 27, 380 1, 357 1, 348	$   \begin{array}{r}     141.7 \\     \hline     10.9 \\     2.4 \\     2.3   \end{array} $	100, 585 25, 425 1, 742 1, 777	100, 324 25, 627 2, 014 1, 818	19.0 7.7 22.1 24.1	0.3 -0.8 -13.5 -2.3	102, 226 98, 884 15, 433	81,984 12,429	24.2	17, 516 20, 858 11, 947 1, 357 1, 348	18, 601 12, 996 1, 742 1, 777	-22.1 -24.1	56.4	81.5 48.9
McPherson Madison Morrick Morrill Nanco	- D-16 F-14 D-3	467 1,403	825 24, 338 8, 812 8, 263 6, 512	5.9	$\begin{array}{c} 1,175\\ 24,269\\ 9,354\\ 9,436\\ 7,653\end{array}$	1, 358 26, 037 10, 619 9, 950 8, 718	0.3	$ \begin{array}{c c} -13.5 \\ -6.8 \\ -11.9 \\ -5.2 \\ -12.2 \end{array} $		-		825 13,003 8,812 8,263 6,512	1, 175 13, 779 9, 354 9, 436 7, 653	-5.6 -5.8 -12.4 -14.6	46.6	
Nemaha Nuckolls Otoe ² Pawnee Porkius	T_14	579 617 433	10, 973 9, 609 17, 056 6, 744 4, 809	$16.6 \\ 27.6 \\ 15.6$	12, 781 10, 446 18, 994 8, 514 5, 197	12, 350 12, 629 19, 901 9, 429 5, 839	-10.2	4.6 9.6 10.9	3, 227 6, 872	2, 650 7, 339	21.8	7, 551 6, 382 10, 184 6, 744 4, 809	5, 19	$ \begin{array}{c c} -12.6 \\ -20.3 \\ 7 \\ -7.5 \\ \end{array} $	33. ( 3 40. 1 3	25.4 38.6
Phelps Pierce Platte Polk Red Willow		573 672 5 433	9, 048 9, 405 19, 910 8, 044 12, 977	16.4 29.6 18.6	8, 452 10, 211 20, 191 8, 748 11, 951	9, 261 11, 080 21, 18 10, 091 13, 85	1 - 1.6 2 - 8.6	-7.8	8, 88	7, 63 6, 21	2 16.4 2 23.6	4, 667 9, 405 11, 026 8, 044 5, 299	10, 21 12, 55 8, 74 5, 73	$ \begin{array}{c cccc} 1 & -7. \\ 9 & -12. \\ 8 & -8. \\ 9 & -7. \\ \end{array} $	9 2 44. 7 59.	37.8 52.0
Richardson Rock Saline Sarpy ¹ Old urban definition	I-19 B-1 H-1	1 1,012 6 575	14,040	3 3.0 3 24.4		3, 36 16, 35	66	18.2	3, 69 4, 73 3, 85	2 3, 03 7 8	8 21.5	10, 683 3, 026 10, 354 10, 956 11, 855	3, 97 11, 97 	7 -2313135 99139999999999	9 5 26. 30. 2 24.	20.2
Saunders Scotts Bluff Seward Sheridan Sheriman	F-1 D- G-1 A-	2 720 6 572 4 2,460	33, 93 13, 15 9, 53	9 46.7 5 23.0 9 3.9	33, 917 14, 167 9, 869	28, 64 15, 93 10, 79 9, 12	$\begin{vmatrix} 3 \\ -7 \\ -8 \\ -8 \\ 2 \end{vmatrix} -17.$	$ \begin{array}{c ccccccccccccccccccccccccccccccccccc$	1 16, 70 1 3, 15 9	0   15, 16	1   10.2	17, 239 10, 001 - 9, 530 - 6, 421	18,75 1 11,34 9,80 1 7,70	$ \begin{vmatrix} \overline{6} \\ -8. \\ -11. \\ -9 \\ -3. \\ -3. \\ -17. \end{vmatrix} $	$ \begin{array}{c ccccccccccccccccccccccccccccccccccc$	2 44.7 0 19.9
Sioux Stanton Thayer Thomas Thurston	D-1 I-1 D-	5 431 5 57 -8 710	6, 38 10, 56 1, 20	7   14.8 3   18.8	6,887 12,262 1,553	7,80 2 13,68 3 1,51	0 = 22.	$\begin{array}{c c c} 3 & -11. \\ 9 & -10. \\ 3 & 2. \end{array}$	8   4			3, 124 6, 383 10, 563 1, 200 8, 590 7, 253	$\begin{array}{cccccccccccccccccccccccccccccccccccc$	$\begin{array}{c ccccc} 37 & -7. \\ 52 & -13. \\ 53 & -22. \\ 13 & -16. \end{array}$	3 9  1 2	
Valloy Washington Wayne Webster Wheeler York	C- I- D-	17 38 15 44 13 57 12 57	$\begin{array}{c ccccccccccccccccccccccccccccccccccc$	$\begin{array}{c ccccccccccccccccccccccccccccccccccc$	7 11, 578 9, 880 9, 88, 07 3 2, 170	$egin{array}{c c} 8 & 12,09 \ 0 & 10,59 \ 1 & 10,2 \ 0 & 2,33 \ \end{array}$	$\begin{array}{c ccccccccccccccccccccccccccccccccccc$	$ \begin{array}{c ccccccccccccccccccccccccccccccccccc$	3 3, 8 5 3, 5 0	15 2, 7.	19 32.1	7,69 6,53 7,39 1,52	6 8, 28 4 7, 10 5 8, 0 6 2, 1	$\begin{array}{c ccccccccccccccccccccccccccccccccccc$	2 33. 8 35. 4	5 27.5

Part of Otce acquired by Fremont County, Iowa, in 1943.
 Part of Sarpy acquired by Pottawattamic County, Iowa, in 1943.

### Table 6.-POPULATION OF COUNTIES BY MINOR CIVIL DIVISIONS: 1930 TO 1950

["Unine." designates an unincorporated place. "Precincts" shown here are election precincts. Minor civil division figures for 1940 and 1930 do not necessarily add to county totals. Figures for 1940 and 1930 are not available for unincorporated places or places incorporated since Apr. 1, 1940. Boundary changes between 1940 and 1950 given in footnotes; for changes between 1930 and 1940, see reports of the 16th Census (1940), *Population*, Vol. I, pp. 637-645. Total population of a place located in 2 or more minor civil divisions or counties appears in table 7]

Flowerfield precinct	councies appears in table 7]											
Arr Hore Inc.         Base         Call presides         Biol         Bio	County and minor civil division	1950	1940	1930	County and minor civil division	1950	1940	1930	County and minor civil division	1950	1940	1930
Arr Hore Inc.         Base         Call presides         Biol         Bio	Adams County	28, 855	24, 576	26, 275	Blaine County-Con.				Buffalo County-Con.			
Age attanta (sec)         Barly (sec)	-			I	Edith precinct	83 60	143		Center township	268 723		428
October (arranging)         388         630         487         17.20         17.32         17.32         17.32         17.32         17.32         17.32         17.32         17.32         17.32         17.32         17.32         17.32         17.32         17.32         17.32         17.32         17.32         17.32         17.32         17.32         17.32         17.32         17.32         17.32         17.32         17.32         17.32         17.32         17.32         17.32         17.32         17.32         17.32         17.32         17.32         17.32         17.32         17.32         17.32         17.32         17.32         17.32         17.32         17.32         17.32         17.32         17.32         17.32         17.32         17.32         17.32         17.32         17.32         17.32         17.32         17.32         17.32         17.32         17.32         17.32         17.32         17.32         17.32         17.32         17.32         17.32         17.32         17.32         17.32         17.32         17.32         17.32         17.32         17.32         17.32         17.32         17.32         17.32         17.32         17.32         17.32 <th17.32< th=""> <th17.32< th=""></th17.32<></th17.32<>	Aur village (part)	69	74	88 11	Hawley precinct	101	195	196	()horry ()reek townshin	204	266	338
Balance for value         Apple	Blaine township ¹	503		542 587	Purdum precinct	96	140	127	Divide township	514 388	550 370	672 454
Balance for value         Apple	Holstein village	187	241	254	Boone County	10, 721	12, 127	14,738	Riverdale village (part)	17	4	
Backbas (172)         9.211         1.62         4.63         4.63         4.63         4.63         4.63         4.63         4.63         4.63         4.63         4.63         4.63         4.63         4.63         4.63         4.63         4.63         4.63         4.63         4.63         4.63         4.63         4.63         4.63         4.63         4.63         4.63         4.63         4.63         4.63         4.63         4.63         4.63         4.63         4.63         4.63         4.63         4.63         4.63         4.63         4.63         4.63         4.63         4.63         4.63         4.63         4.63         4.63         4.63         4.63         4.63         4.63         4.63         4.63         4.63         4.63         4.63         4.63         4.63         4.63         4.63         4.63         4.63         4.63         4.63         4.63         4.63         4.63         4.63         4.64         4.64         4.64         4.64         4.64         4.64         4.64         4.64         4.65         4.64         4.65         4.64         4.64         4.65         4.64         4.64         4.64         4.64         4.64         4.64         4.64	Hanover township	2, 614	2,403	2,119 474	Albion city	2,132	2, 268	2,172	Elm Creek village	799	780	780
Jung Lag, Lag, Lag, Lag, Lag, Lag, Lag, Lag	Hastings city 1	20, 211	15,145	15,490	Ashland precinct	366	407	560	Gardner township	286	370	432
Andres ellage         Set         <			1		St. Edward city 4		893	1,030				
Represent formality.         Bell         Bell<	Juniata township	. 365	728 338		Bonanza precinct		492	601	Gibbon township	1,063	836	825
Logue to running.         202         202         Contract and particle in the running of t	Kenesaw township.	. 845	880	1,041	Codar precinct	1,369	1,670	2,134	l (iront township	456	527	629
Logue to running.         202         202         Contract and particle in the running of t	Little Blue township	349	416	101	Dublin precinct	559	631	846	Harrison township	182	102	203
ante Journality         and Jo	Roseland township	200 528	284 626	382 720	Primrose village	154	176	210	Logan township	12,115	9,643	8, 575 817
varent borrentip	Roseland village	154	187	180	Manchester precinct			775	Loup township	462		706
Present miles         51         69         14         Presents miles         66         647         655         647         656         647         656         647         656         647         656         647         656         647         656         647         656         647         656         647         656         647         656         647         656         647         656         647         656         647         656         647         656         647         657         657         657         657         657         657         657         657         657         657         657         657         657         657         657         657         657         657         657         657         657         657         657         657         657         657         657         657         657         657         657         657         657         657         657         657         657         657         657         657         657         657         657         657         657         657         657         657         657         657         657         657         657         657         657         657         657			1		North Branch precinct	379	497	682	Odessa township		609	572
Wands formably. The rotation differ (unit).         247         317         421         Prime Order predmet	Verona township	- 389 - 81	504 99	643	Oakland precinct	1,335 508	1,589 <i>857</i>	1,786	Platte township	219	280	367
April mage (201)         0         5         50         Box Batic Genery.         11, 24         13, 27         19, 736         11, 88         Schnick of eventship.         357         367         367         367         367         367         367         367         367         367         367         367         367         367         367         367         367         367         367         367         367         367         367         367         367         367         367         367         367         367         367         367         367         367         367         367         367         367         367         367         367         367         367         367         367         367         367         367         367         367         367         367         367         367         367         367         367         367         367         367         367         367         367         367         367         367         367         367         367         367         367         367         367         367         367         367         367         367         367         367         367         367         367         367	Wanda township	247		421	Plum Creek precinct	378	454	595	Ravenna city	1,451	1,429	1,559
April mage (201)         0         5         50         Box Batic Genery.         11, 24         13, 27         19, 736         11, 88         Schnick of eventship.         357         367         367         367         367         367         367         367         367         367         367         367         367         367         367         367         367         367         367         367         367         367         367         367         367         367         367         367         367         367         367         367         367         367         367         367         367         367         367         367         367         367         367         367         367         367         367         367         367         367         367         367         367         367         367         367         367         367         367         367         367         367         367         367         367         367         367         367         367         367         367         367         367         367         367         367         367         367         367         367         367         367         367         367	Trumbull village (part)	. 2	7	5	Shell Oreek precinct	385	431	628	Riverdale village (part)	117	117	120
Antales Canity         11, 624         13, 83         15, 85         Bach Governity         13, 81         Schneider township         202         836         410           Bach Governity         507         507         507         507         507         507         507         507         507         507         507         507         507         507         507         507         507         507         507         507         507         507         507         507         507         507         507         507         507         507         507         507         507         507         507         507         507         507         507         507         507         507         507         507         507         507         507         507         507         507         507         507         507         507         507         507         507         507         507         507         507         507         507         507         507         507         507         507         507         507         507         507         507         507         507         507         507         507         507         507         507         507	Zero township				Weitzel precinct	374	408	597	Rusco township			855 255
Balan township					Box Butte County	12, 279	10,736	11,861	Schneider township	302	365	410
Balaio constatup.         Soft and			· []		Alliance precinct 4	7, 891	6, 253	6, 669	Sharon township	347	238 376	422
$ \begin{array}{c ccccccccccccccccccccccccccccccccccc$	Bazile township	- 357			Alliance city	7,891	6,253	6,669		1 437	1 479	1.484
Construct manual         226         246         266         266         266         266         266         266         266         266         266         266         266         266         266         266         266         266         266         266         266         266         266         266         266         266         266         266         266         266         266         266         266         266         266         266         266         266         266         266         266         266         266         266         266         266         266         266         266         266         266         266         266         266         266         266         266         266         266         266         266         266         266         266         266         266         266         266         266         266         266         266         266         266         266         266         266         266         266         266         266         266         266         266         266         266         266         266         266         266         266         266         266         266         266	Burnott township	365	404	465	Boyd precinct *	455	329	364	Shelton village	1,032	983	927
Construct manual         226         246         266         266         266         266         266         266         266         266         266         266         266         266         266         266         266         266         266         266         266         266         266         266         266         266         266         266         266         266         266         266         266         266         266         266         266         266         266         266         266         266         266         266         266         266         266         266         266         266         266         266         266         266         266         266         266         266         266         266         266         266         266         266         266         266         266         266         266         266         266         266         266         266         266         266         266         266         266         266         266         266         266         266         266         266         266         266         266         266         266         266         266         266         266	Clearwater township	722	873	595 849	Heminaford village	1,366	1,234 792	1,632 1.025	Valley township			
	Clearmater village	172	568		Lake precinct 4	625	647	636			12 546	13.062
	Custer township	_ 276	831	371	Liberty precinct	137	146	253				
Demonstip         family         family <thfamily< th=""> <thfamily< th=""> <thfamily< td=""><td>Eden township</td><td>255</td><td></td><td>380 395</td><td>Nonpareil precinct</td><td>448</td><td>473</td><td>558</td><td>Arizona township</td><td></td><td>543</td><td>661</td></thfamily<></thfamily<></thfamily<>	Eden township	255		380 395	Nonpareil precinct	448	473	558	Arizona township		543	661
Hrussier         High precinct         375         450         443         Docatur township         1,883         1,044         1,263         1,044         1,263         1,044         1,263         1,044         1,263         1,044         1,263         1,044         1,263         1,044         1,263         1,044         1,263         1,044         1,263         1,045         1,263         1,045         1,263         1,045         1,263         1,045         1,263         1,045         1,263         1,045         1,263         1,045         1,263         1,045         1,263         1,045         1,263         1,045         1,263         1,045         1,263         1,045         1,263         1,045         1,263         1,045         1,263         1,044         1,025         1,263         1,044         1,025         1,263         1,044         1,025         1,263         1,044         1,025         1,263         1,044         1,025         1,263         1,044         1,025         1,044         1,025         1,263         1,044         1,025         1,044         1,025         1,025         1,044         1,025         1,045         1,044         1,025         1,045         1,044         1,025         1,045         1,04					Running Water precinct	107		186	Oraig township	1,135	1.261	1,390
Line (vrmsin)         299         341         233         Boyd Conty         4,911         6,060         7,165         Decative titiage	Brunswick village	. 260	289	352	Wright precinct	375	450		Decatur township	1,363	1,604	1,785
Cardraf di township       711       886       934         Deckar di lidge.       483       645       645       1,497       1,497       1,495       1,497       1,495       1,497       1,495       1,497       1,495       1,497       1,495       1,497       1,495       1,497       1,495       1,497       1,495       1,497       1,495       1,495       1,495       1,495       1,495       1,495       1,495       1,495       1,495       1,495       1,495       1,495       1,495       1,495       1,495       1,495       1,495       1,495       1,495       1,495       1,495       1,495       1,495       1,495       1,495       1,495       1,495       1,495       1,495       1,495       1,495       1,495       1,495       1,495       1,495       1,495       1,495       1,495       1,495       1,495       1,495       1,495       1,495       1,495       1,495       1,495       1,495       1,495       1,495       1,495       1,495       1,495       1,495       1,495       1,495       1,495       1,495       1,495       1,495       1,495       1,495       1,495       1,495       1,495       1,495       1,495       1,495       1,495       1,495 <td>Frenchtown township</td> <td>-1 228</td> <td>315</td> <td>383</td> <td>Boyd County</td> <td>4,911</td> <td>6,060</td> <td>7,169</td> <td>Decatur village</td> <td>808</td> <td>905</td> <td></td>	Frenchtown township	-1 228	315	383	Boyd County	4,911	6,060	7,169	Decatur village	808	905	
Grant township       350       685       571       Nager village       172       Logan township       775       6698       773         Logan township       1,260       1,375       1,650       1,450       1,450       1,460       1,450       1,460       1,450       1,460       1,450       1,460       1,460       1,450       1,460       1,450       1,460       1,477       1,660       1,779       Logan township       607       607       608       1,460       1,460       1,477       1,460       1,477       1,460       1,477       1,460       1,477       1,460       1,477       1,460       1,477       1,460       1,477       1,460       1,477       1,460       1,778       Carking ettrage       1,690       247	Garfield township	. 761	886	934					Everett township	1,462		1,480
Linear Low Name         Line         Line <thline< th="">         Line         Line</thline<>	Grant township	_ 350		571	Naper village	188	195	176	Logan township	575	669	763
$ \begin{array}{c c c c c c c c c c c c c c c c c c c $	Logan township	- 1.216			Bristow township	279			Oakland city		1,380 441	475
Naligh township       319       373       420       Butte township       1,044       1,205       1,248       Quinnebaugh township       180       227       400         Ond lag township       786       877       1,089       Butte tillage       614       603       664       663       664       663       664       663       664       663       664       663       664       663       664       663       664       663       664       663       664       663       664       663       664       663       664       663       664       663       664       663       804       664       663       804       664       664       663       804       664       664       664       664       664       664       664       664       664       664       664       664       664       664       664       664       664       664       664       664       664       664       664       664       664       664       664       664       664       664       664       664       664       664       664       664       664       664       664       664       664       664       664       664       664 </td <td>Elgin village</td> <td>890</td> <td>859</td> <td>917</td> <td>Bush township</td> <td></td> <td>411</td> <td>584</td> <td>Pershing township</td> <td></td> <td></td> <td>434</td>	Elgin village	890	859	917	Bush township		411	584	Pershing township			434
$ \begin{array}{c c c c c c c c c c c c c c c c c c c $				-	Butte township	1.044	1,205	1,248	Quinnebaugh township 8			
	Oakdale township	- 786	873	1,080	Anoka village	. 60 . 614		107	Silver Creek township	444		647
Interpretend       410       205       637       100       11,422       13,100       14,410         Roya Billage       120       120       120       120       120       120       11,422       13,100       14,410         Sherman township       120       237       310       330       336       407       Morton township       380       444       142       124       144       144       144       144       144       144       144       144       144       144       144       144       144       144       144       144       144       144       144       144       144       144       144       144       144       144       144       144       144       144       144       144       144       144       144       144       144       144       144       144       144       144       144       144       144       144       144       144       144       144       144       144       144       144       144       144       145       144       144       144       144       144       145       144       144       144       144       144       144       144       144 <td>Oakdale village</td> <td>- 50%</td> <td>561</td> <td>663</td> <td></td> <td>-</td> <td>779</td> <td></td> <td>Summit township</td> <td>807</td> <td>882 1 025</td> <td>1,038</td>	Oakdale village	- 50%	561	663		-	779		Summit township	807	882 1 025	1,038
$ \begin{array}{c c c c c c c c c c c c c c c c c c c $	Royal township	410	505	630	Lunch village	140	487	498				
Stanton township.       192       227       810       Grass ellage.       99       28       61       Alexis township.       330       366       402         Verdigris township.       184       285       361       Millon township.       184       183       304       142       Bone Creak township.       402       570       657       657       657       657       657       657       657       657       657       657       657       657       657       657       657       657       657       657       657       657       665       656       657       652       6577       667       657       657       665       657       657       662       657       672       720       22       727       8,357       727       8,357       727       8,357       727       8,357       727       665       657       672       720       Air word burnship.       461       578       662       5777       72       720       Air word burnship.       461       578       665       657       727       720       Air word burnship.       578       443       104       173       130       199       226       0ak Creak township.       778       144	Sherman township	240	235	314	Morton township	. 360		532 614	Butler County			
Value       184       283       283       283       283       283       283       283       283       283       283       283       283       283       283       283       283       283       283       283       283       283       283       283       283       283       283       283       283       283       283       283       283       283       283       283       283       283       283       283       283       283       283       283       283       283       283       283       283       283       283       283       283       283       283       283       283       283       283       283       283       283       283       283       283       283       283       283       283       283       283       283       283       283       283       283       283       283       283       283       283       283       283       283       283       283       283       283       283       283       283       283       283       283       283       283       283       283       283       283       283       283       283       283       283 <td< td=""><td>Stanton township Tilden city (nart)</td><td>- 192</td><td>237</td><td>810 407</td><td>11 Gross village</td><td>i <i>29</i></td><td></td><td>51</td><td>Alexis township</td><td>330</td><td></td><td>452 637</td></td<>	Stanton township Tilden city (nart)	- 192	237	810 407	11 Gross village	i <i>29</i>		51	Alexis township	330		452 637
Arthur county       2603       1,045       1,344       Brown County       5,164       5,962       5,772       David City       5,772       Trankin township       603       616       720         Arthur precinct       93       110       103       Ainsworth eity       2,160       1,833       1,378       Linwood township       578       603         Braden precinct       93       110       103       Ainsworth eity       2,160       1,833       1,378       Linwood township       571       618       720         Bedward precinct       29       46       67       Galamus precinct       70       100       138       0190       228       0ak Creak township       879       1,044       1,067         Lena precinct       84       100       72       720       160       138       01/ve township       879       1,044       1,067         Spotted Horse precinct       69       72       Painteld precinct       70       100       138       01/ve township       872       409       414       444       468         Banner County       1, 325       1, 403       1, 676       Long Frine eity       567       824       937       Bediado precinct       100       1	Verdigris township	. 184	285	363	Spencer township	944	1.142	1,254	1) Octama milane	103	151	148
Arthur county       2603       1,045       1,344       Brown County       5,164       5,962       5,772       David City       5,772       Trankin township       603       616       720         Arthur precinct       93       110       103       Ainsworth eity       2,160       1,833       1,378       Linwood township       578       603         Braden precinct       93       110       103       Ainsworth eity       2,160       1,833       1,378       Linwood township       571       618       720         Bedward precinct       29       46       67       Galamus precinct       70       100       138       0190       228       0ak Creak township       879       1,044       1,067         Lena precinct       84       100       72       720       160       138       01/ve township       879       1,044       1,067         Spotted Horse precinct       69       72       Painteld precinct       70       100       138       01/ve township       872       409       414       444       468         Banner County       1, 325       1, 403       1, 676       Long Frine eity       567       824       937       Bediado precinct       100       1	· · ·		i i		Ware township	- 040	239	853	David City township	2, 321	2,272	2,838
Arthur predinct       343       435       436       436       436       436       436       436       436       436       436       436       436       436       436       436       436       436       436       436       436       436       436       436       436       436       436       436       436       436       436       436       436       436       436       436       436       436       436       436       436       436       436       436       436       436       436       436       436       436       436       436       436       436       436       436       436       436       436       436       436       436       436       436       436       436       436       436       436       436       436       436       436       436       436       436       436       436       436       436       436       436       436       436       436       436       436       436       436       436       436       436       436       436       436       436       436       436       436       436       436       436       436       436       436 <td>Arthur County</td> <td> 803</td> <td>1, 045</td> <td>1, 344</td> <td></td> <td>1</td> <td></td> <td></td> <td>David City</td> <td>2,321</td> <td>2,272</td> <td>2,<i>333</i> 662</td>	Arthur County	803	1, 045	1, 344		1			David City	2,321	2,272	2, <i>333</i> 662
Lend predict       87       120       120       120       120       120       120       120       120       120       120       120       120       120       120       120       120       120       120       120       120       120       120       120       120       120       120       120       120       120       120       120       120       120       120       120       120       120       120       120       120       120       120       120       120       120       120       120       120       120       120       120       120       120       120       120       120       120       120       120       120       120       120       120       120       120       120       120       120       120       120       120       120       120       120       120       120       120       120       120       120       120       120       120       120       120       120       120       120       120       120       120       120       120       120       120       120       120       120       120       120       120       120       120       120		343	435	436				-		1		700
Lend predict       87       120       120       120       120       120       120       120       120       120       120       120       120       120       120       120       120       120       120       120       120       120       120       120       120       120       120       120       120       120       120       120       120       120       120       120       120       120       120       120       120       120       120       120       120       120       120       120       120       120       120       120       120       120       120       120       120       120       120       120       120       120       120       120       120       120       120       120       120       120       120       120       120       120       120       120       120       120       120       120       120       120       120       120       120       120       120       120       120       120       120       120       120       120       120       120       120       120       120       120       120       120       120       120       120	Braden precinct	- 93	110	193	Ainsworth precinct	- 2,150	1,833	1,378	Abie village	. 113	134	100
Lend predict       87       120       120       120       120       120       120       120       120       120       120       120       120       120       120       120       120       120       120       120       120       120       120       120       120       120       120       120       120       120       120       120       120       120       120       120       120       120       120       120       120       120       120       120       120       120       120       120       120       120       120       120       120       120       120       120       120       120       120       120       120       120       120       120       120       120       120       120       120       120       120       120       120       120       120       120       120       120       120       120       120       120       120       120       120       120       120       120       120       120       120       120       120       120       120       120       120       120       120       120       120       120       120       120       120	Fors precinct	- 84	$  104 \\ 46$	173	Buffalo precinct	_ 130	1 199	263	Brainard pillage	879	1,049	1,017
Thune precinct       60       53       100       124       100       100       100       100       100       100       100       100       100       100       100       100       100       100       100       100       100       100       100       100       100       100       100       100       100       100       100       100       100       100       100       100       100       100       100       100       100       100       100       100       100       100       100       100       100       100       100       100       100       100       100       100       100       100       100       100       100       100       100       100       100       100       100       100       100       100       100       100       100       100       100       100       100       100       100       100       100       100       100       100       100       100       100       100       100       100       100       100       100       100       100       100       100       100       100       100       100       100       100       100       100	Lena precinct	- 87	120	125	Chester precinct	- 79	160	138	Olive township	. 372	402	614
Banner County.       1, 325       1, 403       1, 676       Johnstown village.       109       179       229       Read township.       484       669       530         Epworth precinct.       187       142       202       Long Pine city.       567       824       937       Read township.       764       866       1,020         Hull precinct.       133       149       186       Pine precinct.       145       185       170       Reading township.       764       866       1,020         Long Pine precinct.       101       123       119       Reading township.       764       866       1,020       774       866       1,020       774       866       1,020       774       866       1,020       774       866       1,020       774       866       1,020       774       866       1,020       774       866       1,020       774       866       1,020       774       866       1,020       782       866       1,020       782       866       1,020       782       817       913       817       913       817       913       914       914       914       914       914       914       914       914       914       914	Spotted Horse precinct	- 60	98	150	Garfield precinct	_ 207	225	254	Linwood village	. 168	247	236
Banner County				128	Johnstown precinct	- 506	771	809	Plum Creek township	414	444	
Hull precinct       137       134       138       Moon lake precinct       52       81       125       Hising City village       574 $420$ $574$ $420$ $574$ $420$ $574$ $420$ $574$ $420$ $574$ $420$ $574$ $420$ $574$ $420$ $574$ $420$ $574$ $420$ $574$ $420$ $574$ $420$ $574$ $420$ $574$ $420$ $574$ $420$ $574$ $420$ $574$ $420$ $574$ $420$ $574$ $420$ $574$ $420$ $574$ $420$ $574$ $420$ $574$ $420$ $574$ $420$ $574$ $420$ $574$ $420$ $574$ $420$ $574$ $420$ $574$ $420$ $574$ $420$ $574$ $420$ $574$ $420$ $574$ $420$ $574$ $420$ $574$ $420$ $574$ $420$ $574$ $420$ $574$ $420$ $574$ $420$ $574$ $420$ $574$ $420$ $574$ $420$ $574$ $420$ $5$	Banner County	1, 32	5 1,403	1,676					Read township	- 484	669	957
Hull precinct       137       134       138       Moon lake precinct       52       81       125       Hising City village       574 $420$ $574$ $420$ $574$ $420$ $574$ $420$ $574$ $420$ $574$ $420$ $574$ $420$ $574$ $420$ $574$ $420$ $574$ $420$ $574$ $420$ $574$ $420$ $574$ $420$ $574$ $420$ $574$ $420$ $574$ $420$ $574$ $420$ $574$ $420$ $574$ $420$ $574$ $420$ $574$ $420$ $574$ $420$ $574$ $420$ $574$ $420$ $574$ $420$ $574$ $420$ $574$ $420$ $574$ $420$ $574$ $420$ $574$ $420$ $574$ $420$ $574$ $420$ $574$ $420$ $574$ $420$ $574$ $420$ $574$ $420$ $574$ $420$ $574$ $420$ $574$ $420$ $574$ $420$ $574$ $420$ $574$ $420$ $574$ $420$ $5$	Epworth precinct	187	142	202	Long Pine city	567	824	937	Reading township	754	866	1,020
Lona Pine precinct	Hull precinct	. 11	131	188	Pine precinct	- 52	81	125 170	Rising City village	- <b>57</b> 4 624	420	913
Loratino precinct       143       145       182       Valley precinct       87       187       157       Bellwood village       989       434       \$91         Wrights precinct       261       291       361       Wilson precinct       160       171       149       Bellwood village       582       708       802         Biane County       1,203       1,538       1,584       Buffalo County       25,134       23,655       24,338       Skull Creek township       582       708       802         Brewster precinct *       369       326       326       Armada township       380       462       586       Utysses township       308       446       400         Dunning precinct       494       588       526       Beaver township       244       344       463       Union township       528       672       730         Dunning village       254       872       387       8672       730       386       462       586       Union township       528       672       730         Dunning village       254       872       278       160       Gertring village       86       528       672       730	Lone Pine precinct	107		168	Pine Glen precinct	. 130	195	216	Dwight village	. 218	294	525 919
Wrights precinct       261       291       361       Wilson precinct       160       171       149       Skull Creek township       582       708       802         Blaine County       1, 203       1, 538       1, 584       Buffale County       25, 134       23, 655       24, 338       Bruno village       155       189       802         Brewster precinct *       369       326       337       Armada township       380       462       586       Summit township       765       876       404       400         Dunning precinct       494       588       526       Beaver township       244       344       463       Union township       528       672       730         Dunning village       25, 872       21, 87       244       344       463       Union township       528       672       730	Loraine precinct		3 145	182	Valley precinct	- 87	137	157	Bellwood village	- 702	484	
Blaine County         1, 203         1, 538         1, 538         1, 538         Buffalo County         25, 134         23, 655         24, 338         Bruno village         155         189         400           Brewster precinct 3         369         326         337         Armada township         380         462         586         Summit township         755         876         1,005           Brewster precinct 3         69				1	-		171	149		1	708	802
Brewster precinct 3 360326387Armada townshipBrewster precinct 3 697558761,005Dunning precinct494588526Beaver township179205263Ulysses village371429402Dunning village88526Beaver township244344463Union trimon pillage526672730Dunning village8121186				1, 584	Buffale County	- 25, 134	23,655	24, 338	Bruno village	_ 155	189	490
Dumning precinct     494     588     526     Beaver township     179     200     263     Unsees vittage       Dumning vittage     44     468     526     872     219     Beaver township     524     344     463     Union township       Dunning vittage     254     372     219     Beaver township     244     344     463     Union township     525     672     730       JADAUS     Pole vitage     35     78     104     Garrison vitage     88     184     186	Brewster precinct 3	36	326	337			462	586	Ulysses township	- 755	876	1,005
J ADAMS - Parts of Hestings airy approach to Bains and Bains and American State and American State and Sta	Dunning precinct	49	1 588	526	Beaver township	- 244	344	463	Union township	528	672	730
	Dunning milage	25,	f' <i>272</i>	· 218	11 Poole milage	33	78	104	II Garrison village	_ ¹ 88	124	1 128

### Table 6 .-- POPULATION OF COUNTIES BY MINOR CIVIL DIVISIONS: 1930 TO 1950-Con.

		1	1		1	1		1	1	1	
County and minor civil division	1950	1940	1930	County and minor civil division	1950	1940	1930	County and minor civil division	1950	1940	1930
Cass County	16, 361	16, 992	17, 684	Cherry County	8, 397	9, 637	10, 898	Clay County—Con. Inland township	116	400	536
Avoca precinct	446 143 545	552 152	592 167	Barley precinct Buffalo Lake precinct	92 82	121 74	175 111	Inland township Leicester township Trumbull village (part)	355 148 339	371 119	563 176
Center precinct. East Rock Bluffs precinct	545 232	620 328	687	Calf Creek precinct	62 138	106 112	152 114	Lewis township Saronville village (part) Logan township	55	426 81	577 97
Eight Mile Grove precinct	550 647	541 669	647 823	Cody precincline	461 296	586 375	682	Logan township	432 178	526 193	727 \$50
Murdock village	225 495	199	647 823 <i>253</i> 647	Cody village Crookston precinct	349 168	494 262	408	Ong village Lone Tree township ¹³	159 175	320 342	426
Greenwood precinct Alvo village (part)	153	555 177	140	Crookston village Eli precinct Elsmere precinct	176	253 139	373 318 119	Lynn township Marshall township	186	233	458 382
Liberty precinct	736	896	941					School Creek township	361 250	441 295	511 418
Union village Louisville precinct	277 1,302	$\begin{array}{c} 864\\ 1,347 \end{array}$	<i>316</i> 1, 422	Enlow precinct Evergreen precinct	94 103	98 129	112 95	Sheridan township Spring Ranch township	262	356	491
Louisville village	380	<i>977</i> 489	969 568	Fern precinct	25 367	35 417	70 531	Sutton city Sutton township	242	1, 403 442	1, 540 530
Nehawka precinct Nehawka village	1 272	687 353	676 <i>29</i> 8	German precinct	189 84	178 130	<i>232</i> 186	Saronville village (part)	52	45	51
Plattsmouth city 9 Plattsmouth precinct 9	4,874	4, 268 839	3, 793 843	Gillaspie precinct	77 137	80     150	$\frac{112}{163}$	Colfax County	10,010	10,627	11, 434
Salt Creek precinct		668	830	Irwin precinct	189 31	$234 \\ 57$	289 96	Adams precinct Clarkson village	1,308 764	1, 347 <i>829</i>	1,539 918
Greenwood village	. 364	350 473	<i>404</i> 549	Kennedy precinct	105	95	164	Colfax precinct	288 359	293 445	344 530
South Bend village	. 100	100 871	<i>00</i> 994	Kowanee precinct	108	137 146	164 198	Lincoln precinct	1, 347 784	1, 528 861	1,680 <i>95\$</i>
Stove Creek precinct	- 445	456	515 856	King precinct Lackey precinct Lavaca precinct	73 58 92	79	118 198	Howells village Maple Creek precinct Midland precinct	424 473	479 459	501 519
Tipton precinct. Alvo village (part)	_ 37	764 58	23	Loup precinct	324	135 327 522	343 634	Richland precinct	485 141	536 <i>160</i>	559 174
Eagle village Weeping Water city	- 255 - 1,070	289 1,139	<i>309</i> 1,029	Merriman milade	431 260 32	321 45	362 44			324	383 138
Weeping Water precinct	524	569	671	Middle Prong precinct Military precinct		98	161	Rogers village	115 2, 883	324 121 2, 808	158 2, 588 373
Avoca village (part)	- 711	45	55	Mother Lake precinct	147 124	167 272	214 256	Schuyler precinct	336 354	356 436	485
Murray village		209		Nenzel precinct Nenzel village Pleasant Hill precinct		125	76	Stanton precinct	1,027 551	1,120	1,354 692
Cedar County		-	16, 427	Reeves precinct	.  91	145	128 249 112	Rogers precinct	444	575 496	579
Precinct 1 Sl. Helena village	- 528 77 - 355	598	595 83	River precinct	61	69 101	120	Cuming County	12,994	13, 562	14, 327
Precinct 2 Precinct 3	- 355 - 470	1 507	429 583	Schlagel precinct	95 184	106 269	92 296	Bancroft township	1,053 596	1,119 <i>599</i>	1, 237 660
Precinct 4 ¹⁰ Precinct 5	- 506	515 984	588	Steen precinct	. 38	80	153	Beemer township	999 613	1,093 585	1,103
Wynot village Precinct 6		515 984 <i>416</i> 228	348 311	Table precinct           Valentine city           Valentine precinct	115 2,700	168 2, 188	221 1,672	Bismarck township	475 469	492 488	568 563
Precinct 7	435	501	636 112	Valentine precinct	_1 70	261 115	241 125	Cleveland township	471	485	584 640
Precinct 8			535	Wilson precinct	- 41 - 570		147 732 293	I Eleborn fownship	589	605 628 552	701 633
Precinct 9	- 422	439	477	Wood Lake village	- 200				556		565
Precinct 9A Fordyce village (part) ¹⁰ Precinct 10.	165	202	282 192 453 550	Cheyenne County		_		Lincoln township	. 429	455 565 578	645
EIUUIIUU 11		462	550 568	Bronson precinct	- 1,664 - 1,332				565	575 602	624
Precinct 12. Precinct 13. Precinct 14.		491	579	Bunker Hill precinct	- 181	233	250	St. Charles township	432	475	494
				Oolton precinct	328	425	524	West Point city ¹⁴	2,658	2,510	2,225
Precinct 15.	1,033	3   1,104	1,131	Eagle precinct	- 185	620	281 731	Wisner township	478	480	473
Coleridge village Precinct 17	424	1 451	52	Gurley village	219	1		Custer County		22, 591	
Precinct 18 Magnet village	[ 110	5 152		s li Tuntemen precinct	103	155	17	Algernon township Mason City village	889	1,146	1,415
Precinct 10 Precinct 20	58	7 678	71	I Lodgepole precinct	.   1,020		1,04	a li Amelow townshin	1,075	1.220	1,323
Belden village			1 '	L orongo precinct	189	2 255	27	Arnold township	1,459	1,546	1, 676 <i>899</i>
Precinct 21 Laurel village	94	4 1,33	(  86	Informet precinct     Pleasant View precinct     Pleasant View precinct     Pleasant View precinct	100		16	4    Berwyn townsnip	_ 564	764	965 196
Hartington city Randolph city	1,00	0 1,688 9 1,09	1,14	5 Potter vulage	4%	1		Broken Bow city	3, 396	2,968	3 2,715
Chase County	5, 17	6 5, 31	5,48	4 Sidney city ¹² 2 Sidney precinct ¹³ 2 Trognitz precinct 4 Union Valley precinct 2 Dalton village	4, 91	3 1 148	3 3,30 3 52				679
Bussell precinct	23	8 26		2 Trognitz precinct	18	2 714	$5 23 \\ 4 82$		475	648	5 730 8 <i>450</i>
Oanby precinct	39	7 45	8 47			7 35	8 40	Corner township	110	25	346
Chase precinct Enterprise precinct	16	8 24	7 27	2 Clay County		_		-    Delight township		1.27	7 1,433 8 855
Imperial precinct Imperial city 11 Jamestown precinct	1,78 1,56	3 1,19	5   94	6 Clay Center City "	82	4 71 8 1,00	2   1, 3	Callaway village	74 37 12	51	6 664 7 213
				Eagar cuy		4 70 8 34	2 4	7    East Custer township		50	2 596
Lamar precinct	ê	2 29 1 12	0 12	2 Fairfield township	91 11	9 1,10 5 18	0 1,3	6    Elk Creek township	- 45	2 58 7 36	6 470
Logan precinct		2 12 57 25	8 20	6 Fairfield city				a the second second	1 28	0 39 0 18	2 477
Pearl precinct	80			0    Glenville township	42	1 28	5 7 5 5	8    Kilfoil township		$\begin{array}{c ccccccccccccccccccccccccccccccccccc$	2 1,322
Valley precinct	1,12	23   1,06	1 1,18	Glenville village Glenville village Harvard township Harvard city	1.07	6   1,10	6 1,4	17    Merna village	40	5 1 50	2 677
Wanneta nillane		77	U' 78 d to Pieti	smouth precinct in 1942, 1945, and		•	-tibed r	a population in 1950.			

CASS.—Parts of Plattsmouth city annexed to Plattsmouth precinct in 1942, 1945, and 1948.
CASS.—Parts of Plattsmouth city annexed to Plattsmouth precinct in 1942, 1945, and 1948.
CEDAR.—Fordyce village returned in 1940 in precinct 9A only. That part of Fordyce village in precinct 4 had no population in 1950.
CHEYENNE.—Part of Sidney precinct annexed to Sidney city in 1950.
CLAY.—Part of Lone Tree township annexed to Clay Center city in 1941.
CLAY.—Parts of Sherman township annexed to West Point city since 1940.
CUSTER.—Corner township organized from part of Sargent township in 1940.

### NEBRASKA

### Table 6.-POPULATION OF COUNTIES BY MINOR CIVIL DIVISIONS: 1930 TO 1950-Con.

County and minor civil division	1950	1940	1930	County and minor civil division	1950	1940	1930	County and minor civil division	1950	1940	1930
Custer County-Con.	0.50			Dixon County	9, 129	10, 413	11, 586	Dundy County	4, 354	5, 122	5, 610
Loup township. Milburn township. Ryno township. Bargent township ¹⁵ Sargent village. Spring Creek township. Triumph township. Victoria township. Ansetmo village	352 183 305 228 1,154 818 127 257 873 <i>\$16</i>	613 281 442 308 1,444 847 163 326 1,078 588	$780 \\ 315 \\ 516 \\ 383 \\ 1, 644 \\ 884 \\ 223 \\ 422 \\ 1, 238 \\ 478 \\ 478 $	Clark township Concord township Dizon village Daily township Emerson township Ermerson village (part) Galena township Martinsburg village	877 752 194 159 356 834 475 584 79	458 904 <i>242</i> 226 404 922 540 624 105	484 1, 054 <i>257</i> <i>222</i> 521 993 563 684 <i>93</i>	Allston township Benkelman township Calvert township Haigler township Haigler village. Harrison township Hoover township Indian Creek township Lutz township.	151 1,824 1,612 149 694 598 83 106 83 145	193 1,852 1,448 222 911 507 107 105 87	244 1,598 1,154 237 1,040 535 130 152 131
Wayne township West Union township Westerville township Wood River township Oconto village	279 225 503 793 <i>25</i> 8	369 260 655 991 <i>260</i>	427 369 851 1,112 <i>243</i>	Macketl village Mocketl village Logan township Newcastle township ¹⁰ Newcastle village	528 84 439 736 <i>426</i>	692 138 505 819 447	825 1 <i>31</i> 556 962 446	Matz township Muddy township Ough township Parks township Thayer township	145 96 134 276 57	183 462 88 180 349 76	270 519 131 204 357 125
Dakota County		9, 836	9,505	Otter Creek township Waterbury village	449 141	535 164	631 204 645	Union township Twp. 3 North, R. 36 West	158 81	76 172 135	$125 \\ 278 \\ 182$
Covington precinct ¹⁶ Dakota precinct ¹⁶ Dakota City village Emerson precinct ¹⁶	666 1,180 <i>622</i> 611	514 936 477 704	459 858 <i>417</i> 776 202	Ponca township ¹⁶ Ponca city township Ponca city Silver Creek township	402 893 <i>893</i> 477	640 1,003 <i>1,003</i> 540	645 920 <i>920</i> 612	Fillmore County	9, 610 355	11, 417	12,971
Emerson village (part) Hubbard precinct ¹⁶ Hubbard village Omadi precinct ¹⁶ Homer village Flgeon Creek precinct	185 445 145 938 938 <i>\$46</i> 283	221 663 188 1,087 477 312	202 748 180 1,169 452 401	Spring Bank township Allen village Wakefield township Wakefield city (part)	852 <i>\$74</i> 1, 410 <i>939</i>	1,003 <i>404</i> 1,364 <i>879</i>	1, 141 489 1, 558 1, 016	Beine France township. Strang village. Bennett township. Bryant township. Shickley village. Chelsea township. Geneva city (part) ²² . Exeter township. Exeter village.	100 270 582 316 318 \$7	110 375 705 <i>342</i> 351	629 153 452 899 589 434
St. Johns precinct ¹⁶ Jackson village	454 200	716 226	703 242	Dodge County Cotterell township	26, 265	23,799	25, 273	Exeter township	$1,103 \\ 747$	1, 289 841	1, 450 <i>941</i>
South Stoux City Summit precinct Dawes County	5, 557 267 9, 708	4, 556 348 10, 128	3, 927 464 11, 493	Curving township Elkhorn township Everett township Fremont city ¹⁰ Hooper township	458 872 411 14, 762 1, 441	502 387 442 11,862 1,436	602 510 476 11, 407 1, 713	Fairmont township	1,065 729 593 253 2,059	1, 211 810 729 826 560	1, 238 749 803 <i>804</i> 618
Antelope precinet Chadron city ¹⁷ Craig precinet Crawford city Crawford precinet	$301 \\ 4,687 \\ 162 \\ 1,824 \\ 624$	842 4, 262 204 1, 845 817	483 4,600 236 1,703 1,305	Hooper village Winslow village Logan township Uehling village	859 138 706 250	802 130 729 253	985 156 892 297	Geneva township ²² Geneva township ²² Geneva city (part) ²² Glengary township Milligan village Grafton twillage	2,039 1,648 680 567 426 159	1,888 783 592 654 240	1,062 915 418 788 284
East Chadron precinct Evergreen precinct Leonard precinct Marsland village Orange precinct	375 215 275 84 157	454 283 354 <i>123</i> 205	387 389 <i>175</i> 249	Maple township Nickerson township Nickerson village North Bend city Pabble township	458 540 140 906 772	424 642 <i>159</i> 1,003 862	550 736 <i>183</i> 1, 108 971	Hamilton township Liberty township Madison township ²² Geneva city (part) ²² Momence township	317 382 635 <i>\$56</i>	422 423 422	504 522 520
Table precinct Wayside precinct West Chadron precinct " Whitney precinct	$155 \\ 53 \\ 415 \\ 465 \\ 105 \\ 105 \\ 105 \\ 105 \\ 105 \\ 105 \\ 105 \\ 105 \\ 105 \\ 105 \\ 105 \\ 105 \\ 105 \\ 105 \\ 105 \\ 105 \\ 105 \\ 105 \\ 105 \\ 105 \\ 105 \\ 105 \\ 105 \\ 105 \\ 105 \\ 105 \\ 105 \\ 105 \\ 105 \\ 105 \\ 105 \\ 105 \\ 105 \\ 105 \\ 105 \\ 105 \\ 105 \\ 105 \\ 105 \\ 105 \\ 105 \\ 105 \\ 105 \\ 105 \\ 105 \\ 105 \\ 105 \\ 105 \\ 105 \\ 105 \\ 105 \\ 105 \\ 105 \\ 105 \\ 105 \\ 105 \\ 105 \\ 105 \\ 105 \\ 105 \\ 105 \\ 105 \\ 105 \\ 105 \\ 105 \\ 105 \\ 105 \\ 105 \\ 105 \\ 105 \\ 105 \\ 105 \\ 105 \\ 105 \\ 105 \\ 105 \\ 105 \\ 105 \\ 105 \\ 105 \\ 105 \\ 105 \\ 105 \\ 105 \\ 105 \\ 105 \\ 105 \\ 105 \\ 105 \\ 105 \\ 105 \\ 105 \\ 105 \\ 105 \\ 105 \\ 105 \\ 105 \\ 105 \\ 105 \\ 105 \\ 105 \\ 105 \\ 105 \\ 105 \\ 105 \\ 105 \\ 105 \\ 105 \\ 105 \\ 105 \\ 105 \\ 105 \\ 105 \\ 105 \\ 105 \\ 105 \\ 105 \\ 105 \\ 105 \\ 105 \\ 105 \\ 105 \\ 105 \\ 105 \\ 105 \\ 105 \\ 105 \\ 105 \\ 105 \\ 105 \\ 105 \\ 105 \\ 105 \\ 105 \\ 105 \\ 105 \\ 105 \\ 105 \\ 105 \\ 105 \\ 105 \\ 105 \\ 105 \\ 105 \\ 105 \\ 105 \\ 105 \\ 105 \\ 105 \\ 105 \\ 105 \\ 105 \\ 105 \\ 105 \\ 105 \\ 105 \\ 105 \\ 105 \\ 105 \\ 105 \\ 105 \\ 105 \\ 105 \\ 105 \\ 105 \\ 105 \\ 105 \\ 105 \\ 105 \\ 105 \\ 105 \\ 105 \\ 105 \\ 105 \\ 105 \\ 105 \\ 105 \\ 105 \\ 105 \\ 105 \\ 105 \\ 105 \\ 105 \\ 105 \\ 105 \\ 105 \\ 105 \\ 105 \\ 105 \\ 105 \\ 105 \\ 105 \\ 105 \\ 105 \\ 105 \\ 105 \\ 105 \\ 105 \\ 105 \\ 105 \\ 105 \\ 105 \\ 105 \\ 105 \\ 105 \\ 105 \\ 105 \\ 105 \\ 105 \\ 105 \\ 105 \\ 105 \\ 105 \\ 105 \\ 105 \\ 105 \\ 105 \\ 105 \\ 105 \\ 105 \\ 105 \\ 105 \\ 105 \\ 105 \\ 105 \\ 105 \\ 105 \\ 105 \\ 105 \\ 105 \\ 105 \\ 105 \\ 105 \\ 105 \\ 105 \\ 105 \\ 105 \\ 105 \\ 105 \\ 105 \\ 105 \\ 105 \\ 105 \\ 105 \\ 105 \\ 105 \\ 105 \\ 105 \\ 105 \\ 105 \\ 105 \\ 105 \\ 105 \\ 105 \\ 105 \\ 105 \\ 105 \\ 105 \\ 105 \\ 105 \\ 105 \\ 105 \\ 105 \\ 105 \\ 105 \\ 105 \\ 105 \\ 105 \\ 105 \\ 105 \\ 105 \\ 105 \\ 105 \\ 105 \\ 105 \\ 105 \\ 105 \\ 105 \\ 105 \\ 105 \\ 105 \\ 105 \\ 105 \\ 105 \\ 105 \\ 105 \\ 105 \\ 105 \\ 105 \\ 105 \\ 105 \\ 105 \\ 105 \\ 105 \\ 105 \\ 105 \\ 105 \\ 105 \\ 105 \\ 105 \\ 105 \\ 105 \\ 105 \\ 105 \\ 105 \\ 105 \\ 105 \\ 105 \\ 105 \\ 105 \\ 105 \\ 105 \\ 105 \\ 105 \\ 105 \\ 105 \\ 105 \\ 105 \\ 105 \\ 105 \\ 105 \\ 105 \\ 105 \\ 105 \\ 105 \\ 105 \\ 105 \\ 105 \\ 105 \\ 105 \\ 105 \\ 105 \\ 105 \\ 105 \\ 105 \\ 105 \\ 105 \\$	205 98 514 545	251 158 611	Pebble township. Snyder village (parl) Platte township ⁵⁰ . Pleasant Valley township Ridgeley township. Scribner etty	<i>son</i>	548 510 502 548 510	8/1 8/8 1, 199 677 586 1, 066	Momence township Stanton township West Blue township Franklin County	291 266 268 7,096	386 406 344 7,740	494 473 435 9,091
Whitney village Dawson County	<i>132</i> 19, 393	154 17,890	177 17,875	Scribner city Union township	445	515	578	Antelope township	483 251	602 <i>\$17</i>	768
Antelope precinct Blaine precinct Buffalo precinct Coyote precinct Darr nillage Cozad eity Cozad nechet	256 262 122 667 <i>39</i> 2,910 402	250 295 183 732 18 2, 156 361	$\begin{array}{c c} 262\\ 344\\ 217\\ 725\\ 46\\ 1,813\\ 207 \end{array}$	Webster township Dodge village Snyder village (parl) Douglas County Ashland precinct ²¹ Beechwood precinct ²¹	2,763 945	1,253 656 82 247,562	1, 465 <i>693</i> <i>110</i> <u>232, 982</u>	Upland village	186 487 287 155 190 1,602 172	228 612 <i>\$40</i> 197 238 1,272 221	314 740 411 303 330 1, 103 305
Fairview precinct Farnam precinct Farnam village German precinct Gillan precinct	237 450 <i>323</i> 296	265 524 <i>346</i> 352 577	285 624 <i>\$94</i> 367	Beechwood precinct ²¹ . Benson precinct ²¹ . Boys Town precinct ²¹ . <i>Boys Town village</i> . Chicago precinct. <i>Elkhorn village</i>	1,898 1,190 <i>975</i> 1,095 <i>476</i>	3,775 254 1,102 429	1, 732 1, 121 <i>411</i>	Grant township Riverton village (part) Lincoln township	361 <i>151</i> 208 192	458 188 344 232	513 161 430 209 381
Gothenburg city ¹⁸ Gothenburg precinct ¹⁸ Grant precinct Hillside precinct	2,977 150 757	2, 330 164 858 177 169	909 201 186	Dundee precinct ²¹ Elkhorn precinct Florence precinct Jefferson precinct Bennington village.	2,075 473 1,145 764 <i>815</i>	1, 094 563 983 841 <i>326</i>	1, 417 588 891 975 <i>375</i>	Macon township Marion township North Franklin township Campbell village Oak Grove township Bloomington village (parl)	342 234 615 <i>419</i> 176 <i>6</i>	381 303 743 478 260 21	388 970 565 314 20
Landa precinct Kennebec precinct ¹⁶ <i>Eddyville village</i> Lexington city Lexington precinct	394 188 5,068 560 161	513 237 3, 688 827 198	617 224 2,962 770 291	Bennington village Loveland precinct ²¹ McArdle precinct ²¹ McHugh precinct ²¹ Benson-West Dodge Acres (uninc.) (part)	1,866 629 2,111 1,103	2, 206	1, 566	Salem township. Hidreth village. Turkey Creek township. Naponee village. Washington township.	657 <i>374</i> 622 <i>391</i> 354	683 <i>561</i> 551 272 415	801 400 043 25£ 442
Logan precinct	292 978	357	500	May precinct ²¹ Millard precinct	2, 143 869	730	863 <i>\$21</i>	Riverton village (part)	197	202	177
Overton village Platte precinct Ringgold precinct Willow Island precinct Wood River precinct	289 542 680	491 205 320 586 801	600 273 396 600 988	Millard village Moorhead precinct ²¹ Benson-West Dodge Acres (uninc.) (part) Omeha city 21	<i>891</i> 926 <i>789</i> 251, 117	815  223,844		Frontier County Allen precinct Clearwater precinct	5,282 126 132 964	6, 417 152 157 952	8,114 191 189 060
Sumner village	267	296	297	Pershing precinct ²¹ Ralston precinct ²¹	2, 344 2, 839 2, 800	223, 844	214,006	Curtis city	177 103	193 125	931
Deuel County Big Springs precinct Big Springs village Chappell precinct	1,109	3,580 1,347 569 1,680	3,992 1,441 <i>595</i> 1,760	Ralston village Union precinct Valley precinct ²¹	946 1,838	1,126 1,600	1,062 1,729	Garting precinct Fairview precinct Eustis village Garfield precinct	591 <i>413</i> 87	691 <i>459</i> 143 139	200 703 497 220 218
Chappell village Swan precinct	1 1.297	1,080 1,093 553	1.061	Valley city ²¹ Waterloo precinct. Waterloo village	1,118 1,044 382	1,127 <i>381</i>	1,062 <i>489</i>	Grant precinct Harrison precinct Horrell precinct	110 163 151	168 143	218 250 225

¹⁵ CUSTER.—For footnote, see preceding page.
 ¹⁵ DAKOTA.—Parts of St. Johns precinct annexed to Covington and Dakota precincts in 1946. Parts of Hubbard precinct annexed to Dakota, Emerson, and Omadi precincts

¹⁰ O OSTER.— Parts of St. Johns precinct annexed to Covington and Dakous precinces in control of the parts of Mest Ohadron precinct annexed to Chadron eity in 1940.
¹¹ DAWSON.—Parts of West Ohadron precinct annexed to Chadron eity in 1940.
¹² DAWSON.—Part of Newcastle township annexed to Cotinenburg precinct in 1940 and 1941.
¹⁴ DINORE.—Parts of Platte township annexed to Premont eity in 1945 and 1946.
¹⁵ DORGE.—Parts of Platte township annexed to Premont eity in 1945 and 1946.
¹⁶ DORGE.—Parts of Platte township annexed to Fermont eity in 1945 and 1946.
¹⁷ DORGE.—Ashland, May, and Ralston (including Ralston village) precincts organized from Douglas precinct since 1940. Beechwood and Pershing precinct sluce precinct state of the Ralston form part of Bast Omaha precinct, including Roys Town village, taken to form Boys Town precinct in 1946. Parts of Dundee precinct sluce 1940. Loveland precinct organized from parts of McArdle precinct, including Boys Town village, taken to form Boys Town precinct in 1945, and 1947. Under and East Omaha precinct is including Precinct since 1940. Parts of Onglas precinct in 1941 and 1946. Omaha eity annexed in 1940. Loveland precinct organized from parts of McArdle precinct is including and the form and the state of the and parts of McArdle precinct in 1941 and 1946. Omaha eity annexed parts of Dundee and East Omaha precinct in 1941 and parts of Benson precinct returned as Platte Valley precinct in 1940. Valley city returned in 1940 art of McArdle precinct in 1940. Valley city returned in 1940.
²⁰ FILLMORE.—Geneva city returned as independent in 1940. Part of Madison township annexed to Geneva city in 1949.

# Table 6 .-- POPULATION OF COUNTIES BY MINOR CIVIL DIVISIONS: 1930 TO 1950-Con.

County and minor civil division	1950	1940	1930	County and minor civil division	1050	10/0	1000				
Frontier County-Con.				Garden County	1950	1940	1930	County and minor civil division	1950	1940 	1930
Knowles precinct Labri precinct Maywood village	622	190 674	282 881	Alkali precinct 25	4, 114	4,680	5,099 73	Hamilton County	8,778	9, 982	12, 159
Laws precinct. Lincoln precinct. Logan precinct. Moorefield precinct.	409 80 88	426	525 108	Alkali precinct ²⁵ Blue Creek precinct ²⁵ Lewellen village Kincald precinct	1,062 510	1, 241 532	1, 251 <i>419</i>	Beaver precinct	446 341	453 428	602 543
Logan precinct	100 208	151 198 203	163 263	Kincaid precinct	79 398	58	98 712	Hordville village	$456 \\ 116 \\ 2,455$	600 180	663 175
Moorefield village Muddy precinct North Star precinct	58 196	203	428	Lisco precinct. Lost Creak precinct ²³ Oshkosh village ²⁶ Park precinct.	1, 803 <i>1, 1£4</i> 101	620 1, 748 <i>910</i>	1,876 848 182	Burf precinct. Hordville village. City precinct. Autora city. Deep Weil precinct. Farmers Valley precinct	2,455 2,455 287	2, 419 2, 419 329	2, 715 2, 715 534
	117	162	341 204	Piercer precinct	ſ	192	} }		380 370	460 478	567
Orafino precinct Osborn precinct Plum Creek precinct	173 89	222 96	$272 \\ 100$	Pioneer precinct	67 241	58 256 257 114	58 308	Hamilton precinct	311	367	527 475
		139	196 201	Valley precinct	211 72	257 114	293 145	Monroe precinct	359 410	419 588	556 701
Shoridan precinct. Sherman precinct. Stockville precinct. Stockville village.	116 90	170 169	185 206	Garfield County	2, 912	3, 444	3, 207	Stockham village Otis precinct Phillips precinct Bhillips precinct	82 410	$\begin{array}{c} 197 \\ 458 \end{array}$	211 568
Slockville precinet Slockville village	302 181 87	882 238 128	$417 \\ 186$	Bryan precinct Burwell city 28	53 1, 413	141 1,412	156 1,156		381 <i>190</i> 240	457 205	531 <i>221</i> 434
Weavor precinct Zimmer precinct	87 96	128 109	183 105	Burwell city ²⁰ Dry Cedar precinct Erina precinct	183 94	276	292 141	Scovill precinct South Platto precinct	655 240 818	302 766 <i>245</i>	434 961 <i>318</i>
Furnas County	9, 385	10, 098	12, 140	Kinkaid precinct	109 72	117	102 89	Union presinct	590	240 673	373 816
Arapahoe precinct	1 1 226	1,362 1,002	1,466	Rockford procinct	238 374	326 452	340 418	1 1TILLINET DILLINE	284 687	825 785	355 966
Beaver City city	913 211	1,015	1, 024 383	Roosevelt precinct Willow Springs precinct	49 327	64 428	76 437	Valley precinct Hampton village	289	310	36 <b>9</b>
Holbrook pillage	398	788	880 <i>488</i>	Gosper County	2, 734	3, 687	4, 287	Harlan County	7, 189	7,130	8,957
Cambridge precinct	1,609 1,352	1,449	1,656 1,203	Bothel precinct	140	236	270	Albany township	135 1, 768	183 1,272	$270 \\ 1,235$
Edison precinct. Edison village	504 302	509 321	717 329	Brace precinct East Muddy precinct	138 151	187 226	245 290	Alma township Antelope township Ragan village (part)	225 285	297 383	337 530
Euroka precinct	163	192	269	East Muddy precinct. East Muddy precinct. Elwood precinct ²⁷ Elwood willage ²⁷ Harrison precinct Smithial subcer	256 763	- 333 997	389 963 <i>509</i>	L ETUOLEOW USUD	90 204	180 287 454	174 347
Logan precinct	226 171	255 204	334 265		562 361 102	638 454 158	510 165	Emerson township Oxford village (part) Fairfield township	401 285 145	404 239 212	599 259 291
Lynden precinct Hendley village Maple Creek precinet	294 130	371 147	562 \$11	Elighland precinct	132 149	101 178	255 232	Mullally township	166	205	305
New Era precine:	$148 \\ 241 \\ 1,107$	$226 \\ 315 \\ 1,102$	$333 \\ 335 \\ 1, 213$	Robb precinet	208	270	302	Orleans township Orleans city	1, 212 956	1, 117 815	1,439 985
Oxford preeinct. Oxford village (parl)	1,035	902	1, 218 896	Turkey Creek precinct Union precinct West Muddy precinct	82 156	160 226	294 271	Prairie Dog township Republican City township	163 961	233 566	289 795
Richmond precinct.	$163 \\ 145$	198 203	298 271		198	229	266	Prairie Dog township Republican City township Republican City village Reuben township	580 185	<i>331</i> 269	417 362
Spring Green procinct	130 140	124 202	197 288	Grant County	1,057	1, 327	1,427	Stamford village	484 265	533 260	635 \$97
Vincent precinct	160 132	204 198	258 288	Ashby precinct Hyannis precinct Hyannis village Whitman precinct	187 583 <i>432</i>	209 673	422 624 \$84	Scandinavia township Ragan village (part)	219 12	265 33	323 42
Weaver precinct Wilsonville precinct	117 516	$174 \\ 606$	267 836	Whitman precinct	452 287	449 355	381 381	Spring Grove township Turkey Creek township	213 203	284 275	344 383
Wilsonville village	327	382	480	Greeley County	5, 575	6,845	8,442	Huntley village (part)	49 220	86 289	89 423
Gage County Adams township	28,052	29,588	$\frac{30,242}{1,120}$	Brayton precinct	195	238 261	430 280	Huntley village (part)	49	62	90
Alams muaae	1.57	510 483	535 566	Center precinct Greeley Center village Clear Creek precinct	1, 033 787 47	1, 239 891	1,290 857	Hayes County	2,404	<u>2,958</u> 160	3,603
Barneston township Barneston village (part) Beatrice city 23	18 11, 813	17 10, 883	$18 \\ 10, 297$	Fish Creek precinct	190 150	75 223 219	88 332 341	Antelope precinct Blackwood precinct	77	99 71	148 94
Blue Springe township	452 782 581	613 894	639 967	1 Homestead precinct	83 230	219 132 292 248	169 444	Deschold president	91 141	167 152	$195 \\ 241$
Biue Springs billage		681	700	Leo Valley precinct	222	1 1	440	Germanville precinct	133 141	129 195	166
Clatonia township Clatonia village Elm township		503 194 397	694 249 427	Mount Pleasant precinct	141 246	226 360	296 508	Bainled predinct Germanville precinct Government precinct Hamlet precinct Hamlet village	440 164	615 220	669 199
Filley township	542 186	632 174	675 188	Parnell precinct	150 693	186 774	274 819	Harrison precinct	42 570	46 595	62 755
Filley township	487 184	580 114	644 117	Scotia village Spalding precinct	47.4 1, 059 <i>713</i>	453 1,294 880	474 1,408 839	Hayes Center precinct	361	525 314 100	<i>229</i> 154
Grant township Hanover township	487 194 347 475	432 546	467 602	Spalding village Spring Creek precinct Wolbach village	693	781	802 501	High Ridge precinet	529 <i>361</i> 75 78 137	89 165	122 264
Highland township	668	758	868	Wallace Creek precinct	<i>442</i> 244	<i>523</i> 297	431	Hopewell precinct ²⁹ Palisade village (part) ²⁹ Swan Lake precinct	<i>33</i> 114	145	168
Helt township	288 537 161	807 624	318 688	Hall County	32, 186	27,523	27, 117 584	Swan Lake precinct	115 95	$172 \\ 128 \\ \end{pmatrix}$	$189 \\ 167$
Pickrell village Hocker township Island Grove township	387	170 462	183 498	Alda township Alda village Cameron township	190 374	151 416	153 508	Hitchcock County	5, 867	6, 404	7, 269
Liberty township Barnesion village (part)	329 796 <i>195</i>	436 1,011 202	523 1, 102 <i>208</i>	Center township	419 850	506 881	557 1.040	Beverly precinct Blackwood precinct	$\frac{125}{198}$	$\begin{array}{c}146\\226\end{array}$	184 313
Liberty village	190 246	340	348	Doniphan village Grand Island city ²⁸ Harrison township	412 22, 682	<i>395</i> 19,130	436 18, 041	Cornell precinct	$105 \\ 1,008$	138 1,112	220 1, 197
Lincoln township	353 429	447 507	562 578	Harrison township	355 802	451 657	510	Culbertson village	770 66 185	815 112 209	<i>320</i> 144 231
Nemaha township	2, 306 403	2, 164 449	1, 538 540	Lake township	474 310	419 274	$\begin{array}{c} 472\\ 372\end{array}$	Eden precinct	107 118	142 151	231 186 174
Paddock township Odell village (part)	621 286	724 290	828 <i>355</i>	Martin township Mayfield township Cairo village (part)	510 223	274 580 238	636 240	Logan precinct	87	125	180 <i>8</i> 92
Riverside township Rockford township	550 538	832 678	595 762	Prairie Creek township	416 578	327 476	376 528	Palisade precinct. Palisade village (part) 30 Pleasant Hill precinct	747 661 170	898 799 213	892 751 292
Sherman township Virginia village	118	526 144	619 157	Cairo village (part)	109 289	173 323	185 404	Plaggant View precipet	107 107 425	138 405	177 393
Wymore township	333 2,403	461 2,706	546 2.897	Cairo village (part) South Platte township Washington township ²⁸ Wood River township	2,262 1,316	1, 242 1, 304 <i>829</i>	$1,085 \\ 1,263 \\ 751$	Ridnour precinct	284 196	235 255	205 336
Wymore city		8,457	2,680	Wooa River bulaye	858	829	701 1	I TATACINITO FROOMOGTING			-

見教の時の - Alahan

いたのないないないないのであったい

### **NEBRASKA**

### Table 6 .-- POPULATION OF COUNTIES BY MINOR CIVIL DIVISIONS: 1930 TO 1950-Con.

· · · · · · · · · · · · · · · · · · ·											
County and minor civil division	1950	1940	1930	County and minor civil division	1950	1940	1930	County and minor civil division	1950	1940	1930
Hitchcock County—Con. Starkey precinct Stratton precinct Trenton village Trenton village (part) Union precinct Unpor Driftwood precinct	100 723 628 1,123 955 103 77 97	122 758 <i>650</i> 908 <i>685</i> 111 113	143 837 663 925 660 146 156	Jefferson County Antelope precinct Buckley precinct Reynolds village Oub Creek precinct Jansen village Endicott precinct	267 419 166 598 244 482	15, 532 378 600 211 730 255 611	16, 409 383 695 213 786 264 681	Keya Paha County—Con. Garfield precinct Keya Paha precinct Mills precinct Norden-McGnire precinct Simpson precinct Kimball County	117 262 197 341 88 4,283	165 381 286 510 132 3, 913	177 331 209 121 4, 675
Webster precinct		122	143	Endicoli village	.195 512	246 610	242 670	Antelope precinct 35	2,804	2,381	2, 568
Holt County Antelope township	14, 859 101 1, 869 1, 372 749 395 135 100 243 336	16, 552 153 1, 966 1, 350 730 888 180 191 271 403	16, 509 189 1, 761 1, 144 653 259 188 205 251 408	Daykin village         Fairbury city 32         Fairbury precinct 33         Gibson precinct         Jefferson precinct         Harbine village         Lincoln precinct         Meridian precinct         Newton precinct         Stele City village	157 6, 395 601 837 402 85 339 331 543 \$14	165 6, 304 805 404 431 63 505 480 742 291	187 6, 192 823 466 534 106 595 527 786 295	Kimball city 35. Bushnell precinct. Bushnell village. Dix precinct. Jiz village. Johnson precinct. South Divide precinct. Union precinct. Knox County.	2,048 491 225 570 270 189 93 136 14,820	1,725 600 252 448 199 247 92 145 16,478	1, 711 706 841 682 279 329 84 216 19, 110
Dustin township Emmet township Ewing township Ewing village (part) Fairview township Golden township Bruncis township Colden township	126 269 62 848 673 101 79 253 52	148 350 89 858 649 134 125 323 88	148 399 88 825 <i>5</i> 88 135 119 329	Pleasant precinct	695 <i>314</i> 700 <i>348</i> 329 337 338 7, 251	838 <i>\$78</i> 860 <i>434</i> 411 408 415 8, 662	948 405 890 418 475 490 468 9, 157	Addison township Bloomfield city Bohemia township Central township. Cleveland township. Columbia township. Creighton city. Creighton township. Bazile Mills village. Dolphin township.	261 1,455 116 276 396 390 1,401 469 46 482	$\begin{array}{r} 322\\ 1,467\\ 165\\ 324\\ 452\\ 410\\ 1,272\\ 544\\ 76\\ 474 \end{array}$	1, 435 195 441 530 493 1, 388 628 70 535
Gratian township Green Valley township Holt Creek township Inman township Iowa township Josle township Lake township McQiure township O'Neill city Paddock township Pleasant View township	566 166 61 618 237 201 32 170 124 3,027 294 145	739 211 60 698 206 56 214 143 2, 532 397 167	727 227 08 711 285 295 48 247 146 2,019 476 209	Helena precinct         Lincoln precinct         Maple Grove precinct         Nemaha precinct         Spring Creek precinct         Cook village         Sterling precinct         Sterling of each precinct         Tecumsch city         Todd Creek precinct         Elk Creek village         Vesta precinct         Western precinct         Crab Orchard village	176 425 464	7164254364791,037 $8051,3236402,104861109611670$	747 502 439 532 1,158 <i>354</i> 1,514 1,514 1,829 982 <i>260</i> 669 785	Dowling township Eastern township Frankfort township. Harrison township. Herrick township. Jefferson township. Lincoln township. Wausa village. Logan township.	391 1, 115 <i>630</i> 181 315 74 395 200 1, 090 <i>708</i> 221	405 1, 158 <i>600</i> 238 319 108 415 272 1, 140 <i>782</i> 272	533 1, 330 753 303 449 545 572 325 1, 209 754 345
Rock Falls township Sand Creek township Scott township Sharnoek township Sheridan township Shields township Steel Creek township Steat Creek township Start township	172 184 205 181 312 256 114 1,405 785	287 226 170 287 142 363 400 259 1, 509 760	$293 \\ 281 \\ 178 \\ 333 \\ 157 \\ 400 \\ 493 \\ 345 \\ 1,522 \\ 763$	Kearney County Blaine township Cosmo township Eaton township <i>Heartuell village</i> Grant township Hayes township <i>Minden city (part)</i> Liberty township	120 6,409 264 219 385 125 203 1,112 804	218 6, 854 273 267 472 141 273 1, 070 781	238 8,094 353 432 608 182 357 1,108 686	Miller township.         Winnetoon village.         Morton township.         Niobrara township.         Niobrara township.         Peoria township.         Raymond township.         Verdel village.         Santee township.         Spade township.	358 120 417 826 577 376 735 142 231 194	475 141 476 893 629 405 899 108 819 249	569 159 479 900 761 501 1, 225 155 372 847
Swan township Verdigris township Page village Willowdale township Wyoming township	158 707 \$75 173 273	209 870 <i>\$\$5</i> 228 277	163 942 <i>359</i> 339 280	Loncoin township Minden city (part) Logan township Lowell township	1, 576 1, 516 226 246	$324 \\ 1, 401 \\ 1, 117 \\ 293 \\ 296$	399 1, 463 <i>1, 030</i> 341 389	Sparta township Union township Valley township <i>Center village</i> Verdigre township Verdigre village.	200 206 428 148 852 570	266 328 481 146 902 556	850 378 539 <i>130</i> 1,052 <i>018</i>
Hooker County	1,061	1, 253	1, 180	May township Norman village Mirage township	269 68 839	358 98 775	458 107 891	Walnut Grove township Washington township Western township	388 235 146	488 295 179	581 363 200
Abby precinct. Mullen precinct ³¹ <i>Mullen village</i> ³¹ Valley precinct	96 866 <i>652</i> 99	141 976 725 136	 524	Axtell village Newark township Oneida township Wilcox village	<i>352</i> 155 493 <i>296</i>	295 157 632 810	<i>328</i> 207 723 <i>343</i>	Lancaster County Buda precinct			100, 324
Howard County		8, 422	10,020	Sherman township Keith County	206 7, 449	263 8, 333	365 6, 721	Hallam village Centerville precinct Sprague village	178 593 110	168 712 121	193 795 135
Cleveland precinct Cotesfield village Dannebrog precinct Dannebrog village Dannevirke precinct Elba precinct Elba village Fairdale precinct	229 323 106 600 818 186 410 216 201	265 309 <i>184</i> 750 <i>379</i> 299 545 <i>\$70</i> 254	293 536 153 875 427 426 618 286 250	Belmar precinct ³³ Birdwood precinct Brule precinct ³³ Brule village Ohase precinct ³³ East Ogallala precinct ³³ Logan precinct ³³	62 40 494 <i>\$30</i> 126 434 428	141 89 605 <i>374</i> 188 840 525	232 144 524 <i>\$29</i> 245 709 319	Denton precinct. Denton village. Elk precinct. Malcoim village. Garfield precinct ³⁰ Grant precinct ⁴⁸ .	110 429 101 492 98 1, 843 590 339	121 519 126 594 181 1,507 550 418	614 114 649 181 1,591 619
Gage Valley precinct Kelso precinct Logan precinct Loup Fork precinct Howard City village Posen precinct St. Libory precinct St. Paul city	339 261 217 526 <i>167</i> 509 <i>172</i> 668	433 294 301 649 228 656 200 699	350 495 398 392 760 <i>246</i> 756 <i>250</i> 739 1, 621	Lonergan precinct Ogallala city ³³ Paxton precinct Paxton village Sarben precinct Vail precinct West Ogallala precinct Whitetail precinct	40 3, 456 1, 001 <i>606</i> 193 439 239 497	147 3, 159 984 <i>551</i> 241 528 499 387	$234 \\ 1,631 \\ 1,038 \\ 507 \\ 268 \\ 509 \\ 466 \\ 402 \\ $	Highland precinct Lancaster precinct ³⁶ Lincoln city ³⁶ Middle Creek precinct Mill precinct Nemaha precinct Bennet village ³⁶ North Bluff precinct	605 98, 884 392 534 296 782 <i>396</i> 331	537 81, 984 412 605 328 855 <i>412</i> 383	555 75, 933 490 684 398 992 428 485
St. Paul city St. Paul precinct Spring Oreek precinct Cushing village Warsaw precinct ¹¹ HOOKERPart of Mullen ¹² HOWERPart of Mullen	1, 676 427 418 <i>71</i> 236	1, 571 564 448 <i>102</i> 295	615 776 141 372	Keya Paha County Burton precinct Burton village Custer precinct ²⁴ Springview village	2, 160 203 45 802 298	3, 235 480 <i>105</i> 1, 011 <i>547</i>	3, 203 402 72 916 807	Onk precinct Raymond village Olive Branch precinct Panama precinct Panama village. Rock Creek precinct Davey village.	632 196 413 636 168 466 112	689 1 <i>99</i> 526 697 174 570 1 <i>25</i>	790 205 651 787 198 710 154

# Table 6.-POPULATION OF COUNTIES BY MINOR CIVIL DIVISIONS: 1930 TO 1950-Con.

	TOPO	·				T	[]		<u></u>		
County and minor civil division	1950	1940	1930	County and minor civil division	1950	1940	1930	County and minor civil division	1950	1940	1930
Lancaster County-Con. Saltillo precinct	786	950	1, 048	Loup County	1, 348	1,777	1, 818	Morrill County-Con. Redington precinct	292	331	391
Hickman village Roca village South Pass precinct	279 105	320 127 889 323	302 107	Bloody precinct	50 20	46 43	46 60	Reilly Hill precinct	92 53	107 84 146	$155 \\ 113$
Firth village	747 <i>245</i> 441	889 <i>323</i>	1,043 <i>322</i>	Kent precinct Little York precinct	205 112	275 161	264 149	Union precinct Weir-Lisco precinct	129 71	146 133	215 204 576
Firth village tovens Creek precinct toekton precinct	441 327	485 433	567 494	Madison Square precinct	121 152	161 182 176	232 195	Yockey precinct	395	504	576
Vaverly precinct Waverly village	636 810	650 806	767	Strohl precinct	162	249	292	Nance County	6, 512	7, 653	8,718
			815	Taylor precinct Taylor village	526 311	645 349	580 272	Beaver township	437	484	550
Vest Lincoln precinct	3,948 2,717	852	883	McPherson County	825	1, 175	1, 358	Cedar township	359 283	523 323	615 468
West Lincoln village	4 <b>26</b> 399	277 447	264 554	Cottonwood precinct	85	163	205	Council Creek township East Newman township	328 281	369 366	449 410
Vest Oak precinct Yankee Hill precinct ³⁶	3,625	3.311	3, 219	Hall precinct	148	222 311	283 331	Fullerton city	1, 520 253	1,707	1,680 412
Lincoln County	27, 380	25, 425	25, 627	Lemley precinct	226 196	269	262 İ	Fullerton township Genoa township Genoa city ⁴¹	1,306	1, 552	1, 498
Antelope precinct	154	194	217	Whitewater precinct	79 91	97 113	131 146		1,026	1,231	1,08
Bird wood precinct	116 27	129 57	196 57	Madison County	24, 338	24, 269	26, 037	Loup Ferry township Prairie Creek township	267 426	348 486	52) 50(
Brady Island precinct		606 <i>460</i>	535 387	Battle Oreck precinct	831	940	1,010	South Branch township Timber Creek township	235 621	214 793	464 894
Brady village Buchanan procinct	147	139	213	Battle Creek village (pari)	463 381	533 418	556 549	Belgrade village West Newman township	<b>284</b> 196	793 406 195	380 250
Cottonwood precinct	162 49	205 115	239 148	Emerick precinct	226	296	310	-	10, 973	12, 781	12, 35
Deer Oreek precinct	100	155	202	Fairview precinct	394 399	486 452	583 536	Nemaha County	<u> </u>		
Dickens precinct	188 60	283 115	407 108	Grove precinct.	431	501 646	643 707	Aspinwall precinct ⁴²	352 3, 422	442 3, 639	52 3,06 68
East Hinman precinct 37	1,583	1.502	802	Highland precinct Battle Creek village (part)	161	169	199	Auburn city 42 Bedford precinct Benton precinct	490 715	579 812	1 87
Fairview precinct Fox Creek precinct	151	214 208	272 261	Jefferson precinct	216	271	340	Benton precinct Brownville precinct	483	836 581	63 42 62
Garfield precinct	94 144	128 185	164 197	Kalamazoo precinct	1,663	413 1, 812	588 1, 842	Brownville city Douglas precinct ⁴⁹	449	564	62
Hall precinct	391	346 62	380 95	Madison precinct	418	426 713	502 756	Glen Rock precinct	536	727 136	78 18
-			1,072	Meadow Grove willage	. 161	479 1,036	483 1,146	Julian village	123 82	136 98 1,077	13
Hershey precinct	. 573	1, 103 487 798	478	Norfolk city ³⁸	11,335	10, 490 2, 421	10,717	Island precinct	841 285	375	1, 18 5
Hinman precinct	. 40	1 56	) 83	Newman Grove city Norfolk city ²⁸ Norfolk precinct ²⁶ North Deer Crock precinct	193	2,421	2, 239 262	London precinct	- 330	411	51 73
Jeffrey precinct	.  81		130 124	Schoolcraft precinct	353	370	478	Nemaha village		808 <i>379</i>	22
Lemon precinct	. 74	98 713	146 643	Shell Creek precinct	411	442 149	635 162	Peru precinct	1.659	1,590	1,3
Maxwell precinct Maxwell village	- 547 - 847	480	409	Rattle Creek village (Dart) 38	- 6 703	648	699 268	Peru village Washington precinct	1,265	1,024 1,175 \$01	1,1
Medicine precinct	- 274	348	478	Tilden city (part)	- 215	648 230 446	268 536	Johnson village	1		
Wellfleef village	.  136	164	178	Warnerville precinct		443	529	Nuckolls County	9,609		12, 6
Marrila presinat	_ 71	78	142	Merrick County	8,812	9, 354	10, 619	Alban precinct		286	4
North Platte precinct ³⁷ North Platte city ³⁷ North Rosedale precinct	15,483	12, 429 12, 429 12, 429 39	12,081	Central City city	2, 394	2,460	2, 474	Beaver precinct. Biaine precinct. Bostwick precinct. Elk precinct. Garfield precinct. Hardy precinct. Hardy precinct. Hardy village.	236	380	4
Nowell precinct	161	LÍ 197	264 224	Central township	146 634	139	185 701	Elk precinct	403	531 177	E 1
Osgood precinct			1.	Chapman village su	274	2,460 139 584 204 1,229	283 1,484	Garfield precinct	243	282	1 2
Payne precinct	207	L 237	283 279	Clarks village	464	454 1,012	540 1,308	Hammond precinct	263	317 723	4
Plant precinct	$131 \\ 141 \\ 141$		182	3    Loup township	899	1, 049 516	1, 132	Hardy village		1	
Peacham precinct Plant precinct Rossdalo precinct Sellers precinct Somorsct precinct Springdale precinct	- 164		25	9 11			527	I Highland precinct	- 221	283 298	
Springdale precinct	40	5 72	83	Midland township	. 407	435 487	. 584	Liberty precinct	1,070	298 1, 338 <i>963</i> 483	1, 5
Sunshine precinct	1, 240	0 1,248	1, 18	2    Prairie Creek township	493	74	584 674 92	Nora precinct	378	483 119	
				Silver Creek township	- 728	827	908 464	I St Stephens precinct	313	382	4
Table precinct Vroman precinct		8   151	16	0 Vieregg township	444 463	4 <i>21</i> 485	550	Sherman precinct	- 20	372	
Walker precinct	13'	4 ( 235	93	0 Morrill County	8, 263	9, 436	9, 950	G . i G-sels presinet	470		
Wallace village	. 86	1 335	40	0	1,869	2, 121	1,559	Ruskin village	3, 22	2,650	3,
Well precinct Whittier precinct		7 133	17	3 Bayard precinct	1 40	1 42	1,914	5    Victor precinct	67	819	
Willow precinct.	10			Bridgeport city	1, 631	1,520	1,42	3 //		1	
Logan County				Broadwater precinct	280	) 327	44	Utoe County *			
Burt precinct Cody Lake precinct	5	8 60	7 7	1    Court House Rock preemet	170	246	31	Belmont precinct	07		
Dorp precinct	. 14	5 17	18 18	B Eastwood precinct	104			3 Otoe village	60	7   78	2
Gandy precinct Gandy village	i 8	8 16	)   19		55	3 79		9 Dunbar village	- <i>22</i> 60	3 70	5 1
	23		2 40	a ll Havnes precificians and the second second second second second second second second second second second second second second second second second second second second second second second second second second second second second second second second second second second second second second second second second second second second second second second second second second second second second second second second second second second second second second second second second second second second second second second second second second second second second second second second second second second second second second second second second second second second second second second second second second second second second second second second second second second second second second second second second second second second second second second second second second second second second second second second second second second second second second second second second second second second second second second second second second second second second second second second second second second second second second second second second second second second second second second second second second second second second second second second second second second second second second second second second second second second second second second second second second second second second second second second second second second second second second second second second second second second second second second second second second second second second second second second second second second second second second second second second second second second second second second second second second second second second second second second second second second second second second	- 18	243	34	Find Hendricks precinct		9 67	
Logan precinct Lone Valley precinct Stapleton precinct Stapleton village	54				16	7 232		I II One in the state of the state of the state of the state of the state of the state of the state of the state of the state of the state of the state of the state of the state of the state of the state of the state of the state of the state of the state of the state of the state of the state of the state of the state of the state of the state of the state of the state of the state of the state of the state of the state of the state of the state of the state of the state of the state of the state of the state of the state of the state of the state of the state of the state of the state of the state of the state of the state of the state of the state of the state of the state of the state of the state of the state of the state of the state of the state of the state of the state of the state of the state of the state of the state of the state of the state of the state of the state of the state of the state of the state of the state of the state of the state of the state of the state of the state of the state of the state of the state of the state of the state of the state of the state of the state of the state of the state of the state of the state of the state of the state of the state of the state of the state of the state of the state of the state of the state of the state of the state of the state of the state of the state of the state of the state of the state of the state of the state of the state of the state of the state of the state of the state of the state of the state of the state of the state of the state of the state of the state of the state of the state of the state of the state of the state of the state of the state of the state of the state of the state of the state of the state of the state of the state of the state of the state of the state of the state of the state of the state of the state of the state of the state of the state of the state of the state of the state of the state of the state of the state of the state of the state of the state of the state of the state of the state of the st	21	SI 23	<u>4</u> 1

265 399 401 " KIIKAGU PICCINC Control of Control of Control of Control of Control of Control of Control of Control of Control of Control of Control of Control of Control of Control of Control of Control of Control of Control of Control of Control of Control of Control of Control of Control of Control of Control of Control of Control of Control of Control of Control of Control of Control of Control of Control of Control of Control of Control of Control of Control of Control of Control of Control of Control of Control of Control of Control of Control of Control of Control of Control of Control of Control of Control of Control of Control of Control of Control of Control of Control of Control of Control of Control of Control of Control of Control of Control of Control of Control of Control of Control of Control of Control of Control of Control of Control of Control of Control of Control of Control of Control of Control of Control of Control of Control of Control of Control of Control of Control of Control of Control of Control of Control of Control of Control of Control of Control of Control of Control of Control of Control of Control of Control of Control of Control of Control of Control of Control of Control of Control of Control of Control of Control of Control of Control of Control of Control of Control of Control of Control of Control of Control of Control of Control of Control of Control of Control of Control of Control of Control of Control of Control of Control of Control of Control of Control of Control of Control of Control of Control of Control of Control of Control of Control of Control of Control of Control of Control of Control of Control of Control of Control of Control of Control of Control of Control of Control of Control of Control of Control of Control of Control of Control of Control of Control of Control of Control of Control of Control of Control of Control of Control of Control of Control of Control of Control of Control of Control of Control of Control of Control of Control of Contr

### NEBRASKA

2

### Table 6 .-- POPULATION OF COUNTIES BY MINOR CIVIL DIVISIONS: 1930 TO 1950-Con.

County and minor civil division	1950	1940	1930	County and minor civil division	1950	1940	1930	County and minor civil division	1950	1940	1930
Otoe County-Con. McWilliams precinct Lorion village Nobraska City North Branch precinct North Palmyra precinct Palmyra village (part) Cradilla village (part) Otop precinct	75 398 6, 872 438 717 298 566 167 368	944 <i>65</i> 425 7, 339 459 748 <i>298</i> 637 <i>169</i> 454 013	1,087744747,230827 $827509$	Pierce County Allen precinct Blaine precinct Cleveland precinct Eastern precinct McLean village Foster precinct Foster village Logan precinct	420 151 351 358 504 67 463 114	10, 211 456 203 441 368 626 82 537 128 400	11, 080 537 261 451 443 720 <i>90</i> 502 <i>122</i> 511	Red Willow County—Con. Grant precinct Indianola precinct Bartley village (part) Indianola City (part) Lebanon precinct McCook city ** Missouri Ridge precinct North Valley precinct Perry precinct		73 1,014 <i>130</i> <i>699</i> 439 <i>288</i> 6,212 148 179 243	117 913 598 268 6,088 241 240 301
Rock Creek precinct Bouth Branch precinct Burr village. South Palmyra precinct Palmyra village (part) Unadila village (part) Syracuse precinct Syracuse village	455 513 91 396 74 431 49 1,558 1,097	545 596 120 558 103 459 54 1,481 982	589 637 122 593 <i>65</i> 707 1, 588	Mills precinct. North Dry Oreek precinct ⁴⁶ Pierce dity. Plainview city ⁴⁶ Plainview city ⁴⁶ Plum Grove precinct. Osmond village. Slough precinct. South Branch precinct.	166 452 1,167 451 1,427 1,120 7 <i>32</i> 428 449	185 457 1, 249 469 1, 411 1, 240 796 456 469	286 521 1, 271 480 1, 216 1, 216 750 540 570	Red Willow precinct <i>Indianola city (part)</i> Tyrone precinct Valley Grange precinct solution Willow Grove precinct solution <b>Richardson County</b> Arago precinct Barada precinct	16, 886 503	357 101 145 285 487 19, 178 631	494 <i>181</i> 189 341 482 19, 826 740
Wyoming precinct Pawnee County Clay precinct Clear Creek precinct	555 6,744 307 450	716 8, 514 479 603	947 717 9,423 512 618	Hadar village	129 374 469 256	133 421 484 339 20, 191	141 489 567 394 21, 181	Barada village Basi Muddy predict	839 <i>83</i> <i>295</i> 6, 203 653 399	1, 217 <i>132</i> 718 404 6, 146 743 473	1, 313 108 755 887 5, 787 780 618
Steinauer village Miles precinct Burchard village (part) Mission Creek precinct Pawnee Oity Pawnee precinct 4 Plum Creek precinct Burchard village (part)	141 369 150 361 1,606 415 372 71	207 573 187 476 1, 647 613 517 76	172 648 199 619 1, 573 673 604 76	Bismark township " Burrows township Tarnov village Butler township Duncan village Columbus city " Columbus city " Creston township	462 572 74	623 686 98 618 241 7, 632 1, 207 779	602 752 82 630 241 6,898 1,141 911	Grant precinct Dawson village Humboldt eity Jofferson precinct Preston village Liberty precinct Verdon village	737 <i>309</i> 1, 404 449 470 <i>81</i> 846 <i>366</i>	968 <i>394</i> 1, 386 494 566 <i>120</i> 959 <i>39</i> 7	1, 025 <i>389</i> 1, 435 627 675 77 979 <i>355</i>
Sheridan precinct	353 650 <i>236</i> 276 890 <i>513</i> 434 <i>94</i> 261	490 803 <i>315</i> 399 1,007 <i>562</i> 517 <i>158</i> 390	549 904 <i>\$50</i> 448 1, 197 <i>679</i> 629 <i>187</i> 449	Creston village Grand Prairie township Cornica village Humphrey village (part) Humphrey village (part) Joliet township Lost Creak township	228 553 1,252 69 711 557 50 418	302 602 1,438 67 766 622 75 453	848 693 1,554 105 773 701 81 584	Nemana precinct. Ohio precinct. Porter precinct. Rulo precinct. Salem precinct. Salem village. Speiser precinct.	404 539 413 946 <i>689</i> 686 <i>341</i> 323	400 657 510 1,288 <i>808</i> 885 <i>380</i> 370	630 747 570 1, 200 7 <i>10</i> 948 587 309
Perkins County	4,809	5, 197 214	5, 834 246	Lost Creek township Platte Center village (part) Loup township Monroe township	908 <i>403</i> 215	996 <i>491</i> 287	1,179 <i>525</i> 357	Stella village	544 <i>824</i>	668 <i>396</i>	683 <i>585</i>
Graco precinct. Venango village. Highland precinct. Liberty precinct ⁴³ Grant village ⁴³ . Lisbon precinct. Madrid precinct. Madrid village.	460 233 257 1,396 1,091 171 840 379	433 <i>£14</i> 342 1, 289 <i>897</i> 228 973 410	550 286 385 1, 226 798 267 1, 117 449	Oconee township         Morroe village         St. Bernard township         Lindaay village         Shell Creek township         Platte Center village (part)         Sherman township         Walker township	371 515 209 781 247 441 19 447 447	407 636 <i>\$15</i> 1,008 <i>\$32</i> 508 <i>18</i> 501	576 661 <i>293</i> 1, 256 <i>456</i> 523 560	Rock County Bassett precinct Blaine precinct Brinkerhoff precinct Center precinct Gracy precinct Harrison precinct Kinkaid precinct Kinkaid precinct Kinkaid precinct	3,026 1,300 1,066 155 30 101 81 139	3,977 1,295 931 209 150 143 158 204	3, 366 017 <i>655</i> 180 121 131 133 183
Marvin precinct Grainton village Sawyer precinct Valley precinct Woodson precinct Yankee precinct Elsie village	205 91 165 183 376 478 <i>219</i>	363 <i>100</i> 185 235 443 492 <i>223</i>	468 159 238 305 436 596 262	Woodville township           Polk County           Canada precinct           Shelby village           Qlear Creek precinct	647 421 8,044 1,140 624 429	711 477 8,748 1,259 627 521	969 634 10,092 1,403 650 535	Kirkwod precinet. Lay precinet. Long Pine precinet. Newport precinet. Newport village. Pewaukee precinet.	105 225 77 101 362 207	181 342 111 172 402 <i>275</i> 241	165 310 104 153 452 275 201
Phelps County	9,048	8,452	9, 261	Island precinct	$573 \\ 172 \\ 1.098$	709 211 1,039	847 230 1, 054	Selden precinct	161 79 110	96 183	101 209
Anderson township         Center township         Cottonwood township         Divide township         Funk village         Garfield township         Bertrand village (part)         Holdrege township         Holdrege city	223 312 149 359 <i>123</i> 649 <i>354</i> 4, 381 4, 381	306 298 187 391 <i>120</i> 686 <i>375</i> 3, 360 <i>2, 860</i>	333 354 201 483 <i>117</i> 781 <i>391</i> 3, 263 5, 263	Osceola precinct Platte precinct Pleasant Home precinct Polk village Stromsburg elty Valley precinct	545 601 1, 191 <i>508</i> 1, 231 637 427	611 725 1, 318 <i>493</i> 1, 127 699 534	769 893 1, 544 <i>539</i> 1, 320 877 620	Saline County         Atlanta precinct.         Big Blue precinct.         Brush Creck precinct.         Oreto city %         Orete precinct %         De Witt precinct.         De Witt precinct.         Derchester precinct.         Dorchester precinct.	310 424 333 3, 692 631 932	442 520 447 3,038 724 969	16, 356 554 573 498 2, 865 819 1, 080
Industry township. Allania village Laird township. I.comis village Laka township Prairie township Rock Falls township Sheridan township	365 147 483 273 293 87 250	413 173 544 299 305 145 267	540 207 562 213 390 368 206 299	Red Willow County Alliance precinct Beaver precinct Danbury village Bond ville precinct Box Elder precinct Coleman precinct Danbury precinct	12, 977 161 414 <i>218</i> 167 149 86	11, 951 203 472 <i>236</i> 202 171 154	13, 859 237 629 <i>321</i> 257 239 169	Friend city Friend precinct Lincoln precinct Morth Fork precinct	528 862 478 1, 148 335 347 290 308	490 1,059 558 1,169 421 442 366 416	584 1, 137 579 1, 214 480 523 454 518
Union township Bertrand village (part) Westmark township Westside township Williamsburg township (1 PAWNEE — Pawnee precinc	410 <i>230</i> 320 228 260	457 240 260 234 296	536 254 321 272 352	Dannury preeinct Driftwood preeinct Bast Valley preeinct Baritey village (parl) Fritsch preeinct Gerver preeinct	194 148 447 <i>289</i> 130 87	266 411 <i>\$50</i> 189 135	374 186 692 <i>465</i> 254 209	Olive precinct Tobias village Pleasant Hill precinct South Fork precinct Western village	608 240 425 783 434	741 316 471 869 437	885 402 538 1, 083 511

# Table 6 .- POPULATION OF COUNTIES BY MINOR CIVIL DIVISIONS: 1930 TO 1950-Con.

County and minor civil division	1950	1940	1930	County and minor civil division	1950	1940	1930	County and minor civil division	1950	1940	1930
Saline County—Con. Swan Creek precinet Swanton village Turkey Creek precinet Wilber ety Wilber precinet	531 203 279 1, 356 452	658 <i>233</i> 392 1,355 511	693 <i>238</i> 473 1, 352 608	Scotts Bluff County—Con. Kiowa precinct Lyman village Mitchell city Mitchell precinct Rose precinct	$2,228 \\ 666 \\ 2,101 \\ 1,037 \\ 60$	2, 756 672 2, 181 1, 194 50	2, 201 656 2, 058 1, 087 79	Sherman County—Con. Loup City township Loup City Oak Creek township Rockville township Rockville township	1, 990 1, 508 187 535 164	2, 235 1, 675 240 704 £33	2, 054 1, 446 306 898 241
Sarpy County 51	15, 693	10, 835	10, 402	Rose precinct. Roubadeau precinct. Scottsbluff eity ⁶³ Tabor precinct. <i>Mindtare village</i> Winters Creek precinct ⁵³	$433 \\ 12,858 \\ 1,815$	$444 \\ 12,057 \\ 2,227$	438 8,465 2,018	Scott township Washington township Webster township	203 202 303	277 328 308	426 450 406
Sollevus precinct Bellevue cily M	6, 821 <i>3, 858</i> 389	2,627 1,184 408	2, 106 1, 017 473	Minatare village Winters Creek precinct 53	890 2, 001	1, 125 1, 691	1,079 1,632	Sioux County	3, 124	4,001	4, 667
Artisole City precinct. orest City precinct. Gretna village. Illnoro precinct		937 482	973 477 1, 136	Seward County		14, 167	15, 938	Andrews precinct	110 49 648	210 57 733	21 7 74
lighland precinct " aPlatte precinct " fella precinct	$     \begin{array}{r}       1,710 \\       2,168 \\       422 \\       293 \\     \end{array} $	$^{1,  482}_{1,  674}_{\   435}_{\   357}$	1, 136 1, 658 468 379	Township A Township B Bee village Township C Staplehurst village	310 527 <i>160</i> 716 <i>224</i>	431 665 205 820 234	499 758 <i>205</i> 897 <i>254</i>	Antelope precinct Bowen precinct ¹⁶ <i>Harrison village</i> ¹⁵ Cottonwood precinct ⁵⁵ Hat Creek precinct ⁵⁵ Highland precinct.	492 81 146 70	733 500 95 146 133	48 17 16 13
apillion precinct Papillion village latford precinct ^{s1} lichland precinct	1 323	1, 223 <i>763</i> 391 386	$1,245 \\718 \\417 \\460$	Township D Township E Utica village Township F Tamora village	407	504 1,015 <i>539</i> 566	636 1,155 566 670	Lowell precinct	47 55 59 520	62 86 71 686	6 12 12 81
pringfield precinct Springfield village	866	915 570	1,061 <i>419</i>			181 632	139 681	Roosevelt precinct Running Water precinct Sheep Creek precinct Snake Creek precinct	76 109 83	88 110	9 15 14
Saunders County ¹²		17,892	20,167	Township G ⁵⁴ Township H Garland villaye Township I	. 642	739 <i>205</i> 586	850 228 687	Spotted Tail precinct	264 68 376	71 388 100 456	43 13 5(
Ashland city Johemia township Jenter township	1,713 292 607	1,709 320 575 88	2,056 1,786 368 671 126	Pleasant Dale village Township J Township K. Goehner village	163 460 402 67	140 560 580 125	138 629 687 120	Townsend precinct Warbonnet precinct Whistle Creek precinct White River precinct	58 189 116	88 224 197	10 20 20
Colon village Dhapman township Weston village	540	859 371 853	893 <i>365</i> 948	'Township D	- 004	419 1,296	525 1, 369	Stanton County	6, 387	6, 887 382	7,8
Prague village (part)	. 346	\$63	395	Township M Beaver Crossing village Cordova village	1 1.7	550 188 513	582 195 627	Butterfly precinct	306 410 361	370 413	5
llear Creck township Memphis village Jouglas precinct Prague village (parl) Prague village (parl)	1 00	602 103 438 587 22	749 149 527 649 26	Township N Township N Miljord village Township P Seward city 4	1,823 951 396 3,154	1, 516 759 499 2, 826	1, 911 832 620	Elkhorn precinct. Haymow precinct. Kingsburg precinct. Maple Creek precinct. Pilger precinct. Pilger village	327 395 238 472 1,075	383 458 241 519 1,123	
Lesliara township	295	423	512 446 110	Sheridan County	1 .	9, 869	10, 793			467	
Leshara village Marble townsbip	- 341	84 610	661 783	Beaver precinct Bingham precinct Box Butte precinct	- 181 - 151 - 65	202 180 85 265 119	273 177 111	Ramshorn precinct Spring Branch precinct Stanton city	404	392 1, 526 357	1,
Marietta township Mead village Mariposa township	- 388	740 260 651	<i>810</i> 731	Clinton precinct. <i>Clinton village</i> East Gordon precinct ³⁵	- 101	265 119	314 157	Stanton precinct Union Creek precinct	. 263	250	13,
Malmo village Morso Bluff township Morse Bluff village Newman township	- 401 - 142 - 414	167 454 170 522	179 497 179 530	East Gordon precinct ⁴⁵ East Mirage precinct ⁴⁵ Ellsworth precinct Extension precinct Gordon city	- 200	137 349	197 314	Theyer County	666	12,262 871 569 695	-
Newman township North Cedar township ¹⁰ Cedar Bluffs village Oak Creek township	727	814	517 1,085			1, 633	1,614	Belvidere village	- 542 274 - 555 - \$46 - 556	525 595 232	
Valparaiso village Pohoeco township	<i>392</i> 371	373	497	Kinkaid precinct	122	90		Byron precinct	556 159 - 610	588 171	
Richland township Ceresco village Rock Creek township	- 374	838 <i>348</i> 420	<i>391</i> 533	Larabee precinct	128	3   170	179	Carleton village	291 763 539	920	1
Stocking township ⁶² South Cedar township ⁵² Union township	356	615	722	Pine Creek precinct		136	3   120	Davenport precinct	672	696	
Yutan village Wahoo city ⁵³ Wahoo township Ithaca village	287 	3 <b>2,648</b> 5 576	2,680	Reno precinct           Rushville city           Bushville precinct	1,200	8 1,12 4 56	5 1,00	B Deshler village Friedensau precinct	1,062 211 430	1,037	
Scotts Bluff County		39 33, 917	28,64	Sharp precinct Spring Lake precinct West Gordon precinct 55	- 8	8 8	3 10	5 Gilead village	2,00	) 1,903	
Castle Rock precinct		5 189	3   12	Wounded Knee precinct "		7 25	8 32	3 Highland precinct	10	3 61	3
Melbeta village Dewey precinct Faming precinct	1,13	0 618 5 1,108	56	Sherman County	63			6 Rose Creek precinct	20	3 373	2
Field precinct Ford precinct Henry village	1,91	1 1,965 1 176	2 1,89 6 <i>16</i>	3 Ashton village 7 Bristol township		1 47 6 43	8 43 3 55 12 58	2 Stoddard precinct	20	6 1, 55	3 1
Morrill village Funston precinct	84 59	9 691	1 79	9 Elm township	19 65	4 23 10 76 17 11	1' 36 1 90 2 40	2 Natick precinct	23	7 42	5
Gering city ⁶³ Gering precinet ⁵³ Terryiown village ⁵³ Highland precinct	22	2   1, 430	0 1,32	1 Litchfield village 4 Hazard township Hazard village 4 Logan township	42		8 1	8 Thedford precinct	27	1 58	6 8

⁵¹ SARPY.-Part of Highland precinct annexed to Pottawattamie County, Iowa, in 1943. Bellevue city returned in 1940 as a village. Platford precinct returned in 1940 as

⁵¹ SARFY.—Part of Highland precinct annexed to Pottawattamic County, Iowa, in 1943. Bellevue city returned in 1940 as a village. Flattord precinct returned in 1940 as Greene. North and South Codar town-⁵⁰ SAUNDERS.—County returned by election precincts in 1940; township organization adopted in 1946. Green township returned in 1940 as Greene. North and South Codar town-⁵⁰ SAUNDERS.—County returned by election precincts in 1940; township organization adopted in 1946. Green township returned in 1940 as Greene. North and South Codar town-⁵⁰ Saunders.—Parts of Gering precinct annexed to Gering city in 1946, 1947, and 1949. Terrytown village incorporated in 1949. Parts of Winters Creek precinct annexed ⁵¹ Scottsbluff city in 1941, 1945, 1946, 1947, and 1948.
 ⁵² SEWARD.—Part of township G annexed to Seward city in 1946. Hunter precinct in 1943. East Mirage precinct organized from part of Grant precinct anglized from parts of ⁵¹ SiterrDAN.—East Gordon precinct annexed to Have for dordon precinct in 1943. Hunter precinct in 1942. Part of Winters Creek precinct organized from parts of ⁵¹ SiterrDAN.—East Gordon precinct annexed to Have for the changed to West Mirage precinct in 1942. Part of Wolf Creek precinct annexed to Wounded Knee precinct in ⁵¹ Gordon precinct annexed to Have precinct changed to West Mirage precinct in 1942. Part of Wolf Creek precinct in 1943.
 ⁵¹ SiterrDAM.—Farts of Bowen precinct annexed to Harrison village in 1943, 1947, and 1948. Part of Cottonwood precinct annexed to Hat Creek precinct in 1942.
 ⁵¹ SiterrDAM.—Farts of Howen precinct annexed to Seneca precinct in 1943.
 ⁵¹ SiterrDAM.—Farts of Bowen precinct annexed to Harrison village in 1943, 1947, and 1948.
 ⁵¹ ChanA.—Bonner and Norway precincts annexed to Seneca precinct in 1946.
 ⁵¹ THOMAS.—Bonner and Norway precincts annexed to Seneca precinct in 1946.

## NEBRASKA

# Table 6 .-- POPULATION OF COUNTIES BY MINOR CIVIL DIVISIONS: 1930 TO 1950-Con.

			_	· · · · · · · · · · · · · · · · · · ·							
County and minor civil division	1950	1940	1930	County and minor civil division	1950	1940	1930	County and minor civil division	1950	1940	1930
Thurston County	8, 590	10, 243	10, 462	Washington County-Con. Cuming City township	440	484	591	Webster County-Con. Oak Creek precinct	345 137	422 135	557 199
Anderson precinct	466 942	$537 \\ 1,216$	738 890	De Soto township 59 Fontanelle township 59	422 1,480 1,676	229 573 1,331	217 636 1, 394	Pleasant Hill precinct	895 574	939 565	1,155 669
Bryan precinct	240 808 <i>212</i>	256 873 <i>250</i>	260 1,051 <i>279</i>	Fort Calhoun township ⁴⁹ Fort Calhoun city Kennard village	314 273	329 315	309 319	Red Cloud city	1,744 $380$	1,610 461 376	1,519 580 493
Flournoy precinct	523 158	658 221	802 236	Herman township 50 Herman village	$1,403 \\ $80$	932 427	997 421	Stillwater precinct	290 232	204	345
Merry precinct	307 1,509	320 1,856	481 1,902	Wayne County	10, 129	9, 880	10, 566	Wheeler County	1, 526	2, 170	2, 335
Walthill village	958 1.524	1, 204 1, 508	1, 162 1, 417	Brenna precinct	475 620	$515 \\ 502$	593 595	Bartlett precinct	298 145 138	401 176 166	133
Pender village	$1.167 \\ 428$	1, 135 545	1,006 630	Winside village (part) ⁶⁰ Deer Creek precinet Carroll village	171 753 809	838 <i>351</i>	062 401	Caldwell precinct	136 173	172 214	
Emerson village (part) Thayer precinct Winnebago precinct	124 274 1,569	118 343 2, 131	$\frac{126}{385}$ 1,906	Garfield precinct	455 739	457 495	596 610	Ericson precinct	445 186 48	693 <i>279</i> 76	272
Winnebago village	684	800	658	Winside village (part) 60 Hoskins precinct Hoskins village	283 585 171	661 212	765 255	Francis precinct Mud Oreek precinct	288	448	
Valley County	7, 252	8, 163	9, 533			524	597	York County 81	14, 346	14, 874	17,239
Arcadia township	880 574	1,006 663 226	1, 137 711 326	Hunter precinct ⁶⁰ Wayne city (part) ⁶⁰ Leslie precinct	2,396 1,887 280	306	316	Arborville precinct	339 380	426 493	586 632
Davis Creek township Elyria township ³⁹ Elyria village ³⁵	174 343 87	220 447 77	574	Logan precinct Wakefield city (part)	. 366 . 88	381 .82	430 97	Beaver precinct Bradshaw precinct	387 742	481 764 <i>339</i>	599 849 <i>340</i>
Enterprise township Eureka township	238 192	338 265	401 382	Plum Creek precinct	447 454 82	518 527 72	575 623 90	Bradshaw village Brown precinct Hays precinct	<i>552</i> 389 401	484	572
Geranium township Independent township	249 264	375 263	398 477	Sholes village Strahan precinct ⁶⁰ Wayne city (part) ⁶⁰	2,144	507	522	McCool Junction village (part).	63	69	79
Liberty township	182 200	241 250	314 346	Wilbur precinct	415	479 8,071	518 10, 210	Henderson precinct Henderson village Lushton village	1,150 536 60	1,155 495 126	1,253 480 148
Noble township North Loup township North Loup village	310 892 526	334 990 567	448 1,143 657	Webster County Batin precinct	7, 395	246	376	Leroy precinct	535 321	549 446	610 552 840
Ord city Ord township	2,239	2, 240 422	2, 226 438	Beaver Creek precinct	239 208	331 249	418	McFadden precinct McCool Junction village (part).	550 234 543	623 203 629	840 277 781
Springdale township	218 223	218 228	268 313	Cowles precinct Cowles village Elm Creek precinct	180	269 158 276	352 224 420	Morton precinct Benedict village New York precinct	206 423	221 500	£71
Vinton township Yale township		228	342	Garfield precinct	169 518	221 622	289 844	Stewart precinct	648	842	1,01
Washington County			12,095	Bladen village	- <i>282</i> 905	272 918	448	Gresham village	267 457 90	552 541 135	44 73 19
Arlington township 50	593	669	1, 314 622 76	Guide Rock village	1 .	596 281	690	Thayer village Waco precinct Waco village	547 180	670 203	61- 26-
Washington village Blair city Blair township ⁵⁹	. 3,815	3, 289	2,791	Inavale precinct	327	364 147	472 227	West Blue precinct		416 5, 383	53 5, 71

⁸⁶ VALLEY.—Part of Elyria township annexed to Elyria village in 1947.
 ⁸⁰ WASHINGTON.—Part of Richland township, including Washington village, annexed to Arlington township in 1948. Parts of Blair township annexed to Cuming City and De Soto townships in 1948. Grant and Lincoln townships annexed to Fort Calhoun township in 1948. Sheridan township annexed to Fort Calhoun township in 1948. Sheridan township annexed to Herman township in 1948.
 ⁸⁰ WAXILLEY.—Winside village returned in 1940 as coextensive with Winside precinct.
 ⁸⁰ WASHINGTON.—County returned by townships in 1940; clection precincts organization adopted in 1946.

### Table 7.--POPULATION OF ALL INCORPORATED PLACES AND OF UNINCORPORATED PLACES OF 1,000 OR MORE: 1950 AND 1940

["Unine." designates an unincorporated place. Figures for 1940 not available for unincorporated places or places incorporated since Apr. 1, 1940. Asterisk (*) denotes an incorporated place under 2,600 located in an urbanized area. Specific unincorporated places inside urbanized areas not separately identified and therefore not listed on this table. For 1930 population of incorporated places, see table 6]

population of incorpor	ated places, see t			1			<u> </u>	- 			
City, village, or unincorporated place	County	1950	1940	City, village, or unincorporated place	County	1950	1940	City, village, or unincorporated place	County	1950	1940
A bie A dams A insworth A lbion A lda	Butler Gage: Brown Boone Hall	113 457 2, 150 2, 132 190	134 516 1, 833 2, 268 151	Burwell Bushnell Butte Byron Cairo	Garfield Kimball Boyd Thayer Hall	1, 413 225 614 159 422	1, 412 252 623 171 411	Edison Elba Elgin Elk Creek Elkhorn	Furnas Howard Antelope Johnson Douglas	302 216 820 176 476	321 270 853 199 429
Alexondria Allen Alilance Alma Alwo	Thayer Dixon Box Butte Harlan Cass	317 374 7, 891 1, 768 190	$\begin{array}{r} 369 \\ 404 \\ 6,253 \\ 1,272 \\ 215 \end{array}$	Callaway Cambridge Campbell Carleton Carroll	Custer Furnas Franklin Thayer Wayne	$744 \\ 1,352 \\ 412 \\ 291 \\ 309$	708 1, 084 478 350 351	Elm Creek Elmwood Elsie Elwood Elyria	Buffalo Cass Perkins Gosper Valley	799 445 219 562 87	730 456 223 633 77
Amherst. Angus Anoka. Anselmo. Ansley.	Buffalo Nuckolls Boyd Custer Custer	219 34 60 316 711	238 49 117 388 753	Cedar Bluffs Cedar Rapids Center Central City Coresco	Saunders Boone Knox Merrick Saunders	505 541 148 2, 394 374	504 695 146 2, 460 342	Emerson Emmet Endicott Ericson	Dakota Dixon Thurston Holt Jefferson Wheeler Frontier	784 62 195 186 413	879 89 246 279 450
Arapahoe Areadia Arlington Arnold Arthur	Furnas Valley Washington Custer Arthur	. 176	1,002 063 569 884	Chadron Chambers Chapman Ohappell Chester	Dawes Holt Deuel Thayer Merrick	4, 687 395 274 1, 297 539 464	4, 262 388 204 1, 093 634 454	Eustis Ewing. Exeter Fairbury. Fairfield. Fairmont.	- Holt - Fillmore - Jefferson	705 747 6, 395 503 729	681 641 6, 304 640 810
Ashland Ashton Atkinson Atlanta Auburn	Holt Phelps Nemaha	1, 372 147 3, 422	1,709 488 1,850 173 3,639	Clarks Clarkson Clatonia Clay Center Clearwater Clinton	Colfax Gage Clay Antelope Sheridan	764 192 824	829 194 715 568 119	Falls Oity Farnam Filley Firth Fordyce	Richardson Dawson		323
Aurora. Avoca. Axtoll Ayr Bancroft	Cass Kearney Adams Cuming	- 196 352 121	2, 419 197 295 152 599 132	Coly Coleridge Colon Columbus	Cherry Cedar Saunders	296 621 127 8,884 302	375 627 88 7, 632 408	Fort Calhoun Foster Franklin Fremont Friend	Washington Pierce Franklin Dodge	314 114 1,602 14,762 1,148	128 1,272 11,862
Barada Barneston Bartlett Bartley Bassett	Gage Wheeler Red Willow Rock	208 145 399 1,066	132 219 176 380 931 702	Concord Cook Cordova Cornlea	Dixon Johnson Seward Platte	194 332 147 - 69	242 305 188 67 307	Fullerton Funk Gandy Garland Garrison	Phelps Logan Seward	- 88	120 169 205
Battle Creek Bayard Bazile Mills Beatrice Beaver City		1,869 46 11,813 913	2, 121 76 10, 882 1, 016	Cotesfield Cowles Cozad Crab Orchard	Howard Webster Dawson Johnson	2,910 120	218	Geneva. Genoa. Gering. Gibbon. Gilead.	Scotts Bluff	. 1,06	5 1,231 2 3,104 3 830 9 148
Beaver Crossing Bee Beemer Belden Belgrade	Cedar Nance	160 612 192 284		i Crawford Creighton Creston Crete	Rnox Platte	1, 401 228 3, 692 630	3,038	Giltner Glenville Goehner Gordon Gothenburg	Seward	- 28 6 - 2,05	$egin{array}{c c} 1 & 285 \ 7 & 125 \ 8 & 1,967 \end{array}$
Bellevuc Bellwood Belvidere Benedict Benkelman	Thayer York Dundy	389 274 200 1, 513	$ \begin{array}{c cccc}  & 43 \\  & 32 \\  & 22 \\  & 2 \\  & 1,44 \\ \end{array} $	4 Crookston 5 Culbertson 1 Ourtis 9 Oushing Dakota City	Hitchcock		815 952 102 8 477	Grainton Grand Island Grant Greeley Center	Hall	22, 68	1 100 2 19,130 1 89 37 89
Bennet 1 Bennington Bonson-West Dodg Acres (uninc.). Bertrand Bertrand	Douglas Douglas Phelps	1,89	$   \begin{bmatrix}     5 & 32 \\     2 & \\     4 & 61   \end{bmatrix} $	6 Dalton Danbury Dannebrog 5 Darr	Howard Dawson Thayer	218 318 31 31 31 31 31 31 31 31 31 31 31 31 31 31 31 31 31 31 31 31 31 31 31 31 31 31 31 31 31 31 31 31 31 31 31 31 31 31 31 31 31 31 31 31 31 31 31 31 31 31 31 31 31 31 31 31 31 31 31 31 31 31 31 31 31 31 31 31 31 31 31 31 31 31 31 31 31 31 31 31 31 31 31 31 31 31 31 31 31 31 31 31 31 31 31 31 31 31 31 31 31 31 31 31 31 31 31 31 31 31 31 31 31 31 31 31 31 31 31 31 31 31 31 31 31 31 31 31 31 31 31 31 31 31 31 31 31 31 31 31 31 31 31 31 31 31 31 31 31 31 31 31 31 31 31 31 31 31 31 31 31 31 31 31 31 31 31 31             	3 230 3 379 9 18 9 450	Gretna Gretna Gross Guide Rock	Sarpy Boyd Webster	26 43 2 67	17 35 18 48 29 2 76 59
Big Springs Bladen Blair Bloomfield Bloomington	Webster Washington Knox	3,81	$     \begin{array}{c cccccccccccccccccccccccccccccccc$	2 David City 9 Dawson 7 Daykin 1 Decatur	Jefferson Burt	2,32 30 15 80	1 2,273 9 39 7 16 8 90	2 Gurley Hadar 5 Haigler 5 Hallam Hamlet	Lancaster Hayes	11 39 11 11	29 13 98 50 72 16 54 29
Blue Hill. Blue Springs Boys Town Bradshaw Brady	Douglas York	58 97 31	1 68	1 Desbler 14 Deweese 19 De Witt 10 Dickens	Clay Saline Lincoln	1,06 11 52		7 Hampton 4 Harbine 0 Hardy 5 Harrison • Hartington	Nuckolls Sioux Cedar	3 4 1,6	
Brainard Brewster Bridgeport Bristow Broadwater	Butler Blaine Morrill Boyd Morrill	1,6	39 31 1, 5 46 • 1	88 Dodge 44 Doniphan	Dixon Dodge Hall		70 19 59 22 33 65 12 30	0 Harvard 6 Hastings 6 Hayes Center 5 Hay Springs Hazard 8	Hayes Sheridan Sherman	20, 2 1, 0	211   15, 1 361   3 101   8 130   1 125   1
Brock Broken Bow Brownville Brule Bruning	Keith Thayer	3,3	96 2,9 57 5 30 3 46 2	81    Dubois 74    Dunbar 32    Duncan	Pawnee Otoe Platte	2 2 2 2 2 2	13 23 36 31 28 33 28 24 54 2	Henderson	Box Butte York Furnas	2,1	946 536 130 171 380
Bruno Brunswick Burchard Burr Burr Burton		2	00 2 01 2 91 1	89    Dwight	Cass Dawson	22 22 1 7	18 2 55 2 88 2	72 Henry P4 Herman 80 Hershey 71 Hickman 08 Hildreth	Lincoln Lancaster Franklin		573 279 374

1 Bennet returned in 1940 as Bennett?

# NEBRASKA

# Table 7.—POPULATION OF ALL INCORPORATED PLACES AND OF UNINCORPORATED PLACES OF 1,000 OR MORE 1950 AND 1940—Con.

City, village, or unin- corporated place	County	1950	1940	City, village, or unin- corporated place	County	1950	1940	City, village, or unin- corporated place	County	1950	1940
Holbrook Holdrege Holstein Homer Hooper	Furnas Phelps Adams Dakota Dodge	398 4, 381 187 345 859	441 3, 360 241 477 802	Monroe Moorefield Morrill Morse Bluff Mullen	Platte Frontier Scotts Bluff Saunders Hooker	269 58 849 142 652	315 97 877 170 725	Red Oloud Republican City Reynolds Richland Rising Olty	Webster Harlan Jefferson Colfax Butler	1, 744 580 166 141 374	$1,610 \\ 331 \\ 211 \\ 160 \\ 420$
Hordville Hoskins Howard City Howells. Hubbard	Colfax	116 171 167 784 145	160 212 228 861 188	Murdock Murray Naper Naponee Nebraska City	Cass Cass Boyd Franklin Otoe	225 244 188 391 6, 872	199 209 195 272 7, 839	Riverdale Riverton Roca Rockville Rogers	Buffalo Franklin Lancaster Sherman Colfax	134 348 105 164 113	121 390 127 233 121
Hubbell Humboldt Humphrey Huntiey Huskerville (uninc.)	Richardson	199 1, 404 761 98 2, 717	250 1,386 841 148	Nehawka Neligh Nelson Nemaha Nemaha	Cass Antolope Nuckolls Nemaha Cherry	272 1,822 806 288 24	353 1, 796 963 379 125	Rosalie Roseland Royal Rulo Rushville	Thurston Adams. Antelope Richardson Sheridan	212 154 157 639 1, 266	250 187 193 808 1,125
Hyannis Imperial Indianola Inman Ithaca	Red Willow Holt	432 1,563 738 237 140	449 1, 195 800 206 139	Newcastle Newman Grove Newport Nickerson Niobrara	Dixon Madison Rock Dodge Knox	426 1,004 207 140 577	447 1, 036 275 159 629	Ruskin St. Edward St. Helena St. Paul Salem	Nuckolls Boone Cedar Howard Richardson	214 917 77 1,676 341	223 893 92 1, 571 380
Jackson Jansen Johnson Johnstown Julian	Jefferson Nemaha Brown	200 244 262 109 123	226 255 301 173 136	Nora Norfolk Norman North Bend North Loup	Nuckolls Madison Kcarney Dodge Valley	$\begin{array}{r} 88\\11,335\\68\\906\\526\end{array}$	119 10,490 98 1,003 567	Sargent. Saron ville. Schuyler Scotia. Scottsbluff	Custer Clay Colfax Greeley Scotts Bluff	818 87 2, 883 474 12, 858	847 124 2, 808 453 12, 057
Juniata Kearney Kenesaw Kennard Kilgore	Buffalo Adams Washington	365 12, 115 584 273 189	338 9, 643 551 815 173	North Platte Oak Oakdale Oakland Obert	Lincoln Nuckolls Antelope Burt Cedar	15, 433 131 502 1, 456 91	12, 429 177 561 1, 380 112	Scribner Seneca Seward Shelby Shelton	Dodge Thomas Seward Polk Buffalo	$913 \\ 219 \\ 3, 154 \\ 624 \\ 1, 032$	904 255 2, 820 027 983
Kimball Lamar Laurel Lawrence Lebanon	Chase Cedar Nuckolls	2, 048 81 944 376 213	1, 725 120 861 445 238	Oconto. Octavia Odell Ogalkala. Ohiowa.	Custer Butler Gage Keith Fillmore	258 103 420 3, 456 253	260 151 404 3, 159 326	Shickley Sholes Shubert Sidney Silver Orcek	Fillmore Wayne Richardson Cheyenne Merrick	316 32 295 4, 912 444	342 72 404 3, 388 421
Leigh Leshara Lewellen Lewiston Lexington	Garden Pawnee Dawson	551 61 510 94 5, 068	575 84 532 158 3, 688	Omaha O'Neill Ong Orchard Ord	Antelope	251, 117 3, 027 173 458 2, 239	223, 844 2, 532 193 493 2, 240	Smithfield Snyder South Bend South Sloux City Spalding	Gosper Dodge Cass Dakota Greeley	102 369 100 5, 557 713	158 305 100 4, 556 830
Liberty. Lincoln Lindsay. Linwood Litchfield	Platte Butler	246 98, 884 247 168 337	340 81, 984 332 247 412	Ordville (uninc.) Orleans Osceola Oshkosh Osmond	Harlan	1,124	815 1,039 910 796	Spencer Sprague Springfield Springview Stamford	Boyd Lancaster Sarpy Keya Paha Harlan	540 110 377 298 265	035 121 370 347 260
Lodgepolo Long Pine Loomis. Lorton Louisville	Phelps	555 567 218 75 1,014	479 824 249 65 977	Otoe Overton Oxford Page	Otoe Dawson Furnas Harlan Holt Hayes	497  } 1, 270  275	298 491 1, 141 335	Stanton Staplehurst Stapleton Steele City Steinauer	Stanton Seward Logan Jefferson Pawnee	1, 403 224 363 214 141	1, 526 234 899 291 207
Loup City Lushton Lyman Lynch. Lyons	Scotts Bluff Boyd	1, 508 60 666 440 1, 011	1, 675 126 672 487 1, 033	Palisade Palmer Palmyra Panama Panallen	Hitchcock Merrick Otoe Lancaster	434 372 168	799 516 401 174 763	Stella Sterling Stockham Stockville Strang	Richardson Johnson Hamilton Frontier Fillmore	324 547 82 181 100	806 640 197 238 110
McCook. McCool Junction McGrew McLean Madison	Scotts Bluff	297 105	6, 212 272 139 82 1, 812	Papillion Pawnee Oity Paxton Pender Peru Potersburg Phillips	Keith	606	1,647 551 1,135 1,024 657	Stratton Stromsburg Stuart Sumner Superior	Hitehcock Polk Holt Dawson Nuckolls	628 1, 231 785 267 3, 227	630 1, 127 760 296 2, 650
Madrid Magnet Malcolm Malmo Marquette	Lancaster Saunders Hamilton	879 115 93 151 218	410 152 121 167 245	Phillips Pickrell Pierce. Pilger Plain view. Plain view.	Gara	190 161 1,167 512	205 170 1, 249 537	Surprise Sutherland Sutton Swanton Syracuso	Butler Lincoln Clay Saline Otoe	1,353 203 1,097	228 862 1, 403 233 982
Marsland Martinsburg Maskell Mason City Maxwell	Dixon Dixon Custer Lincoln	84 305	123 105 138 396 480	Plattsmouth Pleasant Dale	Cass Seward Buffalo	4, 874 163 188	1, 411 509 4, 268 140 235	Table Rock Talmago Tamora Tarnov Taylor	Pawnee Otoe Seward Platte Loup	513 398 91 74 311	562 423 131 98 849
Maywood Mead Meadow Grove Melbeta Memphis	- Saunders - Madison - Scotts Bluff	461	426 260 479 145 103	Plymouth Polk Ponca Poole Posen Posen	Jefferson Polk Dixon Buffalo Howard	508 893 33 172	434 493 1,003 72 200	Tecumseh Tekamah Terrytown Thayer Thedford	Johnson Burt Scotts Bluff York Thomas	1,930 1,914 228 90 275	1, 925
Merna Merriman Milford. Millard. Miller	- Cherry - Seward - Douglas - Buffalo	- 260 951 391 179	414 321 759 315 205	Potter Prague Preston Primrose Prosser	Richardson	. 396 . 81 . 154 . 81	387 385 120 176 99	Thurston Tilden Tobias Trenton	Thurston {Antelope Madison Saline Hitchcock	1,033 240 1,239	984 
Milligan Minataro Minden Mitchell Monowi	Fillmore Scotts Bluff Kearney Scotts Bluff Boyd	367 890 2,120 2,101 67	392 1, 125 1, 848 2, 181 99	Prosser Ragan Ralston * Randolph Ravenna Raymond	Cedar Buffalo	1,300 1,029	163 834 1,094 1,429 199	Trumbull Uehling Ulysses Unadilla	Adams Clay Butler Otoe	250 374	253 420

# Table 7.—POPULATION OF ALL INCORPORATED PLACES AND OF UNINCORPORATED PLACES OF 1,000 OR MORE:1950 AND 1940—Con.

City, village, or unin- corporated place	County	1950	1940	City, village, or unin- corporated place	County	1950	1940	City, village, or unin- corporated place	County	1950	1940
Union Upland Utica Valentino Valley	Seward Cherry	277 251 550 2, 700 1, 113	364 317 539 2, 188 985	Walthill Washington Waterbury Waterloo Wauneta	Thurston Washington Dixon Douglas Chase	958 55 141 382 926	1, 204 84 164 381 770	Wilber Wilcox Wilsonville Winnebago Winnetoon	Saline Kcarney Furnas Thurston Knox	1, 356 296 327 684 120	1, 355 310 382 800 141
Valparaiso Venango Verdel Verdigre Verdon	Perkins Knox	233-	403 214 108 556 397	Wausa Waverly Wayne Weeping Water Wellfleet	wayne	310	732 306 2,719 1,139 111	Winside Winslow Wisner Wolbach Wood Lake	Dodge Cuming Greeley	454 138 1, 233 442 238	451 130 1, 256 523 323
Virginia	York Saunders Dixon Wayne	$ \begin{array}{c} 113\\ 180\\ 3,128\\ 1,027\\ 361 \end{array} $	144 203 2, 648 961 335	Western	Saline. Lancaster Saunders Cuming Dawes	345	437 277 371 2, 510 154	Wood River Wymore York Yutan	Gage Cedar	858 2, 258 233 6, 178 287	829 2, 457 416 5, 383 268

### Table 8.-POPULATION OF CITIES OF 5,000 OR MORE, BY WARDS: 1950

City and ward	Popula- tion	City and ward	Popula- tion	City and ward	Popula- tion		opula- tion
Alliance	7,891 2,311 2,317 1,426 1,837 11,813 2,578 2,869 2,869 1,935 4,431 8,884 2,214 1,535 3,004 2,129 6,395	Fremont—Con, Ward 3	2, 633 3, 166 22, 682 4, 591 6, 605 3, 100 8, 386 20, 211 6, 038 5, 661 2, 194 6, 318 12, 115 1, 939 2, 638	Lincoln—Con, Ward 5	8, 632 12, 198 8, 520 8, 571 10, 589 10, 585 1, 6, 249 7, 678 1, 982 1, 464 2, 291 1, 941 1, 941 1, 951 1, 768 1, 778 1, 778 2, 030	Ward 1	251, 117 23, 868 19, 491 17, 498 9, 016 19, 493 13, 629 23, 754 26, 840 27, 485 22, 832 28, 374 18, 838 12, 858 2, 768 4, 857 2, 399 2, 834
Ward 1	1, 668 1, 472 1, 514 1, 741 6, 203 2, 321 1, 954 1, 928 14, 762 4, 804 4, 159	Ward 3	4,620 2,918 5,068 1,701 2,241 1,126 98,884 4,478 6,373 5,900 4,629	Ward 4           Norfolk	2,030 11,335 3,025 2,559 2,559 3,157 15,433 3,505 4,316 3,016 4,596	South Sioux City           Ward 1           Ward 2           Ward 3           Ward 3           York           Ward 1           Ward 2           Ward 3           Ward 1           Ward 2           Ward 3           Ward 4	5, 557 2, 465 1, 640 1, 446 6, 178 2, 199 1, 523 1, 090 1, 360

energi - La Carlo de Carlo de Carlos de Las de Las de Carlos de Carlos de Las de Carlos de C Carlos de Carlos de Carlos de Carlos de Carlos de Carlos de Carlos de Carlos de Carlos de Carlos de Carlos de C Carlos de Carlos de Carlos de Carlos de Carlos de Carlos de Carlos de Carlos de Carlos de Carlos de Carlos de C

27-21

#### o provinské podkovařské a král slove

anda a adaptida da sebalte da serier aprelar (director a la color da sebalte) 1999 - Nederlande en serier da serier de serier a construction de la color de serier di 1999 - Nederland da adaptida da serier de serier da serier de serier de serier de serier de serier de serier 2007 - Nederland de serier de serier de serier de serier de serier de serier de serier de serier de serier de s

#### Table 9.--POPULATION OF URBANIZED AREAS: 1950

Area	Population	Area	Population
LINCOLN URBANIZED AREA The area In Lincoln eity Outside city The urbanized area includes the following minor civil division and pai of minor civil divisions: Lancaster County (part) Garfield precinct (part) Lincoln precinct (part) West Lincoln precinct (part) West Lincoln precinct (part) West Lincoln precinct (part) Yankee Hill precinct (part) OMAHA URBANIZED AREA The area In Omaha city Outside city The urbanized area includes the following minor civil divisions and pai of minor civil divisions:		OMAHA URBANIZED AREA—Con.         In Nebraska—Con.         Douglas County—Con.         Loveland precinct (part).         May precinct (part)	251, 117 2, 338 1, 367 1, 300 876 573 300 47, 14 47, 14 (1) 46, 61
In Nebraska		SIOUX CITY, IOWA, URBANIZED AREA	
Douglas County (parl) Ashland precinct (part) Beachwood precinct (part) Benson precinct (part) Dundee precinct (part) Florence precinct (part)	1,507	That part of the area in Nebraska 2         The part of the urbanized area includes the following minor civil division:         Dakota County (part)	5, 55 5, 55 5, 55

¹ No population reported for that part of minor civil division in urbanized area.
² For the description, map, and population of the entire Sioux City, Iowa, Urbanized Area, see table 9 and accompanying map of corresponding report for Iowa.

#### URBANIZED AREA MAPS

The Lincoln and Omaha Urbanized Areas, for which statistics are shown in table 9, are depicted in the following maps. The shaded areas, in combination, comprise the urbanized area. To assist in locating the exact external boundaries of the area, each

boundary feature (street segment, political boundary, or other) has been assigned a number. The boundary segments thus numbered are shown on the map and the features to which they apply are presented in the following key.

#### KEY TO NUMBERED BOUNDARY SEGMENTS

#### Lincoln Urbanized Area

(1) Corporate limits of Lincoln, (2) Lancaster-North Bluff precinct line, (3) property line of Union Airport, (4) corporate limits of Lincoln, (5) Grant-Yankee Hill precinct line, (6) Pioneers Blvd., (7) property line of St. Thomas Orphan Home, (8) corporate limits of Lincoln, (9) property line of Sherman Field Baseball Park, (10) 1st St., (11) corporate limits of Lincoln, (12) unnamed street, (13) Burlington Ave., (14) private road, (15) property line of stockyards, (16) south track of C. B. & Q. R. R. yard, (17) north track of C. B. & Q. R. R. yard, (17) north track of C. B. & Q. R. R. yard, (17) north track of C. B. & Q. R. R. (21) extension of 5th Ave., (22) Salt Lake, (23) property line of Capitol Beach Amusement Park, (24) Capitol Beach Blvd., (25) West "Q" St. and West "Q" St. extension, (26) C. B. & Q. R. R., (27) property line of Chase Plow Co., (28) West "P" St., (29) C. B. & Q. R. R., (30) West "O" St., (31) corporate limits of Lincoln, (32) Garfield-West Lincoln precinct line, (33) Holstein County Rd., (34) 1st St., (35) New Oak Creek Channel, (36) corporate limits of Lincoln, (37) Salt Creek, (38) Cornhusker Hwy. (U. S. Hwy. 6 and 77), (39) Lancaster-West Lincoln township line. ship line.

#### Omaha Urbanized Area

Main urbanized part: (1) Corporate limits of Omaha, (2) Hartman Ave., (3) 4th St., (4) Fort St., (5) corporate limits of Omaha, (6) levee of Missouri River, (7) I. C. R. R. bridge, (8) corporate limits of Council Bluffs, (9) property lines of Lakeview

DUNDARY SEGMENTS
Park and Greenwood Park, (10) corporate limits of Council Bluffs, (11) property line of St. Joseph's Cemetery, (12) property line of Cedar Lawn Cemetery, (13) property line of Memorial Park Cemetery, (14) Gleason Ave., (15) corporate limits of Council Bluffs, (16) corporate limits of Omaha, (17) River Dr., (18) Belle-view Blvd., (19) Center St., (20) Railroad Ave., (21) Corporate limits of Omaha, (22) C. R. I. & P. R. R., (23) Chandler Rd., (24) Evans St., (25) corporate limits of Omaha, (26) 44th St., (27) "Y" St., (28) C. B. & Q. R. R., (29) 48th St., (30) "Y" St., (31) 56th St., (32) "S" St., (33) 57th St., (34) "Q" St., (35) 48th St., (36) "I" St., (37) 50th St., (38) U. P. R. R., (39) corporate limits of Omaha, (40) Center St., (41) Little Papillion Creek, (42) Pacific St., (43) corporate limits of Omaha, (44) 72d St., (45) Pacific St., (46) C. & N. W. R. R., (47) Dodge St., (48) corporate limits of Omaha, (49) Lafayette Ave., (50) 63d St., (51) Western Ave., (52) 65th St., (53) Charles St., (54) 66th St., (53) Blondo St., (56) Dundee-Loveland precinct line, (57) Blondo St., (58) 84th St., (59) Maple St., (60) corporate limits of Omaha, (61) Fowler Ave., (62) 60th St., (63) corporate limits of Omaha, (64) Benson-Florence precinct line, (65) property line of Forest Lawn Cemetery, (66) County Rd., (67) Young St., (68) State St. Outlying urbanized parts: (69) Main St., (70) unnamed street, (71) unnamed street, (72) Park Ave., (73) Adams St., (74) Victoria Ave., (75) Parkview Blvd., (76) Pershing Ave., (77) Tinley Ave., (73) unnamed street, (79) State Hwy. 192, (80) unnamed road and unnamed road extension, (81) Lake Manawa, (82) property line of Council Bluffs Country Club, (83) I. S. Wright Rd. (State Hwy. 367), (84) corporate limits of Ralston.

# LINCOLN URBANIZED AREA

