



NUMBER OF FARMS, FARM ACREAGE, AND SPECIFIED FARM VALUES, BY COUNTIES AND MINOR CIVIL DIVISIONS: 1930

COUNTY AND MINOR CIVIL DIVISION	Number of farms April 1, 1930	ALL LAND IN FARMS, APRIL 1, 1930, CLASSIFIED ACCORDING TO USE IN 1929							SPECIFIED FARM VALUES, APRIL 1, 1930					
		All land in farms (acres)	Crop land			Pasture land			Wood-land not used for pasture (acres)	All other land in farms (acres)	Farm land and buildings (dollars)	All farm buildings (dollars)	Farmers' dwellings (dollars)	Farm implements and machinery (dollars)
			Crops harvested (acres)	Crop failure (acres)	Idle or fallow (acres)	Flow-able (acres)	Wood-land (acres)	All other (acres)						
<b>THE STATE</b>	<b>185,255</b>	<b>90,913,367</b>	<b>18,445,306</b>	<b>284,979</b>	<b>799,407</b>	<b>2,949,303</b>	<b>3,656,160</b>	<b>2,342,444</b>	<b>1,090,143</b>	<b>2,084,725</b>	<b>2,125,083,278</b>	<b>871,133,381</b>	<b>315,743,266</b>	<b>181,787,478</b>
<b>Aitkin County</b>	<b>2,467</b>	<b>288,650</b>	<b>78,000</b>	<b>1,365</b>	<b>5,332</b>	<b>8,689</b>	<b>102,885</b>	<b>16,410</b>	<b>39,393</b>	<b>36,696</b>	<b>9,630,439</b>	<b>3,709,405</b>	<b>1,951,000</b>	<b>917,020</b>
Aitkin township	118	16,559	6,951	60	6	805	5,534	1,526	369	1,278	911,617	336,050	163,450	74,615
Bain township	19	1,845	506	4	23	74	825	180	189	44	45,400	15,750	10,215	5,950
Ball Bluff township	62	6,806	1,712	7	193	106	2,327	152	1,402	907	223,875	79,830	40,800	28,670
Balsam township	25	2,978	478	27	29	29	1,608	35	588	123	88,285	35,200	18,000	10,315
Beaver township	47	4,771	885	3	87	328	1,696	206	866	698	90,395	35,375	20,435	8,270
Clark township	74	8,268	2,544	29	298	157	2,967	109	702	1,512	234,430	105,590	50,785	28,758
Cornish township	32	3,285	870	1	44	129	1,219	243	388	391	142,875	55,200	28,700	16,420
Davidson township	11	6,227	1,378	3	77	435	788	110	3,496	117,050	23,900	8,170	7,476	
Dick township	15	1,613	261	4	5	261	450	80	190	25,680	9,925	4,000	2,700	
Esquagamah township	7	542	27	32	32	9	236	43	185	13,880	4,750	1,775	1,300	
Farm Island township	196	11,483	2,900	6	209	155	5,322	581	683	1,628	539,218	226,090	124,715	40,473
Fleming township	54	8,875	2,025	70	157	203	1,675	907	877	601	239,800	107,105	58,075	33,581
Glen township	67	7,529	1,821	64	70	133	2,898	96	1,630	815	255,885	100,400	55,275	25,580
Hagen township	62	6,663	1,174	17	37	46	2,353	185	1,442	409	181,585	82,430	55,000	13,605
Hazleton township	70	6,643	1,380	1	254	419	2,508	453	636	442	308,400	136,000	74,000	30,800
Hebron township	34	6,244	1,033	17	197	245	1,271	284	589	1,396	128,575	18,925	9,130	6,880
Hill Lake township	25	6,869	1,387	10	16	131	2,663	40	2,230	252	281,605	106,625	59,400	31,152
Idun township	59	8,662	1,909	54	62	37	3,663	245	1,646	546	335,300	129,675	70,900	32,455
Jayne township	32	6,916	2,801	90	63	82	2,029	422	1,216	1,735	217,140	76,600	37,380	13,310
Jewett township	12	1,273	217	6	6	6	373	30	564	83	30,835	11,675	6,465	3,600
Kimberly township	78	8,379	1,926	54	94	228	3,284	175	1,814	684	254,820	95,780	45,810	23,457
Lakeside township	64	7,676	1,933	67	27	286	2,768	408	1,120	447	276,800	121,610	52,500	23,580
Lee township	25	3,406	702	6	19	122	1,823	45	404	294	89,400	34,075	18,345	11,025
Lenay township	13	1,219	295	15	45	509	509	71	299	71	17,700	5,125	3,300	1,685
Libby township	19	2,360	879	15	10	226	1,272	100	594	254	98,845	36,600	19,700	13,060
Logan township	81	8,063	1,927	23	229	347	2,138	281	1,599	281	370,470	116,485	55,500	32,733
McGregor township	28	4,663	1,529	178	136	81	1,007	629	65	1,028	138,630	64,550	38,025	14,475
Macville township	35	6,304	1,332	35	266	19	2,810	28	1,371	452	103,975	37,750	21,565	6,815
Malmo township	39	6,992	1,709	19	50	578	2,569	317	1,181	549	262,275	112,575	53,825	21,780
Millward township	43	4,602	966	5	5	5	1,619	71	1,107	334	66,080	33,000	16,575	6,590
Morrison township	51	7,123	2,465	16	163	600	2,284	522	263	797	270,155	84,635	44,275	31,185
Nordland township	118	12,817	3,324	66	193	383	4,891	378	914	2,058	538,250	220,570	118,100	48,220
Pequanna township	21	1,949	465	3	13	13	584	347	174	363	36,944	10,765	6,925	3,790
Pitoy township	59	6,171	1,368	8	18	25	2,362	298	1,081	1,111	118,940	60,800	37,825	13,100
Rice River township	69	6,858	1,717	3	32	78	3,002	204	1,166	604	178,540	78,450	42,655	21,280
Ruth township	9	1,231	376	1	85	40	126	431	223	55	58,800	20,050	8,900	5,625
Salo township	61	5,417	1,775	15	319	79	1,838	228	249	894	180,610	88,700	46,995	19,459
Seavey township	31	5,603	847	3	66	66	1,686	25	1,957	416	90,670	46,875	28,125	10,385
Shamrock township	29	3,171	476	10	33	238	1,449	160	523	262	128,590	44,850	28,500	9,095
Shovel Lake township	16	1,396	379	3	30	30	683	140	139	240	24,700	10,000	6,050	2,195
Spalding township	79	7,489	1,969	70	24	123	3,676	153	1,325	786	183,350	70,675	41,100	16,215
Spencer township	119	11,281	4,001	70	438	768	3,884	510	1,285	305	498,480	198,650	104,340	48,820
Turner township	11	937	75	5	10	179	179	20	570	78	36,165	19,725	3,850	2,300
Verden township	35	3,317	826	13	30	42	998	325	592	491	88,830	28,625	16,965	10,416
Wagner township	63	8,699	1,964	54	52	42	3,697	616	1,657	569	247,200	76,950	39,415	18,805
Waukegan township	44	4,835	1,028	18	244	47	1,440	1,172	279	597	157,600	55,275	15,380	11,290
Waukegan township	31	3,720	1,067	106	327	1,037	1,037	125	391	733	136,100	55,000	30,600	12,300
White Elk township	7	831	90	70	70	330	322	19	19	19	18,500	5,800	4,125	1,660
White Pine township	16	2,664	529	35	163	2	1,064	240	324	267	32,320	12,600	8,025	3,788
Williams township	47	6,056	1,451	19	103	5	1,734	694	79	1,891	141,950	47,150	24,080	11,715
Workmen township	64	8,221	2,386	106	129	164	2,861	329	699	1,147	269,300	104,870	56,965	32,810
Frac. twp 48, range 27	9	1,366	464	6	26	5	452	52	499	62	43,715	15,370	9,100	6,660
Township 51, range 22	3	237	19	10	10	5	159	59	43	6	5,075	3,100	2,400	900
Township 51, range 25	7	806	221	4	4	39	320	84	57	184	24,100	6,275	3,110	1,775
Township 52, range 22	7	1,619	167	7	23	372	372	87	363	23,500	8,900	3,200	1,775	
<b>Anoka County</b>	<b>1,487</b>	<b>193,269</b>	<b>98,273</b>	<b>1,248</b>	<b>8,223</b>	<b>10,721</b>	<b>37,894</b>	<b>18,356</b>	<b>9,958</b>	<b>17,612</b>	<b>11,230,745</b>	<b>4,550,511</b>	<b>2,322,692</b>	<b>897,838</b>
Anoka township	144	11,406	4,807	96	1,500	770	2,609	330	820	1,074	1,162,235	473,735	301,570	55,541
Bethel township	142	21,608	10,277	170	810	781	3,934	1,867	1,008	2,161	1,046,040	426,730	212,770	101,216
Blaine township	95	17,261	8,192	63	833	1,776	2,786	1,278	979	1,324	1,162,000	471,350	212,982	119,555
Burns township	180	20,782	10,463	32	255	498	3,950	3,156	2,029	2,029	1,306,910	610,450	287,650	128,710
Centerville township	144	17,676	10,128	62	444	694	1,436	2,763	461	1,741	1,049,400	408,300	210,975	83,362
Columbus township	115	14,862	6,181	83	270	437	3,891	3,365	617	3,147	795,190	335,250	162,500	68,780
Fridley township	53	5,237	1,982	48	267	673	1,612	312	20	323	464,700	203,800	111,600	34,970
Grow township	120	15,986	6,525	86	1,068	414	4,263	1,426	1,225	950	808,280	304,750	163,150	61,835
Ham Lake township	106	15,394	6,083	329	595	1,129	3,335	1,380	1,544	909	645,880	254,900	132,750	59,700
Linwood township	63	11,269	4,277	5	745	276	2,847	1,045	930	1,144	415,780	147,405	68,460	32,815
Oak Grove township	99	17,784	8,362	67	627	570	4,963	638	1,278	1,310	779,735	320,565	156,580	59,500
Ramsey township	116	13,770	7,135	179	591	2,768	977	658	413	1,049	1,088,715	410,426	213,150	80,649
St. Francis township	33	10,974	4,914	56	187	16	4,881	110	350	451	503,910	183,450	98,575	28,360
<b>Becker County</b>	<b>2,787</b>	<b>475,518</b>	<b>218,076</b>	<b>4,904</b>	<b>14,734</b>	<b>28,628</b>	<b>114,128</b>	<b>33,233</b>	<b>22,181</b>	<b>34,642</b>	<b>17,118,039</b>	<b>5,981,615</b>	<b>2,994,173</b>	<b>1,678,288</b>
Atlanta township	66	18,749	13,054	242	1,824	2,328								

# AGRICULTURE—MINNESOTA

293

NUMBER OF FARMS, FARM ACREAGE, AND SPECIFIED FARM VALUES, BY COUNTIES AND MINOR CIVIL DIVISIONS: 1930—Continued

COUNTY AND MINOR CIVIL DIVISION	Number of farms April 1, 1930	ALL LAND IN FARMS, APRIL 1, 1930, CLASSIFIED ACCORDING TO USE IN 1929								SPECIFIED FARM VALUES, APRIL 1, 1930							
		Crop land				Pasture land			Wood-land not used for pasture	All other land in farms	Farm land and buildings	All farm buildings	Farmers' dwellings	Farm implements and machinery			
		All land in farms (acres)	Crops harvested (acres)	Crop failure (acres)	Idle or fallow (acres)	Plow-able (acres)	Wood-land (acres)	All other (acres)							(dollars)	(dollars)	(dollars)
<b>Becker County—Continued.</b>																	
Holmesville township.....	83	9,925	3,070	90	105	252	4,235	526	1,175	472	318,355	111,435	60,115	28,010			
Lake Eunice township.....	127	17,420	8,395	129	236	188	4,289	3,069	511	573	774,150	256,600	165,800	55,740			
Lake Park township.....	103	19,021	12,213	128	683	1,253	2,211	1,371	284	778	1,136,310	369,600	177,500	137,070			
Lakeview township.....	110	11,959	4,715	10	506	723	4,828	238	657	272	786,097	333,825	181,950	65,955			
Maple Grove township.....	22	3,452	691	11	35	40	1,208	1,057	228	182	79,435	11,640	6,875	4,880			
Osage township.....	71	13,757	5,988	64	198	559	6,247	202	185	314	430,700	133,775	69,250	35,118			
Pine Point township.....	37	8,620	4,993	91	255	383	1,669	176	805	248	215,825	61,900	31,750	20,000			
Riceville township.....	33	10,079	6,257	248	402	791	1,15	608	5	1,753	173,360	61,740	28,475	20,000			
Richwood township.....	140	21,557	11,107	141	112	404	6,025	1,227	1,072	1,469	1,001,461	347,235	184,510	98,702			
Round Lake township.....	20	5,103	2,138	5	33	55	1,004	-----	1,313	555	113,140	28,110	12,875	13,355			
Runeberg township.....	112	10,431	5,795	210	74	338	7,376	412	1,889	837	570,283	197,925	106,682	47,436			
Savannah township.....	25	4,890	835	11	60	5	3,057	308	490	124	115,370	37,625	22,250	7,170			
Shell Lake township.....	45	6,036	1,730	12	9	155	1,403	2,933	240	154	140,900	47,000	29,311	16,127			
Silver Leaf township.....	83	15,990	5,225	27	160	910	5,863	568	182	2,661	494,145	185,300	89,025	50,125			
Spring Creek township.....	49	10,263	5,025	394	846	531	2,105	3,05	2,142	159,545	72,950	39,400	11,900				
Spring Grove township.....	101	18,348	6,038	160	143	600	7,370	853	2,592	592	526,167	173,815	78,135	61,483			
Sugar Bush township.....	40	3,380	879	1	16	5	2,453	120	-----	112	72,780	24,150	12,360	7,820			
Toad Lake township.....	80	13,357	4,432	6	124	201	1,022	6,793	27	752	277,925	98,569	44,475	30,745			
Two Inlets township.....	39	6,757	1,817	-----	32	5	3,399	432	952	128	193,750	69,525	31,860	19,470			
Walworth township.....	71	20,059	14,390	351	966	2,069	15	913	66	1,359	578,865	128,050	68,400	47,730			
White Earth township.....	81	17,606	7,278	379	1,307	830	2,842	1,789	991	2,762	465,325	144,025	74,050	41,041			
Wolf Lake township.....	61	10,093	2,899	110	172	148	5,329	345	860	230	229,370	96,100	55,500	30,109			
<b>Beltrami County.....</b>	<b>2,083</b>	<b>285,842</b>	<b>68,137</b>	<b>1,176</b>	<b>5,273</b>	<b>8,177</b>	<b>61,789</b>	<b>16,187</b>	<b>53,224</b>	<b>21,879</b>	<b>7,387,073</b>	<b>2,720,496</b>	<b>1,474,750</b>	<b>823,582</b>			
Alaska township.....	34	0,380	1,075	48	150	757	1,540	1,115	885	810	159,100	62,100	34,570	10,826			
Battle township.....	25	3,888	901	-----	50	-----	1,342	950	528	82	90,900	29,150	20,450	12,432			
Bemidji township.....	102	9,929	3,685	54	30	953	4,227	209	379	392	633,880	278,360	157,650	63,485			
Benville township.....	49	10,619	4,532	131	513	595	1,429	1,387	716	1,316	313,786	80,550	44,525	25,870			
Big Grass township.....	13	3,130	989	0	150	120	770	120	200	-----	18,975	4,325	8,545				
Birch township.....	22	1,964	393	12	11	8	394	-----	915	231	38,030	11,040	7,660	4,215			
Brook Lake township.....	16	1,530	240	-----	6	258	5	872	149	-----	25,680	6,920	3,060				
Buzzle township.....	88	10,278	2,409	1	28	4	6,359	251	940	226	297,530	85,005	56,839	22,565			
Corman township.....	30	7,437	1,689	28	50	136	3,542	30	1,794	168	159,900	64,400	36,785	21,055			
Durand township.....	61	3,873	703	41	133	89	1,113	261	196	196	118,822	40,897	25,659	12,775			
Eckles township.....	58	7,653	1,453	27	349	173	3,094	35	1,664	361	193,700	87,550	35,030	18,385			
Eland township.....	18	1,867	361	2	24	-----	848	-----	848	23	31,600	11,130	4,385	5,150			
Frohn township.....	93	10,257	2,871	25	72	597	4,716	248	1,270	458	454,005	181,530	107,050	47,292			
Grant Valley township.....	72	10,539	3,222	-----	292	535	3,781	1,535	636	538	327,862	132,315	69,265	40,885			
Hagall township.....	47	5,350	999	-----	6	37	1,467	720	1,975	146	178,500	71,960	40,725	17,690			
Hamre township.....	32	5,739	2,278	95	154	449	1,149	247	399	468	85,400	44,180	23,050	14,295			
Hines township.....	55	7,654	1,648	9	70	87	2,972	196	1,182	1,490	296,635	131,410	76,270	31,098			
Hornet township.....	55	7,433	1,690	37	43	10	3,180	17	2,383	73	175,200	47,085	25,025	11,705			
James township.....	43	5,987	1,582	90	49	314	2,066	457	1,035	264	173,950	68,200	34,175	19,880			
Kellher township.....	34	3,998	1,263	42	41	22	1,327	-----	1,174	129	83,900	19,835	9,410	10,220			
Kong township.....	18	3,474	468	3	116	99	404	325	649	1,420	58,200	13,150	6,225	8,725			
Lammers township.....	65	0,207	3,014	5	172	104	3,590	359	1,726	237	817,295	116,005	59,050	27,840			
Langor township.....	32	4,290	990	5	23	37	1,785	28	1,317	105	76,280	25,300	12,650	9,215			
Lee township.....	22	5,129	1,868	94	696	305	808	220	326	822	84,050	29,675	17,480	13,860			
Liberty township.....	67	8,995	2,605	-----	21	41	3,731	785	1,237	575	276,450	109,600	51,800	33,700			
Maple Ridge township.....	40	4,172	994	-----	39	84	1,225	702	332	796	100,615	54,745	27,230	9,125			
Moose Lake township.....	27	0,391	1,014	144	45	34	1,145	138	1,333	138	62,960	24,410	13,375	8,330			
Neish township.....	46	0,831	1,282	18	22	69	3,438	215	3,438	257	105,050	18,520	10,330	9,510			
Northwest township.....	66	0,945	1,033	10	142	164	2,003	656	539	908	268,960	81,450	40,500	24,753			
Northern township.....	19	5,531	1,463	2	15	10	1,724	498	1,049	499	225,450	112,600	62,650	26,319			
Northwood township.....	67	2,825	771	3	10	5	1,534	301	638	673	31,930	6,125	3,620	5,885			
Obrien township.....	17	0,177	674	2	36	-----	1,003	32	460	8	42,840	19,400	9,815	8,790			
Port Hope township.....	61	2,084	1,543	15	173	308	1,903	131	359	1,147	215,275	63,360	37,150	18,094			
Quiring township.....	26	3,853	771	18	48	130	1,749	61	945	130	60,300	26,550	12,300	10,825			
Red Lake township.....	17	2,290	278	4	41	18	464	235	934	321	43,800	8,300	5,300	5,420			
Roosevelt township.....	76	9,336	2,188	42	202	91	3,616	238	1,627	1,247	182,968	59,450	30,850	15,130			
Shooks township.....	22	2,670	558	-----	28	14	928	-----	1,060	82	78,855	33,000	15,825	8,910			
Shooley township.....	40	5,215	1,189	11	9	20	2,390	-----	1,468	128	123,400	47,450	23,650	22,300			
Spruce Grove township.....	22	4,624	1,449	11	464	531	858	73	875	363	58,000	26,500	18,975	8,075			
Spangerson township.....	21	3,321	799	5	16	182	805	122	1,189	202	52,850	22,450	13,709	9,405			
Sugar Bush township.....	24	2,894	322	10	5	45	978	-----	1,411	125	71,685	14,640	8,509	5,180			
Summit township.....	50	5,578	1,514	27	39	45	2,061	122	634	236	174,300	55,410	29,350	14,850			
Taylor township.....	47	4,483	1,098	36	74	1,423	924	790	138	138	129,875	44,590	24,300	14,585			
Ten Lake township.....	27	3,035	817	18	28	10	1,505	131	911	125	70,960	26,000	11,525	7,075			
Turtle Lake township.....	46	5,238	867	4	45	219	1,439	187	1,506	996	148,300	45,310	25,150	12,217			
Turtle River township.....	49	5,118	1,238	-----	105	68	1,534	103	1,490	281	152,800	46,550	26,180	12,435			
Waskish township.....	18	2,474	202	-----	136	13	479	394	968	262	34,490	11,200	5,500	4,675			
Winner township.....	3	473	54	-----	30	-----	70	30	64	235	3,900	1,100	550	675			
Woodrow township.....	40	5,900	1,541	-----	35	2,208	961	908	247	132,080	54,650	26,400	18,465				
Yale township.....	5	840	161	23	30	108	155	165	198	7	7,260	2,250	1,350	700			
Township 186, range 35.....	10	1,600	302	3	20	35	378	-----	663	199							

NUMBER OF FARMS, FARM ACREAGE, AND SPECIFIED FARM VALUES, BY COUNTIES AND MINOR CIVIL DIVISIONS: 1930—Continued

COUNTY AND MINOR CIVIL DIVISION	Number of farms April 1, 1930	ALL LAND IN FARMS, APRIL 1, 1930, CLASSIFIED ACCORDING TO USE IN 1929								SPECIFIED FARM VALUES, APRIL 1, 1930				
		All land in farms (acres)	Crop land			Pasture land			Wood-land not used for pasture (acres)	All other land in farms (acres)	Farm land and buildings (dollars)	All farm buildings (dollars)	Farmers' dwellings (dollars)	Farm implements and machinery (dollars)
			Crops harvested (acres)	Crop failure (acres)	Idle or fallow (acres)	Plow-able (acres)	Wood-land (acres)	All other (acres)						
<b>Big Stone County</b>	<b>1,126</b>	<b>303,466</b>	<b>226,926</b>	<b>4,971</b>	<b>8,704</b>	<b>23,613</b>	<b>2,643</b>	<b>17,674</b>	<b>1,742</b>	<b>22,893</b>	<b>16,651,711</b>	<b>4,252,712</b>	<b>1,967,975</b>	<b>1,648,937</b>
Akron township	130	32,664	23,100	140	838	1,243	161	3,117	404	3,641	1,768,835	438,000	204,655	155,049
Almond township	90	22,639	16,337	146	736	1,497	181	1,204	148	2,370	1,040,500	326,400	183,100	116,300
Artichoke township	90	19,245	14,694	239	423	1,217	71	1,415	39	1,237	1,045,085	307,250	135,250	124,901
Big Stone township	81	15,979	14,416	128	219	929	208	2,220	177	1,673	1,190,303	370,051	183,650	83,220
Browns Valley township	92	28,233	22,562	221	400	2,499	68	1,596	25	1,422	1,635,500	315,500	137,620	136,550
Foster township	77	20,155	15,112	30	964	862	893	1,216	244	854	1,059,298	233,900	102,150	97,280
Graceville township	66	20,069	13,878	1,777	505	1,922	191	637	41	1,058	1,105,480	325,900	130,450	119,275
Malta township	66	20,555	13,585	423	1,829	1,888	293	322	90	1,503	1,232,467	316,275	142,350	119,041
Moonshine township	69	22,500	15,538	1,048	1,313	2,901	40	1,036	1	1,037	1,206,350	306,525	127,000	107,650
Odenosa township	84	22,190	15,399	66	1,131	4,204	19	371	25	1,974	1,087,550	302,550	149,250	112,720
Ortonville township	42	5,923	4,193	55	239	713	154	183	8	350	407,160	128,970	85,750	23,060
Otrey township	75	22,289	16,364	226	483	1,452	138	1,875	272	1,479	906,495	211,625	87,400	101,290
Prior township	99	26,119	19,847	257	67	2,462	292	1,703	235	1,655	1,313,996	412,056	191,300	145,411
Teoga township	65	20,873	16,543	215	486	1,424	33	369	33	1,673	1,041,700	226,080	108,150	103,800
<b>Blue Earth County</b>	<b>3,112</b>	<b>455,193</b>	<b>309,415</b>	<b>2,700</b>	<b>2,132</b>	<b>40,945</b>	<b>33,604</b>	<b>39,402</b>	<b>4,353</b>	<b>23,452</b>	<b>47,361,161</b>	<b>13,988,277</b>	<b>6,586,235</b>	<b>8,981,745</b>
Beauford township	127	21,984	14,298	235	19	1,153	807	3,780	69	1,323	2,233,500	674,030	344,320	181,490
Butternut Valley township	144	22,755	16,169	49	133	1,434	306	3,181	57	1,226	2,402,875	570,800	270,540	175,840
Camden township	59	10,737	6,633	12	10	623	2,183	454	468	354	977,310	128,700	66,600	77,990
Ceresco township	112	21,413	15,955	274	53	1,763	2,012	1,178	279	819	1,613,080	468,810	181,995	163,618
Danville township	129	22,129	16,965	93	40	2,601	960	715	64	761	2,067,500	488,425	198,950	133,531
Decoria township	151	21,420	14,188	19	10	2,204	2,458	1,041	265	1,235	2,313,640	802,825	363,300	220,200
Garden City township	131	20,326	13,983	174	63	1,281	2,138	1,465	236	1,086	2,148,400	670,400	289,800	154,887
Janestown township	82	8,913	5,391	13	20	2,249	158	99	28	955	920,300	355,200	146,700	98,140
Juston township	153	23,874	16,127	255	193	2,583	1,264	2,014	262	1,176	2,506,916	740,300	319,150	198,239
Le Roy township	169	19,970	13,614	127	41	832	1,106	2,945	220	1,085	2,577,285	764,500	327,000	234,442
Line township	97	11,465	6,566	3	110	125	1,226	2,462	282	691	1,229,620	416,350	193,700	135,050
Lincoln township	101	20,969	15,228	159	300	1,746	136	2,368	33	1,019	1,754,215	419,650	190,850	140,250
Lyra township	154	22,184	15,180	308	255	2,951	1,686	1,489	350	865	2,444,480	781,850	369,350	187,182
McPherson township	151	21,766	15,300	22	22	1,275	493	3,591	20	858	2,172,910	630,050	294,000	167,181
Mankato township	298	22,433	13,286	2	243	3,066	2,468	430	1,615	3,301,840	1,463,082	781,575	275,664	
Mapleton township	123	22,530	14,390	803	198	4,707	619	1,050	57	726	2,162,475	695,500	318,600	229,500
Medo township	124	22,108	14,289	41	20	3,163	1,137	2,460	114	944	2,072,970	633,575	271,300	180,950
Pleasant Mound township	190	23,212	17,177	10	84	1,742	222	3,160	13	1,264	2,200,320	596,605	287,600	177,425
Rapidan township	196	21,961	13,718	39	166	1,686	4,575	440	388	1,489	2,071,500	664,400	345,300	198,156
Shelby township	118	21,469	15,460	30	43	2,085	1,896	480	5	1,400	2,811,550	578,500	282,300	188,450
South Bend township	88	9,560	5,941	40	39	511	1,532	1,109	498	420	1,029,180	303,725	162,350	112,600
Sterling township	129	20,967	14,828	14	90	2,282	1,887	785	52	969	2,001,550	597,800	257,475	180,735
Verona Center township	136	21,620	13,900			2,026	1,107	667	163	1,163	2,148,155	488,400	303,350	167,155
<b>Brown County</b>	<b>2,195</b>	<b>376,813</b>	<b>265,439</b>	<b>2,694</b>	<b>1,967</b>	<b>25,543</b>	<b>13,879</b>	<b>40,181</b>	<b>4,408</b>	<b>23,381</b>	<b>35,055,348</b>	<b>9,184,065</b>	<b>4,017,075</b>	<b>2,927,891</b>
Albin township	130	22,462	15,912	32	58	2,285	66	1,474	54	2,501	2,302,355	607,205	255,000	171,340
Bashaw township	109	22,287	16,639	28	15	1,173	31	3,582	76	1,713	1,947,351	553,375	249,150	168,245
Burnstown township	128	21,707	16,219	204	15	1,373	561	2,328	51	956	2,373,595	616,675	304,350	244,650
Cottonwood township	173	24,576	15,149	299	43	1,017	2,440	2,674	466	2,497	2,411,350	688,900	337,320	232,265
Eden township	132	27,623	18,737	63	498	2,963	1,110	2,424	385	963	2,529,470	617,425	264,350	167,755
Home township	181	31,659	21,384	118	11	1,798	2,327	2,917	1,103	2,012	3,498,050	902,200	375,550	297,114
Lake Hanska township	135	22,526	16,694	190	215	1,366	563	1,954	191	1,433	2,354,780	754,730	324,550	211,337
Leavenworth township	117	22,379	15,268	510	140	1,028	1,425	2,813	291	964	1,958,100	484,300	193,600	133,080
Linden township	149	22,819	15,445	576	87	1,897	198	2,265	116	2,232	1,972,435	657,400	285,700	160,945
Milford township	138	24,460	16,140	16	16	649	3,192	2,485	534	1,564	2,258,230	488,400	233,490	165,660
Mulligan township	107	22,169	16,303	165	35	1,125	56	2,490	296	1,499	1,731,950	492,775	226,550	121,745
North Star township	117	23,429	17,735	209	71	3,678	274	416	157	880	2,008,595	481,900	195,665	123,485
Prairieville township	142	21,782	17,673	322	74	2,271	100	873	202	876	2,068,940	567,500	241,720	124,085
Sigel township	121	23,647	15,255	27	169	606	861	4,894	471	1,364	2,003,525	557,350	260,400	200,345
Stark township	104	21,257	14,866	205	27	651	765	3,416	122	1,185	2,029,005	576,450	241,720	217,420
Stately township	111	22,733	16,430	20		1,493		3,146	13	1,661	1,647,615	417,950	200,450	179,450
<b>Carlton County</b>	<b>2,070</b>	<b>199,373</b>	<b>83,865</b>	<b>1,289</b>	<b>3,963</b>	<b>8,808</b>	<b>55,181</b>	<b>23,734</b>	<b>18,163</b>	<b>23,337</b>	<b>10,164,408</b>	<b>4,558,747</b>	<b>2,471,650</b>	<b>846,007</b>
Atkinson township	79	6,298	1,812	20	5	40	2,550	107	629	1,105	348,100	168,000	89,225	25,758
Autamba township	61	6,186	1,695			76	2,042	263	121	1,988	213,070	117,130	58,750	20,010
Barnum township	163	12,716	3,644	45	59	631	732	5,973	221	1,351	813,550	409,950	165,800	54,470
Besemann township	48	4,695	1,061	83	107	224	1,232	201	1,087	580	189,200	61,010	43,950	19,289
Blackhoof township	101	12,372	3,684	27	460	852	6,164	110	1,573	672	626,800	247,900	123,150	59,266
Clear Creek township	21	3,223	874		46	258	468	629	403	748	147,785	70,200	15,800	8,730
Corona township	38	3,235	703	114	59	56	609	845	534	496	119,300	46,000	25,050	18,090
Eagle township	140	9,738	2,398	147	111	220	1,536	2,329	1,323	893	472,300	265,450	137,400	51,545
Holyoke township	56	5,335	1,290	20	37	68	1,465	730	1,419	1,170,780	356,775	30,400	18,090	
Kakeva township	114	11,044	2,771	20	182	69	5,408	684	622	1,287	425,403	219,240	113,105	42,485
Katie Falls township	100	6,189	2,000	168	161	906	1,268	769	203	694	559,390	290,302	154,570	41,439
Lakeview township	51	3,934	873	72	185	527	1,469	335	391					

# AGRICULTURE—MINNESOTA

295

## NUMBER OF FARMS, FARM ACREAGE, AND SPECIFIED FARM VALUES, BY COUNTIES AND MINOR CIVIL DIVISIONS: 1930—Continued

COUNTY AND MINOR CIVIL DIVISION	Number of farms April 1, 1930	ALL LAND IN FARMS, APRIL 1, 1930, CLASSIFIED ACCORDING TO USE IN 1929								SPECIFIED FARM VALUES, APRIL 1, 1930				
		Crop land				Pasture land			Wood-land not used for pasture	All other land in farms	Farm land and buildings	All farm buildings	Farmers' dwellings	Farm implements and machinery
		All land in farms (acres)	Crops harvested (acres)	Crop failure (acres)	Idle or fallow (acres)	Plow-able (acres)	Wood-land (acres)	All other (acres)						
<b>Carver County</b> .....	<b>2,041</b>	<b>218,082</b>	<b>123,981</b>	<b>150</b>	<b>1,386</b>	<b>5,249</b>	<b>42,323</b>	<b>30,588</b>	<b>2,368</b>	<b>10,039</b>	<b>\$3,568,798</b>	<b>\$2,161,839</b>	<b>\$5,498,835</b>	<b>\$2,651,837</b>
Benton township.....	180	21,308	13,171	8	12	330	3,098	3,691	197	801	3,717,050	1,379,000	545,100	336,825
Camden township.....	213	21,908	12,309	6	15	320	5,602	2,416	128	1,112	3,435,290	1,187,000	514,075	297,690
Carver township.....	19	1,557	827	6	111	321	156	7	129	173,500	58,800	30,200	13,375	
Chanhasen township.....	238	18,778	9,583	56	144	682	4,642	2,511	269	891	3,428,033	1,285,300	606,630	213,695
Chaska township.....	40	2,991	1,510	2	42	337	303	489	17	361	434,495	162,350	88,300	30,100
Dahlgren township.....	181	21,678	12,431	2	147	298	6,620	1,079	189	906	3,067,600	1,057,300	414,100	266,063
Hancock township.....	81	10,644	6,494	3	3	337	2,574	637	135	464	1,519,850	448,000	228,350	123,500
Hollywood township.....	211	22,389	13,172	1	3	512	3,265	4,064	185	1,090	2,838,774	1,003,039	477,230	247,455
Laketown township.....	191	19,675	10,767	10	152	560	5,051	1,945	140	1,060	3,119,320	1,171,350	342,100	252,407
San Francisco township.....	106	14,976	8,557	35	90	130	1,067	3,346	369	321	1,681,380	572,300	235,000	152,435
Waconia township.....	172	17,916	11,380	12	7	241	1,927	4,494	110	645	2,744,024	1,035,750	516,650	196,425
Watertown township.....	228	21,590	11,061	14	651	1,246	6,158	922	87	1,481	3,536,750	1,364,800	640,300	203,510
Young America township.....	181	20,652	12,729	123	303	1,768	4,816	335	578	3,840,700	1,436,850	690,600	318,368	
<b>Cass County</b> .....	<b>2,010</b>	<b>283,300</b>	<b>88,481</b>	<b>8,225</b>	<b>5,152</b>	<b>7,123</b>	<b>104,286</b>	<b>17,725</b>	<b>42,265</b>	<b>27,060</b>	<b>\$8,465,179</b>	<b>\$9,190,141</b>	<b>\$1,604,335</b>	<b>\$605,694</b>
Ansel township.....	28	5,029	1,562	126	273	232	735	692	283	1,126	160,400	53,750	29,650	18,115
Barcelay township.....	40	4,600	1,519	42	131	156	2,008	210	185	409	136,580	56,950	30,450	17,379
Becker township.....	70	16,969	6,007	137	200	119	5,665	437	3,198	1,206	446,776	142,500	66,350	43,760
Beulah township.....	13	958	210	7	7	187	121	124	309	18,000	4,950	2,980	2,400	
Birch Lake township.....	40	6,468	1,654	65	205	544	1,955	648	620	777	302,860	100,050	54,750	35,400
Blind Lake township.....	16	1,760	262	20	4	983	183	208	206	100	32,700	12,900	7,300	3,800
Boy Lake township.....	37	4,134	827	11	63	2,014	40	40	994	185	95,650	35,000	18,700	10,080
Boy River township.....	46	4,015	893	72	7	2,787	12	1	243	83,965	25,925	14,210	13,693	
Bull Moose township.....	29	4,063	1,073	29	143	229	738	768	215	858	97,103	32,350	20,075	10,200
Bungo township.....	37	7,436	2,238	43	157	308	1,559	918	965	1,158	168,880	64,065	32,450	17,607
Byron township.....	60	12,329	3,889	161	339	80	1,439	1,207	1,437	1,457	319,965	106,353	61,850	31,825
Crooked Lake township.....	7	1,405	450	18	10	189	528	189	528	189	80,225	50,700	13,650	6,250
Deerfield township.....	20	3,913	883	83	118	306	1,159	114	1,105	259	57,180	11,355	7,500	7,812
East Gull Lake township.....	11	1,168	278	1	71	23	480	67	114	124	39,160	13,475	7,440	4,505
Fairview township.....	32	5,749	1,322	54	109	1,136	1,931	20	900	277	190,610	47,965	23,190	14,562
Geord township.....	16	1,721	382	54	109	15	734	164	354	72	50,510	10,400	5,300	5,300
Hiram township.....	22	2,181	701	10	9	363	300	66	85	357	74,900	28,450	15,000	8,400
Home Brook township.....	43	5,563	2,922	244	58	10	3,758	62	846	663	198,776	64,358	28,775	22,659
Inguadona township.....	24	2,466	912	15	4	19	1,024	67	639	133	60,141	17,715	9,875	7,432
Kego township.....	40	5,359	1,380	47	12	184	1,789	67	1,534	346	132,035	45,650	23,460	17,080
Lake Shore township.....	21	2,471	733	87	30	1,332	5	55	4	74,359	35,100	15,400	5,785	
Leech Lake township.....	15	2,129	572	18	140	5	971	42	356	17	49,820	16,800	9,530	1,875
Lima township.....	21	1,788	502	15	13	793	91	42	374	58	157,790	72,000	43,300	13,920
Loon Lake township.....	40	4,873	1,848	12	138	49	2,294	40	374	58	157,790	72,000	43,300	13,920
McKinley township.....	42	11,790	3,542	126	261	88	1,125	2,665	993	3,069	239,093	64,875	28,975	28,425
Maple township.....	72	10,623	3,541	29	224	238	5,118	36	736	796	261,540	110,150	61,850	39,210
May township.....	150	27,124	10,765	120	607	546	10,156	1,287	2,448	1,185	1,157,425	411,040	183,550	126,690
Meadow Brook township.....	45	0,047	3,137	4	40	4,298	619	924	674	674	245,140	85,400	41,633	30,210
Moosa Lake township.....	32	8,226	1,741	103	51	126	2,056	55	406	137	129,875	52,870	29,150	13,540
Pike Bay township.....	37	3,032	976	85	91	97	299	152	356	20	21,280	9,550	4,575	2,810
Pine Lake township.....	11	1,194	263	7	7	132	639	639	1,651	909	181,395	70,580	41,475	21,205
Pine River township.....	58	9,018	2,377	123	5	8	3,117	41	2,253	207	118,941	34,725	18,190	12,389
Ponto Lake township.....	50	7,477	1,631	20	8	295	2,655	1,728	1,574	1,984	276,495	101,450	54,690	30,665
Poplar township.....	66	11,940	3,521	81	102	39	2,504	50	1,910	207	158,745	52,500	28,265	29,790
Powers township.....	67	7,089	2,232	83	64	40	1,198	245	97	402	121,500	42,900	23,700	14,100
Remer township.....	30	3,023	1,028	10	3	383	1,666	418	13	183	57,060	15,425	9,400	5,965
Rogers township.....	32	3,100	382	107	6	23	2,243	119	408	238	78,250	30,675	20,575	10,658
Salem township.....	91	7,679	1,618	221	88	396	2,105	234	1,965	1,052	462,808	250,100	100,825	42,475
Shingobee township.....	30	2,765	738	2	4	18	1,435	133	142	293	151,250	49,200	28,900	9,195
Slater township.....	18	2,407	668	14	49	40	754	126	311	445	48,187	19,550	11,300	5,975
Smoky Hollow township.....	30	10,247	3,765	122	555	177	3,218	277	1,099	1,034	298,405	89,350	43,590	33,950
Sylvan township.....	62	9,849	333	63	19	352	5	5	113	104	35,540	14,800	7,900	3,900
Thunder Lake township.....	17	2,498	444	25	72	629	179	708	441	87,550	26,575	15,375	9,035	
Torrey township.....	23	2,307	639	12	12	848	12	760	36	54,700	22,075	12,900	7,450	
Trelpe township.....	40	5,015	1,230	18	170	1,813	129	1,381	274	110,522	33,865	21,065	11,957	
Turtle Lake township.....	27	3,138	463	55	55	1,279	199	1,032	90	98,300	48,900	28,525	8,375	
Wabedo township.....	29	2,987	659	05	97	113	1,323	5	587	138	66,180	22,700	15,330	10,073
Walden township.....	77	11,041	3,097	70	146	10	4,180	722	2,737	679	284,005	120,725	64,705	23,188
Wilkinson township.....	40	4,774	1,172	176	137	107	1,898	249	647	388	125,350	41,845	28,395	11,544
Wilson township.....	49	7,104	2,798	37	314	13	1,746	609	1,252	335	220,415	98,100	52,500	20,085
Woodrow township.....	16	1,877	318	5	13	46	480	60	30	338	78,030	35,850	14,650	6,530
All other minor civil divs. (10)	10	1,273	198	5	3	8	242	40	210	162	30,937	11,730	6,145	6,925
<b>Chippewa County</b> .....	<b>1,730</b>	<b>358,087</b>	<b>285,813</b>	<b>1,341</b>	<b>4,548</b>	<b>27,437</b>	<b>4,332</b>	<b>16,665</b>	<b>949</b>	<b>18,102</b>	<b>\$8,407,175</b>	<b>\$7,321,993</b>	<b>\$3,468,875</b>	<b>\$2,244,052</b>
Big Bend township.....	121	23,218	10,003	29	240	1,140	918	638	183	1,167	1,677,505	302,100	213,350	109,025
Crate township.....	97	22,889	10,069	75	55	2,625	13	56	1	995	1,534,460	349,670	150,350	124,750
Grace township.....	91	20,601	17,068	47	40	2,334	51	71	6	976	1,321,465	321,200	141,900	159,945
Granite Falls township.....	94	18,881	14,224	67	474	2,566	493	302	67	683	1,498,182	465,250	227,900	85,860
Havlock township.....	102	23,392	19,342	96	692	2,006	25	206	19	1,006	1,321,786	351,625	1	

AGRICULTURE—MINNESOTA

NUMBER OF FARMS, FARM ACREAGE, AND SPECIFIED FARM VALUES, BY COUNTIES AND MINOR CIVIL DIVISIONS: 1930—Continued

COUNTY AND MINOR CIVIL DIVISION	Number of farms April 1, 1930	ALL LAND IN FARMS, APRIL 1, 1930, CLASSIFIED ACCORDING TO USE IN 1929								SPECIFIED FARM VALUES, APRIL 1, 1930				
		All land in farms (acres)	Crop land			Pasture land			Wood-land not used for pastura (acres)	All other land in farms (acres)	Farm land and buildings (dollars)	All farm buildings (dollars)	Farmers' dwellings (dollars)	Farm implements and machinery (dollars)
			Crops harvested (acres)	Crop failure (acres)	Idle or fallow (acres)	Plow-able (acres)	Wood-land (acres)	All other (acres)						
<b>Chisago County</b>	<b>2,094</b>	<b>233,728</b>	<b>102,896</b>	<b>790</b>	<b>6,719</b>	<b>7,700</b>	<b>76,113</b>	<b>14,717</b>	<b>4,535</b>	<b>20,263</b>	<b>18,389,180</b>	<b>8,689,380</b>	<b>4,333,875</b>	<b>1,777,316</b>
Amador township	149	16,574	7,142	68	500	378	7,625	140	114	607	1,335,450	629,450	319,150	112,798
Branch township	133	19,968	9,211	101	1,911	1,336	4,262	1,248	909	1,060	1,163,250	485,550	263,300	105,735
Chisago Lake township	323	30,039	13,787	38	104	580	12,563	1,633	121	1,993	3,384,300	1,779,050	1,028,925	360,890
Fish Lake township	178	18,862	8,431	32	610	304	5,424	1,404	765	1,892	1,197,850	608,650	290,800	124,520
Franciosa township	141	18,361	8,711	23	139	487	6,888	961	3	1,079	1,729,755	825,745	374,430	193,210
Harris village	96	10,987	5,198	55	500	518	2,547	922	148	1,090	763,650	407,050	193,850	72,271
Lent township	118	16,110	5,351	41	839	287	2,882	1,824	815	4,072	882,390	378,100	200,400	77,350
Nessel township	211	23,334	9,345	19	95	747	7,087	2,385	449	3,207	1,838,665	850,550	394,775	190,500
Rushoba township	161	17,871	8,990	51	88	1,391	5,855	861	65	580	1,404,910	582,580	258,300	121,384
Shaler township	179	19,829	8,573	33	298	490	7,400	1,738	166	1,141	1,864,900	881,225	424,750	176,960
Sunrise township	178	22,784	11,181	113	909	532	8,270	203	121	1,395	1,336,650	582,245	269,220	113,420
Wyoming township	155	18,969	7,156	211	617	640	5,310	1,978	849	2,198	1,487,410	679,185	315,975	128,278
<b>Clay County</b>	<b>2,097</b>	<b>569,592</b>	<b>364,194</b>	<b>23,351</b>	<b>57,241</b>	<b>52,165</b>	<b>15,794</b>	<b>23,571</b>	<b>2,993</b>	<b>31,293</b>	<b>23,351,978</b>	<b>7,056,710</b>	<b>3,436,900</b>	<b>2,419,418</b>
Alliance township	77	23,010	18,922	453	1,693	1,852	112	399	509	1,083,250	328,600	162,290	137,545	
Barnesville township	58	15,637	11,689	263	1,879	1,394	233	151	37	1,094,940	162,600	75,000	50,825	
Crownwell township	85	21,632	14,328	927	750	1,279	81	2,314	68	1,063,850	319,300	133,800	114,100	
Egion township	115	19,728	13,266	169	1,397	1,072	1,949	1,296	182	1,213,580	438,260	242,850	122,067	
Elkton township	67	20,443	15,079	541	1,640	2,435	54	119	20	565,905	159,475	75,400	48,100	
Elmwood township	98	25,298	20,506	215	1,166	2,336	219	90	105	1,642,800	524,850	267,200	154,900	
Felton township	44	17,299	9,867	2,081	3,265	1,684	---	---	---	490,200	152,600	87,500	51,300	
Flowing township	31	13,569	8,958	990	1,433	1,690	20	40	468	291,400	93,100	61,900	26,900	
Georgetown township	72	20,978	10,041	1,041	6,545	1,298	1,156	85	106	904,135	204,045	96,800	61,100	
Glyndon township	56	17,351	12,377	168	1,189	2,084	189	339	45	969	983,446	305,600	123,725	102,710
Goose Prairie township	87	20,711	12,321	1,053	1,155	962	87	2,496	69	2,538	589,120	228,050	116,450	68,316
Hagen township	54	19,466	10,716	1,090	2,063	2,072	723	1,255	192	1,384	444,885	109,500	45,800	42,535
Hawley township	79	20,722	12,731	989	1,832	1,629	614	2,343	21	1,543	888,930	264,175	130,600	94,600
Highland Grove township	105	21,259	14,166	513	1,330	1,379	597	1,721	85	1,467	985,120	348,880	171,280	115,336
Holy Cross township	69	19,682	16,434	853	1,234	1,131	368	90	72	490	978,750	232,100	127,200	103,760
Humboldt township	60	19,852	11,647	174	2,048	3,052	---	---	---	716,700	216,050	82,900	89,667	
Keene township	54	14,867	9,087	1,135	843	687	98	1,339	33	1,465	690,990	137,800	68,800	45,600
Kragens township	73	22,444	12,479	1,855	4,854	1,437	1,073	111	99	736	1,020,740	246,430	94,150	105,400
Kurtz township	44	17,436	13,198	965	1,517	831	401	63	40	431	649,380	168,750	90,500	64,555
Moland township	76	21,099	13,862	635	2,742	1,365	1,111	10	---	1,335	696,560	260,100	119,150	85,300
Moorhead township	78	17,373	12,863	690	1,983	1,867	392	---	---	488	1,255,888	353,150	196,525	125,792
Mooken township	65	20,135	12,192	870	2,917	3,011	48	159	51	887	669,490	222,500	99,200	89,760
Oakport township	78	18,749	9,184	1,336	2,679	2,062	969	54	30	451	1,104,545	277,400	155,440	100,560
Park township	119	19,113	10,079	42	1,334	3,651	1,522	485	922	1,058	873,935	323,450	189,525	94,345
Riverton township	69	11,799	7,413	372	679	2,101	229	475	10	520	418,805	156,450	73,500	38,465
Skras township	64	17,467	11,336	156	835	2,370	93	538	168	1,971	646,025	207,750	87,350	65,600
Spring Prairie township	49	13,142	8,508	978	1,967	1,169	10	1,378	---	792	381,300	90,800	43,505	48,615
Tassem township	97	21,739	11,656	441	666	906	1,921	3,627	418	1,901	605,170	237,325	119,300	78,860
Ulen township	76	19,089	11,496	679	1,772	2,636	1,504	630	165	1,413	605,590	163,600	78,250	47,735
Viding township	37	17,267	10,212	1,674	3,543	1,514	10	10	---	304	476,800	116,200	60,500	39,400
<b>Clearwater County</b>	<b>1,600</b>	<b>253,352</b>	<b>77,344</b>	<b>794</b>	<b>5,172</b>	<b>9,613</b>	<b>81,986</b>	<b>10,102</b>	<b>27,826</b>	<b>21,083</b>	<b>7,051,611</b>	<b>2,416,955</b>	<b>1,274,485</b>	<b>747,522</b>
Bear Creek township	52	8,373	1,744	109	461	114	3,724	2	1,733	546	182,350	62,705	36,250	24,528
Clover township	29	3,232	1,259	3	33	60	639	60	372	78,890	29,815	12,900	6,660	
Copley township	85	13,976	3,696	75	493	632	5,469	1,750	1,599	376	396,220	135,120	57,545	47,000
Dudley township	90	10,532	3,108	17	163	171	2,826	075	2,345	1,367	331,570	125,370	66,900	25,855
Eddy township	132	20,801	7,236	19	226	822	9,099	113	2,095	1,211	792,595	320,655	172,300	89,188
Falk township	66	9,211	4,196	25	18	18	2,090	220	337	337	223,560	54,080	27,510	41,390
Greenwood township	46	7,849	3,433	45	159	391	2,119	441	437	257	227,965	64,700	33,075	26,105
Hangaard township	22	4,027	1,183	244	213	1,131	275	165	299	590	57,550	19,600	18,225	4,745
Holst township	197	15,415	4,287	128	158	7,428	102	3,011	301	401,800	79,200	32,925	12,790	
Itasca township	32	6,272	1,442	10	44	189	1,930	638	701	1,318	151,840	69,940	32,925	12,790
Leon township	117	18,716	7,748	46	254	1,096	6,034	493	1,651	1,484	757,770	262,550	138,975	71,030
Minerva township	47	7,086	1,301	10	8	278	1,651	-1,390	1,533	142,940	36,560	17,080	13,480	
Mooss Creek township	53	8,446	1,997	8	53	274	3,317	95	2,469	233	182,240	48,450	27,800	15,415
Nora township	80	14,041	4,308	47	118	578	5,419	106	3,111	359	336,390	107,740	62,775	34,870
Pine Lake township	142	20,639	8,804	15	1,750	594	6,951	667	801	1,057	842,975	316,360	170,360	117,125
Popple township	97	15,176	4,109	27	42	284	8,236	361	986	1,121	441,485	122,750	65,250	45,210
Rice township	39	6,453	1,229	7	7	272	2,407	562	671	1,278	135,902	38,490	23,320	9,690
Shevlin township	94	13,493	4,027	25	389	693	3,994	1,163	784	2,427	526,370	145,800	68,830	31,315
Stclair township	66	10,855	3,806	4	126	302	3,297	315	1,029	1,176	422,647	168,415	88,250	35,790
Winsor township	89	15,536	7,154	4	568	1,615	3,905	291	1,265	796	380,800	136,725	73,815	40,425
Red Lake Indian Reservation (part)	13	1,270	568	16	13	6	320	265	80	2	35,740	9,700	5,400	5,915
All other minor civil divs. (3)	11	1,962	702	---	30	15	644	112	83	370	33,200	14,600	5,900	8,600
<b>Cook County</b>	<b>127</b>	<b>14,836</b>	<b>2,428</b>	<b>156</b>	<b>54</b>	<b>630</b>	<b>4,704</b>	<b>747</b>	<b>4,175</b>	<b>1,862</b>	<b>479,075</b>	<b>249,680</b>	<b>158,875</b>	<b>47,210</b>
Colvill township	20	2,293	392	---	1	35	1,503	189	231	43	58,500	25,150	13,350	4,780
Grand Marais township	17	2,136	174	48	5	---	248	29	536	1,122	47,900	24,100	17,400	4,050
Revsand township	31	2,963	461	5	46	---	603	17	1,439	174	63,500	29,600	17,500	10,450

AGRICULTURE—MINNESOTA

297

NUMBER OF FARMS, FARM ACREAGE, AND SPECIFIED FARM VALUES, BY COUNTIES AND MINOR CIVIL DIVISIONS: 1930—Continued

COUNTY AND MINOR CIVIL DIVISION	Number of farms April 1, 1930	ALL LAND IN FARMS, APRIL 1, 1930, CLASSIFIED ACCORDING TO USE IN 1929									SPECIFIED FARM VALUES, APRIL 1, 1930			
		All land in farms (acres)	Crop land			Pasture land			Wood-land not used for pasture (acres)	All other land in farms (acres)	Farm land and buildings (dollars)	All farm buildings (dollars)	Farmers' dwellings (dollars)	Farm implements and machinery (dollars)
			Crops harvested (acres)	Crop failure (acres)	Idle or fallow (acres)	Plow-able (acres)	Wood-land (acres)	All other (acres)						
<b>Cottonwood County</b> .....	<b>1,949</b>	<b>391,023</b>	<b>301,470</b>	<b>1,173</b>	<b>2,982</b>	<b>29,751</b>	<b>2,851</b>	<b>92,480</b>	<b>2,222</b>	<b>19,084</b>	<b>34,046,265</b>	<b>8,140,575</b>	<b>3,673,460</b>	<b>2,630,871</b>
Amboy township.....	110	21,948	17,691	123	89	1,356	104	1,494	77	1,012	2,022,785	392,350	179,150	135,754
Amo township.....	95	23,200	18,172	98	186	1,751	00	1,570	196	1,173	1,857,940	334,350	132,600	139,860
Ann township.....	109	22,207	18,227	53	97	967	46	1,820	34	863	1,751,450	454,310	165,750	138,845
Carson township.....	120	23,049	17,473	32	2,094	71	2,144	22	1,213	2,049,540	511,850	220,000	168,800	
Dale township.....	98	20,227	15,252	30	547	2,246	58	952	135	1,007	1,889,825	507,900	237,100	178,655
Delton township.....	91	22,419	16,612	117	271	1,860	114	2,258	124	1,063	1,765,425	335,750	154,750	123,100
German township.....	115	22,702	17,921	91	63	1,561	151	2,057	6	852	1,832,670	478,070	236,550	194,160
Great Bend township.....	112	20,808	15,202	48	92	1,578	384	2,602	141	761	2,176,050	789,600	408,000	176,860
Highwater township.....	113	22,810	18,249	36	217	1,023	232	2,105	105	843	1,605,850	480,475	174,620	144,567
Lakeside township.....	99	21,225	15,822	9	6	1,355	143	2,233	23	1,360	1,998,550	437,200	185,065	142,755
Midway township.....	154	21,176	16,123	74	187	1,326	34	2,260	351	791	2,140,600	557,395	310,150	144,189
Mountain Lake township.....	117	21,177	16,007	121	73	1,718	125	2,189	34	910	2,019,570	511,355	244,750	152,335
Ross Hill township.....	104	21,390	16,069	50	74	1,457	41	1,645	248	1,203	1,888,180	336,985	145,150	133,927
Selma township.....	101	22,100	17,856	129	23	1,644	148	1,391	164	751	2,125,915	421,500	181,000	111,750
Southbrook township.....	71	19,632	13,508	14	644	1,143	188	2,489	175	1,471	1,246,030	242,350	100,850	92,935
Springfield township.....	78	10,803	14,753	13	270	1,115	293	2,421	97	835	1,470,135	278,400	123,400	118,578
Storven township.....	119	22,279	17,543	99	26	3,155	76	356	129	895	1,928,005	507,475	209,050	131,380
Westbrook township.....	134	22,859	18,390	68	65	2,120	613	491	131	981	2,277,735	561,260	275,125	202,404
<b>Crow Wing County</b> .....	<b>1,696</b>	<b>225,373</b>	<b>70,945</b>	<b>1,901</b>	<b>3,349</b>	<b>8,249</b>	<b>68,770</b>	<b>20,368</b>	<b>26,502</b>	<b>24,969</b>	<b>8,538,880</b>	<b>3,368,430</b>	<b>1,788,679</b>	<b>602,849</b>
Allen township.....	25	2,652	1,846	29	1	629	348	18	1,009	72	97,525	24,230	17,625	8,555
Baxter township.....	62	3,716	1,007	158	72	164	877	140	932	566	202,095	59,600	65,660	15,708
Bay Lake township.....	76	9,193	2,108	80	10	296	2,400	944	300	3,049	497,060	235,110	131,940	28,095
Center township.....	33	4,304	1,173	4	76	182	1,638	60	744	487	115,485	44,675	26,200	10,965
Crow Wing township.....	49	9,771	4,037	28	101	249	2,800	674	480	1,512	301,715	124,850	46,050	45,235
Daggett Brook township.....	82	10,118	6,579	40	397	600	3,551	1,504	2,693	724	478,788	170,965	78,680	44,120
Dean Lake township.....	27	3,609	1,450	71	40	197	71	302	282	436	89,704	31,850	13,354	15,081
Deerwood township.....	80	7,296	1,754	67	65	250	3,112	74	528	789	443,554	199,985	101,425	32,422
Emily township.....	18	1,944	1,691	39	64	592	22	117	117	117	63,310	18,000	8,250	5,350
Fairfield township.....	21	2,443	660	26	49	95	1,299	22	96	256	81,500	30,750	20,350	4,890
Fort Ripley township.....	40	11,429	4,480	28	244	244	3,491	1,036	1,226	680	263,290	94,155	39,305	32,547
Gall Lake township.....	13	3,297	588	20	23	891	163	1,551	58	58	61,490	12,250	7,530	3,615
Garrison township.....	78	7,705	1,950	55	200	240	1,248	1,134	2,511	2,618	323,950	140,400	81,810	25,185
Idea township.....	44	4,517	731	104	55	119	2,008	50	463	967	171,010	77,600	37,300	14,496
Iondola township.....	109	4,625	1,433	5	304	212	1,647	94	309	621	461,800	254,145	181,780	35,910
Jenkins township.....	66	5,272	1,456	15	21	108	2,311	139	683	539	225,458	64,600	39,725	12,480
Lake Edwards township.....	41	7,811	1,720	20	200	275	3,380	329	920	467	263,611	115,190	63,825	19,635
Little Pine township.....	10	1,394	449	45	10	80	540	22	119	138	37,000	10,300	4,200	1,535
Long Lake township.....	113	18,051	8,455	17	153	231	6,146	1,291	201	2,187	814,200	329,909	161,950	63,565
Maple Grove township.....	55	9,554	2,958	10	53	822	2,074	2,262	332	1,109	331,000	131,550	56,775	21,300
Mission township.....	31	3,616	788	34	120	51	863	113	1,289	858	190,970	49,390	25,030	9,610
Nokay Lake township.....	71	8,223	2,513	138	137	561	1,611	1,539	439	1,285	436,040	153,175	75,175	25,844
Oak Lawn township.....	82	9,502	3,604	101	146	322	1,242	2,517	951	679	530,745	178,500	90,990	30,610
Pelican township.....	28	4,323	961	23	35	68	1,936	433	420	447	152,940	63,600	30,300	8,960
Perry Lake township.....	19	2,431	526	32	3	45	623	183	338	381	81,470	40,940	17,210	3,165
Platte Lake township.....	44	8,593	2,859	53	27	77	3,013	1,062	1,122	390	241,525	74,050	39,925	21,775
Rabbit Lake township.....	37	4,462	1,301	45	10	94	1,471	649	361	531	140,132	55,650	31,250	12,325
Roosevelt township.....	32	4,976	1,054	6	129	1,699	450	1,049	685	1,049	114,581	47,500	27,850	12,990
Rus Lake township.....	22	1,682	524	36	6	62	584	328	142	41	41,400	12,645	5,500	4,610
St. Mathias township.....	88	16,457	6,576	103	301	828	4,030	1,502	1,450	1,067	513,630	164,425	85,350	55,550
Sibley township.....	46	4,023	1,573	129	27	92	1,904	237	4	630	189,507	85,150	35,975	16,590
Smiley township.....	11	2,063	242	2	10	56	1,699	263	426	79	88,460	35,450	11,100	11,165
Timothy township.....	18	2,587	732	79	80	943	263	426	36	36	68,225	21,600	10,900	6,350
Watertown township.....	20	2,284	490	190	7	355	358	674	69	69	90,525	34,625	13,760	3,700
Wolford township.....	14	1,338	227	17	17	154	614	185	127	114	45,640	12,725	7,700	3,040
W. H. twp. 124, range 28.....	55	9,262	2,022	106	239	428	2,941	130	2,797	539	270,405	87,800	48,225	17,415
E. H. twp. 134, range 20.....	33	2,970	419	29	7	1,285	33	1,088	89	89	78,250	34,150	23,725	4,170
<b>Dakota County</b> .....	<b>2,251</b>	<b>325,285</b>	<b>216,333</b>	<b>823</b>	<b>8,915</b>	<b>29,523</b>	<b>23,502</b>	<b>22,142</b>	<b>8,465</b>	<b>16,582</b>	<b>29,408,360</b>	<b>9,712,017</b>	<b>4,655,020</b>	<b>2,241,564</b>
Burnsville township.....	99	13,071	6,667	50	408	719	2,451	1,372	539	865	932,850	304,640	159,440	83,805
Castle Rock township.....	136	21,569	15,739	23	88	1,691	2,270	2,111	431	1,219	1,967,380	658,250	314,350	184,040
Douglas township.....	104	22,895	16,834	33	1,311	1,444	1,195	621	727	680	1,650,830	509,650	238,800	159,048
Eden township.....	171	18,470	10,105	84	260	528	4,286	1,998	320	799	1,610,815	585,781	312,630	127,465
Excelsior township.....	102	20,940	14,070	78	455	1,369	1,115	3,501	1	1,351	1,739,150	476,750	225,450	112,435
Excelsior township.....	152	21,818	14,828	333	2,296	707	2,493	550	911	911	2,078,990	742,700	306,250	210,050
Greenvale township.....	132	18,376	11,993	17	250	773	909	2,594	649	1,191	1,692,425	574,100	255,850	133,590
Hampton township.....	116	20,827	15,323	53	901	1,372	573	1,245	430	938	1,681,780	488,710	249,150	123,630
Hastings city.....	29	3,780	2,147	66	236	694	78	130	227	221	325,903	124,033	43,300	32,242
Invergrove township.....	243	17,492	9,920	88	674	1,949	3,078	458	534	1,191	2,392,651	972,319	516,025	158,835
Lakewood township.....	197	25,111	15,990	4	845	3,448	3,431	1,130	353	810	2,814,175	989,625	452,275	208,832
Lebanon township.....	97	9,895	5,448	10	391	2,990	424	120	20	492	845,100	258,200	92,100	60,485
Marshall township.....	85	19,808	15,530	20	483	1,583	784	110	612	746				

NUMBER OF FARMS, FARM ACREAGE, AND SPECIFIED FARM VALUES, BY COUNTIES AND MINOR CIVIL DIVISIONS: 1930—Continued

COUNTY AND MINOR CIVIL DIVISION	Number of farms April 1, 1930	ALL LAND IN FARMS, APRIL 1, 1930, CLASSIFIED ACCORDING TO USE IN 1929								SPECIFIED FARM VALUES, APRIL 1, 1930				
		All land in farms (acres)	Crop land			Pasture land			Wood-land not used for pasture (acres)	All other land in farms (acres)	Farm land and buildings (dollars)	All farm buildings (dollars)	Farmers' dwellings (dollars)	Farm implements and machinery (dollars)
			Crops harvested (acres)	Crop failure (acres)	Idle or fallow (acres)	Plow-able (acres)	Wood-land (acres)	All other (acres)						
<b>Dodge County—Continued.</b>														
Hayfield township.....	135	22,068	14,887	159	741	3,504	233	1,605	179	790	1,438,018	572,036	262,380	166,010
Mantorville township.....	172	14,011	11,919	214	2,517	1,401	1,023	586	780	1,974,368	732,138	355,510	191,429	
Milton township.....	175	21,068	11,347	8	21	3,203	1,029	2,907	765	1,932,795	740,000	305,950	163,130	
Ripley township.....	83	18,560	11,471	166	872	2,689	559	1,447	21	1,335	1,020,900	351,650	108,875	114,180
Vernon township.....	150	23,747	15,810	8	187	5,132	196	787	385	1,202	1,087,820	715,000	328,150	159,130
Waseja township.....	239	22,757	14,094	77	219	2,238	1,699	2,763	502	1,165	2,074,474	827,225	386,855	188,393
Westfield township.....	119	22,240	15,399	19	417	4,347	594	232	24	1,638	1,658,181	550,486	246,410	129,394
<b>Douglas County</b> .....	<b>2,696</b>	<b>877,866</b>	<b>216,943</b>	<b>2,372</b>	<b>3,545</b>	<b>22,787</b>	<b>54,563</b>	<b>98,236</b>	<b>8,726</b>	<b>30,675</b>	<b>23,823,501</b>	<b>9,190,265</b>	<b>4,520,940</b>	<b>2,384,643</b>
Alexandria township.....	240	18,279	10,180	99	16	1,013	4,641	1,249	284	806	1,704,554	865,175	513,275	131,031
Belle River township.....	193	23,623	14,715	7	14	346	2,690	4,577	400	984	1,462,500	629,375	224,600	111,880
Brandon township.....	144	18,917	11,549	57	217	1,423	1,995	1,408	1,828	1,237,945	642,050	262,800	128,628	
Carlos township.....	137	17,895	8,908	12	88	605	5,798	856	673	955	1,421,485	479,050	244,700	147,548
Evansville township.....	192	20,066	12,867	312	676	2,964	4,744	872	112	1,459	1,387,105	444,850	220,900	139,130
Holmes City township.....	129	17,176	9,828	49	32	370	4,250	1,208	512	947	1,114,299	410,574	197,050	110,085
Hudson township.....	125	20,350	13,065	18	29	1,088	1,392	2,658	174	2,000	1,225,455	378,075	184,450	104,850
Ida township.....	130	18,164	9,956	42	41	852	2,636	2,187	717	1,723	1,345,715	513,650	251,850	105,830
La Grand township.....	170	15,966	8,128	81	58	541	4,810	832	286	1,230	1,167,620	549,055	285,280	107,678
Lake Mary township.....	148	17,277	9,770	84	24	1,249	2,356	1,211	675	1,905	1,244,475	489,905	198,590	140,280
Leaf Valley township.....	112	20,133	11,631	70	118	979	2,872	1,561	600	2,302	1,079,810	404,576	200,100	134,810
Lund township.....	110	18,350	9,020	190	671	1,061	1,865	3,409	306	1,828	870,410	332,100	170,450	76,342
Millerville township.....	121	20,237	11,128	210	91	916	2,573	3,271	700	1,348	1,166,702	452,690	217,850	140,994
Milvona township.....	125	14,467	6,158	20	25	521	5,525	230	1,002	986	880,875	354,450	182,350	70,360
Moe township.....	121	18,344	10,914	73	174	1,627	2,470	1,214	384	1,488	985,925	393,200	161,280	115,015
Orange township.....	81	17,968	11,514	236	704	1,781	790	1,641	72	1,290	859,305	268,110	129,775	126,216
Osakis township.....	148	20,251	13,312	45	57	1,942	1,182	2,051	356	1,306	1,525,500	621,880	293,790	164,934
Salem township.....	109	19,499	12,935	286	75	933	681	2,440	76	1,963	1,027,910	320,700	174,250	76,301
Spruce Hill township.....	138	20,727	9,774	161	73	499	4,722	3,637	575	1,346	1,135,750	447,800	207,350	129,630
Ursnes township.....	112	20,327	11,571	389	371	2,077	761	1,748	382	3,028	1,020,041	437,900	199,650	115,946
<b>Faribault County</b> .....	<b>2,480</b>	<b>440,832</b>	<b>223,739</b>	<b>1,719</b>	<b>3,837</b>	<b>46,733</b>	<b>10,827</b>	<b>25,283</b>	<b>2,534</b>	<b>26,120</b>	<b>45,291,111</b>	<b>12,154,268</b>	<b>5,094,550</b>	<b>3,313,543</b>
Barber township.....	108	21,858	15,660	14	231	4,639	149	32	163	950	2,174,935	674,875	299,600	162,230
Blue Earth City township.....	163	23,138	16,410	97	171	1,928	1,898	1,165	56	1,413	2,814,850	829,750	407,050	188,926
Brush Creek township.....	128	21,343	15,115	33	71	1,788	312	2,151	59	1,814	1,983,900	535,000	286,450	148,085
Clark township.....	140	22,063	17,168	86	264	1,172	7	2,325	43	993	2,263,125	664,800	300,160	273,825
DeLavan township.....	120	21,283	15,565	79	48	2,616	47	1,198	1,164	1,080	2,164,840	569,542	261,550	191,208
Dunbar township.....	129	22,202	16,814	50	377	524	47	1,250	19	836	1,648,063	522,900	276,400	119,450
Elmore township.....	127	23,493	16,705	34	721	3,327	410	445	1,020	2,856,100	568,930	273,000	122,515	
Emerald township.....	124	23,478	17,693	8	109	2,447	967	548	41	1,716	2,972,947	876,251	411,600	282,036
Esther township.....	129	23,174	16,478	45	166	1,266	2,559	2,851	187	1,922	2,008,630	561,295	270,000	116,978
Jo. Daviess township.....	110	21,676	16,335	37	297	2,331	84	1,206	108	875	2,390,426	481,185	244,700	161,430
K. Lester township.....	133	20,829	14,767	5	25	2,308	.....	2,355	.....	1,379	1,989,320	646,400	275,350	128,430
Lura township.....	119	22,464	16,077	141	240	3,208	306	559	233	1,709	2,009,435	545,510	244,550	149,442
Minnesota Lake township.....	105	20,434	14,645	619	131	3,091	70	192	125	1,661	1,804,570	616,600	229,050	154,495
Pilot Grove township.....	104	21,553	16,849	39	84	2,850	47	723	24	937	2,238,930	505,700	218,650	163,958
Prescott township.....	105	21,229	16,891	68	.....	1,988	298	483	701	810	2,250,800	546,100	271,700	180,270
Rome township.....	122	22,550	15,608	154	152	5,324	20	64	164	1,064	2,628,375	562,900	252,550	138,967
Seely township.....	135	22,358	18,066	25	114	1,572	261	836	33	1,431	2,308,000	754,000	361,700	177,530
Vernon township.....	129	21,707	15,891	37	12	1,347	1,689	1,351	201	1,179	2,347,629	658,360	312,450	192,603
Wabun Lake township.....	114	21,782	15,232	103	220	960	30	2,565	30	2,622	1,730,436	606,600	174,200	120,722
Winnebago City township.....	146	22,265	15,640	45	424	2,457	1,969	721	126	823	2,765,070	738,200	344,750	194,354
<b>Fillmore County</b> .....	<b>3,186</b>	<b>524,867</b>	<b>303,445</b>	<b>830</b>	<b>2,696</b>	<b>61,406</b>	<b>73,352</b>	<b>46,504</b>	<b>17,303</b>	<b>20,331</b>	<b>42,003,894</b>	<b>13,864,897</b>	<b>6,114,345</b>	<b>3,154,628</b>
Amherst township.....	139	21,909	12,952	34	9	1,518	1,013	4,734	1,018	622	1,818,945	580,800	250,650	130,405
Arendahl township.....	114	22,881	11,864	.....	.....	1,518	5,569	2,134	882	914	2,093,780	575,600	265,100	158,555
Beaver township.....	117	21,388	13,292	127	300	3,470	849	2,155	207	988	1,019,685	385,475	183,500	109,137
Bloomfield township.....	131	22,503	15,399	151	391	3,940	838	442	334	1,047	1,904,025	598,400	277,800	126,890
Bristol township.....	141	23,097	15,169	13	153	4,830	822	329	609	991	1,980,402	582,925	263,300	130,950
Canton township.....	173	21,743	13,611	.....	.....	3,639	1,908	1,839	475	880	2,214,025	820,270	398,875	174,394
Carleton township.....	118	19,449	10,780	14	129	2,423	2,683	1,568	1,370	551	1,701,030	505,400	238,270	155,956
Carleton township.....	119	22,622	11,797	55	176	2,384	4,890	1,321	922	661	1,583,795	532,850	241,380	115,937
Chasefield township.....	126	21,490	11,650	6	.....	2,686	4,101	2,271	748	1,238	1,399,590	492,870	233,775	99,810
Fillmore township.....	131	22,619	14,526	20	30	2,530	1,345	2,689	802	683	1,980,140	679,545	249,800	164,849
Forestville township.....	136	21,087	12,241	45	97	2,802	2,898	1,978	946	1,180	1,660,782	500,320	262,000	125,829
Fountain township.....	127	21,915	13,700	.....	.....	2,185	2,386	2,158	606	793	1,732,580	549,525	239,500	125,422
Harmony township.....	127	21,593	13,574	34	86	3,464	1,153	1,267	740	875	2,737,285	798,685	302,600	178,630
Holt township.....	117	19,285	9,813	46	1,358	6,406	.....	.....	354	447	1,304,087	378,355	152,450	100,608
Jordan township.....	122	21,180	11,313	22	4	1,349	5,842	1,689	984	354	2,065,493	746,270	312,050	147,168
Newburg township.....	155	22,787	14,146	5	73	2,422	2,134	2,619	686	702	1,927,175	550,232	235,400	130,555
Norway township.....	130	23,083	11,789	.....	.....	2,670	4,562	2,743	650	695	1,927,175	490,450	207,900	127,119
Pilot Meand township.....	129	21,364	10,537	73	210	2,251	4,752	1,198	910	1,032	1,395,830			



# AGRICULTURE—MINNESOTA

299

NUMBER OF FARMS, FARM ACREAGE, AND SPECIFIED FARM VALUES, BY COUNTIES AND MINOR CIVIL DIVISIONS: 1930—Continued

COUNTY AND MINOR CIVIL DIVISION	Number of farms April 1, 1930	ALL LAND IN FARMS, APRIL 1, 1930, CLASSIFIED ACCORDING TO USE IN 1929							SPECIFIED FARM VALUES, APRIL 1, 1930					
		All land in farms (acres)	Crop land			Pasture land			Wood-land not used for pasture (acres)	All other land in farms (acres)	Farm land and buildings (dollars)	All farm buildings (dollars)	Farmers' dwellings (dollars)	Farm implements and machinery (dollars)
			Crops harvested (acres)	Crop failure (acres)	Idle or fallow (acres)	Plow-able (acres)	Wood-land (acres)	All other (acres)						
<b>Freeborn County—Continued.</b>														
Hayward township.....	147	20,964	14,204	298	278	1,848	414	2,302	217	1,313	1,956,655	665,575	256,560	167,600
London township.....	137	21,777	14,568	102	285	2,598	215	2,789	81	1,139	1,611,410	584,870	254,400	145,282
Manchester township.....	143	22,501	14,336	50	1	1,150	1,290	3,577	143	1,954	1,709,209	623,730	304,300	106,671
Mansfield township.....	112	21,890	14,346	48	515	1,449	1,189	4,134	73	1,136	2,030,344	580,850	241,000	168,275
Moscow township.....	182	19,630	12,286	68	349	1,050	1,112	3,552	203	1,010	1,605,304	514,839	238,219	167,178
Newry township.....	155	22,056	12,831	330	1,433	2,728	1,041	2,599	114	980	2,110,965	336,125	147,600	145,488
Nunda township.....	120	21,048	13,052	93	282	1,239	1,445	3,409	155	1,373	2,217,080	650,150	306,600	134,417
Oakland township.....	124	22,141	14,305	56	122	1,784	834	4,174	72	938	1,778,975	511,412	201,625	133,410
Pickeral Lake township.....	137	21,645	14,277	126	200	1,430	910	2,414	205	1,779	2,398,510	882,870	374,690	233,570
Rice land township.....	229	22,810	15,650	17	1,865	1,430	402	2,039	264	1,093	2,837,858	859,065	356,470	306,469
Shell Rock township.....	141	22,552	15,603	37	122	1,369	308	3,798	174	1,141	2,352,250	606,250	297,650	145,160
<b>Goodhue County.....</b>	<b>3,044</b>	<b>457,556</b>	<b>277,811</b>	<b>765</b>	<b>7,150</b>	<b>47,522</b>	<b>32,855</b>	<b>51,468</b>	<b>16,873</b>	<b>23,102</b>	<b>37,863,899</b>	<b>14,093,479</b>	<b>6,493,565</b>	<b>3,498,342</b>
Belle Creek township.....	124	22,081	14,872	38	715	2,255	708	2,169	598	731	1,780,730	670,450	281,950	166,870
Belvidere township.....	144	24,301	16,117	230	2,321	1,196	2,507	678	1,402	1,272	1,711,180	577,700	264,260	138,150
Burnside township.....	107	16,918	6,406	48	477	572	2,737	4,404	872	1,402	1,240,910	499,525	254,460	86,400
Cannon Falls township.....	105	21,956	11,940	14	140	1,261	4,264	1,058	1,610	1,669	1,392,975	518,500	254,730	122,650
Central Point township.....	10	794	445	22	83	74	115	22	33	33	104,000	41,000	21,500	9,275
Cherry Grove township.....	152	22,869	15,023	163	655	2,027	340	3,354	88	1,204	1,706,239	771,255	309,930	176,749
Featherstone township.....	135	22,160	13,024	17	11	2,687	2,644	1,532	1,197	1,048	1,918,595	672,957	349,530	241,134
Florence township.....	111	20,395	8,814	51	470	1,373	4,089	1,759	1,804	2,035	1,214,450	464,575	187,925	114,000
Goodhue township.....	132	21,482	15,628	45	197	3,244	249	762	109	948	2,365,400	803,700	377,730	228,280
Hay Creek township.....	130	21,931	10,621	38	349	1,029	2,318	4,846	1,472	1,264	1,373,856	569,162	271,650	123,375
Holden township.....	134	22,098	13,847	15	372	2,126	350	4,009	510	869	1,640,967	671,840	288,360	190,608
Kenyon township.....	144	21,703	14,073	80	429	3,848	434	1,309	298	637	2,071,550	865,615	387,300	190,698
Leon township.....	183	23,139	14,563	37	86	1,373	2,044	3,083	1,082	871	1,876,965	667,950	308,400	141,115
Minneola township.....	163	21,072	14,113	51	115	1,122	516	3,899	54	801	2,088,120	816,025	394,230	185,340
Pine Island township.....	164	22,440	14,377	22	396	3,067	553	1,378	728	829	2,171,640	837,775	419,700	272,486
Roscoe township.....	169	22,935	13,823	35	65	2,523	866	3,471	790	1,362	2,182,632	802,650	394,230	199,334
Stanton township.....	95	13,699	8,455	20	92	1,265	1,032	1,960	357	588	1,175,350	386,160	153,650	69,470
Vasa township.....	161	22,200	13,173	19	795	1,898	2,530	1,772	1,260	733	1,822,900	711,620	311,660	203,755
Wacouata township.....	15	2,015	779	10	17	80	291	560	216	79	133,900	57,100	32,300	8,125
Wanamingo township.....	151	23,727	15,429	78	247	3,721	800	1,814	649	989	2,403,680	881,050	417,560	159,225
Warsaw township.....	165	21,857	12,829	60	430	4,520	905	1,412	785	1,346	1,277,995	509,900	242,400	122,010
Welch township.....	132	23,158	13,247	24	1,122	1,267	3,394	1,648	1,577	879	1,375,600	492,240	243,730	110,225
Zumbrota township.....	166	22,021	15,283	8	74	1,959	531	2,537	116	1,513	2,234,055	804,150	362,600	231,996
<b>Grant County.....</b>	<b>1,377</b>	<b>325,241</b>	<b>233,847</b>	<b>5,346</b>	<b>7,779</b>	<b>27,879</b>	<b>3,965</b>	<b>18,390</b>	<b>2,272</b>	<b>25,860</b>	<b>17,037,982</b>	<b>5,212,170</b>	<b>2,467,068</b>	<b>1,618,517</b>
Delaware township.....	70	21,947	16,215	287	250	1,910	36	1,315	964	1,930	898,495	307,700	127,550	87,700
Elbow Lake township.....	93	20,257	10,031	248	127	2,250	36	590	364	1,651	1,206,840	384,400	183,000	109,550
Elk Lake township.....	95	18,128	11,418	162	433	1,427	1,047	1,300	252	2,037	1,039,090	357,240	170,400	86,400
Erdahl township.....	115	20,709	13,759	475	308	1,950	364	1,315	90	2,448	878,063	266,670	122,313	90,080
Gorton township.....	66	19,120	14,371	801	672	553	45	1,732	826	911	911,555	199,300	33,950	45,925
Land township.....	100	22,790	17,094	214	615	1,425	51	1,984	25	1,382	1,363,245	474,875	230,960	132,570
Lawrence township.....	66	18,876	14,104	437	925	1,922	55	234	14	1,185	998,950	250,190	110,580	105,710
Lien township.....	96	20,548	15,173	276	437	2,011	305	1,032	52	1,262	1,268,595	353,830	158,360	134,248
Logan township.....	79	22,514	17,641	567	616	1,639	98	1,196	25	1,632	913,280	239,405	118,790	45,725
Macville township.....	71	19,480	13,206	202	238	1,745	161	1,613	279	2,046	1,199,275	421,100	180,150	95,650
North Ottawa township.....	52	20,047	15,370	105	1,144	2,203	305	305	920	919	919,215	205,100	83,100	109,805
Pomme de Terre township.....	96	16,958	10,120	398	587	1,556	948	1,377	375	1,597	936,939	350,950	145,125	101,700
Roseville township.....	86	21,010	14,230	292	311	1,936	256	1,784	260	1,941	1,051,835	298,700	124,350	111,010
Rosford township.....	89	21,853	16,103	273	75	2,157	155	1,335	184	1,571	1,132,620	327,200	147,100	118,250
Sanford township.....	87	20,438	15,061	251	382	2,430	310	555	117	1,332	1,395,745	402,700	188,500	132,265
Stony Brook township.....	116	20,568	14,961	328	639	1,765	137	703	235	1,800	1,451,850	411,100	242,680	105,960
<b>Hennepin County.....</b>	<b>3,981</b>	<b>356,045</b>	<b>144,820</b>	<b>848</b>	<b>4,201</b>	<b>30,423</b>	<b>38,890</b>	<b>19,580</b>	<b>4,803</b>	<b>22,413</b>	<b>51,605,297</b>	<b>19,524,493</b>	<b>10,219,710</b>	<b>3,246,829</b>
Bloomington township.....	480	27,354	15,768	193	388	1,914	4,174	1,977	373	2,567	9,016,484	2,399,788	1,251,600	434,013
Brooklyn township.....	351	19,295	14,389	172	505	962	599	1,094	272	1,312	4,197,500	1,613,150	979,150	358,080
Champlin township.....	86	4,724	2,827	72	227	678	447	148	47	278	775,125	286,500	151,725	39,916
Corcoran township.....	235	22,574	12,030	14	688	1,889	3,991	1,302	256	1,904	2,944,790	1,185,400	557,800	269,970
Dayton township.....	133	13,866	8,438	46	82	2,932	1,101	4	68	721	1,373,400	502,425	272,300	104,310
Eden Prairie township.....	196	17,541	8,580	46	244	1,852	3,667	1,509	250	1,386	2,661,300	1,105,900	630,950	216,445
Excelsior township.....	119	2,309	1,137	2	87	262	335	73	141	272	1,635,743	771,200	465,500	171,680
Greenwood township.....	145	13,629	6,939	18	97	623	2,637	801	174	2,034	1,440,900	435,140	177,825	129,270
Hassan township.....	156	15,104	8,889	1	63	1,128	2,944	368	288	923	1,069,430	870,300	318,150	142,585
Independence township.....	299	19,511	9,931	30	555	958	3,734	2,489	136	1,678	2,788,325	1,089,750	568,390	180,345
Maple Grove township.....	224	20,450	13,079	35	17	1,305	3,356	627	471	1,550	2,414,825	1,009,900	479,250	244,487
Medina township.....	152	15,351	8,584	33	756	1,884	2,203	1,758	133	1,758	1,821,950	612,650	397,400	184,150
Minneapolis city.....	53	1,513	734	0	65	90	411	77	56	77	1,473,700	689,500	110,725	34,995
Minnetonka township.....	445	14,216	5,980	39	335	1,552	2,548	1,063	602	1,487	5,163,700	1,983,415	1,291,850	228,264
Minnetrista township.....	250	16,158	7,838	51	7									

AGRICULTURE—MINNESOTA

NUMBER OF FARMS, FARM ACREAGE, AND SPECIFIED FARM VALUES, BY COUNTIES AND MINOR CIVIL DIVISIONS: 1930—Continued

COUNTY AND MINOR CIVIL DIVISION	Number of farms April 1, 1930	ALL LAND IN FARMS, APRIL 1, 1930, CLASSIFIED ACCORDING TO USE IN 1929								SPECIFIED FARM VALUES, APRIL 1, 1930				
		All land in farms (acres)	Crop land			Pasture land			Wood-land not used for pasture (acres)	All other land in farms (acres)	Farm land and buildings (dollars)	All farm buildings (dollars)	Farmers' dwellings (dollars)	Farm implements and machinery (dollars)
			Crops harvested (acres)	Crop failure (acres)	Idle or fallow (acres)	Plow-able (acres)	Wood-land (acres)	All other (acres)						
<b>Houston County—Continued.</b>														
Sheldon township.....	167	18,293	7,108	12	169	1,402	6,645	720	596	1,641	1,195,970	371,140	135,200	95,178
Spring Grove township.....	163	22,366	12,718	33	245	1,815	4,345	1,838	509	863	2,240,073	750,665	331,050	176,741
Union township.....	89	14,660	6,132	19	190	537	6,013	766	651	373	878,000	307,000	150,400	86,290
Wilmington township.....	162	23,634	12,880	20	75	2,013	3,238	2,511	884	1,013	2,343,290	795,625	328,150	199,080
Winnebago township.....	126	22,549	9,186	83	—	2,243	7,787	1,170	799	1,572	1,442,480	652,225	211,525	125,008
Yucatan township.....	125	26,884	10,617	13	197	1,464	12,350	437	729	1,077	1,487,120	544,900	216,750	112,776
<b>Hubbard County.....</b>	<b>1,994</b>	<b>197,052</b>	<b>70,424</b>	<b>4,420</b>	<b>2,303</b>	<b>8,374</b>	<b>64,926</b>	<b>5,815</b>	<b>23,274</b>	<b>17,516</b>	<b>5,737,389</b>	<b>2,060,765</b>	<b>1,090,705</b>	<b>528,300</b>
Akeley township.....	84	8,480	2,619	155	332	24	3,127	1,007	812	404	298,104	110,625	59,925	26,315
Arago township.....	41	5,555	1,873	60	192	50	2,147	132	931	263	145,240	67,900	30,575	13,110
Badoura township.....	39	7,199	2,333	296	144	418	1,592	283	928	1,185	131,544	25,700	17,250	12,085
Clay township.....	9	1,690	137	3	10	—	659	100	786	15	17,860	6,925	2,650	3,027
Clover township.....	17	2,133	494	—	—	—	659	100	720	10	34,100	11,950	6,250	3,825
Crow Wing Lake township.....	34	6,225	2,494	310	—	490	2,205	—	762	144	151,330	64,100	32,275	8,046
Farden township.....	62	8,864	3,075	19	18	7	2,378	645	1,229	1,458	153,500	42,320	20,450	15,965
Fern township.....	46	7,676	1,953	24	63	506	4,011	129	1,195	475	299,215	90,200	50,575	23,625
Guthrie township.....	63	9,469	2,826	77	16	254	5,109	84	1,724	462	401,880	144,425	72,425	33,130
Hart Lake township.....	78	10,652	3,008	108	129	213	3,906	52	1,845	320	369,465	116,625	67,625	28,805
Helga township.....	70	4,876	1,157	5	41	77	1,635	36	1,402	523	113,805	34,125	17,100	10,815
Hendrickson township.....	31	13,117	6,188	719	79	865	3,331	475	875	594	467,050	162,500	85,500	57,180
Henrietta township.....	71	15,368	8,241	561	92	1,591	2,095	254	925	691	494,750	151,750	75,400	51,600
Lake Alice township.....	8	1,166	264	—	8	40	455	—	130	269	20,800	6,300	4,400	2,123
Lake Emma township.....	22	3,189	1,152	110	35	311	1,258	—	206	117	77,400	21,225	12,475	10,375
Lake George township.....	28	4,715	904	20	19	114	2,289	37	543	789	101,670	26,950	13,600	7,105
Lake Hattie township.....	28	5,469	1,262	20	7	70	1,526	540	543	1,501	106,400	29,850	16,150	10,600
Lake Port township.....	53	6,322	1,926	32	26	163	3,104	8	807	257	209,330	72,335	39,200	17,290
Mantrap township.....	41	5,668	1,763	204	13	241	2,221	183	1,568	410	111,000	54,800	31,450	9,685
Nevis township.....	86	8,275	2,968	424	285	472	2,823	120	1,085	428	239,945	125,200	76,300	11,810
Rockwood township.....	41	6,327	1,935	19	26	26	2,971	—	40	1,336	103,200	57,150	28,000	14,915
Schoolcraft township.....	19	2,253	620	—	—	223	811	—	599	599	40,500	16,610	7,790	5,890
Straight River township.....	82	13,437	6,006	378	416	694	3,827	390	865	871	414,460	157,925	77,780	42,235
Thorp township.....	14	1,666	343	—	—	8	513	—	40	699	46,700	17,450	7,780	4,235
Todd township.....	88	14,287	7,057	342	249	1,045	3,513	28	1,189	764	557,390	208,525	155,665	51,780
White Oak township.....	70	13,073	4,283	371	54	379	3,133	1,130	1,204	2,499	226,155	79,275	39,400	24,215
Township 142, range 32 (Steamboat River).....	6	536	86	—	—	10	250	30	127	43	23,000	10,375	3,450	665
<b>Isanti County.....</b>	<b>2,039</b>	<b>245,613</b>	<b>118,370</b>	<b>1,043</b>	<b>5,813</b>	<b>10,951</b>	<b>53,379</b>	<b>17,779</b>	<b>12,059</b>	<b>25,623</b>	<b>14,977,206</b>	<b>6,601,132</b>	<b>3,553,835</b>	<b>1,331,890</b>
Athens township.....	97	16,738	7,458	78	448	131	1,935	2,075	791	3,792	851,825	358,705	179,300	70,890
Bradford township.....	135	18,966	10,006	256	672	671	3,935	791	759	1,576	1,047,580	508,395	255,450	128,608
Cambridge township.....	192	21,369	11,476	114	612	1,559	2,704	1,949	1,164	1,731	1,728,110	700,772	381,450	171,558
Dalbo township.....	163	17,630	7,621	4	192	308	5,402	1,692	1,351	1,960	1,060,700	573,450	337,450	103,600
Isanti township.....	173	20,069	11,167	29	547	767	5,179	270	648	1,462	1,588,141	751,035	396,240	143,265
Maple Ridge township.....	191	29,142	17,663	36	65	474	7,602	715	564	3,003	1,235,000	606,750	308,750	106,160
North Branch township.....	187	21,047	10,694	69	919	1,161	4,499	485	524	1,706	1,520,460	679,220	381,020	148,923
Oxford township.....	82	10,992	4,431	10	371	138	1,595	1,847	468	2,109	508,400	215,550	119,050	55,715
Spencer Brook township.....	124	18,839	10,283	140	455	1,208	3,751	369	907	1,746	790,750	281,150	162,900	61,655
Springvale township.....	135	17,332	9,084	88	218	593	4,302	602	1,572	873	962,896	365,945	177,750	74,601
Stanchfield township.....	232	20,368	8,069	76	329	588	3,492	4,933	1,268	1,268	1,230,450	563,260	315,950	89,620
Stanford township.....	144	21,172	10,138	83	133	357	6,576	1,664	519	1,802	1,131,550	446,850	223,350	85,150
Wyandott township.....	173	20,174	10,856	65	572	2,970	1,405	487	1,224	2,566	1,293,400	574,500	315,175	92,865
<b>Itasca County.....</b>	<b>2,278</b>	<b>218,333</b>	<b>46,820</b>	<b>1,239</b>	<b>1,849</b>	<b>6,932</b>	<b>79,830</b>	<b>8,688</b>	<b>51,980</b>	<b>22,045</b>	<b>7,964,191</b>	<b>3,134,554</b>	<b>1,659,960</b>	<b>916,984</b>
Alwood township.....	29	4,265	485	2	30	141	1,990	40	1,835	132	59,100	23,225	14,790	11,972
Arho township.....	27	2,080	783	28	25	156	671	—	231	241	103,175	43,000	16,825	14,495
Ardenhurst township.....	33	3,940	621	19	22	18	1,793	20	1,221	196	124,310	63,300	29,975	12,085
Balsam township.....	51	5,234	1,041	—	—	28	2,312	30	1,170	602	159,200	81,975	32,875	22,420
Bass Brook township.....	58	5,619	1,781	14	6	247	1,752	437	716	696	206,560	82,460	45,810	30,170
Bass Lake township.....	45	3,152	546	15	32	67	648	205	1,520	219	98,325	35,425	21,800	11,410
Beaumont township.....	39	4,443	652	28	70	49	1,733	30	1,538	42	92,898	33,405	20,205	15,790
Bigfork township.....	59	5,539	796	24	43	328	1,621	242	605	1,640	142,400	62,710	43,450	12,122
Blackberry township.....	49	3,945	1,006	223	100	116	2,033	667	832	251	280,375	69,550	37,075	32,080
Bowstring township.....	39	3,163	633	4	33	265	1,663	171	970	870	106,550	40,050	21,950	7,277
Carpenter township.....	39	4,874	1,331	—	—	392	2,637	362	2,065	235	385,500	158,250	72,150	62,310
Deer River township.....	53	7,919	2,062	16	9	96	2,127	54	1,340	764	220,050	74,265	42,340	13,760
Faery township.....	25	3,842	1,436	1	1	25	2,721	95	985	424	130,905	36,480	23,325	22,125
Good Hope township.....	78	8,415	1,672	66	89	60	2,479	717	2,274	1,058	341,380	137,050	70,935	26,572
Grand Rapids township.....	129	8,636	2,928	44	6	536	2,744	723	822	551	693,995	318,900	176,650	51,302
Grafton township.....	19	2,545	548	—	—	66	819	105	827	119	52,750	12,775	6,375	6,575
Greenway township.....	29	1,773	531	—	—	19	588	51	542	42	149,930	55,025	23,375	8,090
Harris township.....	63	1,860	139	75	212	2,238	159	2,300	361	358,280	135,700	69,825	40,100	
Iren Range township.....	4	373	119	9	58	117	26	—	4	29	10,200	11,250	1,200	—
Kinghurst township.....	40	3,417	317	10	47	737	93	—	1,942	271	72,400	30,450	21,225	13,310
Lake Jessie township.....	63	4,845	894	28	39	132	1,714	53	1,898	90	220,680	80,620	49,350	20,065
Lawrence township.....	48	3,519	1,068	12	33	50	1,387	—	599	400	146,000	68,800	40,000	33,880
Liberty township.....	22	2,929	332	39	5	106	1,155	—	1,257	54	58,585	16,190	11,	

# AGRICULTURE—MINNESOTA

NUMBER OF FARMS, FARM ACREAGE, AND SPECIFIED FARM VALUES, BY COUNTIES AND MINOR CIVIL DIVISIONS: 1930—Continued

COUNTY AND MINOR CIVIL DIVISION	Number of farms April 1, 1930	ALL LAND IN FARMS, APRIL 1, 1930, CLASSIFIED ACCORDING TO USE IN 1929								SPECIFIED FARM VALUES, APRIL 1, 1930				
		All land in farms (acres)	Crop land			Pasture land			Wood-land not used for pasture (acres)	All other land in farms (acres)	Farm land and buildings (dollars)	All farm buildings (dollars)	Farmers' dwellings (dollars)	Farm implements and machinery (dollars)
			Crops harvested (acres)	Crop failure (acres)	Idle or fallow (acres)	Plow-able (acres)	Wood-land (acres)	All other (acres)						
<b>Itasca County—Continued.</b>														
Spang township.....	23	3,083	661	32	58	68	1,268	142	1,498	256	146,650	40,550	17,450	17,360
Stokes township.....	31	2,643	358	—	—	61	333	140	795	958	53,660	19,800	9,970	6,065
Third River township.....	20	2,752	340	—	90	183	722	110	1,263	44	88,760	28,200	14,800	7,222
Trout Lake township.....	92	8,265	2,136	21	41	165	3,921	237	853	891	347,215	155,875	78,875	34,316
Wabana township.....	23	3,322	352	32	—	10	1,390	—	244	244	78,100	24,925	14,000	6,242
Wawina township.....	67	4,539	1,532	—	65	132	2,265	110	276	129	202,300	101,000	62,795	27,695
Wirt township.....	27	2,477	451	10	20	20	1,185	74	603	114	93,790	25,765	14,300	15,529
Frac. twp. 53, range 24.....	32	3,753	982	179	24	82	1,413	324	613	136	133,100	37,950	18,400	18,236
Frac. twp. 53, range 25.....	8	1,360	237	—	6	150	233	—	652	80	46,400	12,220	7,300	6,800
Township 54, range 26.....	16	1,460	320	68	46	46	489	—	459	67	67,075	26,325	14,450	12,550
Township 55, range 23.....	47	4,124	1,122	18	62	227	1,416	139	826	314	176,800	82,320	40,900	23,640
Frac. twp. 55, range 27.....	33	4,689	1,475	24	15	62	1,588	487	897	121	212,935	80,355	35,525	18,009
S. 1/2 frac. twp. 56, range 27.....	4	480	220	—	—	—	230	—	28	2	38,000	11,800	5,000	2,800
Township 57, range 26.....	23	1,474	183	—	30	23	46	—	818	118	114,960	66,850	26,600	6,600
Township 58, range 22.....	32	2,634	598	37	115	444	780	266	321	73	162,900	46,600	12,900	10,425
Township 58, range 23.....	18	1,079	226	—	—	11	708	—	39	95	41,450	20,150	9,900	7,135
Township 58, range 20.....	17	983	252	4	10	10	84	213	355	55	32,200	12,300	7,350	2,875
Frac. twp. 58, range 27.....	10	537	135	—	27	—	74	—	118	111	15,500	7,300	4,550	2,160
Township 59, range 22.....	31	1,803	326	23	5	30	702	—	678	39	43,890	19,240	13,185	12,504
Township 59, range 23.....	4	1,040	24	—	—	—	32	—	954	—	9,640	1,820	1,570	1,475
Township 59, range 24.....	9	390	46	—	—	—	57	—	224	—	6,200	2,600	2,200	2,430
Township 60, range 23.....	3	200	33	—	—	—	60	—	110	—	4,400	1,600	1,100	1,950
Township 60, range 25.....	5	289	58	—	—	—	40	—	231	—	4,700	1,840	1,280	1,363
Township 61, range 25.....	8	906	110	—	—	30	40	—	736	—	13,000	4,800	2,800	9,950
Township 62, range 25.....	5	1,210	196	—	—	—	203	109	202	514	18,000	7,100	5,330	2,665
Township 62, range 26.....	12	8,815	1,088	24	214	166	3,403	319	1,835	1,766	123,410	39,923	19,450	13,690
Township 143, range 26 (pt.).....	5	1,820	244	10	35	15	848	—	180	488	31,800	14,700	10,175	4,025
Township 145, range 26 (pt.).....	10	621	214	—	—	—	169	—	46	82	14,800	5,950	2,900	2,878
Township 146, range 26.....	15	1,382	253	—	—	35	487	—	100	507	34,975	15,725	8,025	3,735
Township 147, range 26.....	8	1,701	523	—	13	95	509	40	48	533	33,695	14,225	5,900	5,670
Township 147, range 29.....	3	441	88	2	5	28	218	11	71	518	24,375	13,445	5,300	3,636
Township 147, range 29.....	3	450	43	—	—	—	204	—	220	13	8,700	3,200	1,700	1,700
All other minor civil divs. (12)	3	400	53	—	—	5	95	—	—	247	7,400	2,850	1,750	530
<b>Jackson County.....</b>	<b>2,244</b>	<b>434,444</b>	<b>329,404</b>	<b>1,095</b>	<b>1,222</b>	<b>45,906</b>	<b>3,998</b>	<b>26,598</b>	<b>1,207</b>	<b>25,726</b>	<b>41,336,444</b>	<b>6,991,494</b>	<b>4,289,250</b>	<b>3,017,871</b>
Alba township.....	80	21,895	17,513	96	15	1,821	6	1,316	6	1,122	1,799,620	368,000	160,085	128,400
Belmont township.....	117	21,391	15,217	—	42	1,167	1,188	2,437	25	1,815	2,083,781	561,150	277,300	144,750
Christiania township.....	109	21,561	16,511	—	70	3,838	15	23	10	1,594	2,073,639	574,100	238,250	138,335
Delafield township.....	107	22,577	17,034	14	34	2,656	179	998	246	1,416	2,133,090	532,620	240,690	161,326
Des Moines township.....	141	20,526	14,375	—	73	1,828	1,042	2,038	93	1,079	2,235,109	606,444	306,600	153,675
Enterprise township.....	135	23,090	18,054	26	68	2,045	77	736	63	1,396	2,517,060	672,260	280,450	235,125
Ewington township.....	111	22,224	17,579	116	5	2,645	5	294	59	1,138	1,907,520	597,650	165,300	157,800
Heron Lake township.....	124	22,083	16,900	210	112	4,005	204	59	77	1,116	2,252,228	520,000	230,100	195,310
Hunter township.....	134	23,277	17,758	15	14	3,342	151	787	10	1,180	2,244,602	529,530	210,300	129,210
Kimball township.....	104	21,121	16,484	10	134	3,048	83	831	4	1,354	1,768,565	515,900	191,000	127,510
La Crosse township.....	86	21,877	17,005	63	120	1,943	121	1,861	309	1,057	1,792,190	335,150	133,480	119,950
Middleton township.....	125	23,013	17,147	16	69	2,438	121	1,861	95	1,787	2,381,170	537,050	234,725	165,710
Minnesota township.....	100	20,731	14,683	80	107	2,512	200	1,417	30	1,387	1,678,984	327,500	131,550	101,880
Petersburg township.....	138	23,306	17,523	25	—	1,706	425	2,210	30	1,387	2,298,970	544,200	273,800	160,852
Rost township.....	117	23,054	17,983	91	20	2,379	52	1,059	54	1,416	2,228,650	558,535	221,150	196,985
Round Lake township.....	105	20,320	15,546	57	18	1,767	45	1,989	—	1,186	1,767,800	479,660	230,900	95,875
Sloax Valley township.....	103	22,418	16,252	165	4	1,424	—	—	—	1,507	2,438,045	671,675	230,250	144,125
Welmer township.....	88	17,936	13,253	—	48	892	101	2,011	124	1,507	1,438,025	384,980	163,800	79,292
West Heron Lake township.....	86	18,576	14,750	82	238	2,305	8	534	11	888	1,767,600	426,800	152,720	146,315
Wisconsin township.....	125	21,957	17,337	29	31	1,885	96	921	20	1,638	2,749,095	645,050	271,800	235,995
<b>Kanabec County.....</b>	<b>1,535</b>	<b>192,242</b>	<b>71,162</b>	<b>1,092</b>	<b>1,783</b>	<b>4,597</b>	<b>63,097</b>	<b>22,930</b>	<b>12,002</b>	<b>15,599</b>	<b>10,553,533</b>	<b>4,333,760</b>	<b>2,115,136</b>	<b>879,700</b>
Ann Lake township.....	26	4,783	999	31	80	—	1,618	101	1,700	254	164,400	60,800	26,800	18,113
Arthur township.....	161	20,378	8,698	230	372	740	3,501	5,482	1,186	1,186	1,319,833	501,200	261,250	95,190
Brunswick township.....	200	20,598	8,016	164	292	274	8,804	538	1,301	1,269	1,434,340	636,520	324,800	132,600
Comfort township.....	158	20,171	8,852	209	156	893	6,488	1,652	1,499	1,499	1,262,980	530,125	240,530	167,432
Ford township.....	22	4,471	858	6	—	96	1,301	912	932	366	105,350	33,825	18,800	11,725
Grass Lake township.....	200	19,998	7,952	117	74	245	2,081	7,581	262	1,706	1,453,700	572,455	280,330	105,765
Hay Brook township.....	28	4,100	677	8	—	81	1,832	161	90	1,251	128,975	39,300	22,140	8,005
Hillman township.....	71	8,563	2,373	26	10	33	4,275	373	1,111	362	339,145	143,250	71,690	37,510
Kanabec township.....	94	13,040	4,113	63	140	70	4,128	1,754	1,584	1,188	521,075	237,050	119,750	36,480
Knife Lake township.....	116	13,981	5,801	1	91	421	4,459	1,217	900	1,031	698,995	261,720	123,750	72,280
Kroschel township.....	50	7,480	2,261	—	—	58	3,496	5	439	1,181	310,000	157,150	71,050	26,315
Peace township.....	62	9,408	2,658	51	314	985	3,305	804	1,022	333,400	124,400	59,950	38,195	
Pomroy township.....	88	11,301	4,132	21	26	227	4,515	25	1,406	886	516,050	240,965	121,150	42,515
South Fork township.....	144	18,575	7,561	145	113	272	6,925	1,658	862	1,039	1,125,820	446,620	199,790	86,280
Whited township.....	115	15,425	6,151	20	155	532	6,389	667	135	1,356	838,870	345,380	153,555	58,310
<b>Kandiyohi County.....</b>	<b>2,544</b>	<b>472,553</b>	<b>318,791</b>	<b>7,791</b>	<b>5,595</b>	<b>27,948</b>	<b>15,653</b>	<b>40,494</b>	<b>5,723</b>	<b>48,655</b>	<b>30,718,660</b>	<b>9,219,905</b>	<b>4,535,335</b>	<b>2,680,063</b>
Arctander township.....	110	22,715	15,814	14	23	2,985	43							

AGRICULTURE—MINNESOTA

NUMBER OF FARMS, FARM ACREAGE, AND SPECIFIED FARM VALUES, BY COUNTIES AND MINOR CIVIL DIVISIONS: 1930—Continued

COUNTY AND MINOR CIVIL DIVISION	Number of farms April 1, 1930	ALL LAND IN FARMS, APRIL 1, 1930, CLASSIFIED ACCORDING TO USE IN 1929								SPECIFIED FARM VALUES, APRIL 1, 1930				
		All land in farms (acres)	Crop land			Pasture land			Wood-land not used for pasture (acres)	All other land in farms (acres)	Farm land and buildings (dollars)	All farm buildings (dollars)	Farmers' dwellings (dollars)	Farm implements and machinery (dollars)
			Crops harvested (acres)	Crop failure (acres)	Idle or fallow (acres)	Plow-able (acres)	Wood-land (acres)	All other (acres)						
<b>Kandiyohi County—Continued.</b>														
Lake Lillian township.....	98	22,016	15,448	498	110	1,041	83	1,924	375	2,587	1,178,510	328,700	170,800	126,215
Maure township.....	103	23,353	15,850	36	187	969	131	1,753	59	1,370	1,341,330	526,400	278,900	110,370
New London township.....	121	14,079	6,826	63	75	143	2,704	1,788	792	1,088	800,000	339,550	167,275	52,110
Norway Lake township.....	105	19,813	10,829	23	335	575	788	2,585	499	3,188	989,415	275,550	142,160	70,250
Roseland township.....	118	21,743	15,782	1,170	10	827	34	2,002	39	1,849	1,377,050	415,050	202,000	154,690
Roseville township.....	88	18,176	11,727	470	286	1,041	627	2,084	180	1,161	1,759,960	306,700	142,160	68,570
St. Johns township.....	88	19,957	13,660	327	491	2,210	90	865	1	1,161	1,759,960	306,700	142,160	68,570
Whitefield township.....	106	23,151	16,286	1,094	113	944	43	2,438	38	2,183	1,658,425	615,810	229,650	135,355
Willmar township.....	118	18,991	12,742	267	788	1,180	127	1,870	174	1,843	1,671,375	580,200	285,950	135,620
<b>Kitsen County.....</b>	<b>1,344</b>	<b>439,016</b>	<b>344,693</b>	<b>3,649</b>	<b>87,233</b>	<b>82,146</b>	<b>33,265</b>	<b>25,728</b>	<b>13,965</b>	<b>27,377</b>	<b>12,524,314</b>	<b>3,510,494</b>	<b>1,825,530</b>	<b>1,385,099</b>
Arveson township.....	35	8,780	3,484	1	422	140	1,270	1,204	162	2,097	175,375	64,435	38,350	28,075
Cannon township.....	20	5,272	2,523	136	297	465	558	626	339	953	89,850	34,150	15,950	13,300
Caribou township.....	40	10,268	4,040	49	277	478	1,395	2,570	515	953	83,220	30,140	17,820	12,868
Clow township.....	27	15,648	9,341	40	2,755	2,066	700	700	746	386,090	81,800	42,260	52,950	
Davis township.....	45	21,660	12,075	61	4,952	2,484	4	199	8	877	616,800	136,399	66,700	55,200
Deerwood township.....	64	15,946	7,345	122	1,050	558	967	2,054	1,740	2,130	374,465	139,450	84,050	35,025
Granville township.....	58	17,385	10,671	11	2,132	1,593	1,675	426	261	779	500,475	145,300	61,700	73,600
Hallock township.....	51	21,240	13,791	314	3,416	1,265	1,477	384	99	584	989,070	246,900	113,560	92,800
Hamden township.....	23	11,896	6,969	65	1,375	1,351	1,370	10	165	691	407,310	91,600	45,600	37,725
Hazleton township.....	59	15,013	6,905	124	1,225	912	2,345	700	1,214	1,588	424,635	130,925	60,675	37,775
Hill township.....	39	16,843	10,385	87	3,051	1,437	1,476	40	85	302	522,210	118,000	53,255	48,795
Jupiter township.....	87	19,439	10,882	45	1,760	699	1,888	908	2,483	774	514,475	182,675	104,775	74,300
McKinley township.....	19	5,290	2,294	67	1,440	134	1,095	770	212	569	70,600	22,100	15,850	9,875
Norway township.....	56	12,586	5,732	6	151	349	495	2,937	451	2,445	255,009	87,600	47,650	30,350
Pelan township.....	19	5,433	2,564	6	243	108	178	1,290	287	793	115,210	37,650	21,750	10,220
Percy township.....	31	6,342	2,199	115	170	170	249	2,039	326	1,253	121,465	38,650	22,850	11,795
Poppleton township.....	71	16,490	7,045	56	893	1,145	2,754	1,207	1,497	1,893	412,860	137,950	81,800	31,620
Red River township.....	63	25,479	16,841	514	2,233	1,219	2,724	608	225	1,115	984,165	268,870	139,400	105,415
Richardville township.....	64	22,278	11,746	50	2,109	1,760	2,825	2,085	921	782	388,825	120,675	61,875	48,970
St. Joseph township.....	34	7,485	2,384	174	400	1,561	1,331	302	767	586	112,665	30,025	17,450	8,750
St. Vincent township.....	81	31,188	18,514	320	5,061	4,062	712	643	698	1,101,330	272,600	130,275	114,010	
Skane township.....	41	20,875	14,269	436	3,425	1,203	80	448	40	732	538,290	150,300	72,175	78,995
Springs Brook township.....	62	19,356	12,491	62	2,042	646	1,498	1,213	982	774	504,400	138,600	69,000	70,450
Svea township.....	37	18,080	10,158	376	3,779	1,575	120	120	678	509,800	121,200	55,660	30,735	
Tagner township.....	42	17,405	11,225	55	3,270	991	100	907	35	824	533,700	140,100	78,560	80,528
Telen township.....	77	18,701	10,555	275	3,282	1,456	1,568	160	172	723	798,300	231,600	134,600	52,225
Thompson township.....	84	26,548	15,821	42	3,498	2,222	2,874	779	387	855	884,395	276,230	151,375	126,065
Township 161, range 45.....	7	3,046	1,634	160	49	330	369	5	572	92,540	23,700	11,260	5,560	
Township 162, range 45.....	8	1,550	792	98	161	48	136	60	220	245	16,790	5,570	3,075	2,630
<b>Koochiching County.....</b>	<b>1,278</b>	<b>167,813</b>	<b>29,693</b>	<b>764</b>	<b>1,836</b>	<b>1,998</b>	<b>45,879</b>	<b>6,185</b>	<b>63,558</b>	<b>18,120</b>	<b>4,143,146</b>	<b>1,312,792</b>	<b>756,694</b>	<b>548,472</b>
Bannock township.....	10	2,529	277	3	21	1,021	95	1,001	111	40,600	13,450	8,000	5,420	
Bear River township.....	11	1,472	227	82	21	226	40	457	480	38,800	14,300	8,475	3,235	
Beaver township.....	33	4,194	702	28	44	6	1,134	162	1,500	578	117,920	46,750	21,825	21,905
Big Falls township.....	29	2,975	514	3	69	29	602	51	631	1,076	77,300	39,750	28,825	11,905
Bridge township.....	29	2,281	465	71	95	237	693	11	592	117	55,130	18,060	10,745	6,350
Cingmars township.....	41	4,424	1,141	10	27	1,566	63	1,521	96	1,330	133,470	32,700	17,435	19,627
Cross River township.....	41	7,071	964	4	19	1,343	434	3,679	651	123,935	27,200	12,575	12,425	
Dentaybow township.....	21	3,482	464	4	19	143	604	60	431	757	47,130	16,400	6,425	9,020
Dinner Creek township.....	19	3,038	292	42	5	265	40	2,371	23	35,090	9,500	5,350	1,810	
Englewood township.....	63	6,970	1,327	15	94	21	3,045	2,182	286	221,560	75,080	48,495	23,151	
Evergreen township.....	23	2,833	533	3	84	1,153	84	1,060	84	50,985	11,950	6,475	3,650	
Forest Grove township.....	29	3,062	700	33	33	982	126	289	932	64,755	19,840	8,050	5,080	
Govdy township.....	5	1,433	118	9	12	490	14	777	13	17,350	2,700	1,660	2,210	
Grand Falls township.....	18	2,060	270	2	46	536	55	674	507	39,350	13,400	8,220	9,565	
Henry township.....	13	1,709	252	57	41	37	432	628	262	27,590	7,100	3,625	2,515	
Indus township.....	31	5,318	1,165	72	46	76	931	528	1,783	171	134,400	34,225	21,300	18,330
Jameson township.....	89	8,434	2,076	16	19	62	1,825	589	4,267	162	284,654	67,025	42,200	30,645
Kilze township.....	9	1,195	146	9	20	144	198	644	34	12,300	4,300	3,075	2,240	
Koochiching township.....	114	8,114	1,626	47	86	125	1,745	279	3,506	700	535,576	180,677	108,889	78,389
Lindford township.....	21	3,226	544	4	2	1	1,272	1,291	112	71,500	31,200	20,400	10,600	
Manitou township.....	36	7,958	971	86	126	90	1,634	280	3,478	1,313	109,000	22,200	9,800	12,650
Meadow Brook township.....	37	5,662	798	17	172	27	1,023	990	1,334	1,301	196,175	61,150	38,300	20,120
Meding township.....	20	1,770	422	3	60	68	525	49	336	562	56,200	17,625	11,000	11,150
Murphy township.....	48	7,361	1,958	111	9	144	1,653	376	1,857	1,302	177,590	46,500	21,875	29,000
Nett River township.....	13	2,097	174	9	25	23	1,602	370	847	261	22,830	7,175	3,990	1,275
Pinetop township.....	18	3,016	565	6	26	25	1,492	1,456	150	61,200	14,240	7,550	5,985	
Pum Creek township.....	6	832	96	6	26	25	198	473	8	17,720	6,800	2,725	6,945	
Rapid River township.....	13	2,706	236	10	31	7	151	151	443	1,641	25,660	9,750	6,900	2,980
Rat Root township.....	15	4,203	1,018	39	68	78	1,208	31	1,368	368	124,205	44,850	27,025	12,450
Ray township.....	15	2,132	469	1	30	18	526	135	984	29	42,400	13,600	8,100	4,125
Reedy township.....	34	5,662	648	20	152	28	1,497	2,569	108	108,125	38,050	23,600	16,100	
Sault township.....	58	9,407	1,712	51	46	48	2,172	5	4,507	866	221,400	63,500	32,175	26,730
Sturgeon River township.....	28	3,595	417	5	14	12	1,034	421	2,037	76	64,600	15,085	19,085	6,035
Summersville township.....	50	7,967	1,264	44	30	101	3							

AGRICULTURE—MINNESOTA

303

NUMBER OF FARMS, FARM ACREAGE, AND SPECIFIED FARM VALUES, BY COUNTIES AND MINOR CIVIL DIVISIONS: 1930—Continued

COUNTY AND MINOR CIVIL DIVISION	Number of farms April 1, 1930	ALL LAND IN FARMS, APRIL 1, 1930, CLASSIFIED ACCORDING TO USE IN 1929									SPECIFIED FARM VALUES, APRIL 1, 1930			
		Crop land				Pasture land			Wood-land not used for pasture	All other land in farms	Farm land and buildings	All farm buildings	Farmers' dwellings	Farm implements and machinery
		All land in farms	Crops harvested	Crop failure	Idle or fallow	Plow-able	Wood-land	All other						
		(acres)	(acres)	(acres)	(acres)	(acres)	(acres)	(acres)	(acres)	(acres)	(dollars)	(dollars)	(dollars)	(dollars)
<b>Lac qui Parle County</b> .....	<b>2, 109</b>	<b>478, 900</b>	<b>380, 183</b>	<b>3, 276</b>	<b>4, 148</b>	<b>28, 936</b>	<b>4, 199</b>	<b>28, 391</b>	<b>3, 219</b>	<b>27, 548</b>	<b>37, 560, 304</b>	<b>8, 913, 160</b>	<b>4, 948, 510</b>	<b>2, 955, 313</b>
Agassiz township.....	94	21, 293	16, 450	110	40	535	288	2, 525	14	1, 331	1, 433, 445	408, 880	217, 200	127, 240
Arena township.....	85	22, 155	18, 388	113	65	1, 925	—	72	2	1, 388	1, 650, 300	398, 100	152, 200	121, 600
Augusta township.....	72	18, 802	15, 143	311	249	1, 361	44	760	55	860	1, 446, 750	279, 400	125, 800	120, 305
Baxter township.....	117	22, 060	17, 708	64	34	2, 027	74	849	75	1, 249	1, 807, 500	616, 840	252, 200	151, 315
Camp Release township.....	52	17, 936	13, 716	—	50	1, 432	436	1, 456	71	785	1, 346, 550	382, 000	192, 150	112, 604
Cerro Gordo township.....	111	23, 192	19, 412	145	201	1, 888	146	286	521	593	2, 275, 435	519, 710	246, 300	164, 505
Freeland township.....	98	22, 160	17, 767	224	30	1, 636	281	1, 144	121	957	1, 600, 590	389, 410	198, 080	147, 135
Garfield township.....	93	23, 145	18, 682	55	163	1, 113	103	1, 342	243	1, 444	1, 605, 820	335, 610	164, 400	119, 540
Hamlin township.....	99	23, 233	18, 805	251	42	1, 319	46	1, 040	32	1, 668	1, 694, 250	359, 050	190, 200	130, 840
Hantheo township.....	69	20, 148	13, 801	183	382	605	25	3, 316	59	1, 717	1, 401, 130	367, 700	145, 850	103, 420
Lac qui Parle township.....	84	18, 740	13, 573	48	121	793	1, 038	2, 023	424	720	1, 478, 985	318, 930	168, 630	113, 684
Lake Shore township.....	124	33, 071	25, 757	225	486	2, 382	71	1, 924	187	2, 029	2, 695, 675	683, 060	315, 200	280, 829
Madison township.....	100	21, 449	17, 659	153	427	1, 976	—	69	50	1, 115	2, 471, 770	567, 175	290, 400	124, 120
Manfred township.....	80	18, 063	13, 120	154	262	402	95	2, 406	91	1, 593	1, 220, 060	241, 400	137, 900	73, 800
Maxwell township.....	106	22, 250	18, 534	101	336	1, 522	144	1, 613	359	641	1, 881, 130	426, 170	192, 800	130, 912
Mehurin township.....	74	18, 983	13, 983	374	305	850	40	1, 827	96	1, 508	1, 375, 650	282, 200	120, 350	110, 800
Perry township.....	95	24, 188	20, 081	307	666	1, 379	9	993	20	733	1, 640, 270	395, 100	185, 000	132, 500
Providence township.....	99	24, 122	19, 616	162	93	1, 199	19	1, 344	65	1, 624	1, 824, 230	411, 500	198, 300	165, 935
Riverside township.....	119	21, 552	17, 929	187	54	1, 363	505	266	60	1, 188	2, 025, 515	535, 730	269, 100	142, 065
Ten Mile Lake township.....	121	22, 537	17, 378	—	110	1, 316	81	651	491	2, 600	2, 004, 829	474, 900	241, 400	150, 250
Walter township.....	83	18, 078	15, 040	46	42	1, 068	58	1, 386	138	900	1, 157, 620	314, 390	135, 700	113, 230
Yellow Bank township.....	104	22, 143	17, 384	58	50	815	796	2, 009	136	855	1, 541, 949	392, 925	203, 150	146, 585
<b>Lake County</b> .....	<b>298</b>	<b>28, 108</b>	<b>4, 993</b>	<b>38</b>	<b>140</b>	<b>663</b>	<b>10, 554</b>	<b>576</b>	<b>4, 372</b>	<b>1, 733</b>	<b>1, 137, 435</b>	<b>692, 745</b>	<b>365, 300</b>	<b>108, 600</b>
Beaver Bay township.....	18	2, 043	942	2	—	52	1, 234	12	215	196	51, 500	25, 740	15, 600	6, 250
Crystal Bay township.....	16	1, 650	267	2	6	—	559	60	355	451	21, 260	13, 200	9, 850	2, 810
Silver Creek township.....	55	4, 510	894	6	3	319	1, 828	107	991	362	264, 600	144, 900	76, 600	24, 550
Two Harbors township.....	102	8, 282	1, 565	21	86	127	4, 154	315	1, 832	179	276, 750	124, 930	82, 950	22, 215
Waldo township.....	95	5, 696	1, 916	—	148	2, 682	64	856	99	856	530, 725	282, 125	172, 300	49, 700
All other minor civil divs. (2) 1	10	927	109	7	23	17	167	15	143	446	22, 600	11, 850	8, 100	3, 475
<b>Lake of the Woods County</b> .....	<b>723</b>	<b>113, 078</b>	<b>21, 989</b>	<b>516</b>	<b>1, 364</b>	<b>2, 199</b>	<b>24, 786</b>	<b>4, 541</b>	<b>28, 683</b>	<b>18, 990</b>	<b>2, 192, 033</b>	<b>678, 550</b>	<b>369, 365</b>	<b>261, 746</b>
Angle township.....	9	1, 638	122	55	0	30	158	34	937	293	22, 900	7, 050	4, 750	3, 075
Crystalline township.....	33	5, 012	1, 728	32	4	144	278	424	133	2, 203	169, 360	45, 050	22, 700	20, 595
Beaver Dam township.....	10	1, 950	337	7	29	5	723	—	606	243	17, 045	5, 625	3, 150	1, 420
Boone township.....	15	4, 026	413	—	11	2	461	10	2, 609	520	46, 480	7, 000	3, 500	10, 226
Children township.....	25	3, 800	740	1	28	71	1, 094	101	1, 170	596	80, 160	30, 875	15, 075	7, 805
Cloverdale township.....	7	837	69	—	—	—	171	—	378	209	5, 275	1, 325	825	1, 400
Eugene township.....	11	1, 557	259	25	15	43	617	62	304	232	14, 150	5, 530	3, 775	4, 425
Gudrid township.....	34	4, 817	841	24	80	20	1, 300	144	2, 239	169	127, 045	39, 250	23, 390	14, 910
Hilwood township.....	18	3, 329	643	33	12	143	794	146	787	771	31, 565	13, 850	9, 125	3, 300
Kell township.....	12	2, 135	323	—	—	—	460	—	1, 256	49	30, 000	12, 125	5, 225	3, 825
Lakewood township.....	28	5, 160	720	25	30	134	1, 042	45	937	253	53, 025	13, 210	6, 200	8, 185
McDougal township.....	40	8, 207	2, 108	18	103	280	3, 175	1, 343	947	263	167, 875	65, 015	35, 925	18, 184
Meadowland township.....	35	5, 522	323	—	9	—	861	—	4, 253	78	43, 700	7, 675	4, 420	5, 140
Myhra township.....	24	2, 726	728	—	—	—	590	66	1, 098	166	55, 400	19, 575	9, 250	5, 507
Norris township.....	12	2, 427	308	27	24	18	670	—	1, 121	259	15, 775	5, 000	2, 425	2, 950
Noyes township.....	11	1, 828	381	35	—	6	741	209	393	63	11, 908	3, 850	1, 700	1, 800
Park township.....	11	1, 040	276	—	80	160	856	35	354	350	22, 500	5, 700	3, 650	730
Pioneer township.....	6	840	—	—	—	—	220	—	523	20	7, 250	2, 550	1, 200	1, 150
Potamo township.....	16	2, 607	308	24	55	34	611	40	739	820	39, 400	11, 000	5, 550	2, 845
Prosper township.....	12	1, 118	139	—	34	72	559	97	172	45	20, 450	9, 150	6, 000	2, 150
Rapid River township.....	12	2, 560	287	—	8	15	385	—	932	932	32, 940	8, 300	5, 125	2, 280
Spooner township.....	74	8, 281	2, 819	28	78	170	1, 940	134	2, 922	164	273, 725	95, 225	49, 350	30, 775
Swiftwater township.....	44	7, 343	1, 461	56	201	82	1, 183	—	4, 140	220	126, 190	34, 690	22, 565	20, 105
Victory township.....	20	3, 090	459	20	12	—	406	—	2, 114	79	33, 700	9, 900	4, 275	4, 957
Wabania township.....	63	8, 400	2, 088	—	165	217	1, 532	36	1, 341	3, 021	244, 550	85, 565	49, 560	22, 085
Walhalla township.....	41	5, 760	1, 418	6	134	9	2, 162	35	1, 309	687	151, 250	40, 450	23, 350	17, 635
Wheeler township.....	31	6, 466	1, 033	40	115	186	229	667	210	2, 986	130, 350	42, 670	19, 490	15, 366
Zippel township.....	28	4, 822	872	36	125	92	1, 477	657	1, 003	600	91, 525	26, 575	16, 315	13, 521
Township 157, range 33.....	5	800	25	—	—	—	20	50	—	—	7, 300	1, 000	1, 100	930
Township 158, range 30.....	9	1, 630	159	—	3	100	96	67	1, 071	134	33, 500	9, 800	5, 600	5, 495
Township 158, range 34.....	18	2, 640	298	24	2	20	169	39	1, 920	168	23, 950	4, 050	2, 550	5, 335
All other minor civil divs. (5) 1	7	1, 040	228	—	10	29	240	100	399	34	12, 900	3, 900	1, 650	1, 550
<b>Le Sueur County</b> .....	<b>2, 139</b>	<b>270, 412</b>	<b>162, 462</b>	<b>987</b>	<b>529</b>	<b>10, 672</b>	<b>32, 565</b>	<b>39, 847</b>	<b>5, 074</b>	<b>16, 176</b>	<b>32, 414, 254</b>	<b>9, 612, 855</b>	<b>4, 664, 400</b>	<b>2, 538, 797</b>
Cleveland township.....	122	20, 421	13, 610	—	39	1, 886	1, 255	2, 991	180	460	2, 110, 000	701, 700	353, 400	125, 350
Cordova township.....	147	20, 965	12, 623	19	36	551	411	5, 328	486	1, 211	2, 035, 970	611, 150	267, 250	157, 980
Derrynane township.....	165	22, 235	13, 240	98	—	551	3, 421	3, 634	177	1, 114	2, 679, 500	636, 050	312, 425	216, 300
Elysian township.....	153	17, 992	10, 156	25	61	1, 047	1, 698	3, 365	187	1, 433	2, 718, 800	1, 026, 000	534, 150	206, 406
Kasota township.....	151	19, 483	11, 658	25	110	311	2, 757	2, 947						

AGRICULTURE—MINNESOTA

NUMBER OF FARMS, FARM ACREAGE, AND SPECIFIED FARM VALUES, BY COUNTIES AND MINOR CIVIL DIVISIONS: 1930—Continued

COUNTY AND MINOR CIVIL DIVISION	Number of farms April 1, 1930	ALL LAND IN FARMS, APRIL 1, 1930, CLASSIFIED ACCORDING TO USE IN 1929								SPECIFIED FARM VALUES, APRIL 1, 1930					
		All land in farms (acres)	Crop land			Pasture land			Wood-land not used for pasture (acres)	All other land in farms (acres)	Farm land and buildings (dollars)	All farm buildings (dollars)	Farmers' dwellings (dollars)	Farm implements and machinery (dollars)	
			Crops harvested (acres)	Crop failure (acres)	Idle or fallow (acres)	Plow-able (acres)	Wood-land (acres)	All other (acres)							
<b>Lincoln County</b> .....	<b>1, 578</b>	<b>329, 890</b>	<b>245, 858</b>	<b>1, 458</b>	<b>2, 193</b>	<b>94, 690</b>	<b>3, 162</b>	<b>89, 304</b>	<b>595</b>	<b>22, 530</b>	<b>23, 144, 672</b>	<b>6, 477, 180</b>	<b>2, 708, 855</b>	<b>2, 055, 599</b>	
Alta Vista township.....	94	22, 162	16, 508	60	71	597	651	3, 072	.....	1, 206	1, 898, 280	429, 450	155, 400	114, 560	
Ash Lake township.....	95	22, 488	16, 517	125	206	1, 595	45	2, 094	52	1, 784	1, 358, 590	341, 130	150, 450	129, 267	
Diamond Lake township.....	97	19, 432	14, 794	189	245	1, 748	95	1, 783	37	1, 134	1, 235, 895	435, 700	170, 375	152, 180	
Drammen township.....	111	24, 005	18, 836	84	93	2, 790	53	1, 798	42	1, 007	1, 621, 470	455, 420	160, 200	143, 343	
Hansonville township.....	74	20, 142	14, 249	22	109	1, 499	43	1, 547	18	2, 664	1, 055, 150	268, 800	109, 450	109, 930	
Hendricks township.....	118	22, 109	16, 818	246	43	1, 394	49	1, 577	28	1, 873	1, 524, 470	358, 800	180, 600	108, 782	
Hope township.....	132	22, 198	16, 614	298	224	1, 473	97	1, 772	67	1, 633	2, 152, 900	851, 700	374, 700	184, 068	
Lake Benton township.....	122	22, 577	16, 199	29	206	1, 578	492	2, 853	6	1, 373	1, 988, 205	678, 800	275, 400	216, 665	
Lake Stay township.....	102	21, 493	16, 219	21	.....	1, 571	106	2, 100	40	1, 430	1, 575, 625	429, 225	187, 600	120, 465	
Limestone township.....	93	22, 674	17, 702	108	10	1, 809	152	1, 801	2	1, 087	1, 513, 485	323, 950	194, 800	126, 960	
Marble township.....	100	21, 405	16, 004	5	63	733	887	2, 265	27	1, 401	1, 321, 095	302, 075	126, 480	92, 325	
Marshall township.....	116	21, 292	16, 625	94	85	1, 687	68	1, 514	29	1, 290	1, 423, 196	350, 950	232, 160	164, 725	
Royal township.....	108	21, 091	15, 710	76	181	1, 311	146	1, 714	91	1, 862	1, 426, 495	305, 430	132, 160	136, 470	
Shokatan township.....	91	22, 285	15, 192	124	114	2, 442	67	2, 375	.....	2, 071	1, 219, 650	262, 550	112, 050	86, 808	
Verdi township.....	105	23, 827	17, 984	76	365	2, 563	211	1, 683	136	809	1, 829, 446	502, 600	196, 450	168, 429	
<b>Lyon County</b> .....	<b>1, 392</b>	<b>439, 213</b>	<b>338, 342</b>	<b>2, 914</b>	<b>3, 069</b>	<b>56, 846</b>	<b>5, 036</b>	<b>33, 030</b>	<b>1, 500</b>	<b>23, 576</b>	<b>35, 116, 292</b>	<b>9, 006, 210</b>	<b>4, 020, 350</b>	<b>2, 635, 818</b>	
Amaret township.....	95	22, 962	17, 266	45	100	1, 846	648	1, 974	8	985	1, 648, 490	410, 000	197, 750	130, 235	
Clifton township.....	82	22, 509	18, 733	50	205	2, 091	31	449	40	980	1, 743, 080	373, 100	155, 250	154, 065	
Coon Creek township.....	107	23, 337	17, 307	137	340	1, 940	235	2, 026	68	1, 884	1, 602, 055	508, 225	211, 225	166, 730	
Custer township.....	121	21, 939	16, 654	395	217	1, 676	515	1, 313	82	787	1, 733, 545	426, 950	105, 050	131, 635	
Eidsvold township.....	110	24, 488	19, 720	129	129	2, 935	94	441	71	919	1, 941, 400	406, 415	197, 350	125, 973	
Fairview township.....	92	20, 802	16, 732	71	29	1, 331	202	1, 394	129	1, 027	1, 665, 042	369, 300	170, 400	107, 545	
Grandview township.....	82	20, 854	16, 829	1	65	2, 830	10	216	38	874	2, 060, 450	528, 210	259, 100	145, 586	
Island Lake township.....	86	21, 085	15, 101	13	400	1, 020	149	3, 123	20	1, 267	1, 218, 715	340, 450	149, 150	105, 330	
Lake Marshall township.....	98	21, 399	17, 330	162	122	2, 439	304	520	38	554	2, 239, 010	530, 000	221, 150	121, 405	
Lucas township.....	98	21, 680	16, 983	149	16	2, 286	14	586	83	1, 563	1, 912, 795	499, 465	227, 750	171, 585	
Lynch township.....	109	22, 201	16, 802	28	57	981	910	2, 637	206	1, 180	1, 630, 870	564, 240	238, 350	193, 071	
Lyon township.....	96	22, 062	16, 630	63	35	1, 842	607	1, 787	4	1, 434	1, 677, 805	423, 725	178, 200	134, 035	
Marcor township.....	116	22, 493	16, 878	614	381	2, 601	115	1, 722	139	643	1, 715, 890	456, 920	204, 450	155, 252	
Nordland township.....	93	21, 733	16, 681	16	.....	1, 179	168	2, 656	10	1, 043	1, 645, 145	451, 200	197, 800	113, 460	
Rock Lake township.....	116	21, 345	15, 996	87	434	2, 362	37	1, 414	91	925	1, 666, 777	495, 450	242, 900	79, 595	
Shelburne township.....	119	21, 384	16, 296	227	55	1, 408	104	1, 680	13	1, 625	1, 683, 048	513, 250	249, 320	149, 832	
Sodus township.....	100	21, 287	15, 717	156	331	1, 968	210	1, 943	100	1, 462	1, 956, 100	522, 800	169, 500	126, 568	
Stanley township.....	82	21, 858	16, 883	165	16	1, 440	153	1, 310	69	1, 988	1, 783, 930	348, 400	153, 000	159, 156	
Vallers township.....	98	21, 679	16, 674	321	109	1, 805	72	1, 073	226	1, 600	1, 572, 865	310, 200	147, 525	107, 020	
Westerham township.....	98	22, 124	17, 199	53	37	2, 836	238	390	65	1, 306	1, 676, 280	518, 900	261, 200	116, 800	
<b>McLeod County</b> .....	<b>2, 505</b>	<b>393, 690</b>	<b>299, 827</b>	<b>213</b>	<b>767</b>	<b>14, 321</b>	<b>36, 384</b>	<b>35, 089</b>	<b>2, 447</b>	<b>20, 572</b>	<b>33, 578, 690</b>	<b>12, 366, 882</b>	<b>5, 424, 955</b>	<b>3, 369, 537</b>	
Acoma township.....	153	20, 009	13, 401	2	.....	622	1, 115	3, 289	296	1, 314	1, 988, 780	591, 235	235, 250	175, 935	
Bergen township.....	203	22, 686	14, 311	12	.....	342	6, 112	91	126	1, 692	3, 628, 186	1, 251, 430	561, 150	309, 595	
Collins township.....	136	22, 306	15, 960	25	86	2, 550	135	1, 824	99	1, 657	2, 453, 315	632, 990	243, 250	198, 938	
Glencoe township.....	165	21, 474	14, 402	30	41	1, 352	1, 707	2, 260	193	1, 489	2, 906, 700	958, 425	445, 300	273, 310	
Hale township.....	262	20, 873	14, 005	.....	.....	3	275	4, 867	470	201	1, 052	2, 600, 780	915, 000	348, 106	244, 665
Hassan Valley township.....	162	21, 696	14, 929	30	411	1, 422	707	3, 291	153	703	2, 658, 900	697, 375	348, 550	161, 500	
Helea township.....	108	22, 230	14, 233	85	27	2, 443	1, 138	3, 014	253	1, 044	3, 018, 135	1, 371, 600	557, 550	319, 280	
Hutchinson township.....	230	21, 337	13, 711	.....	.....	8	1, 340	4, 460	1, 187	11	1, 021	3, 408, 974	1, 166, 031	619, 409	253, 854
Lynn township.....	141	21, 735	15, 439	56	17	1, 126	94	3, 304	96	1, 653	2, 456, 545	764, 830	343, 700	300, 380	
Penn township.....	123	22, 216	15, 383	.....	.....	6	1, 063	178	183	1, 845	2, 029, 900	756, 000	303, 700	142, 720	
Rich Valley township.....	220	21, 826	13, 934	25	10	492	2, 884	2, 730	443	1, 418	3, 131, 785	1, 004, 430	429, 850	255, 610	
Round Grove township.....	135	21, 355	15, 119	10	8	594	127	2, 692	320	2, 145	1, 608, 905	587, 800	255, 200	194, 990	
Sumter township.....	137	21, 946	14, 893	17	134	345	449	3, 071	2	3, 035	2, 045, 900	513, 000	223, 800	198, 700	
Winsted township.....	223	21, 841	14, 167	.....	.....	75	2, 311	4, 243	141	904	3, 656, 850	1, 156, 850	573, 700	345, 060	
<b>Mahnomen County</b> .....	<b>661</b>	<b>165, 074</b>	<b>78, 788</b>	<b>3, 543</b>	<b>3, 159</b>	<b>6, 919</b>	<b>17, 588</b>	<b>16, 050</b>	<b>19, 283</b>	<b>18, 738</b>	<b>3, 788, 897</b>	<b>1, 298, 455</b>	<b>575, 025</b>	<b>477, 003</b>	
Beaulieu township.....	44	12, 582	6, 166	216	207	689	2, 638	226	1, 728	812	404, 829	120, 355	58, 235	49, 730	
Bejour township.....	48	9, 944	5, 378	138	558	129	662	1, 258	94	1, 730	200, 000	75, 000	35, 575	36, 848	
Chief township.....	54	9, 893	4, 825	416	634	1, 249	476	893	413	893	285, 100	70, 600	40, 400	35, 760	
Clover township.....	19	3, 824	1, 340	57	101	111	1, 094	124	865	282	78, 497	26, 525	12, 700	6, 975	
Gregory township.....	31	8, 273	4, 341	139	460	510	467	989	144	1, 223	182, 900	61, 000	28, 175	20, 460	
Heier township.....	64	9, 848	4, 603	30	6	.....	.....	2, 602	170	2, 137	246, 425	73, 300	33, 975	21, 140	
Inland Lake township.....	58	6, 193	2, 175	.....	.....	3	45	587	392	1, 489	103, 010	37, 425	21, 115	16, 625	
La Garde township.....	31	9, 309	3, 619	180	79	136	2, 241	1, 033	1, 391	630	202, 300	76, 875	35, 500	21, 568	
Lake Grove township.....	78	16, 590	9, 090	396	179	390	2, 118	1, 361	1, 414	1, 092	446, 000	137, 125	66, 800	38, 710	
Little Elbow township.....	3	6, 631	1, 139	10	12	63	218	.....	110	79	5, 800	2, 200	1, 260	600	
Marsh Creek township.....	33	6, 636	3, 568	140	311	275	260	824	296	984	160, 290	67, 650	30, 325	21, 550	
Oakland township.....	11	2, 698	1, 052	106	.....	5	819	99	545	111	70, 420	19, 400	0, 400	6, 528	

# AGRICULTURE—MINNESOTA

305

NUMBER OF FARMS, FARM ACREAGE, AND SPECIFIED FARM VALUES, BY COUNTIES AND MINOR CIVIL DIVISIONS: 1930—Continued

COUNTY AND MINOR CIVIL DIVISION	Number of farms April 1, 1930	ALL LAND IN FARMS, APRIL 1, 1930, CLASSIFIED ACCORDING TO USE IN 1929							SPECIFIED FARM VALUES, APRIL 1, 1930					
		All land in farms (acres)	Crop land			Pasture land			Wood-land not used for pasture (acres)	All other land in farms (acres)	Farm land and buildings (dollars)	All farm buildings (dollars)	Farmers' dwellings (dollars)	Farm implements and machinery (dollars)
			Crops harvested (acres)	Crop failure (acres)	Idle or fallow (acres)	Plow-able (acres)	Wood-land (acres)	All other (acres)						
<b>Marshall County—Continued.</b>														
Espele township.....	27	6,984	2,554	15	245	620	350	870	475	1,955	114,100	40,700	21,000	12,325
Excel township.....	84	22,198	10,109	63	1,448	2,175	2,394	2,931	1,482	1,596	681,709	224,600	91,400	80,965
Foldahl township.....	36	11,080	4,786	50	1,298	667	746	290	663	2,521	282,825	89,925	62,500	20,505
Fork township.....	41	15,828	7,395	429	3,170	667	2,523	35	428	1,181	468,872	118,925	46,575	50,720
Grand Plain township.....	38	8,340	3,862	97	778	1,991	1,991	180	64	1,223	184,500	67,400	29,375	20,100
Holt township.....	78	15,591	8,421	31	351	1,157	3,464	294	1,502	341	346,200	124,900	68,025	28,765
Huntly township.....	28	5,542	2,255	-----	467	210	1,339	89	873	375	111,580	41,250	11,625	24,575
Lincoln township.....	60	12,292	5,063	-----	832	665	3,414	567	1,169	552	207,169	74,211	39,811	24,575
Linsell township.....	24	4,160	1,185	10	25	32	1,339	190	667	772	60,000	24,200	14,775	4,705
McCrea township.....	75	25,057	16,828	266	1,903	2,603	1,516	730	881	1,330	755,220	216,800	99,600	78,890
Marsh Grove township.....	63	15,780	7,420	25	1,045	1,226	1,231	1,405	271	3,067	270,190	119,280	70,890	32,443
Middle River township.....	67	22,930	14,090	577	3,832	2,089	1,209	110	102	921	674,530	127,700	54,740	61,190
Moose River township.....	33	5,720	2,438	18	36	210	1,123	45	550	900	91,500	42,425	26,600	18,895
Moylan township.....	37	7,908	3,435	5	552	366	270	1,625	140	1,615	135,900	64,800	22,100	22,790
Mud Lake township.....	18	3,600	1,579	112	252	861	-----	-----	-----	-----	68,500	26,200	11,700	12,420
Nelson Park township.....	59	15,831	6,289	357	1,617	777	2,861	464	1,077	2,459	209,320	81,250	40,915	39,905
New Folden township.....	90	17,325	8,176	9	1,395	1,388	3,338	1,114	914	991	382,261	183,709	99,950	49,615
New Maine township.....	54	10,180	3,867	36	197	354	3,618	85	1,182	841	167,170	68,550	24,950	24,060
New Solum township.....	67	24,326	9,105	10	803	3,034	1,162	265	966	3,516	191,435	89,700	42,300	29,390
Oak Park township.....	103	17,369	14,534	531	4,180	1,116	2,296	210	148	26	963,905	320,650	173,550	103,950
Parker township.....	40	14,877	10,746	659	2,989	1,629	63	-----	-----	-----	356,545	115,406	61,700	56,900
Rollis township.....	65	14,877	6,653	143	553	861	3,190	218	983	2,266	282,240	109,300	48,580	34,977
Sinnot township.....	51	20,507	11,304	500	4,590	2,016	11	1,071	31	964	517,495	97,000	42,275	76,543
Spruce Valley township.....	74	16,643	6,590	43	1,343	231	5,307	144	1,160	1,425	373,840	147,000	60,310	30,305
Tamarac township.....	52	20,574	12,833	681	2,788	1,854	1,315	118	183	742	593,700	79,400	36,500	57,008
Thief Lake township.....	27	5,080	1,872	19	102	555	1,084	255	985	208	73,968	25,500	14,100	11,015
Valley township.....	61	15,352	6,191	196	539	1,387	1,918	1,270	1,030	2,801	259,600	84,140	43,950	26,450
Vega township.....	95	27,800	20,652	372	3,559	2,020	342	-----	-----	-----	1,042,130	342,775	162,972	102,464
Veldt township.....	22	3,003	1,556	-----	30	367	55	55	164	869	65,960	33,110	16,410	12,250
Viking township.....	69	23,620	11,176	137	727	982	440	2,457	526	7,175	374,525	130,100	66,850	42,936
Wanger township.....	75	23,227	13,627	305	1,866	3,675	835	658	612	1,619	1,275,270	269,675	97,250	63,050
Warrenton township.....	47	16,075	10,820	124	1,844	2,312	210	116	73	576	648,035	184,530	83,000	60,500
West Valley township.....	54	16,035	6,713	8	673	490	3,232	498	3,298	1,163	285,100	102,050	50,630	39,005
Whiteford township.....	24	6,127	2,040	30	853	555	892	472	623	662	77,800	30,830	11,750	15,085
Wright township.....	64	17,049	8,985	169	1,035	2,028	1,617	224	1,587	1,404	250,200	90,650	47,400	43,432
<b>Martin County.....</b>														
Cedar township.....	122	22,734	17,340	15	177	4,148	145	127	45	727	2,467,760	456,300	217,730	109,900
Center Creek township.....	152	23,727	17,623	99	-----	2,778	638	1,271	25	1,298	2,624,115	496,250	211,850	170,595
East Chain township.....	142	23,169	18,016	33	-----	2,542	192	1,370	83	933	2,400,040	515,300	246,700	165,115
Elm Creek township.....	111	21,417	16,790	16	152	3,191	229	1,132	239	677	2,416,615	465,850	201,000	189,185
Fairmont township.....	135	19,815	14,638	143	1,996	739	1,018	1,018	80	1,201	2,885,190	825,050	423,400	194,475
Fraser township.....	107	21,467	16,181	23	197	1,165	146	2,459	180	1,113	2,296,815	520,180	229,150	151,265
Galeua township.....	121	22,906	17,570	3	1	2,125	233	1,593	365	1,076	2,749,002	859,275	358,100	282,428
Jay township.....	109	21,511	16,253	25	80	3,755	40	161	-----	-----	2,191,680	573,680	256,800	204,242
Lake Belt township.....	131	22,286	17,095	10	83	2,979	99	903	339	784	2,579,840	740,500	321,200	184,070
Lake Fremont township.....	130	22,861	16,911	-----	35	3,014	83	1,510	17	1,261	2,460,875	600,400	284,350	146,492
Manynaska township.....	137	22,845	17,976	7	7	3,430	12	1,510	46	1,357	2,749,800	777,300	344,400	185,720
Nashville township.....	136	20,758	15,763	133	168	2,818	194	775	255	650	2,798,801	618,321	286,750	213,618
Pleasant Prairie township.....	134	23,109	18,280	86	91	1,731	340	1,230	64	1,287	2,346,490	673,650	308,250	208,050
Rolling Green township.....	135	22,244	17,170	26	32	1,518	130	1,881	324	1,163	2,451,260	455,400	208,150	174,500
Roland township.....	129	23,271	18,206	54	45	461	115	2,883	178	1,329	2,888,941	552,875	235,600	215,108
Silver Lake township.....	136	22,165	17,787	14	26	2,122	210	1,083	67	796	2,836,822	710,330	326,250	176,119
Thief Lake township.....	132	22,165	17,175	200	215	1,885	881	1,965	169	945	2,408,760	536,670	232,875	181,879
Tenhassen township.....	111	20,420	15,470	-----	11	1,689	428	1,546	24	1,263	2,014,375	560,200	272,450	236,570
Waverly township.....	105	23,329	18,355	51	11	1,615	167	1,693	38	1,399	2,501,310	556,300	244,220	214,545
Westford township.....	146	24,082	17,830	28	241	3,246	634	849	17	1,237	2,661,032	737,455	375,450	164,671
<b>Meeker County.....</b>														
Acton township.....	117	20,553	14,378	29	473	1,140	1,164	2,236	156	977	1,642,915	553,200	247,950	126,725
Cedar Mills township.....	155	24,086	17,069	188	184	1,082	495	3,227	169	1,812	2,250,880	633,725	279,150	169,270
Collinwood township.....	191	10,725	12,786	2	153	550	1,288	3,666	238	1,082	2,397,565	968,740	413,050	214,814
Cosmos township.....	106	21,277	15,361	54	287	3,117	40	490	6	1,916	1,684,780	395,100	158,350	179,335
Danielson township.....	117	23,100	15,604	164	330	2,424	162	1,311	64	3,027	1,766,000	538,400	256,200	176,200
Darwin township.....	118	20,318	13,621	143	428	2,721	835	1,302	272	996	1,617,270	562,550	243,000	95,075
Dassel township.....	187	18,501	11,244	7	215	1,000	2,275	2,202	308	1,253	1,766,050	780,200	451,900	164,389
Ellsworth township.....	115	17,078	11,783	-----	63	324	586	3,277	343	702	1,532,826	443,770	197,650	171,790
Forest City township.....	128	21,471	14,190	5	19	338	1,783	4,211	153	783	1,684,230	561,072	229,850	107,745
Forest Prairie township.....	184	21,894	14,803	200	240	3,472	1,302	680	159	1,038	1,915,607	620,400	284,635	133,530
Greenleaf township.....	121	21,832	15,331	146	183	1,425	1,842	1,842	157	1,457	1,894,030	643,930	275,650	183,213
Harvey township.....	118	22,897	16,947	160	194	1,271	1,271	2,729	22	720	2,062,040	631,500	280,100	158,350
Kingston township.....	302	32,410	20,152	85	163	1,915	5,450	3,976	210	1,460	2,828,080	1,016,140	457,125	204,780
Litchfield township.....	116	20,663	14,464	56	234	868	955	3,081	138	882	1,967,010	610,450	305,200	170,450
Manahaw township.....	163	22,446	14,254	6	15	849	892	4,636	640	1,684	1,774,785	469,250	234,290	86,350
Sweda Grove township.....	108													

AGRICULTURE—MINNESOTA

NUMBER OF FARMS, FARM ACREAGE, AND SPECIFIED FARM VALUES, BY COUNTIES AND MINOR CIVIL DIVISIONS: 1930—Continued

COUNTY AND MINOR CIVIL DIVISION	Number of farms April 1, 1930	ALL LAND IN FARMS, APRIL 1, 1930, CLASSIFIED ACCORDING TO USE IN 1929								SPECIFIED FARM VALUES, APRIL 1, 1930				
		All land in farms (acres)	Crop land			Pasture land			Wood-land not used for pasture (acres)	All other land in farms (acres)	Farm land and buildings (dollars)	All farm buildings (dollars)	Farmers' dwellings (dollars)	Farm implements and machinery (dollars)
			Crops harvested (acres)	Crop failure (acres)	Idle or fallow (acres)	Plow-able (acres)	Wood-land (acres)	All other (acres)						
<b>Mille Lacs County—Continued.</b>														
Kathio township.....	56	6,211	1,215	19	9	55	3,098	75	1,588	158	279,550	84,350	50,800	17,097
Lewis township.....	15	3,148	415	21	57	40	1,516	58	1,246	52	92,950	30,140	16,485	7,745
Milaca township.....	217	19,321	8,545	64	57	639	7,535	1,402	124	957	1,356,015	675,070	367,670	112,516
Milo township.....	267	22,477	11,821	51	186	286	5,590	3,444	175	954	1,963,900	753,850	411,650	146,580
Mudgett township.....	21	3,357	1,037	30	35	1,249	510	181	1,334	171	114,745	46,900	21,650	10,560
Onamia township.....	81	8,698	2,298	10	68	159	3,628	90	1,141	181	339,300	128,325	68,850	26,463
Page township.....	101	11,870	4,289	28	28	7	5,634	7	1,141	653	632,100	278,075	128,050	49,254
Princeton township.....	211	22,170	12,260	67	398	1,254	3,663	935	441	1,152	1,875,950	697,250	353,150	157,905
South Harbor township.....	62	5,363	1,563	25	76	39	2,616	224	747	73	315,900	124,175	74,800	20,135
<b>Morrison County.....</b>	<b>3,260</b>	<b>485,317</b>	<b>222,715</b>	<b>2,367</b>	<b>15,675</b>	<b>33,746</b>	<b>185,147</b>	<b>44,827</b>	<b>22,301</b>	<b>28,539</b>	<b>25,554,187</b>	<b>9,477,393</b>	<b>4,688,909</b>	<b>2,233,738</b>
Agram township.....	44	10,757	6,115	997	595	571	1,914	375	250	374,454	135,500	49,400	27,300	
Belle Prairie township.....	130	22,453	10,539	29	1,209	1,248	5,984	1,724	517	1,145,165	392,000	187,200	94,066	
Bellevue township.....	126	26,934	16,674	15	2,165	1,653	3,265	2,389	848	1,428,668	451,150	236,900	135,365	
Buckman township.....	153	30,619	18,469	3	2,426	1,559	3,239	5,370	940	1,430,900	482,000	191,450	104,030	
Buh township.....	115	25,494	14,808	81	354	1,732	4,941	847	1,699	1,137,210	355,812	142,050	88,415	
Clough township.....	62	9,883	3,067	15	548	233	3,104	2,195	552	458,025	140,025	62,300	38,300	
Culdrum township.....	186	24,184	10,051	185	306	1,724	9,225	1,061	795	1,480,425	552,750	236,600	147,230	
Cushing township.....	81	10,952	2,938	15	34	527	1,521	3,341	1,088	442,650	182,100	90,090	42,553	
Darling township.....	169	17,469	7,878	50	360	1,402	5,440	1,061	442	1,174,790	511,460	270,950	103,891	
Edendale township.....	272	26,834	12,543	253	1,268	1,025	8,079	2,084	389	2,252,485	1,096,300	601,400	173,324	
Granite township.....	102	18,213	8,933	115	823	839	1,967	3,556	457	1,530	887,475	349,750	163,350	57,725
Green Prairie township.....	55	7,504	3,825	30	135	834	2,970	316	48	219	430,085	161,200	80,050	36,210
Hillman township.....	49	7,967	2,843	5	187	338	3,041	100	91	1,362	305,175	94,025	46,900	21,245
Lakin township.....	45	6,718	1,904	26	100	390	2,431	110	887	868	235,810	84,558	39,545	18,322
Leigh township.....	30	4,765	1,030	66	4	39	1,823	306	1,165	260	172,600	42,200	22,760	10,780
Little Falls township.....	121	18,945	8,463	349	887	2,369	4,095	593	872	1,317	911,875	360,000	197,100	63,185
Merrill township.....	126	15,511	6,064	13	252	871	4,461	655	238	2,557	683,515	257,550	129,850	60,349
Metley township.....	25	3,064	846	5	83	372	777	607	178	196	150,810	56,210	28,100	17,951
Mount Morris township.....	20	3,469	976	2	166	363	861	124	218	819	104,250	39,840	13,230	7,815
Parker township.....	119	16,854	5,875	23	917	1,465	3,904	4,251	568	851	847,210	358,400	165,400	74,135
Pierz township.....	107	18,651	10,068	143	1,298	1,537	4,169	449	150	976	1,428,610	564,920	329,225	105,375
Pike Creek township.....	209	20,878	10,439	31	16	213	3,199	4,989	694	1,367	1,429,950	488,025	24,750	27,500
Piate township.....	70	11,198	4,130	18	169	169	4,159	167	1,713	662	442,610	128,000	54,220	26,220
Pulaski township.....	56	8,372	2,381	205	34	7	752	2,009	905	152	421,600	95,080	62,140	41,935
Rail Prairie township.....	52	8,825	3,065	3	7	799	1,114	2,061	1,224	1,203	250,620	97,055	31,525	18,440
Richardson township.....	54	7,917	2,024	55	10	14	1,085	9,465	376	1,256	1,560,080	379,950	187,150	107,450
Rising township.....	23	2,165	1,399	230	41	805	9,465	457	713	175	144,405	59,800	36,950	13,605
Rosalia Valley township.....	49	7,438	2,049	66	850	443	1,352	571	1,181	636	303,795	115,915	60,950	25,756
Swan River township.....	202	26,256	14,143	22	52	602	8,516	655	899	1,367	1,967,805	722,850	354,750	228,914
Swanville township.....	162	22,148	9,163	160	394	345	10,525	539	210	861	1,225,390	537,500	260,025	138,600
Two Rivers township.....	120	17,032	9,641	54	114	674	4,887	395	136	1,131	1,031,185	315,700	146,100	94,235
<b>Mower County.....</b>	<b>2,506</b>	<b>420,499</b>	<b>230,067</b>	<b>5,489</b>	<b>9,147</b>	<b>66,732</b>	<b>10,831</b>	<b>21,933</b>	<b>2,583</b>	<b>20,603</b>	<b>34,149,531</b>	<b>11,173,003</b>	<b>5,181,505</b>	<b>2,616,430</b>
Adams township.....	122	23,526	17,402	75	348	3,061	653	1,171	300	576	2,219,500	615,800	258,600	192,265
Austin township.....	195	22,455	14,157	239	337	3,163	1,947	1,073	482	1,057	2,881,585	844,865	450,575	167,038
Bennington township.....	94	20,526	13,512	644	1,220	3,541	20	18	861	1,289,710	302,695	164,500	57,052	
Clayton township.....	82	17,313	11,768	310	709	2,521	124	901	30	940	880,300	319,450	125,200	91,182
Dexter township.....	134	21,863	15,147	197	741	3,243	63	1,375	22	1,105	1,550,385	562,350	254,160	152,560
Frankford township.....	105	18,945	12,378	30	1,037	3,196	892	685	158	569	1,750,965	601,300	322,000	129,740
Grand Meadow township.....	117	20,621	14,136	263	242	3,993	52	587	52	666	1,394,550	454,350	204,700	117,790
Lansing township.....	189	22,330	14,570	418	577	2,214	1,297	1,880	87	1,187	1,838,480	697,000	317,050	136,296
Le Roy township.....	127	21,832	13,826	439	151	1,971	512	4,026	234	655	1,291,831	497,200	233,900	116,690
Lodi township.....	103	21,868	14,282	477	446	5,182	88	372	18	1,003	1,180,600	314,100	139,300	85,200
Lyle township.....	138	21,100	14,292	198	278	4,199	520	318	78	1,217	1,738,945	605,921	261,000	127,360
Marshall township.....	115	22,029	15,486	371	231	4,410	304	218	67	933	1,906,900	649,600	302,600	147,955
Neveda township.....	127	22,448	16,254	422	30	3,257	292	929	216	1,048	1,831,850	525,750	246,930	140,740
Pleasant Valley township.....	91	17,103	11,299	571	276	3,154	133	10	34	1,626	1,174,750	240,000	90,950	95,120
Racine township.....	133	22,991	15,793	78	326	3,388	461	1,069	172	1,244	1,698,780	673,600	313,600	149,832
Red Rock township.....	146	21,835	14,947	46	152	3,126	673	1,430	37	1,444	1,873,895	694,137	317,050	166,440
Sargeant township.....	96	20,684	13,413	92	322	3,134	890	1,793	113	837	1,520,060	454,400	191,450	106,440
Udolpho township.....	139	21,634	14,859	40	357	2,329	745	1,741	220	1,243	2,119,240	703,100	338,100	152,670
Waltham township.....	148	22,629	15,867	44	181	4,451	213	231	163	1,480	1,832,675	647,035	345,900	177,021
Wisdom township.....	144	23,443	15,670	518	1,186	3,269	822	974	52	922	2,155,530	770,450	272,800	142,600
<b>Murray County.....</b>	<b>2,036</b>	<b>434,743</b>	<b>226,410</b>	<b>6,701</b>	<b>8,630</b>	<b>39,824</b>	<b>2,905</b>	<b>21,670</b>	<b>1,188</b>	<b>22,715</b>	<b>33,519,682</b>	<b>7,859,839</b>	<b>3,483,893</b>	<b>2,677,961</b>
Belfast township.....	111	22,883	17,399	114	480	1,648	151	1,994	113	984	2,070,613	391,100	127,250	131,750
Bendin township.....	135	20,395	16,140	116	43	2,933	7	170	39	947	2,118,045	492,671	265,600	168,742
Cameron township.....	87	22,692	15,759	560	490	2,189	23	2,877	12	1,282	1,570,980	358,320	168,175	147,800
Chanarantula township.....	97	22,556	16,429	76	112	2,541	73	2,387	30	898	1,517,340	316,850	138,900	121,765
Des Moines River township.....	100	21,684	16,477	367	127	1,947	94	1,296	61	1,375	1,662,735	369,338	148,938	124,764
Dovray township.....	107	21,709	17,667	374	60	3,007	93	315	47	746	1,888,240	437,015	194,015	163,895
Ellsborough township.....	111	21,840	15,836	362	377	1,194	52							



# AGRICULTURE—MINNESOTA

307

NUMBER OF FARMS, FARM ACREAGE, AND SPECIFIED FARM VALUES, BY COUNTIES AND MINOR CIVIL DIVISIONS: 1930—Continued

COUNTY AND MINOR CIVIL DIVISION	Number of farms April 1, 1930	ALL LAND IN FARMS, APRIL 1, 1930, CLASSIFIED ACCORDING TO USE IN 1929								SPECIFIED FARM VALUES, APRIL 1, 1930				
		All land in farms (acres)	Crop land			Pasture land			Wood-land not used for pasture (acres)	All other land in farms (acres)	Farm land and buildings (dollars)	All farm buildings (dollars)	Farmers' dwellings (dollars)	Farm implements and machinery (dollars)
			Crops harvested (acres)	Crop failure (acres)	Idle or fallow (acres)	Flow-able (acres)	Wood-land (acres)	All other (acres)						
<b>Nicollet County</b> .....	<b>1,473</b>	<b>268,802</b>	<b>177,879</b>	<b>591</b>	<b>1,481</b>	<b>19,132</b>	<b>13,981</b>	<b>33,344</b>	<b>5,758</b>	<b>16,336</b>	<b>24,450,090</b>	<b>7,622,234</b>	<b>3,489,250</b>	<b>2,221,062</b>
Belgrade township.....	170	23,061	14,038	153	137	1,318	2,077	1,565	813	2,060	2,217,890	677,750	237,900	123,370
Bernadotte township.....	114	22,660	15,889	44	222	4,425	85	110	25	1,896	1,922,930	832,400	385,800	166,715
Brighton township.....	48	9,370	6,885	18	19	480	74	1,960	246	688	644,735	233,600	83,600	74,810
Courland township.....	122	22,919	15,076	10	5	1,159	809	3,727	872	1,261	2,306,030	764,800	324,560	221,760
Granby township.....	80	15,125	10,235	19	14	336	116	2,836	361	1,210	1,234,615	274,930	148,550	82,835
Lafayette township.....	160	31,160	21,550	23	187	540	660	5,396	630	2,364	3,285,542	892,775	429,900	267,796
Lake Prairie township.....	176	34,246	23,441	24	158	1,830	1,855	3,757	976	2,195	3,085,222	894,660	425,250	327,707
New Sweden township.....	117	21,620	14,432	60	205	1,720	98	1,730	116	1,154	1,643,367	635,550	309,350	230,100
Nicollet township.....	117	20,233	13,575	125	241	1,611	1,147	1,967	516	1,051	1,913,019	543,104	279,500	163,345
Oshawa township.....	125	18,450	12,121	18	75	1,720	1,396	1,965	342	811	1,550,160	515,825	247,600	104,564
Ridgely township.....	44	10,375	6,334	77	37	366	2,532	498	304	207	914,100	331,550	90,000	120,800
Traverse township.....	86	14,397	9,870	20	40	664	627	2,130	247	799	1,181,730	294,900	135,850	114,150
West Newton township.....	114	24,820	15,635	121	838	1,583	5,703	340	670	2,517,730	760,650	253,400	223,720	
<b>Nobles County</b> .....	<b>2,119</b>	<b>441,494</b>	<b>342,476</b>	<b>1,278</b>	<b>1,494</b>	<b>39,843</b>	<b>1,684</b>	<b>33,774</b>	<b>771</b>	<b>20,169</b>	<b>45,566,677</b>	<b>8,845,539</b>	<b>4,001,925</b>	<b>2,746,051</b>
Bigelow township.....	114	21,590	16,158	43	11	1,450	26	2,178	8	1,086	2,399,050	661,030	263,000	148,970
Bloom township.....	93	22,047	17,477	34	84	1,184	83	2,181	13	1,921	1,951,100	280,600	127,300	138,130
Deward township.....	113	21,655	16,472	178	45	1,630	79	2,321	61	869	2,281,699	413,750	180,850	153,466
Elk township.....	108	21,731	16,598	50	58	3,087	41	1,634	1	1,062	1,921,740	356,720	142,600	106,850
Graham Lake township.....	107	21,279	16,551	119	42	1,647	133	1,912	68	807	2,143,910	465,580	137,250	140,142
Grand Prairie township.....	106	22,487	18,246	-----	-----	1,132	36	2,075	11	967	2,770,699	666,747	341,400	217,208
Hersey township.....	108	21,554	15,924	229	163	3,317	73	718	79	1,081	2,014,250	310,490	153,150	117,275
Indian Lake township.....	95	21,227	15,559	132	212	3,271	115	576	-----	1,562	2,138,680	445,000	199,750	171,850
Larkin township.....	101	23,002	18,409	87	-----	454	30	3,065	-----	2,955	2,397,025	387,100	207,900	128,350
Leola township.....	99	23,432	18,655	-----	7	801	103	3,048	196	622	2,088,179	399,232	159,900	96,363
Lismore township.....	100	22,450	17,787	-----	-----	1,333	46	2,743	37	504	2,370,525	477,700	185,300	147,160
Little Rock township.....	113	23,044	19,117	-----	-----	1,456	349	1,030	115	977	2,745,000	458,700	213,550	142,850
Lorain township.....	97	21,410	16,311	46	368	3,297	-----	506	-----	882	2,184,310	378,700	144,625	142,850
Olney township.....	101	22,640	17,208	10	230	3,026	223	463	5	1,481	2,287,025	419,700	190,550	156,850
Ransom township.....	103	21,889	16,604	79	61	2,796	180	1,074	21	1,074	2,326,015	510,400	230,800	128,950
Seward township.....	118	22,131	16,622	63	54	2,147	6	2,038	4	1,197	2,023,050	476,600	183,100	129,690
Summit Lake township.....	102	21,917	17,283	7	118	1,295	66	1,952	1	1,195	2,068,480	320,450	187,150	127,782
Westside township.....	90	22,330	17,416	-----	-----	1,212	8	1,212	120	589	2,560,115	485,850	186,500	127,860
Wilmont township.....	127	23,353	19,016	138	8	1,533	8	1,747	10	895	2,319,000	389,500	196,150	124,625
Worthington township.....	119	20,340	15,063	63	24	3,780	87	539	19	765	2,624,945	650,900	341,100	142,255
<b>Norman County</b> .....	<b>1,946</b>	<b>492,788</b>	<b>302,374</b>	<b>15,833</b>	<b>47,974</b>	<b>53,816</b>	<b>24,490</b>	<b>23,316</b>	<b>8,212</b>	<b>32,393</b>	<b>18,464,365</b>	<b>5,489,337</b>	<b>2,574,310</b>	<b>1,802,083</b>
Anthony township.....	75	19,756	12,368	657	3,319	2,053	498	82	60	809	753,435	231,810	115,775	93,356
Bear Park township.....	111	22,618	12,800	18	956	1,635	2,376	1,578	1,604	1,541	865,435	257,850	137,475	88,399
Flom township.....	127	24,201	12,874	1,283	1,423	1,761	2,304	1,370	841	2,345	666,474	288,875	140,950	113,215
Fossom township.....	104	18,299	7,960	643	395	940	2,919	1,790	1,124	2,489	725,275	253,540	114,050	64,532
Good Hope township.....	34	13,107	7,668	774	2,333	1,706	-----	15	10	601	375,180	104,540	80,250	51,180
Green Meadow township.....	63	18,011	10,292	659	2,313	1,344	83	1,751	60	909	507,540	175,800	77,600	58,080
Hartstad township.....	126	24,466	17,347	232	2,722	1,944	1,288	747	89	731	1,254,698	423,000	212,300	160,155
Hegre township.....	61	18,833	11,801	880	2,834	1,172	1,007	501	294	722	710,945	193,085	90,500	86,299
Hendrum township.....	116	25,276	17,036	1,500	2,570	1,645	1,007	501	294	722	1,209,060	332,750	171,100	131,957
Home Lake township.....	68	19,904	10,967	1,504	2,474	705	1,23	2,368	1,063	501	891,895	184,400	93,550	46,145
Lake Ida township.....	66	16,038	9,088	460	1,196	818	593	1,328	811	2,244	513,400	304,900	88,200	63,155
Lee township.....	98	26,120	16,595	1,246	3,905	1,398	1,101	425	238	1,414	1,368,865	348,900	129,619	101,705
Lockhart township.....	49	20,688	14,213	148	1,253	3,215	20	405	-----	1,414	487,405	194,100	64,575	38,200
McDonaldsville township.....	85	20,634	14,623	300	1,067	1,409	1,454	752	310	439	1,184,790	349,955	151,000	121,475
Mary township.....	68	24,335	16,252	884	4,164	1,606	723	170	102	734	967,798	219,722	99,670	66,570
Pleasant View township.....	78	23,613	15,565	1,503	3,070	2,350	39	308	60	718	988,025	309,300	119,650	111,045
Rockwell township.....	35	11,098	6,628	596	1,491	839	-----	991	138	415	331,025	96,200	50,190	19,950
Shely township.....	139	25,925	18,905	336	1,495	2,564	1,452	62	171	940	1,212,595	382,025	192,800	117,022
Spring Creek township.....	60	22,888	13,616	348	1,045	1,890	434	2,425	255	2,875	440,825	123,615	46,600	61,680
Strand township.....	63	16,629	8,850	318	954	718	806	2,466	245	2,282	484,060	153,900	79,200	36,900
Sundahl township.....	74	10,593	11,356	178	1,288	1,508	1,228	640	838	2,557	572,255	171,610	79,150	60,500
Waukon township.....	86	21,873	11,967	251	1,649	2,598	1,364	1,015	499	2,500	827,400	211,400	96,050	70,675
Wild Rice township.....	109	18,366	9,593	205	323	1,076	4,190	882	786	1,311	572,820	168,500	84,355	45,313
Winchester township.....	61	20,517	13,881	890	3,135	1,904	10	160	30	507	836,215	196,450	88,900	76,175
<b>Olmsted County</b> .....	<b>2,400</b>	<b>393,777</b>	<b>241,925</b>	<b>902</b>	<b>2,725</b>	<b>42,302</b>	<b>37,388</b>	<b>41,973</b>	<b>8,263</b>	<b>18,291</b>	<b>30,553,712</b>	<b>11,334,262</b>	<b>5,020,453</b>	<b>2,321,817</b>
Cascade township.....	149	20,130	12,061	68	410	2,694	2,120	1,240	467	1,070	1,736,575	661,700	288,775	140,425
Dover township.....	124	22,455	15,379	35	6	2,653	894	2,441	258	789	1,902,220	773,600	308,550	230,635
Elmira township.....	115	22,995	13,148	173	281	1,614	1,290	5,398	315	821	1,446,350	517,600	224,600	148,688
Eyota township.....	119	23,004	15,259	11	144	3,324	803	2,021	113	1,329	1,956,895	640,240	283,960	175,015
Farmington township.....	123	23,014	15,263	28	324	3,919	165	1,323	291	1,201	1,897,335	660,320	262,200	196,710
Haverhill township.....	123	23,787	14,717	145	189	2,370	1,673	3,315	396	982	1,909,815	596,575	269,978	179,834
High Forest township.....	151	25,573	17,407	125	26	2,726	1,695	1,744	311	1,539	2,134,505	845,806	374,200	207,315

NUMBER OF FARMS, FARM ACREAGE, AND SPECIFIED FARM VALUES, BY COUNTIES AND MINOR CIVIL DIVISIONS: 1930—Continued

COUNTY AND MINOR CIVIL DIVISION	Number of farms April 1, 1930	ALL LAND IN FARMS, APRIL 1, 1930, CLASSIFIED ACCORDING TO USE IN 1929								SPECIFIED FARM VALUES, APRIL 1, 1930				
		All land in farms (acres)	Crop land			Pasture land			Wood-land not used for pasture (acres)	All other land in farms (acres)	Farm land and buildings (dollars)	All farm buildings (dollars)	Farmers' dwellings (dollars)	Farm implements and machinery (dollars)
			Crops harvested (acres)	Crop failure (acres)	Idle or fallow (acres)	Flow-able (acres)	Wood-land (acres)	All other (acres)						
<b>Other Tail County</b>	<b>6,702</b>	<b>1,118,189</b>	<b>608,139</b>	<b>7,508</b>	<b>13,290</b>	<b>68,706</b>	<b>213,007</b>	<b>61,015</b>	<b>46,423</b>	<b>84,818</b>	<b>66,844,668</b>	<b>20,927,233</b>	<b>9,816,930</b>	<b>5,828,716</b>
Aastad township	91	23,656	15,022	631	718	1,859	35	1,901	18	3,472	1,023,935	279,760	125,000	106,998
Amor township	71	14,312	8,118	15	49	964	2,133	262	1,222	749	824,808	306,400	138,580	87,269
Aurdal township	138	18,796	10,725	95	168	972	4,444	589	304	1,499	1,042,290	528,545	248,200	106,340
Blowers township	123	19,674	8,603	304	159	697	3,620	3,766	493	2,032	636,686	219,265	98,950	73,340
Bluffton township	129	21,619	10,730		25	436	8,062	357	1,259	750	1,144,650	439,435	185,375	102,722
Buse township	97	19,096	11,860	215	652	1,809	1,277	1,221	73	1,979	1,320,416	435,875	175,100	107,746
Butler township	87	18,291	8,192	113	252	3,095	3,494	1,751	672	682	685,535	211,725	85,750	56,797
Canor township	97	12,649	3,522	41	66	173	4,840	1,845	724	898	400,975	164,425	74,200	36,930
Carlisle township	63	18,996	13,143	224	440	1,851	2,967	1,982	158	938	834,970	308,570	113,950	81,325
Clitheroe township	100	18,421	10,735	147	213	1,220	2,384	840	651	2,251	1,205,550	407,700	200,850	110,685
Compton township	131	22,729	14,604	64	311	1,472	3,369	1,183	602	1,124	1,461,255	531,778	254,000	148,148
Corliss township	113	18,694	8,569	57	48	1,447	7,457	287	978	851	726,100	257,800	126,650	71,195
Dane Prairie township	116	18,337	9,369	79	316	1,028	3,433	1,577	2,452	2,452	1,152,215	464,434	196,425	163,669
Dead Lake township	92	12,146	4,989	25	52	401	4,735	963	339	642	611,660	203,075	83,770	44,413
Deer Creek township	157	20,878	11,491	43	29	640	3,869	3,039	756	1,011	1,301,922	423,985	203,800	115,158
Dora township	109	15,938	6,392	93	49	532	6,739	273	612	1,048	757,890	312,050	155,500	95,119
Dunn township	78	10,678	4,492	6	44	629	3,647	396	737	727	394,928	164,401	92,630	43,385
Eagle Lake township	118	20,670	9,865	270	131	1,217	2,645	2,142	655	3,765	665,115	292,700	161,000	119,250
Eastern township	109	18,908	10,516	44	19	1,471	4,077	771	490	1,520	902,915	312,665	147,500	86,290
Edna township	101	16,121	9,387	50		1,249	3,777	901	180	577	1,336,430	512,820	212,650	100,770
Effington township	119	20,877	11,222	126	728	630	4,650	1,345	1,231	1,543	1,296,040	539,300	233,550	179,910
Elizabeth township	115	19,300	10,637	73	98	685	3,395	1,822	422	1,958	851,610	440,230	174,650	84,485
Elmo township	99	16,067	9,146	185	30	1,146	4,675	579	621	275	663,120	254,150	105,800	61,775
Erhard Grove township	123	18,930	9,530	155	482	1,054	3,278	2,382	725	1,344	875,540	317,400	143,650	102,199
Evertis township	77	13,510	7,780	79	277	835	3,301	176	498	564	707,980	248,700	118,450	48,150
Fergus Falls township	149	22,393	13,548	129	206	2,432	2,042	2,024	500	1,521	1,834,233	729,850	344,200	176,261
Folden township	102	16,349	6,877	32	37	503	4,098	808	2,283	1,701	616,280	196,650	91,900	45,325
Friberg township	118	17,870	7,530	57	94	481	6,270	707	1,054	1,677	842,300	316,550	136,575	116,280
Girard township	68	11,996	6,214		363	317	3,695	224	634	558	610,135	269,515	124,675	60,335
Gorman township	91	18,696	11,152			1,072	5,390	219	105	668	768,360	310,900	139,720	88,236
Hennepin township	141	20,789	11,833	84	327	984	3,269	1,212	1,719	1,241	1,311,040	446,950	236,600	119,704
Hobart township	92	15,599	7,223	23	113	651	2,086	4,521	485	487	785,980	321,650	132,175	77,700
Homestead township	109	19,133	8,951	235	147	247	5,443	350	1,858	1,902	620,080	196,250	89,750	58,145
Inman township	125	17,928	8,667	79	59	235	2,763	2,691	1,297	2,176	925,900	239,300	122,210	67,630
Leaf Lake township	126	20,326	12,114	29	109	1,286	3,313	636	1,055	1,804	914,532	366,745	156,950	98,225
Leaf Mountain township	126	19,698	9,879	230	77	1,496	4,621	2,485	536	1,354	862,500	300,700	154,050	110,285
Lida township	82	9,240	4,005		10	140	3,899	36	401	749	474,325	229,425	126,100	68,660
Maine township	124	17,426	9,298	66		811	5,245	584	865	1,057	953,580	351,300	207,050	100,655
Maplewood township	124	17,696	4,999	33	59	80	6,258	2,636	2,396	1,125	600,576	258,833	137,375	75,105
Newton township	193	23,598	13,076	137	133	1,298	4,372	947	1,222	2,453	1,046,900	452,155	205,850	114,525
Nidaros township	118	20,898	11,143	441	287	1,319	3,193	1,336	974	2,065	955,270	302,700	162,550	83,841
Norwegian Grove township	105	20,124	12,838	315		1,332	1,954	414	478	1,786	983,023	358,965	162,675	121,082
Oak Valley township	122	18,866	9,810		32	243	5,984	414	1,910	973	1,085,035	324,145	150,180	87,560
Orwell township	76	20,828	14,553	260	169	2,847	2,12	1,552	3	1,225	965,080	301,300	129,550	83,099
Oscar township	101	20,960	12,924	467	511	2,752	1,608	626	241	1,450	1,129,895	407,065	192,400	124,546
Other Tail township	46	11,649	6,694	52	19	890	2,702	969	582	401	678,135	208,700	151,800	60,471
Otta township	108	17,570	9,650	29	339	601	3,383	629	1,912	1,761	749,642	274,105	128,915	94,976
Paddock township	122	21,787	9,965	299	186	615	3,052	5,588	1,537	605	955,819	288,800	141,170	74,190
Parkers Prairie township	109	19,016	11,836	22	123	1,310	2,529	760	708	1,728	1,109,690	334,550	167,100	110,010
Pelican township	127	19,619	11,975	40	112	1,590	1,636	2,005	519	1,742	1,361,397	431,550	195,925	124,290
Pelham township	114	20,341	13,520	86	547	2,166	1,662	619	537	1,204	1,211,470	441,450	240,000	128,400
Pine Lake township	95	15,677	8,831	23	68	620	2,948	740	1,067	1,220	726,165	251,425	113,675	89,175
Rush Lake township	82	14,029	7,879	15		485	4,021	334	772	583	1,299,505	307,600	200,000	65,113
St. Olaf township	115	19,685	12,358	127	639	1,932	1,731	1,027	158	1,713	1,116,720	421,700	188,190	101,455
Scambler township	75	17,881	10,133	144	291	1,675	2,696	628	721	1,593	775,535	279,000	137,800	66,846
Star Lake township	93	12,362	4,087		64	339	4,276	990	1,947	679	528,290	187,250	94,300	60,623
Sverdrup township	154	16,822	8,779	33	219	740	3,847	1,749	175	1,299	1,040,720	474,500	218,950	134,420
Tordenskjold township	137	18,238	9,316	119	398	688	5,190	476	687	1,364	1,204,020	528,445	228,705	123,640
Trenchheim township	96	21,090	15,056	318	1,143	1,603	223	1,042	34	581	1,001,243	324,980	160,000	130,288
Tumuli township	97	16,224	9,244	261	160	927	1,596	2,455	128	1,463	896,542	312,350	159,825	86,960
Western township	60	19,165	13,755	380	433	1,321	45	1,494	10	1,667	817,743	281,950	108,250	99,390
Woodside township	100	17,860	9,261	182	115	552	2,848	2,483	681	1,798	846,400	280,200	123,350	62,065
<b>Pennington County</b>	<b>1,190</b>	<b>265,476</b>	<b>129,914</b>	<b>3,156</b>	<b>22,948</b>	<b>21,398</b>	<b>29,177</b>	<b>18,145</b>	<b>13,693</b>	<b>27,245</b>	<b>6,512,943</b>	<b>2,346,450</b>	<b>1,198,206</b>	<b>789,035</b>
Back River township	44	10,370	6,756	93	401	878	1,253	409	342	238	360,040	106,050	57,550	37,340
Bray township	29	8,789	4,673	82	758	659	975	799	636	836	104,130	61,500	33,875	21,055
Clower Leaf township	24	6,180	2,787	187	548	480	52	1,040	20	1,116	95,300	52,800	24,500	14,850
Deer Park township	60	12,925	6,070	89	271	912	1,648	1,440	988	1,516	188,100	75,425	36,200	22,187
Gedridge township	21	4,585	2,459	269	482	660	621	355	45	172	126,060	33,450	15,650	11,560
Hickory township	69	15,532	5,371	120	60	708	2,214	1,789	1,408	3,362	123,900	54,1		

# AGRICULTURE—MINNESOTA

309

NUMBER OF FARMS, FARM ACREAGE, AND SPECIFIED FARM VALUES, BY COUNTIES AND MINOR CIVIL DIVISIONS: 1930—Continued

COUNTY AND MINOR CIVIL DIVISION	Number of farms April 1, 1930	ALL LAND IN FARMS, APRIL 1, 1930, CLASSIFIED ACCORDING TO USE IN 1929							SPECIFIED FARM VALUES, APRIL 1, 1930					
		All land in farms (acres)	Crop land			Pasture land			Wood-land not used for pasture (acres)	All other land in farms (acres)	Farm land and buildings (dollars)	All farm buildings (dollars)	Farmers' dwellings (dollars)	Farm implements and machinery (dollars)
			Crops harvested (acres)	Crop failure (acres)	Idle or fallow (acres)	Plow-able (acres)	Wood-land (acres)	All other (acres)						
<b>Pine County—Continued.</b>														
Bremen township.....	79	9,612	2,227	25	49	429	2,977	1,720	600	1,585	322,150	138,925	59,490	31,876
Brook Park township.....	89	9,283	2,617	1			238	4,381	1,731	1,731	441,100	184,575	94,700	33,800
Bruno township.....	61	5,539	1,770		55	15	2,701	235		1,450	245,840	112,775	63,325	10,477
Chengwatana township.....	110	12,225	5,133	90	68	450	4,270	148	816	1,491	735,455	305,155	134,677	50,294
Clover township.....	30	4,457	1,301	28	66	87	503	894	87	1,373	150,040	35,695	13,970	14,550
Crosby township.....	25	4,049	928	58	85	20	1,205	364	615	2,236	116,000	23,250	12,525	7,415
Danforth township.....	25	3,708	1,054	5	124	109	1,012	438	300	666	116,365	53,450	26,700	11,185
Dell Grove township.....	139	16,147	5,598	91	99	416	6,992	294	451	2,236	864,365	379,150	174,525	68,010
Dossy township.....	31	2,207	633	3	2	3	994	140	297	195	47,800	22,850	11,050	7,630
Finlayson township.....	137	14,545	5,680	58	127	408	5,594	230	1,879	571	715,877	283,800	134,280	58,111
Fleming township.....	162	2,611	623			170	1,224	21	501	72	101,600	44,600	25,875	10,917
Keena township.....	23	16,227	6,144	30	18	260	8,288	104	895	479	917,100	328,400	204,550	71,107
Kerrick township.....	79	8,602	692	26	20	18	261	995	75	515	74,650	28,065	14,000	6,950
Kettle River township.....	87	11,814	2,537	6	27	916	2,882	227	233	1,679	343,450	127,850	67,700	23,115
Mission Creek township.....	110	14,855	5,337	12	132	705	5,946	401	351	602	496,350	220,560	101,625	50,510
Munch township.....	46	5,176	1,884	30	79	83	6,424	222	1,759	877	603,750	240,000	111,340	70,250
Nickerson township.....	27	2,351	624	12	4	8	857	953	133	1,187	212,500	85,000	30,400	20,425
Norman township.....	80	9,255	3,311	12	95	1	5,554	195	202	523	81,560	28,600	16,000	4,525
Ogema township.....	36	5,183	1,490	34	16	93	4,556	45	441	794	426,560	168,350	79,125	30,485
Park township.....	23	3,510	788	2	38		861	804	931	954	157,955	63,550	20,000	16,165
Partridge township.....	187	16,262	5,956	63	191	625	1,162	50	1,351	50	1,010,080	45,630	19,825	9,285
Pine City township.....	213	20,518	9,830	68	269	1,076	5,684	1,069	1,622	1,042	1,066,985	455,850	233,975	103,432
Pine Lake township.....	114	11,862	4,034	8		401	6,442	1,067	634	1,130	1,841,225	761,475	345,100	194,600
Pokegama township.....	255	28,275	9,974	165	32	422	5,298	492	1,493	1,493	1,555,780	243,415	113,925	44,115
Rock Creek township.....	214	22,884	11,763	117	119	665	12,012	1,506	415	3,688	1,633,040	691,375	316,700	132,210
Royalton township.....	173	10,332	7,374	39	26	169	5,214	201	973	842	1,782,600	794,200	378,050	188,275
Sandstone township.....	143	12,241	4,733	65	89	218	7,636	934	526	2,628	1,398,850	576,550	262,700	149,742
Sturgeon Lake township.....	105	12,684	3,508	11	100	320	5,549	76	453	453	708,610	334,200	182,550	58,172
Wilma township.....	35	4,430	987	9		81	789	805	1,496	979	529,880	210,610	109,700	47,448
Windemere township.....	116	13,055	3,395	30	63	440	5,434	661	1,929	1,103	112,620	40,295	18,725	6,610
<b>Pipestone County.....</b>	<b>1,255</b>	<b>279,753</b>	<b>211,460</b>	<b>712</b>	<b>2,883</b>	<b>30,051</b>	<b>1,670</b>	<b>21,435</b>	<b>579</b>	<b>11,560</b>	<b>23,482,734</b>	<b>5,803,491</b>	<b>2,376,863</b>	<b>1,376,622</b>
Aetna township.....	123	22,174	16,850	63	649	3,014	17	784	43	754	1,627,665	534,400	229,750	101,855
Altona township.....	99	26,590	19,553	88		1,950	223	3,842	19	1,179	2,041,550	525,950	267,625	141,165
Burke township.....	96	20,971	15,986	15	176	3,402	37	248	98	1,009	1,658,420	506,000	207,600	92,480
Eden township.....	119	24,241	18,970	22	31	1,508		2,639	17	1,054	2,169,935	326,000	133,600	50,480
Elmer township.....	111	22,397	17,225	5	28	1,410	23	2,828	31	847	2,011,380	546,700	229,650	108,700
Fountain Prairie township.....	106	24,417	17,704	97	711	2,908	89	1,575	38	1,300	1,995,270	618,125	269,600	115,025
Grange township.....	97	22,653	18,376	55	125	3,173	55	134	172	663	2,046,900	508,300	193,400	100,550
Gray township.....	90	21,878	10,735	85	175	2,189	61	1,455	169	1,009	1,672,386	385,400	147,400	134,655
Ogborne township.....	90	20,778	14,462	148	10	2,234	39	2,872	43	880	1,756,165	394,900	164,550	134,880
Rack township.....	92	21,339	15,413	94	205	1,941	785	2,186	2	713	1,354,630	293,346	128,250	102,980
Sweet township.....	115	26,674	19,786	10	118	2,945	224	2,065	29	1,467	2,685,653	566,970	214,960	163,449
Troy township.....	99	25,671	20,400	30	55	3,286	117	1,080	18	685	2,432,780	641,050	263,100	170,450
<b>Polk County.....</b>	<b>4,205</b>	<b>1,039,614</b>	<b>614,017</b>	<b>19,089</b>	<b>89,011</b>	<b>94,885</b>	<b>78,171</b>	<b>42,708</b>	<b>24,849</b>	<b>76,884</b>	<b>38,851,076</b>	<b>11,587,282</b>	<b>5,497,227</b>	<b>4,035,299</b>
Andover township.....	63	21,556	13,047	315	4,018	1,587	392	802	12	783	869,280	201,375	81,950	100,303
Angus township.....	40	17,853	12,254	250	1,680	2,178	185	390	55	951	541,860	177,150	75,000	80,765
Badger township.....	71	17,750	10,169	447	768	1,940	1,984	1,160	320	741	429,415	173,040	91,800	46,025
Belgium township.....	81	13,161	8,842	183	1,368	1,777	676	252	903	31,600	83,000	31,600	32,604	
Brandsvold township.....	110	22,236	12,235	83	630	1,242	3,913	1,072	877	2,229	1,119,720	407,540	185,400	128,185
Brandt township.....	29	9,831	5,192	178	1,100	1,679	293	350	170	962	238,630	70,300	29,650	30,810
Brislet township.....	31	11,713	7,673		757	1,491	800	94	35	1,017	815,080	104,900	46,200	48,100
Bygland township.....	99	16,540	12,009	136	1,653	803	1,118	326	326	1,277,615	282,200	143,405	107,320	
Chester township.....	61	11,160	6,285	42	800	854	732	1,103	66	487	574,479	177,700	69,600	82,395
Columbia township.....	156	21,256	6,831	18	751	901	4,310	4,362	1,601	2,457	384,300	134,750	54,525	38,426
Crookston township.....	94	20,888	12,918	620	1,983	2,240	1,156	866	187	918	209,550	111,360	61,530	30,400
Eden township.....	117	20,216	9,980	12	568	899	1,547	3,985	1,140	2,108	800,648	331,633	154,423	106,400
Eather township.....	64	12,253	7,188	518	1,050	714	2,062	298	137	286	574,479	260,220	131,125	80,560
Euclid township.....	46	21,387	13,306	816	3,410	2,701	105	392	170	487	733,140	174,800	89,840	69,170
Fairfax township.....	66	18,774	11,946	210	2,007	3,499	159	176	5	772	721,905	200,640	101,100	81,775
Fanny township.....	44	16,025	9,042	982	3,088	2,116	290	55	13	439	450,100	109,400	51,600	94,482
Farley township.....	38	14,853	10,965	40	1,765	1,058	118	294	10	613	521,840	157,422	67,620	63,410
Fisher township.....	69	19,225	13,416	152	1,292	900	1,763	78	177	1,359	967,380	254,200	117,075	94,610
Garden township.....	116	22,268	12,089	41	534	1,955	2,800	1,170	1,661	2,008	963,115	290,375	145,400	98,815
Garfield township.....	99	19,687	10,172	67	962	1,249	3,408	737	1,335	1,647	928,285	355,075	180,450	72,251
Gentilly township.....	78	23,681	15,542	50	1,172	3,067	1,122	291	115	2,302	961,900	279,100	118,400	106,400
Godfrey township.....	97	18,380	9,446	101	216	508	2,002	1,678	428	4,003	392,300	141,685	71,175	37,560
Grand Forks township.....	51	8,973	6,201	202	579	1,087	406	123	37	338	644,100	123,625	68,325	37,005
Greve Park township.....	69	16,537	8,605	488	20	1,016	2,236	528	1,010	2,034	434,587	125,040	66,350	38,093
Gully township.....	58	9,344	4,072		424	1,008	1,849	616	980	295	245,350	90,435	46,395	18,710
Hammond township.....	27	11,277	6,473	388	2,967	892	65	70	10	412	286,960	75,600	33,600	30,220
Heloland township.....	20	6,880	3,644		658	1,112	80	326	4					

AGRICULTURE—MINNESOTA

NUMBER OF FARMS, FARM ACREAGE, AND SPECIFIED FARM VALUES, BY COUNTIES AND MINOR CIVIL DIVISIONS: 1930—Continued

COUNTY AND MINOR CIVIL DIVISION	Number of farms April 1, 1930	ALL LAND IN FARMS, APRIL 1, 1930, CLASSIFIED ACCORDING TO USE IN 1929								SPECIFIED FARM VALUES, APRIL 1, 1930				
		Crop land				Pasture land			Wood-land not used for pasture	All other land in farms	Farm land and buildings	All farm buildings	Farmers' dwellings	Farm implements and machinery
		All land in farms	Crops harvested	Crop fallure	Idle or fallow	Plow-able	Wood-land	All other						
									(acres)	(acres)	(acres)	(acres)	(acres)	(acres)
<b>Polk County—Continued.</b>														
Reia township.....	73	22,167	15,083	485	1,103	3,586	485	278	123	1,024	841,525	265,300	118,950	100,590
Rhinehart township.....	41	2,443	1,920	15	24	151	241	6	19	67	492,900	112,950	53,150	33,710
Roome township.....	53	25,527	15,237	752	3,040	2,139	328	73	44	824	925,875	320,405	150,150	108,360
Rosebud township.....	102	21,224	9,467	288	1,129	2,777	64	2,455	1,216	2,097	783,550	273,610	145,825	77,625
Russia township.....	59	21,421	14,467	560	2,503	2,276	982	347	25	644	606,100	156,450	73,400	69,714
Sandsville township.....	40	13,595	9,082	235	1,061	1,142	281	374	70	487	424,080	100,185	47,950	28,790
Scandia township.....	30	12,975	7,329	193	1,061	1,357	388	347	113	2,287	379,820	128,400	47,500	60,795
Sletten township.....	104	22,767	12,118	51	3,194	2,621	1,357	1,090	470	1,210	556,715	171,875	75,650	60,090
Sullivan township.....	55	20,290	13,867	245	2,479	1,755	25	888	114	917	764,871	171,875	70,350	68,767
Tabor township.....	77	22,821	17,360	392	2,442	1,876	28	156	28	841	664,965	288,675	128,060	118,635
Tilden township.....	26	11,982	5,780	42	786	493	106	1,360	55	3,854	179,075	38,775	17,900	54,934
Tynsids township.....	36	9,053	6,026	634	700	493	84	54	54	326	357,620	140,600	77,080	84,934
Vineland township.....	91	21,646	13,162	385	2,828	2,368	1,127	1,057	75	944	649,210	280,850	142,700	99,047
Winger township.....	132	22,262	13,287	44	551	2,489	2,137	1,254	1,121	1,399	864,200	378,800	182,350	97,185
Woodside township.....	105	18,584	8,134	40	66	929	4,753	714	1,092	2,256	706,925	218,190	107,380	90,478
<b>Pope County.....</b>	<b>1,762</b>	<b>378,936</b>	<b>255,449</b>	<b>3,399</b>	<b>6,522</b>	<b>30,304</b>	<b>10,127</b>	<b>41,534</b>	<b>2,701</b>	<b>29,613</b>	<b>20,746,940</b>	<b>6,791,487</b>	<b>3,344,895</b>	<b>1,908,456</b>
Bangor township.....	57	15,704	10,139	186	1,132	1,186	20	1,654	60	1,327	732,070	211,800	108,300	72,850
Barnes township.....	83	20,626	13,402	172	788	1,201	443	2,391	118	2,111	1,049,835	344,550	185,550	100,208
Ben Wade township.....	104	20,867	14,616	99	286	3,482	23	923	124	1,314	1,434,670	515,160	240,100	145,354
Blue Mounds township.....	103	21,059	14,218	68	232	835	166	3,223	98	2,219	1,202,425	317,020	157,000	105,185
Chippewa Falls township.....	81	20,568	11,894	140	277	1,048	706	3,967	154	2,382	1,058,110	261,200	152,300	100,683
Gleichen township.....	76	17,538	9,791	155	277	860	977	2,446	536	2,496	658,090	225,100	110,610	70,310
Glenwood township.....	109	21,442	13,624	89	77	1,514	1,252	2,967	123	1,799	1,250,315	373,005	235,700	108,759
Grove Lake township.....	84	18,902	11,974	135	634	1,465	924	2,500	193	1,077	908,542	295,020	140,625	110,543
Hoff township.....	60	20,541	18,673	92	96	1,109	90	1,594	59	858	885,900	261,800	129,300	87,550
Lake Johanna township.....	69	16,515	9,329	231	637	983	809	3,240	271	1,921	542,590	171,700	100,350	40,065
Langhei township.....	111	20,519	13,014	35	242	725	529	3,241	44	1,798	1,143,080	357,767	173,310	109,455
Leven township.....	91	17,856	12,168	37	15	2,440	725	1,125	119	1,329	882,570	318,800	134,000	77,545
Minnewaska township.....	44	17,925	4,181	22	50	489	523	1,102	165	403	620,510	210,500	104,900	35,410
New Prairie township.....	88	19,887	16,113	108	237	1,420	77	1,192	109	570	1,071,700	332,300	160,650	101,160
Nora township.....	106	22,221	16,746	207	61	1,547	187	1,860	34	1,551	1,876,805	590,750	288,560	148,045
Reno township.....	99	17,684	11,099	159	692	2,833	764	797	63	1,376	1,158,635	447,100	178,700	128,650
Rolling Forks township.....	88	21,254	14,829	73	391	1,370	599	2,122	72	2,247	942,670	312,200	146,000	88,065
Walden township.....	91	19,993	15,030	102	183	1,220	196	2,172	146	934	1,139,284	402,400	195,175	79,352
Westport township.....	88	18,795	12,932	76	123	3,351	647	676	63	837	917,560	315,300	126,100	85,554
White Bear Lake township.....	110	19,930	13,087	133	262	1,226	335	3,262	151	1,274	1,281,579	523,975	250,375	113,718
<b>Ramsey County.....</b>	<b>1,674</b>	<b>43,230</b>	<b>24,310</b>	<b>292</b>	<b>1,614</b>	<b>6,584</b>	<b>3,892</b>	<b>2,075</b>	<b>665</b>	<b>3,858</b>	<b>12,396,295</b>	<b>4,883,947</b>	<b>2,831,465</b>	<b>716,659</b>
Maunds View township.....	176	13,294	7,214	116	618	1,243	1,613	764	358	1,280	2,120,679	634,950	365,250	129,831
New Canada township.....	262	10,900	5,848	16	180	2,807	582	461	40	966	3,250,115	1,376,090	965,715	162,999
Rose township.....	200	6,239	3,855	46	292	664	267	134	80	551	8,083,837	1,154,192	492,500	157,170
St. Paul city.....	120	2,197	858	48	109	566	801	147	28	200	1,244,675	598,676	326,000	116,455
White Bear township.....	216	10,750	6,533	60	415	1,364	839	519	151	861	2,697,089	1,120,040	682,000	149,197
<b>Red Lake County.....</b>	<b>891</b>	<b>228,477</b>	<b>121,045</b>	<b>2,061</b>	<b>10,753</b>	<b>17,820</b>	<b>25,882</b>	<b>12,636</b>	<b>15,122</b>	<b>17,228</b>	<b>6,461,958</b>	<b>1,931,615</b>	<b>958,276</b>	<b>599,873</b>
Browns Creek township.....	26	9,166	5,586	69	642	788	385	93	18	1,586	200,807	55,850	34,200	22,415
Emardville township.....	121	22,149	9,297	87	110	1,008	5,425	618	4,535	974	655,120	214,265	105,575	62,205
Equality township.....	93	20,591	10,731	132	1,240	1,745	2,774	1,813	982	1,174	455,975	140,550	73,475	39,790
Garnea township.....	90	22,454	11,688	111	883	1,943	1,563	3,569	610	2,657	609,281	100,010	78,060	65,813
Gervais township.....	79	18,811	8,329	16	270	953	3,910	318	4,102	719	673,645	232,950	109,400	53,817
Lake Pleasant township.....	54	20,698	12,780	283	1,274	2,112	446	907	222	1,785	527,165	159,100	82,200	61,655
Lambert township.....	85	20,439	7,419	375	4,092	2,532	906	2,625	239	2,429	569,040	185,610	67,550	35,600
Louisville township.....	65	19,832	10,594	408	2,213	1,157	2,610	1,182	2,148	599,194	165,025	71,550	64,900	
Poplar River township.....	77	21,328	11,128	160	2,079	2,189	1,711	988	718	1,159	427,200	156,330	86,600	42,080
Red Lake Falls township.....	83	21,065	13,026	97	717	2,216	2,895	322	1,044	848	771,806	228,150	107,456	78,063
River township.....	28	6,268	2,751	362	264	1,026	27	983	255	204,310	71,330	31,110	20,785	
Terrebonne township.....	69	19,352	12,456	239	1,951	2,320	878	392	518	598	665,200	164,300	87,000	38,785
Wylie township.....	23	7,636	4,075	24	920	193	723	72	133	896	164,245	48,315	22,100	13,800
<b>Redwood County.....</b>	<b>2,648</b>	<b>341,442</b>	<b>418,554</b>	<b>4,427</b>	<b>2,875</b>	<b>42,750</b>	<b>7,073</b>	<b>26,525</b>	<b>2,181</b>	<b>35,057</b>	<b>46,679,748</b>	<b>11,412,908</b>	<b>5,414,030</b>	<b>3,678,639</b>
Brookville township.....	130	23,981	19,224	155	160	2,869	44	151	23	1,415	2,384,800	596,400	273,400	215,220
Charlestown township.....	112	22,292	17,377	278	160	1,734	315	1,067	146	1,215	1,883,905	522,575	231,320	147,476
Delhi township.....	95	18,236	14,600	54	160	492	977	2,022	12	919	1,800,855	526,675	255,900	110,011
Gales township.....	80	23,086	17,420	257	160	2,363	25	1,463	20	1,608	2,128,860	426,560	214,930	144,945
Granite Rock township.....	120	22,938	17,232	19	95	2,157	3	1,374	241	1,817	1,935,500	441,600	206,100	152,125
Honner township.....	22	5,299	2,882	1	3	183	1,322	773	4	845	406,200	116,800	58,400	28,650
Johnsonville township.....	102	22,391	17,815	100	217	1,492	290	773	4	2,200	1,779,107	398,800	218,200	162,325
Kintire township.....	104	22,019	18,353	44	296	1,530	7	660	1	1,146	2,266,985	542,555	283,675	149,200
Lamberton township.....	115	22,608	16,837	144	165	682	128	2,841	39	1,192	2,001,311	419,275	218,550	130,300
Morgan township.....	129	21,795	17,356	79	161	1,954	38	1,402	7	1,418	1,522,825	565,650	225,000	192,811
New Avon township.....	123	22,560	17,636	106	70	1,946	33	773	337	1,659	1,872,110	369,381	170,830	174,428
North Hero township.....	101	22,991	18,661											

# AGRICULTURE—MINNESOTA

311

NUMBER OF FARMS, FARM ACREAGE, AND SPECIFIED FARM VALUES, BY COUNTIES AND MINOR CIVIL DIVISIONS: 1930—Continued

COUNTY AND MINOR CIVIL DIVISION	Number of farms April 1, 1930	ALL LAND IN FARMS, APRIL 1, 1930, CLASSIFIED ACCORDING TO USE IN 1929								SPECIFIED FARM VALUES, APRIL 1, 1930				
		All land in farms (acres)	Crop land			Pasture land			Wood-land not used for pasture (acres)	All other land in farms (acres)	Farm land and buildings (dollars)	All farm buildings (dollars)	Farmers' dwellings (dollars)	Farm implements and machinery (dollars)
			Crops harvested (acres)	Crop failure (acres)	Idle or fallow (acres)	Flow-able (acres)	Wood-land (acres)	All other (acres)						
<b>Renville County</b> .....	<b>3,185</b>	<b>608,850</b>	<b>459,486</b>	<b>12,487</b>	<b>8,368</b>	<b>46,830</b>	<b>10,586</b>	<b>29,663</b>	<b>4,182</b>	<b>35,392</b>	<b>51,122,453</b>	<b>14,372,139</b>	<b>6,948,208</b>	<b>4,686,813</b>
Bandon township.....	120	22,594	16,762	119	70	1,070	18	1,383	645	2,521	2,138,900	498,000	244,700	118,710
Beaver Falls township.....	82	15,618	11,166	39	284	704	1,359	1,514	134	702	1,489,480	368,300	183,300	145,450
Birch Cooley township.....	137	29,358	22,326	60	284	2,146	1,369	899	387	1,867	2,778,455	655,150	356,700	204,150
Bird Island township.....	136	20,872	16,038	51	374	2,269	2,269	99	274	1,197	1,890,500	546,150	320,450	158,088
Boon Lake township.....	124	23,128	17,027	110	135	468	99	274	30	1,197	1,890,500	546,150	320,450	158,088
Brookfield township.....	106	21,935	14,391	143	1,375	1,379	133	4,244	35	2,976	2,082,390	553,850	222,250	200,026
Cairo township.....	133	21,748	16,801	169	45	1,165	95	317	317	2,541	1,428,347	398,600	172,150	195,262
Camp township.....	107	18,788	13,386	55	1,184	1,246	1,396	1,777	356	1,021	2,258,575	641,425	311,400	230,290
Crooks township.....	111	21,277	17,297	144	77	1,948	9	594	297	856	1,634,865	494,800	227,650	128,890
Emmett township.....	133	22,690	18,087	53	38	2,342	104	816	35	1,208	1,664,749	446,290	214,200	147,533
Ericson township.....	122	23,242	19,234	72	291	1,472	96	843	145	1,521	1,680,500	684,300	358,800	153,774
Flora township.....	119	23,802	16,617	190	390	1,133	1,383	2,419	428	1,242	1,784,185	504,350	242,650	209,650
Hawk Creek township.....	91	18,431	13,760	7	116	1,052	2,159	367	268	702	1,668,650	624,150	325,950	121,650
Hector township.....	132	22,473	16,564	1,306	57	2,772	41	28	207	1,498	1,534,896	531,650	231,270	134,705
Henryville township.....	104	20,864	16,432	183	72	558	11	2,744	5	859	2,056,285	497,000	213,150	192,398
Kingman township.....	109	22,528	11,865	6,405	596	2,254	65	426	3	914	1,748,100	408,150	200,480	166,565
Martinsburg township.....	100	20,827	16,229	109	794	2,553	69	46	49	878	1,730,745	460,000	331,725	168,850
Melville township.....	112	21,920	16,309	2,011	248	1,798	24	441	-----	1,089	1,745,990	441,925	223,475	118,280
Norfolk township.....	89	20,335	16,215	19	81	2,847	23	160	116	864	1,786,100	398,900	167,700	137,950
Oscoda township.....	107	22,900	17,149	462	252	1,350	15	1,723	-----	1,949	1,768,105	375,700	182,600	147,870
Palmyra township.....	118	24,708	19,878	32	190	2,605	11	1,222	41	1,829	2,145,550	561,500	269,500	209,715
Preston Lake township.....	140	22,184	16,186	68	854	3,070	180	759	49	1,018	2,215,928	374,375	351,713	238,025
Sacred Heart township.....	163	32,577	26,200	182	386	1,840	1,135	1,468	339	1,027	2,644,995	749,654	314,700	257,100
Troy township.....	123	22,304	17,414	114	176	1,222	22	1,753	135	1,468	2,012,515	607,170	313,450	198,465
Wang township.....	129	23,544	19,305	108	119	1,128	361	1,140	31	1,352	1,711,253	610,385	293,945	178,455
Wellington township.....	111	22,443	17,312	47	160	2,838	14	568	79	1,425	1,736,930	601,885	278,700	144,079
Winfield township.....	118	23,504	18,936	209	23	1,601	78	1,315	22	1,620	2,026,005	569,120	234,775	231,800
<b>Rice County</b> .....	<b>2,359</b>	<b>287,334</b>	<b>185,928</b>	<b>1,222</b>	<b>2,323</b>	<b>21,309</b>	<b>16,115</b>	<b>47,688</b>	<b>7,580</b>	<b>15,169</b>	<b>31,161,466</b>	<b>11,059,663</b>	<b>4,869,191</b>	<b>2,443,111</b>
Bridgewater township.....	182	24,178	15,015	39	406	8,512	1,907	1,185	928	2,650,972	1,050,036	458,275	166,285	
Cannon City township.....	245	22,551	14,076	29	249	1,758	1,146	3,920	419	1,321	2,976,929	1,321,469	626,404	231,626
Erin township.....	179	20,992	13,081	272	56	662	2,161	4,277	541	897	2,607,203	583,390	259,150	158,500
Forest township.....	143	19,634	10,789	116	109	325	2,161	3,774	701	1,349	2,196,390	722,795	336,080	126,000
Morristown township.....	165	20,432	12,854	53	143	872	958	4,878	394	900	1,953,990	714,600	297,800	179,490
Northfield township.....	194	26,699	18,185	5	109	2,215	3,754	3,977	1,167	1,645	2,686,565	1,033,690	497,580	300,625
Richland township.....	136	21,995	14,456	63	83	5,546	106	2,024	152	1,045	2,686,565	1,033,690	497,580	300,625
Shieldsville township.....	133	17,718	8,550	143	126	228	1,132	4,720	986	1,531	1,661,817	539,698	231,032	135,828
Walcott township.....	180	19,965	12,895	139	23	789	2,389	2,519	334	1,877	1,128,963	344,490	163,250	65,145
Warsaw township.....	146	20,819	13,825	377	255	2,023	2,023	2,225	212	998	1,848,060	649,842	316,500	185,790
Webster township.....	107	21,390	12,420	14	484	1,095	1,076	4,657	309	741	2,068,187	766,796	346,300	194,121
Wells township.....	144	17,758	10,304	35	68	466	1,082	4,108	631	1,064	2,296,474	558,000	274,060	86,820
Wheatland township.....	208	21,938	15,456	3	48	458	1,200	2,969	579	995	1,467,290	585,600	473,350	247,676
Wheeling township.....	137	21,961	14,023	6	137	2,360	563	3,193	829	800	3,231,975	944,017	422,350	247,676
<b>Rock County</b> .....	<b>1,338</b>	<b>294,715</b>	<b>231,167</b>	<b>336</b>	<b>327</b>	<b>27,295</b>	<b>584</b>	<b>23,447</b>	<b>639</b>	<b>10,730</b>	<b>31,607,660</b>	<b>6,627,475</b>	<b>2,641,440</b>	<b>1,953,364</b>
Battle Plain township.....	93	22,536	17,851	10	2	1,150	4	2,843	9	667	2,239,240	340,600	132,200	132,890
Beaver Creek township.....	148	20,403	22,925	19	5,155	24	355	121	804	3,159,620	844,075	281,210	194,735	
Clinton township.....	106	21,124	16,972	4	2	661	85	2,473	123	804	2,222,810	533,400	192,425	140,775
Denver township.....	98	22,610	17,926	10	-----	2,129	5	1,610	-----	980	2,363,560	572,400	223,700	172,675
Kanaranzi township.....	92	23,284	18,085	42	67	1,071	88	2,988	146	767	2,667,600	699,300	333,350	154,430
Luverne township.....	109	19,896	15,283	63	1	3,137	94	2,060	109	659	2,271,450	504,500	239,600	151,075
Magnolia township.....	94	21,645	16,883	15	-----	2,981	57	1,026	84	599	2,281,820	364,550	177,200	112,200
Martin township.....	171	30,969	25,106	58	123	1,728	150	2,456	101	1,247	3,486,835	549,110	255,060	172,673
Mound township.....	96	21,617	16,118	10	58	2,084	35	1,978	19	1,215	2,238,020	677,000	316,360	192,000
Rose Dell township.....	121	30,201	23,027	100	45	2,419	35	3,217	23	1,335	3,451,935	751,900	321,000	225,800
Springwater township.....	125	29,402	23,929	10	5	3,885	42	536	-----	900	2,878,170	613,390	339,155	200,881
Vienna township.....	85	22,148	16,962	14	5	895	2	3,505	62	708	2,342,200	417,250	158,200	103,460
<b>Roseau County</b> .....	<b>1,922</b>	<b>416,927</b>	<b>168,620</b>	<b>2,219</b>	<b>94,495</b>	<b>26,456</b>	<b>71,700</b>	<b>29,027</b>	<b>47,180</b>	<b>47,230</b>	<b>8,642,852</b>	<b>2,928,389</b>	<b>1,523,960</b>	<b>987,809</b>
Algonia township.....	19	3,592	1,484	4	25	169	769	20	835	146	82,425	21,200	10,060	7,877
America township.....	18	2,988	1,045	10	-----	1,278	40	628	-----	328	75,500	30,500	18,800	7,800
Barnett township.....	49	12,864	5,021	49	778	567	2,648	711	1,029	1,768	156,145	74,100	35,420	22,464
Barto township.....	64	19,420	9,042	435	3,302	1,785	665	1,105	871	2,715	245,710	75,125	40,180	22,464
Beaver township.....	40	6,340	2,266	60	247	198	2,070	68	1,349	837	128,600	45,150	28,540	16,416
Blooming Valley township.....	11	8,064	1,160	36	154	90	100	598	-----	655	31,268	11,800	6,875	9,435
Cedarbend township.....	34	5,741	2,330	41	182	60	1,483	-----	1,496	149	118,750	40,250	24,150	14,700
Clear River township.....	27	6,688	1,460	18	70	291	1,232	238	1,965	414	87,725	31,625	15,150	12,125
Deer township.....	50	11,491	4,818	36	717	966	2,355	353	748	1,498	203,300	72,600	41,700	24,605
Dewey township.....	38	9,738	3,511	236	646	994	365	1,468	331	2,187	168,000	60,550	31,650	21,355
Dieter township.....	73	17,654	6,989	257	1,402	1,422	2,043	1,974	1,084	2,533	407,761	133,969	65,400	44,730

NUMBER OF FARMS, FARM ACREAGE, AND SPECIFIED FARM VALUES, BY COUNTIES AND MINOR CIVIL DIVISIONS: 1930—Continued

COUNTY AND MINOR CIVIL DIVISION	Number of farms April 1, 1930	ALL LAND IN FARMS, APRIL 1, 1930, CLASSIFIED ACCORDING TO USE IN 1929								SPECIFIED FARM VALUES, APRIL 1, 1930				
		All land in farms (acres)	Crop land			Pasture land			Wood-land not used for pasture (acres)	All other land in farms (acres)	Farm land and buildings (dollars)	All farm buildings (dollars)	Farmers' dwellings (dollars)	Farm implements and machinery (dollars)
			Crops harvested (acres)	Crop failure (acres)	Idle or fallow (acres)	Flow-able (acres)	Wood-land (acres)	All other (acres)						
<b>Roseau County—Continued.</b>														
Polenza township.....	26	9,560	3,973	3	1,727	1,455	20	698	50	1,634	179,500	57,800	32,400	22,200
Poplar Grove township.....	56	9,948	3,117	58	211	162	2,265	152	1,385	1,748	98,550	27,550	13,525	15,135
Reike township.....	39	7,483	1,869	7	450	133	1,899	60	2,969	106	85,950	33,575	16,015	8,950
Ross township.....	62	12,733	5,041	63	1,490	586	3,117	67	2,084	2,084	276,435	89,200	48,000	26,715
Skagen township.....	59	12,418	5,622	67	576	954	2,378	638	498	1,685	249,450	90,275	52,225	34,257
Soler township.....	47	13,902	6,205	40	582	1,001	2,607	1,540	793	3,134	184,685	50,000	24,350	15,535
Spruce township.....	67	12,779	5,076	98	1,230	35	2,811	763	375	1,506	384,400	155,300	75,300	51,968
Spruce Valley township.....	12	1,981	459	2	2	35	649	174	50	561	18,940	7,750	4,900	4,556
Stafford township.....	67	17,138	7,329	31	2,065	1,213	2,661	583	2,110	511	475,170	143,075	78,900	50,855
Stokes township.....	62	14,586	6,613	52	1,030	1,350	2,398	1,083	2,210	903	330,150	118,650	57,650	35,575
Warroad village.....	29	2,672	628	60	60	204	731	158	348	226	121,900	43,550	29,250	5,950
Township 160, range 27.....	13	1,600	506	15	113	394	—	—	543	29	19,200	9,100	5,925	4,255
Township 162, range 44.....	8	2,730	813	60	390	80	275	—	110	1,052	26,960	8,000	3,750	2,550
Township 163, range 40 (pt.).....	6	1,520	465	—	40	—	—	—	—	750	16,800	4,200	2,375	2,550
All other minor civil divs. (5).....	6	1,305	236	—	2	—	547	115	—	226	12,008	4,525	2,650	1,250
<b>St. Louis County.....</b>	<b>4,872</b>	<b>444,111</b>	<b>110,692</b>	<b>2,587</b>	<b>8,245</b>	<b>14,359</b>	<b>168,940</b>	<b>25,009</b>	<b>74,399</b>	<b>43,050</b>	<b>20,453,195</b>	<b>9,620,927</b>	<b>5,182,935</b>	<b>2,073,099</b>
Alango township.....	94	11,728	2,066	47	98	412	6,738	275	416	1,676	251,530	104,785	65,755	20,017
Albion township.....	44	3,946	1,055	35	3	162	2,079	101	171	340	184,700	94,100	49,450	21,973
Alden township.....	29	1,535	304	—	—	6	789	12	322	102	74,100	28,500	21,850	6,525
Angora township.....	62	9,796	1,335	26	67	163	2,822	688	2,430	1,165	221,735	106,800	52,800	28,295
Argo township.....	16	3,127	836	140	103	215	565	120	646	502	82,140	33,225	10,300	14,910
Arrowhead township.....	49	5,085	1,324	6	1	69	1,727	371	1,067	520	182,700	91,450	45,450	16,025
Ault township.....	5	507	48	—	—	17	44	59	10	126	9,330	2,750	1,825	1,075
Balkan township.....	95	6,330	1,863	17	160	1,156	927	609	190	1,468	377,225	161,250	88,300	21,715
Bassett township.....	29	3,130	387	3	21	4	1,247	377	984	107	45,780	19,550	11,830	9,925
Beatty township.....	18	2,615	342	14	34	60	1,394	40	608	183	71,200	29,250	15,950	7,290
Biwabik township.....	89	4,963	1,953	197	97	167	671	702	126	1,070	345,400	178,675	104,360	32,722
Bretting township.....	12	208	157	1	15	—	—	12	23	—	18,700	13,200	10,275	1,050
Brevator township.....	67	3,155	1,720	4	—	265	2,215	20	427	564	274,150	143,050	74,550	34,510
Camden township.....	54	3,163	994	2	53	20	1,553	129	431	271	285,100	144,550	75,150	18,630
Cedar Valley township.....	47	4,922	1,155	10	4	219	2,410	262	663	199	117,850	48,700	27,575	14,820
Cherry township.....	85	6,087	2,280	42	88	114	2,470	324	501	263	278,550	108,500	58,575	27,203
Clinton township.....	150	10,462	3,181	132	48	200	4,140	664	1,098	907	581,850	271,175	145,540	55,352
Colvin township.....	53	2,642	1,292	—	—	154	3,834	—	63	349	204,950	104,200	55,950	22,486
Cotton township.....	76	6,673	1,439	15	51	15	2,673	343	2,052	93	298,800	167,150	93,235	27,990
Culver township.....	43	3,188	1,874	9	15	27	1,127	237	427	312	127,325	73,125	44,075	12,353
Duluth city.....	121	6,062	1,665	48	52	672	1,753	1,368	154	490	1,571,000	680,475	317,700	112,197
Duluth township.....	118	8,633	2,301	—	—	102	3,554	298	1,178	467	528,670	219,675	131,975	48,722
Ellsburg township.....	39	4,131	1,001	—	—	84	77	2,374	406	279	107,020	44,170	25,215	5,345
Elmer township.....	50	2,960	921	18	—	31	1,822	67	565	136	125,200	65,075	33,340	15,235
Embarras township.....	89	9,271	1,822	245	25	200	4,156	27	1,799	997	231,475	111,125	60,525	25,025
Fairbanks township.....	21	2,815	270	—	—	66	44	1,915	157	448	88,700	32,310	14,050	3,410
Fayal township.....	55	4,111	948	35	170	331	1,245	51	1,252	79	206,900	147,800	84,230	18,740
Fern township.....	8	640	80	3	—	—	62	2	162	330	18,500	4,150	2,675	430
Field township.....	76	10,667	2,831	44	177	172	4,858	25	1,366	594	318,650	131,670	69,750	27,515
Fine Lakes township.....	34	3,652	679	32	—	223	623	550	457	467	181,300	54,000	21,730	14,800
Floodwood township.....	62	4,291	1,693	89	822	1,114	539	—	62	107	107,000	86,050	44,130	33,725
Fredenberg township.....	23	2,456	439	—	—	71	18	—	886	144	100,000	49,200	26,000	9,135
French township.....	5	641	158	—	—	4	—	—	290	10	9,500	2,600	1,075	1,115
Gruenewald township.....	68	6,348	1,639	12	187	264	1,964	82	2,023	216	518,975	242,525	118,350	41,570
Grand Lake township.....	77	8,368	1,534	3	194	56	1,598	1,152	3,004	827	408,850	209,100	100,700	39,196
Great Scott township.....	55	3,781	850	7	52	118	770	356	702	866	151,500	80,565	46,500	18,698
Halden township.....	68	6,478	1,915	11	102	132	2,183	101	598	522	235,400	92,590	44,650	26,105
Herman township.....	138	8,965	3,079	3	274	396	2,670	841	1,006	696	1,023,505	565,775	323,450	72,313
Industrial township.....	72	2,128	2,128	65	51	60	2,497	598	1,051	970	406,600	172,875	95,625	41,366
Kelsey township.....	41	3,842	1,515	52	84	110	1,651	126	206	98	159,725	65,390	31,550	17,442
Kugler township.....	27	3,941	603	114	106	369	1,691	252	185	111	74,000	35,850	21,075	12,800
Lakewood township.....	58	3,351	981	1	40	574	753	151	739	145	331,300	178,950	84,100	31,425
Lakewood township.....	196	9,997	2,695	11	60	31	3,972	113	2,913	252	256,520	112,910	58,120	33,420
Leding township.....	68	9,310	1,539	31	195	8	4,438	267	1,817	1,034	234,900	107,700	65,200	30,020
Linden Grove township.....	48	6,965	1,538	—	94	160	2,257	118	1,945	105	184,900	85,500	55,000	26,240
McDevitt township.....	63	4,922	1,698	32	23	191	2,685	35	233	265	236,000	111,700	62,250	25,680
Meadowlands township.....	103	7,741	2,827	112	21	101	3,387	204	448	551	453,485	153,875	91,325	41,388
Midway township.....	79	5,977	1,747	—	—	141	892	1,384	344	287	513,857	252,277	141,750	36,075
Missabe Mountain township.....	26	437	106	—	—	69	59	36	20	179	47,560	25,685	17,875	5,285
Mercer township.....	33	4,076	932	15	145	29	1,179	22	1,708	328	83,335	29,200	14,870	10,990
Morse township.....	25	3,161	814	2	35	19	970	1,966	545	214	223,500	97,860	58,360	25,872
New Independence township.....	54	4,881	1,664	31	75	272	1,639	116	1,300	187	101,580	30,115	16,325	11,784
Nichols township.....	57	2,786	1,055	6	17	42	1,265	143	922	125	205,750	82,125	45,050	21,556
Normanna township.....	23	2,559	409	2	9	9	972	5	1,24	273	245,825	116,700	67,885	26,970
Northland township.....	43	2,735	451	—	—	22	57	—	1,031	128	110,860	45,575	31,560	9,078
Owens township.....	47	6,719	1,950	—	—	129	352	1,848	1,222	36	64,100	30,110	19,500	6,725
Payne township.....	15	1,463	341	11	41	41	1,848	373	747	1,820	317,400	130,650	59,450	32,595
Pike township.....	74	8,642	1,665	13	2	244	3,816	1,023	492	62	56,700	15,500	9,250	7,135
Portage township.....	44	5,804	874	3	5	332	672	491</						

# AGRICULTURE—MINNESOTA

313

NUMBER OF FARMS, FARM ACREAGE, AND SPECIFIED FARM VALUES, BY COUNTIES AND MINOR CIVIL DIVISIONS: 1930—Continued

COUNTY AND MINOR CIVIL DIVISION	Number of farms April 1, 1930	ALL LAND IN FARMS, APRIL 1, 1930, CLASSIFIED ACCORDING TO USE IN 1929								SPECIFIED FARM VALUES, APRIL 1, 1930					
		All land in farms (acres)	Crop land			Pasture land			Wood-land not used for pasture (acres)	All other land in farms (acres)	Farm land and buildings (dollars)	All farm buildings (dollars)	Farmers' dwellings (dollars)	Farm implements and machinery (dollars)	
			Crops harvested (acres)	Crop failure (acres)	Idle or fallow (acres)	Flow-able (acres)	Wood-land (acres)	All other (acres)							
<b>St. Louis County—Continued.</b>															
Township 52, range 21.....	24	2,710	1,115	5	13	106	709	177	556	29	219,300	143,950	26,300	10,875	
Township 53, range 16.....	10	815	170			4	409	6	295	21	36,300	14,400	8,250	2,620	
Township 54, range 15.....	9	488	88		14		197		180	9	8,820	4,300	3,250	2,400	
Township 55, range 18.....	23	1,602	761		10	67	560	40		134	82,700	39,650	22,200	9,150	
Township 56, range 21.....	11	903	95	16	13		335			84	61,400	31,300	20,750	4,870	
Township 56, range 14.....	7	804	161				409			40	29,500	17,800	10,650	3,230	
Township 56, range 16.....	55	5,318	1,293	9	15	13	1,572	234		1,975	193,300	81,390	41,450	22,485	
Township 56, range 17.....	27	2,324	448	2	4	6	826	1		54	62,650	26,900	15,400	6,280	
Township 57, range 16.....	33	3,506	1,011		83		1,487	35		865	174,100	95,000	53,350	24,727	
Township 59, range 16.....	4	480	27			43	319			100	7,500	3,500	1,900	700	
N. 1/4 township 59, range 18.....	16	1,651	340	23	44		755			64	425	32,800	17,900	9,450	5,050
Township 59, range 21.....	13	846	218	5		2	232	47		280	62	60,700	30,300	12,400	5,250
Frac. twp. 60, range 18.....	22	2,416	335	12	160	2	1,159			181	547	48,600	24,250	14,150	6,189
Frac. twp. 60, range 19 (pt.).....	11	1,035	406	14	5	5	47			14	44	39,700	13,800	7,350	5,020
Township 61, range 12.....	8	1,069	80	59	2		475			63	25,300	12,800	6,500	2,800	
Township 61, range 13.....	6	680	141	6	6		410			55	52	13,200	7,300	4,500	1,800
Township 61, range 17.....	5	640	163			10	129	30		122	15,300	6,000	2,900	2,000	
Township 62, range 17.....	14	1,315	345			70	270	175		190	54,500	28,200	14,550	6,000	
Township 62, range 21.....	45	6,415	1,200	37	6	156	2,432	370		1,671	253	108,800	88,200	48,350	30,750
Township 63, range 19.....	4	758	118			5	265			14	22,000	12,620	8,700	2,200	
Township 63, range 21.....	52	7,608	1,403	20	7		3,048	202		2,064	564	223,800	107,500	56,650	32,010
Frac. twp. 64, range 17.....	8	1,110	165			60	245	360		125	27,500	14,900	7,760	3,350	
Township 64, range 21.....	10	1,317	194	1	60	3	706			51	23,100	12,100	7,375	2,700	
Township 66, range 21.....	5	500	119	14	60	25	89			50	8,300	3,270	2,150	2,600	
Township 69, range 21.....	20	1,996	292	5	57	24	1,002	12		140	39,700	20,760	12,070	6,010	
All other minor civil divs. (59).....	11	909	118	13	14	50	312	119		232	51	41,920	25,300	9,400	5,935
<b>Scott County.....</b>	<b>1,577</b>	<b>210,387</b>	<b>115,859</b>	<b>884</b>	<b>1,238</b>	<b>10,367</b>	<b>35,198</b>	<b>26,815</b>	<b>4,619</b>	<b>15,349</b>	<b>32,293,904</b>	<b>7,066,000</b>	<b>3,263,365</b>	<b>1,881,148</b>	
Helle Plaine township.....	167	24,529	14,700	36	476	1,668	3,974	1,391	223	2,058	3,143,795	947,015	433,550	287,775	
Blakely township.....	106	15,861	7,929	127	21	356	5,210	236	142	1,839	1,735,700	896,490	298,500	198,475	
Cedar Lake township.....	155	20,886	11,476	41	57	1,502	3,892	1,433	245	2,340	2,368,529	647,801	253,455	177,802	
Credit River township.....	119	13,421	6,966	28	61	707	1,902	2,114	830	813	1,262,290	408,775	176,435	102,612	
Eagle Creek township.....	45	18,973	9,760	62	212	1,331	3,960	1,927	589	1,132	1,130,640	357,750	159,000	101,526	
Glendale township.....	188	9,122	4,371	99	46	757	2,329	727	420	373	743,650	223,975	91,800	38,140	
Helena township.....	64	20,995	13,375	29	9	635	2,465	3,613	368	501	3,066,825	785,095	361,175	290,936	
Jackson township.....	44	8,346	4,086			564	120	1,206	94	276	703,029	246,109	118,500	40,692	
Louisville township.....	191	7,877	3,859	249		626	333	1,937	278	595	729,960	197,900	89,260	63,825	
New Market township.....	47	22,544	12,271	110	228	811	2,632	5,155	449	1,488	2,123,705	681,915	328,300	187,670	
St. Lawrence township.....	172	8,012	4,507	37	83	384	1,595	1,450	92	464	796,630	251,900	82,260	77,950	
Sand Creek township.....	170	20,715	11,313	33	13	399	4,360	2,696	249	1,652	2,463,400	738,800	382,260	161,505	
Spring Lake township.....	170	20,506	11,226	18	32	627	3,624	3,030	636	1,018	2,072,360	792,625	398,850	192,240	
<b>Sherburne County.....</b>	<b>1,214</b>	<b>220,538</b>	<b>116,270</b>	<b>983</b>	<b>10,333</b>	<b>13,435</b>	<b>55,737</b>	<b>7,139</b>	<b>6,956</b>	<b>9,685</b>	<b>10,474,098</b>	<b>3,694,970</b>	<b>1,811,884</b>	<b>905,615</b>	
Baldwin township.....	109	16,372	7,508	135	2,700	1,004	3,103	597	183	1,142	797,791	223,665	104,100	53,870	
Becker township.....	102	37,121	21,847	181	317	685	19,358	780	1,391	1,562	1,614,655	539,700	289,300	133,900	
Big Lake township.....	136	24,323	12,056	128	1,045	811	7,702	446	788	1,146	1,125,000	378,300	211,680	87,105	
Blue Hill township.....	86	15,296	7,296	203	1,021	713	2,513	850	869	831	654,530	191,395	87,060	34,742	
Clear Lake township.....	80	19,703	12,112	82	321	1,016	4,210	554	1,363	1,363	861,350	287,250	145,260	108,535	
Elk River township.....	136	21,432	9,614	40	747	393	9,395	187	495	619	1,338,210	543,550	259,260	108,350	
Haven township.....	92	21,958	14,123	50	1,046	1,312	4,326	246	268	651	1,269,810	398,200	178,500	109,488	
Livonia township.....	125	15,719	7,933	2	498	445	5,048	21	858	914	780,900	349,380	170,800	64,490	
Orook township.....	81	15,501	7,225	60	262	135	6,220	50	974	575	445,850	298,100	111,200	53,520	
Palmer township.....	90	15,614	8,026	50	916	6,623	2,079	2,967	435	578	687,966	286,540	119,650	91,050	
Santiago township.....	117	17,469	8,530	52	1,460	5,298	782	301	682	364	899,136	317,800	143,344	77,065	
<b>Sibley County.....</b>	<b>2,215</b>	<b>384,243</b>	<b>247,592</b>	<b>1,323</b>	<b>8,575</b>	<b>23,088</b>	<b>24,534</b>	<b>37,530</b>	<b>5,307</b>	<b>21,404</b>	<b>37,408,171</b>	<b>11,171,627</b>	<b>5,193,985</b>	<b>3,348,129</b>	
Alfborg township.....	140	21,857	16,887	45	145	3,433	25	233	16	1,073	2,429,375	624,200	328,450	171,125	
Arlington township.....	154	22,152	15,976	21	13	1,517	1,285	2,163	106	1,071	2,941,670	838,830	391,010	240,063	
Bismarck township.....	127	21,812	15,933	272	171	971	1,116	2,394	459	1,496	2,030,100	619,600	260,300	212,790	
Cornish township.....	125	23,011	16,116	131	779	2,820	184	1,382	156	1,443	2,230,000	667,350	314,250	209,010	
Dryden township.....	116	20,609	13,137	2	1,418	749	228	3,379	406	1,240	2,400,000	831,400	401,600	216,350	
Faxon township.....	80	12,929	7,376	64	42	266	3,514	504	422	741	1,414,895	384,700	209,700	90,880	
Grafton township.....	133	25,727	19,894	104	182	3,625	154		164	1,004	2,512,975	560,500	225,900	223,625	
Green Isle township.....	155	20,733	13,024	16	110	796	1,872	3,870	344	965	2,350,625	740,725	316,050	198,625	
Henderson township.....	155	19,260	11,182	26	255	1,356	4,280	410	816	935	1,947,393	579,550	296,450	142,345	
Jessenland township.....	133	19,305	9,807	63	30	428	6,200	2,286	544	947	1,857,700	592,300	346,950	166,085	
Kelso township.....	132	20,896	14,417	11	11	191	1,640	3,328	517	782	1,814,405	580,275	265,400	180,875	
Molke township.....	145	26,294	19,147	9		4,119	7	35	217	1,760	2,512,950	730,000	296,700	227,100	
New Auburn township.....	115	19,692	13,519	15	76	304	957	3,552	130	1,079	1,973,700	648,500	294,500	183,250	
Severance township.....	117	24,238	17,156	186	79	700	85	3,327	89	2,636	2,297,915	591,225	244,875	199,950	
Sibley township.....	117	23,056	15,993	36	221	319	160	4,324	645	1,538	1,826,338	541,635	252,050	221,825	
Transit township.....	128	22,732	15,654	302	3	640	101	4,173	84	1,443	2,228,255	729,362	337,700	235,671	
Washington Lake township.....	144	20,920	12,025		2	794	5,026	2,000	92	821	2,701,375	986,225	421,000	220,560	
<b>Searns County.....</b>	<b>4,656</b>	<b>791,358</b>	<b>447,161</b>	<b>3,595</b>	<b>18,927</b>	<b>47,003&lt;/</b>									

AGRICULTURE—MINNESOTA

NUMBER OF FARMS, FARM ACREAGE, AND SPECIFIED FARM VALUES, BY COUNTIES AND MINOR CIVIL DIVISIONS: 1930—Continued

COUNTY AND MINOR CIVIL DIVISION	Number of farms April 1, 1930	ALL LAND IN FARMS, APRIL 1, 1930, CLASSIFIED ACCORDING TO USE IN 1929								SPECIFIED FARM VALUES, APRIL 1, 1930				
		All land in farms (acres)	Crop land			Pasture land			Wood-land not used for pasture (acres)	All other land in farms (acres)	Farm land and buildings (dollars)	All farm buildings (dollars)	Farmers' dwellings (dollars)	Farm implements and machinery (dollars)
			Crops harvested (acres)	Crop failure (acres)	Idle or fallow (acres)	Plow-able (acres)	Wood-land (acres)	All other (acres)						
<b>Stearns County—</b>														
Continued.														
Holding township.....	212	24,551	12,721	6	201	266	9,390	332	358	1,277	1,705,380	444,600	218,650	130,780
Krahn township.....	185	26,931	14,188	10	741	875	7,647	1,050	363	2,657	1,920,459	711,075	307,140	121,403
Lake George township.....	94	20,601	14,080	391	267	762	56	3,221	179	1,645	1,156,430	352,700	140,700	119,670
Lake Henry township.....	96	23,064	15,490	103	60	1,207	271	4,196	116	1,615	1,121,535	322,000	155,350	118,150
Le Sauk township.....	60	10,363	5,284	147	175	2,704	584	521	82	806	617,457	198,025	94,060	30,180
Lusenburg township.....	154	22,178	13,500	62	293	868	580	5,749	639	577	2,209,030	803,950	342,675	210,708
Lynden township.....	91	14,444	8,293	10	14	75	1,454	2,978	474	1,146	504,084	199,950	96,200	37,120
Maine Prairie township.....	217	33,443	19,170	24	2,206	984	6,236	1,838	493	2,433	1,560,545	606,760	311,650	106,085
Melrose township.....	156	22,868	11,295	219	586	799	7,383	853	167	1,616	1,365,000	488,750	204,775	124,678
Millwood township.....	156	22,528	10,689	478	624	5,743	2,990	2,085	1,085	1,085	1,083,680	345,400	126,550	115,350
Munson township.....	133	22,256	13,081	2,525	515	1,410	4,824	604	1,297	1,297	1,565,610	488,525	251,150	122,856
North Fork township.....	109	20,323	12,521	149	2,527	3,188	236	401	216	1,075	1,785,920	293,750	139,450	74,545
Oak township.....	122	20,851	13,173	203	183	844	1,277	4,178	133	860	1,906,405	585,700	262,500	134,200
Paynesville township.....	117	16,969	9,432	160	160	1,839	2,577	692	428	1,241	1,201,185	502,500	247,100	126,650
Raymond township.....	80	20,582	13,840	142	422	1,873	322	2,637	170	1,276	774,435	263,500	115,725	97,100
Rockville township.....	102	19,678	9,402	20	21	514	5,644	2,322	360	1,435	1,309,400	450,000	177,730	95,250
St. Augusta township.....	141	23,493	12,662	12	281	3,870	4,485	807	1,326	1,326	1,445,400	437,000	204,850	94,800
St. Cloud township.....	98	13,039	7,529	40	143	328	695	3,154	235	415	1,178,560	428,275	217,600	81,556
St. Joseph township.....	111	19,291	10,249	58	394	442	6,442	482	774	581	1,442,435	514,700	217,150	161,655
St. Martin township.....	113	19,337	13,363	111	28	3,442	2,291	789	476	1,128	1,500,600	547,035	243,100	160,685
St. Wendel township.....	109	18,390	8,299	165	671	4,374	2,390	758	629	1,264	1,181,650	339,875	152,300	72,800
Sauk Center township.....	142	23,979	14,131	274	228	2,746	2,385	2,143	77	1,995	1,506,035	613,685	259,710	127,231
Spring Hill township.....	103	23,474	14,763	5	1,197	2,028	542	3,563	364	1,072	1,336,420	417,300	186,900	191,800
Wakefield township.....	117	22,110	11,777	29	225	1,287	6,995	478	705	1,614	1,465,700	507,200	263,200	140,675
Zion township.....	104	22,037	14,685	118	340	1,243	20	4,088	36	1,527	1,255,560	457,300	236,500	111,270
<b>Steele County.....</b>	<b>1,923</b>	<b>263,030</b>	<b>175,302</b>	<b>324</b>	<b>3,178</b>	<b>23,039</b>	<b>9,788</b>	<b>33,312</b>	<b>2,384</b>	<b>15,632</b>	<b>24,665,968</b>	<b>9,739,109</b>	<b>4,186,891</b>	<b>2,327,149</b>
Aurora township.....	152	22,913	14,319	12	162	2,927	601	3,317	383	1,192	1,875,400	783,100	306,400	156,905
Berlin township.....	152	20,711	13,745	58	27	1,198	1,013	2,854	198	1,617	1,621,880	590,050	286,600	109,750
Blooming Prairie township.....	176	22,130	14,593	11	535	1,726	312	3,632	187	1,734	2,349,046	959,045	440,970	265,420
Clinton Falls township.....	82	10,721	7,332	7	106	555	511	1,509	94	607	1,102,662	442,000	191,000	87,120
Deerfield township.....	150	23,080	15,182	20	197	2,004	695	3,083	264	1,435	1,996,680	787,550	336,500	174,550
Havana township.....	137	22,199	14,103	19	375	2,111	790	2,690	287	1,844	2,019,419	912,350	357,770	125,609
Lemond township.....	157	22,321	16,322	10	19	729	433	3,373	142	1,293	2,021,300	680,965	325,205	241,988
Medford township.....	92	10,898	6,927	35	190	1,208	974	1,036	123	275	1,071,353	366,150	178,150	109,465
Meriden township.....	140	23,359	16,184	45	784	418	3,447	181	2,350	1,738,682	729,805	322,200	203,602	
Merton township.....	123	21,416	15,117	10	196	2,092	437	2,995	48	521	1,813,814	738,100	289,900	222,772
Owatonna township.....	229	19,089	12,660	83	161	3,298	921	564	330	836	2,695,771	1,188,748	550,673	222,936
Somersett township.....	183	22,779	14,195	10	708	1,707	1,549	3,230	381	999	2,157,300	814,900	303,350	141,210
Summit township.....	152	21,443	14,736	49	457	2,600	934	1,782	36	849	1,902,761	745,746	308,173	205,755
<b>Stevens County.....</b>	<b>1,892</b>	<b>337,644</b>	<b>251,551</b>	<b>6,218</b>	<b>7,427</b>	<b>31,788</b>	<b>2,206</b>	<b>16,028</b>	<b>961</b>	<b>21,467</b>	<b>18,035,102</b>	<b>4,801,450</b>	<b>2,226,820</b>	<b>1,722,822</b>
Baker township.....	91	21,631	16,615	694	1,209	1,889	58	594	77	695	1,239,110	297,420	127,100	97,700
Darwin township.....	85	20,158	14,531	603	324	1,746	123	1,443	86	1,322	1,104,640	257,565	116,250	94,810
Dorothy township.....	96	22,444	16,533	330	673	2,060	193	607	6	1,953	1,231,850	245,500	125,600	96,310
Eldorado township.....	61	21,366	16,483	390	605	2,442	160	833	3	1,260	1,294,150	274,300	117,700	110,020
Everglade township.....	69	18,275	13,329	445	247	1,893	70	415	57	1,359	1,018,825	227,500	97,800	67,410
Franz township.....	94	19,502	15,355	69	147	1,704	685	698	14	1,532	1,224,775	433,800	187,800	92,362
Hodges township.....	78	20,814	15,092	266	20	4,003	114	490	41	788	1,163,745	327,800	155,100	116,852
Horton township.....	83	22,632	16,576	326	530	2,080	36	1,196	132	1,222	1,183,455	317,300	156,900	89,659
Moore township.....	99	24,697	18,679	65	262	4,231	19	280	21	1,140	1,382,600	427,500	225,550	147,940
Morris township.....	87	21,384	15,325	764	571	1,860	262	1,519	22	1,261	1,243,697	368,650	163,331	103,331
Pepperton township.....	72	19,695	14,531	310	480	1,478	50	2,310	15	821	1,241,600	240,495	111,100	105,440
Rendville township.....	92	21,893	15,829	414	347	1,545	63	1,128	155	2,421	1,196,675	234,200	121,950	79,125
Scott township.....	72	18,641	13,239	1,265	890	2,220	5	441	28	553	1,068,440	310,900	140,500	89,575
Stevens township.....	76	21,481	16,940	63	422	1,227	5	1,246	33	2,145	1,550,500	277,700	119,400	110,730
Swan Lake township.....	70	21,285	16,295	40	65	1,032	364	2,071	22	1,396	969,375	332,530	151,150	110,315
Synnes township.....	70	21,396	16,008	170	675	986	61	1,567	190	2,279	983,910	233,300	108,150	121,273
<b>Swift County.....</b>	<b>1,844</b>	<b>447,164</b>	<b>335,965</b>	<b>3,127</b>	<b>10,186</b>	<b>35,634</b>	<b>3,876</b>	<b>27,793</b>	<b>1,775</b>	<b>29,228</b>	<b>26,029,219</b>	<b>6,736,895</b>	<b>3,190,215</b>	<b>2,218,693</b>
Appleton township.....	82	19,028	13,471	76	234	1,841	168	1,383	64	1,781	1,110,260	278,250	134,700	78,526
Benson township.....	78	19,591	13,824	29	301	1,146	123	1,865	75	2,008	1,128,070	353,800	177,800	102,056
Camp Lake township.....	75	22,151	15,072	52	80	712	267	3,487	159	2,353	1,095,005	451,750	164,950	110,105
Cassel township.....	89	22,339	17,095	42	199	1,216	88	1,331	25	2,339	1,103,510	261,860	121,950	107,725
Clontarf township.....	50	13,502	14,666	294	1,184	1,456	37	1,187	280	458	716,420	140,100	72,600	59,590
Dublin township.....	83	20,202	15,391	432	931	2,287	35	292	29	805	1,204,200	319,200	158,700	85,965
Edison township.....	98	22,336	18,818	196	241	1,253	44	1,059	52	693	1,454,225	391,150	149,750	121,731
Fairfield township.....	81	22,799	17,023	198	307	1,262	298	1,838	72	1,603	1,098,654	315,825	142,200	120,912
Hayes township.....	97	22,020	16,285	10	797	1,406	192	1,307	67	1,896	1,567,325	409,600	207,300	98,169
Hegbert township.....	87	20,674	15,210	133	289	1,714	106	1,181	52	1,389	1,404,775	378,120	174,350	111,985
Kerkhoven township.....	121	23,213	16,129	89	274	3,223	214	1,952	195	2,247	1,411,770	398,450</		



# AGRICULTURE—MINNESOTA

315

NUMBER OF FARMS, FARM ACREAGE, AND SPECIFIED FARM VALUES, BY COUNTIES AND MINOR CIVIL DIVISIONS: 1930—Continued

COUNTY AND MINOR CIVIL DIVISION	Number of farms April 1, 1930	ALL LAND IN FARMS, APRIL 1, 1930, CLASSIFIED ACCORDING TO USE IN 1929								SPECIFIED FARM VALUES, APRIL 1, 1930				
		All land in farms (acres)	Crop land			Pasture land			Wood-land not used for pasture (acres)	All other land in farms (acres)	Farm land and buildings (dollars)	All farm buildings (dollars)	Farmers' dwellings (dollars)	Farm implements and machinery (dollars)
			Crops harvested (acres)	Crop failure (acres)	Idle or fallow (acres)	Plow-able (acres)	Wood-land (acres)	All other (acres)						
<b>Todd County</b> .....	<b>3,703</b>	<b>503,826</b>	<b>242,933</b>	<b>1,485</b>	<b>4,816</b>	<b>23,329</b>	<b>154,477</b>	<b>32,281</b>	<b>13,214</b>	<b>31,292</b>	<b>28,292,807</b>	<b>11,011,909</b>	<b>5,334,565</b>	<b>2,858,689</b>
Bartlett township.....	139	19,649	10,082	59	48	260	6,984	510	611	1,154	1,289,600	469,500	196,000	109,710
Bertha township.....	157	20,903	10,479	59	38	2,189	2,157	4,398	412	1,171	1,009,090	656,710	288,800	162,996
Birchdale township.....	91	16,575	7,495	36	460	245	6,721	615	355	638	871,982	268,500	123,000	73,166
Bruce township.....	117	16,823	6,461	16	338	646	6,656	265	230	1,191	814,799	277,120	133,905	81,160
Burlene township.....	121	17,965	8,591	72	76	579	5,773	715	533	1,028	751,590	284,825	143,050	63,747
Burnhamville township.....	137	18,159	7,265	162	141	1,592	6,229	1,161	932	1,227	928,035	338,225	166,065	83,230
Eagle Valley township.....	210	21,244	10,578	28	121	1,371	7,267	336	256	1,287	1,753,130	794,150	382,830	168,215
Fawn Lake township.....	77	10,907	4,452	8	350	381	4,069	175	876	626	386,100	138,525	66,850	49,095
Germania township.....	130	17,800	7,417	2	25	907	7,082	195	1,597	644	1,109,800	431,000	200,200	82,160
Jerdon township.....	145	15,826	8,819	14	418	982	3,334	125	333	1,001	1,057,840	432,850	217,250	118,490
Grey Eagle township.....	143	14,566	5,620	42	451	481	5,003	1,222	549	1,188	665,425	248,750	129,925	67,435
Harford township.....	163	21,595	11,411	10	33	935	4,745	2,406	549	1,503	1,615,180	547,275	278,550	171,868
Iona township.....	104	21,905	11,408	59	65	1,530	3,531	3,484	282	1,546	1,357,535	535,424	259,525	134,365
Kandota township.....	77	12,498	6,143	28	70	738	4,618	453	10	1,546	749,298	268,650	124,000	86,950
Leslie township.....	146	19,597	9,397	37	199	618	7,219	494	183	1,450	1,006,950	358,455	181,775	109,758
Little Elk township.....	81	12,004	3,972	40	145	570	5,704	932	160	1,051	397,960	171,800	90,050	37,400
Little Snake township.....	140	20,202	9,141	94	106	221	8,945	247	253	1,195	1,200,530	483,530	219,250	133,495
Long Prairie township.....	158	23,911	11,786	75	62	869	7,904	838	1,319	1,028	1,509,554	651,165	299,090	175,560
Mezan township.....	125	17,275	8,000	23	531	867	5,974	145	786	889	758,950	296,000	150,585	82,910
Reynolds township.....	158	20,765	10,552	23	189	586	8,137	745	5	731	961,610	205,400	99,075	73,110
Round Prairie township.....	144	21,439	11,299	23	189	532	7,623	891	532	540	1,287,434	523,600	249,800	145,287
Staples township.....	130	15,605	6,604	296	211	413	3,081	1,844	818	2,388	737,800	294,960	174,350	74,116
Stowe Prairie township.....	177	22,825	12,292	20	433	1,418	7,440	405	313	506	1,832,160	622,800	297,500	138,647
Turle Creek township.....	65	10,976	4,292	33	77	452	1,420	2,229	40	1,958	335,850	126,700	64,100	30,855
Villard township.....	78	11,109	4,573	169	110	151	3,366	377	1,578	985	432,195	150,350	89,425	28,072
Ward township.....	145	22,349	11,083	88	120	850	4,492	3,313	215	1,288	1,153,105	472,535	215,250	113,175
West Union township.....	93	17,812	10,925	26	66	2,434	1,065	1,834	125	777	881,560	306,000	144,125	91,700
Wykeham township.....	186	21,382	11,866	65	38	903	5,853	1,129	262	1,296	1,827,685	679,250	350,100	172,917
<b>Traverse County</b> .....	<b>1,109</b>	<b>324,709</b>	<b>251,700</b>	<b>5,188</b>	<b>16,819</b>	<b>30,589</b>	<b>2,948</b>	<b>6,087</b>	<b>492</b>	<b>10,910</b>	<b>16,226,310</b>	<b>4,339,097</b>	<b>2,025,625</b>	<b>1,562,788</b>
Arthur township.....	74	22,968	18,694	224	393	2,288	42	80	1,247	981,640	317,000	172,200	93,750	
Clifton township.....	55	20,809	15,541	495	1,237	3,132	31	36	322	1,310,045	317,197	143,300	121,996	
Croke township.....	87	22,592	18,019	159	1,573	1,806	56	48	694	1,144,120	280,800	118,550	98,035	
Dollymount township.....	54	19,203	15,551	185	1,221	1,485	15	136	20	396	1,042,590	198,300	99,000	87,160
Folsom township.....	61	12,033	8,815	21	369	1,224	630	650	27	497	324,040	174,100	96,550	50,205
Lake Valley township.....	152	35,911	28,953	485	770	1,704	92	2,243	11	1,653	1,859,945	532,650	268,400	205,880
Leonardsville township.....	75	23,683	19,132	230	1,350	2,264	50	70	25	572	1,122,885	261,150	107,450	145,000
Monson township.....	112	30,035	23,715	513	779	2,557	103	1,108	75	1,185	1,610,745	396,140	182,450	143,100
Parnell township.....	73	20,435	15,708	214	1,833	1,596	259	3	762	864,910	269,500	139,800	99,100	
Redpath township.....	60	19,973	14,678	187	1,467	2,302	247	146	30	916	1,195,445	287,000	131,550	96,230
Tara township.....	67	18,694	13,485	373	1,269	2,010	15	515	20	977	857,300	220,950	101,625	77,135
Taylor township.....	88	31,409	24,035	727	2,452	3,228	127	5	38	796	1,389,490	331,950	197,500	132,855
Tintal township.....	49	16,500	10,813	844	1,811	2,645	10	50	77	250	620,725	162,500	88,700	58,700
Walls township.....	75	19,481	16,531	459	185	1,456	265	113	35	439	1,052,390	308,300	114,400	114,620
Windsor township.....	47	10,977	7,970	60	80	889	1,263	441	70	204	650,160	207,500	74,100	57,670
<b>Wabasha County</b> .....	<b>1,782</b>	<b>318,003</b>	<b>174,608</b>	<b>1,926</b>	<b>3,537</b>	<b>31,658</b>	<b>47,896</b>	<b>25,938</b>	<b>16,352</b>	<b>16,086</b>	<b>24,875,894</b>	<b>9,054,796</b>	<b>3,610,860</b>	<b>2,570,503</b>
Chester township.....	145	23,455	15,544	12	284	2,743	690	2,924	262	987	2,056,500	800,800	348,300	217,086
Elgin township.....	142	21,423	14,363	76	223	3,779	765	968	432	947	2,219,275	785,375	337,600	208,903
Gifford township.....	147	20,952	14,143	45	107	2,941	369	1,753	281	1,113	1,144,120	706,650	305,180	254,300
Glasgow township.....	76	20,255	8,292	506	43	848	7,379	514	1,820	853	1,081,200	354,000	166,000	91,170
Greenfield township.....	124	21,512	8,040	288	829	1,647	6,855	1,901	742	610	1,423,300	519,380	267,790	133,725
Highland township.....	113	22,784	12,621	28	44	2,117	3,945	1,847	1,590	942	1,739,490	640,950	261,750	214,025
Hyde Park township.....	53	9,378	5,182	15	14	1,028	1,779	634	381	359	716,300	228,000	72,375	70,712
Lake township.....	77	19,286	10,152	44	232	1,590	1,945	642	1,148	533	1,490,336	529,816	189,250	166,930
Mazepa township.....	90	12,692	6,247	104	54	900	1,885	2,684	305	613	902,305	323,475	149,895	84,560
Minneiska township.....	25	6,258	1,479	75	111	420	920	1,184	254	1,184	165,806	63,550	34,500	15,600
Mount Pleasant township.....	110	21,850	13,765	10	19	2,366	1,182	1,163	1,473	1,872	1,969,150	735,450	314,200	201,800
Oakwood township.....	117	21,189	11,199	310	509	2,469	3,882	676	1,299	843	1,471,175	526,600	213,050	148,045
Pepin township.....	55	10,445	5,103	18	19	407	2,730	1,585	293	279	790,000	265,400	117,200	81,825
Plainview township.....	165	22,769	14,240	18	448	3,739	1,458	1,235	657	992	2,424,150	953,900	416,250	239,094
Wabasha township.....	45	4,610	2,188	3	11	198	1,329	541	220	120	437,812	211,950	114,400	31,485
Watopa township.....	79	21,955	7,709	145	115	915	6,445	1,980	2,866	1,490	1,086,550	357,400	173,500	119,230
West Albany township.....	106	21,300	13,124	112	498	1,995	2,767	1,262	1,245	1,494	1,389,490	598,000	222,300	178,525
Zumbro township.....	113	18,931	10,437	135	498	1,926	1,762	1,914	914	1,345	1,451,875	454,250	192,685	142,298
<b>Wadena County</b> .....	<b>1,406</b>	<b>234,587</b>	<b>99,461</b>	<b>2,701</b>	<b>5,145</b>	<b>6,760</b>	<b>72,898</b>	<b>10,719</b>	<b>13,022</b>	<b>14,851</b>	<b>8,744,497</b>	<b>3,038,816</b>	<b>1,456,810</b>	<b>747,004</b>
Aldrich township.....	155	21,765	13,717	88	16	752	2,481	2,510	641	1,560	1,278,817	478,810	227,475	101,265
Blueberry township.....	90	11,499	3,396	470	536	896	4,576	263	1,147	215	328,490	135,290	77,425	24,900
Bullard township.....	28	5,585	1,855	64	93	203	2,394	15	824	147	118,065	46,925	22,478	14,034
Hunters														

NUMBER OF FARMS, FARM ACREAGE, AND SPECIFIED FARM VALUES, BY COUNTIES AND MINOR CIVIL DIVISIONS: 1930—Continued

COUNTY AND MINOR CIVIL DIVISION	Number of farms April 1, 1930	ALL LAND IN FARMS, APRIL 1, 1930, CLASSIFIED ACCORDING TO USE IN 1929									SPECIFIED FARM VALUES, APRIL 1, 1930			
		Crop land				Pasture land			Wood-land not used for pasture	All other land in farms	Farm land and buildings	All farm buildings	Farmers' dwellings	Farm implements and machinery
		All land in farms (acres)	Crops harvested (acres)	Crop failure (acres)	Idle or fallow (acres)	Plow-able (acres)	Wood-land (acres)	All other (acres)						
<b>Waseca County</b>	<b>1,678</b>	<b>250,329</b>	<b>170,910</b>	<b>1,278</b>	<b>6,294</b>	<b>12,370</b>	<b>8,351</b>	<b>40,356</b>	<b>2,387</b>	<b>15,823</b>	<b>24,373,585</b>	<b>7,554,850</b>	<b>3,486,500</b>	<b>1,886,782</b>
Alton township	147	21,398	14,480	34	181	955	479	4,061	279	1,020	2,150,130	760,650	300,250	177,650
Blooming Grove township	140	21,473	14,149	105	595	292	1,064	2,908	356	1,004	1,970,460	373,065	183,940	124,990
Byron township	114	22,057	13,918	392	1,842	1,538	84	3,543	40	700	1,918,390	509,170	239,100	105,715
Freedom township	144	22,967	15,598	84	515	714	48	3,372	34	1,702	2,047,960	590,025	265,000	148,540
Isoce township	138	21,751	13,867	139	749	1,151	1,469	2,069	352	1,325	2,257,880	791,003	371,425	180,763
Janesville township	142	19,126	11,977	57	455	1,004	1,166	3,127	255	1,085	2,024,685	618,985	278,500	153,060
New Richmond township	162	22,393	15,481	24	252	1,396	497	2,893	132	1,058	2,135,200	832,220	416,350	187,145
Otisco township	154	22,451	14,493	198	896	1,379	840	3,100	174	1,477	1,947,238	812,505	370,900	201,176
St. Mary township	119	22,598	15,014	58	261	1,111	1,140	3,295	432	1,257	1,976,040	502,150	291,850	116,820
Vivian township	130	23,030	16,385	89	576	476	354	3,488	-----	1,662	1,942,660	547,400	245,550	136,740
Wilton township	152	22,479	14,787	131	559	1,128	671	3,426	176	1,621	2,169,310	652,650	279,910	127,125
Woodville township	136	17,656	10,861	37	33	1,262	539	3,444	157	1,303	1,843,162	557,027	243,725	150,458
<b>Washington County</b>	<b>1,965</b>	<b>294,639</b>	<b>194,269</b>	<b>2,007</b>	<b>4,793</b>	<b>17,678</b>	<b>38,111</b>	<b>14,067</b>	<b>4,871</b>	<b>17,015</b>	<b>21,082,109</b>	<b>8,904,356</b>	<b>4,538,206</b>	<b>1,745,348</b>
Afton township	191	14,532	8,356	-----	294	1,083	2,378	674	850	897	1,456,440	675,650	386,130	116,765
Baytown township	73	7,451	4,467	-----	193	993	729	194	94	781	845,207	424,557	194,175	58,359
Cottage Grove township	119	21,701	12,943	716	561	838	3,811	1,945	464	709	2,100,235	790,900	385,500	149,358
Denmark township	135	18,192	11,355	878	614	1,868	1,317	893	641	618	1,497,880	550,700	265,300	128,055
Forest Lake township	172	16,195	7,890	19	246	455	4,928	428	363	1,776	1,489,750	744,000	402,675	81,960
Grant township	124	13,738	7,806	10	379	1,258	2,025	1,044	128	1,088	1,232,712	558,540	329,000	101,690
Lakeland township	81	9,132	6,027	96	145	844	1,094	341	244	431	872,448	329,000	100,125	57,200
Lincoln township	31	3,668	1,801	11	199	182	512	285	160	518	785,857	246,039	144,500	20,925
May township	144	29,754	9,745	28	107	2,052	5,371	815	90	2,546	1,415,000	637,750	287,050	151,715
Newport township	44	2,970	1,276	3	232	160	884	138	32	225	477,900	120,075	125,400	32,250
New Scandia township	217	21,954	9,999	15	341	1,285	7,680	101	423	2,110	1,976,200	1,041,000	598,251	173,065
Oakdale township	169	18,873	11,433	171	468	1,770	1,973	1,271	411	1,376	1,818,310	750,395	371,750	178,028
Oneka township	153	20,296	10,395	6	142	1,025	3,118	3,795	391	1,087	1,545,150	599,550	283,100	123,310
Stillwater township	117	12,659	7,538	6	514	1,471	1,364	434	801	1,313	1,173,990	432,100	197,200	93,895
Woodbury township	193	22,624	15,178	1	308	2,592	1,617	1,769	279	1,540	2,376,060	890,300	439,050	225,875
<b>Watonwan County</b>	<b>1,480</b>	<b>262,204</b>	<b>194,953</b>	<b>554</b>	<b>2,735</b>	<b>29,643</b>	<b>4,231</b>	<b>19,938</b>	<b>789</b>	<b>15,363</b>	<b>26,202,788</b>	<b>7,029,398</b>	<b>3,308,500</b>	<b>1,982,765</b>
Adrian township	114	21,867	15,415	80	176	2,319	579	2,038	243	1,017	2,097,130	496,900	234,550	120,855
Austin township	124	22,617	17,659	29	196	1,907	46	2,076	111	1,193	2,523,463	586,300	252,200	198,804
Butterfield township	128	21,470	14,640	19	275	3,814	-----	2,078	35	2,609	1,924,800	489,700	226,200	181,150
Fielden township	112	22,907	17,578	3	11	1,913	47	2,136	15	1,204	2,178,375	630,050	270,900	153,290
Long Lake township	118	21,444	13,204	-----	4,160	412	305	57	1,306	57	2,215,625	504,100	312,000	175,200
Madelia township	136	21,901	15,622	58	40	2,119	1,312	2,312	51	1,437	2,513,020	741,195	342,550	168,101
Nelson township	142	22,715	16,633	69	197	1,709	95	2,712	16	1,224	2,101,995	699,985	288,150	162,024
Odin township	117	21,189	15,511	50	184	2,591	288	829	179	1,537	1,783,950	475,550	218,950	188,100
Riverdale township	124	22,815	18,736	141	132	1,318	444	2,373	34	1,174	2,432,310	678,450	322,900	179,895
Rosedale township	112	23,144	16,781	30	136	1,969	438	3,733	2	944	1,723,250	442,150	210,650	114,600
St. James township	120	22,240	16,580	73	749	3,380	51	721	12	674	2,377,820	742,905	359,850	204,300
South Branch township	133	23,915	17,134	2	639	3,092	319	1,651	34	1,044	2,331,050	680,113	270,700	197,745
<b>Wilkin County</b>	<b>1,198</b>	<b>404,268</b>	<b>297,663</b>	<b>9,865</b>	<b>34,812</b>	<b>39,367</b>	<b>2,881</b>	<b>5,111</b>	<b>691</b>	<b>14,457</b>	<b>16,537,239</b>	<b>4,722,003</b>	<b>2,044,521</b>	<b>1,878,179</b>
Akron township	70	19,622	14,785	163	663	2,504	6	549	74	878	661,504	153,020	70,365	64,280
Andrea township	45	16,530	11,256	160	2,503	1,540	-----	225	2	613	509,245	130,700	52,900	56,320
Atherton township	58	19,405	12,759	899	2,009	2,106	1	-----	-----	631	661,000	185,750	89,900	79,400
Bradford township	47	16,274	12,362	648	977	1,670	52	126	36	403	710,625	253,200	86,000	69,740
Brandrup township	95	33,551	26,211	512	2,420	3,019	98	29	41	2,221	1,156,215	346,950	149,000	180,330
Breckenridge township	58	12,770	9,427	100	984	1,156	231	479	2	391	680,955	212,050	96,400	65,005
Campbell township	84	28,985	21,779	737	3,028	2,389	50	20	23	949	1,244,900	339,500	155,750	142,960
Champion township	61	19,903	15,906	311	518	2,249	32	115	5	767	940,150	285,900	118,811	101,992
Connely township	33	19,591	13,342	1,209	2,601	1,958	84	101	-----	296	1,046,955	257,250	68,975	102,445
Deerborn township	53	17,782	12,095	855	2,025	1,949	58	183	121	496	600,550	159,500	71,525	74,210
Foxhara township	67	20,750	14,769	762	1,892	2,183	125	597	10	412	693,435	188,150	77,455	83,735
McCauleyville township	22	7,228	5,515	90	186	512	597	81	54	183	416,705	118,300	37,800	46,900
Manson township	43	17,934	12,172	291	2,795	2,058	25	40	-----	553	566,700	153,300	73,800	84,950
Meadows township	40	12,565	8,741	498	940	1,446	10	210	-----	720	430,740	78,755	32,275	28,820
Michell township	51	20,582	17,110	15	792	1,910	53	235	5	462	711,700	235,200	111,500	113,500
Nilsen township	27	11,617	8,555	190	1,072	986	-----	-----	214	340,800	57,140	23,730	21,923	
Nordick township	31	21,700	15,912	550	3,136	1,629	45	434	20	574	904,020	282,400	109,075	128,025
Prairie View township	71	19,349	13,912	274	445	1,728	5	981	126	1,878	795,470	244,013	115,000	66,612
Roberts township	56	14,739	12,093	122	655	1,170	289	35	1	405	733,025	271,150	140,200	95,110
Sunnyside township	51	16,003	11,451	228	904	1,877	25	538	60	1,160	733,805	208,250	91,710	63,290
Taehog township	60	18,267	14,623	807	643	1,093	455	08	25	463	1,191,135	313,225	109,300	72,705
Waverton township	60	18,267	14,623	807	643	1,093	455	08	25	463	1,191,135	313,225	109,300	72,705
<b>Winona County</b>	<b>2,168</b>	<b>375,992</b>	<b>262,780</b>	<b>1,910</b>	<b>3,905</b>	<b>34,100</b>	<b>62,075</b>	<b>84,187</b>	<b>20,411</b>	<b>16,534</b>	<b>28,214,145</b>	<b>11,263,472</b>	<b>4,797,510</b>	<b>2,609,484</b>
Dresbach township	46	4,329	1,804	111	247	1,482	787	91	97	335,500	152,012	83,550	22,965	
Etha township	97	20,389	10,363	82	45	1,519	5,122	682	1,188	1,387	1,373,360	449,210	184,590	106,085
Fremont township	115	22,963	13,288	134	70	3,014	2,409	1,687	969					

# AGRICULTURE—MINNESOTA

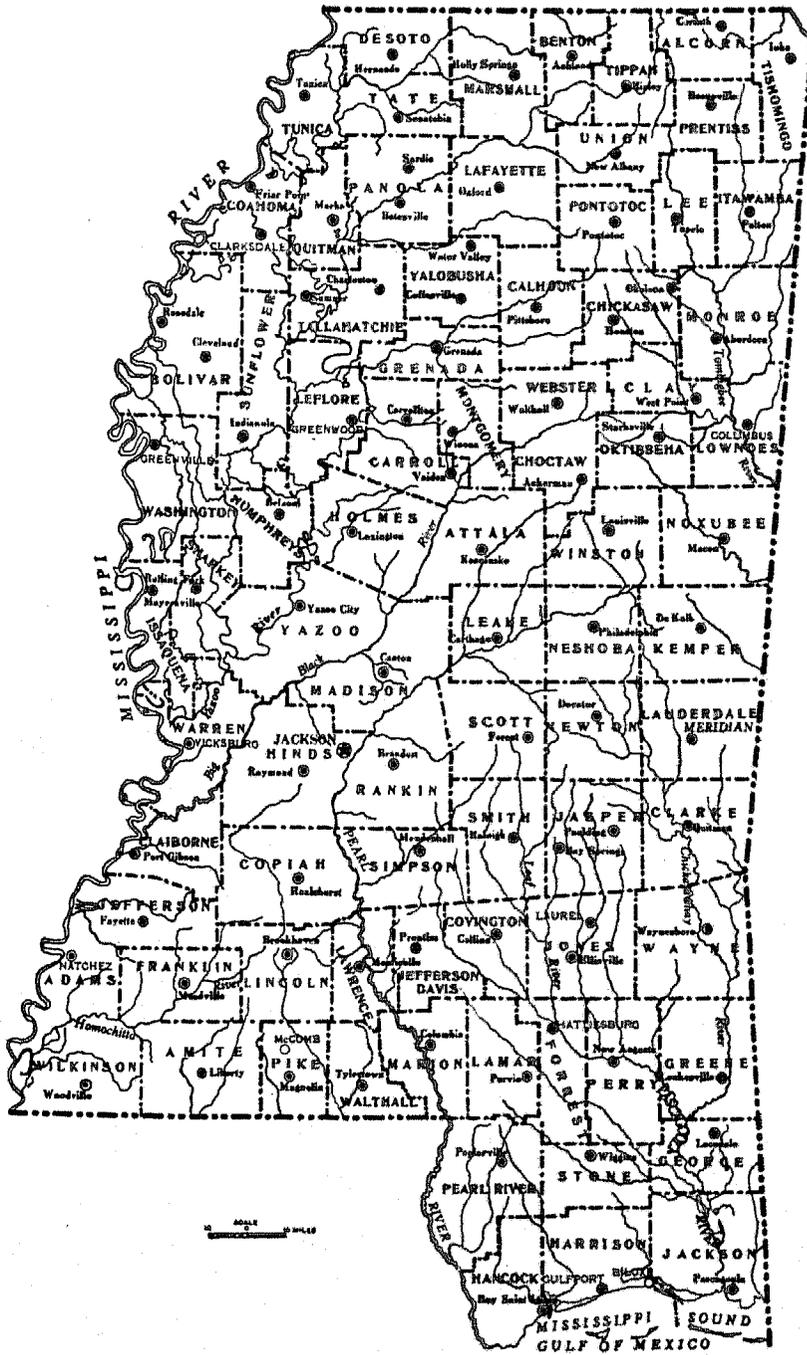
317

NUMBER OF FARMS, FARM ACREAGE, AND SPECIFIED FARM VALUES, BY COUNTIES AND MINOR CIVIL DIVISIONS: 1930—Continued

COUNTY AND MINOR CIVIL DIVISION	Number of farms April 1, 1930	ALL LAND IN FARMS, APRIL 1, 1930, CLASSIFIED ACCORDING TO USE IN 1929								SPECIFIED FARM VALUES, APRIL 1, 1930				
		All land in farms (acres)	Crop land			Pasture land			Wood-land not used for pasture (acres)	All other land in farms (acres)	Farm land and buildings (dollars)	All farm buildings (dollars)	Farmers' dwellings (dollars)	Farm implements and machinery (dollars)
			Crops harvested (acres)	Crop failure (acres)	Idle or fallow (acres)	Plow-able (acres)	Wood-land (acres)	All other (acres)						
<b>Wright County</b> .....	<b>3,745</b>	<b>393,350</b>	<b>222,746</b>	<b>394</b>	<b>1,310</b>	<b>15,478</b>	<b>69,043</b>	<b>53,730</b>	<b>3,719</b>	<b>23,930</b>	<b>39,519,372</b>	<b>14,117,671</b>	<b>6,659,485</b>	<b>2,961,385</b>
Albion township.....	209	20,051	11,273	5	5	98	2,610	5,441	3	616	2,049,200	501,650	230,100	142,050
Buffalo township.....	191	18,047	9,292	9	33	846	5,728	693	496	969	2,036,650	775,950	462,850	187,500
Chatham township.....	91	9,701	5,382	9	57	129	1,017	2,380	35	701	916,000	372,000	160,450	77,480
Clearwater township.....	110	14,200	8,032	88	324	367	4,523	229	7	606	971,100	307,600	158,150	66,808
Cokato township.....	228	20,848	13,815	51	86	1,540	1,154	3,199	212	785	2,436,790	932,800	478,250	200,904
Corinna township.....	146	15,135	8,708	27	8	410	483	4,635	193	611	1,566,560	483,700	251,700	76,300
Frankfort township.....	197	23,736	13,789	70	44	3,237	4,632	435	165	1,364	2,284,126	872,300	369,800	165,893
Franklin township.....	299	27,667	13,735	13	21	336	9,021	654	79	3,806	2,799,840	987,520	466,635	127,475
French Lake township.....	220	20,190	10,065	2	95	848	6,606	373	131	2,070	1,682,045	486,550	213,165	141,749
Maple Lake township.....	162	19,987	9,534	3	39	751	5,484	2,249	482	1,445	1,482,640	582,560	247,450	147,320
Marysville township.....	200	20,726	11,644	9	8	173	1,237	6,272	244	1,139	2,173,695	771,400	352,650	191,240
Middleville township.....	190	20,459	12,820	45	69	1,306	2,083	2,927	35	1,174	2,289,078	738,455	347,310	193,221
Monticello township.....	227	24,487	16,434	2	225	4,635	2,069	1,072	325	765	2,086,370	783,450	396,350	180,960
Osseo township.....	168	17,726	11,472	10	38	1,341	2,152	1,728	112	873	1,641,575	674,500	278,200	131,855
Rockford township.....	190	21,979	11,171	3	299	1,885	6,937	291	1,483	2,149,500	863,800	397,790	206,605	
Silver Creek township.....	201	20,594	10,108	45	157	352	2,595	6,390	257	875	1,812,000	736,350	337,790	131,222
Southside township.....	118	15,261	8,412	2	32	249	5,443	348	299	476	1,241,620	432,750	173,085	85,445
Stockholm township.....	208	20,893	13,398	46	697	2,595	2,799	2,799	94	1,197	2,393,685	854,525	416,050	203,125
Victor township.....	199	20,901	12,765	6	2	207	2,841	3,535	126	1,509	3,135,208	1,151,021	526,160	221,623
Woodland township.....	191	20,683	11,842	7	18	631	4,885	1,634	223	1,443	2,229,150	808,550	326,600	168,450
<b>Yellow Medicine County</b> .....	<b>2,209</b>	<b>475,198</b>	<b>371,431</b>	<b>2,962</b>	<b>4,579</b>	<b>30,018</b>	<b>7,560</b>	<b>27,247</b>	<b>3,533</b>	<b>27,496</b>	<b>38,421,032</b>	<b>9,778,599</b>	<b>4,647,521</b>	<b>3,035,936</b>
Burton township.....	95	22,084	17,493	167	209	1,333	68	1,383	505	626	1,551,500	346,975	161,200	119,770
Echo township.....	114	21,825	17,175	40	8	2,090	52	400	18	2,102	1,727,157	506,850	235,450	157,310
Florida township.....	82	21,099	16,144	52	49	1,351	550	2,002	98	853	1,364,510	326,250	145,550	81,970
Fortler township.....	92	20,851	15,398	135	41	1,160	136	2,629	274	1,078	1,253,180	283,210	123,000	93,330
Friendship township.....	114	22,864	18,975	162	81	1,329	126	297	413	1,481	2,021,290	454,800	221,250	140,047
Hammer township.....	87	20,385	16,267	51	58	960	108	1,598	151	1,202	1,474,290	332,500	162,350	107,830
Hazel Run township.....	91	22,407	15,693	82	147	1,280	143	254	44	1,764	2,102,265	498,600	240,900	122,290
Lisbon township.....	112	23,186	18,164	144	250	1,693	67	312	365	1,201	1,742,498	417,240	223,100	121,165
Minnesota Falls township.....	81	19,001	13,390	136	45	832	718	3,073	79	728	1,699,335	496,900	223,000	152,031
Norman township.....	115	23,660	17,716	15	259	826	350	2,484	10	1,006	1,743,815	661,600	308,800	128,875
Norman township.....	111	23,733	18,852	302	312	1,242	1,086	429	302	1,208	2,081,635	413,900	206,600	156,400
Omro township.....	119	21,401	17,471	266	328	1,021	108	1,067	10	1,112	1,832,415	484,000	223,230	145,425
Oshkosh township.....	112	24,762	19,767	140	179	1,722	142	1,551	142	594	2,411,880	600,375	305,600	208,655
Posen township.....	102	22,923	17,604	111	177	2,559	45	270	68	2,059	1,935,305	501,650	225,875	171,635
Sandnes township.....	111	22,114	17,177	128	175	1,138	919	345	133	2,069	1,603,580	471,850	219,250	143,990
Sioux Agency township.....	124	24,797	17,536	126	1,380	731	1,834	1,711	168	1,319	1,994,920	564,125	293,675	171,705
Stony Run township.....	121	23,487	21,390	188	122	1,329	423	4,255	97	703	2,272,645	658,600	354,600	185,650
Swede Prairie township.....	108	23,167	17,383	402	122	1,831	91	1,009	82	2,237	1,799,450	435,860	193,650	160,015
Tyro township.....	102	22,417	17,802	162	104	1,167	4	684	464	2,090	1,973,205	402,100	164,700	154,600
Wergeland township.....	93	22,228	17,857	13	81	2,282	1	1,236	13	745	1,758,987	381,074	171,471	103,220
Wood Lake township.....	123	23,730	19,217	140	444	2,162	587	238	75	876	2,182,160	497,760	233,230	180,023

# MISSISSIPPI

## COUNTIES, PRINCIPAL CITIES, AND RIVERS



AGRICULTURE—MISSISSIPPI

NUMBER OF FARMS, FARM ACREAGE, AND SPECIFIED FARM VALUES, BY COUNTIES AND MINOR CIVIL DIVISIONS: 1930

COUNTY AND MINOR CIVIL DIVISION	Number of farms April 1, 1930	ALL LAND IN FARMS, APRIL 1, 1930, CLASSIFIED ACCORDING TO USE IN 1929									SPECIFIED FARM VALUES, APRIL 1, 1930				
		All land in farms (acres)	Crop land				Pasture land			Wood-land not used for pasture (acres)	All other land in farms (acres)	Farm land and buildings (dollars)	All farm buildings (dollars)	Farmers' dwellings (dollars)	Farm implements and machinery (dollars)
			Crops harvested (acres)	Crop failure (acres)	Idle or fallow (acres)	Plow-able (acres)	Wood-land (acres)	All other (acres)							
<b>THE STATE</b>	<b>312,663</b>	<b>17,332,195</b>	<b>6,597,112</b>	<b>147,079</b>	<b>710,644</b>	<b>1,485,294</b>	<b>2,853,674</b>	<b>995,159</b>	<b>3,370,635</b>	<b>1,162,598</b>	<b>563,322,065</b>	<b>157,723,846</b>	<b>117,951,305</b>	<b>41,609,042</b>	
<b>Adams County</b>	<b>1,680</b>	<b>190,736</b>	<b>27,509</b>	<b>2,543</b>	<b>4,784</b>	<b>17,576</b>	<b>21,863</b>	<b>9,385</b>	<b>8,123</b>	<b>8,910</b>	<b>3,353,289</b>	<b>1,154,859</b>	<b>809,820</b>	<b>208,677</b>	
Beat 1	403	16,038	6,221	1,359	1,839	2,147	3,334	300	125	713	754,655	233,982	163,102	52,628	
Beat 2	147	11,282	2,479	8	377	1,277	3,722	658	1,064	1,097	220,020	72,440	68,285	15,094	
Beat 3	297	18,186	5,186	25	326	5,429	6,240	265	500	500	412,000	213,735	152,420	26,482	
Beat 4	422	27,238	7,227	1,075	992	1,831	894	3,410	5,899	6,000	857,471	261,542	201,418	54,498	
Beat 5	429	27,934	6,486	76	1,190	6,892	7,673	4,752	265	600	1,109,143	373,160	234,595	59,275	
<b>Alcorn County</b>	<b>3,334</b>	<b>199,312</b>	<b>71,840</b>	<b>755</b>	<b>11,124</b>	<b>29,595</b>	<b>20,051</b>	<b>7,202</b>	<b>40,773</b>	<b>20,932</b>	<b>5,447,480</b>	<b>1,842,237</b>	<b>1,308,690</b>	<b>480,912</b>	
Beat 1	461	22,744	9,679	114	3,780	3,409	1,120	53	3,880	709	948,510	379,250	290,725	72,041	
Beat 2	777	55,261	14,899	202	3,361	1,168	10,270	2,935	19,199	3,227	1,153,542	377,310	255,030	104,468	
Beat 3	704	39,470	15,263	203	2,191	6,212	2,466	714	8,767	3,627	1,103,970	330,947	231,635	106,636	
Beat 4	796	34,590	17,922	135	849	6,065	1,231	2,094	3,516	2,728	1,509,950	566,175	382,980	104,022	
Beat 5	694	47,267	14,037	104	943	3,741	5,604	1,406	11,411	10,611	1,071,508	188,555	136,320	93,365	
<b>Amite County</b>	<b>3,335</b>	<b>262,009</b>	<b>83,636</b>	<b>1,413</b>	<b>7,197</b>	<b>48,423</b>	<b>81,028</b>	<b>11,210</b>	<b>42,598</b>	<b>15,592</b>	<b>4,891,569</b>	<b>2,020,351</b>	<b>1,525,754</b>	<b>509,305</b>	
Beat 1	906	75,895	22,895	654	1,900	14,232	25,502	1,789	4,092	4,811	1,165,552	477,865	377,230	176,236	
Beat 2	598	56,728	13,417	130	1,188	4,854	21,498	5,850	6,168	3,623	856,795	296,835	210,290	40,989	
Beat 3	614	45,180	13,512	74	492	12,116	9,410	1,226	7,596	754	977,707	385,075	278,815	82,765	
Beat 4	812	37,022	19,472	263	1,317	8,536	10,241	974	10,499	5,720	1,040,075	523,821	395,049	105,892	
Beat 5	615	34,294	14,542	292	2,210	6,665	14,377	1,371	14,243	684	845,440	336,755	258,370	103,423	
<b>Attala County</b>	<b>4,342</b>	<b>323,322</b>	<b>78,542</b>	<b>965</b>	<b>16,391</b>	<b>27,750</b>	<b>61,355</b>	<b>22,613</b>	<b>78,603</b>	<b>17,103</b>	<b>5,548,124</b>	<b>1,818,545</b>	<b>1,285,942</b>	<b>561,003</b>	
Beat 1, Kosciusko	1,258	77,119	21,802	546	5,316	15,900	17,484	872	13,399	1,800	2,012,083	730,850	512,435	190,631	
Beat 2, Liberty Chapel	694	57,851	13,827	64	1,396	2,718	15,025	3,495	19,081	2,245	804,864	303,925	218,049	102,510	
Beat 3, Zilpha	618	59,243	12,870	125	1,466	3,367	12,955	11,054	13,332	4,084	688,285	185,053	119,963	63,160	
Beat 4, Newport	1,166	73,175	19,842	140	5,834	3,692	20,858	3,201	12,588	7,020	1,348,907	382,237	288,880	132,696	
Beat 5, Center	616	55,934	10,201	90	2,389	2,073	15,033	3,991	20,203	1,964	691,985	216,480	147,115	71,806	
<b>Benton County</b>	<b>2,110</b>	<b>177,644</b>	<b>45,378</b>	<b>186</b>	<b>4,802</b>	<b>8,382</b>	<b>34,155</b>	<b>19,002</b>	<b>47,547</b>	<b>18,024</b>	<b>2,366,801</b>	<b>741,373</b>	<b>536,205</b>	<b>279,244</b>	
Beat 1	373	37,475	8,629	38	417	1,749	3,343	7,100	12,093	4,106	412,006	135,040	106,125	63,220	
Beat 2	608	40,918	14,336	24	1,562	2,023	5,624	3,537	6,594	7,218	699,225	209,017	144,690	58,497	
Beat 3	529	45,634	10,947	25	1,013	1,947	11,213	4,963	12,812	2,714	583,435	196,878	149,905	82,625	
Beat 4	392	27,941	5,857	19	510	1,455	7,909	612	9,570	2,009	280,700	69,683	51,010	29,182	
Beat 5	298	25,676	5,807	50	1,300	1,208	6,086	2,790	6,478	1,977	390,435	130,755	84,475	45,720	
<b>Bolivar County</b>	<b>15,932</b>	<b>409,675</b>	<b>331,469</b>	<b>3,420</b>	<b>7,575</b>	<b>4,111</b>	<b>6,940</b>	<b>773</b>	<b>39,900</b>	<b>15,487</b>	<b>37,782,372</b>	<b>7,408,801</b>	<b>6,112,585</b>	<b>1,496,205</b>	
Beat 1	1,947	62,426	42,076	1,048	1,677	622	276	125	14,958	1,743	4,617,133	918,780	715,480	195,667	
Beat 2	4,303	114,987	89,122	1,910	4,923	2,224	2,174	164	9,187	5,283	10,649,721	2,217,317	1,895,257	407,064	
Beat 3	3,745	88,285	78,044	193	275	357	1,630	228	4,074	3,431	8,610,902	1,672,200	1,349,745	202,731	
Beat 4	3,433	78,941	70,791	145	248	581	810	72	3,374	2,922	7,965,560	1,486,870	1,210,038	331,397	
Beat 5	2,504	65,937	51,436	124	451	427	2,050	184	8,307	2,058	5,939,056	1,113,544	942,065	309,446	
<b>Calhoun County</b>	<b>3,227</b>	<b>237,196</b>	<b>74,260</b>	<b>1,003</b>	<b>6,716</b>	<b>18,556</b>	<b>46,360</b>	<b>15,874</b>	<b>59,506</b>	<b>14,891</b>	<b>4,653,933</b>	<b>1,582,050</b>	<b>1,167,950</b>	<b>700,789</b>	
Beat 1	482	37,374	11,171	46	665	2,130	8,114	1,783	11,858	1,627	792,964	271,885	189,905	99,912	
Beat 2	625	34,719	14,246	258	2,360	4,635	10,575	4,736	14,374	3,335	814,721	262,385	179,482	120,796	
Beat 3	580	49,843	12,632	172	2,141	4,040	9,014	1,527	18,380	1,937	713,968	190,720	143,025	84,800	
Beat 4	877	32,195	18,830	280	710	5,973	8,835	2,561	11,091	3,900	1,275,995	462,780	374,163	249,946	
Beat 5	700	43,655	17,381	238	834	1,778	9,842	5,287	8,603	4,092	1,050,285	404,280	281,375	146,435	
<b>Carrall County</b>	<b>4,373</b>	<b>292,323</b>	<b>85,867</b>	<b>639</b>	<b>10,305</b>	<b>18,936</b>	<b>26,009</b>	<b>52,511</b>	<b>49,243</b>	<b>41,013</b>	<b>4,700,907</b>	<b>1,282,149</b>	<b>936,054</b>	<b>461,903</b>	
Beat 1	441	33,303	8,308	90	718	881	1,105	10,856	5,055	6,289	314,926	106,110	86,555	40,923	
Beat 2	794	45,530	14,509	94	3,388	3,660	3,729	5,907	10,452	7,791	1,014,038	197,150	150,660	101,090	
Beat 3	1,046	62,542	23,300	202	1,399	3,299	6,505	6,396	12,169	9,272	1,162,664	260,805	211,725	107,999	
Beat 4	1,095	71,012	19,859	215	3,447	3,460	9,083	10,395	13,248	11,305	1,021,232	309,440	220,340	95,057	
Beat 5	1,000	67,436	19,891	38	2,353	5,636	5,586	10,257	8,319	6,366	1,188,047	408,644	266,774	116,534	
<b>Chickasaw County</b>	<b>3,265</b>	<b>306,469</b>	<b>79,339</b>	<b>1,063</b>	<b>8,961</b>	<b>39,300</b>	<b>35,194</b>	<b>30,623</b>	<b>18,952</b>	<b>16,408</b>	<b>4,427,767</b>	<b>1,433,863</b>	<b>1,012,660</b>	<b>499,474</b>	
Beat 1	650	43,446	14,245	136	1,036	6,161	13,836	1,639	4,541	1,852	807,220	255,610	201,010	98,239	
Beat 2	633	43,637	14,665	146	1,372	3,420	4,292	8,912	4,687	6,292	725,705	245,275	182,765	68,785	
Beat 3	726	40,834	21,687	26	1,062	9,874	3,639	1,177	5,022	2,327	1,364,905	365,228	255,085	158,017	
Beat 4	673	36,196	15,532	251	924	3,214	4,954	4,310	2,918	3,903	899,200	330,960	215,775	100,242	
Beat 5	583	44,426	13,810	404	4,157	6,631	8,472	4,584	4,304	2,064	630,737	236,700	158,025	74,191	
<b>Choctaw County</b>	<b>2,204</b>	<b>195,834</b>	<b>41,616</b>	<b>493</b>	<b>8,766</b>	<b>18,058</b>	<b>34,666</b>	<b>10,323</b>	<b>69,338</b>	<b>12,666</b>	<b>2,273,541</b>	<b>894,886</b>	<b>678,684</b>	<b>270,166</b>	
Beat 1	551	48,354	10,138	51	1,181	3,207	10,204	2,144	19,246	2,213	456,232	160,546	118,226	58,713	
Beat 2	417	41,554	7,611	23	986	1,398	7,285	3,080	10,034	5,117	457,985	161,835	120,975	37,230	
Beat 3	377	36,009	7,255	136	3,373	5,765	5,525	8,099	12,589	540	343,610	161,355	129,615	42,905	
Beat 4	506	35,280	10,636	60	704	4,399	6,814	1,481	10,806	1,013	607,484	233,350	178,283	95,621	
Beat 5	359	34,636	6,386	133	2,547	3,287	4,838	2,809	10,663	3,783	408,230	177,780	131,585	35,499	

# AGRICULTURE—MISSISSIPPI

321

NUMBER OF FARMS, FARM ACREAGE, AND SPECIFIED FARM VALUES, BY COUNTIES AND MINOR CIVIL DIVISIONS: 1930—Continued

COUNTY AND MINOR CIVIL DIVISION	Number of farms April 1, 1930	ALL LAND IN FARMS, APRIL 1, 1930, CLASSIFIED ACCORDING TO USE IN 1929									SPECIFIED FARM VALUES, APRIL 1, 1930			
		All land in farms (acres)	Crop land			Pasture land			Wood-land not used for pasture (acres)	All other land in farms (acres)	Farm land and buildings (dollars)	All farm buildings (dollars)	Farmers' dwellings (dollars)	Farm implements and machinery (dollars)
			Crops harvested (acres)	Crop failure (acres)	Idle or fallow (acres)	Plow-able (acres)	Wood-land (acres)	All other (acres)						
<b>Claiborne County</b> .....	2,053	193,642	41,301	1,343	7,810	21,549	55,220	15,806	38,356	12,757	3,117,191	1,076,730	823,445	334,077
Beat 1.....	546	44,886	10,451	106	2,408	5,611	7,906	1,542	12,700	4,102	889,445	348,760	283,945	94,155
Beat 2.....	267	18,577	4,271	958	645	2,768	4,263	1,215	2,561	896	334,365	99,200	70,200	19,815
Beat 3.....	326	47,261	6,652	41	914	1,439	17,657	2,888	14,565	3,085	475,677	158,215	110,325	53,495
Beat 4.....	490	45,681	10,038	38	2,181	6,027	16,398	2,343	5,622	2,934	808,973	237,955	188,175	55,487
Beat 5.....	424	37,337	9,859	140	1,692	4,684	8,906	7,318	2,908	1,740	608,731	232,600	170,800	111,625
<b>Clarke County</b> .....	2,252	191,892	46,036	1,431	12,256	21,064	36,335	11,984	48,289	14,485	3,280,471	1,367,421	1,018,232	236,779
Beat 1, Quitman.....	576	47,257	14,380	108	1,419	4,351	7,513	1,399	10,562	7,525	898,781	387,130	273,670	56,125
Beat 2, Shubuta.....	485	47,404	10,917	1,034	3,568	7,979	12,415	2,049	5,635	3,906	855,850	302,575	211,315	67,599
Beat 3, Enterprise.....	436	37,955	6,975	157	4,195	4,315	8,354	3,795	8,577	1,587	580,661	240,576	209,051	18,135
Beat 4, Energy.....	345	29,100	6,668	-----	1,178	1,914	2,557	1,727	13,374	682	474,765	220,270	166,885	57,300
Beat 5, Maxville.....	410	30,176	7,096	132	1,898	2,505	4,496	3,014	10,140	895	450,414	206,870	153,261	37,620
<b>Clay County</b> .....	2,920	176,176	66,295	549	8,145	45,093	30,007	5,960	14,733	5,368	4,718,422	1,417,526	978,534	388,940
Beat 1.....	518	22,581	13,951	176	1,173	4,605	660	125	1,148	713	812,788	145,965	83,175	28,010
Beat 2.....	539	26,450	11,308	114	672	7,577	3,882	1,331	1,218	348	1,229,044	419,645	287,334	128,019
Beat 3.....	656	40,351	15,449	145	2,049	10,569	3,305	3,333	3,515	1,966	1,133,550	370,180	238,493	109,705
Beat 4.....	614	43,614	12,523	114	3,496	11,595	11,005	837	2,995	1,049	714,562	250,390	193,870	76,185
Beat 5.....	593	43,183	13,064	-----	755	10,747	11,125	364	5,856	1,272	828,538	231,346	175,662	47,321
<b>Coahoma County</b> .....	9,319	255,733	211,683	1,770	1,143	2,892	7,875	1,896	22,958	5,516	26,791,983	5,677,904	4,269,646	1,143,284
Beat 1.....	851	22,497	17,529	399	249	139	550	128	3,120	383	1,980,115	445,830	278,040	53,560
Beat 2.....	1,460	36,826	30,782	516	106	346	1,372	104	2,389	1,211	4,065,202	899,505	585,595	202,986
Beat 3.....	1,569	42,523	37,126	62	44	808	1,054	235	2,448	746	3,848,395	868,115	623,200	153,633
Beat 4.....	8,929	118,883	93,213	577	323	1,452	4,830	1,221	10,409	1,858	13,140,000	2,651,478	2,034,340	619,070
Beat 5.....	1,510	40,004	33,033	216	421	147	69	208	4,592	1,318	3,757,671	842,976	668,381	115,085
<b>Copiah County</b> .....	4,908	326,945	71,834	764	20,508	47,221	66,225	26,393	52,797	21,293	7,566,797	2,843,139	2,196,364	747,394
Beat 1.....	1,064	57,187	12,055	222	3,623	9,843	17,328	2,296	10,237	2,081	1,591,455	620,460	501,814	135,676
Beat 2.....	732	67,674	11,109	40	3,649	7,612	22,896	5,664	6,167	547	1,061,620	414,825	310,705	127,908
Beat 3.....	579	72,913	12,614	148	2,768	10,428	17,489	3,071	15,649	7,836	1,307,462	469,430	365,855	76,400
Beat 4.....	823	70,159	15,349	79	4,501	9,562	18,776	9,299	9,883	2,410	1,060,164	362,530	281,610	116,562
Beat 5.....	1,710	69,112	20,807	275	5,767	10,276	9,726	3,061	10,871	5,329	2,541,856	975,864	736,480	290,868
<b>Covington County</b> .....	2,533	180,137	61,189	654	4,805	5,109	43,294	4,699	55,025	5,352	4,199,133	1,301,195	984,690	300,608
Beat 1, Seminary.....	441	34,696	11,135	49	575	825	10,679	2,045	8,168	1,221	804,380	254,995	182,775	50,430
Beat 2, Richmond.....	427	31,973	10,106	49	1,269	445	7,061	895	11,389	819	704,656	182,395	141,472	52,629
Beat 3, Collins.....	446	31,066	10,618	381	1,064	1,467	9,764	143	6,305	1,334	810,078	278,225	217,295	49,477
Beat 4, Mount Olive.....	568	34,633	13,072	106	1,273	1,485	5,267	551	12,027	852	765,934	238,310	185,888	45,626
Beat 5, Oakohay.....	651	47,789	16,268	70	684	887	10,523	1,065	17,136	1,136	1,114,705	347,200	257,790	102,446
<b>De Soto County</b> .....	5,437	246,980	118,939	1,760	12,718	39,633	19,547	16,904	18,712	21,747	10,431,415	2,881,837	2,180,173	770,182
Beat 1.....	1,239	60,799	27,357	382	2,778	12,508	5,727	3,921	4,410	3,716	2,087,199	608,695	460,893	131,404
Beat 2.....	985	46,617	22,767	126	490	13,119	1,315	838	2,046	5,910	2,438,154	615,447	437,905	145,279
Beat 3.....	1,226	35,761	28,840	266	378	2,768	17,499	591	590	1,302	2,518,012	628,430	492,430	223,385
Beat 4.....	831	38,813	17,974	340	2,832	3,663	3,195	3,216	2,645	4,948	1,224,730	366,355	265,575	107,350
Beat 5.....	1,156	64,970	22,001	646	6,234	8,707	7,152	7,338	7,021	5,871	2,163,320	672,990	463,270	162,744
<b>Forrest County</b> .....	1,026	86,967	20,355	215	4,934	2,442	27,371	2,508	25,717	3,425	2,876,109	955,716	627,567	177,079
Beat 1.....	20	2,093	376	-----	239	176	379	50	697	176	157,965	52,075	28,150	12,370
Beat 2.....	413	29,399	7,461	84	2,077	701	10,904	817	6,545	810	1,242,165	407,160	293,337	72,384
Beat 3.....	243	19,247	5,012	64	401	835	7,331	1,263	3,388	733	730,270	296,198	174,980	53,635
Beat 4.....	198	18,211	4,018	61	1,478	410	6,269	361	5,124	440	398,309	110,095	70,200	26,792
Beat 5.....	152	18,017	3,488	6	739	320	2,258	17	9,943	1,226	347,350	90,250	60,600	11,988
<b>Franklin County</b> .....	1,659	183,698	32,145	341	5,690	20,179	40,543	6,101	53,999	4,607	2,088,944	672,137	502,675	236,716
Beat 1.....	318	28,154	4,690	47	3,103	2,314	5,015	305	12,171	609	410,835	140,270	107,960	38,715
Beat 2.....	298	20,217	4,665	6	453	5,168	7,123	697	7,465	640	317,885	111,775	88,905	36,024
Beat 3.....	327	32,154	6,366	77	198	4,294	9,877	1,566	8,294	1,482	368,354	108,392	77,345	58,616
Beat 4.....	409	39,406	6,302	187	1,238	5,320	11,597	2,936	11,263	233	385,565	108,090	82,160	36,310
Beat 5.....	387	37,607	9,922	24	698	3,083	6,931	597	14,769	1,643	575,605	208,610	146,565	67,051
<b>George County</b> .....	893	64,722	20,767	304	1,740	1,076	7,500	887	30,090	2,365	2,131,417	608,780	431,890	128,308
Beat 1.....	252	16,258	7,441	40	314	290	2,173	10	5,283	596	761,770	186,850	133,385	33,517
Beat 2.....	234	18,089	6,114	77	508	195	3,359	47	7,341	448	374,687	143,730	105,600	36,752
Beat 3.....	126	10,978	2,972	51	395	90	9,111	21	6,122	410	285,600	81,100	60,575	19,716
Beat 4.....	165	10,164	2,853	59	91	429	227	250	5,620	635	316,100	113,400	79,185	23,020
Beat 5.....	116	9,238	1,377	77	432	60	890	559	5,624	279	193,250	83,700	52,645	15,303
<b>Greene County</b> .....	955	103,264	18,559	215	1,548	1,261	14,875	2,251	61,130	3,427	1,603,366	694,083	493,183	149,189
Beat 1, Leakesville.....	150	18,917	3,020	10	67	571	2,327	375	12,225	332	444,790	175,790	130,640	20,979
Beat 2, State Line.....	197	26,763	3,448	67	317	34	4,815	586	16,958	598	338,115	121,460	82,985	19,857
Beat 3, Flavel.....	203	18,473	4,105	120	391	211	4,827	448	7,620	751	290,994	116,943	78,533	23,868
Beat 4, Vernal.....	206	14,010	4,704	7	285	332	6,644	700	6,479	839	410,689	127,060	80,105	41,995
Beat 5, Washington.....	199	25,091	3,282	11	496	113	2,262	172	17,838	917	318,950	152,830	120,920	36,490

AGRICULTURE—MISSISSIPPI

NUMBER OF FARMS, FARM ACREAGE, AND SPECIFIED FARM VALUES, BY COUNTIES AND MINOR CIVIL DIVISIONS: 1930—Continued

COUNTY AND MINOR CIVIL DIVISION	Number of farms April 1, 1930	ALL LAND IN FARMS, APRIL 1, 1930, CLASSIFIED ACCORDING TO USE IN 1929									SPECIFIED FARM VALUES, APRIL 1, 1930				
		All land in farms (acres)	Crop land				Pasture land			Wood-land not used for pasture (acres)	All other land in farms (acres)	Farm land and buildings (dollars)	All farm buildings (dollars)	Farmers' dwellings (dollars)	Farm implements and machinery (dollars)
			Crops harvested (acres)	Crop failure (acres)	Idle or fallow (acres)	Plow-able (acres)	Wood-land (acres)	All other (acres)							
<b>Grenada County</b>	2,301	163,711	54,940	791	5,109	11,106	36,190	15,848	20,969	16,455	2,952,687	987,151	879,092	236,194	
Beat 1	571	42,888	12,672	93	1,139	4,392	10,168	1,827	6,973	5,624	817,044	293,830	191,100	62,183	
Beat 2	546	45,228	13,527	203	2,367	1,145	12,806	7,881	5,456	6,231	621,042	220,505	163,072	53,787	
Beat 3	324	25,863	7,042	151	2,000	2,154	3,316	949	3,606	6,585	521,605	124,035	98,735	38,420	
Beat 4	398	23,122	9,286	7	254	2,434	5,291	2,581	2,015	1,254	449,096	166,871	114,480	46,830	
Beat 5	492	26,670	11,703	337	2,349	981	4,609	2,610	2,919	1,162	543,900	161,910	111,705	34,994	
<b>Hancock County</b>	593	45,743	6,611	185	1,377	1,712	5,683	11,670	15,256	3,829	1,826,305	530,685	417,145	100,289	
Beat 1	70	10,439	538	10	195	163	917	3,143	3,501	1,972	283,405	114,445	95,610	9,810	
Beat 2	62	5,623	1,039	16	70	296	407	93	3,531	261	168,500	42,625	30,550	13,250	
Beat 3	156	11,249	1,907	42	290	440	1,084	464	6,421	701	288,500	101,225	73,540	32,348	
Beat 4	183	15,524	1,982	81	689	588	2,319	7,383	1,701	781	398,905	81,290	60,390	32,431	
Beat 5, Bay St. Louis	92	2,908	645	46	133	215	966	587	102	114	688,895	191,100	167,055	12,450	
<b>Harrison County</b>	782	66,879	19,333	324	2,906	2,786	17,633	5,764	19,697	5,136	3,877,022	1,233,706	825,274	287,172	
Beat 1, Biloxi	129	8,767	1,316	46	327	373	3,663	616	2,163	263	736,340	221,090	148,115	44,178	
Beat 2, Mississippi City	211	9,580	2,592	113	379	795	1,756	496	2,631	910	1,029,562	541,291	342,660	89,259	
Beat 3, Pass Christian	56	4,052	781	4	46	184	1,425	359	175	1,078	472,050	167,600	106,700	26,395	
Beat 4	243	17,616	3,666	116	896	1,200	3,417	3,441	3,994	886	877,148	201,005	147,519	104,944	
Beat 5	149	16,664	1,978	45	358	236	7,372	942	3,734	1,999	361,930	112,720	76,980	22,396	
<b>Hinds County</b>	6,806	336,632	137,226	1,915	23,993	47,272	35,185	34,985	26,908	28,973	13,709,822	4,035,378	3,030,873	749,136	
Beat 1	1,214	47,413	23,449	355	1,828	6,951	4,948	2,829	3,906	3,148	2,795,114	716,570	516,785	105,699	
Beat 2	2,615	85,671	43,556	529	5,793	7,645	6,403	5,939	6,355	2,763,612	945,880	730,620	195,818		
Beat 3	1,856	55,926	26,523	135	6,694	11,649	8,984	13,818	7,739	10,384	2,166,010	820,813	617,120	174,493	
Beat 4	1,034	53,796	25,973	129	3,507	12,710	5,279	1,165	2,709	2,317	3,443,167	840,775	645,360	115,102	
Beat 5	990	63,836	17,825	770	6,195	8,417	9,871	9,690	6,610	4,769	2,551,419	702,335	520,978	158,024	
<b>Holmes County</b>	6,694	318,394	138,270	1,166	14,593	25,884	29,550	25,726	47,399	35,046	9,660,373	2,749,155	2,007,240	788,665	
Beat 1	1,622	94,370	35,057	96	5,040	9,361	7,979	12,028	11,245	13,564	2,182,918	792,963	547,866	244,567	
Beat 2	1,135	76,736	23,726	142	2,160	5,717	9,090	9,325	8,336	11,070	1,348,435	494,235	351,825	126,870	
Beat 3	1,307	65,659	27,869	301	4,159	8,183	7,066	3,579	9,834	4,107	1,253,276	400,205	329,935	111,045	
Beat 4	855	36,369	16,024	9	1,564	1,859	1,713	93	11,323	3,784	1,319,874	300,550	237,415	91,768	
Beat 5	1,885	51,840	35,068	618	1,630	5,994	4,712	101	6,661	1,921	3,555,870	755,382	540,199	213,415	
<b>Humphreys County</b>	5,999	132,323	106,269	3,081	3,366	782	2,671	603	14,740	2,325	11,280,130	2,174,744	1,948,940	610,297	
Beat 1	1,801	41,030	29,842	887	789	375	649	157	7,150	1,181	3,971,528	693,620	601,815	245,306	
Beat 2	1,236	25,239	22,915	20	261	77	370	7	1,485	104	2,135,610	508,540	440,680	169,398	
Beat 3	1,064	23,427	21,437	349	290	27	565	119	358	342	1,633,628	406,200	377,743	88,964	
Beat 4	608	19,043	12,811	182	751	290	265	182	4,494	438	1,194,774	219,084	202,567	29,742	
Beat 5	980	24,689	19,555	1,643	335	73	832	138	1,253	260	2,344,590	347,000	326,135	76,817	
<b>Issaquena County</b>	1,361	79,655	31,411	14,273	13,554	2,214	1,984	2,494	17,494	5,401	3,370,373	885,575	649,120	347,141	
Beat 1	195	6,778	219	4,791	170	30	51	-----	1,417	100	434,095	136,950	103,050	69,924	
Beat 2	206	5,473	883	3,705	316	63	15	-----	387	104	374,905	132,125	103,050	46,014	
Beat 3	151	11,022	2,216	3,822	1,335	99	25	-----	2,842	801	559,450	96,575	63,060	41,849	
Beat 4	240	27,276	5,982	1,478	4,789	1,228	825	790	8,171	4,033	692,800	169,275	107,970	37,518	
Beat 5	569	28,506	12,111	437	7,067	658	994	1,769	4,607	863	1,329,723	353,350	272,000	151,236	
<b>Itawamba County</b>	3,456	244,485	67,182	311	8,324	14,164	40,227	10,742	84,263	10,272	4,419,999	1,234,480	847,897	482,789	
Beat 1	685	56,858	12,186	55	2,427	1,103	10,062	331	27,199	3,545	669,555	209,550	140,120	75,755	
Beat 2	993	49,014	20,495	72	1,411	5,372	6,687	3,694	7,050	4,333	1,264,425	336,780	240,005	139,026	
Beat 3	676	43,484	13,652	82	1,208	2,019	9,199	2,402	10,227	5,275	935,640	215,190	147,725	106,493	
Beat 4	559	44,680	8,909	10	2,161	2,202	5,206	668	23,562	1,872	637,879	186,805	128,292	81,499	
Beat 5	555	59,469	12,540	92	1,107	3,468	9,043	3,747	16,225	4,247	912,200	286,155	191,755	79,953	
<b>Jackson County</b>	563	58,075	11,611	414	1,519	1,899	10,001	930	28,479	3,262	2,503,797	591,245	414,724	158,999	
Beat 1	145	14,887	2,891	10	510	186	1,993	147	8,253	897	521,777	102,650	76,350	28,280	
Beat 2	76	5,900	1,691	74	318	22	231	18	2,384	1,252	298,885	83,910	65,015	19,426	
Beat 3	49	2,611	734	26	9	98	543	-----	373	228	287,400	64,250	39,000	10,240	
Beat 4, Southwest	87	9,952	2,733	62	161	1,046	2,375	83	3,057	435	687,200	161,100	108,125	38,973	
Beat 5	215	25,325	3,652	242	521	507	4,859	682	14,412	450	738,535	179,335	133,234	51,010	
<b>Jasper County</b>	3,048	268,551	65,896	396	10,850	18,831	75,888	14,016	57,823	8,881	4,238,084	1,582,257	1,241,605	395,988	
Beat 1, Center	444	44,890	9,655	94	1,448	1,797	14,367	1,926	12,976	2,627	555,960	198,555	155,550	59,872	
Beat 2, Northeast	514	39,435	11,228	17	1,078	2,984	15,757	1,813	5,710	842	706,575	265,275	218,830	51,132	
Beat 3, Northwest	292	30,813	5,743	157	1,681	3,524	12,017	372	5,688	1,631	492,990	168,345	129,050	31,624	
Beat 4, Southwest	1,040	79,804	21,804	290	3,018	8,141	13,693	1,767	20,122	2,059	1,613,809	604,795	479,945	115,614	
Beat 5, Southeast	792	67,669	17,166	38	3,625	3,385	20,214	8,138	13,321	1,722	863,730	345,287	258,230	67,846	
<b>Jefferson County</b>	2,811	211,994	47,399	2,992	7,890	26,720	53,061	16,155	26,498	21,065	3,707,813	1,281,586	907,482	336,679	
Beat 1	421	48,672	6,741	317	3,394	15,418	12,961	2,873	4,582	2,066	522,765	173,475	136,765	32,907	
Beat 2	635	56,725	12,524	165	1,249	12,531	13,717	5,534	7,394	3,611	1,027,618	378,548	254,405	128,934	
Beat 3	761	34,912	13,484	30	1,194	4,162	9,483	2,781	2,427	1,351	847,319	277,145	208,622	63,021	
Beat 4	390	29,373	6,990	698	633	2,056	7,388	2,906	4,428	4,704	578,324	195,340	148,520	49,651	
Beat 5	471	41,762	8,051	1,592	1,360	2,553	9,502	2,059	7,362	9,253	731,792	197,078	158,850	62,172	

# AGRICULTURE—MISSISSIPPI

323

NUMBER OF FARMS, FARM ACREAGE, AND SPECIFIED FARM VALUES, BY COUNTIES AND MINOR CIVIL DIVISIONS: 1930—Continued

COUNTY AND MINOR CIVIL DIVISION	Number of farms April 1, 1930	ALL LAND IN FARMS, APRIL 1, 1930, CLASSIFIED ACCORDING TO USE IN 1929									SPECIFIED FARM VALUES, APRIL 1, 1930			
		All land in farms (acres)	Crop land			Pasture land			Wood-land not used for pasture (acres)	All other land in farms (acres)	Farm land and buildings (dollars)	All farm buildings (dollars)	Farmers' dwellings (dollars)	Farm implements and machinery (dollars)
			Crops harvested (acres)	Crop fallow (acres)	Idle or fallow (acres)	Plow-able (acres)	Wood-land (acres)	All other (acres)						
<b>Jefferson Davis County</b> .....	<b>2,913</b>	<b>176,215</b>	<b>70,983</b>	<b>377</b>	<b>6,935</b>	<b>8,302</b>	<b>24,090</b>	<b>6,368</b>	<b>47,635</b>	<b>11,625</b>	<b>4,419,460</b>	<b>1,298,855</b>	<b>959,895</b>	<b>297,361</b>
Beat 1.....	746	46,934	18,618	66	1,847	2,244	6,333	1,366	14,173	2,287	1,322,080	435,295	295,420	63,674
Beat 2.....	356	24,359	8,255	126	1,836	826	2,881	158	9,283	1,014	438,618	194,835	79,290	24,978
Beat 3.....	653	37,300	16,627	6	1,259	1,012	8,052	309	4,479	5,556	978,639	305,880	227,015	56,775
Beat 4.....	483	30,687	11,907	95	930	811	2,244	3,873	9,040	1,787	791,970	218,960	168,690	52,605
Beat 5.....	675	36,935	15,576	84	1,063	3,309	4,580	662	10,680	981	888,153	243,975	186,480	79,329
<b>Jones County</b> .....	<b>3,471</b>	<b>247,236</b>	<b>71,575</b>	<b>819</b>	<b>8,030</b>	<b>9,143</b>	<b>74,545</b>	<b>5,806</b>	<b>65,371</b>	<b>11,947</b>	<b>7,061,322</b>	<b>2,386,798</b>	<b>1,783,379</b>	<b>635,578</b>
Beat 1, Ellisville.....	332	26,045	6,385	414	1,682	2,388	8,878	518	5,074	706	879,260	273,935	208,050	76,037
Beat 2, Laurel.....	1,327	75,415	28,199	147	2,369	3,486	18,735	1,842	14,358	6,279	2,655,921	894,415	668,631	230,563
Beat 3, Erala.....	838	55,372	15,543	55	1,329	1,666	17,448	80	17,135	2,118	1,366,365	498,020	377,648	136,524
Beat 4, Southeast.....	249	36,007	6,050	148	936	875	16,187	1,416	9,700	695	555,001	164,430	113,655	39,381
Beat 5, Southwest.....	726	54,397	15,398	55	1,714	728	13,299	1,950	19,104	2,149	1,624,775	555,998	415,375	122,933
<b>Kemper County</b> .....	<b>3,982</b>	<b>257,799</b>	<b>87,252</b>	<b>1,402</b>	<b>12,200</b>	<b>25,271</b>	<b>59,363</b>	<b>26,573</b>	<b>51,308</b>	<b>14,480</b>	<b>4,373,656</b>	<b>1,535,295</b>	<b>1,116,621</b>	<b>373,176</b>
Beat 1, Scooba.....	933	41,850	19,171	460	2,782	7,394	2,094	1,655	6,636	2,258	878,725	402,625	316,811	58,971
Beat 2, Oak Grove.....	527	33,080	11,383	21	771	1,586	4,067	7,760	5,793	1,699	536,149	178,890	128,925	29,729
Beat 3, Moscow.....	873	68,204	18,785	661	3,763	8,563	11,145	5,173	15,073	5,036	1,239,810	413,890	284,970	122,264
Beat 4, Kellis Store.....	987	67,448	22,362	77	3,713	2,290	14,692	1,104	20,561	2,649	1,049,514	320,940	234,040	130,371
Beat 5, De Kalb.....	642	47,217	15,551	183	1,166	5,438	7,365	11,481	3,245	2,788	669,458	218,950	151,875	31,811
<b>Lafayette County</b> .....	<b>3,515</b>	<b>297,275</b>	<b>81,561</b>	<b>488</b>	<b>12,002</b>	<b>25,815</b>	<b>41,553</b>	<b>31,822</b>	<b>61,876</b>	<b>43,068</b>	<b>4,556,576</b>	<b>1,422,052</b>	<b>993,992</b>	<b>566,103</b>
Beat 1.....	667	58,808	14,728	100	1,953	3,048	8,893	7,474	9,691	12,891	865,791	288,725	192,475	69,744
Beat 2.....	362	34,761	9,134	29	3,350	2,122	4,831	3,681	9,395	2,869	512,033	168,762	66,027	65,089
Beat 3.....	1,007	78,780	24,261	33	2,469	11,714	10,426	7,078	9,223	12,578	1,622,829	520,740	362,436	158,562
Beat 4.....	693	60,308	16,169	261	3,125	3,143	6,928	11,242	15,556	4,784	953,827	260,035	194,040	127,665
Beat 5.....	786	64,618	17,209	45	1,075	5,788	10,475	2,307	17,711	9,948	873,045	243,769	179,015	128,019
<b>Lamar County</b> .....	<b>1,231</b>	<b>98,571</b>	<b>29,273</b>	<b>353</b>	<b>3,109</b>	<b>3,561</b>	<b>23,547</b>	<b>2,576</b>	<b>33,490</b>	<b>2,752</b>	<b>2,611,247</b>	<b>837,000</b>	<b>589,195</b>	<b>171,814</b>
Beat 1.....	316	25,762	8,273	68	437	755	7,291	299	7,786	653	699,725	252,945	197,200	40,180
Beat 2.....	173	20,355	4,362	132	407	1,163	5,576	715	7,480	520	584,865	138,135	88,335	30,370
Beat 3.....	122	9,387	2,494	25	238	917	150	5,246	317	197,787	58,635	26,280	12,240	
Beat 4.....	244	18,057	4,686	98	1,029	503	3,150	505	7,755	331	492,210	108,585	84,065	33,579
Beat 5.....	376	25,010	9,468	30	998	1,140	6,613	907	5,133	731	636,660	258,700	182,715	55,445
<b>Lauderdale County</b> .....	<b>3,239</b>	<b>247,409</b>	<b>65,947</b>	<b>907</b>	<b>12,262</b>	<b>11,616</b>	<b>72,418</b>	<b>18,776</b>	<b>51,330</b>	<b>14,163</b>	<b>6,732,785</b>	<b>2,780,187</b>	<b>2,069,903</b>	<b>518,363</b>
Beat 1.....	830	49,699	14,805	308	2,987	3,701	16,478	2,285	4,564	4,571	2,572,045	1,156,625	829,755	206,787
Beat 2.....	552	44,166	14,130	228	2,331	2,637	6,723	4,090	9,445	4,582	845,054	286,441	201,440	40,133
Beat 3.....	731	50,215	14,502	105	1,771	2,969	16,826	6,071	11,420	2,431	1,363,395	610,881	470,643	133,010
Beat 4.....	397	41,837	8,010	56	2,089	1,538	13,362	1,028	15,722	680	860,625	305,455	231,830	56,422
Beat 5.....	729	55,492	14,440	150	3,074	1,429	19,029	5,292	10,179	1,899	1,060,676	430,785	336,255	78,007
<b>Lawrence County</b> .....	<b>2,239</b>	<b>165,209</b>	<b>51,072</b>	<b>397</b>	<b>7,440</b>	<b>6,931</b>	<b>38,788</b>	<b>3,320</b>	<b>47,385</b>	<b>6,928</b>	<b>3,264,686</b>	<b>1,063,880</b>	<b>774,444</b>	<b>259,228</b>
Beat 1.....	353	33,523	8,954	121	1,130	1,797	10,189	238	10,233	861	506,018	172,008	134,866	44,759
Beat 2.....	352	24,958	7,137	66	1,319	1,557	4,358	292	9,309	929	524,530	168,440	139,645	41,632
Beat 3.....	515	43,281	11,790	103	1,371	2,287	9,896	1,197	14,449	2,683	851,659	285,090	195,069	64,800
Beat 4.....	527	28,006	7,363	70	925	1,480	7,489	351	6,050	1,262	792,974	203,167	141,590	74,606
Beat 5.....	462	35,441	12,828	26	2,665	2,810	7,306	1,292	7,344	1,170	639,505	225,215	160,275	33,432
<b>Leake County</b> .....	<b>4,240</b>	<b>228,973</b>	<b>75,222</b>	<b>434</b>	<b>11,330</b>	<b>16,748</b>	<b>33,991</b>	<b>19,938</b>	<b>46,769</b>	<b>19,486</b>	<b>5,884,128</b>	<b>1,894,515</b>	<b>1,353,248</b>	<b>673,189</b>
Beat 1, Edinburg.....	927	50,505	14,609	40	2,101	1,913	8,957	11,622	7,458	3,805	1,086,549	306,030	226,745	151,647
Beat 2, Carthage.....	818	55,860	17,037	122	4,224	1,261	10,860	4,397	12,369	5,188	1,373,131	416,460	275,068	108,009
Beat 3, Thomastown.....	502	30,413	7,804	53	2,463	4,284	5,785	294	7,049	2,741	445,715	161,760	124,000	52,771
Beat 4, Good Hope.....	555	26,574	10,340	118	166	4,093	1,667	684	7,738	1,768	786,500	240,420	191,005	61,429
Beat 5, Walnut Grove.....	1,438	65,615	25,492	101	2,366	4,797	11,712	3,096	12,155	5,986	2,192,233	699,845	538,400	259,340
<b>Lee County</b> .....	<b>5,877</b>	<b>238,281</b>	<b>119,786</b>	<b>381</b>	<b>6,443</b>	<b>35,763</b>	<b>20,333</b>	<b>17,059</b>	<b>15,692</b>	<b>20,961</b>	<b>11,098,915</b>	<b>3,242,426</b>	<b>2,305,550</b>	<b>908,936</b>
Beat 1.....	1,023	43,375	23,400	69	370	4,737	4,649	4,933	3,236	2,321	2,003,356	652,384	454,565	260,363
Beat 2.....	1,055	44,305	20,018	24	970	4,385	6,166	3,206	2,503	7,633	1,485,035	485,232	362,570	108,108
Beat 3.....	1,310	50,231	24,871	93	1,297	9,751	2,743	3,004	3,927	4,645	3,130,080	890,710	621,951	251,007
Beat 4.....	1,327	51,002	26,229	25	1,544	7,801	3,861	3,484	4,181	3,877	2,437,512	738,706	526,442	169,956
Beat 5.....	1,153	47,378	25,268	50	2,065	9,079	3,514	2,432	1,845	3,185	1,980,632	475,395	346,122	119,472
<b>Leflore County</b> .....	<b>9,739</b>	<b>281,102</b>	<b>217,427</b>	<b>1,495</b>	<b>2,285</b>	<b>3,157</b>	<b>10,080</b>	<b>2,070</b>	<b>28,611</b>	<b>15,627</b>	<b>25,668,701</b>	<b>5,262,733</b>	<b>4,214,183</b>	<b>1,430,323</b>
Beat 1.....	2,039	60,668	43,243	298	919	637	4,822	749	2,934	7,066	4,595,745	1,190,525	973,026	237,469
Beat 2.....	2,229	62,444	51,134	324	489	416	1,279	695	5,144	2,963	6,092,112	1,251,903	984,147	381,716
Beat 3.....	1,496	39,588	33,601	120	284	299	1,134	105	3,084	961	4,724,565	1,140,245	809,820	323,004
Beat 4.....	1,786	54,983	42,572	6	103	863	451	1,289	9,895	973	4,331,671	654,435	564,270	144,328
Beat 5.....	2,189	63,410	46,877	747	490	942	2,344	401	8,554	3,064	5,308,008	1,026,625	883,120	313,806
<b>Lincoln County</b> .....	<b>3,589</b>	<b>283,502</b>	<b>72,169</b>	<b>993</b>	<b>16,849</b>	<b>40,760</b>	<b>53,352</b>	<b>7,596</b>	<b>70,339</b>	<b>21,704</b>	<b>4,775,796</b>	<b>1,828,841</b>	<b>1,385,514</b>	<b>421,488</b>
Beat 1.....	508	37,340	10,338	245	2,455	6,708	7,140	603	8,490	1,358	1,070,780	419,246	304,145	86,17



AGRICULTURE—MISSISSIPPI

NUMBER OF FARMS, FARM ACREAGE, AND SPECIFIED FARM VALUES, BY COUNTIES AND MINOR CIVIL DIVISIONS: 1930—Continued

COUNTY AND MINOR CIVIL DIVISION	Number of farms April 1, 1930	ALL LAND IN FARMS, APRIL 1, 1930, CLASSIFIED ACCORDING TO USE IN 1929									SPECIFIED FARM VALUES, APRIL 1, 1930			
		All land in farms (acres)	Crop land			Pasture land			Wood-land not used for pasture (acres)	All other land in farms (acres)	Farm land and buildings (dollars)	All farm buildings (dollars)	Farmers' dwellings (dollars)	Farm implements and machinery (dollars)
			Crops harvested (acres)	Crop failure (acres)	Idle or fallow (acres)	Plover-able (acres)	Wood-land (acres)	All other (acres)						
<b>Lewis County</b>	2,544	228,650	95,931	1,734	18,099	29,584	29,804	11,545	23,239	9,014	7,723,950	2,216,185	1,529,734	622,819
Beat 1	749	51,810	18,989	198	4,243	1,997	8,200	1,562	15,354	1,207	1,309,950	489,910	355,705	146,639
Beat 2	299	16,723	5,340	206	1,048	3,610	2,884	174	3,224	837	539,035	180,780	119,473	42,159
Beat 3	846	42,221	18,084	209	4,096	3,861	5,193	879	8,216	1,683	1,399,070	476,565	351,055	125,872
Beat 4	812	50,530	23,204	278	5,474	8,881	6,602	2,035	2,027	1,889	2,000,464	451,675	326,171	145,125
Beat 5	826	67,366	30,214	843	3,238	12,355	6,005	6,895	3,818	3,418	2,474,531	617,235	377,300	163,024
<b>Madison County</b>	6,478	299,290	149,975	831	19,024	39,205	33,869	7,376	28,355	20,654	10,709,532	3,244,008	2,477,509	903,691
Beat 1	1,677	64,618	40,797	176	3,610	8,812	2,027	345	6,221	2,630	3,289,267	884,059	699,265	268,997
Beat 2, Vernon	1,144	37,125	24,373	161	1,592	4,073	1,420	574	2,057	2,375	1,384,214	491,175	410,120	59,336
Beat 3, Livingston	1,881	74,732	37,917	311	6,642	13,698	8,366	1,206	2,758	3,834	3,346,177	990,379	771,058	284,022
Beat 4, Sharon	937	61,518	21,643	77	4,690	4,567	12,266	3,445	10,008	4,492	1,495,692	446,269	321,541	153,129
Beat 5, Camden	1,139	61,287	25,245	106	2,190	8,025	9,281	1,806	7,311	7,323	1,194,182	431,526	274,925	118,197
<b>Marion County</b>	2,603	171,566	62,916	320	3,557	4,398	37,013	2,549	55,109	5,654	3,747,302	1,068,650	793,454	238,395
Beat 1	611	41,812	14,824	65	1,431	1,028	6,899	295	12,831	2,449	1,085,538	321,365	215,670	81,334
Beat 2	591	31,549	13,634	13	300	1,602	5,942	208	8,483	1,958	701,218	210,035	157,365	54,411
Beat 3	542	35,795	13,841	36	857	298	3,236	1,482	15,944	101	857,603	235,351	194,063	28,046
Beat 4	459	28,881	12,024	156	845	996	15,078	280	8,292	510	736,205	158,955	117,881	57,096
Beat 5	490	23,478	7,893	50	424	1,064	3,868	284	9,559	636	365,738	140,944	108,475	17,508
<b>Marshall County</b>	4,784	393,835	165,296	1,032	17,630	36,548	47,470	39,872	40,782	55,205	5,905,308	1,832,610	1,410,772	474,212
Beat 1	1,117	74,763	25,314	28	5,930	5,598	10,813	9,361	5,527	12,192	1,349,433	411,091	319,981	107,996
Beat 2	883	48,997	20,753	270	1,706	10,023	5,177	2,837	3,206	5,022	988,980	374,843	293,221	101,357
Beat 3	1,059	63,267	22,881	340	3,240	6,499	4,090	8,672	5,688	11,867	1,713,318	594,123	436,700	85,994
Beat 4	1,020	78,157	22,999	338	4,278	2,747	17,572	8,649	7,712	14,262	924,457	215,448	175,610	86,462
Beat 5	715	68,651	13,749	56	2,473	1,691	9,818	10,353	18,649	11,862	929,120	257,105	185,360	92,403
<b>Monroe County</b>	5,798	342,137	146,963	1,536	12,906	26,156	43,427	32,068	61,358	17,718	11,108,112	3,297,145	2,397,541	1,112,066
Beat 1	1,141	67,096	28,469	328	1,674	3,564	7,322	7,222	17,497	1,010	2,334,010	725,560	534,092	260,871
Beat 2	721	52,171	16,731	370	2,976	3,257	10,293	3,002	10,535	5,007	1,181,422	441,966	332,980	130,883
Beat 3	856	58,051	21,715	92	3,963	3,092	12,271	1,571	12,483	2,844	1,683,224	521,730	354,035	176,592
Beat 4	1,708	77,028	47,135	591	2,808	8,429	6,976	1,823	5,939	3,347	3,539,451	920,154	652,384	264,795
Beat 5	1,323	87,791	32,928	158	1,465	7,814	6,565	18,450	14,904	5,510	2,368,905	687,735	524,050	283,365
<b>Montgomery County</b>	2,231	170,292	50,292	330	7,986	32,855	30,181	12,035	30,668	16,665	3,282,023	1,042,001	788,542	324,106
Beat 1, Winona	668	49,865	12,819	170	2,383	6,802	7,670	4,605	7,797	7,619	1,043,503	375,755	291,547	113,133
Beat 2, Duck Hill	373	23,312	10,485	31	97	456	7,996	534	3,137	576	827,665	182,351	133,660	64,895
Beat 3, Lodi	466	34,289	11,083	9	2,208	5,315	4,465	3,387	4,631	3,191	545,970	156,380	114,555	65,500
Beat 4, Mayfield	451	30,371	9,993	97	913	2,266	5,478	3,218	6,125	2,261	667,400	221,040	165,705	57,640
Beat 5, Poplar Creek	273	32,455	5,912	23	1,085	7,996	4,552	291	8,978	3,018	207,485	106,475	82,075	22,830
<b>Neshoba County</b>	4,630	245,680	95,691	616	9,184	18,042	49,872	11,544	48,489	12,242	6,388,703	2,097,965	1,560,530	734,591
Beat 1, Philadelphia	1,269	58,167	21,701	170	1,732	1,802	11,610	2,438	12,992	2,692	1,629,650	501,815	384,020	171,394
Beat 2, North Bend	672	34,797	16,565	96	627	3,950	5,542	1,684	4,147	2,186	993,475	393,995	281,462	144,528
Beat 3, Mogulshu	799	49,867	15,516	62	2,230	991	14,239	4,449	8,934	3,443	1,149,450	303,271	215,485	128,991
Beat 4, Dixon and Walden	1,347	70,494	27,065	173	3,479	5,895	14,481	2,119	14,332	2,983	1,939,899	652,004	501,960	280,972
Beat 5, Riley	573	32,355	11,814	115	1,939	5,431	4,000	854	8,094	938	626,230	246,880	177,603	68,706
<b>Newton County</b>	3,793	268,742	78,593	448	8,922	18,385	62,807	25,233	65,202	9,403	6,541,057	2,048,106	1,567,369	699,600
Beat 1	661	52,887	14,786	94	1,783	2,498	14,124	2,079	15,163	2,380	1,801,350	402,140	307,000	126,912
Beat 2	618	49,131	12,323	36	2,822	1,745	16,045	3,552	10,435	2,178	862,365	239,630	210,880	99,024
Beat 3	714	49,115	13,614	129	2,214	3,627	10,800	7,091	10,429	1,178	1,154,407	381,370	291,685	99,976
Beat 4	1,008	59,590	21,435	146	1,060	3,794	12,372	6,335	10,921	1,583	1,904,290	552,604	436,614	155,745
Beat 5	791	58,029	16,394	49	1,103	4,703	9,266	6,173	18,254	2,087	1,318,645	422,272	321,100	117,944
<b>Noxubee County</b>	4,647	246,749	102,768	1,630	8,316	39,896	37,863	11,158	31,896	13,031	6,724,404	2,013,040	1,387,590	549,173
Beat 1	1,245	50,713	28,860	225	962	11,153	923	953	3,715	3,922	1,913,119	575,330	306,155	220,464
Beat 2	581	36,357	13,616	189	1,821	5,402	7,867	2,419	3,425	1,618	1,006,132	243,960	144,055	60,418
Beat 3	796	48,352	18,495	654	1,335	11,865	4,107	2,530	7,112	2,250	1,373,437	464,070	330,590	83,236
Beat 4	1,197	66,117	21,901	500	2,287	5,347	18,566	2,985	15,716	3,515	1,471,826	454,430	352,320	120,468
Beat 5	828	45,200	19,899	62	2,111	6,129	11,400	2,251	1,928	1,420	959,890	271,250	194,470	64,587
<b>Okfuskee County</b>	2,827	206,226	59,510	627	4,632	65,266	30,857	5,344	22,935	11,149	4,938,730	1,784,640	1,189,830	410,885
Beat 1	670	39,595	12,197	27	972	12,878	8,951	271	3,119	1,088	1,325,134	458,785	297,470	85,148
Beat 2	414	31,189	11,268	17	109	11,839	2,546	1,666	1,377	2,296	891,033	325,145	168,340	53,254
Beat 3	549	42,614	13,863	30	719	10,293	6,972	941	8,441	1,575	884,425	352,110	257,625	81,784
Beat 4	328	45,982	8,913	321	2,498	11,849	6,628	424	8,786	4,463	698,415	225,575	177,650	76,800
Beat 5	675	41,612	14,979	142	3,435	18,407	2,760	2,042	1,212	1,727	1,139,723	403,025	288,745	114,399
<b>Panola County</b>	5,724	306,697	130,173	1,096	10,927	38,951	35,677	29,145	32,595	26,834	7,398,513	2,171,698	1,070,201	627,533
Beat 1	1,703	75,877	37,671	215	3,234	11,806	6,805	3,432	6,052	4,962	2,140,308	675,690	505,440	226,920
Beat 2	884	50,657	26,914	149	597	9,712	8,230	3,559	3,542	4,263	1,400,634	330,963	235,038	70,545
Beat 3	682	51,461	18,721	249	3,840	5,077	5,628	8,425	8,912	3,164	1,159,988	328,695	268,010	92,738
Beat 4	845	78,024	20,329	377	1,521	9,844	12,581	11,807	11,223	10,336	965,746	322,295	226,435	138,587
Beat 5	1,310	55,178	29,388	114	1,635	8,508	6,338	1,922	3,164	4,109	1,66			

# AGRICULTURE—MISSISSIPPI

325

NUMBER OF FARMS, FARM ACREAGE, AND SPECIFIED FARM VALUES, BY COUNTIES AND MINOR CIVIL DIVISIONS: 1930—Continued

COUNTY AND MINOR CIVIL DIVISION	Number of farms April 1, 1930	ALL LAND IN FARMS, APRIL 1, 1930, CLASSIFIED ACCORDING TO USE IN 1929								SPECIFIED FARM VALUES, APRIL 1, 1930				
		All land in farms (acres)	Crop land			Pasture land			Wood-land not used for pasture (acres)	All other land in farms (acres)	Farm land and buildings (dollars)	All farm buildings (dollars)	Farmers' dwellings (dollars)	Farm implements and machinery (dollars)
			Crops harvested (acres)	Crop failure (acres)	Idle or fallow (acres)	Plow-able (acres)	Wood-land (acres)	All other (acres)						
<b>Pearl River County</b> .....	<b>1,239</b>	<b>77,040</b>	<b>22,859</b>	<b>470</b>	<b>4,967</b>	<b>2,854</b>	<b>15,821</b>	<b>4,487</b>	<b>18,096</b>	<b>7,466</b>	<b>3,860,295</b>	<b>1,519,978</b>	<b>1,144,635</b>	<b>992,262</b>
Beat 1.....	196	13,706	3,789	30	813	400	2,593	275	5,123	683	773,880	499,400	368,350	83,605
Beat 2.....	255	19,555	4,545	43	1,000	683	1,596	2,639	7,695	1,354	499,350	147,538	109,575	31,372
Beat 3.....	184	10,129	3,241	98	217	390	1,378	317	453	4,035	408,295	231,945	174,275	17,986
Beat 4.....	288	11,498	4,660	184	1,030	682	3,609	30	118	585	787,220	342,705	257,440	67,781
Beat 5.....	316	22,452	6,624	165	1,887	729	6,315	1,226	4,697	809	1,491,550	308,590	234,965	91,558
<b>Perry County</b> .....	<b>997</b>	<b>103,829</b>	<b>20,554</b>	<b>242</b>	<b>2,369</b>	<b>1,419</b>	<b>26,409</b>	<b>3,322</b>	<b>43,927</b>	<b>5,468</b>	<b>1,995,803</b>	<b>666,090</b>	<b>434,036</b>	<b>161,328</b>
Beat 1.....	145	14,259	3,044	19	262	220	2,299	870	7,208	237	259,540	106,162	56,950	16,595
Beat 2.....	243	19,765	5,127	78	729	240	4,834	185	5,429	3,152	322,843	204,677	141,240	58,709
Beat 3.....	284	35,446	6,813	39	705	437	12,513	427	14,713	799	517,710	151,590	95,220	34,125
Beat 4.....	171	15,411	3,073	21	195	244	2,706	1,373	6,860	629	249,310	99,785	62,921	17,937
Beat 5.....	154	18,748	3,497	85	398	178	4,056	467	4,726	341	350,900	104,675	77,675	33,965
<b>Pike County</b> .....	<b>3,082</b>	<b>198,871</b>	<b>64,410</b>	<b>601</b>	<b>10,061</b>	<b>13,677</b>	<b>60,705</b>	<b>5,096</b>	<b>38,438</b>	<b>5,753</b>	<b>4,815,527</b>	<b>1,858,991</b>	<b>1,496,332</b>	<b>388,995</b>
Beat 1.....	711	50,080	17,663	1	2,061	2,302	21,666	567	4,986	823	1,010,419	370,371	256,055	85,508
Beat 2.....	588	11,905	3,044	73	2,296	2,737	11,843	53	2,594	1,032	1,079,323	429,835	328,167	81,456
Beat 3.....	488	40,414	11,684	115	1,447	2,385	5,094	1,144	18,189	416	894,415	349,160	256,845	106,775
Beat 4.....	664	37,741	11,371	363	2,638	3,653	12,517	765	6,041	1,593	1,061,165	447,390	340,415	69,455
Beat 5.....	611	37,904	11,787	49	2,209	3,200	9,645	2,497	6,628	1,899	780,265	296,235	215,850	45,801
<b>Pontotoc County</b> .....	<b>4,381</b>	<b>256,425</b>	<b>91,621</b>	<b>349</b>	<b>8,538</b>	<b>22,330</b>	<b>38,057</b>	<b>29,412</b>	<b>35,922</b>	<b>30,196</b>	<b>6,125,137</b>	<b>1,893,955</b>	<b>1,430,482</b>	<b>685,030</b>
Beat 1.....	605	36,700	13,156	55	951	3,072	5,242	8,182	2,922	3,120	994,314	275,730	209,635	79,680
Beat 2.....	956	49,835	19,937	102	409	3,804	10,305	3,393	3,458	8,427	1,065,849	400,980	282,552	151,373
Beat 3.....	982	71,270	19,488	84	3,263	4,286	7,907	7,125	21,215	7,002	1,107,353	365,799	289,800	130,298
Beat 4.....	923	42,377	20,129	26	1,858	2,809	4,367	4,980	4,089	4,119	1,720,251	457,015	327,375	184,819
Beat 5.....	815	56,243	18,911	82	2,057	8,359	10,236	5,732	4,238	6,628	1,257,370	394,539	301,220	108,890
<b>Prentiss County</b> .....	<b>3,713</b>	<b>213,989</b>	<b>78,084</b>	<b>607</b>	<b>5,437</b>	<b>13,036</b>	<b>52,009</b>	<b>20,411</b>	<b>39,535</b>	<b>24,876</b>	<b>5,565,683</b>	<b>1,510,138</b>	<b>1,049,758</b>	<b>539,612</b>
Beat 1.....	775	35,207	16,070	293	1,343	1,601	3,948	4,304	3,931	3,717	1,360,875	391,115	288,533	99,709
Beat 2.....	616	34,362	15,601	53	1,374	5,041	4,969	2,398	3,855	1,131	1,338,185	316,942	203,225	114,957
Beat 3.....	880	46,904	18,422	55	1,168	3,009	4,521	4,394	6,422	5,913	1,368,630	330,593	243,065	132,164
Beat 4.....	797	45,783	15,447	61	997	1,937	10,361	1,405	13,065	2,610	789,202	324,030	162,700	100,518
Beat 5.....	645	51,733	12,544	145	555	1,448	8,270	7,910	12,282	8,599	708,691	229,491	152,215	92,234
<b>Quitman County</b> .....	<b>5,717</b>	<b>172,400</b>	<b>116,037</b>	<b>3,544</b>	<b>2,954</b>	<b>1,113</b>	<b>6,717</b>	<b>1,266</b>	<b>27,055</b>	<b>13,714</b>	<b>12,197,774</b>	<b>2,371,948</b>	<b>1,863,711</b>	<b>612,820</b>
Beat 1.....	1,813	47,272	36,176	1,029	627	191	1,079	44	5,060	3,046	3,422,742	695,196	551,746	156,058
Beat 2.....	1,025	20,111	19,141	296	767	255	1,678	66	3,410	808	1,886,924	341,446	271,375	72,702
Beat 3.....	787	32,445	18,043	1,135	291	49	589	384	6,819	5,135	2,059,976	454,061	235,550	83,557
Beat 4.....	1,005	29,142	20,807	534	364	293	1,479	371	3,926	1,268	2,280,187	429,015	324,815	96,871
Beat 5.....	1,087	37,430	21,870	550	905	325	2,202	401	7,820	3,357	2,377,945	452,230	380,225	109,637
<b>Rankin County</b> .....	<b>3,256</b>	<b>261,748</b>	<b>59,551</b>	<b>659</b>	<b>12,077</b>	<b>30,403</b>	<b>58,422</b>	<b>17,277</b>	<b>55,631</b>	<b>19,738</b>	<b>5,500,944</b>	<b>1,612,268</b>	<b>1,131,988</b>	<b>405,899</b>
Beat 1.....	927	62,398	13,544	179	2,196	9,806	15,962	3,625	12,760	4,326	1,589,272	531,375	410,303	103,626
Beat 2.....	640	57,550	12,664	56	3,529	8,463	14,938	2,615	13,601	1,685	1,630,454	410,930	253,155	90,310
Beat 3.....	627	42,139	11,857	306	2,302	6,070	7,172	2,747	7,957	3,728	930,136	196,665	125,875	62,983
Beat 4.....	523	40,536	9,362	107	1,565	2,718	10,671	3,990	10,024	2,129	576,150	193,833	152,230	73,465
Beat 5.....	539	49,125	12,124	12	2,485	3,346	7,679	4,330	11,289	7,860	774,932	279,465	190,425	76,505
<b>Scott County</b> .....	<b>2,982</b>	<b>187,955</b>	<b>58,158</b>	<b>190</b>	<b>7,256</b>	<b>15,002</b>	<b>43,749</b>	<b>10,083</b>	<b>45,896</b>	<b>7,821</b>	<b>3,949,112</b>	<b>1,430,974</b>	<b>1,116,370</b>	<b>369,999</b>
Beat 1.....	718	42,480	13,858	68	2,219	3,084	10,867	2,356	9,061	1,527	1,006,720	367,195	279,795	89,037
Beat 2.....	439	28,978	8,210	28	799	1,347	7,038	4,099	6,731	1,906	665,043	214,185	163,220	61,363
Beat 3.....	542	37,790	10,382	23	1,582	5,629	8,298	1,076	9,142	1,658	696,790	208,711	209,767	72,571
Beat 4.....	729	41,996	14,476	60	1,216	3,498	7,348	1,191	12,177	2,030	878,090	309,855	265,545	64,200
Beat 5.....	554	36,711	11,232	11	1,630	1,444	10,768	1,451	8,785	1,500	832,659	271,028	198,023	82,743
<b>Sharkey County</b> .....	<b>3,228</b>	<b>103,831</b>	<b>50,738</b>	<b>22,804</b>	<b>3,012</b>	<b>1,979</b>	<b>1,648</b>	<b>203</b>	<b>21,155</b>	<b>2,994</b>	<b>8,118,860</b>	<b>1,820,225</b>	<b>1,380,795</b>	<b>511,581</b>
Beat 1.....	73	3,428	92	2,232	5	552	64	506	41	241,420	38,430	28,105	19,625	
Beat 2.....	383	20,266	2,829	7,537	650	265	100	8,628	193	1,160,595	221,160	170,880	107,417	
Beat 3.....	384	10,852	7,621	2,818	56	261	19	85	2	935,600	188,485	121,685	38,640	
Beat 4.....	954	26,766	15,507	7,014	650	506	999	80	3,648	1,262	2,511,155	627,860	447,530	170,627
Beat 5.....	1,434	40,519	24,687	3,203	1,651	247	878	59	8,288	1,506	3,270,060	744,290	592,595	177,172
<b>Simpson County</b> .....	<b>3,279</b>	<b>190,441</b>	<b>63,224</b>	<b>577</b>	<b>8,553</b>	<b>14,019</b>	<b>38,658</b>	<b>4,287</b>	<b>54,468</b>	<b>6,655</b>	<b>4,568,414</b>	<b>1,548,982</b>	<b>1,187,173</b>	<b>377,987</b>
Beat 1.....	1,045	50,558	20,312	38	1,432	1,326	13,909	212	11,560	1,769	1,492,042	457,557	343,292	129,723
Beat 2.....	622	29,128	12,217	41	1,112	964	5,782	576	7,310	1,126	1,091,152	329,068	242,236	73,134
Beat 3.....	837	53,352	16,560	409	2,977	3,079	11,724	2,031	14,041	2,531	1,147,645	408,659	375,803	171,431
Beat 4.....	450	27,836	8,620	79	1,091	1,332	5,808	547	10,546	403	447,739	156,413	122,072	47,687
Beat 5.....	324	29,567	6,515	10	2,031	7,318	1,935	921	11,011	826	407,836	137,285	108,770	55,112
<b>Smith County</b> .....	<b>3,105</b>	<b>199,749</b>	<b>63,423</b>	<b>438</b>	<b>7,657</b>	<b>13,756</b>	<b>39,162</b>	<b>10,355</b>	<b>57,782</b>	<b>7,796</b>	<b>4,638,831</b>	<b>1,617,101</b>	<b>1,260,238</b>	<b>431,974</b>
Beat 1.....	667	44,435	12,853	167	1,780	3,613	9,695	1,192	13,173	1,982	902,990	289,757	217,065	104,227
Beat 2.....	741	46,377	17,512	70	700	938	9,297	310	16,485	1,065	1,225,593	309,919	234,295	76,823
Beat 3.....</														

AGRICULTURE—MISSISSIPPI

NUMBER OF FARMS, FARM ACREAGE, AND SPECIFIED FARM VALUES, BY COUNTIES AND MINOR CIVIL DIVISIONS: 1930—Continued

COUNTY AND MINOR CIVIL DIVISION	Number of farms April 1, 1930	ALL LAND IN FARMS, APRIL 1, 1930, CLASSIFIED ACCORDING TO USE IN 1929								SPECIFIED FARM VALUES, APRIL 1, 1930				
		All land in farms (acres)	Crop land			Pasture land			Wood-land not used for pasture (acres)	All other land in farms (acres)	Farm land and buildings (dollars)	All farm buildings (dollars)	Farmers' dwellings (dollars)	Farm implements and machinery (dollars)
			Crops harvested (acres)	Crop failure (acres)	Idle or fallow (acres)	Flow-able (acres)	Wood-land (acres)	All other (acres)						
<b>Stone County</b> .....	<b>600</b>	<b>47,721</b>	<b>10,185</b>	<b>227</b>	<b>2,045</b>	<b>1,096</b>	<b>5,796</b>	<b>930</b>	<b>26,235</b>	<b>1,277</b>	<b>1,446,250</b>	<b>480,435</b>	<b>350,080</b>	<b>80,843</b>
Beat 1.....	146	9,082	2,058	145	680	572	3,064	630	1,445	298	280,500	105,080	78,145	13,715
Beat 2.....	115	7,468	1,798	5	461	54	1,384	86	3,530	240	193,125	75,675	58,395	19,170
Beat 3.....	108	5,069	1,156	10	406	28	1,015	-----	2,212	242	196,735	89,525	65,765	12,608
Beat 4.....	87	6,206	1,159	27	42	12	-----	4	4,852	110	156,600	40,325	27,650	9,725
Beat 5.....	177	19,896	4,044	40	516	430	273	10	14,196	387	619,390	149,830	100,125	26,625
<b>Sunflower County</b> ....	<b>14,694</b>	<b>383,896</b>	<b>228,854</b>	<b>2,760</b>	<b>3,198</b>	<b>3,762</b>	<b>9,111</b>	<b>1,521</b>	<b>23,349</b>	<b>11,444</b>	<b>38,406,280</b>	<b>7,057,787</b>	<b>5,491,687</b>	<b>2,048,581</b>
Beat 1.....	1,840	54,764	43,844	298	152	638	1,753	584	6,064	331	5,060,209	1,102,226	832,843	299,271
Beat 2.....	2,025	50,649	41,543	146	1,271	309	1,696	191	3,857	1,526	4,958,785	752,107	678,577	268,468
Beat 3.....	2,159	52,820	45,321	187	712	581	1,592	152	3,534	961	4,991,201	913,540	775,550	276,261
Beat 4.....	3,590	89,747	78,633	1,833	744	844	2,242	387	3,975	1,089	8,055,539	1,633,979	1,370,755	402,807
Beat 5.....	5,080	135,919	119,513	296	229	1,180	1,918	227	5,019	7,537	15,340,559	2,630,875	1,833,962	733,784
<b>Tallahatchie County</b> ..	<b>7,898</b>	<b>376,041</b>	<b>159,367</b>	<b>1,800</b>	<b>5,701</b>	<b>15,740</b>	<b>30,065</b>	<b>10,560</b>	<b>27,592</b>	<b>25,226</b>	<b>16,575,781</b>	<b>3,908,587</b>	<b>2,848,481</b>	<b>767,093</b>
Beat 1.....	383	25,622	8,043	67	784	4,980	3,535	2,683	1,691	3,239	630,235	171,725	123,585	31,416
Beat 2.....	637	37,139	16,210	387	571	4,549	3,928	1,813	4,053	5,123	1,185,705	338,750	209,385	88,181
Beat 3.....	1,061	59,302	28,176	31	2,252	4,698	8,529	3,977	6,862	9,777	1,646,450	382,460	310,300	120,000
Beat 4.....	2,794	82,287	58,641	432	1,327	696	7,895	1,766	9,495	2,035	6,888,368	1,671,004	1,271,115	261,791
Beat 5.....	2,398	72,291	53,267	683	767	617	6,198	321	5,461	5,047	6,325,003	1,342,628	1,040,098	235,699
<b>Tate County</b> .....	<b>4,098</b>	<b>191,663</b>	<b>80,709</b>	<b>665</b>	<b>9,844</b>	<b>42,861</b>	<b>11,903</b>	<b>15,564</b>	<b>11,708</b>	<b>18,389</b>	<b>4,342,080</b>	<b>1,434,497</b>	<b>1,092,557</b>	<b>381,404</b>
Beat 1.....	699	24,512	16,159	177	1,737	7,162	3,286	2,544	2,911	4,536	821,224	241,205	189,605	67,728
Beat 2.....	806	33,996	15,325	197	2,276	921	1,769	5,070	6,133	6,133	693,290	277,305	212,845	70,652
Beat 3.....	898	38,227	16,791	84	3,935	10,398	1,684	866	2,973	1,696	874,544	277,047	213,620	88,041
Beat 4.....	1,077	29,570	14,171	147	1,511	15,793	3,967	2,630	2,595	4,345	1,417,608	476,110	364,745	91,028
Beat 5.....	648	30,639	11,954	60	405	8,687	1,957	4,464	924	1,079	535,414	162,830	111,682	63,955
<b>Tippah County</b> .....	<b>3,554</b>	<b>241,172</b>	<b>81,912</b>	<b>672</b>	<b>6,790</b>	<b>23,011</b>	<b>29,849</b>	<b>24,457</b>	<b>52,482</b>	<b>19,999</b>	<b>5,017,979</b>	<b>1,596,585</b>	<b>1,132,328</b>	<b>603,999</b>
Beat 1.....	812	53,090	18,399	138	618	10,473	4,666	6,306	10,936	1,554	1,052,312	351,310	252,675	121,031
Beat 2.....	925	59,226	23,390	211	2,869	8,752	7,243	1,699	10,703	4,364	1,680,921	579,375	412,558	156,783
Beat 3.....	619	41,539	15,133	213	1,563	3,209	4,790	4,641	8,688	3,302	1,084,485	268,925	190,315	96,875
Beat 4.....	501	28,206	14,671	32	768	1,528	6,512	5,225	9,095	4,520	526,355	186,665	133,310	41,627
Beat 5.....	697	49,111	14,419	28	1,037	1,049	6,638	6,626	13,060	6,259	673,906	210,310	143,670	88,033
<b>Tishomingo County</b> ..	<b>2,534</b>	<b>177,864</b>	<b>59,723</b>	<b>860</b>	<b>8,177</b>	<b>3,814</b>	<b>32,802</b>	<b>2,987</b>	<b>70,827</b>	<b>7,864</b>	<b>3,088,020</b>	<b>986,763</b>	<b>718,570</b>	<b>255,537</b>
Beat 1.....	543	41,069	3,780	411	2,793	674	7,206	709	19,009	1,387	823,507	280,723	214,790	57,962
Beat 2.....	454	32,254	9,061	90	1,783	778	3,947	804	13,685	2,106	564,409	177,810	125,480	60,983
Beat 3.....	378	30,594	7,442	190	1,253	339	6,104	384	13,526	1,355	406,189	118,005	74,475	25,156
Beat 4.....	594	34,948	16,077	87	1,639	559	7,700	379	12,624	1,883	576,545	183,545	135,820	45,308
Beat 5.....	625	37,899	14,362	82	709	1,264	7,646	721	11,983	1,133	717,370	226,670	166,005	66,190
<b>Tunica County</b> .....	<b>5,408</b>	<b>173,214</b>	<b>116,381</b>	<b>5,082</b>	<b>3,574</b>	<b>2,304</b>	<b>7,106</b>	<b>1,111</b>	<b>29,301</b>	<b>8,455</b>	<b>13,567,189</b>	<b>3,023,139</b>	<b>2,157,627</b>	<b>519,921</b>
Beat 1.....	985	34,279	20,860	1,273	1,633	200	1,767	195	6,428	1,923	2,705,793	534,211	368,457	115,992
Beat 2.....	1,163	34,629	23,707	486	832	551	979	790	4,652	2,641	3,133,013	647,142	439,965	88,767
Beat 3.....	996	35,456	22,638	1,673	372	486	672	17	5,512	888	2,650,981	608,435	454,750	119,510
Beat 4.....	1,038	32,678	23,285	725	285	482	604	55	5,366	1,676	2,900,887	485,495	359,425	85,400
Beat 5.....	1,224	36,172	23,091	925	452	485	3,093	54	4,343	1,129	2,870,595	687,916	535,030	109,952
<b>Union County</b> .....	<b>3,794</b>	<b>210,870</b>	<b>82,184</b>	<b>346</b>	<b>5,759</b>	<b>17,418</b>	<b>37,840</b>	<b>16,273</b>	<b>32,181</b>	<b>18,949</b>	<b>5,964,691</b>	<b>1,940,183</b>	<b>1,420,838</b>	<b>545,370</b>
Beat 1.....	601	43,056	12,605	58	1,525	3,560	7,053	2,295	13,231	2,729	792,789	245,720	180,765	82,420
Beat 2.....	934	44,186	21,803	45	1,538	6,175	7,749	1,242	3,886	1,748	1,639,976	552,270	412,770	163,055
Beat 3.....	1,027	51,500	22,593	132	2,062	4,992	7,992	3,997	4,854	4,878	2,168,371	649,598	490,873	143,233
Beat 4.....	693	46,899	15,367	55	599	387	11,932	5,322	7,181	5,847	828,905	274,135	185,275	94,630
Beat 5.....	449	25,298	9,786	56	34	2,105	3,114	3,417	2,979	3,747	634,650	218,460	151,153	62,032
<b>Walkhatchie County</b> ..	<b>2,761</b>	<b>174,095</b>	<b>67,369</b>	<b>243</b>	<b>3,903</b>	<b>10,058</b>	<b>44,326</b>	<b>5,378</b>	<b>31,379</b>	<b>11,071</b>	<b>4,228,702</b>	<b>1,366,838</b>	<b>995,623</b>	<b>368,848</b>
Beat 1.....	494	31,075	11,963	169	574	2,626	4,323	1,661	4,391	4,757	830,830	234,048	172,233	43,679
Beat 2.....	590	34,444	12,844	3	915	7,862	5,463	670	5,463	2,001	976,045	305,015	271,280	84,233
Beat 3.....	697	43,998	16,676	25	936	736	14,002	1,176	9,467	990	920,267	273,650	200,095	67,732
Beat 4.....	482	31,695	13,491	13	767	1,211	6,109	434	8,409	1,351	768,755	274,980	195,635	88,832
Beat 5.....	538	32,863	12,365	42	711	757	11,930	1,437	3,660	1,972	732,805	219,145	156,375	104,272
<b>Warren County</b> .....	<b>2,119</b>	<b>174,395</b>	<b>86,675</b>	<b>6,567</b>	<b>16,468</b>	<b>9,668</b>	<b>61,814</b>	<b>4,888</b>	<b>41,716</b>	<b>6,545</b>	<b>4,312,181</b>	<b>1,243,093</b>	<b>977,114</b>	<b>296,190</b>
Beat 1.....	1,061	84,635	12,571	4,923	10,115	5,970	30,150	3,192	24,688	3,176	2,385,778	634,898	504,199	185,683
Beat 2.....	11	36	-----	5	-----	25	3	-----	-----	-----	20,900	13,160	10,600	947
Beat 3.....	5	33	-----	21	-----	2	-----	-----	-----	-----	40,300	21,400	19,500	1,664
Beat 5.....	1,042	79,607	14,047	1,589	6,353	3,665	31,661	1,667	17,178	3,337	1,856,203	578,575	442,815	107,966
<b>Washington County</b> ..	<b>3,965</b>	<b>291,942</b>	<b>183,890</b>	<b>2,964</b>	<b>30,723</b>	<b>5,646</b>	<b>8,631</b>	<b>1,848</b>	<b>46,338</b>	<b>11,012</b>	<b>22,638,188</b>	<b>4,964,654</b>	<b>3,886,835</b>	<b>1,309,273</b>
Beat 1.....	1,583	64,195	27,476	1,030	11,276	1,638	3,140	436	12,629	6,070	3,712,255	847,860	626,330	271,846
Beat 2.....	733	46,463	14,538	1,008	10,666	1,991	1,000	216	16,670	704	2,465,893	402,780	279,645	145,433
Beat 3.....	1,164	38,231	26,121	1,150	4,000	1,239	1,601	563	2,688	839	3,610,503	732,564	522,784	195,619
Beat 4.....	3,530	100,410	78,650	541	3,616									

# AGRICULTURE—MISSISSIPPI

327

NUMBER OF FARMS, FARM ACREAGE, AND SPECIFIED FARM VALUES, BY COUNTIES AND MINOR CIVIL DIVISIONS: 1930—Continued

COUNTY AND MINOR CIVIL DIVISION	Number of farms April 1, 1930	ALL LAND IN FARMS, APRIL 1, 1930, CLASSIFIED ACCORDING TO USE IN 1929								SPECIFIED FARM VALUES, APRIL 1, 1930				
		All land in farms  (acres)	Crop land			Pasture land			Wood-land not used for pasture  (acres)	All other land in farms  (acres)	Farm land and buildings  (dollars)	All farm buildings  (dollars)	Farmers' dwellings  (dollars)	Farm implements and machinery  (dollars)
			Crops harvested  (acres)	Crop failure  (acres)	Idle or fallow  (acres)	Plow-able  (acres)	Wood-land  (acres)	All other  (acres)						
<b>Wayne County</b> .....	1,837	181,541	48,753	548	3,381	7,071	41,029	4,437	75,343	5,979	2,994,270	1,035,770	514,680	280,358
Beat 1.....	299	27,373	7,247	81	643	2,779	4,617	842	9,708	1,456	486,860	198,300	169,650	42,028
Beat 2.....	465	41,279	10,252	39	1,334	1,197	8,296	301	18,972	888	852,107	267,050	215,290	67,205
Beat 3.....	218	31,913	5,670	178	251	1,774	7,410	1,817	14,371	742	306,208	91,925	66,585	25,317
Beat 4.....	497	46,388	11,865	33	536	948	11,680	252	19,178	1,896	661,070	237,620	169,800	44,190
Beat 5.....	358	34,588	8,719	217	617	373	9,026	1,325	13,114	997	688,025	240,875	193,335	71,618
<b>Webster County</b> .....	2,183	189,495	47,291	638	8,700	10,008	32,760	16,078	53,088	14,734	2,571,943	872,634	626,088	367,296
Beat 1.....	424	37,024	9,563	243	2,114	5,224	4,450	2,567	9,776	3,087	634,530	225,085	157,965	71,020
Beat 2.....	436	33,637	9,871	78	1,029	3,050	7,618	1,263	8,802	1,989	509,640	140,210	103,296	84,196
Beat 3.....	415	42,940	9,643	223	2,033	3,150	7,298	3,148	12,579	4,888	486,600	166,630	113,510	71,162
Beat 4.....	518	38,741	9,045	229	2,504	3,202	7,508	3,850	9,531	2,802	471,800	185,899	145,612	74,898
Beat 5.....	390	37,153	9,109	65	1,020	1,380	5,821	5,330	12,580	1,988	469,373	154,210	105,555	60,080
<b>Wilkinson County</b> .....	2,040	198,084	39,137	2,615	7,181	32,558	57,675	12,430	36,769	9,429	2,876,581	886,139	623,172	202,863
Beat 1.....	565	57,253	12,069	319	1,425	10,731	14,971	2,762	11,964	2,992	806,940	226,755	165,810	51,545
Beat 2.....	530	48,723	8,173	1,920	1,637	4,182	17,417	3,755	7,387	4,232	642,450	217,915	142,305	50,864
Beat 3.....	503	50,293	11,564	82	2,673	13,630	14,744	4,232	2,684	684	894,031	270,235	207,947	44,760
Beat 4.....	171	13,983	2,987	230	473	1,530	5,149	624	2,368	602	135,445	42,085	26,135	16,123
Beat 5.....	271	27,832	4,344	64	973	2,785	5,304	1,047	12,326	899	396,715	129,149	80,975	33,571
<b>Winston County</b> .....	3,413	240,149	71,726	607	7,924	28,214	38,857	12,102	72,363	10,356	4,189,467	1,619,261	1,187,103	496,594
Beat 1, Louisville.....	559	40,622	12,203	235	1,109	4,872	5,479	4,376	10,034	2,314	843,440	360,565	288,970	106,692
Beat 2, Southeast.....	930	59,393	20,999	67	2,292	4,530	12,630	1,797	15,000	2,018	1,017,147	400,861	290,895	122,950
Beat 3, Webster.....	634	50,254	13,141	144	1,912	6,508	9,804	3,219	14,065	1,431	749,082	228,390	162,935	86,356
Beat 4, Northeast.....	714	51,095	13,038	89	845	5,352	7,346	573	20,979	2,873	594,435	192,070	147,425	74,627
Beat 5, Plattsburg.....	576	38,785	12,345	72	1,768	4,962	3,598	2,137	12,195	1,720	985,363	437,355	296,877	105,909
<b>Yalobusha County</b> .....	2,727	223,660	60,429	1,273	10,183	20,136	45,039	14,678	48,065	30,827	3,498,779	1,117,088	793,342	355,160
Beat 1.....	626	48,207	12,693	131	1,267	5,753	11,906	4,412	6,601	5,444	767,570	270,018	199,187	71,439
Beat 2.....	305	40,423	8,318	147	2,090	1,991	10,524	1,556	13,663	2,128	564,190	195,870	137,580	54,427
Beat 3.....	429	37,409	10,586	413	2,551	3,442	6,567	3,940	5,620	3,990	655,640	204,740	139,425	64,963
Beat 4.....	636	47,244	15,348	114	2,997	5,394	7,463	3,639	6,337	5,412	781,930	243,665	187,875	78,878
Beat 5.....	641	50,377	13,484	468	1,272	3,016	11,579	1,181	15,574	3,853	729,449	202,495	129,275	85,483
<b>Yazoo County</b> .....	7,166	350,824	142,631	22,092	23,113	23,413	62,458	12,005	51,928	18,184	10,783,114	3,123,740	2,386,123	860,022
Beat 1.....	1,509	82,267	29,225	3,185	4,026	6,337	19,603	3,965	11,240	4,696	1,039,573	464,316	373,100	163,736
Beat 2.....	1,303	81,720	34,475	476	10,121	8,495	7,979	2,058	11,660	6,436	2,221,370	657,415	489,801	171,344
Beat 3.....	1,935	88,345	36,770	2,637	4,391	5,235	17,238	4,778	12,224	5,077	2,942,855	994,854	766,147	229,868
Beat 4.....	1,458	68,461	35,493	39	3,429	8,123	7,300	1,153	11,603	1,311	2,154,326	761,420	530,280	179,879
Beat 5.....	961	30,041	6,688	15,755	1,146	223	338	56	5,181	674	1,534,990	506,735	226,795	115,095



AGRICULTURE—MISSOURI

NUMBER OF FARMS, FARM ACREAGE, AND SPECIFIED FARM VALUES, BY COUNTIES AND MINOR CIVIL DIVISIONS: 1930

COUNTY AND MINOR CIVIL DIVISION	Number of farms April 1, 1930	ALL LAND IN FARMS, APRIL 1, 1930, CLASSIFIED ACCORDING TO USE IN 1929									SPECIFIED FARM VALUES, APRIL 1, 1930			
		All land in farms (acres)	Crop land			Pasture land			Wood-land not used for pasture (acres)	All other land in farms (acres)	Farm land and buildings (dollars)	All farm buildings (dollars)	Farmers' dwellings (dollars)	Farm implements and machinery (dollars)
			Crops harvested (acres)	Crop failure (acres)	Idle or fallow (acres)	Plow-able (acres)	Wood-land (acres)	All other (acres)						
<b>THE STATE</b>	<b>255,940</b>	<b>33,743,019</b>	<b>18,175,947</b>	<b>905,531</b>	<b>1,664,794</b>	<b>7,017,663</b>	<b>5,261,643</b>	<b>2,017,431</b>	<b>2,436,358</b>	<b>1,361,653</b>	<b>1,796,246,519</b>	<b>490,297,223</b>	<b>281,328,280</b>	<b>94,521,636</b>
<b>Adair County</b>	<b>2,170</b>	<b>317,363</b>	<b>133,063</b>	<b>5,351</b>	<b>7,593</b>	<b>60,156</b>	<b>46,844</b>	<b>18,624</b>	<b>7,610</b>	<b>5,072</b>	<b>14,277,011</b>	<b>3,632,630</b>	<b>2,098,938</b>	<b>644,421</b>
Benton township	328	39,031	17,076	877	1,463	8,839	6,040	862	2,912	962	2,258,405	706,910	412,220	86,857
Clay township	286	46,218	23,000	509	496	18,073	1,781	378	650	1,331	1,819,321	490,400	230,473	81,335
Liberty township	171	30,312	10,060	537	375	10,293	6,408	1,279	501	659	1,119,984	277,100	149,340	63,520
Morrow township	258	31,673	11,067	80	270	8,321	10,827	475	266	427	1,178,936	350,110	197,040	70,049
Nineveh township	214	26,557	8,538	1,274	315	2,569	5,422	2,227	994	1,218	1,431,150	143,775	97,315	46,060
Pettis township	172	31,649	13,415	387	654	6,736	6,911	6,544	231	777	1,483,406	297,290	172,790	61,067
Polk township	128	17,885	8,493	433	827	5,263	1,643	460	117	649	945,640	279,700	171,100	36,590
Salt River township	241	33,761	16,862	297	1,661	9,916	2,339	820	898	998	1,697,740	409,475	249,750	74,828
Walnut township	168	29,072	9,311	278	439	9,573	2,719	5,373	801	878	1,115,040	138,400	211,075	48,705
Wilson township	204	31,265	15,261	709	1,153	10,579	2,754	206	270	273	1,711,790	481,500	294,835	74,780
<b>Andrew County</b>	<b>2,299</b>	<b>259,392</b>	<b>129,658</b>	<b>13,139</b>	<b>4,196</b>	<b>30,505</b>	<b>27,523</b>	<b>19,026</b>	<b>3,931</b>	<b>10,414</b>	<b>23,482,638</b>	<b>6,521,760</b>	<b>3,662,628</b>	<b>1,216,598</b>
Benton township	245	29,240	14,741	2,793	491	7,250	1,458	1,052	199	1,256	2,711,849	705,000	430,000	125,575
Clay township	177	28,165	13,473	2,505	513	7,201	1,937	806	779	951	2,369,230	562,400	248,000	144,960
Jackson township	162	24,954	11,738	1,346	196	7,284	1,688	1,325	285	1,092	1,564,870	490,400	277,725	55,707
Lincoln township	168	19,552	10,272	848	161	3,204	3,705	351	80	928	2,083,267	519,200	266,775	100,231
Jefferson township	314	20,481	9,751	641	658	2,787	3,061	2,250	259	1,065	2,673,105	862,940	562,640	138,901
Lincoln township	195	23,306	10,896	1,041	801	2,157	6,356	242	381	1,462	1,848,675	571,080	274,544	134,040
Monroe township	168	22,156	12,025	642	286	2,885	1,739	3,411	348	820	2,013,575	581,780	298,330	128,330
Nodaway township	280	23,735	11,182	1,568	147	2,714	1,475	5,354	223	1,072	2,210,670	733,885	435,486	119,965
Platte township	257	33,925	18,310	2,245	300	8,653	1,818	498	1,014	887	3,055,617	594,035	318,040	118,001
Rochester township	273	33,878	17,100	1,510	643	6,370	4,283	2,728	363	881	2,951,880	899,770	452,918	149,988
<b>Atchison County</b>	<b>1,613</b>	<b>323,972</b>	<b>179,732</b>	<b>40,543</b>	<b>5,487</b>	<b>63,004</b>	<b>19,689</b>	<b>8,669</b>	<b>3,593</b>	<b>12,305</b>	<b>38,233,600</b>	<b>6,658,869</b>	<b>3,378,739</b>	<b>1,713,334</b>
Benton township	54	8,710	2,690	3,014	535	1,746	173	48	40	264	840,100	187,200	93,400	62,720
Buchanan township	103	21,246	10,547	4,066	29	2,023	983	2,116	93	1,378	2,221,145	361,100	184,545	105,620
Clark township	281	45,292	29,713	9,635	1,656	7,271	2,933	472	1,011	2,169	4,717,638	1,041,535	483,765	203,177
Clay township	300	26,698	14,494	2,230	213	4,381	1,826	1,424	435	1,695	3,223,869	749,949	400,400	140,060
Collfax township	83	26,392	15,022	1,756	241	8,592	116	131	47	487	2,964,330	359,690	205,650	121,665
Dale township	184	47,492	28,910	2,695	513	12,290	287	1,572	128	1,187	5,430,625	822,060	400,650	230,844
Lincoln township	234	49,594	31,856	3,244	999	9,773	1,082	1,344	100	1,506	6,337,479	1,009,440	471,089	281,384
Nishnabotna township	95	14,450	6,253	4,273	274	1,488	830	73	815	444	1,461,634	247,600	188,850	81,550
Polk township	196	38,324	23,631	2,123	970	7,593	1,870	613	419	1,105	4,428,785	902,400	485,050	225,730
Tarkio township	122	34,061	20,887	3,377	372	6,927	284	681	184	1,319	4,852,820	717,705	304,600	216,630
Templeton township	66	11,793	4,499	4,710	122	1,010	155	195	311	761	1,375,075	231,620	111,130	74,370
<b>Audrain County</b>	<b>2,197</b>	<b>391,225</b>	<b>191,898</b>	<b>7,894</b>	<b>46,434</b>	<b>88,677</b>	<b>30,453</b>	<b>12,842</b>	<b>2,489</b>	<b>11,998</b>	<b>18,049,857</b>	<b>6,324,702</b>	<b>3,539,978</b>	<b>1,170,744</b>
Calve township	389	69,518	39,499	2,434	9,758	16,992	3,586	651	505	2,133	2,582,437	800,265	440,808	143,087
Lincoln township	187	33,051	17,571	1,251	3,493	7,686	1,149	598	50	1,352	1,311,825	372,750	216,450	75,426
Loutre township	296	33,613	19,460	84	2,417	8,628	375	243	860	946	2,035,269	731,085	449,400	124,985
Prairie township	226	46,790	25,179	1,019	2,147	12,393	3,654	1,125	141	1,232	2,218,440	768,800	516,130	139,415
Sailing township	272	44,992	23,489	739	4,069	11,479	3,552	286	85	1,179	2,194,266	784,547	390,500	182,978
Salt River township	510	87,696	38,182	863	13,475	18,774	12,230	1,378	336	2,618	4,563,995	1,766,535	953,515	292,435
Wilson township	497	79,115	37,448	1,434	11,651	12,165	6,016	8,651	512	1,838	3,123,635	1,100,120	573,575	212,419
<b>Barry County</b>	<b>3,391</b>	<b>376,781</b>	<b>111,163</b>	<b>2,015</b>	<b>22,299</b>	<b>79,364</b>	<b>90,601</b>	<b>19,180</b>	<b>28,334</b>	<b>23,155</b>	<b>18,430,649</b>	<b>3,947,750</b>	<b>2,371,501</b>	<b>734,247</b>
Ash township	153	13,922	2,432	37	1,125	1,836	5,823	458	1,661	550	237,130	65,540	38,950	11,970
Butterfield township	122	8,224	4,008	37	582	2,447	716	123	269	42	545,900	169,650	102,960	27,305
Capps Creek township	136	17,566	8,413	311	1,440	4,109	603	610	1,188	886	853,815	191,500	119,850	45,485
Carpenters township	95	10,033	4,810	60	1,176	2,142	373	242	468	962	494,830	153,300	88,800	47,025
Crane Creek township	124	14,717	3,821	51	232	5,272	3,707	732	301	601	516,056	147,475	87,175	36,625
Exeter township	175	16,380	5,562	97	791	5,329	2,598	404	891	708	898,750	292,900	183,325	45,204
Fiat Creek township	326	36,396	9,831	81	2,242	7,648	5,507	1,223	5,646	1,220	1,598,350	519,710	324,950	90,915
Jenkins township	116	17,105	3,189	184	938	3,118	8,034	58	725	749	344,400	97,720	58,310	24,925
King Prairie township	140	15,676	6,194	74	1,365	1,483	1,628	3,240	781	921	550,020	184,400	105,840	24,845
Liberty township	239	22,644	6,254	100	708	4,423	7,106	1,737	729	937	729,320	191,840	112,830	44,662
McDonald township	214	20,847	4,827	44	2,474	3,475	5,129	2,384	1,295	919	654,370	188,325	110,617	30,791
Mineral township	186	24,806	5,275	72	345	2,476	6,378	491	3,732	6,037	507,270	134,745	87,535	25,180
Monett township	103	10,571	4,489	47	832	2,841	1,283	301	277	501	746,160	214,625	124,708	35,491
Mountain township	191	11,642	2,037	50	1,096	2,511	2,443	350	626	2,456	181,820	58,500	37,425	9,770
Ozark township	136	15,061	4,903	199	63	4,706	3,613	430	573	489	379,220	95,060	55,750	13,400
Pioneer township	51	5,983	2,622	18	859	2,816	417	209	272	707	270,700	85,300	47,000	15,183
Pleasant Ridge township	143	12,841	4,274	18	859	2,816	417	209	272	707	270,700	85,300	47,000	15,183
Purdy township	126	19,573	6,966	258	535	2,387	5,74	147	865	275	528,850	154,945	81,951	30,750
Roaring River township	68	11,454	1,928	40	285	2,912	3,929	1,166	1,147	3,258	421,100	131,775	65,980	38,185
Sugar Creek township	136	14,688	3,233	83	1,141	1,666	4,610	1,624	1,617	714	446,600	165,225	100,675	21,295
Washburn township	137	13,731	4,540	97	1,157	2,445	2,233	212	526	2,008	571,905	150,600	86,250	19,940
Wheaton township	114	16,961	4,110	10	285	3,878	373	725	849	344	513,250	154,400	94,450	14,936
White River township	118	20,976	4,146	21	1,723									

# AGRICULTURE—MISSOURI

331

NUMBER OF FARMS, FARM ACREAGE, AND SPECIFIED FARM VALUES, BY COUNTIES AND MINOR CIVIL DIVISIONS: 1930—Continued

COUNTY AND MINOR CIVIL DIVISION	Number of farms April 1, 1930	ALL LAND IN FARMS, APRIL 1, 1930, CLASSIFIED ACCORDING TO USE IN 1929									SPECIFIED FARM VALUES, APRIL 1, 1930			
		All land in farms (acres)	Crop land			Pasture land			Wood-land not used for pasture (acres)	All other land in farms (acres)	Farm land and buildings (dollars)	All farm buildings (dollars)	Farmers' dwellings (dollars)	Farm implements and machinery (dollars)
			Crops harvested (acres)	Crop failure (acres)	Idle or fallow (acres)	Plow-able (acres)	Wood-land (acres)	All other (acres)						
<b>Barton County—Continued.</b>														
Ozark township.....	121	14,299	7,941	134	1,508	911	311	3,470	32	592	582,030	177,875	112,570	39,460
Ricebland township.....	206	30,854	17,632	250	3,016	2,976	372	4,940	617	1,031	1,456,886	426,610	218,450	104,181
South West township.....	125	23,869	14,204	1,278	1,101	1,547	776	3,458	217	1,228	921,510	205,445	91,520	60,757
Union township.....	136	20,508	9,843	104	2,143	1,858	2,841	2,558	94	1,067	813,035	229,685	127,800	52,005
<b>Bates County.....</b>	<b>3,381</b>	<b>506,874</b>	<b>251,648</b>	<b>14,759</b>	<b>26,949</b>	<b>109,467</b>	<b>50,824</b>	<b>43,350</b>	<b>9,565</b>	<b>20,318</b>	<b>28,445,391</b>	<b>7,462,639</b>	<b>4,108,090</b>	<b>1,791,523</b>
Charlotte township.....	145	22,504	12,334	303	1,407	4,994	1,335	987	322	822	1,301,850	289,900	158,605	96,585
Deepwater township.....	150	20,736	11,621	277	1,118	6,164	783	871	233	769	1,038,782	333,755	184,775	71,460
Deer Creek township.....	139	19,843	10,467	784	1,836	3,985	1,438	336	109	828	1,365,255	381,150	200,100	99,105
East Boone township.....	147	20,672	8,996	1,286	1,873	4,781	924	1,009	349	1,454	1,004,605	287,364	162,675	49,018
Elkhart township.....	162	25,090	12,713	348	2,679	4,637	1,222	1,707	279	1,585	1,212,885	236,480	131,700	75,085
Grand River township.....	81	16,441	7,724	542	1,612	4,155	634	396	604	574	1,039,980	193,060	101,900	57,270
Homer township.....	136	18,899	10,232	628	1,433	3,658	1,769	1,146	22	681	1,037,313	246,255	138,550	57,570
Howard township.....	149	22,548	11,742	405	931	3,964	78	4,657	12	741	1,355,120	293,800	164,500	69,420
Hudson township.....	177	27,496	14,336	217	1,415	7,392	1,773	817	623	829	1,539,630	511,580	287,745	100,640
Lone Oak township.....	151	20,266	8,246	1,466	2,018	4,366	2,184	617	458	799	1,332,490	296,550	149,450	68,367
Mingo township.....	109	14,729	5,912	567	1,401	1,091	1,262	3,279	672	739	977,665	187,890	98,200	32,495
Mound township.....	122	20,809	11,737	313	561	6,605	470	565	65	532	1,374,530	360,000	230,960	75,845
Mount Pleasant township.....	194	10,382	9,938	492	760	4,668	1,624	1,397	107	396	1,833,350	673,990	362,600	96,360
New Home township.....	152	25,959	13,311	23	15	1,888	3,113	5,185	833	1,591	1,130,651	237,745	153,400	66,865
Osage township.....	188	30,415	12,829	979	2,962	5,666	2,151	3,797	1,001	1,030	1,822,010	558,790	311,400	104,750
Pleasant Gap township.....	202	28,447	15,377	410	529	3,462	1,428	5,359	771	1,111	1,491,110	439,160	262,700	137,827
Prairie township.....	85	14,551	6,107	1,624	972	2,911	1,980	85	392	458	658,925	176,575	92,610	39,010
Rockville township.....	93	12,954	5,771	647	818	2,837	497	728	1,380	276	808,755	208,910	115,825	42,595
Shawnee township.....	117	19,614	9,755	283	569	5,194	732	2,139	252	690	975,479	185,400	62,650	42,595
Spruce township.....	161	20,860	10,750	333	2,291	5,692	516	541	235	592	1,043,490	293,150	156,675	48,502
Summit township.....	127	22,484	11,674	504	755	5,971	1,076	1,788	163	553	1,213,650	280,150	154,600	78,032
Walnut township.....	149	24,604	12,023	1,566	15	6,336	1,919	836	383	1,526	1,153,870	252,375	144,100	50,060
West Boone township.....	114	18,263	8,198	372	738	4,928	593	2,839	118	497	829,221	241,080	135,470	52,458
West Point township.....	131	19,288	9,957	383	441	3,882	965	2,275	122	1,233	1,207,445	306,150	169,650	86,328
<b>Benton County.....</b>	<b>2,045</b>	<b>371,868</b>	<b>118,486</b>	<b>2,544</b>	<b>12,177</b>	<b>42,445</b>	<b>142,567</b>	<b>29,782</b>	<b>15,199</b>	<b>11,685</b>	<b>14,688,227</b>	<b>3,896,980</b>	<b>2,322,491</b>	<b>805,573</b>
Alexander township.....	201	37,518	9,533	258	707	3,982	18,384	2,756	916	982	1,177,165	279,880	165,335	51,167
Cole township.....	175	36,237	6,724	372	774	1,380	21,352	1,447	2,808	1,380	991,775	259,450	149,579	52,141
Fristoe township.....	220	38,055	9,928	317	1,038	3,193	19,659	2,849	404	689	1,047,970	244,750	146,850	44,350
Landsey township.....	250	38,048	10,944	164	2,062	4,474	18,323	1,068	2,523	1,463	1,664,880	490,375	287,180	84,990
Tom township.....	130	21,021	5,790	278	1,717	4,151	9,207	406	1,705	767	888,530	173,375	101,625	33,785
Union township.....	213	54,232	10,286	118	1,722	4,171	31,028	3,196	1,980	1,721	628,295	171,890	98,155	43,005
White township.....	470	69,326	35,969	631	2,730	16,098	5,530	3,923	1,509	2,936	4,314,072	1,444,425	660,545	273,400
Williams township.....	386	77,431	20,304	406	1,427	7,959	22,084	11,090	3,354	1,767	3,675,520	1,151,135	513,252	223,045
<b>Bollinger County.....</b>	<b>2,135</b>	<b>281,326</b>	<b>83,877</b>	<b>3,715</b>	<b>13,684</b>	<b>39,559</b>	<b>41,877</b>	<b>12,507</b>	<b>73,022</b>	<b>13,355</b>	<b>5,636,038</b>	<b>1,004,750</b>	<b>1,117,090</b>	<b>398,502</b>
Crooked Creek township.....	266	40,192	9,654	160	1,843	9,007	6,392	586	11,692	858	572,620	211,970	114,805	40,600
Fillmore township.....	128	21,907	6,110	23	1,224	877	1,810	146	12,548	699	330,797	103,900	68,330	24,575
Liberty township.....	314	43,258	13,890	622	1,676	3,393	4,318	2,326	15,220	1,613	907,060	308,230	177,680	53,990
Lorance township.....	454	49,518	13,863	506	3,436	6,543	8,532	1,778	12,465	2,355	1,236,660	437,780	279,555	83,491
Scopus township.....	274	35,983	13,510	279	969	5,524	8,347	4,951	1,072	1,091	513,846	291,405	159,225	38,446
Union township.....	178	20,331	7,139	16	1,667	4,835	4,972	1,699	4,700	1,333	459,490	181,795	106,175	55,355
Wayne township.....	327	35,065	11,428	1,896	1,814	2,823	3,471	452	10,997	3,184	654,000	229,755	135,995	36,630
Whitewater township.....	194	28,072	8,983	213	1,115	6,557	4,135	599	4,328	2,142	622,225	244,855	121,145	68,426
<b>Boone County.....</b>	<b>2,695</b>	<b>366,259</b>	<b>121,988</b>	<b>10,202</b>	<b>28,623</b>	<b>99,808</b>	<b>45,485</b>	<b>23,388</b>	<b>17,275</b>	<b>19,478</b>	<b>16,997,693</b>	<b>3,293,635</b>	<b>3,058,907</b>	<b>782,941</b>
Bourbon township.....	332	43,472	14,506	1,855	3,729	9,415	5,254	2,886	2,544	3,283	1,378,245	333,915	219,812	61,045
Cedar township.....	812	105,649	32,835	3,700	6,910	26,032	16,519	3,834	9,401	6,417	4,313,322	1,176,190	650,460	219,995
Centralia township.....	115	15,214	5,639	471	3,643	4,233	449	196	248	335	994,020	294,300	170,350	35,290
Columbia township.....	441	61,811	21,190	805	5,659	19,387	6,720	4,890	1,148	2,012	4,176,335	1,414,875	872,000	164,627
Cane township.....	353	54,890	19,816	2,145	2,998	12,522	7,367	6,312	1,196	3,034	3,259,335	970,065	533,640	151,989
Missouri township.....	332	44,095	14,786	149	2,127	12,252	7,056	3,442	1,550	2,733	1,511,935	553,075	312,230	86,320
Perche township.....	310	41,108	13,713	1,077	3,557	15,967	2,126	1,828	1,188	1,658	1,364,801	551,205	290,815	63,705
<b>Buchanan County.....</b>	<b>2,355</b>	<b>228,646</b>	<b>118,747</b>	<b>17,878</b>	<b>5,496</b>	<b>33,687</b>	<b>23,215</b>	<b>16,265</b>	<b>4,000</b>	<b>9,458</b>	<b>28,777,688</b>	<b>6,791,235</b>	<b>4,085,300</b>	<b>1,219,464</b>
Agency township.....	101	10,733	4,970	1,035	510	1,813	1,864	121	103	307	1,047,105	230,075	141,885	26,615
Bloomington township.....	180	21,354	9,367	682	921	4,120	1,502	48	783	2,189,645	568,995	342,000	168,318	
Center township.....	259	20,364	10,723	413	377	2,840	3,357	1,477	471	709	2,836,620	695,245	437,110	97,936
Crawford township.....	189	21,072	13,481	304	165	1,819	1,515	2,625	778	778	2,127,487	424,980	267,050	60,241
Jackson township.....	122	13,802	6,400	222	739	2,582	1,406	2,033	139	279	1,197,490	196,255	108,755	52,140
Lake township.....	18	3,707	1,983	967	5	274	565	114	264	875	3,866,795	40,210	24,000	22,580
Marion township.....	266	29,683	16,133	2,302	280	4,529	2,016	679	875	3,866,795	855,790	402,430	154,120	
Platte township.....	128	18,672	8,754	820	623	4,567	411	2,957	43	497	1,563,480	185,400	107,875	70,405
Rush township.....	128	13,397	7,045	420	630	869	1,296	304	404	908	1,487,310	330,325	185,800	53,590
Tremont township.....	152	22,734	12,946	1,094	373	3,416	2,654	1,760						

AGRICULTURE—MISSOURI

NUMBER OF FARMS, FARM ACREAGE, AND SPECIFIED FARM VALUES, BY COUNTIES AND MINOR CIVIL DIVISIONS: 1930—Continued

COUNTY AND MINOR CIVIL DIVISION	Number of farms April 1, 1930	ALL LAND IN FARMS, APRIL 1, 1930, CLASSIFIED ACCORDING TO USE IN 1929									SPECIFIED FARM VALUES, APRIL 1, 1930				
		All land in farms (acres)	Crop land				Pasture land			Wood-land not used for pasture (acres)	All other land in farms (acres)	Farm land and buildings (dollars)	All farm buildings (dollars)	Farmers' dwellings (dollars)	Farm implements and machinery (dollars)
			Crops harvested (acres)	Crop failure (acres)	Idle or fallow (acres)	Plow-able (acres)	Wood-land (acres)	All other (acres)							
<b>Caldwell County</b> .....	<b>1,820</b>	<b>365,642</b>	<b>126,773</b>	<b>5,512</b>	<b>10,071</b>	<b>87,895</b>	<b>14,672</b>	<b>9,338</b>	<b>2,699</b>	<b>8,683</b>	<b>18,155,037</b>	<b>5,011,800</b>	<b>2,757,875</b>	<b>883,075</b>	
Breckenridge township.....	165	20,782	9,334	598	372	2,608	520	284	10	148	1,455,422	295,005	205,180	56,315	
Davis township.....	238	25,435	12,062	588	982	7,369	915	647	179	693	1,999,365	481,935	284,175	80,255	
Fairview township.....	124	22,114	10,488	1,063	743	8,209	624	399	111	477	1,597,017	376,635	155,750	60,555	
Gesmer township.....	151	21,826	12,540	25	236	8,334	970	1,721	97	903	1,720,700	552,300	283,700	122,110	
Grant township.....	150	21,442	9,822	61	2,031	7,022	744	1,325	93	344	1,408,425	437,150	271,300	68,040	
Hamilton township.....	173	22,482	11,153	137	1,573	6,562	453	1,080	316	1,267	1,771,478	751,175	426,860	71,155	
Kidder township.....	168	23,130	11,797	231	1,696	8,512	2,565	776	246	997	1,531,330	447,325	234,800	61,641	
Kingston township.....	151	21,752	9,674	631	771	6,230	3,106	552	321	464	1,485,945	293,050	155,225	79,470	
Lincoln township.....	139	22,432	11,814	90	791	7,348	973	530	256	630	1,668,230	429,075	246,775	99,219	
Mirabile township.....	139	22,434	10,220	555	771	7,217	1,616	1,085	185	785	1,127,260	274,450	139,780	49,020	
New York township.....	133	22,321	10,250	1,205	542	5,390	1,979	463	713	1,779	1,376,385	431,750	217,400	90,850	
Rockford township.....	128	21,493	7,619	420	250	12,153	207	476	172	196	947,400	241,950	126,980	44,336	
<b>Callaway County</b> .....	<b>2,759</b>	<b>443,372</b>	<b>132,818</b>	<b>8,580</b>	<b>46,039</b>	<b>78,232</b>	<b>77,764</b>	<b>45,945</b>	<b>36,522</b>	<b>15,402</b>	<b>15,941,108</b>	<b>5,491,497</b>	<b>3,212,714</b>	<b>792,817</b>	
Auxvasse township.....	270	45,485	9,696	976	3,020	6,074	9,050	8,333	6,142	1,411	1,233,650	446,000	240,375	80,331	
Bourbon township.....	151	21,967	8,910	349	2,428	6,183	3,042	2,947	524	584	886,655	360,500	204,100	44,340	
Caldwell township.....	87	13,247	4,055	89	1,195	2,703	3,448	1,086	2,363	308	343,790	124,810	85,875	23,379	
Calwood township.....	96	18,695	4,911	465	1,974	1,893	3,862	2,643	2,297	1,650	406,682	162,800	91,450	21,700	
Cedar township.....	146	23,986	7,815	75	2,018	5,593	4,027	1,469	2,431	708	648,125	273,475	157,000	37,690	
Cleveland township.....	112	17,646	7,549	609	2,331	3,334	283	4,759	109	744	505,850	210,475	117,215	35,588	
Cote Sans Dessein twp.....	205	23,962	8,377	1,193	2,620	1,024	2,292	4,759	1,643	1,643	1,248,050	293,060	159,885	62,883	
Fulton township.....	432	60,709	13,432	1,363	3,643	3,628	3,199	1,669	5,652	2,009	2,254,911	979,200	615,025	110,215	
Guthrie township.....	84	11,311	3,642	90	428	3,199	1,114	1,114	151	800	359,970	156,175	87,000	13,685	
Jackson township.....	209	36,581	12,941	364	5,449	10,575	4,792	597	1,119	744	1,551,628	470,425	298,918	49,415	
Liberty township.....	146	24,795	9,647	253	5,529	5,600	2,635	206	268	567	745,597	328,412	185,106	52,245	
McCredie township.....	103	23,430	7,993	188	2,669	6,632	2,411	251	91	505	986,464	418,550	221,020	47,422	
Nine Mile Prairie twp.....	154	36,052	7,911	153	5,524	7,085	10,298	1,122	3,277	682	855,831	262,565	171,300	33,790	
Round Prairie township.....	192	15,971	5,193	209	2,355	3,053	3,209	590	2,072	293	418,550	182,450	106,300	25,560	
St. Aubert township.....	155	23,986	6,047	598	2,373	1,257	6,019	4,343	497	497	808,700	254,890	138,300	46,411	
Shamrock township.....	136	24,222	6,462	768	729	4,804	6,116	3,692	605	936	537,795	206,060	124,050	17,510	
Summit township.....	172	29,960	9,567	431	1,673	1,969	7,299	2,852	4,448	1,221	1,459,200	360,450	201,795	87,387	
<b>Camden County</b> .....	<b>1,483</b>	<b>395,695</b>	<b>50,193</b>	<b>2,110</b>	<b>4,946</b>	<b>36,977</b>	<b>120,546</b>	<b>11,894</b>	<b>33,781</b>	<b>5,156</b>	<b>6,837,895</b>	<b>1,637,848</b>	<b>1,070,236</b>	<b>331,395</b>	
Adair township.....	202	46,679	8,546	462	1,061	4,145	20,569	4,895	5,725	676	879,365	181,910	109,290	39,682	
Angelize township.....	355	55,326	10,304	265	3,257	12,559	22,738	3,056	4,751	766	1,405,575	337,900	219,160	62,441	
Jackson township.....	130	25,632	5,857	32	579	4,321	12,774	430	1,031	47	639,350	174,010	124,500	25,440	
Jasper township.....	133	17,955	3,899	558	201	1,501	7,599	538	3,405	294	433,560	161,875	100,730	48,185	
Osage township.....	246	49,613	8,556	531	1,681	5,862	23,507	981	7,567	1,348	1,782,210	470,223	313,130	86,712	
Russell township.....	246	41,732	8,048	193	1,514	3,771	22,646	737	3,539	1,305	759,015	204,845	119,201	42,369	
Warren township.....	151	30,407	4,425	129	972	4,818	10,893	1,257	7,393	720	638,930	117,885	75,225	26,066	
<b>Cape Girardeau County</b> .....	<b>2,569</b>	<b>312,490</b>	<b>118,189</b>	<b>9,176</b>	<b>25,033</b>	<b>63,075</b>	<b>28,659</b>	<b>9,247</b>	<b>43,031</b>	<b>16,689</b>	<b>13,711,440</b>	<b>5,049,117</b>	<b>2,854,916</b>	<b>832,978</b>	
Apple Creek township.....	405	53,187	20,821	385	3,704	14,087	3,879	1,807	5,933	2,771	2,042,460	757,040	393,355	143,316	
Byrd township.....	313	37,890	16,929	798	2,081	9,712	3,253	1,904	1,872	1,887	2,145,853	839,705	473,725	158,894	
Cape Girardeau township.....	260	28,732	13,331	512	3,247	4,475	1,725	635	2,816	1,711	2,463,515	879,080	578,185	133,900	
Hickel township.....	246	31,995	12,954	2,388	3,549	4,523	1,651	356	4,436	2,345	1,367,796	499,575	288,975	103,389	
Kidder township.....	146	18,044	5,632	610	1,484	2,946	1,940	1,441	2,404	1,507	459,390	188,255	113,815	30,908	
Liberty township.....	109	13,472	4,138	1,135	1,372	1,709	1,123	585	2,283	1,136	369,090	148,130	77,100	27,860	
Randol township.....	288	34,904	10,140	907	2,812	5,714	6,062	1,111	6,627	1,501	1,189,020	457,275	258,610	98,161	
Shawnee township.....	400	48,847	16,251	690	2,156	11,351	2,386	1,426	12,550	2,037	1,848,659	792,212	412,051	133,530	
Welch township.....	216	25,169	11,437	1,247	3,695	2,569	2,712	212	2,584	713	1,090,995	262,480	141,600	50,548	
Whitewater township.....	156	20,960	7,423	204	983	5,998	3,298	870	1,426	1,015	699,001	231,275	118,100	52,412	
<b>Carroll County</b> .....	<b>2,786</b>	<b>404,514</b>	<b>207,264</b>	<b>14,083</b>	<b>25,838</b>	<b>105,409</b>	<b>15,626</b>	<b>14,866</b>	<b>5,835</b>	<b>15,471</b>	<b>31,685,097</b>	<b>7,015,943</b>	<b>3,990,695</b>	<b>1,471,155</b>	
Carrollton township.....	173	23,193	9,879	540	694	9,054	820	1,042	198	966	2,164,722	739,050	440,650	103,303	
Cherry Valley township.....	54	10,247	6,602	987	1,028	984	79	38	22	497	1,017,300	140,050	72,425	52,430	
Combs township.....	165	20,419	10,105	149	1,355	6,367	475	1,289	86	593	1,796,050	441,200	261,375	70,980	
Dewitt township.....	121	16,097	7,481	1,789	1,599	5,324	600	575	963	676	1,177,675	188,850	120,000	18,210	
Egypt township.....	135	22,964	14,321	276	3,372	3,775	169	25	182	734	2,517,355	451,655	246,750	124,354	
Eugene township.....	180	19,116	11,808	1,504	287	3,205	1,410	261	337	1,284	1,615,955	248,233	159,870	84,887	
Fairfield township.....	142	21,352	10,730	293	639	7,681	4,446	718	244	609	1,383,430	335,945	203,725	85,197	
Hill township.....	145	20,241	7,417	99	1,622	3,691	3,064	35	1,329	1,307	825,650	204,525	118,550	21,830	
Hurricane township.....	214	26,692	16,149	514	1,948	2,601	1,007	6,188	288	807	1,804,530	570,780	283,605	103,163	
Leslie township.....	164	21,662	10,157	97	1,395	6,389	1,856	634	370	381	1,139,130	284,400	167,065	38,735	
Miami township.....	37	2,623	553	39	954	813	.....	45	133	45	141,410	33,250	25,980	1,020	
Moos Creek township.....	103	21,943	12,750	1,154	2,709	2,209	21	775	60	1,170	2,630,000	337,305	160,900	110,322	
Prairie township.....	117	11,529	10,729	325	1,157	7,508	411	412	315	641	1,690,690	370,250	203,755	109,815	
Ridge township.....	133	23,221	11,159	322	2,111	7,352	963	545	156	583	1,836,785	398,500	218,275	74,976	
Rockford township.....	82	7,787	3,863	961	1,736	782	177	18	135	57	876,575	138,100	75,400	26,370	
Smith township.....	42	3,124	819	1											



# AGRICULTURE—MISSOURI

333

NUMBER OF FARMS, FARM ACREAGE, AND SPECIFIED FARM VALUES, BY COUNTIES AND MINOR CIVIL DIVISIONS: 1930—Continued

COUNTY AND MINOR CIVIL DIVISION	Number of farms April 1, 1930	ALL LAND IN FARMS, APRIL 1, 1930, CLASSIFIED ACCORDING TO USE IN 1929								SPECIFIED FARM VALUES, APRIL 1, 1930				
		All land in farms (acres)	Crop land			Pasture land			Wood-land not used for pasture (acres)	All other land in farms (acres)	Farm land and buildings (dollars)	All farm buildings (dollars)	Farmers' dwellings (dollars)	Farm implements and machinery (dollars)
			Crops harvested (acres)	Crop failure (acres)	Idle or fallow (acres)	Plow-able (acres)	Wood-land (acres)	All other (acres)						
<b>Cass County</b> .....	<b>3,021</b>	<b>416,028</b>	<b>172,288</b>	<b>23,329</b>	<b>31,146</b>	<b>105,914</b>	<b>31,749</b>	<b>28,856</b>	<b>6,365</b>	<b>10,391</b>	<b>34,841,203</b>	<b>9,496,899</b>	<b>4,773,845</b>	<b>1,892,292</b>
Austin township.....	203	29,183	11,455	2,280	1,703	6,932	2,391	3,003	524	895	1,758,640	490,295	293,950	125,757
Big Creek township.....	159	21,445	8,964	1,650	987	4,976	1,838	1,976	345	670	2,047,175	473,750	267,700	81,700
Camp Branch township.....	259	32,006	15,419	1,057	2,536	6,827	2,309	2,341	513	1,004	2,674,907	829,650	403,420	192,099
Coldwater township.....	126	20,929	7,479	959	2,114	6,881	1,208	1,529	174	585	1,259,390	304,200	165,460	81,210
Dayton township.....	142	19,755	7,505	1,280	1,355	5,288	1,079	1,236	467	1,543	1,226,917	339,000	164,050	65,809
Dolan township.....	143	22,254	8,811	1,997	628	4,251	3,190	2,129	767	481	2,066,386	481,375	215,550	128,890
Everett township.....	140	21,563	9,942	1,728	2,082	5,374	1,059	1,943	411	2,033	1,109,935	314,410	157,295	88,935
Grand River township.....	314	38,999	15,332	3,083	4,359	7,270	5,463	2,108	479	905	3,403,630	990,990	514,750	215,416
Indar township.....	155	22,320	9,223	1,408	2,062	785	1,856	299	304	562	1,733,505	483,220	272,100	107,958
Mount Pleasant township.....	148	16,218	7,734	158	785	5,221	1,152	567	135	466	2,282,255	557,200	309,400	84,125
Peculiar township.....	154	22,029	8,073	2,954	916	4,924	2,063	1,957	283	899	1,820,515	520,355	293,430	111,234
Pleasant Hill township.....	179	17,296	7,879	219	976	4,427	808	2,134	137	716	1,658,665	551,875	357,735	67,924
Polk township.....	241	31,777	12,047	2,113	2,228	11,424	860	1,674	230	1,111	2,593,170	742,460	373,275	122,066
Raymore township.....	121	21,524	10,342	516	893	6,635	201	2,096	-----	841	3,196,098	1,153,006	320,000	83,569
Sherman township.....	156	22,982	8,755	1,149	2,520	4,156	2,092	1,989	777	1,544	1,232,355	314,985	174,109	77,370
Union township.....	151	19,113	7,654	1,066	1,066	5,560	1,747	1,029	337	833	1,529,250	407,375	222,060	85,505
West Dolan township.....	103	15,779	6,627	532	1,186	4,737	1,252	735	353	357	699,610	255,390	151,050	54,375
West Peculiar township.....	127	20,858	10,047	680	1,670	5,165	1,190	1,101	89	916	1,957,829	367,665	194,240	97,450
<b>Cedar County</b> .....	<b>2,132</b>	<b>284,827</b>	<b>98,882</b>	<b>1,814</b>	<b>10,226</b>	<b>46,823</b>	<b>63,752</b>	<b>28,841</b>	<b>8,051</b>	<b>6,498</b>	<b>8,420,185</b>	<b>2,320,360</b>	<b>1,318,245</b>	<b>477,543</b>
Benton township.....	293	42,141	14,349	64	2,777	5,476	8,366	8,078	1,959	1,072	1,040,870	273,040	171,210	60,845
Box township.....	417	45,025	21,297	166	1,271	4,058	5,941	9,350	1,359	1,589	1,847,776	578,600	358,500	128,676
Cedar township.....	193	21,729	10,358	635	700	2,296	6,942	2,301	177	420	669,139	178,890	105,890	41,535
Jefferson township.....	253	27,458	8,610	178	1,740	8,213	9,909	2,114	215	373	777,550	259,350	146,100	52,950
Linn township.....	478	62,324	21,764	326	1,781	10,100	20,123	5,155	1,722	1,353	1,979,880	518,400	287,875	99,490
Madison township.....	277	32,187	11,519	102	665	12,280	6,243	372	332	674	1,173,670	249,885	110,789	27,039
Washington township.....	241	33,963	10,985	343	1,286	4,400	10,228	3,571	2,187	963	951,500	264,195	139,420	66,988
<b>Chariton County</b> .....	<b>2,927</b>	<b>419,900</b>	<b>181,704</b>	<b>27,577</b>	<b>33,122</b>	<b>84,967</b>	<b>30,726</b>	<b>34,061</b>	<b>10,399</b>	<b>27,344</b>	<b>25,166,517</b>	<b>6,194,695</b>	<b>3,333,615</b>	<b>1,398,706</b>
Bee Branch township.....	229	31,972	11,739	992	783	3,916	2,204	9,090	800	2,448	1,232,485	374,770	206,835	56,355
Bowling Green township.....	121	18,348	9,797	1,767	442	2,456	587	8,900	659	1,811	1,647,399	380,550	182,825	134,722
Bruswick township.....	348	41,819	17,509	4,899	1,399	5,249	2,829	6,994	462	2,478	2,445,885	721,580	408,050	171,640
Chariton township.....	147	19,042	9,008	1,460	903	1,459	2,065	826	993	2,368	1,557,298	368,184	211,925	95,907
Clark township.....	179	22,070	8,506	217	1,820	6,145	2,169	2,366	214	613	894,110	212,550	117,785	28,240
Cockrell township.....	159	20,162	7,694	561	1,251	6,824	1,870	321	958	473	924,950	248,655	146,725	68,505
Cunningham township.....	118	29,223	11,632	2,077	3,541	5,730	1,450	1,232	670	2,891	1,984,120	362,980	202,900	86,325
Keytesville township.....	345	40,401	18,659	2,735	1,785	9,776	2,680	1,370	972	2,424	2,348,120	537,150	272,025	113,055
Mendon township.....	120	20,009	9,851	2,520	1,166	3,629	1,624	1,261	138	520	1,476,810	268,315	140,100	65,537
Missouri township.....	77	10,638	2,921	3,845	607	370	176	78	970	1,671	654,155	145,350	79,875	56,645
Musselfork township.....	148	22,130	8,024	281	2,120	7,987	2,463	729	151	375	935,245	273,375	153,890	49,551
Salisbury township.....	370	50,086	25,116	2,085	2,122	9,892	5,011	2,554	1,264	2,042	3,361,487	1,005,114	538,405	190,581
Salt Creek township.....	138	23,425	10,529	550	872	7,026	1,875	787	908	608	1,219,385	294,250	137,500	74,415
Triplet township.....	118	22,080	9,234	2,045	1,035	2,096	1,143	1,730	95	4,712	1,661,055	313,475	138,525	57,622
Wayland township.....	175	20,969	10,135	729	2,008	4,681	674	288	959	895	1,162,960	296,315	160,425	66,350
Yellow Creek township.....	135	27,528	11,440	514	1,268	7,731	2,066	3,595	267	645	1,653,602	391,802	212,825	83,350
<b>Christian County</b> .....	<b>2,407</b>	<b>255,346</b>	<b>74,378</b>	<b>744</b>	<b>9,795</b>	<b>85,346</b>	<b>46,643</b>	<b>7,909</b>	<b>21,194</b>	<b>9,339</b>	<b>10,514,424</b>	<b>3,407,757</b>	<b>1,933,205</b>	<b>680,623</b>
Bruner township.....	120	13,510	2,896	32	465	2,143	6,782	96	728	368	299,400	80,350	50,800	25,577
Chadwick township.....	83	9,766	1,933	60	1,252	3,188	159	159	2,544	630	178,350	58,675	34,370	12,590
East Benton township.....	64	7,868	1,671	7	141	1,674	2,486	1,125	359	405	168,775	47,225	28,815	9,850
Finley township.....	237	26,663	8,122	102	1,976	12,033	1,040	1,145	1,312	993	1,660,095	489,600	287,150	87,452
Garrison township.....	55	10,024	1,938	80	845	3,209	50	3,762	140	140	148,520	37,815	19,630	10,872
Lead Hill township.....	38	3,282	631	-----	68	354	835	294	1,089	101	42,865	12,550	7,855	3,900
Lincoln township.....	250	24,647	9,656	37	443	10,497	1,104	1,107	1,259	444	1,154,870	420,550	270,850	74,410
Linn township.....	141	12,817	4,053	2	109	5,992	1,357	175	209	420	512,335	153,600	94,009	31,350
Linn township.....	105	15,057	1,983	24	361	1,713	5,920	869	4,005	182	203,715	48,957	28,705	12,919
Logan township.....	55	6,362	2,231	-----	277	2,648	546	265	392	265	337,050	93,750	48,875	18,335
McCracken township.....	134	11,829	3,446	39	203	5,674	1,539	280	329	388	531,630	138,500	74,920	43,920
North Galloway township.....	198	18,657	4,354	6	696	8,732	3,335	584	226	654	778,000	235,425	169,300	42,910
Polk township.....	295	20,069	13,302	218	1,166	6,885	1,247	585	898	1,868	1,813,994	674,940	318,710	184,228
Porter township.....	238	22,930	7,322	123	2,053	8,913	1,348	520	858	1,211	1,306,450	408,195	239,100	74,145
Saneca township.....	26	3,905	749	-----	67	445	813	6	1,774	60	43,200	8,325	5,775	3,220
South Galloway township.....	157	21,451	3,992	77	809	8,301	6,546	547	818	301	572,920	146,050	70,950	28,700
Sparta township.....	169	13,230	3,947	12	444	5,294	2,312	143	559	518	624,885	220,450	144,725	37,105
West Benton township.....	72	8,479	2,186	65	345	1,951	3,036	454	169	323	287,400	72,800	44,975	11,150
<b>Clark County</b> .....	<b>1,748</b>	<b>275,013</b>	<b>112,921</b>	<b>13,894</b>	<b>9,370</b>	<b>63,701</b>	<b>33,118</b>	<b>24,731</b>	<b>6,274</b>	<b>11,504</b>	<b>13,794,300</b>	<b>3,576,295</b>	<b>2,014,750</b>	<b>764,225</b>
Clay township.....	182	27,908	6,836	5,532	2,283	2,727	1,097	6,090	230	3,113	1,539,725	308,200	156,800	117,080
Des Moines township.....	74	15,164	8,095	1,493	685	870	1,919	1,819	310	373	1,620,675	297,230	117,025	59,377
Folker township.....	143	29,699	12,5											

NUMBER OF FARMS, FARM ACREAGE, AND SPECIFIED FARM VALUES, BY COUNTIES AND MINOR CIVIL DIVISIONS: 1930—Continued

COUNTY AND MINOR CIVIL DIVISION	Number of farms April 1, 1930	ALL LAND IN FARMS, APRIL 1, 1930, CLASSIFIED ACCORDING TO USE IN 1929									SPECIFIED FARM VALUES, APRIL 1, 1930			
		All land in farms (acres)	Crop land			Pasture land			Wood-land not used for pasture (acres)	All other land in farms (acres)	Farm land and buildings (dollars)	All farm buildings (dollars)	Farmers' dwellings (dollars)	Farm implements and machinery (dollars)
			Crops harvested (acres)	Crop failure (acres)	Idle or fallow (acres)	Plow-able (acres)	Wood-land (acres)	All other (acres)						
<b>Clinton County</b> .....	<b>1,538</b>	<b>256,739</b>	<b>129,228</b>	<b>2,163</b>	<b>8,895</b>	<b>91,614</b>	<b>12,056</b>	<b>4,854</b>	<b>3,645</b>	<b>7,258</b>	<b>22,151,731</b>	<b>4,949,147</b>	<b>2,822,445</b>	<b>1,008,188</b>
Aitchison township.....	107	21,122	10,968	54	211	7,364	1,192	386	425	522	1,943,435	509,895	288,850	83,720
Clinton township.....	79	13,859	6,043	124	192	6,267	391	82	357	553	1,106,190	209,655	113,400	45,690
Concord township.....	192	44,762	21,030	404	691	18,538	1,496	236	497	810	4,474,187	706,180	452,825	174,140
Hardin township.....	183	23,850	12,458	403	744	6,715	1,393	521	313	1,303	2,065,580	444,800	290,805	96,572
Jackson township.....	150	23,290	10,932	293	921	7,822	1,747	523	408	677	1,635,575	455,250	249,100	98,275
Lafayette township.....	195	28,224	15,566	445	622	7,976	1,784	2,036	19	776	2,380,242	563,072	319,660	129,660
Lathrop township.....	225	46,422	21,561	296	1,291	13,718	2,073	270	539	794	3,538,955	605,050	310,900	163,396
Moreau township.....	187	30,969	16,182	96	190	12,869	4,467	236	11	1,017	2,755,810	578,295	317,450	116,720
Shoal township.....	240	30,355	14,488	171	1,343	9,354	2,373	544	1,076	806	2,242,777	786,350	479,455	104,145
<b>Cole County</b> .....	<b>1,487</b>	<b>318,697</b>	<b>66,162</b>	<b>5,461</b>	<b>12,119</b>	<b>32,484</b>	<b>55,431</b>	<b>19,993</b>	<b>11,936</b>	<b>15,118</b>	<b>10,930,830</b>	<b>3,787,255</b>	<b>2,065,365</b>	<b>713,877</b>
Clark township.....	319	52,102	12,231	820	2,072	13,214	13,523	4,072	3,833	4,337	1,830,070	489,475	266,000	95,865
Jefferson township.....	299	38,178	12,648	1,575	3,342	4,150	7,668	4,715	2,640	1,440	2,988,775	1,062,820	597,835	168,664
Liberty township.....	172	21,791	8,263	629	1,436	1,563	4,573	2,770	1,298	1,289	1,351,070	553,800	349,800	76,130
Marion township.....	174	27,400	8,763	976	2,351	3,971	3,966	4,462	1,699	1,272	1,197,500	361,240	137,680	84,190
Moreau township.....	282	34,371	12,522	622	910	8,078	7,521	2,622	1,787	5,209	1,766,900	651,505	334,840	137,668
Osage township.....	221	39,955	11,735	839	2,001	3,568	18,180	1,412	709	1,571	1,796,425	648,415	320,150	151,170
<b>Cooper County</b> .....	<b>2,264</b>	<b>326,417</b>	<b>146,987</b>	<b>7,266</b>	<b>14,193</b>	<b>77,969</b>	<b>38,557</b>	<b>18,063</b>	<b>12,383</b>	<b>11,259</b>	<b>20,722,281</b>	<b>6,682,895</b>	<b>3,794,815</b>	<b>1,030,666</b>
Blackwater township.....	111	14,397	6,563	190	637	3,149	1,881	1,177	468	302	925,280	284,790	141,750	41,745
Boonville township.....	216	30,387	13,490	1,375	656	10,024	1,144	1,981	525	1,102	2,503,790	887,810	504,480	95,950
Clark Fork township.....	227	33,433	16,502	262	1,228	9,133	2,787	489	1,566	1,228	2,510,925	848,010	511,550	118,260
Clear Creek township.....	194	30,514	12,729	551	699	4,791	5,116	3,443	2,019	1,166	1,573,078	521,400	299,775	79,209
Kelly township.....	144	22,598	20,265	244	1,964	8,412	3,750	3,507	873	872	2,614,618	665,080	387,700	135,345
Lamine township.....	176	21,835	9,312	266	1,178	7,489	1,544	320	823	828	1,699,620	440,700	247,770	66,275
Lebanon township.....	118	15,588	8,571	266	1,515	5,399	2,396	2,210	620	578	1,092,425	356,935	213,460	40,190
North Monticau township.....	173	15,316	6,588	651	477	4,390	2,466	622	764	554	796,750	285,200	159,850	36,025
Otterville township.....	126	28,497	13,096	193	1,066	7,143	4,690	792	437	650	1,945,620	568,575	358,950	113,440
Palestine township.....	146	21,161	11,244	134	587	3,762	3,267	519	961	756	1,363,430	398,330	221,400	71,311
Pilot Grove township.....	136	18,145	8,362	715	968	4,515	3,087	191	570	737	1,053,940	419,850	236,725	58,240
Prairie Home township.....	137	20,126	8,141	1,192	2,375	2,956	2,077	1,185	1,116	1,084	1,254,110	443,340	209,130	103,679
Saline township.....	131	13,361	5,119	179	540	3,325	2,236	575	785	602	584,680	249,150	154,425	31,425
<b>Crawford County</b> .....	<b>1,733</b>	<b>277,468</b>	<b>58,261</b>	<b>795</b>	<b>4,830</b>	<b>46,677</b>	<b>183,629</b>	<b>15,433</b>	<b>46,937</b>	<b>8,906</b>	<b>7,421,110</b>	<b>2,348,638</b>	<b>1,375,210</b>	<b>368,966</b>
Benton township.....	293	23,334	4,066	35	1,210	4,297	6,566	1,308	5,145	677	892,227	354,870	209,150	35,523
Boone township.....	215	30,976	7,273	199	238	7,679	11,210	305	3,284	788	1,131,103	366,175	128,250	60,955
Courtois township.....	174	31,375	5,868	8	121	2,963	10,269	2,551	8,588	1,177	686,080	183,440	99,140	33,915
Knobview township.....	164	16,528	4,070	81	218	2,739	4,986	315	2,937	1,185	421,700	136,325	76,350	27,540
Liberty township.....	198	29,167	6,871	135	583	3,632	11,333	1,865	3,712	1,036	731,100	204,800	111,025	41,815
Meramec township.....	237	36,527	5,955	63	488	4,119	20,524	755	3,888	735	1,389,700	537,383	347,600	69,494
Oak Hill township.....	210	32,161	8,726	36	1,122	7,733	6,615	2,998	3,937	946	906,200	241,250	134,865	49,814
Osage township.....	224	49,177	7,197	226	398	2,908	14,427	3,919	9,789	1,313	586,545	156,360	85,865	32,662
Union township.....	178	37,083	6,235	12	452	4,610	17,639	1,429	5,657	1,049	676,395	168,035	92,965	27,278
<b>Dade County</b> .....	<b>2,207</b>	<b>294,063</b>	<b>118,715</b>	<b>3,327</b>	<b>8,435</b>	<b>84,060</b>	<b>34,155</b>	<b>29,971</b>	<b>5,052</b>	<b>10,788</b>	<b>11,913,128</b>	<b>3,221,410</b>	<b>1,786,525</b>	<b>694,241</b>
Cedar township.....	196	28,756	9,710	780	1,451	9,814	9,987	3,420	472	2,122	730,780	195,900	108,950	39,785
Center township.....	247	26,297	8,520	219	574	10,732	2,918	1,613	427	1,274	1,407,566	417,025	248,785	57,329
Ernest township.....	194	13,265	6,438	387	180	4,172	1,062	691	47	358	421,995	100,950	72,100	23,455
Grant township.....	136	23,343	15,477	47	670	3,030	131	2,952	28	814	1,055,460	291,365	151,950	85,082
Lockwood township.....	163	19,297	14,267	47	329	5,376	944	631	194	289	1,101,155	309,900	208,500	79,919
Marion township.....	160	17,880	9,755	108	447	2,432	1,649	2,166	446	737	884,810	182,575	102,735	52,055
North township.....	133	17,624	7,189	242	511	2,983	2,778	3,325	143	453	612,220	156,050	93,160	37,760
North Morgan township.....	93	14,699	4,760	377	121	5,343	2,277	729	403	443	670,878	148,455	74,925	29,455
Pilgrim township.....	71	4,304	2,174	98	229	1,333	729	1,269	189	272	232,290	76,620	48,820	16,135
Peik township.....	192	26,598	7,684	64	768	8,844	5,720	1,432	819	572	926,815	248,570	125,550	51,595
Rock Prairie township.....	176	23,084	7,969	275	498	10,636	2,104	3,619	349	1,004	994,040	257,475	141,375	69,635
Sac township.....	214	26,612	8,927	71	919	8,048	6,178	1,874	497	497	904,839	232,250	124,580	46,611
Smith township.....	81	13,406	5,673	219	127	2,365	1,824	2,822	110	230	561,000	160,275	78,220	35,040
South township.....	99	16,348	3,340	53	435	2,902	2,561	4,244	530	323	539,045	139,625	68,400	39,605
South Morgan township.....	116	12,417	4,360	88	609	4,387	1,348	998	362	265	581,495	134,275	76,000	15,345
Washington township.....	85	8,729	3,612	38	117	1,473	1,064	2,020	293	292	308,440	119,800	62,925	16,335
<b>Dallas County</b> .....	<b>2,012</b>	<b>266,285</b>	<b>83,400</b>	<b>1,144</b>	<b>7,189</b>	<b>46,984</b>	<b>82,145</b>	<b>21,329</b>	<b>14,636</b>	<b>7,456</b>	<b>6,927,445</b>	<b>1,920,665</b>	<b>1,110,675</b>	<b>363,863</b>
Grant township.....	188	29,953	9,600	206	1,039	6,363	8,450	1,00	3,266	711	737,210	174,040	97,500	45,062
Jackson township.....	232	26,916	8,584	41	1,739	2,208	6,065	6,933	559	778	1,100,335	199,750	126,925	49,440
Jasper township.....	194	29,322	6,212	99	764	3,825	15,045	1,181	1,733	363	1,050,785	155,000	87,825	27,449
Linn township.....	129	26,681	7,936	100	439	6,635	291	626	534	626	466,780	115,050	78,050	27,665
Miller township.....	92	17,512	3,829	57	665	1,983	9,913	360	379	333	277,055	54,490	31,015	11,990
North Benton township.....	236	30,333	10,397	127	533	9,146	6,569	1,835	863	873	1,187,950	359,450	196,100	40,176
Sheridan township.....	152	17,749	3,467	174	733	4,946	2,847	1,158	1,055	1,330	487,690	147,225	75,450	27,385
Sherman township.....	198													

# AGRICULTURE—MISSOURI

335

NUMBER OF FARMS, FARM ACREAGE, AND SPECIFIED FARM VALUES, BY COUNTIES AND MINOR CIVIL DIVISIONS: 1930—Continued

COUNTY AND MINOR CIVIL DIVISION	Number of farms April 1, 1930	ALL LAND IN FARMS, APRIL 1, 1930, CLASSIFIED ACCORDING TO USE IN 1929								SPECIFIED FARM VALUES, APRIL 1, 1930				
		All land in farms (acres)	Crop land			Pasture land			Wood-land not used for pasture (acres)	All other land in farms (acres)	Farm land and buildings (dollars)	All farm buildings (dollars)	Farmers' dwellings (dollars)	Farm implements and machinery (dollars)
			Crops harvested (acres)	Crop failure (acres)	Idle or fallow (acres)	Plow-able (acres)	Wood-land (acres)	All other (acres)						
<b>Daviess County—Continued</b>														
Jamesport township.....	151	21,031	11,164	105	101	2,538	2,050	4,288	93	692	1,574,272	490,250	275,830	79,210
Jefferson township.....	191	21,888	11,196	553	638	3,079	1,403	4,123	207	699	1,177,465	261,750	193,435	68,026
Liberty township.....	187	19,948	8,769	975	508	4,126	2,277	2,384	49	860	1,233,170	397,725	237,475	70,846
Lincoln township.....	131	22,739	14,277	240	80	4,093	2,319	1,218	4	508	1,649,265	325,800	178,800	75,622
Marion township.....	218	27,376	11,657	3,278	582	5,131	4,101	1,294	264	1,096	1,436,810	440,420	245,800	62,915
Monroe township.....	125	21,834	10,122	1,774	894	4,136	2,375	2,819	344	650	1,433,925	267,975	134,025	92,286
Salem township.....	159	24,900	8,842	1,666	291	5,522	3,408	2,525	428	908	1,650,094	435,200	270,550	53,608
Sheridan township.....	152	19,638	9,304	336	1,113	3,899	2,633	1,176	79	1,096	919,250	324,375	158,900	44,195
Union township.....	217	19,605	7,133	2,851	315	4,329	2,898	1,039	177	893	1,339,830	428,825	274,110	74,672
Washington township.....	155	22,523	11,443	89	126	5,899	3,957	130	152	727	1,356,110	340,600	217,600	78,127
<b>De Kalb County.....</b>	<b>1,909</b>	<b>254,733</b>	<b>128,890</b>	<b>6,430</b>	<b>11,559</b>	<b>74,835</b>	<b>16,408</b>	<b>6,825</b>	<b>1,648</b>	<b>8,145</b>	<b>18,521,216</b>	<b>5,279,990</b>	<b>2,950,635</b>	<b>859,789</b>
Adams township.....	197	24,360	11,477	1,806	1,310	5,626	2,428	1,151	356	1,256	1,294,420	391,260	208,150	80,783
Camden township.....	240	28,130	13,648	1,040	1,603	9,327	4,800	754	124	834	2,200,335	645,050	370,655	109,490
Collax township.....	182	24,850	12,891	135	2,312	6,263	754	1,322	175	528	2,211,520	655,715	352,925	137,706
Dallas township.....	167	26,165	14,117	841	1,428	6,650	1,423	556	307	843	1,507,655	361,465	201,175	74,255
Grand River township.....	193	21,205	10,777	129	780	5,112	2,811	530	58	1,008	1,600,690	597,500	370,709	46,380
Grant township.....	213	31,880	16,124	461	1,086	19,857	2,345	20	264	723	1,921,550	615,650	272,400	49,490
Polk township.....	240	35,336	16,948	1,016	319	14,070	1,246	811	116	810	2,843,212	728,550	423,280	118,410
Sherman township.....	245	32,703	17,426	358	1,582	8,183	2,566	1,514	72	1,002	2,497,493	674,105	353,550	139,965
Washington township.....	232	30,074	15,482	644	1,132	8,747	2,035	1,057	176	801	2,444,431	714,985	397,800	108,350
<b>Dent County.....</b>	<b>1,697</b>	<b>284,647</b>	<b>82,587</b>	<b>1,163</b>	<b>6,063</b>	<b>42,702</b>	<b>70,840</b>	<b>15,802</b>	<b>73,372</b>	<b>12,013</b>	<b>5,481,790</b>	<b>1,716,126</b>	<b>822,262</b>	<b>280,837</b>
Current township.....	118	16,826	3,653	73	759	1,656	2,051	345	7,546	743	293,160	71,025	46,825	17,815
Franklin township.....	186	27,436	7,957	1	435	6,836	4,255	1,123	6,047	782	539,200	155,400	88,350	29,505
Oladden township.....	115	16,974	3,893	50	383	2,388	3,212	285	5,691	1,072	243,350	79,750	49,565	18,702
Linn township.....	67	10,905	2,568	40	222	1,198	1,790	498	3,860	769	173,870	43,425	27,305	7,430
Meramee township.....	55	13,800	3,278	66	66	1,263	4,026	473	4,360	344	462,775	221,625	39,500	7,975
Norman township.....	105	18,148	5,546	38	116	2,907	3,365	2,113	2,686	1,377	439,975	141,175	75,400	20,220
Osage township.....	127	19,836	4,369	135	532	1,286	4,907	419	7,349	848	221,690	45,460	22,210	5,515
Short Bend township.....	113	29,746	3,936	10	2,446	18,615	2,615	1,426	678	678	390,440	97,825	59,805	18,755
Sinking township.....	56	12,542	2,377	83	248	457	831	101	8,001	444	177,535	50,923	32,280	11,855
Spring Creek township.....	279	38,821	7,892	82	798	8,805	13,493	2,037	4,175	1,629	1,147,330	414,375	254,435	59,847
Texas township.....	101	26,974	6,416	265	1,127	5,722	2,241	592	8,409	2,202	521,150	130,580	64,500	28,295
Watkins township.....	315	62,539	10,691	396	1,372	7,788	12,144	5,201	13,822	1,125	871,315	264,256	182,067	54,622
<b>Douglas County.....</b>	<b>2,649</b>	<b>558,027</b>	<b>74,566</b>	<b>568</b>	<b>15,050</b>	<b>53,883</b>	<b>116,596</b>	<b>29,336</b>	<b>52,959</b>	<b>13,069</b>	<b>6,777,766</b>	<b>2,023,565</b>	<b>1,188,802</b>	<b>513,954</b>
Benton township.....	176	20,562	5,321	66	699	5,086	5,920	1,951	1,044	495	843,800	268,575	179,675	67,788
Boone township.....	123	16,536	3,876	517	517	9,654	9,654	587	484	935	338,160	89,330	45,100	21,385
Brown township.....	98	7,777	1,782	8	206	130	3,684	150	1,119	406	116,590	25,000	13,800	6,753
Brush Creek township.....	58	14,649	2,726	59	862	2,267	3,678	748	4,073	236	217,660	69,375	36,452	13,235
Bryan township.....	80	12,529	2,488	20	272	2,073	4,575	849	2,058	194	167,750	54,400	29,480	10,390
Buchanan township.....	75	9,960	2,131	15	884	870	3,729	295	1,826	240	185,102	48,230	24,265	10,726
Campbell township.....	133	20,505	4,199	60	1,457	3,663	6,410	2,077	2,078	561	433,670	108,075	57,130	22,447
Cass township.....	153	19,423	4,197	10	121	3,275	6,335	3,683	7,712	590	376,635	98,085	60,100	21,805
Champion township.....	93	19,723	3,666	21	690	3,506	8,905	231	2,714	390	310,252	80,950	45,425	23,410
Clay township.....	113	19,097	3,921	12	291	3,115	6,638	3,599	1,040	481	338,500	94,820	52,905	18,393
Clinton township.....	71	11,521	2,387	10	780	1,222	3,153	914	2,485	570	221,600	57,675	27,915	17,565
Findley township.....	134	18,048	4,302	3	495	2,366	6,250	1,832	1,555	1,225	514,065	169,300	99,490	34,425
Jackson township.....	94	12,058	2,675	20	757	1,486	3,331	148	3,225	416	188,820	61,300	34,475	15,818
Lincoln township.....	117	17,332	3,407	13	306	3,229	4,816	140	4,924	506	289,900	105,350	69,500	40,585
McKinley township.....	83	11,440	1,879	80	990	1,388	2,613	75	3,923	492	249,600	42,400	22,400	13,060
McMurtrey township.....	94	14,044	3,290	321	173	7,665	331	1,466	798	139,550	71,175	37,050	18,065	
Miller township.....	124	16,703	3,031	9	791	2,329	5,651	229	2,116	1,517	313,100	101,900	63,185	23,918
Richland township.....	96	11,319	2,733	65	507	1,546	2,226	390	3,442	440	164,000	51,100	29,325	11,090
Spencer township.....	101	12,816	2,610	31	587	2,465	2,724	66	3,907	396	185,750	59,425	40,875	23,025
Spring Creek township.....	138	18,632	3,493	26	1,043	7,367	5,502	318	794	89	327,600	113,900	78,765	26,500
Walls township.....	132	16,886	2,727	29	923	2,685	4,615	2,399	2,965	543	263,382	73,370	40,240	19,135
Washington township.....	159	17,302	4,211	6	119	991	4,012	5,384	1,901	678	288,905	85,900	48,180	30,697
Wood township.....	104	19,185	3,494	5	1,460	4,107	4,200	2,950	2,108	811	305,125	87,610	47,600	21,340
<b>Dunklin County.....</b>	<b>3,892</b>	<b>226,573</b>	<b>167,777</b>	<b>8,767</b>	<b>16,183</b>	<b>9,332</b>	<b>9,003</b>	<b>1,456</b>	<b>6,378</b>	<b>7,698</b>	<b>16,576,644</b>	<b>3,140,430</b>	<b>2,064,940</b>	<b>886,080</b>
Buffalo township.....	487	23,236	19,192	554	162	497	926	7	510	1,688	2,022,625	346,785	222,800	130,105
Clay township.....	409	27,399	24,600	329	325	548	350	151	267	799	3,015,125	507,005	315,230	165,376
Cotton Hill township.....	301	18,954	13,840	915	2,828	428	490	98	19	398	1,072,520	174,485	125,605	37,251
Freeborn township.....	232	15,311	13,673	247	247	170	767	98	16	98	764,170	204,640	169,850	27,293
Holcomb township.....	583	18,860	13,211	697	3,432	217	618	5	349	433	777,926	150,685	99,765	36,090
Independence township.....	724	42,164	32,884	1,976	3,457	862	382	385	1,442	778	3,257,926	685,025	425,300	149,970
Salem township.....	825	37,278	31,659	645	136	2,796	366	67	258	1,861	4,078,250	668,275	456,325	240,590
Union township.....	481	43,371	18,638	3,394	5,595	3,814	5,406	687	3,617	2,200	1,560,209	398,580	239,175	96,385
<b>Franklin County.....</b>	<b>3,318</b>	<b>444,987</b>	<b>140,854</b>	<b>7,509</b>	<b>30,758</b>	<b>69,915</b>	<b>82,525</b>	<b>22,926</b>	<b>65,795</b>	<b>34,185</b>	<b>19,948,267</b>	<b>7,360,636</b>	<b>4,190,992</b>	<b>1,466,897</b>
Boes township.....														

NUMBER OF FARMS, FARM ACREAGE, AND SPECIFIED FARM VALUES, BY COUNTIES AND MINOR CIVIL DIVISIONS: 1930—Continued

COUNTY AND MINOR CIVIL DIVISION	Number of farms April 1, 1930	ALL LAND IN FARMS, APRIL 1, 1930, CLASSIFIED ACCORDING TO USE IN 1929								SPECIFIED FARM VALUES, APRIL 1, 1930				
		All land in farms (acres)	Crop land			Pasture land			Wood-land not used for pasture (acres)	All other land in farms (acres)	Farm land and buildings (dollars)	All farm buildings (dollars)	Farmers' dwellings (dollars)	Farm implements and machinery (dollars)
			Crops harvested (acres)	Crop failure (acres)	Idle or fallow (acres)	Flow-able (acres)	Wood-land (acres)	All other (acres)						
<b>Gasconade County</b> .....	<b>1,495</b>	<b>278,973</b>	<b>68,809</b>	<b>2,329</b>	<b>13,239</b>	<b>30,259</b>	<b>64,747</b>	<b>17,263</b>	<b>47,654</b>	<b>14,493</b>	<b>7,520,362</b>	<b>2,811,092</b>	<b>1,539,799</b>	<b>778,268</b>
Beauf township.....	226	42,967	8,835	87	2,001	3,911	11,147	1,561	12,118	2,307	900,927	416,632	247,789	145,879
Boulware township.....	185	38,625	8,841	316	840	2,173	15,233	1,426	8,339	1,517	1,013,360	367,425	202,600	145,350
Bourbais township.....	104	21,279	5,463	155	960	2,928	7,991	1,034	2,118	700	458,830	129,925	60,800	29,505
Brush Creek township.....	132	27,117	7,339	150	1,339	3,213	9,400	2,503	1,824	1,249	793,370	260,900	131,010	56,870
Canaan township.....	207	37,183	8,530	103	2,262	5,255	8,895	1,216	8,739	1,183	1,072,025	400,835	212,175	96,110
Clay township.....	141	23,285	6,049	20	1,284	3,253	7,517	779	3,393	990	571,490	200,700	116,775	46,705
Richland township.....	165	23,452	6,790	1,255	1,420	1,425	5,320	2,111	2,730	2,401	920,000	315,950	175,650	91,260
Roark township.....	239	40,687	9,893	175	1,977	6,984	10,064	5,207	4,548	2,139	1,234,360	506,975	285,750	94,905
Third Creek township.....	93	24,218	5,429	68	1,216	1,017	9,190	1,446	3,845	2,007	656,000	211,760	107,250	71,624
<b>Gentry County</b> .....	<b>2,132</b>	<b>294,968</b>	<b>136,215</b>	<b>8,123</b>	<b>4,265</b>	<b>61,162</b>	<b>29,514</b>	<b>22,590</b>	<b>2,232</b>	<b>8,922</b>	<b>18,585,480</b>	<b>4,770,455</b>	<b>2,739,730</b>	<b>868,256</b>
Athens township.....	349	44,719	18,494	1,526	884	13,635	4,559	3,931	330	1,400	2,109,540	717,210	437,600	121,275
Bogle township.....	185	25,481	11,749	152	191	11,225	1,702	472	252	664	1,535,429	420,115	239,455	89,368
Cooper township.....	339	42,111	20,436	1,552	938	10,357	8,012	5,724	817	3,422,347	891,610	544,920	161,062	
Howard township.....	297	25,067	10,518	157	27	4,266	2,983	4,222	35	819	1,426,805	383,075	199,700	69,700
Huggins township.....	130	18,241	9,415	98	148	4,567	1,788	1,708	69	878	1,104,685	240,280	124,050	59,875
Jackson township.....	300	45,657	23,695	261	622	13,235	3,447	2,808	264	1,415	3,441,385	940,130	511,270	160,478
Miller township.....	408	65,054	29,974	4,000	1,258	13,325	10,876	2,840	620	2,163	3,463,926	830,955	475,310	218,870
Wilson township.....	173	28,631	14,024	123	197	8,652	3,388	785	356	1,006	1,907,682	367,050	206,825	88,423
<b>Greene County</b> .....	<b>4,473</b>	<b>371,909</b>	<b>151,638</b>	<b>3,490</b>	<b>9,994</b>	<b>197,816</b>	<b>45,558</b>	<b>30,350</b>	<b>12,014</b>	<b>11,955</b>	<b>33,507,681</b>	<b>10,288,495</b>	<b>6,148,875</b>	<b>1,457,400</b>
Boone township.....	225	24,323	9,760	119	357	8,200	2,233	1,946	692	1,016	1,567,060	446,427	240,200	77,567
Brookline township.....	132	13,671	6,388	356	94	5,696	460	120	58	469	1,157,570	300,750	185,300	45,975
Campbell township.....	367	16,782	7,575	397	796	4,413	2,058	708	191	644	4,122,800	1,343,855	880,325	134,828
Cass township.....	155	16,868	7,293	58	1,100	4,237	2,883	535	437	255	950,445	257,450	150,100	41,873
Center township.....	452	40,612	21,240	679	1,001	11,132	3,127	983	1,331	1,119	2,980,295	953,930	544,900	148,716
Clay township.....	186	17,986	6,222	65	418	8,320	1,607	318	558	478	1,909,030	550,575	307,325	78,605
Franklin township.....	326	31,449	10,529	108	765	7,735	6,503	4,100	1,067	642	2,039,945	631,220	449,150	81,038
Jackson township.....	416	40,906	16,043	116	1,135	8,829	7,515	4,437	1,943	1,038	2,148,745	669,760	387,600	112,403
Murray township.....	140	11,672	5,797	57	478	2,365	1,581	241	538	675	1,035,245	391,565	246,925	65,068
North Campbell township.....	635	27,072	11,929	140	667	8,801	2,394	1,514	494	1,113	6,347,129	2,020,730	1,270,500	228,556
Pond Creek township.....	136	15,705	6,557	316	374	6,467	1,258	174	224	233	804,762	249,115	130,035	55,680
Republic township.....	179	15,744	8,670	266	735	4,397	705	372	89	490	1,631,490	403,396	215,650	85,000
Robberson township.....	139	31,887	3,276	131	1,038	7,034	7,645	5,585	366	811	1,867,830	486,000	272,525	72,008
Taylor township.....	212	16,027	4,819	461	603	3,352	3,182	1,329	1,318	963	802,885	269,750	167,620	46,919
Walnut Grove township.....	229	17,161	4,877	72	91	1,291	1,621	7,733	497	979	915,965	342,855	176,700	40,465
Washington township.....	181	15,164	5,717	14	102	7,363	279	10	1,219	920	323,375	163,255	61,085	41,085
Wilson township.....	212	18,890	8,286	115	280	7,944	701	244	890	440	2,243,110	647,677	351,770	91,125
<b>Grundy County</b> .....	<b>1,800</b>	<b>264,962</b>	<b>120,597</b>	<b>4,399</b>	<b>6,736</b>	<b>71,562</b>	<b>29,562</b>	<b>20,007</b>	<b>2,831</b>	<b>9,428</b>	<b>14,645,753</b>	<b>3,503,305</b>	<b>1,989,310</b>	<b>683,845</b>
Franklin township.....	147	18,476	7,712	293	695	6,029	1,391	2,055	1	393	927,060	260,300	159,950	48,500
Harrison township.....	78	14,546	6,089	455	504	3,925	1,195	1,489	177	812	731,975	140,175	84,400	26,165
Jackson township.....	96	14,677	7,865	358	499	3,734	1,174	496	54	497	911,536	211,325	114,950	45,397
Jefferson township.....	203	21,154	9,055	646	990	4,394	4,901	353	340	575	1,031,830	298,800	180,550	62,725
Liberty township.....	153	24,241	9,901	945	605	6,168	1,921	2,702	38	631	2,125,437	521,525	118,425	51,615
Lincoln township.....	192	28,563	13,604	866	300	8,139	3,458	1,505	45	1,426	1,567,755	383,230	244,425	71,255
Madison township.....	142	20,245	8,598	463	300	2,664	4,374	3,326	443	447	1,067,801	268,025	169,850	58,145
Marion township.....	176	28,553	11,973	573	536	9,396	2,333	1,269	785	1,688	1,695,870	403,700	195,200	65,827
Myers township.....	118	19,888	9,685	298	414	7,272	1,357	475	87	368	948,602	242,025	136,225	42,945
Taylor township.....	62	10,128	4,661	533	120	569	786	2,251	288	520	655,260	160,575	40,850	21,415
Trenton township.....	229	28,767	14,222	622	1,196	6,984	2,739	1,064	254	786	2,177,102	505,075	328,900	109,601
Washington township.....	69	14,371	7,095	91	191	3,543	1,207	1,169	154	828	663,200	130,075	87,350	29,500
Wilson township.....	144	21,313	10,134	126	476	6,478	2,426	1,013	195	465	1,184,205	289,575	158,185	51,205
<b>Harrison County</b> .....	<b>3,065</b>	<b>481,681</b>	<b>200,243</b>	<b>3,703</b>	<b>17,168</b>	<b>198,250</b>	<b>33,039</b>	<b>24,002</b>	<b>4,720</b>	<b>12,756</b>	<b>27,006,445</b>	<b>6,919,210</b>	<b>4,087,260</b>	<b>1,274,728</b>
Adams township.....	115	18,054	9,686	80	486	4,816	823	1,505	185	473	1,178,250	236,960	118,900	66,880
Bethany township.....	226	21,096	9,688	282	319	4,898	2,144	3,143	229	393	2,103,140	662,000	444,975	74,255
Butler township.....	151	17,607	8,266	264	1,168	3,670	3,372	213	78	681	1,019,425	246,025	143,975	41,785
Clay township.....	154	25,239	12,372	185	1,641	7,449	2,357	41	237	1,057	1,211,780	292,750	154,640	53,190
Coffey township.....	190	26,600	13,209	24	2,012	6,847	1,040	3,045	65	358	2,098,050	556,058	341,550	73,492
Cypress township.....	123	17,473	7,413	958	1,949	4,052	1,006	1,694	178	623	1,044,995	241,500	132,800	49,020
Dallas township.....	135	22,156	9,412	30	930	10,804	158	125	151	546	1,168,395	318,000	176,400	67,780
Fox Creek township.....	120	21,122	8,888	195	1,283	6,066	2,634	1,346	195	515	926,210	213,410	112,475	54,882
Grant township.....	151	21,662	11,132	22	1,375	6,140	1,385	591	445	672	1,398,670	416,950	242,950	66,620
Hamilton township.....	153	23,604	10,841	80	1,201	8,789	819	1,456	115	763	1,325,020	269,190	184,340	74,045
Jefferson township.....	131	21,672	8,932	15	1,254	9,643	616	73	686	73	1,214,370	365,300	204,000	71,975
Lincoln township.....	127	24,555	8,368	44	304	12,179	2,164	363	302	829	1,481,325	250,415	139,500	58,900
Madison township.....	229	23,351	11,820	390	942	5,735	1,620	1,181	412	1,241	1,350,700	322,200	191,800	66,585
Marion township.....	167	21,247	10,358	64	181	5,836	1,438	2,490	135	745	1,578,400	464,525	276,150	57,975
Sherman township.....	112	22,404	12,157	263	111	6,873	2,294	1,187	260	609	1,644,703	304,617		

# AGRICULTURE—MISSOURI

337

NUMBER OF FARMS, FARM ACREAGE, AND SPECIFIED FARM VALUES, BY COUNTIES AND MINOR CIVIL DIVISIONS: 1930—Continued

COUNTY AND MINOR CIVIL DIVISION	Number of farms April 1, 1930	ALL LAND IN FARMS, APRIL 1, 1930, CLASSIFIED ACCORDING TO USE IN 1929								SPECIFIED FARM VALUES, APRIL 1, 1930				
		All land in farms (acres)	Crop land			Pasture land			Wood-land not used for pasture (acres)	All other land in farms (acres)	Farm land and buildings (dollars)	All farm buildings (dollars)	Farmers' dwellings (dollars)	Farm implements and machinery (dollars)
			Crops harvested (acres)	Crop failure (acres)	Idle or fallow (acres)	Plow-able (acres)	Wood-land (acres)	All other (acres)						
<b>Henry County—Continued.</b>														
Deer Creek township.....	124	20,830	10,982	365	572	5,317	1,460	1,190	190	754	1,067,065	284,480	171,250	70,847
Fairview township.....	149	18,594	10,108	831	1,438	3,429	1,255	993	200	800	999,395	261,925	170,610	56,175
Fields Creek township.....	95	17,183	8,747	70	198	6,547	719	639	117	346	1,395,890	334,190	180,480	70,985
Honey Creek township.....	87	14,720	7,741	1,163	269	3,223	648	579	304	853	726,295	203,850	102,075	52,665
Leesville township.....	218	23,579	10,806	2	1,228	3,464	7,157	124	302	466	807,280	296,330	195,525	53,020
Osage township.....	142	26,081	8,065	1,239	1,822	3,277	7,104	2,351	1,539	784	1,043,770	269,875	141,925	62,457
Shawnee township.....	117	24,495	10,747	159	1,896	8,226	1,503	724	634	606	1,230,895	286,950	168,000	53,550
Springfield township.....	152	18,991	9,861	189	720	3,765	2,457	1,112	377	510	791,995	262,150	144,710	54,325
Tebb township.....	217	28,202	13,882	806	786	6,654	2,602	1,534	696	1,272	1,639,275	465,615	234,575	105,685
Walker township.....	167	22,251	12,979	348	1,167	2,890	1,557	2,123	430	737	1,298,815	305,825	163,285	87,866
White Oak township.....	121	17,317	8,180	632	1,425	4,903	905	371	219	682	1,029,115	280,990	176,525	50,811
Windsor township.....	168	21,417	12,008	129	235	6,704	983	578	289	491	1,207,175	349,530	221,200	83,230
<b>Hickory County.....</b>	<b>1,351</b>	<b>213,282</b>	<b>67,149</b>	<b>892</b>	<b>8,124</b>	<b>23,471</b>	<b>79,096</b>	<b>21,180</b>	<b>9,390</b>	<b>4,160</b>	<b>6,328,167</b>	<b>1,848,607</b>	<b>1,116,950</b>	<b>404,802</b>
Center township.....	152	21,955	5,512	70	158	1,674	11,910	1,085	883	663	542,000	191,150	111,790	43,035
Cross Timbers township.....	121	22,228	6,639	1,107	1,107	1,955	9,500	2,524	160	341	541,550	167,890	66,430	27,640
Green township.....	156	22,600	8,263	79	113	8,528	4,298	795	213	311	537,420	150,565	81,670	24,780
Jordan township.....	71	16,108	3,095	965	965	384	10,251	624	510	277	196,090	49,175	32,390	11,626
Montgomery township.....	122	22,495	6,050	213	959	1,469	10,065	2,174	1,114	451	556,830	153,745	96,235	37,675
Stark township.....	165	34,040	10,976	36	1,703	1,467	14,164	2,993	2,199	502	966,641	257,475	142,515	69,653
Tyler township.....	179	21,708	7,177	33	660	2,262	5,333	4,026	1,641	546	821,123	243,750	152,100	61,890
Weaubleau township.....	202	23,747	9,835	150	1,310	3,090	5,276	2,446	1,080	590	1,262,628	430,007	270,400	73,938
Wheatland township.....	183	28,406	9,602	311	1,149	2,612	8,209	4,493	1,520	509	883,885	262,850	163,510	55,165
<b>Holt County.....</b>	<b>1,699</b>	<b>247,737</b>	<b>111,242</b>	<b>45,417</b>	<b>5,975</b>	<b>47,454</b>	<b>12,817</b>	<b>8,380</b>	<b>3,948</b>	<b>12,504</b>	<b>26,314,640</b>	<b>4,922,457</b>	<b>2,581,685</b>	<b>1,187,896</b>
Benton township.....	233	26,689	11,460	4,779	180	6,037	678	1,818	442	1,189	2,904,600	626,550	316,100	197,790
Biglow township.....	75	11,758	2,381	6,535	739	815	419	90	80	699	1,181,095	186,300	94,425	60,315
Clay township.....	139	32,464	14,499	1,851	370	13,022	759	865	10	1,038	4,102,645	517,700	288,150	128,271
Forbes township.....	147	21,313	9,793	1,554	1,124	2,498	2,993	537	1,098	1,746	1,462,620	315,532	186,795	100,011
Forest township.....	132	14,731	5,784	4,125	172	1,804	1,688	314	490	354	1,326,100	198,260	85,850	61,902
Hickory township.....	131	23,585	11,954	1,721	445	5,750	490	1,040	199	1,990	2,541,470	391,925	212,750	112,270
Lewis township.....	172	20,801	11,247	1,275	448	3,623	1,808	845	277	1,132	2,579,995	712,650	382,800	92,345
Liberty township.....	174	28,052	17,658	1,404	815	6,388	319	635	46	886	2,959,620	748,900	413,150	113,615
Lincoln township.....	72	9,770	3,269	3,489	37	1,243	426	100	295	911	861,815	168,000	82,250	40,727
Minton township.....	127	14,840	4,876	0,827	434	873	912	106	250	597	1,279,220	188,500	87,250	43,900
Nodaway township.....	131	17,617	8,968	1,263	220	2,893	1,348	1,019	1,261	645	1,656,979	332,775	180,990	61,620
Union township.....	166	23,148	9,323	10,594	973	2,273	987	1,111	176	711	2,487,890	635,425	281,185	138,150
<b>Howard County.....</b>	<b>1,679</b>	<b>263,018</b>	<b>94,855</b>	<b>5,523</b>	<b>10,870</b>	<b>75,812</b>	<b>38,507</b>	<b>18,043</b>	<b>6,908</b>	<b>15,000</b>	<b>13,876,866</b>	<b>4,741,570</b>	<b>2,798,525</b>	<b>746,060</b>
Bonne Femme township.....	184	24,802	5,678	66	1,246	8,767	4,131	2,307	1,566	1,041	698,975	242,485	158,475	36,110
Boons Lick township.....	204	29,148	8,122	2,419	2,651	4,654	3,368	5,848	1,319	1,319	1,299,209	387,630	221,925	83,045
Burton township.....	121	19,440	5,318	184	1,362	4,758	6,281	283	390	804	819,400	268,650	156,350	36,930
Charlton township.....	284	40,865	19,777	614	192	13,417	2,978	3,219	221	1,247	2,582,571	802,400	540,295	181,867
Franklin township.....	190	34,551	10,771	818	1,956	6,488	2,333	2,634	1,583	3,998	2,454,195	687,965	370,550	166,260
Monteau township.....	239	43,840	14,377	698	1,366	17,006	5,284	1,382	1,223	2,510	1,828,796	690,310	389,775	71,885
Prairie township.....	209	29,251	11,984	239	1,306	5,991	7,259	1,572	1	399	1,636,970	548,790	357,950	74,215
Richmond township.....	318	41,115	15,028	585	791	14,731	4,372	798	1,157	3,652	2,547,200	1,023,320	603,205	96,298
<b>Howell County.....</b>	<b>2,844</b>	<b>362,854</b>	<b>72,792</b>	<b>1,083</b>	<b>19,183</b>	<b>75,833</b>	<b>89,435</b>	<b>19,269</b>	<b>72,661</b>	<b>12,657</b>	<b>7,991,770</b>	<b>2,774,445</b>	<b>1,699,415</b>	<b>561,881</b>
Benton township.....	331	40,984	8,843	143	2,680	8,615	7,599	3,148	8,600	1,386	555,860	203,985	126,575	56,490
Chapel township.....	135	15,453	2,470	10	1,093	3,985	2,701	329	4,656	419	339,850	138,575	82,360	26,143
Dry Creek township.....	169	20,207	4,620	73	1,058	4,110	3,765	2,099	3,915	567	510,172	191,825	121,825	32,190
Goldsbury township.....	228	19,996	3,074	86	2,539	4,762	2,110	513	6,190	672	635,740	226,240	147,140	32,047
Howell township.....	509	70,396	16,492	322	2,359	21,653	21,454	2,016	3,509	2,591	2,267,725	764,865	474,810	143,515
Hutton Valley township.....	164	17,971	3,784	76	798	3,379	3,638	930	4,070	1,306	414,685	165,470	92,725	44,263
Myatt township.....	166	37,039	4,066	68	1,448	5,495	12,740	1,497	10,879	845	470,200	142,575	85,725	21,085
Siloam Springs township.....	99	13,557	2,850	93	770	1,617	1,299	929	7,744	264	175,030	62,005	36,025	11,311
Sisson township.....	232	34,181	7,289	5	1,811	8,110	6,850	830	7,744	1,512	739,865	227,450	121,365	57,695
South Fork township.....	159	24,837	5,268	66	1,148	2,840	8,354	609	5,366	696	412,988	117,835	74,040	33,425
Spring Creek township.....	237	28,772	7,131	10	2,356	4,598	5,268	2,079	6,211	1,119	610,570	167,920	98,910	25,332
Willow Springs township.....	368	39,261	7,435	181	1,093	6,868	13,138	4,030	5,229	1,290	959,085	365,675	237,315	58,385
<b>Iron County.....</b>	<b>899</b>	<b>108,183</b>	<b>27,880</b>	<b>281</b>	<b>5,275</b>	<b>7,289</b>	<b>11,337</b>	<b>4,343</b>	<b>48,701</b>	<b>5,059</b>	<b>2,705,841</b>	<b>925,350</b>	<b>604,039</b>	<b>151,137</b>
Arcadia township.....	230	20,796	6,808	105	804	2,195	3,380	565	6,557	852	1,041,620	410,210	289,694	46,504
Dent township.....	156	18,900	3,720	1	904	868	1,130	609	10,987	621	6,049,840	83,420	47,435	18,355
Iron township.....	146	17,110	5,790	8	1,188	1,896	2,062	2,227	2,202	1,737	541,960	158,950	94,175	27,061
Kaolin township.....	90	17,031	2,885	71	600	843	1,426	169	10,488	469	229,525	76,885	50,010	17,170
Liberty township.....	85	14,026	3,194	40	851	523	816	299	7,993	310	199,690	61,285	33,680	14,647
Union township.....	192	20,320	5,983	66	811	964	2,523	429	8,474	1,070	420,845	134,600	89,045	26,500
<b>Jackson County.....</b>	<b>3,494</b>	<b>294,939</b>	<b>125,030</b>	<b>6,013</b>	<b>10,420</b>	<b>80,341</b>	<b>28,121</b>	<b>25,754</b>	<b>3,014</b>	<b>16,246</b>	<b>68,296,561</b>	<b>13,459,508</b>	<b>7,697,734</b>	<b>1,708,485</b>
Blue township.....	798	44,001	17,147	940	1,431	11,430	3,962	3,788						

AGRICULTURE—MISSOURI

NUMBER OF FARMS, FARM ACREAGE, AND SPECIFIED FARM VALUES, BY COUNTIES AND MINOR CIVIL DIVISIONS: 1930—Continued

COUNTY AND MINOR CIVIL DIVISION	Number of farms April 1, 1930	ALL LAND IN FARMS, APRIL 1, 1930, CLASSIFIED ACCORDING TO USE IN 1929								SPECIFIED FARM VALUES, APRIL 1, 1930				
		All land in farms (acres)	Crop land			Pasture land			Wood-land not used for pasture (acres)	All other land in farms (acres)	Farm land and buildings (dollars)	All farm buildings (dollars)	Farmers' dwellings (dollars)	Farm implements and machinery (dollars)
			Crops harvested (acres)	Crop pasture (acres)	Idle or fallow (acres)	Plow-able (acres)	Wood-land (acres)	All other (acres)						
<b>Jasper County</b> .....	<b>2,044</b>	<b>321,980</b>	<b>169,105</b>	<b>7,764</b>	<b>21,839</b>	<b>43,607</b>	<b>39,186</b>	<b>29,015</b>	<b>7,309</b>	<b>14,135</b>	<b>20,520,001</b>	<b>5,823,179</b>	<b>3,516,035</b>	<b>1,245,767</b>
Duval township.....	159	23,768	12,211	335	1,492	2,440	3,014	2,566	845	865	872,980	188,075	97,410	69,550
Galeana township.....	223	13,476	3,257	543	768	2,117	4,431	702	974	684	1,144,905	263,500	172,025	37,034
Jackson township.....	245	21,794	9,107	863	1,241	3,016	2,677	3,748	537	605	1,624,620	505,620	310,000	88,682
Jasper township.....	121	18,804	9,570	679	1,904	3,818	872	721	80	1,160	812,145	189,220	107,950	44,221
Joplin township.....	255	11,382	4,068	699	992	2,125	1,512	730	369	977	1,111,600	429,449	277,670	51,798
Lincoln township.....	128	22,622	13,092	381	1,960	2,929	2,956	715	294	695	1,103,562	350,400	191,400	63,118
McDonald township.....	226	26,071	13,921	361	1,665	2,995	2,802	2,940	382	1,065	1,442,545	367,640	219,235	115,870
Madison township.....	240	26,914	14,642	414	1,919	3,608	3,258	1,837	361	1,445	2,134,115	626,025	388,650	114,591
Marion township.....	291	20,828	10,104	699	1,961	3,129	1,300	2,508	114	1,061	1,855,120	665,475	447,045	73,432
Mineral township.....	214	21,560	11,151	635	1,834	1,789	3,298	1,413	416	1,024	1,413,670	357,375	202,820	82,107
Preston township.....	198	25,622	14,563	501	1,429	1,952	2,363	2,440	425	1,188	1,621,490	499,200	324,850	129,143
Sarcox township.....	227	26,161	11,062	960	1,846	4,027	2,047	3,913	2,195	1,267	1,381,097	394,375	228,415	105,445
Sheridan township.....	145	25,469	14,811	141	1,417	1,732	3,736	3,470	78	609	1,412,252	366,550	215,850	109,055
Twin Groves township.....	140	22,989	12,367	485	1,700	3,465	1,515	1,656	843	1,058	1,144,550	285,025	160,675	75,800
Union township.....	232	26,160	14,749	167	310	4,739	4,599	474	294	808	1,445,350	374,950	192,040	85,230
<b>Jefferson County</b> .....	<b>2,127</b>	<b>993,367</b>	<b>77,946</b>	<b>2,070</b>	<b>17,904</b>	<b>32,411</b>	<b>83,637</b>	<b>19,625</b>	<b>42,152</b>	<b>18,242</b>	<b>13,682,740</b>	<b>4,788,665</b>	<b>2,959,405</b>	<b>786,484</b>
Big River township.....	194	41,940	10,434	274	398	5,871	13,454	6,399	3,043	2,067	1,377,750	389,740	198,395	84,707
Central township.....	233	34,540	6,955	66	2,008	5,164	9,838	2,822	4,161	3,586	1,269,950	413,975	264,630	50,700
Joachim township.....	267	25,427	8,014	192	1,653	4,219	7,428	1,280	1,318	1,323	1,864,830	710,680	420,600	107,737
Meramec township.....	398	59,878	16,430	559	2,480	4,359	17,877	2,964	11,967	3,862	2,707,280	747,885	473,700	167,480
Plattin township.....	242	45,497	10,138	340	4,117	6,193	9,877	4,445	7,219	3,168	1,473,400	433,010	239,275	84,830
Rock township.....	512	41,724	15,248	414	3,478	1,732	8,094	806	10,037	1,915	3,517,000	1,536,145	1,000,350	214,985
Valle township.....	331	44,381	10,727	245	3,170	4,873	17,069	1,609	4,467	2,321	1,472,530	554,130	362,455	79,345
<b>Johnson County</b> .....	<b>3,399</b>	<b>496,394</b>	<b>189,987</b>	<b>13,050</b>	<b>31,098</b>	<b>142,370</b>	<b>34,038</b>	<b>36,356</b>	<b>11,402</b>	<b>19,193</b>	<b>29,726,366</b>	<b>8,109,434</b>	<b>4,450,675</b>	<b>1,565,409</b>
Centerview township.....	296	36,185	15,876	1,536	1,045	4,864	1,918	7,879	444	2,603	2,483,650	856,150	411,250	134,160
Chilhowee township.....	269	39,992	18,923	901	3,499	10,691	2,480	947	1,221	1,330	2,505,460	781,950	442,800	143,220
Columbus township.....	177	26,406	10,685	599	1,178	10,168	1,597	847	772	560	1,580,850	475,059	223,800	86,886
Grover township.....	215	29,116	13,432	636	2,758	6,765	1,538	1,022	1,456	1,609	1,765,045	503,650	304,625	117,906
Hazel Hill township.....	193	28,524	12,636	536	1,683	11,267	1,207	659	384	762	1,727,195	454,590	251,900	87,886
Jackson township.....	269	39,269	14,863	362	1,900	9,988	3,622	6,584	776	1,174	2,404,985	628,500	352,870	122,218
Jefferson township.....	207	37,456	17,578	194	1,776	10,951	2,403	2,013	890	1,051	1,979,732	393,425	188,320	121,685
Kingsville township.....	189	24,453	10,939	2,129	1,436	7,368	1,294	635	132	600	1,782,210	417,325	235,750	106,185
Madison township.....	232	25,337	12,080	369	1,224	8,100	1,674	792	434	724	2,153,402	708,095	432,000	117,180
Montserrat township.....	196	24,656	6,992	342	1,289	8,308	2,399	3,609	879	638	1,196,775	260,000	128,600	53,120
Post Oak township.....	297	41,443	18,055	453	2,403	13,212	3,327	3,315	947	1,729	1,987,848	512,425	321,500	90,865
Ross Hill township.....	245	41,653	15,090	239	5,297	9,917	4,979	3,070	902	1,659	2,027,650	308,500	196,470	116,860
Simpson township.....	207	37,635	12,019	328	2,282	7,913	1,047	2,427	881	1,656	1,651,475	417,155	108,715	74,208
Warrensburg township.....	301	39,446	11,264	3,260	2,855	16,401	1,850	1,829	706	1,842	3,304,709	943,360	663,025	144,933
Washington township.....	172	25,405	12,135	286	881	7,847	2,693	528	579	656	1,274,030	408,650	239,050	51,410
<b>Knox County</b> .....	<b>1,743</b>	<b>304,530</b>	<b>145,232</b>	<b>5,938</b>	<b>10,639</b>	<b>64,867</b>	<b>26,966</b>	<b>18,616</b>	<b>3,705</b>	<b>9,267</b>	<b>15,076,061</b>	<b>4,236,155</b>	<b>2,275,995</b>	<b>737,443</b>
Bee Ridge township.....	119	19,357	8,368	485	1,900	5,910	913	511	600	1,270	1,050,015	260,850	126,350	27,035
Benton township.....	138	21,276	8,459	1,033	781	2,904	2,182	5,241	471	405	863,130	344,600	204,570	38,605
Bourbon township.....	137	22,764	10,376	45	493	8,117	2,983	203	49	388	1,214,230	280,950	156,900	82,455
Center township.....	14	1,328	6,655	25	9	448	64	88	39	39	88,000	37,400	25,900	4,125
Colony township.....	123	21,423	9,005	898	368	2,790	1,586	6,450	289	569	974,635	329,050	186,330	44,010
Fabus township.....	166	23,034	9,607	110	1,103	3,205	3,299	3,574	609	1,625	1,101,700	327,850	171,150	84,095
Greensburg township.....	157	35,634	16,212	160	950	18,123	2,086	345	165	623	1,734,000	463,590	220,290	51,905
Jeddo township.....	75	21,414	10,285	828	436	6,063	2,869	547	40	406	1,169,930	128,725	110,100	37,370
Liberty township.....	131	22,574	12,795	75	145	6,612	1,734	321	173	720	1,098,850	394,200	226,510	54,820
Lyon township.....	187	32,861	16,789	263	326	12,476	1,443	112	317	1,155	1,658,831	500,350	240,600	82,685
Myrtle township.....	127	22,555	10,143	553	267	6,337	3,406	918	271	490	1,082,540	261,800	155,305	40,699
Salt River township.....	200	28,534	14,514	1,393	3,324	5,695	2,124	203	369	612	1,890,037	417,460	228,740	87,420
Shelton township.....	178	31,954	18,424	10	645	9,547	2,277	3	353	695	1,555,193	414,330	214,350	102,425
<b>Laclede County</b> .....	<b>2,479</b>	<b>550,112</b>	<b>94,422</b>	<b>1,399</b>	<b>5,934</b>	<b>71,675</b>	<b>126,388</b>	<b>19,365</b>	<b>22,101</b>	<b>8,948</b>	<b>10,455,687</b>	<b>2,993,697</b>	<b>1,824,369</b>	<b>605,876</b>
Auglaize township.....	180	28,051	6,413	41	745	7,599	11,569	386	809	489	929,035	289,100	148,150	35,490
Eldridge township.....	126	21,093	4,717	44	40	3,423	10,084	779	1,601	375	468,750	101,155	58,005	27,360
Franklin township.....	245	38,515	10,521	82	582	7,669	14,422	2,267	2,121	851	825,015	263,775	160,785	67,296
Gascadenade township.....	261	50,375	10,904	34	490	11,323	24,365	1,103	1,468	688	951,470	212,800	115,665	56,773
Hooker township.....	122	20,867	4,441	53	493	1,810	12,495	663	570	340	385,960	120,725	75,675	21,100
Lebanon township.....	436	43,172	16,682	124	920	8,992	5,079	4,426	5,167	1,782	2,188,510	773,925	537,115	134,061
Mayfield township.....	89	9,652	2,253	62	70	2,617	2,538	944	666	1,512	611,748	145,108	93,100	32,877
Osage township.....	203	29,169	7,519	229	810	5,206	10,361	2,122	1,736	1,376	764,959	205,938	119,816	48,456
Smith township.....	112	16,421	6,812	127	286	2,824	2,834	3,020	1,360	248	665,450	142,650	80,940	27,606
Spring Hill township.....	125	17,379	4,622	29	375	2,462	7,062	577	2,341	472	852,140	100,906	54,913	22,055
Union township.....	323	40,649	11,744	266	648	8,771	13,750	1,193	2,131	1,297	1,454,400	398,220	250,425	81,015

# AGRICULTURE—MISSOURI

339

## NUMBER OF FARMS, FARM ACREAGE, AND SPECIFIED FARM VALUES, BY COUNTIES AND MINOR CIVIL DIVISIONS: 1930—Continued

COUNTY AND MINOR CIVIL DIVISION	Number of farms April 1, 1930	ALL LAND IN FARMS, APRIL 1, 1930, CLASSIFIED ACCORDING TO USE IN 1929								SPECIFIED FARM VALUES, APRIL 1, 1930				
		All land in farms (acres)	Crop land			Pasture land			Wood-land not used for pasture (acres)	All other land in farms (acres)	Farm land and buildings (dollars)	All farm buildings (dollars)	Farmers' dwellings (dollars)	Farm implements and machinery (dollars)
			Crops harvested (acres)	Crop failure (acres)	Idle or fallow (acres)	Plow-able (acres)	Wood-land (acres)	All other (acres)						
<b>Lawrence County</b> .....	<b>3,082</b>	<b>382,808</b>	<b>137,838</b>	<b>3,914</b>	<b>17,223</b>	<b>96,475</b>	<b>29,297</b>	<b>17,534</b>	<b>17,688</b>	<b>12,547</b>	<b>17,378,227</b>	<b>5,119,655</b>	<b>2,992,674</b>	<b>971,642</b>
Aurora township.....	245	17,820	7,505	197	1,117	4,912	1,443	820	832	994	1,408,250	496,775	290,985	68,323
Buck Prairie township.....	316	21,609	9,251	220	1,111	7,323	1,080	343	1,738	543	1,714,845	555,880	328,955	100,863
Freistatt township.....	106	13,398	8,893	10	542	1,922	399	230	997	405	832,310	238,900	124,450	58,910
Green township.....	175	21,828	9,522	481	1,391	4,428	2,218	1,385	719	684	823,983	230,225	137,100	53,007
Hoberg township.....	106	14,039	6,789	281	318	4,434	520	714	1,072	531	880,920	247,100	124,480	54,247
Lincoln township.....	199	22,632	6,250	671	603	7,712	3,898	1,379	864	1,255	847,396	209,040	120,762	29,649
Mount Pleasant township.....	206	24,171	12,461	34	1,272	4,082	1,949	957	1,891	1,525	1,213,342	339,837	188,510	59,660
Mount Vernon township.....	331	45,064	18,539	611	2,166	14,326	3,958	1,738	2,454	1,272	2,553,015	693,865	411,195	140,940
Ozark township.....	274	30,348	9,288	514	466	9,681	6,287	2,513	1,572	1,027	1,514,750	458,455	252,255	88,722
Peirce township.....	260	20,029	10,570	47	2,037	4,616	356	258	844	1,301	1,225,105	434,125	275,900	79,245
Red Oak township.....	162	23,643	10,986	241	2,075	3,499	1,841	3,501	411	489	883,519	259,415	154,919	58,247
Spring River township.....	218	21,955	9,268	149	7,077	7,077	925	579	2,020	1,015	1,220,405	382,025	226,350	55,310
Turnback township.....	215	20,558	5,888	93	361	7,459	2,838	2,461	850	808	856,742	242,438	121,482	59,672
Vineyard township.....	269	34,912	12,928	386	2,301	15,004	1,525	646	1,424	698	1,426,375	331,575	201,340	63,737
<b>Lewis County</b> .....	<b>1,644</b>	<b>282,817</b>	<b>123,438</b>	<b>11,505</b>	<b>14,457</b>	<b>52,295</b>	<b>34,989</b>	<b>28,835</b>	<b>5,459</b>	<b>11,831</b>	<b>12,911,926</b>	<b>3,858,304</b>	<b>2,111,430</b>	<b>868,527</b>
Canton township.....	165	30,652	12,926	965	2,430	3,982	5,249	2,992	567	1,541	1,403,513	430,750	242,450	67,360
Dickerson township.....	186	37,304	15,859	1,457	1,228	8,199	5,809	2,123	498	2,311	1,422,257	439,411	242,645	111,917
Highland township.....	277	37,022	14,399	1,784	2,414	3,171	3,720	7,742	1,697	2,095	1,315,203	532,952	286,400	91,810
La Belle township.....	176	31,319	13,756	541	452	8,860	3,351	3,242	594	583	1,734,050	441,600	252,150	81,760
Lyon township.....	177	37,248	15,183	504	2,999	6,736	6,393	3,406	877	1,150	1,225,810	313,750	164,085	83,650
Reddish township.....	200	33,759	13,935	981	1,034	5,855	2,894	7,488	613	659	1,341,758	398,950	241,925	81,940
Salem township.....	226	33,206	17,657	865	331	9,069	2,907	285	246	1,246	1,576,175	528,825	313,600	179,950
Union township.....	237	42,307	19,721	4,408	3,599	5,823	4,646	1,557	427	2,128	2,893,190	772,086	368,175	168,140
<b>Lincoln County</b> .....	<b>2,261</b>	<b>327,319</b>	<b>118,328</b>	<b>9,481</b>	<b>25,509</b>	<b>68,609</b>	<b>40,166</b>	<b>21,916</b>	<b>26,285</b>	<b>17,025</b>	<b>15,035,078</b>	<b>4,669,669</b>	<b>2,791,700</b>	<b>887,446</b>
Bedford township.....	235	24,058	9,937	310	1,723	4,765	3,357	1,241	1,616	1,109	1,655,650	587,425	372,590	60,920
Burr Oak township.....	147	21,506	6,709	1,207	1,576	4,523	2,119	711	2,960	1,701	761,590	227,310	134,495	43,557
Clark township.....	251	39,052	14,929	412	3,560	4,352	6,254	1,935	3,551	1,259	1,712,975	506,405	263,920	129,478
Hawk Point township.....	107	25,198	10,661	201	1,253	5,335	3,858	1,645	1,630	555	1,104,845	379,025	233,390	78,738
Hurricane township.....	353	57,915	18,012	2,704	7,910	12,387	4,263	4,810	4,762	3,067	2,636,473	807,065	495,790	159,038
Millwood township.....	146	23,134	9,502	219	1,802	5,117	2,077	1,621	2,033	1,303	932,710	309,755	189,685	38,955
Monroe township.....	379	44,548	17,040	2,622	3,899	4,961	4,939	7,857	1,390	3,618	2,842,190	815,914	507,550	207,473
Nineveh township.....	106	18,895	7,940	1,114	1,299	4,603	939	1,526	715	1,250	643,750	228,070	104,400	27,738
Prarie township.....	58	8,108	2,861	36	350	1,229	1,526	692	1,176	238	252,640	100,500	59,100	20,435
Snow Hill township.....	108	15,965	4,161	155	855	6,151	2,320	435	1,339	1,089	452,570	164,450	99,850	32,815
Union township.....	268	35,097	11,100	391	863	12,137	7,487	512	1,593	1,014	1,448,230	389,825	235,185	64,560
Waverly township.....	93	16,903	5,416	130	1,229	3,649	1,535	877	2,710	1,357	595,455	153,325	95,755	25,724
<b>Linn County</b> .....	<b>2,357</b>	<b>360,787</b>	<b>155,047</b>	<b>5,103</b>	<b>10,883</b>	<b>132,012</b>	<b>30,262</b>	<b>16,512</b>	<b>4,560</b>	<b>12,438</b>	<b>21,531,231</b>	<b>5,572,660</b>	<b>3,156,255</b>	<b>988,603</b>
Baker township.....	193	27,073	11,087	62	235	10,743	1,923	1,285	671	1,067	1,344,600	299,535	149,775	46,880
Benton township.....	163	18,313	7,554	30	600	8,130	1,169	232	263	335	1,119,890	223,290	134,455	47,155
Brookfield township.....	152	24,064	11,540	563	811	8,487	1,550	439	82	322	1,988,555	624,210	394,300	86,890
Bucklin township.....	176	30,392	11,036	373	537	11,723	3,740	1,106	1,316	561	1,414,876	378,100	218,350	60,245
Clay township.....	184	29,621	14,491	106	1,200	7,800	3,669	1,063	77	1,160	1,774,621	497,530	258,170	102,155
Enterprise township.....	88	16,017	6,244	1	219	8,901	368	19	77	197	820,925	202,800	111,250	42,900
Grantsville township.....	156	23,735	9,671	175	327	10,254	1,394	797	838	279	1,068,440	253,500	145,650	42,640
Jackson township.....	222	33,889	14,900	500	2,410	10,031	2,081	1,109	1,117	2,741	2,976,985	530,850	289,500	88,627
Jefferson township.....	205	34,925	16,736	1,294	1,492	9,217	3,377	1,666	252	881	2,477,130	634,460	359,750	109,850
Loest Creek township.....	204	30,314	13,020	63	320	13,014	2,628	197	313	759	2,132,254	503,210	359,050	81,190
Mareline township.....	146	16,148	6,516	787	168	5,988	1,887	356	150	296	1,010,615	263,780	153,300	44,335
North Salem township.....	175	27,105	10,560	28	800	13,017	2,039	139	207	335	1,203,250	345,875	188,900	68,485
Parson Creek township.....	177	28,470	12,971	953	1,435	5,933	2,932	1,475	371	2,400	2,180,360	573,360	302,600	123,171
Yellow Creek township.....	116	20,651	8,721	108	329	8,774	1,485	578	330	326	1,018,760	223,580	117,980	44,575
<b>Livingston County</b> .....	<b>2,007</b>	<b>284,463</b>	<b>125,878</b>	<b>16,980</b>	<b>14,968</b>	<b>54,796</b>	<b>34,410</b>	<b>20,021</b>	<b>5,032</b>	<b>12,402</b>	<b>17,325,116</b>	<b>4,453,378</b>	<b>2,383,239</b>	<b>817,069</b>
Blue Mound township.....	156	26,014	11,502	929	980	7,519	2,520	849	618	1,097	1,520,867	391,687	218,325	56,615
Chillicothe township.....	200	24,271	10,917	8,079	465	3,236	4,294	1,255	263	762	2,001,920	625,250	362,400	94,465
Cream Ridge township.....	170	23,338	11,860	475	988	4,061	2,643	1,618	460	1,233	1,235,745	328,761	167,231	61,667
Fairview township.....	180	25,222	10,835	1,890	1,011	6,076	2,738	884	485	1,303	1,378,450	321,675	171,500	74,000
Grand River township.....	180	25,219	10,580	1,433	1,644	4,828	2,635	1,702	195	2,300	1,190,030	414,565	262,888	75,395
Green township.....	76	10,954	4,304	1,707	844	1,529	1,832	215	336	366	796,640	179,400	109,040	43,200
Jackson township.....	273	36,549	14,853	1,663	1,430	4,576	9,456	2,639	988	1,444	1,909,480	462,440	281,775	86,327
Medicine township.....	111	19,035	8,932	223	1,236	4,491	2,045	903	240	965	1,023,900	263,800	118,550	43,072
Monroe township.....	102	21,225	9,225	1,340	2,423	6,239	741	440	90	727	1,378,972	340,400	177,525	61,830
Mooresville township.....	140	18,520	7,881	1,329	845	1,151	2,484	4,407	608	565	1,242,855	289,830	174,850	56,790
Rich Hill township.....	129	19,279	10,429	326	557	4,463	1,887	798	347	482	1,474,330	390,835	180,400	65,933
Sampsel township.....	132	17,874	6,336	1,850	1,263	2,968	1,865	2,273	233	571	828,167	212,140	125,275	39,335
Wheeling township.....	118	17,133	9,222	714										

AGRICULTURE—MISSOURI

NUMBER OF FARMS, FARM ACREAGE, AND SPECIFIED FARM VALUES, BY COUNTIES AND MINOR CIVIL DIVISIONS: 1930—Continued

COUNTY AND MINOR CIVIL DIVISION	Number of farms April 1, 1930	ALL LAND IN FARMS, APRIL 1, 1930, CLASSIFIED ACCORDING TO USE IN 1929									SPECIFIED FARM VALUES, APRIL 1, 1930			
		All land in farms (acres)	Crop land			Pasture land			Wood-land not used for pasture (acres)	All other land in farms (acres)	Farm land and buildings (dollars)	All farm buildings (dollars)	Farmers' dwellings (dollars)	Farm implements and machinery (dollars)
			Crops harvested (acres)	Crop failure (acres)	Idle or fallow (acres)	Flow-able (acres)	Wood-land (acres)	All other (acres)						
<b>Macon County</b> .....	<b>3,439</b>	<b>464,531</b>	<b>101,745</b>	<b>4,560</b>	<b>19,155</b>	<b>147,273</b>	<b>59,946</b>	<b>28,405</b>	<b>8,478</b>	<b>15,960</b>	<b>22,682,610</b>	<b>6,639,833</b>	<b>3,917,485</b>	<b>1,238,899</b>
Bever township.....	234	16,301	7,665	108	743	4,713	1,852	634	14	544	1,085,900	406,130	257,325	34,865
Callao township.....	153	16,273	6,775	328	1,637	5,343	1,012	371	215	592	1,148,260	397,300	231,200	92,263
Chariton township.....	190	18,362	5,918	58	498	1,221	1,947	8,854	193	573	566,800	196,395	105,700	60,300
Drake township.....	102	18,471	6,886	284	191	8,073	2,220	63	338	406	899,025	176,550	104,400	46,765
Eagle township.....	147	19,490	8,793	587	375	3,062	3,154	671	105	803	855,300	325,350	184,780	40,665
Easy township.....	91	18,284	6,328	271	553	7,300	1,863	9	335	515	876,120	146,450	87,950	50,285
Hudson township.....	241	20,856	8,111	70	299	3,304	4,910	961	28	1,173	1,470,060	617,810	404,730	92,662
Independence township.....	152	20,715	8,885	7	506	7,913	1,857	614	309	623	938,730	257,500	154,460	43,390
Jackson township.....	180	19,683	9,035	696	1,063	6,754	1,659	210	218	655	845,595	259,475	155,975	41,162
Johnson township.....	130	8,745	4,310	37	471	2,914	4,463	27	231	292	349,055	104,230	67,035	17,175
La Plata township.....	159	21,627	11,432	389	636	4,066	1,471	2,123	176	1,334	1,466,825	455,075	256,475	91,795
Liberty township.....	168	22,437	9,399	265	1,305	7,724	1,747	1,309	167	581	982,655	320,750	185,515	60,675
Lingo township.....	150	26,389	7,523	317	952	7,972	3,013	4,671	1,027	914	986,110	237,125	131,650	38,165
Lyda township.....	137	19,582	8,323	92	620	7,609	1,798	513	168	459	1,030,550	284,150	159,100	78,710
Middle Fork township.....	153	20,669	7,906	204	1,105	4,477	4,784	1,616	335	202	643,225	157,272	90,625	26,515
Morrow township.....	107	14,668	5,712	48	2,706	3,952	710	340	485	655	633,730	177,650	116,550	44,827
Narrows township.....	165	20,576	7,880	7	942	5,646	4,769	439	329	564	928,340	296,300	179,500	34,135
Richland township.....	129	18,435	7,188	115	701	5,956	2,994	20	1,067	494	939,735	278,400	196,350	30,000
Round Grove township.....	137	20,801	11,483	42	1,208	6,972	290			806	1,160,200	263,900	138,150	69,930
Russell township.....	108	17,301	5,370	217	15	6,521	2,588	1,304	1,040	246	744,500	216,250	129,500	35,143
Ten Mile township.....	151	21,811	11,345	75	879	7,358	890	315	126	1,123	1,141,800	285,000	148,960	72,200
Valley township.....	145	21,665	8,369	216	1,194	8,048	2,806	362	794	376	1,078,300	311,395	163,360	62,225
Walnut Creek township.....	101	20,319	7,475	177	466	7,117	2,089	2,107	204	682	932,595	200,275	121,875	37,070
White township.....	134	23,051	9,112		18	8,718	2,460	872	574	1,297	888,000	268,500	145,780	37,930
<b>Madison County</b> .....	<b>965</b>	<b>184,629</b>	<b>39,552</b>	<b>634</b>	<b>6,252</b>	<b>15,850</b>	<b>16,301</b>	<b>3,080</b>	<b>48,505</b>	<b>6,455</b>	<b>3,298,310</b>	<b>1,144,860</b>	<b>657,080</b>	<b>213,368</b>
Big Creek township.....	60	9,960	2,408	30	401	580	561	115	5,419	446	158,600	68,750	30,625	15,480
Castor township.....	125	15,374	3,483	156	1,088	1,260	1,437	387	6,371	1,162	251,990	97,300	58,000	17,512
Central township.....	65	12,520	3,094	32	225	798	2,194	160	5,745	329	172,900	64,300	35,490	24,105
Liberty township.....	86	12,212	3,705	166	717	672	1,611	432	4,481	528	244,365	40,425	20,610	13,275
Marquand township.....	129	15,839	4,422	88	459	1,452	1,499	223	6,930	706	252,930	104,575	50,200	22,780
Mine La Motte township.....	33	2,943	1,080	100	559	237	365	235	100	65	65,540	11,210	6,665	4,620
Polk township.....	169	24,199	8,989	45	993	2,990	4,274	367	6,445	840	640,585	228,050	128,465	40,235
St. Francois township.....	69	10,270	3,187	35	433	965	591	368	4,002	380	275,300	78,875	40,250	21,800
St. Michael township.....	206	24,623	7,229	7	1,068	7,319	3,115	829	3,368	1,658	1,121,100	413,775	265,075	39,430
Twelvemile township.....	33	6,687	1,965	5	339	271	351	1	3,505	230	113,000	36,900	21,700	13,875
<b>Marion County</b> .....	<b>1,504</b>	<b>288,809</b>	<b>64,193</b>	<b>1,652</b>	<b>7,511</b>	<b>33,468</b>	<b>103,544</b>	<b>11,333</b>	<b>39,926</b>	<b>15,181</b>	<b>5,939,295</b>	<b>1,764,659</b>	<b>951,645</b>	<b>446,218</b>
Boone township.....	221	29,350	8,554	384	1,186	3,940	13,540	4,866	5,360	1,520	809,805	194,614	104,500	62,105
Dry Creek township.....	145	26,901	6,048	7	1,627	2,332	11,923	1,082	5,689	793	553,470	108,040	65,140	28,951
Jackson township.....	279	66,180	16,114	161	926	8,259	31,554	1,187	4,531	3,454	1,494,525	424,440	254,500	121,800
Jefferson township.....	300	45,856	11,905	516	2,722	12,362	1,831	6,677	2,165	1,157,760	494,810	212,385	108,728	
Johnson township.....	250	33,529	9,775	210	1,416	5,750	7,857	1,111	2,266	5,144	945,150	271,895	156,525	70,745
Miller township.....	214	34,455	8,003	311	1,017	3,338	16,647	1,037	3,740	1,272	702,280	215,950	130,570	34,727
Spring Creek township.....	95	18,538	3,796	62	123	2,122	9,720	218	1,663	833	276,315	54,910	27,875	19,360
<b>Marion County</b> .....	<b>1,581</b>	<b>244,980</b>	<b>102,223</b>	<b>8,470</b>	<b>17,255</b>	<b>53,673</b>	<b>29,535</b>	<b>16,144</b>	<b>7,736</b>	<b>9,953</b>	<b>15,380,553</b>	<b>4,612,547</b>	<b>2,563,660</b>	<b>892,921</b>
Fabius township.....	296	46,813	20,816	3,270	6,599	8,625	3,924	1,533	781	1,265	3,675,248	947,060	497,780	221,529
Liberty township.....	173	30,944	15,021	600	3,203	3,143	4,387	1,965	826	1,796	2,628,590	820,625	441,325	159,425
Mason township.....	82	6,127	2,310	188	503	676	716	1,082	133	519	790,100	301,650	220,850	43,650
Miller township.....	188	18,772	9,183	374	1,079	3,325	3,039	127	729	1,157	1,799,270	540,282	306,770	108,571
Round Grove township.....	236	32,102	11,077	1,367	794	9,650	3,485	2,208	2,315	1,237	1,273,230	386,500	197,860	82,980
South River township.....	97	16,577	7,895	79	839	3,887	2,572	786	172	647	1,106,225	329,000	109,250	76,750
Union township.....	189	31,843	12,488	1,330	993	7,782	3,612	3,315	1,338	985	1,280,750	494,550	270,750	65,911
Warren township.....	360	61,810	23,730	1,262	3,275	16,085	7,800	4,839	2,044	2,775	2,777,170	792,880	459,075	133,255
<b>Mercer County</b> .....	<b>1,828</b>	<b>269,189</b>	<b>112,856</b>	<b>3,734</b>	<b>5,638</b>	<b>95,393</b>	<b>27,599</b>	<b>12,851</b>	<b>2,502</b>	<b>8,686</b>	<b>12,353,928</b>	<b>3,173,805</b>	<b>1,925,985</b>	<b>649,675</b>
Harrison township.....	198	24,170	10,554	136	220	6,163	2,544	3,918	93	544	1,170,335	242,255	164,875	54,627
Lindsay township.....	233	34,056	14,663	347	1,024	11,920	2,695	610	768	1,705	1,452,082	390,805	215,390	76,625
Madison township.....	179	24,984	11,212	253	354	7,133	3,843	1,169	273	647	1,096,400	352,985	199,895	69,820
Marion township.....	234	29,495	10,579	281	544	9,461	6,870	836	82	1,662	1,285,300	353,900	220,450	44,227
Medicine township.....	185	29,232	13,825	274	689	11,422	1,022	55	259	1,562	1,444,701	402,115	215,905	52,780
Morgan township.....	200	32,726	10,608	1,235	314	13,301	3,375	3,119	211	563	1,656,023	388,900	237,400	62,173
Ravanna township.....	219	34,216	16,158	171	773	14,880	1,558	170	107	609	1,630,115	490,060	214,985	55,103
Somerset township.....	152	25,746	12,481	246	826	10,271	1,054	117	160	591	1,089,090	269,650	139,140	55,664
Washington township.....	228	34,662	12,446	791	1,090	19,896	4,638	2,869	469	1,583	1,629,830	434,075	229,925	78,756
<b>Miller County</b> .....	<b>1,978</b>	<b>316,608</b>	<b>73,329</b>	<b>2,177</b>	<b>14,521</b>	<b>54,989</b>	<b>125,968</b>	<b>24,912</b>	<b>10,919</b>	<b>8,793</b>	<b>8,642,175</b>	<b>2,611,590</b>	<b>1,542,205</b>	<b>574,499</b>
Equality township.....	163	32,497	5,557	254	3,370	7,059	7,381	7,199	1,300	287	687,370	177,375	104,300	26,170
Franklin township.....	206	29,622	7,145	144	1,917	3,724	13,091	1,954	1,020	627	883,565	277,055	175,435	48,805
Glaz township.....	318	59,906	10,064	392	2,452	11,985	30,935	1,938	1,590	1,296	1,28			



# AGRICULTURE—MISSOURI

341

## NUMBER OF FARMS, FARM ACREAGE, AND SPECIFIED FARM VALUES, BY COUNTIES AND MINOR CIVIL DIVISIONS: 1930—Continued

COUNTY AND MINOR CIVIL DIVISION	Number of farms April 1, 1930	ALL LAND IN FARMS, APRIL 1, 1930, CLASSIFIED ACCORDING TO USE IN 1929								SPECIFIED FARM VALUES, APRIL 1, 1930				
		All land in farms (acres)	Crop land			Pasture land			Wood-land not used for pasture (acres)	All other land in farms (acres)	Farm land and buildings (dollars)	All farm buildings (dollars)	Farmers' dwellings (dollars)	Farm implements and machinery (dollars)
			Crops harvested (acres)	Crop failure (acres)	Idle or fallow (acres)	Plow-able (acres)	Wood-land (acres)	All other (acres)						
<b>Moniteau County</b> .....	<b>1,791</b>	<b>242,244</b>	<b>98,246</b>	<b>3,981</b>	<b>15,404</b>	<b>53,934</b>	<b>32,504</b>	<b>23,244</b>	<b>9,458</b>	<b>10,478</b>	<b>11,623,963</b>	<b>4,044,325</b>	<b>2,215,480</b>	<b>717,722</b>
Burris Fork township.....	178	22,705	7,047	864	1,474	966	3,332	7,269	510	823	1,008,280	374,678	199,475	56,000
Harrison township.....	152	19,630	8,611	265	1,738	2,201	1,679	3,436	699	1,001	800,370	294,100	149,600	55,195
Linn township.....	351	50,584	16,710	1,571	2,641	10,284	9,185	4,499	3,480	2,214	2,145,565	705,700	381,785	153,820
Moreau township.....	175	22,759	9,328	297	1,514	7,324	2,579	455	476	786	1,167,978	386,475	206,385	70,745
Pilot Grove township.....	271	34,314	13,738	340	2,514	9,397	3,815	1,866	1,169	1,475	1,467,510	562,425	302,050	75,219
Walker Fork township.....	461	61,155	21,174	693	3,593	14,206	10,417	4,966	2,783	3,303	2,910,890	1,103,050	612,715	182,453
Willow Fork township.....	203	31,097	15,738	451	1,930	6,636	1,497	733	336	876	2,133,430	625,900	363,450	126,255
<b>Monroe County</b> .....	<b>2,375</b>	<b>370,538</b>	<b>142,141</b>	<b>6,298</b>	<b>29,403</b>	<b>87,630</b>	<b>49,141</b>	<b>30,296</b>	<b>5,352</b>	<b>10,277</b>	<b>16,682,163</b>	<b>5,527,845</b>	<b>3,193,167</b>	<b>989,901</b>
Clay township.....	207	33,656	15,018	293	2,191	10,469	4,058	200	333	454	1,567,005	536,805	298,155	114,775
Indian Creek township.....	65	12,494	5,140	164	1,137	2,600	656	2,089	155	637	447,140	140,900	70,300	22,020
Jackson township.....	584	87,061	31,473	1,894	8,843	25,849	9,702	5,993	893	2,712	4,628,350	1,736,550	980,265	259,566
Jefferson township.....	279	49,481	15,495	1,313	2,247	8,421	13,069	5,207	1,218	1,481	1,732,939	571,150	388,392	74,705
Marion township.....	315	37,130	12,818	296	3,452	4,860	4,760	9,308	338	1,295	1,547,585	527,950	329,800	100,705
Monroe township.....	110	20,379	8,385	155	1,261	5,032	3,395	1,306	90	675	1,220,419	299,150	176,450	49,585
South Fork township.....	221	40,366	16,727	128	3,947	10,791	6,509	891	798	584	1,781,955	475,390	259,930	109,090
Union township.....	243	33,143	12,796	291	3,412	11,279	2,270	1,747	665	583	1,496,335	494,325	294,175	87,545
Washington township.....	172	32,670	12,252	233	2,678	8,674	3,607	3,400	619	1,206	1,120,980	388,425	189,000	69,045
Woodlawn township.....	179	24,168	11,429	1,831	235	5,554	1,184	75	243	607	1,139,455	357,300	206,700	102,025
<b>Montgomery County</b> .....	<b>1,867</b>	<b>271,884</b>	<b>107,043</b>	<b>5,920</b>	<b>22,312</b>	<b>53,699</b>	<b>43,987</b>	<b>15,260</b>	<b>14,656</b>	<b>8,977</b>	<b>10,587,910</b>	<b>3,872,952</b>	<b>2,224,175</b>	<b>722,257</b>
Bear Creek township.....	413	59,450	28,708	292	5,762	12,441	4,460	3,514	1,823	2,450	2,285,462	870,150	480,300	170,197
Danville township.....	265	40,375	13,379	1,064	2,053	9,550	14,403	2,123	2,487	1,016	1,467,153	514,130	288,905	63,562
Loutre township.....	342	51,162	13,318	2,427	3,719	3,845	13,847	5,124	6,984	1,898	2,422,080	793,365	420,185	156,583
Montgomery township.....	308	43,351	19,794	827	4,131	9,897	4,556	1,816	865	1,435	1,549,580	677,400	415,900	111,425
Prairie township.....	266	36,890	15,174	508	3,077	10,328	4,009	1,158	1,281	1,284	1,347,185	438,952	248,125	99,170
Upper Loutre township.....	273	34,617	16,670	802	3,570	7,338	2,712	1,525	1,066	914	1,516,450	622,300	370,700	121,320
<b>Morgan County</b> .....	<b>1,719</b>	<b>269,608</b>	<b>84,070</b>	<b>2,851</b>	<b>12,831</b>	<b>35,973</b>	<b>79,358</b>	<b>14,568</b>	<b>24,705</b>	<b>15,258</b>	<b>10,159,632</b>	<b>3,955,069</b>	<b>1,621,675</b>	<b>589,354</b>
Buffalo township.....	162	34,242	5,204	220	455	1,699	10,612	852	2,532	3,468	594,045	124,275	72,135	37,717
Haw Creek township.....	383	64,268	21,030	192	3,078	5,708	20,531	2,887	8,158	2,684	2,483,632	708,050	442,600	151,717
Mill Creek township.....	231	31,238	9,566	816	3,220	7,325	3,833	2,233	1,946	2,299	1,155,443	333,684	147,085	49,232
Moreau township.....	518	68,252	27,860	809	3,475	13,599	12,611	4,168	3,157	2,573	3,445,582	1,062,700	585,415	199,307
Osage township.....	164	29,393	6,075	194	1,120	1,260	13,544	1,071	5,610	489	782,755	142,975	82,045	30,730
Richland township.....	261	42,115	14,335	620	1,483	6,351	9,222	3,357	3,002	3,745	1,728,175	498,445	282,865	120,651
<b>New Madrid County</b> .....	<b>3,825</b>	<b>258,637</b>	<b>176,808</b>	<b>12,149</b>	<b>55,790</b>	<b>7,580</b>	<b>9,091</b>	<b>1,510</b>	<b>8,435</b>	<b>7,173</b>	<b>13,968,510</b>	<b>2,453,445</b>	<b>1,445,766</b>	<b>802,821</b>
Anderson township.....	323	29,433	17,974	1,076	3,711	1,328	1,788	108	1,640	1,808	1,305,515	233,025	129,415	85,358
Big Prairie township.....	590	50,704	38,505	4,128	2,750	1,481	1,865	526	1,367	1,382	3,513,577	466,525	268,055	180,780
Cano township.....	657	44,728	24,304	906	14,100	1,342	2,130	714	1,021	1,021	2,242,653	471,435	276,366	120,945
Hough township.....	88	3,112	1,228	830	157	50	221	21	436	180	89,120	19,300	11,600	6,010
La Font township.....	388	16,792	15,835	558	102	206	27	3	61	61	980,005	200,025	147,425	84,410
Le Baur township.....	329	18,337	11,245	1,294	2,642	183	921	61	1,779	212	889,985	172,320	76,465	39,422
Lewis township.....	209	13,136	7,835	185	3,429	383	734	-----	330	240	677,730	115,775	68,520	30,506
New Madrid township.....	629	35,038	28,299	758	3,439	1,298	613	75	114	482	1,562,050	290,250	184,630	123,837
Portage township.....	326	16,574	11,777	1,126	1,105	465	873	474	321	433	698,725	155,360	109,695	34,771
St. John township.....	89	6,674	2,744	730	1,862	45	424	80	635	448	239,375	68,580	37,025	16,965
West township.....	282	23,869	17,100	552	2,453	899	795	12	1,062	866	1,796,835	260,830	136,670	79,827
<b>Newton County</b> .....	<b>3,380</b>	<b>311,140</b>	<b>199,150</b>	<b>4,674</b>	<b>21,413</b>	<b>50,338</b>	<b>69,045</b>	<b>13,847</b>	<b>11,743</b>	<b>10,930</b>	<b>16,569,965</b>	<b>4,537,801</b>	<b>2,705,970</b>	<b>908,563</b>
Benton township.....	228	18,325	5,900	96	1,912	4,052	3,901	579	1,197	688	801,890	221,225	124,195	36,863
Berwick township.....	81	10,695	3,927	135	679	1,647	2,035	1,436	424	412	558,450	141,650	69,790	35,735
Buffalo township.....	293	24,511	7,210	310	1,041	6,502	7,976	203	442	827	942,555	233,475	121,325	49,802
Dayton township.....	112	9,752	2,809	92	925	1,293	3,500	507	231	395	426,560	94,940	43,185	21,537
Five Mile township.....	120	10,777	3,156	183	1,434	1,839	3,336	55	244	430	450,210	115,160	67,655	22,170
Franklin township.....	314	30,159	16,952	404	834	5,237	7,715	2,238	1,702	1,077	1,711,385	519,440	340,555	115,459
Granby township.....	307	25,668	10,335	631	2,262	5,015	7,387	1,292	979	767	1,042,180	261,825	182,980	56,413
Marion township.....	346	41,088	21,524	628	2,307	6,347	6,431	1,315	1,198	1,341	1,837,415	551,445	344,967	109,722
Neosho township.....	562	40,048	14,120	769	2,398	7,595	9,844	1,670	1,600	2,052	3,031,125	1,034,211	612,571	194,969
Newtonia township.....	153	14,409	8,147	211	845	3,105	1,283	245	224	349	909,340	199,955	130,375	41,635
Seneca township.....	105	10,241	3,766	92	781	704	2,983	1,615	50	298	490,420	141,875	90,515	27,890
Shoal Creek township.....	179	18,860	4,192	455	895	2,603	8,844	642	394	841	1,414,870	275,925	150,782	64,399
Van Buren township.....	324	38,264	20,224	382	3,257	3,541	5,770	1,530	2,485	1,075	1,722,260	438,795	256,900	122,242
West Benton township.....	256	18,337	6,888	286	1,843	3,858	4,088	520	476	378	1,225,315	326,580	200,295	69,727
<b>Nodaway County</b> .....	<b>3,437</b>	<b>524,065</b>	<b>276,705</b>	<b>34,649</b>	<b>8,845</b>	<b>134,863</b>	<b>24,234</b>	<b>22,071</b>	<b>4,412</b>	<b>18,988</b>	<b>51,462,356</b>	<b>10,977,317</b>	<b>5,794,997</b>	<b>2,237,675</b>
Atchison township.....	248	33,737	17,761	2,778	745	7,394	664	2,782	354	1,259	3,042,335	600,870	330,450	133,747
Grant township.....	203	28,416	12,235	1,070	6,351	2,451	1,997	496	716	621	2,538,790	649,350	317,600	122,965
Green township.....	173	30,721	17,598	5,162	359	7,759	1,911	2,616	163	1,1				

NUMBER OF FARMS, FARM ACREAGE, AND SPECIFIED FARM VALUES BY COUNTIES AND MINOR CIVIL DIVISIONS: 1930--Continued

COUNTY AND MINOR CIVIL DIVISION	Number of farms April 1, 1930	ALL LAND IN FARMS, APRIL 1, 1930, CLASSIFIED ACCORDING TO USE IN 1929									SPECIFIED FARM VALUES, APRIL 1, 1930			
		All land in farms (acres)	Crop land			Pasture land			Wood-land not used for pasture (acres)	All other land in farms (acres)	Farm land and buildings (dollars)	All farm buildings (dollars)	Farmers' dwellings (dollars)	Farm implements and machinery (dollars)
			Crops harvested (acres)	Crop failure (acres)	Idle or fallow (acres)	Flow-able (acres)	Wood-land (acres)	All other (acres)						
<b>Oregon County</b>	<b>1,797</b>	<b>969,673</b>	<b>49,750</b>	<b>1,009</b>	<b>19,936</b>	<b>52,356</b>	<b>63,953</b>	<b>16,784</b>	<b>49,964</b>	<b>15,861</b>	<b>4,811,180</b>	<b>1,520,833</b>	<b>984,605</b>	<b>327,926</b>
Big Apple township	190	32,502	4,917	84	1,515	7,746	13,094	95	4,574	477	699,895	232,755	152,010	44,055
Black Pond township	48	7,061	1,324	61	111	240	1,860	1,778	1,070	387	106,450	37,800	15,600	5,230
Cedar Bluff township	62	11,973	2,150	61	1,581	1,969	3,798	656	1,557	181	169,880	38,950	26,225	10,150
Falling Spring township	31	5,308	730		581	550	108	300	1,205	1,844	74,800	18,650	10,125	6,830
Franks township	18	4,538	461	20	118	424	655	1,709	630	521	60,700	17,700	8,300	1,240
Goebel township	68	7,689	1,316	26	1,038	903	673	25	3,255	263	90,930	33,585	20,830	4,005
Highland township	109	17,054	3,158	11	779	7,180	4,628	135	1,429	182	282,955	91,190	63,875	18,442
Jobe township	79	11,433	3,036	11	1,274	3,705	1,149	161	1,343	269	207,450	51,425	30,000	13,490
Johnson township	41	18,560	2,404	52	1,458	2,800	1,513	100	3,051	573	156,775	65,800	40,850	8,865
King township	99	21,832	3,738	20	744	2,080	5,190	6,477	2,344	639	404,920	114,277	73,785	27,204
Moore township	139	16,438	4,337	24	938	3,526	2,182	710	2,836	1,805	285,440	73,900	44,930	26,415
Myrtle township	243	30,675	5,968	178	2,830	5,222	3,729	1,126	8,082	3,540	550,975	171,810	105,495	40,524
Oak township	33	3,640	848	99	409	534	478	88	1,025	159	50,450	15,560	9,725	2,560
Piney township	199	30,893	5,823	141	2,993	6,004	6,528	1,419	8,078	297	610,200	205,450	139,015	43,160
Thayer township	236	26,451	5,097	154	2,110	5,049	7,069	1,235	3,689	1,208	801,650	223,170	158,775	41,096
Woodside township	104	11,673	2,664	33	987	2,420	1,036	254	1,001	3,280	225,750	85,265	45,820	22,426
<b>Osage County</b>	<b>1,890</b>	<b>337,292</b>	<b>78,540</b>	<b>5,113</b>	<b>14,671</b>	<b>35,446</b>	<b>110,345</b>	<b>33,484</b>	<b>51,109</b>	<b>8,544</b>	<b>9,472,789</b>	<b>3,204,923</b>	<b>1,715,860</b>	<b>646,293</b>
Benton township	352	53,855	14,322	1,649	3,440	8,984	11,909	2,261	10,467	1,473	1,723,044	530,235	307,600	78,142
Crawford township	439	65,122	15,348	944	3,182	8,684	18,925	11,364	5,046	1,629	1,900,670	590,715	326,505	106,700
Jackson township	202	49,378	11,107	681	973	1,972	21,999	3,196	8,678	1,372	1,056,780	412,268	207,725	115,976
Jefferson township	283	51,293	12,669	671	2,125	7,078	11,969	1,562	14,964	1,434	1,203,385	403,195	218,135	74,262
Linn township	363	43,971	11,325	919	1,602	4,207	12,730	4,677	7,116	1,395	1,453,025	450,400	247,595	92,936
Washington township	301	73,693	14,408	349	3,349	4,571	34,013	10,424	5,438	1,241	2,135,885	818,110	405,300	178,207
<b>Ozark County</b>	<b>1,894</b>	<b>266,247</b>	<b>48,366</b>	<b>798</b>	<b>15,299</b>	<b>43,677</b>	<b>67,958</b>	<b>15,645</b>	<b>61,349</b>	<b>16,165</b>	<b>3,548,562</b>	<b>1,204,405</b>	<b>708,680</b>	<b>285,038</b>
Barren Fork township	125	15,843	2,109	48	736	3,394	2,870	619	4,548	519	259,040	85,825	52,300	15,802
Bayou township	290	25,865	4,424	96	1,880	5,077	4,601	2,268	4,439	3,150	360,375	132,675	80,775	38,221
Big Creek township	150	17,778	5,266	93	4,091	1,874	4,306	987	846	361	254,400	79,100	48,430	15,845
Bridges township	129	26,181	3,319	70	310	3,719	7,536	703	9,741	693	288,300	88,560	52,300	21,310
Dart township	49	6,876	1,218	7	324	1,341	656	349	2,211	790	107,510	32,800	18,665	6,190
Jackson township	115	11,313	2,600	17	349	1,544	2,596	388	3,535	284	220,100	76,150	40,625	15,522
Jasper township	90	11,509	1,992	110	523	957	1,563	896	365	5,103	131,450	49,710	29,380	9,184
Lick Creek township	100	15,006	2,436	81	849	2,242	4,214	232	4,658	294	177,070	69,375	43,460	11,150
Longrun township	39	7,313	1,221	7	135	922	2,649	304	1,984	91	78,000	27,650	14,025	7,885
Noble township	115	15,945	2,708	26	833	3,651	6,063	491	1,808	395	222,012	85,560	61,870	23,350
Nottingham township	61	12,429	1,729	13	1,394	5,969	3,778	2,360	1,776	166,360	51,400	32,065	11,875	
Pine Creek township	161	18,113	2,729	71	1,146	3,056	2,431	1,316	6,272	1,092	196,050	71,125	37,920	16,047
Pontiac township	39	6,887	1,045	4	868	694	1,565	203	2,227	171	81,400	25,100	13,325	6,545
Richland township	253	31,814	8,319	159	1,223	8,394	5,063	1,744	5,908	904	429,835	159,500	90,245	36,485
Spring Creek township	75	15,280	1,589	41	1,289	1,240	2,961	487	7,347	426	184,280	46,455	26,305	15,415
Thornfield township	111	21,295	3,188	3	280	2,969	9,265	2,376	1,721	1,183	265,150	84,330	48,080	29,498
Toledo township	52	9,919	1,460	12	1,249	3,710	3,710	1,564	1,379	533	115,050	38,560	20,900	11,887
<b>Pemiscot County</b>	<b>5,546</b>	<b>211,692</b>	<b>169,410</b>	<b>5,059</b>	<b>13,458</b>	<b>3,215</b>	<b>2,758</b>	<b>275</b>	<b>10,773</b>	<b>6,749</b>	<b>17,310,384</b>	<b>2,825,584</b>	<b>1,841,868</b>	<b>909,637</b>
Braggadocio township	316	14,423	9,519	696	1,974	162			1,736	351	1,150,131	217,635	138,835	48,515
Butler township	205	9,795	6,139	290	2,177	417	478	47	78	169	534,348	149,475	85,885	36,230
Concord township	361	13,543	11,802	58	85	224	146	68	674	486	1,007,490	178,080	121,820	47,889
Crozer township	523	18,140	17,963	199	105	235	62	22	38	516	2,152,650	242,834	163,930	122,748
Gayoso township	10	409	262	45		1			97	4	13,325	3,325	2,350	250
Goedar township	410	14,240	13,203	25	463	113	344	46	47	837,505	155,475	95,338	11,210	
Hadt township	289	12,132	9,626	469	1,048	188	50	29	214	528	1,053,090	180,600	108,230	67,585
Holland township	462	12,099	11,577	272	61	89	39	12	317	632	1,351,550	230,790	150,194	64,280
Little Prairie township	758	37,427	34,138	427	453	977	85	10	565	772	3,780,200	542,040	351,830	203,388
Little River township	466	22,075	12,327	314	1,444	246	670	6,330	744	1,426,000	190,505	131,828	78,705	
Organ township	12	1,971	689		781	28	210		245	18	43,120	4,500	2,225	6,630
Pasco township	553	13,750	8,070	534	4,590	54	139	14	79	252	939,109	206,573	150,445	65,719
Pemiscot township	697	19,188	15,863	1,046	8	139	64		206	1,262	1,322,951	193,950	132,000	71,385
Virginia township	586	20,374	18,241	64	265	342	472	73	149	968	1,699,795	310,810	207,885	98,013
<b>Perry County</b>	<b>1,868</b>	<b>349,654</b>	<b>88,869</b>	<b>16,094</b>	<b>18,687</b>	<b>39,618</b>	<b>27,512</b>	<b>13,859</b>	<b>42,667</b>	<b>15,168</b>	<b>10,338,460</b>	<b>3,499,335</b>	<b>1,876,690</b>	<b>898,449</b>
Bois Brule township	250	32,160	10,887	10,897	1,141	1,296	3,001	916	2,494	1,498	2,712,500	545,875	273,450	234,405
Brazeau township	223	34,685	12,889	1,017	763	3,258	3,698	1,218	7,430	4,312	1,340,830	566,825	319,675	109,816
Central township	294	30,805	12,536	504	2,359	4,762	3,188	2,386	3,004	2,096	908,887	631,300	352,856	117,342
Cinco Hommes township	251	30,886	11,117	68	2,787	5,931	3,245	2,079	3,714	1,925	1,473,175	339,125	189,550	74,785
St. Marys township	227	43,717	8,249	180	4,236	5,315	6,140	4,353	13,931	1,313	729,955	245,905	125,455	50,774
Salem township	175	24,002	8,453	342	2,488	2,865	1,086	309	6,981	1,238	851,982	317,850	170,245	77,277
Saline township	190	26,171	7,501	2,665	2,732	5,541	4,390	660	1,277	1,405	1,131,561	308,200	165,800	58,045
Union township	242	27,308	11,597	151	2,031	3,580	2,764	1,938	3,836	1,411	1,190,490	434,275	278,850	115,005
<b>Pettis County</b>	<b>2,813</b>	<b>400,597</b>	<b>204,335</b>	<b>4,950</b>	<b>15,299</b>	<b>66,302</b>	<b>37,083</b>	<b>30,347</b>	<b>7,399</b>	<b>15,132</b>	<b>27,894,496</b>	<b>7,674,825</b>	<b>4,535,767</b>	<b>1,337,738</b>
Blackwater township	192	31,848	16,326	577	1,839	3,253	1,593	5,259	609	2,392	1,986,054	563,500	286,500	

# AGRICULTURE—MISSOURI

343

## NUMBER OF FARMS, FARM ACREAGE, AND SPECIFIED FARM VALUES, BY COUNTIES AND MINOR CIVIL DIVISIONS: 1930—Continued

COUNTY AND MINOR CIVIL DIVISION	Number of farms April 1, 1930	ALL LAND IN FARMS, APRIL 1, 1930, CLASSIFIED ACCORDING TO USE IN 1929								SPECIFIED FARM VALUES, APRIL 1, 1930				
		All land in farms (acres)	Crop land			Pasture land			Wood-land not used for pasture (acres)	All other land in farms (acres)	Farm land and buildings (dollars)	All farm buildings (dollars)	Farmers' dwellings (dollars)	Farm implements and machinery (dollars)
			Crops harvested (acres)	Crop failure (acres)	Idle or fallow (acres)	Plow-able (acres)	Wood-land (acres)	All other (acres)						
<b>Phelps County</b> .....	<b>1,804</b>	<b>283,413</b>	<b>80,980</b>	<b>680</b>	<b>8,315</b>	<b>38,442</b>	<b>110,700</b>	<b>22,444</b>	<b>32,329</b>	<b>8,543</b>	<b>7,669,990</b>	<b>2,555,490</b>	<b>1,480,423</b>	<b>410,989</b>
Arlington township.....	150	20,367	4,034	43	445	2,569	10,341	341	2,314	280	727,920	227,930	145,930	32,965
Cold Spring township.....	171	31,854	6,795	79	967	4,619	10,937	4,775	2,847	835	728,760	239,730	132,365	43,081
Dawson township.....	123	17,988	4,870	64	329	2,944	4,661	669	3,837	614	540,540	134,500	72,790	27,826
Dillon township.....	270	39,008	11,339	144	1,526	6,085	10,892	5,787	1,881	1,354	1,264,160	487,975	264,925	86,059
Liberty township.....	40	19,106	2,394	15	375	2,077	9,064	1,058	3,708	412	279,140	95,130	51,265	12,725
Meramec township.....	127	30,771	6,120	31	162	4,436	13,631	2,501	2,781	1,109	660,800	182,700	107,153	27,926
Miller township.....	215	32,971	6,970	107	652	3,508	15,828	3,288	1,481	1,137	828,650	254,125	146,720	42,835
Rolla township.....	165	15,249	3,737	29	1,051	1,982	5,017	707	2,199	577	674,370	271,800	176,425	40,362
St. James township.....	185	16,241	4,054	37	522	3,962	6,510	236	865	55	853,125	351,950	215,900	38,800
Spring Creek township.....	209	59,898	10,647	131	2,283	6,260	23,819	3,082	11,416	2,170	1,012,525	309,950	166,950	58,430
<b>Pike County</b> .....	<b>2,357</b>	<b>369,049</b>	<b>138,937</b>	<b>11,659</b>	<b>24,407</b>	<b>88,885</b>	<b>56,253</b>	<b>21,833</b>	<b>12,045</b>	<b>15,630</b>	<b>16,560,971</b>	<b>5,249,196</b>	<b>3,129,264</b>	<b>669,909</b>
Ashley township.....	139	21,266	8,659	263	1,791	2,110	2,026	3,888	1,040	1,489	1,032,340	399,675	224,625	63,500
Buffalo township.....	341	52,240	16,694	2,248	2,394	10,722	9,130	2,083	1,542	1,573	2,879,382	1,017,405	678,914	179,571
Calumet township.....	311	57,105	21,803	3,689	4,783	11,279	10,775	5,496	2,679	3,365	3,091,096	970,175	521,800	133,027
Cuivre township.....	372	54,683	20,291	730	2,966	10,755	10,174	5,694	1,318	3,245	2,532,373	812,029	475,874	141,105
Hartford township.....	294	41,183	16,774	883	5,470	11,296	3,814	2,017	1,477	1,262	1,734,575	585,640	305,325	80,115
Indian township.....	207	25,704	11,249	339	2,690	5,126	3,789	1,125	385	1,493	982,115	369,550	211,650	58,120
Pena township.....	285	42,635	16,303	1,441	755	12,152	9,955	524	637	848	1,594,960	367,285	224,146	77,146
Prairieville township.....	139	21,008	6,600	387	749	6,913	2,315	2,739	619	786	874,510	264,577	176,800	51,190
Salt River township.....	58	12,557	3,622	1,502	852	1,295	4,656	262	141	227	439,740	106,750	63,305	29,253
Spencer township.....	211	40,442	16,442	177	1,957	11,237	4,838	3,322	1,333	1,236	1,489,480	387,450	239,825	76,882
<b>Platte County</b> .....	<b>1,803</b>	<b>232,265</b>	<b>121,164</b>	<b>13,517</b>	<b>6,846</b>	<b>30,318</b>	<b>38,058</b>	<b>11,609</b>	<b>2,368</b>	<b>8,185</b>	<b>23,728,928</b>	<b>5,734,215</b>	<b>3,135,345</b>	<b>1,131,367</b>
Carroll township.....	238	34,090	18,097	1,497	575	5,082	5,338	1,674	417	1,410	3,344,545	712,150	434,625	146,207
Fair township.....	144	19,395	9,612	1,758	537	4,842	3,902	302	23	509	1,955,970	412,425	238,000	87,521
Green township.....	288	33,256	21,106	2,342	206	6,962	6,962	577	638	842	3,603,000	1,032,660	644,120	222,355
Lee township.....	85	12,066	6,700	1,950	124	1,253	1,602	285	449	593	1,302,185	316,600	141,650	95,000
Marshall township.....	228	33,275	18,289	1,750	2,485	1,720	7,403	562	125	941	3,177,398	791,950	378,100	158,760
May township.....	133	18,147	10,772	281	516	3,195	1,577	1,232	45	529	2,273,280	552,520	307,400	94,770
Pettis township.....	281	30,704	14,381	1,053	833	3,262	4,835	4,782	244	1,354	3,645,875	820,350	488,100	100,100
Preston township.....	185	23,775	10,970	1,776	213	6,000	2,138	1,816	259	603	2,153,042	616,800	286,475	98,085
Waldron township.....	57	9,289	4,270	362	98	2,610	1,043	289	30	487	743,060	140,230	61,675	51,654
Weston township.....	164	14,308	6,907	748	1,239	1,881	2,318	180	118	917	1,630,973	428,710	178,800	76,915
<b>Polk County</b> .....	<b>3,258</b>	<b>364,190</b>	<b>192,943</b>	<b>1,818</b>	<b>12,998</b>	<b>83,553</b>	<b>76,248</b>	<b>31,793</b>	<b>12,367</b>	<b>12,504</b>	<b>15,715,206</b>	<b>4,804,839</b>	<b>2,794,513</b>	<b>823,992</b>
Benton township.....	376	46,537	16,879	315	1,710	11,960	7,267	5,668	1,299	1,419	1,896,675	562,850	294,275	101,541
Campbell township.....	123	12,733	4,272	33	421	1,709	2,578	2,113	862	745	518,400	179,775	105,775	33,755
Clivot township.....	102	12,813	3,326	61	1,058	1,709	4,632	2,337	302	378	430,175	124,400	73,715	23,488
Flemington township.....	51	7,844	2,620	42	264	1,437	884	1,923	516	158	538,480	99,760	55,600	18,290
Green township.....	230	27,520	9,406	183	719	12,867	1,113	829	487	1,138	898,400	309,550	194,650	57,176
Jackson township.....	254	26,128	9,728	359	901	7,660	4,677	1,983	592	1,138	1,210,946	465,100	271,600	69,465
Jefferson township.....	126	18,942	6,335	112	623	2,665	5,342	1,242	1,215	1,088	605,580	182,550	87,925	35,790
Johnson township.....	180	17,731	6,043	60	767	1,805	4,688	3,208	713	452	832,625	304,175	184,200	39,770
Looney township.....	323	33,348	12,943	82	1,143	7,185	6,396	3,561	805	1,233	1,584,855	406,550	236,755	101,740
McKinley township.....	178	21,595	7,221	338	428	5,189	6,834	908	477	500	584,595	182,325	116,658	24,051
Madison township.....	203	21,140	7,468	133	509	8,607	2,350	318	902	853	938,900	258,175	149,375	40,400
Marion township.....	565	54,063	22,305	81	1,317	18,295	6,100	2,900	1,948	1,117	3,287,145	979,320	600,755	135,772
Mooney township.....	285	35,378	13,502	152	1,244	7,717	8,312	2,435	985	1,531	1,342,105	364,825	199,875	68,660
Union township.....	142	16,350	6,815	19	1,854	3,943	1,693	1,381	617	1,118	813,445	214,425	154,250	48,530
Wishart township.....	121	12,059	4,080	143	628	2,767	2,196	1,708	305	287	437,900	178,925	93,415	31,665
<b>Pulaski County</b> .....	<b>1,454</b>	<b>220,858</b>	<b>51,937</b>	<b>608</b>	<b>4,426</b>	<b>31,192</b>	<b>93,355</b>	<b>16,081</b>	<b>17,901</b>	<b>6,408</b>	<b>6,655,332</b>	<b>1,738,850</b>	<b>1,015,160</b>	<b>335,018</b>
Cullen township.....	256	46,448	9,515	70	320	4,681	23,850	2,965	4,378	609	1,460,687	292,795	149,200	60,693
Liberty township.....	277	42,695	10,696	109	561	7,510	15,748	4,200	2,401	1,470	1,507,975	430,700	263,205	93,810
Piney township.....	145	21,938	5,232	26	246	3,651	7,338	30	5,233	182	602,950	114,700	68,655	29,165
Roubidoux township.....	126	22,493	4,979	9	741	3,556	6,750	3,670	2,201	587	439,350	107,440	67,580	31,748
Tavern township.....	334	49,619	11,893	240	1,884	7,949	21,588	2,492	2,861	1,612	1,302,525	415,990	237,135	72,897
Union township.....	266	37,665	9,622	154	674	4,745	18,081	1,674	827	1,888	1,212,865	367,225	206,375	36,863
<b>Putnam County</b> .....	<b>2,078</b>	<b>311,394</b>	<b>131,047</b>	<b>6,446</b>	<b>6,897</b>	<b>104,867</b>	<b>39,397</b>	<b>9,453</b>	<b>4,527</b>	<b>9,500</b>	<b>13,528,024</b>	<b>3,707,875</b>	<b>2,206,070</b>	<b>698,875</b>
Elm township.....	385	45,842	16,338	1,161	1,055	15,167	8,775	1,128	808	1,410	1,982,740	563,165	330,815	82,985
Grant township.....	108	14,625	4,695	1,534	721	3,859	2,342	175	207	1,092	497,865	144,600	82,165	21,098
Jackson township.....	154	24,540	11,586	172	128	7,248	2,960	1,000	255	1,191	915,730	294,600	177,625	52,802
Liberty township.....	209	28,323	9,032	1,565	816	6,008	7,738	2,216	571	1,877	977,456	301,680	164,675	72,297
Lincoln township.....	243	29,662	11,907	167	677	10,989	3,898	825	377	762	1,122,135	325,425	198,475	61,185
Medicine township.....	135	29,744	13,818	174	1,440	10,161	3,014	619	288	239	1,525,447	379,725	228,080	62,200
Richland township.....	153	19,767	8,522	246	168	6,373	3,497	662	326	371	725,447	194,735	142,180	40,987
Sherman township.....	124	21,815	10,209	345	413	13,849	2,956	630	310	824	879,985	178,860	104,500	39,770
Union township.....	196	33,115	15,697											

NUMBER OF FARMS, FARM ACREAGE, AND SPECIFIED FARM VALUES, BY COUNTIES AND MINOR CIVIL DIVISIONS: 1930—Continued

COUNTY AND MINOR CIVIL DIVISION	Number of farms April 1, 1930	ALL LAND IN FARMS, APRIL 1, 1930, CLASSIFIED ACCORDING TO USE IN 1929								SPECIFIED FARM VALUES, APRIL 1, 1930				
		All land in farms (acres)	Crop land			Pasture land			Wood-land not used for pasture (acres)	All other land in farms (acres)	Farm land and buildings (dollars)	All farm buildings (dollars)	Farmers' dwellings (dollars)	Farm implements and machinery (dollars)
			Crops harvested (acres)	Crop failure (acres)	Idle or fallow (acres)	Plow-able (acres)	Wood-land (acres)	All other (acres)						
<b>Randolph County</b>	<b>2,182</b>	<b>296,075</b>	<b>92,832</b>	<b>4,272</b>	<b>20,153</b>	<b>64,118</b>	<b>45,286</b>	<b>22,245</b>	<b>4,765</b>	<b>11,302</b>	<b>13,999,266</b>	<b>4,724,118</b>	<b>2,858,744</b>	<b>762,562</b>
Cairo township	187	25,424	9,217	314	2,041	8,457	3,816	424	546	609	1,449,380	454,426	266,100	89,726
Chardon township	247	35,018	12,525	413	3,633	14,987	3,783	566	1,039	1,072	1,598,450	548,340	333,090	86,016
Clifton township	133	15,856	5,673	271	1,533	2,438	1,146	3,846	185	744	910,535	304,210	193,375	31,885
Jackson township	90	15,967	3,265	57	1,783	3,665	2,424	1,130	273	358	727,355	201,945	112,179	35,411
Moniteau township	129	15,534	4,869	529	1,007	5,173	818	1,671	459	1,008	580,497	195,705	123,250	27,483
Prairie township	372	45,199	16,781	681	4,665	9,822	9,096	2,152	447	1,553	2,118,684	721,500	421,685	115,125
Salt River township	161	18,716	6,037	169	984	4,524	4,173	2,146	311	372	671,843	245,110	138,600	42,327
Salt Spring township	320	34,053	11,132	293	1,947	6,072	3,243	8,065	655	2,736	1,810,561	715,332	458,490	80,768
Silver Creek township	164	27,134	10,458	4	1,668	1,523	10,941	655	467	1,385	1,071,940	383,350	211,275	78,070
Sugar Creek township	266	18,265	6,348	1,095	565	5,812	2,795	900	146	604	1,593,930	666,300	420,700	160,220
Union township	113	13,939	4,527	466	1,275	1,645	3,048	1,850	267	861	866,091	287,900	173,400	64,832
<b>Ray County</b>	<b>2,707</b>	<b>284,293</b>	<b>153,951</b>	<b>13,752</b>	<b>13,450</b>	<b>82,540</b>	<b>26,820</b>	<b>17,163</b>	<b>5,837</b>	<b>10,760</b>	<b>22,830,908</b>	<b>5,673,085</b>	<b>3,387,030</b>	<b>1,061,381</b>
Camden township	174	18,018	8,134	3,521	1,246	3,843	294	23	100	857	1,472,945	279,155	167,305	78,500
Crooked River township	276	40,541	23,290	4,870	1,338	9,156	629	334	417	577	4,029,145	934,365	522,630	142,155
Fishing River township	345	31,125	10,786	316	1,383	7,423	4,121	5,292	733	1,071	1,928,345	507,915	307,790	83,636
Grape Grove township	520	66,133	33,348	467	1,452	24,066	3,999	112	1,046	1,603	3,471,420	986,060	601,250	190,497
Knoxville township	324	47,477	20,194	361	1,401	11,368	5,272	5,828	2,406	657	2,437,160	697,995	414,415	141,100
Orriok township	210	21,061	12,556	1,030	164	2,402	2,066	759	24	1,130	2,808,900	574,650	350,475	113,965
Polk township	258	32,804	14,616	174	1,709	9,373	4,089	268	268	613	1,700,050	383,350	221,200	78,540
Richmond township	600	67,044	31,027	2,113	4,697	14,709	6,320	3,023	863	4,292	4,782,883	1,187,645	720,915	232,875
<b>Reynolds County</b>	<b>1,306</b>	<b>166,971</b>	<b>43,575</b>	<b>1,009</b>	<b>5,823</b>	<b>6,691</b>	<b>23,135</b>	<b>10,839</b>	<b>66,242</b>	<b>9,658</b>	<b>3,007,150</b>	<b>893,967</b>	<b>521,058</b>	<b>233,114</b>
Black River township	155	15,169	3,695	197	544	1,033	558	101	7,829	1,212	245,580	62,390	37,803	21,488
Carroll township	296	31,935	9,695	67	890	757	2,958	830	15,064	1,714	511,130	170,830	105,145	47,141
Jackson township	115	14,532	3,982	12	1,380	865	1,066	96	6,698	703	300,050	72,250	45,000	18,334
Lesterville township	135	20,404	4,518	135	763	764	902	160	11,873	1,283	374,275	94,105	60,830	28,452
Logan township	379	49,550	13,485	163	1,064	1,798	4,987	3,121	23,151	2,461	980,645	345,401	188,305	68,639
Webb township	216	35,581	8,209	496	622	1,774	13,084	6,524	2,647	2,285	586,470	151,021	83,875	49,060
<b>Ripley County</b>	<b>1,578</b>	<b>174,155</b>	<b>48,076</b>	<b>758</b>	<b>10,645</b>	<b>21,546</b>	<b>27,088</b>	<b>5,262</b>	<b>54,801</b>	<b>5,976</b>	<b>3,782,833</b>	<b>1,181,822</b>	<b>717,305</b>	<b>292,277</b>
Current River township	89	6,015	2,541	22	104	1,179	1,269	62	287	21	237,900	46,350	25,225	19,245
Douphan township	180	17,419	4,909	190	910	2,785	3,576	584	3,912	553	449,660	170,140	105,385	30,412
Flatwoods township	62	7,601	1,624	64	463	685	651	141	3,769	214	156,130	52,275	33,875	14,520
Gatewood township	123	18,772	3,739	67	565	3,369	1,261	738	8,894	259	223,600	66,600	56,625	14,710
Harris township	124	11,460	4,039	52	579	1,682	891	1,605	2,288	324	272,135	93,210	60,725	19,091
Johnson township	50	6,717	1,369	5	261	507	396	82	2,976	121	111,000	38,450	23,900	8,550
Jordan township	121	12,357	3,157	5	1,078	613	1,306	90	5,653	455	222,100	76,690	43,550	21,600
Kelley township	40	8,062	1,686	69	453	252	845	9	4,298	410	156,440	29,250	15,733	14,000
Pine township	68	8,144	1,661	60	844	756	427	237	3,766	390	115,250	37,650	20,450	11,315
Poyner township	96	10,264	2,410	60	480	2,771	3,319	283	782	219	185,875	58,545	35,220	18,535
Sherley township	131	19,758	3,804	80	1,484	1,609	5,135	205	6,778	663	312,143	118,100	69,235	28,932
Thomas township	187	11,924	7,105	20	819	1,035	1,112	35	5,510	288	643,085	128,237	70,212	29,059
Union township	101	15,535	3,661	382	1,206	3,538	330	5,717	701	701	1,210,950	73,395	42,845	27,317
Varner township	129	11,496	3,912	163	942	1,726	1,962	342	1,848	661	298,475	103,000	63,275	20,071
Washington township	167	8,631	2,462	21	851	1,391	1,370	519	1,320	697	182,130	69,030	45,050	14,320
<b>St. Charles County</b>	<b>2,021</b>	<b>284,415</b>	<b>126,986</b>	<b>17,823</b>	<b>19,309</b>	<b>56,867</b>	<b>21,128</b>	<b>14,575</b>	<b>33,791</b>	<b>14,626</b>	<b>20,841,404</b>	<b>6,328,292</b>	<b>3,707,620</b>	<b>1,167,552</b>
Callaway township	261	36,210	12,262	643	4,088	6,343	1,239	1,575	8,577	1,480	1,244,900	534,800	346,300	72,095
Carver township	373	31,948	20,252	1,633	2,930	12,295	4,584	3,198	4,872	2,184	3,568,574	1,186,100	715,370	176,108
Dardenne township	415	38,991	26,624	3,320	4,358	9,089	4,039	3,291	3,717	3,123	3,844,560	1,202,100	692,255	172,090
Femine Osage township	287	48,586	14,862	1,525	2,269	2,464	7,766	5,499	12,681	1,580	2,221,610	805,192	480,615	139,815
Fortage Des Sioux township	303	43,591	24,165	7,029	2,964	2,379	2,056	472	2,058	2,448	4,654,460	979,150	516,090	319,770
St. Charles township	382	45,719	28,291	3,673	2,560	4,297	1,444	537	1,886	3,011	5,307,300	1,543,950	957,090	286,474
<b>St. Clair County</b>	<b>2,407</b>	<b>354,632</b>	<b>139,823</b>	<b>7,868</b>	<b>16,720</b>	<b>48,005</b>	<b>80,551</b>	<b>38,203</b>	<b>12,895</b>	<b>10,567</b>	<b>13,374,660</b>	<b>3,924,490</b>	<b>2,242,437</b>	<b>795,311</b>
Appleton township	192	25,774	15,670	202	491	5,909	910	1,481	248	863	1,435,200	468,900	292,475	123,575
Butler township	251	32,827	12,831	765	2,120	4,014	4,295	6,641	935	926	1,465,330	431,750	245,250	68,510
Center township	87	12,255	4,646	209	921	874	4,163	704	369	429	813,095	83,190	45,905	18,335
Chalk Level township	164	17,057	9,093	230	952	4,180	575	1,292	87	632	778,130	202,200	117,800	48,235
Collins township	152	20,111	6,645	29	286	794	2,549	8,297	87	533	689,605	211,710	110,975	39,405
Dallas township	115	15,624	4,994	540	267	4,746	2,361	1,115	1,085	485	682,940	147,100	93,825	30,405
Dayal township	152	22,268	9,454	294	537	632	7,124	3,010	700	607	628,000	221,900	109,010	36,842
Jackson township	118	19,997	5,286	819	344	2,850	7,018	1,982	854	644	1,524,630	420,025	261,000	65,842
Monogaw township	196	29,595	17,464	394	1,294	6,781	1,980	634	282	766	844,000	221,900	109,010	36,842
Osage township	96	16,727	4,907	1,627	787	3,065	2,736	2,116	1,453	652	1,524,630	420,025	261,000	65,842
Oswego township	266	27,490	6,913	1,372	1,349	1,357	12,379	1,644	1,913	473	1,167,920	345,650	206,275	36,955
Polk township	77	15,326	3,633	118	421	682	9,625	924	415	110	284,580	75,775	45,625	21,018
Rosee township	231	33,506	11,520	673	2,480	4,642	11,970	1,376	657	188	1,444,095	307,000	167,675	51,067
Speedwell township	198	29,331	12,097	468	2,434	1,886	5,592	4,349	640	1,855	975,630	271,600	157,945	82,390
Taber township	128	22,345	10,197	515	1,676	4,862	2,284							

# AGRICULTURE—MISSOURI

345

NUMBER OF FARMS, FARM ACREAGE, AND SPECIFIED FARM VALUES, BY COUNTIES AND MINOR CIVIL DIVISIONS: 1930—Continued

COUNTY AND MINOR CIVIL DIVISION	Number of farms April 1, 1930	ALL LAND IN FARMS, APRIL 1, 1930, CLASSIFIED ACCORDING TO USE IN 1929									SPECIFIED FARM VALUES, APRIL 1, 1930			
		All land in farms (acres)	Crop land			Pasture land			Wood-land not used for pasture (acres)	All other land in farms (acres)	Farm land and buildings (dollars)	All farm buildings (dollars)	Farmers' dwellings (dollars)	Farm implements and machinery (dollars)
			Crops harvested (acres)	Crop failure (acres)	Idle or fallow (acres)	Flow-able (acres)	Wood-land (acres)	All other (acres)						
<b>St. Louis County</b> .....	<b>3,058</b>	<b>172,729</b>	<b>86,282</b>	<b>8,480</b>	<b>18,698</b>	<b>13,986</b>	<b>15,822</b>	<b>5,678</b>	<b>10,695</b>	<b>13,378</b>	<b>51,146,480</b>	<b>13,698,515</b>	<b>8,461,575</b>	<b>1,896,865</b>
Honhomme township.....	498	48,196	22,445	1,896	4,433	3,494	8,221	1,548	2,730	3,429	10,652,255	2,647,850	1,364,385	332,666
Carondelet township.....	774	21,639	11,975	617	2,873	1,452	795	280	1,475	2,162	10,718,455	2,236,628	2,130,410	417,224
Central township.....	339	11,601	5,253	666	1,607	1,054	608	465	1,167	1,465	9,372,637	2,249,028	1,348,800	212,284
Meramec township.....	334	40,499	16,350	1,580	3,445	3,918	4,877	2,110	4,811	3,306	4,904,903	1,361,530	743,325	203,954
St. Ferdinand township.....	1,063	50,794	30,259	3,701	6,270	4,658	1,119	899	1,174	3,314	15,498,230	4,403,479	2,884,655	670,637
<b>St. Louis, city of</b> .....	<b>43</b>	<b>608</b>	<b>319</b>	<b>75</b>	<b>85</b>	<b>28</b>	<b>36</b>	<b>7</b>		<b>60</b>	<b>683,750</b>	<b>135,125</b>	<b>101,275</b>	<b>26,870</b>
<b>Sta. Genevieve County</b> .....	<b>1,204</b>	<b>222,413</b>	<b>51,992</b>	<b>6,018</b>	<b>13,952</b>	<b>25,236</b>	<b>41,901</b>	<b>10,919</b>	<b>59,300</b>	<b>11,095</b>	<b>6,118,811</b>	<b>2,138,075</b>	<b>1,179,590</b>	<b>428,275</b>
Beauvais township.....	232	42,119	9,216	1,331	1,684	5,371	9,215	2,331	11,388	1,583	972,270	356,900	204,495	60,697
Jackson township.....	171	40,022	6,807	1,348	3,004	5,072	11,057	3,090	8,240	1,404	917,180	318,650	173,105	59,065
Sta. Genevieve township.....	338	61,329	17,428	3,073	3,910	5,964	10,415	1,349	16,039	3,151	2,495,825	815,750	464,750	190,345
Saline township.....	205	36,184	7,836	67	929	5,682	6,096	1,908	11,802	1,824	677,565	267,900	127,195	42,865
Union township.....	258	42,759	10,705	199	3,425	6,167	5,118	2,181	11,831	3,133	1,061,071	378,875	209,975	75,663
<b>Saline County</b> .....	<b>2,764</b>	<b>429,795</b>	<b>218,152</b>	<b>10,552</b>	<b>14,715</b>	<b>137,686</b>	<b>20,291</b>	<b>15,400</b>	<b>7,829</b>	<b>15,370</b>	<b>39,674,026</b>	<b>8,540,635</b>	<b>5,017,798</b>	<b>1,928,935</b>
Arrow Rock township.....	244	36,172	14,790	1,169	1,525	14,194	1,868	264	790	1,572	2,783,050	685,760	387,740	162,029
Blackwater township.....	147	25,795	9,309	633	1,494	9,640	2,779	646	529	1,655	1,563,625	381,830	137,670	104,900
Cambridge township.....	314	42,271	22,528	1,873	1,171	12,095	1,538	612	710	1,744	3,708,028	887,725	541,305	161,800
Clay township.....	246	34,070	17,439	742	1,084	9,242	2,087	1,517	541	1,408	2,737,230	559,235	314,155	143,377
Elmwood township.....	272	41,831	25,107	231	870	11,884	555	1,944	183	1,457	4,776,490	885,210	503,420	205,127
Grand Pass township.....	212	42,294	24,284	1,979	1,172	12,000	894	557	380	1,028	5,172,172	902,210	538,345	233,885
Liberty township.....	234	32,562	14,552	313	2,009	8,261	2,489	3,008	691	1,079	2,181,000	635,185	364,645	160,715
Marshall township.....	444	67,823	36,779	1,023	2,654	20,181	3,396	2,024	1,044	2,525	7,536,686	1,564,065	967,530	292,189
Miami township.....	330	61,303	31,083	1,717	2,061	20,981	1,414	561	1,830	1,676	4,995,095	863,665	541,300	205,065
Salt Fork township.....	111	17,348	7,692	260	811	5,802	1,823	164	263	524	1,382,130	298,615	192,340	62,848
Salt Pond township.....	210	28,323	14,009	603	1,604	3,306	1,518	4,483	688	2,132	2,735,360	877,755	479,350	197,010
<b>Schuyler County</b> .....	<b>1,146</b>	<b>174,270</b>	<b>68,852</b>	<b>2,130</b>	<b>3,657</b>	<b>72,321</b>	<b>15,252</b>	<b>4,667</b>	<b>1,779</b>	<b>5,612</b>	<b>8,838,928</b>	<b>2,551,665</b>	<b>1,381,495</b>	<b>480,133</b>
Chariton township.....	87	15,005	4,885	475	942	5,576	1,579	705	175	668	691,500	162,400	82,915	26,770
Fabus township.....	191	25,029	10,889	127	679	11,405	1,142	236	17	534	1,407,945	427,400	263,600	60,528
Glenwood township.....	111	16,305	5,165	244	437	6,478	3,164	482	92	333	708,480	195,550	108,950	24,460
Independence township.....	194	29,701	9,413	582	301	14,647	1,972	1,608	263	1,005	1,218,140	308,350	168,850	66,625
Liberty township.....	184	24,516	10,361	136	145	10,734	2,048	282	16	664	1,490,350	509,325	274,780	82,600
Prairie township.....	263	42,100	15,943	666	1,127	15,355	4,247	888	1,166	1,808	2,131,633	637,840	326,180	124,915
Salt River township.....	116	21,434	11,106		26	8,126	1,100	366	50	570	1,291,880	321,300	156,290	94,175
<b>Scotland County</b> .....	<b>1,614</b>	<b>257,089</b>	<b>116,249</b>	<b>3,958</b>	<b>5,735</b>	<b>77,534</b>	<b>18,718</b>	<b>25,639</b>	<b>2,094</b>	<b>7,142</b>	<b>13,035,221</b>	<b>4,219,700</b>	<b>2,355,255</b>	<b>691,639</b>
Harrison township.....	172	24,803	12,205	470	942	5,036	2,054	3,150	151	795	1,421,812	437,000	251,650	74,787
Jefferson township.....	317	45,467	22,617	629	2,360	13,359	1,840	3,243	339	1,080	2,769,129	901,300	538,300	122,698
Johnson township.....	118	23,174	10,942	203	1,753	5,947	1,444	3,847	285	839	1,064,700	390,400	231,110	43,330
Miller township.....	134	21,573	8,745	117	742	9,690	1,731	284	66	228	949,490	282,500	176,800	69,475
Mount Pleasant township.....	99	17,660	5,274	883	193	4,976	2,530	2,758	270	776	646,640	177,190	86,745	38,255
Sand Hill township.....	150	21,331	10,021	317	497	7,494	1,732	7,046	46	678	1,090,050	376,100	181,450	63,615
Thomson township.....	160	25,331	12,495	780	402	7,083	2,067	1,142	131	1,201	1,426,625	415,560	232,800	87,005
Tobin township.....	86	13,385	5,663	65	51	3,224	1,281	2,682	100	339	572,906	163,580	89,250	30,665
Union township.....	237	44,504	20,583	404	598	17,344	2,870	586	701	1,418	2,306,720	818,000	390,750	116,860
Vest township.....	141	19,761	7,704		77	10,411	1,159	1	5	394	785,155	268,100	176,400	45,039
<b>Scott County</b> .....	<b>1,706</b>	<b>217,936</b>	<b>142,965</b>	<b>13,876</b>	<b>18,781</b>	<b>11,022</b>	<b>8,639</b>	<b>3,597</b>	<b>9,482</b>	<b>8,594</b>	<b>11,818,189</b>	<b>2,812,550</b>	<b>1,494,415</b>	<b>567,082</b>
Commerce township.....	156	20,327	10,301	1,945	2,975	297	961	1,306	2,120	422	804,008	228,150	123,150	34,535
Kelso township.....	268	25,500	11,493	1,308	1,055	1,935	1,504	531	3,863	3,511	1,048,500	497,640	276,300	60,893
Moreland township.....	193	29,039	16,640	1,219	2,883	2,473	1,954	971	1,896	963	1,035,350	314,850	162,175	55,554
Morley township.....	233	22,419	16,631	339	3,202	651	1,023	262	195	116	1,119,090	167,835	90,485	52,075
Richland township.....	295	50,173	38,704	1,768	4,546	3,366	445	294	24	1,026	2,637,101	536,300	308,125	162,190
Sandy Woods township.....	195	26,303	18,940	2,965	2,388	1,051	169	35	765	1,765	2,401,866	483,400	291,636	70,025
Sylvania township.....	295	23,660	19,677	2,210	1,573	1,813	2,067	163	716	1,341	1,789,100	468,950	248,780	94,475
Twapappy township.....	71	15,625	10,579	2,042	1,149	436	216	35	648	420	683,190	95,426	48,780	37,805
<b>Shannon County</b> .....	<b>1,416</b>	<b>198,554</b>	<b>40,622</b>	<b>623</b>	<b>9,384</b>	<b>25,141</b>	<b>34,140</b>	<b>4,537</b>	<b>78,635</b>	<b>7,472</b>	<b>8,589,020</b>	<b>1,111,945</b>	<b>680,122</b>	<b>202,707</b>
Alley township.....	60	6,655	1,256	14	294	219	464	13	4,069	326	103,180	26,326	16,150	7,725
Bartlett township.....	78	10,114	1,975	5	2,296	739	100	4,042	303	343	179,940	60,475	42,885	10,085
Birch Tree township.....	110	16,749	2,636	47	1,048	3,183	1,642	774	7,691	328	266,580	90,700	65,080	11,297
Blair Creek township.....	56	3,691	1,220	36	337	148	47	9	1,694	200	80,620	17,945	11,215	5,060
Bowling township.....	59	7,122	1,809	76	274	192	460	112	3,997	202	121,200	26,985	14,280	11,370
Buckeye township.....	67	7,614	1,754	65	788	365	297	182	3,822	341	129,800	30,870	15,790	10,020
Cato township.....	99	16,195	3,923	7	625	1,469	2,708	895	4,819	1,739	306,700	87,950	46,000	17,151
Current township.....	30	2,124	697	0	220	68	302	64	749	115	37,880	10,000	5,825	3,675
Delaware township.....	53	5,804	1,034	22	653	706	432	50	2,381	226	82,500	22,075	15,025	4,621
Emineau township.....	119	11,186	3,179	19	365	671	1,403	606	4,449	405	283,700	159,670	103,820	10,451
Grassy township.....	17	6,123	1,049	19	30	52	4,642		914	47	56,100	12,850	7,800	1,365

AGRICULTURE—MISSOURI

NUMBER OF FARMS, FARM ACREAGE, AND SPECIFIED FARM VALUES, BY COUNTIES AND MINOR CIVIL DIVISIONS: 1930—Continued

COUNTY AND MINOR CIVIL DIVISION	Number of farms April 1, 1930	ALL LAND IN FARMS, APRIL 1, 1930, CLASSIFIED ACCORDING TO USE IN 1929								SPECIFIED FARM VALUES, APRIL 1, 1930				
		All land in farms (acres)	Crop land			Pasture land			Wood-land not used for pasture (acres)	All other land in farms (acres)	Farm land and buildings (dollars)	All farm buildings (dollars)	Farmers' dwellings (dollars)	Farm implements and machinery (dollars)
			Crops harvested (acres)	Crop failure (acres)	Idle or fallow (acres)	Plow-able (acres)	Wood-land (acres)	All other (acres)						
<b>Shelby County</b> .....	<b>1,948</b>	<b>290,684</b>	<b>139,360</b>	<b>5,937</b>	<b>13,539</b>	<b>78,145</b>	<b>31,100</b>	<b>12,607</b>	<b>3,873</b>	<b>6,103</b>	<b>14,586,144</b>	<b>4,282,905</b>	<b>2,390,940</b>	<b>884,421</b>
Bethel township.....	225	33,844	15,671	589	2,068	8,731	2,673	2,691	608	813	1,647,115	426,350	240,550	103,795
Black Creek township.....	291	43,961	21,444	1,025	1,799	10,548	5,918	1,683	817	727	2,653,080	744,835	416,375	161,169
Clay township.....	182	27,553	13,550	609	1,573	6,926	2,850	936	214	585	1,501,645	425,350	246,350	92,435
Jackson township.....	198	34,041	14,595	979	2,082	7,106	3,969	3,731	582	994	1,320,922	440,710	241,915	75,021
Jefferson township.....	218	33,625	18,992	265	1,365	8,876	2,424	1,306	210	317	1,980,301	500,650	250,250	112,415
Lentner township.....	114	15,719	7,609	249	755	3,161	1,970	1,400	194	381	944,595	248,600	153,100	67,515
North River township.....	73	10,065	4,067	64	214	3,798	1,354	105	257	206	375,710	140,000	86,350	20,650
Salt River township.....	272	32,444	15,736	313	1,877	11,405	2,249	104	91	647	1,845,286	647,955	372,200	122,550
Taylor township.....	198	31,998	18,469	781	1,534	5,569	4,298	350	181	715	1,350,690	416,395	216,765	74,996
Tiger Fork township.....	175	27,544	9,096	1,123	272	12,022	3,395	299	689	708	996,800	292,060	107,025	54,165
<b>Stoddard County</b> .....	<b>2,543</b>	<b>356,178</b>	<b>173,958</b>	<b>12,000</b>	<b>23,900</b>	<b>51,027</b>	<b>46,545</b>	<b>5,239</b>	<b>18,849</b>	<b>14,560</b>	<b>15,533,692</b>	<b>3,688,095</b>	<b>2,098,085</b>	<b>702,266</b>
Castor township.....	481	50,734	22,833	367	1,826	14,339	6,147	505	3,181	1,598	2,177,208	795,070	468,245	93,161
Duck Creek township.....	461	44,185	16,506	2,410	3,103	7,175	7,195	2,127	3,297	2,372	1,206,790	436,100	283,995	73,404
Elk township.....	517	60,233	29,425	1,122	7,122	2,297	14,125	199	3,767	2,176	3,789,433	462,740	240,340	142,115
Liberty township.....	890	65,812	35,978	3,749	5,636	11,562	6,015	606	441	1,885	3,089,204	895,035	455,440	140,195
New Lisbon township.....	318	34,371	14,843	1,195	3,939	6,999	2,570	297	2,221	2,307	1,011,340	321,450	170,410	66,300
Pike township.....	570	62,636	30,011	1,960	8,289	7,128	8,236	878	2,485	3,649	2,027,057	511,550	267,325	110,861
Richland township.....	396	38,207	24,262	1,257	3,985	2,187	2,257	629	2,957	573	2,232,500	355,550	212,330	76,230
<b>Stone County</b> .....	<b>1,930</b>	<b>228,619</b>	<b>46,486</b>	<b>953</b>	<b>6,474</b>	<b>59,604</b>	<b>57,764</b>	<b>18,585</b>	<b>29,322</b>	<b>9,431</b>	<b>6,905,830</b>	<b>1,868,863</b>	<b>1,098,581</b>	<b>408,938</b>
Alpine township.....	87	7,292	2,008	30	68	1,277	2,417	-----	1,279	213	248,560	33,900	20,100	12,890
Anee Creek township.....	41	4,990	852	2	48	634	1,000	7	2,324	123	104,100	14,850	9,265	6,330
Cass township.....	97	12,435	2,286	17	348	4,228	2,840	633	1,749	334	415,900	101,900	52,250	18,662
Flat Creek township.....	113	17,787	3,165	116	391	3,200	6,178	2,295	2,145	363	487,449	100,198	49,433	20,633
Grant township.....	170	15,041	5,344	92	411	290	2,424	6,819	1,376	407	826,631	248,995	145,130	56,250
Hurley township.....	183	16,049	4,909	55	561	6,111	1,507	1,121	848	1,631	627,320	194,225	113,305	43,665
James township.....	70	10,416	1,722	-----	457	1,184	2,266	166	4,400	221	258,940	52,475	32,410	15,060
Lincoln township.....	122	11,859	2,675	58	123	6,438	1,877	-----	452	236	350,950	119,000	78,575	13,075
Logan township.....	45	7,743	1,372	20	90	1,532	3,742	-----	256	331	175,660	35,160	18,295	11,895
McKinley township.....	43	5,498	835	24	189	2,223	1,357	175	556	79	106,925	15,000	8,015	6,395
Oto township.....	32	2,260	736	-----	180	1,709	1,181	228	084	512	116,100	25,830	17,703	5,782
Pierce township.....	111	8,282	2,156	46	86	5,736	747	29	265	218	418,400	160,780	106,300	19,425
Fine township.....	70	16,286	1,282	-----	195	2,322	3,014	391	2,516	366	213,950	79,160	55,350	15,975
Fonce de Leon township.....	110	12,937	2,820	31	622	3,417	3,017	1,459	1,218	339	402,450	87,875	42,950	20,213
Ruth township.....	210	28,265	2,820	147	635	8,416	12,408	439	2,815	585	572,470	142,485	90,255	35,658
Union township.....	108	8,584	3,798	69	89	1,118	238	2,599	721	288	446,900	122,895	65,930	27,690
Washington township.....	128	17,366	3,181	151	1,057	4,110	5,221	1,071	1,891	924	568,900	146,600	79,270	23,815
White River township.....	73	8,159	1,368	5	177	1,057	1,565	308	2,438	318	226,775	68,075	39,525	19,865
Williams township.....	127	19,269	3,787	102	817	3,909	6,977	649	1,505	1,958	337,550	120,450	73,200	29,280
<b>Sullivan County</b> .....	<b>2,641</b>	<b>358,967</b>	<b>162,697</b>	<b>2,735</b>	<b>8,805</b>	<b>149,730</b>	<b>31,936</b>	<b>15,957</b>	<b>6,915</b>	<b>10,809</b>	<b>17,365,381</b>	<b>4,721,198</b>	<b>2,798,405</b>	<b>738,773</b>
Bowman township.....	212	32,121	13,774	128	1,321	12,036	2,785	998	232	877	1,461,235	351,100	221,890	53,883
Buchanan township.....	220	29,057	12,296	217	522	9,320	4,248	180	1,496	828	1,016,960	255,895	149,655	33,546
Clay township.....	184	32,891	14,441	143	695	12,945	2,027	1,227	469	348	1,671,790	348,235	197,325	62,418
Duncan township.....	207	30,628	11,178	318	667	6,450	5,785	5,197	287	746	1,378,065	353,315	221,540	88,104
Jackson township.....	360	49,474	21,428	275	384	20,896	4,056	319	198	1,916	2,040,690	620,130	371,765	98,069
Liberty township.....	216	33,251	13,651	319	841	14,328	2,111	267	595	1,129	1,369,101	330,675	161,790	25,475
Morris township.....	183	29,726	12,303	162	932	13,837	1,179	269	511	533	1,378,080	318,825	184,350	65,435
Penn township.....	280	35,633	15,497	223	266	14,739	2,837	271	999	801	1,942,815	651,410	442,655	90,948
Pleasant Hill township.....	180	29,159	11,172	287	716	14,774	1,178	156	282	504	1,304,135	315,243	196,975	59,717
Polk township.....	300	36,978	14,243	333	754	11,004	3,574	5,378	826	866	1,833,950	558,395	332,700	68,630
Taylor township.....	111	20,229	8,400	97	448	6,666	1,396	1,125	644	644	818,030	223,000	119,100	56,015
Union township.....	185	29,720	13,314	253	1,259	12,723	540	132	195	1,024	1,110,530	328,975	199,750	67,093
<b>Taney County</b> .....	<b>1,232</b>	<b>192,732</b>	<b>29,312</b>	<b>604</b>	<b>6,669</b>	<b>25,796</b>	<b>60,616</b>	<b>7,435</b>	<b>29,934</b>	<b>32,386</b>	<b>3,896,220</b>	<b>1,157,235</b>	<b>725,790</b>	<b>175,426</b>
Beaver township.....	226	38,141	5,111	129	1,336	5,118	6,327	1,842	12,408	5,870	626,435	154,410	97,170	20,614
Big Creek township.....	149	29,174	4,109	28	1,055	4,388	10,657	664	1,873	6,400	346,650	106,850	59,150	21,210
Branson township.....	118	16,942	1,485	42	1,149	1,614	9,511	618	1,805	718	520,600	171,060	106,400	26,900
Cedar Creek township.....	73	17,016	2,346	32	279	1,987	4,116	1,863	5,571	802	255,850	67,700	42,200	15,780
Jasper township.....	176	26,535	3,438	49	1,296	2,013	5,468	868	711	9,785	528,830	133,900	82,155	23,870
Newnan township.....	43	6,768	1,199	16	345	1,245	3,210	-----	288	466	231,160	54,225	30,000	8,810
Oliver township.....	146	14,184	2,337	64	725	2,076	5,056	789	1,773	1,164	490,525	189,010	141,865	16,882
Scott township.....	17	5,083	699	79	7	268	3,699	190	261	88	82,700	20,560	11,100	4,115
Swan township.....	288	33,859	8,487	154	487	7,067	9,727	601	5,264	7,042	812,470	258,930	155,750	37,445
<b>Texas County</b> .....	<b>3,346</b>	<b>462,990</b>	<b>111,844</b>	<b>2,036</b>	<b>17,851</b>	<b>88,629</b>	<b>92,902</b>	<b>20,582</b>	<b>111,396</b>	<b>18,847</b>	<b>9,611,951</b>	<b>3,295,212</b>	<b>1,946,315</b>	<b>604,390</b>
Boone township.....	90	18,634	3,921	241	5	2,950	3,517	290	6,952	719	259,000	75,500	40,000	11,666
Burdine township.....	204	27,439	6,656	198	947	6,369	8,773	564	3,289	643	592,165	305,380	164,938	63,290
Carroll township.....	180	20,668	5,982	399	586	5,791	2,768	318	4,501	661	465,140	151,115	101,485	32,504
Cass township.....	323	43,160	8,559	139	2,322	9,216	7,632	4,046	8,564	1,491	993,480	352,015	192,000	59,705

# AGRICULTURE—MISSOURI

347

NUMBER OF FARMS, FARM ACREAGE, AND SPECIFIED FARM VALUES, BY COUNTIES AND MINOR CIVIL DIVISIONS: 1930—Continued

COUNTY AND MINOR CIVIL DIVISION	Number of farms April 1, 1930	ALL LAND IN FARMS, APRIL 1, 1930, CLASSIFIED ACCORDING TO USE IN 1929								SPECIFIED FARM VALUES, APRIL 1, 1930				
		All land in farms (acres)	Crop land			Pasture land			Wood-land not used for pasture (acres)	All other land in farms (acres)	Farm land and buildings (dollars)	All farm buildings (dollars)	Farmers' dwellings (dollars)	Farm implements and machinery (dollars)
			Crops harvested (acres)	Crop failure (acres)	Idle or fallow (acres)	Plow-able (acres)	Wood-land (acres)	All other (acres)						
Texas County—Continued.														
Sargent township.....	69	10,813	1,479	11	1,451	766	2,179	199	3,739	989	165,830	45,810	27,470	7,325
Sherrill township.....	355	48,459	14,103	44	219	12,902	3,329	1,041	7,540	3,281	961,850	430,275	292,360	73,025
Upton township.....	218	36,274	7,765	63	1,959	2,647	8,891	2,681	9,495	1,773	821,770	142,620	81,060	35,015
<b>Vernon County.....</b>	<b>3,206</b>	<b>456,346</b>	<b>201,528</b>	<b>12,346</b>	<b>51,031</b>	<b>96,540</b>	<b>40,900</b>	<b>24,150</b>	<b>10,340</b>	<b>19,513</b>	<b>19,442,740</b>	<b>5,388,972</b>	<b>3,060,485</b>	<b>1,194,148</b>
Bacon township.....	186	29,280	14,237	1,010	3,548	4,081	1,097	4,104	418	785	1,150,700	304,300	161,550	82,400
Badger township.....	143	19,788	8,037	685	3,421	4,611	944	569	866	635	753,590	214,755	112,300	28,992
Blue Mound township.....	120	23,805	8,938	516	2,379	7,261	2,509	1,370	282	559	875,665	215,755	120,400	69,026
Center township.....	263	22,836	9,536	1,033	2,727	4,698	2,326	1,170	441	696	1,589,095	566,100	362,285	71,455
Clear Creek township.....	167	21,004	9,491	205	1,972	4,994	2,452	1,959	114	817	787,360	181,650	105,300	49,640
Coal township.....	110	20,119	9,180	835	1,239	4,256	1,544	1,617	377	1,071	912,350	241,550	120,450	50,490
Deerfield township.....	134	18,852	10,546	483	507	3,301	1,847	965	43	1,160	762,220	162,835	93,975	39,080
Dover township.....	170	23,404	8,399	493	3,563	3,974	3,815	1,082	1,218	940	662,370	216,850	126,740	46,324
Drywood township.....	189	24,473	11,482	453	2,565	7,025	1,666	379	243	660	1,156,780	351,350	203,350	56,640
Harrison township.....	183	31,472	16,543	1,070	3,211	4,256	2,305	1,687	649	1,751	1,400,820	339,440	182,750	99,720
Henry township.....	178	24,132	9,460	231	3,559	7,874	835	1,012	76	1,255	1,310,000	490,300	276,100	96,275
Lake township.....	114	17,933	7,645	894	2,656	2,564	1,673	910	316	1,275	790,075	118,700	71,600	34,530
Metz township.....	178	27,399	12,373	764	2,198	7,734	2,189	685	301	1,155	1,179,650	302,150	170,550	70,244
Monteville township.....	131	19,579	6,034	304	2,758	2,670	3,448	1,339	1,610	1,416	601,310	168,490	89,980	40,695
Moundville township.....	209	28,129	14,127	1,077	2,396	5,456	1,984	1,129	955	1,003	1,122,321	309,270	165,885	57,805
Osage township.....	145	21,008	8,999	494	3,381	3,607	1,866	1,172	806	683	875,397	228,535	126,650	54,924
Richland township.....	119	22,214	11,558	723	1,481	4,552	1,483	1,308	372	737	870,640	202,525	105,950	70,658
Virgil township.....	167	19,521	8,511	87	1,896	2,922	4,190	478	829	602	587,580	232,408	143,770	38,870
Walker township.....	128	21,516	8,905	645	2,990	6,798	82	764	70	1,261	943,012	172,850	102,850	47,970
Washington township.....	182	19,883	7,495	374	2,582	4,106	2,439	1,492	334	1,061	1,211,805	378,125	218,150	65,440
<b>Warren County.....</b>	<b>1,195</b>	<b>218,202</b>	<b>70,177</b>	<b>5,049</b>	<b>16,225</b>	<b>19,454</b>	<b>41,630</b>	<b>11,496</b>	<b>42,220</b>	<b>11,981</b>	<b>8,372,814</b>	<b>2,879,279</b>	<b>1,694,420</b>	<b>676,625</b>
Bridgeport township.....	130	28,193	6,899	1,225	1,854	1,176	9,002	252	2,539	5,256	821,175	260,855	135,375	69,565
Camp Branch township.....	158	27,274	10,581	1,225	2,497	2,007	4,203	2,583	2,812	1,109	679,204	308,675	208,565	72,475
Charrette township.....	322	53,051	18,434	2,891	2,941	4,696	5,813	1,735	15,529	1,822	2,713,185	947,177	542,850	232,400
Elkhorn township.....	242	41,660	13,570	241	4,468	4,807	10,047	1,062	6,068	1,307	1,496,425	540,812	321,630	97,466
Hickory Grove township.....	223	39,906	14,236	208	2,826	4,140	6,769	3,944	8,817	1,696	1,515,215	574,225	349,850	133,584
Pinckney township.....	120	27,218	6,467	362	1,669	1,558	5,666	1,510	9,455	531	844,610	247,535	136,150	72,735
<b>Washington County..</b>	<b>1,487</b>	<b>200,451</b>	<b>51,092</b>	<b>913</b>	<b>7,497</b>	<b>16,332</b>	<b>34,379</b>	<b>10,960</b>	<b>71,269</b>	<b>7,819</b>	<b>5,054,845</b>	<b>1,607,593</b>	<b>943,580</b>	<b>335,695</b>
Belgrade township.....	147	19,073	6,265	81	316	1,431	2,982	4,711	2,676	611	621,890	212,290	117,890	40,290
Bellevue township.....	144	19,261	5,740	95	516	3,056	5,348	795	3,066	645	612,320	174,425	98,425	41,105
Bretton township.....	185	19,381	5,061	33	925	1,283	2,641	476	7,009	1,953	627,950	206,125	135,495	38,112
Concord township.....	196	16,960	4,981	29	707	1,739	3,728	586	4,414	776	581,690	189,480	112,415	37,907
Harmony township.....	117	15,638	3,669	44	697	702	1,354	371	7,928	873	261,000	85,120	50,365	18,456
Johnson township.....	115	25,059	5,089	38	638	1,568	4,638	674	12,135	279	830,110	62,408	46,725	14,505
Kingston township.....	101	19,166	3,637	32	877	1,747	2,619	809	9,168	277	406,696	84,195	46,365	17,613
Liberty township.....	124	19,625	4,822	118	688	1,104	3,850	878	7,790	575	490,315	162,875	88,085	41,019
Richwood township.....	135	21,943	5,432	196	1,012	2,818	5,297	1,162	5,354	672	473,227	136,200	84,625	22,877
Union township.....	130	11,841	8,668	169	739	490	1,325	465	4,143	842	391,368	168,175	91,820	36,346
Walton township.....	93	12,604	2,828	78	382	394	797	233	7,576	316	258,419	106,695	72,740	17,465
<b>Wayne County.....</b>	<b>1,647</b>	<b>211,838</b>	<b>58,051</b>	<b>1,145</b>	<b>11,858</b>	<b>13,188</b>	<b>27,246</b>	<b>5,316</b>	<b>78,847</b>	<b>15,507</b>	<b>4,366,874</b>	<b>1,228,205</b>	<b>747,341</b>	<b>279,564</b>
Benton township.....	160	18,632	2,904	76	687	1,393	4,530	1,408	5,886	1,748	416,060	154,600	110,120	10,990
Black River township.....	126	15,864	4,417	235	805	1,084	1,389	611	7,150	543	407,090	98,800	60,155	37,375
Cedar Creek township.....	160	22,350	5,955	34	1,046	1,463	2,732	233	8,945	1,539	550,250	103,215	55,965	22,290
Cowan township.....	157	20,216	6,183	120	1,037	1,112	2,307	405	7,937	615	322,612	95,405	61,985	25,370
Jefferson township.....	103	11,945	3,773	139	745	1,113	878	150	3,891	356	192,840	69,130	38,645	14,472
Logan township.....	194	24,778	7,504	25	2,337	1,175	5,094	903	1,430	6,310	607,065	156,320	90,325	53,300
Lost Creek township.....	162	19,017	5,661	179	1,607	712	2,169	443	8,219	727	351,710	96,375	54,216	24,971
Mill Spring township.....	167	23,119	5,675	105	1,038	1,109	655	10,869	1,254	655	520,216	106,480	64,820	16,150
St. Francois township.....	325	38,315	11,903	211	2,248	2,716	2,855	185	16,214	2,051	861,691	290,780	165,410	54,666
Williams township.....	107	17,902	4,273	21	308	1,289	3,018	323	8,276	294	336,350	87,900	46,060	22,010
<b>Webster County.....</b>	<b>2,732</b>	<b>321,458</b>	<b>96,258</b>	<b>993</b>	<b>8,092</b>	<b>90,016</b>	<b>72,806</b>	<b>19,196</b>	<b>25,742</b>	<b>9,655</b>	<b>12,003,845</b>	<b>3,771,937</b>	<b>2,144,537</b>	<b>806,225</b>
East Benton township.....	172	17,763	4,408	87	563	7,050	4,772	123	413	347	557,800	192,900	109,360	35,020
East Dallas township.....	220	25,143	7,263	31	255	5,426	8,410	865	2,250	623	911,915	264,280	148,620	54,072
Finley township.....	255	30,358	8,221	87	467	9,404	9,054	383	2,002	740	1,206,230	344,770	189,150	50,107
Grant township.....	205	28,882	8,128	25	684	5,563	2,195	1,779	608	608	1,032,570	288,550	157,575	88,540
Hazelwood township.....	190	27,605	10,623	115	1,244	6,734	3,783	3,991	3,387	1,328	1,111,180	383,800	220,100	76,010
High Prairie township.....	223	24,119	6,105	253	344	4,612	6,706	2,966	2,457	648	666,187	195,550	136,020	84,735
Jackson township.....	217	23,079	7,895	25	586	8,937	3,511	463	1,256	406	839,510	318,135	181,880	40,795
Niangua township.....	155	19,742	4,981	61	500	2,988	5,881	3,172	1,850	309	705,580	265,360	160,740	46,275
Osark township.....	375	42,443	12,111	148	1,645	10,037	8,667	5,080	2,975	1,780	1,925,950	604,827	332,732	111,761
Union township.....	184	24,132	7,086	12	686	5,398	7,315	1,013	5,398	841,150	282,295	130,475	49,045	
Washington township.....	176	21,442	7,660	13	351	5,619	3,302	1,430	2,397	770	820,650	247,300	124,945	71,055
West Benton township.....	167	14,769	4,711	3										

AGRICULTURE—MISSOURI

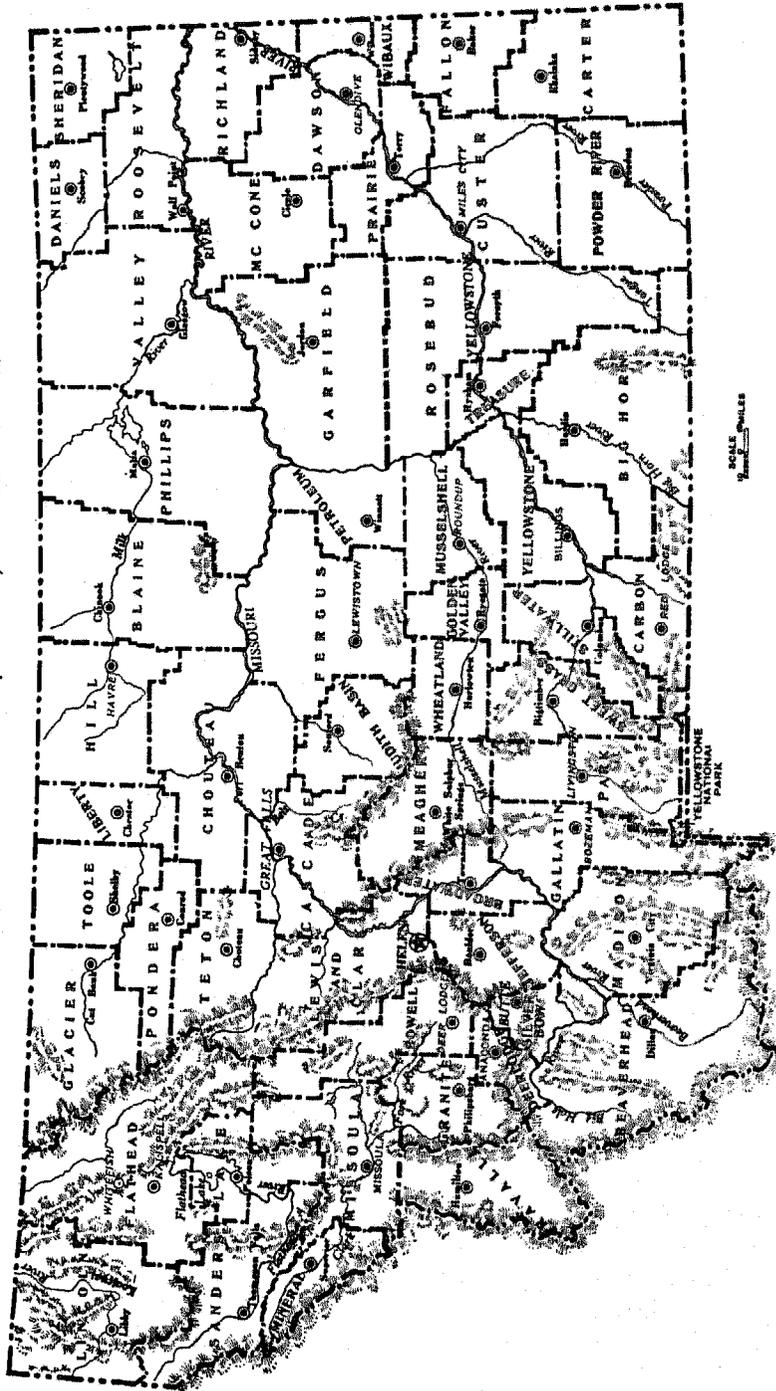
NUMBER OF FARMS, FARM ACREAGE, AND SPECIFIED FARM VALUES, BY COUNTIES AND MINOR CIVIL DIVISIONS: 1930—Continued

COUNTY AND MINOR CIVIL DIVISION	Number of farms April 1, 1930	ALL LAND IN FARMS, APRIL 1, 1930, CLASSIFIED ACCORDING TO USE IN 1929									SPECIFIED FARM VALUES, APRIL 1, 1930			
		All land in farms (acres)	Crop land			Pasture land			Wood-land not used for pasture (acres)	All other land in farms (acres)	Farm land and buildings (dollars)	All farm buildings (dollars)	Farmers' dwellings (dollars)	Farm implements and machinery (dollars)
			Crops harvested (acres)	Crop failure (acres)	Idle or fallow (acres)	Plow-able (acres)	Wood-land (acres)	All other (acres)						
<b>Wright County</b> .....	<b>2,798</b>	<b>357,020</b>	<b>52,525</b>	<b>649</b>	<b>5,307</b>	<b>66,524</b>	<b>110,604</b>	<b>53,582</b>	<b>24,270</b>	<b>13,468</b>	<b>8,904,390</b>	<b>2,593,501</b>	<b>1,530,065</b>	<b>585,905</b>
Boone township.....	239	30,456	6,766	63	528	5,340	7,136	6,893	2,484	1,246	745,005	218,650	121,965	58,840
Brush Creek township.....	149	18,446	4,488	25	251	4,639	5,193	1,813	1,477	560	438,200	93,375	50,725	22,170
Clark township.....	191	19,491	5,042	8	272	6,398	5,301	631	960	909	631,105	210,060	124,525	46,015
Elk Creek township.....	194	29,311	6,819	29	535	4,647	9,387	3,956	2,635	1,303	529,220	127,681	70,540	22,475
Gasconade township.....	291	42,147	9,356	.....	188	3,099	11,655	8,400	908	2,051	1,240,450	391,690	239,060	94,305
Hart township.....	216	24,249	5,355	132	526	2,851	4,166	7,250	2,875	1,151	727,500	197,375	135,025	39,175
Montgomery township.....	226	36,677	8,892	23	964	5,343	18,621	1,265	303	946	710,015	173,955	104,335	45,312
Mountain Grove township.....	256	26,228	5,879	39	77	3,577	8,654	5,061	2,216	744	948,500	318,160	188,025	38,105
Pleasant Valley township.....	221	26,106	6,493	8	496	3,472	7,655	523	1,142	315	860,630	279,950	153,550	54,565
Union township.....	253	36,306	7,291	86	836	6,182	11,566	4,665	4,095	985	714,260	188,095	93,750	38,219
Van Buren township.....	234	31,395	6,846	118	123	3,984	7,549	8,722	1,860	2,193	480,165	127,000	82,775	26,220
Wood township.....	308	36,210	8,308	127	579	4,832	13,781	4,303	2,715	1,065	879,340	267,510	166,190	48,904



# MONTANA

COUNTIES, PRINCIPAL CITIES, RIVERS, AND MOUNTAINS



NUMBER OF FARMS, FARM ACREAGE, AND SPECIFIED FARM VALUES, BY COUNTIES AND MINOR CIVIL DIVISIONS: 1930

COUNTY AND MINOR CIVIL DIVISION	Number of farms April 1, 1930	ALL LAND IN FARMS, APRIL 1, 1930, CLASSIFIED ACCORDING TO USE IN 1929									SPECIFIED FARM VALUES, APRIL 1, 1930			
		All land in farms (acres)	Crop land			Pasture land			Wood-land not used for pasture (acres)	All other land in farms (acres)	Farm land and buildings (dollars)	All farm buildings (dollars)	Farmers' dwellings (dollars)	Farm implements and machinery (dollars)
			Crops harvested (acres)	Crop failure (acres)	Idle or fallow (acres)	Plow-able (acres)	Wood-land (acres)	All other (acres)						
<b>THE STATE</b>	47,495	44,659,153	7,840,979	768,535	2,769,407	4,694,535	1,641,607	25,340,232	178,299	1,405,558	527,610,002	84,868,634	43,226,733	62,070,274
<b>Beaverhead County</b>	581	1,109,177	330,217	5,771	7,251	20,375	10,314	923,905	2,477	8,867	13,196,672	2,259,625	1,079,860	1,035,900
Armstead township	59	200,659	34,719	135	119	2,690	575	161,668	802	801	2,767,040	366,700	169,425	163,860
Dillon township	228	304,031	63,039	2,196	4,627	11,504	8,251	209,394	1,745	4,218	4,544,267	991,050	505,850	459,181
Lima township	181	357,769	39,967	1,710	2,514	3,215	798	307,245	1,675	1,745	2,839,405	425,850	196,185	106,124
Wisdom township	113	246,718	92,501	1,730		2,966	690	145,598	1,100	2,103	3,046,960	476,030	208,400	216,135
<b>Big Horn County</b>	1,086	1,863,366	147,745	13,661	52,768	129,541	56,971	1,449,077	427	13,176	11,765,766	1,532,155	898,604	1,378,024
Dist. 1, Decker	121	233,354	12,213	460	1,190	12,547	6,118	200,422	404	404	1,070,707	168,775	103,600	108,385
Dist. 2, Prior	65	46,974	6,263	280	2,184	4,061	1,651	31,798	55	742	357,123	45,585	32,600	68,342
Dist. 3, Iron Springs	14	14,076	2,362	284	333	1,400	450	9,101	86	86	102,300	14,950	8,800	11,650
Dist. 4, Prairie Bell	18	29,348	1,292	87	26	1,018	390	26,571	54	54	103,660	14,750	8,150	6,305
Dist. 14, Four Mile	100	77,641	8,947	961	2,263	7,964	6,277	48,133	150	3,441	895,810	151,300	89,640	109,975
Dist. 16, Nine Mile	462	516,815	81,930	8,545	41,440	65,912	21,516	292,644	61	4,967	3,983,320	682,415	389,900	764,006
Dist. 17, H. Hardin	58	243,643	4,438	792	379	22,394	14,184	169,692		1,754	791,683	97,315	56,360	36,329
Dist. 17, K. Kirby	175	360,131	29,879	1,630	4,068	9,313	5,573	318,816		352	2,682,413	208,330	122,529	165,700
Dist. 17, Lodge Grass	73	341,394	9,961	622	885	5,382	1,102	321,895	161	1,376	1,778,750	148,675	87,225	107,332
<b>Blaine County</b>	1,288	1,229,085	151,044	18,952	74,740	172,093	10,115	794,448	7,203	55,470	12,216,189	1,964,650	938,300	1,770,413
Dist. 1, Minnesota	9	6,720	708	288	1,295	1,699		4,480		2,150	32,280	4,500	2,200	4,970
Dist. 2, Glenview	22	11,331	4,480	150	1,321	3,482		1,648		250	186,420	21,300	9,160	38,450
Dist. 3, Pike	8	11,292	1,163		640	100	850	8,542		97	71,420	9,000	3,500	9,815
Dist. 4, Prairie Bell	8	4,780	1,440	239	399	430	195	1,986		80	70,700	11,000	5,500	13,200
Dist. 5, Sprague	15	10,246	2,259	80	948	2,219		4,514		226	100,006	17,100	5,800	14,700
Dist. 6, North Fairview	22	13,175	4,926	195	2,202	2,206		3,139	1	506	233,210	36,400	20,400	43,865
Dist. 7, Petrie	13	7,302	2,021	20	1,273	2,092		1,828		68	100,460	7,295	4,430	10,675
Dist. 8, Wing	33	23,321	8,516	75	4,767	7,323		2,240		400	383,735	39,100	17,200	65,775
Dist. 9, Cole	33	41,368	7,391		3,878	1,603		28,937		59	538,590	115,450	44,300	71,850
Dist. 10, Chinook	87	43,978	8,663	611	2,794	7,301	390	19,731	50	4,198	637,710	153,500	86,725	103,748
Dist. 11, Polley	27	21,625	6,512	472	2,964	4,949		6,063		635	281,212	42,500	22,160	45,857
Dist. 12, Harlem	103	87,106	15,632	1,003	2,187	4,898	360	62,159	481	986	1,120,800	157,060	84,670	116,375
Dist. 13, Norheim	13	9,765	2,320	163	1,610	3,600		1,920		152	57,955	13,675	5,125	10,220
Dist. 14, Cleveand	245	244,303	24,078	1,638	8,556	24,394	2,155	178,632	52	4,798	1,878,102	304,920	140,290	228,164
Dist. 15, T. U.	6	15,769	1,530	55			613	14,339		12	153,045	10,780	3,450	7,350
Dist. 16	9	7,282			705	1,966		800		800	39,326	8,100	2,350	10,350
Dist. 17, Zurich	66	44,312	11,578	591	1,637	7,836	1,159	20,637	288	676	300,886	102,420	54,230	133,076
Dist. 18, Ada	12	24,068	2,271	50	1,657	2,504		10,890		2,168	646,160	68,200	25,200	19,400
Dist. 19, Silver Bow	33	22,113	8,859		4,762	4,031		3,834		627	894,665	54,400	27,150	81,800
Dist. 20, Hydro	15	12,050	2,567	660	1,369	3,045	539	3,852	1,145	279	77,200	13,700	6,410	19,650
Dist. 21, Rocky Ridge	6	4,640	622	40	402	110		3,401		65	20,000	3,900	2,275	5,990
Dist. 22, Coburg	8	7,964	1,036	240	506	560		3,832		92	155,180	8,500	2,025	8,800
Dist. 23, North Star	7	5,407	943	100	457	40	20	3,774	20	32	458,800	54,300	18,400	19,750
Dist. 24, Lloyd	13	51,203	2,231		25	825	20	48,072		32	284,082	47,500	20,700	40,524
Dist. 25, Little Jewel	17	17,568	4,230	290	3,125	4,672		4,929		4,825	100,210	16,400	7,025	19,500
Dist. 26, Hamm	19	15,120	2,339	575	2,185	4,276		7,780	75	330	268,280	33,000	17,325	48,500
Dist. 27, East End	29	19,560	5,728	60	1,691	3,666		25,816	970	1,084	353,700	77,855	37,265	61,880
Dist. 29, East Chinook	47	43,206	5,499	312	2,585	6,942		6,775	2,320	130	49,750	7,600	4,800	11,900
Dist. 30, Missouri Ridge	10	11,470	1,126	180	749	1,900		1,344		72	53,175	7,250	3,700	11,450
Dist. 31, Rosedale	7	5,217	1,122	25	754	1,900		1,344		25	190,190	27,650	12,650	12,650
Dist. 34, Bearpaw	26	37,591	3,174	279	1,733	2,734	156	29,066	10	349	252,715	32,450	17,980	24,805
Dist. 35, Saroy	98	73,665	10,769	2,063	7,428	28,345	47	6,373	65	20,525	440,955	83,080	35,235	102,095
Dist. 37, Madras	24	11,975	2,684	729	151	1,908		6,223		297	255,130	50,650	24,450	48,890
Dist. 38, Htedel	12	28,909	1,622				1,056	25,608		23	165,703	9,350	5,325	7,450
Dist. 39, Black Coulee	19	30,081	1,063	189	547	4,685	505	21,604	25	1,443	70,860	9,350	4,875	7,275
Dist. 40, Progressive	14	12,730	4,283	685	2,589	1,966	99	2,732		406	194,220	21,350	9,025	33,525
Dist. 41, South Yantic	35	25,900	6,019	467	2,439	4,381		12,043		551	334,217	70,800	34,600	69,573
Dist. 42, Golden Valley	16	31,825	1,055	215	2,276	3,008	50	26,619		602	106,150	14,425	8,225	11,850
Dist. 43, Turner	10	17,180	2,710	170	1,205	7,163		5,846		86	199,600	13,750	7,000	18,368
Dist. 44, Diamond Bar	10	13,610	1,647		90	200		9,950	1,700	23	147,550	30,300	14,400	10,625
Dist. 45, Middle Butte	9	4,785	1,015	1	425	970		1,559		825	32,500	4,250	2,650	10,345
Dist. 46, Maddux	8	16,270	1,124		5,849	5,849		9,289	1	7	113,600	17,600	8,550	4,600
Dist. 61, Paradise Valley	20	5,061	1,923	78	155	382	40	2,330		153	122,900	37,900	21,500	28,913
Dist. 62, South Bench	7	6,110	1,924	80	615	792		1,975		724	75,500	15,500	8,200	19,800
Dist. 67, Peoples Creek	12	28,165	1,367	22	45	766		25,967		4	227,760	23,900	11,290	9,900
Dist. 77, Prairie Rose	20	13,785	4,438	40	1,597	365		4,100		3,255	141,040	18,740	8,980	39,440
<b>Broadwater County</b>	398	864,763	47,146	7,965	18,469	12,586	12,959	255,660	2,261	7,714	4,532,453	787,552	374,861	435,998
Dist. 1, Radersburg	11	11,346	1,570	75	281	733	210	7,669	320	488	188,980	24,500	15,800	8,975
Dist. 3, Confederate	19	17,721	2,251	370	965	695	350	12,878	24	188	201,740	44,700	17,756	17,263
Dist. 4, Duck Creek	9	22,192	2,896	138	503	75	1,394	17,182	30	92	91,496	14,000	8,200	13,570
Dist. 5, Canton	17	22,778	2,995	352	218	49	59	18,754	11	358	247,736	60,700	29,050	31,245
Dist. 6, Deep Creek	17	14,290	2,536	160	662	836	2,023	7,878	60	416	275,170	43,800	20,700	17,850
Dist. 7, Townsend	23	25,816	2,989	670	50	1,040	913	22,872	90	473	325,021	60,162	44,550	24,375
Dist. 8, Diamond	3	2,457	1,360		1,105	50		4,666		9	85,840			

# AGRICULTURE—MONTANA

## NUMBER OF FARMS, FARM ACREAGE, AND SPECIFIED FARM VALUES, BY COUNTIES AND MINOR CIVIL DIVISIONS: 1930—Continued

COUNTY AND MINOR CIVIL DIVISION	Number of farms April 1, 1930	ALL LAND IN FARMS, APRIL 1, 1930, CLASSIFIED ACCORDING TO USE IN 1929								SPECIFIED FARM VALUES, APRIL 1, 1930				
		All land in farms (acres)	Crop land			Pasture land			Wood-land not used for pasture (acres)	All other land in farms (acres)	Farm land and buildings (dollars)	All farm buildings (dollars)	Farmers' dwellings (dollars)	Farm implements and machinery (dollars)
			Crops harvested (acres)	Crop failure (acres)	Idle or fallow (acres)	Plow-able (acres)	Wood-land (acres)	All other (acres)						
<b>Broadwater County—Continued.</b>														
Dist. 26, Cottonwood.....	14	9,697	1,869	140	1,190	236	1,316	4,200	719	27	162,029	21,300	11,050	15,865
Dist. 27, Cooper.....	7	2,731	601	441	641	871	595	1,422	23	41,660	10,250	5,550	4,850	
Dist. 28, Ray Creek.....	8	3,746	1,116	40	792	18	295	3,428	14	70,500	12,700	8,025	5,300	
Dist. 30, Happy Valley.....	4	4,552	440	153	621	18	295	3,428	14	34,000	4,200	2,200	2,600	
Dist. 31, Riverside.....	9	5,830	819	781	155	130	130	2,523	1,451	124,600	21,650	5,475	15,000	
Dist. 32, Dry Creek.....	10	8,787	2,603	530	1,405	395	207	3,477	75	177,300	34,500	13,500	19,100	
Dist. 34.....	8	7,097	1,432	157	775	345	1,509	2,398	56	129,800	21,500	9,725	24,875	
Joint district 24.....	14	9,630	593	1,488	1,357	838	3,902	3,902	1,452	143,770	21,750	9,800	29,750	
Joint district 43.....	7	5,814	1,037	28	576	435	3,718	3,718	20	89,500	8,000	3,500	4,500	
All other minor civil divs. (4) <sup>1</sup>	3	5,484	550	400	725	40	3,769	3,769	—	39,000	650	300	1,500	
<b>Carbon County<sup>2</sup></b>	<b>1,170</b>	<b>463,608</b>	<b>130,931</b>	<b>3,073</b>	<b>25,015</b>	<b>56,584</b>	<b>17,875</b>	<b>238,425</b>	<b>2,181</b>	<b>19,443</b>	<b>12,482,010</b>	<b>2,278,440</b>	<b>1,233,410</b>	<b>1,803,865</b>
Dist. 1.....	37	7,393	2,354	50	125	1,909	179	2,465	60	251	310,910	103,970	26,050	20,470
Dist. 2.....	66	18,132	4,000	205	1,773	726	15	9,512	30	1,871	524,920	118,050	80,850	49,500
Dist. 3, Bowler.....	12	6,321	1,004	163	193	4,705	—	—	—	236	108,900	16,665	9,710	7,490
Dist. 5, Wilsey.....	29	3,914	2,663	20	—	62	216	797	—	156	521,575	82,250	54,100	46,075
Dist. 6, Chance.....	12	4,224	1,282	—	105	98	—	2,727	—	12	130,000	14,000	6,750	9,250
Dist. 7, Joliet.....	35	11,783	3,090	217	655	1,084	627	5,771	50	279	300,850	49,500	31,600	22,025
Dist. 8, Hogan.....	22	12,861	3,098	10	147	461	1,680	6,740	125	125	284,590	38,650	21,350	15,350
Dist. 9, Jackson.....	21	10,769	2,291	8	164	1,083	183	6,808	12	217	232,250	45,750	24,800	21,120
Dist. 10, Volney Creek.....	14	11,695	2,358	60	240	1,290	593	7,064	20	72	221,540	42,750	23,125	20,470
Dist. 11, Butcher Creek.....	4	4,003	726	—	40	65	124	2,995	—	53	74,500	9,725	4,300	7,700
Dist. 12, Lone Tree.....	7	4,313	1,419	—	405	—	221	2,090	—	178	83,350	21,700	9,875	7,525
Dist. 13, Plummer.....	8	3,484	690	—	115	158	—	2,321	—	180	53,700	9,250	5,300	5,050
Dist. 14, Cherry Springs.....	33	7,316	1,516	50	608	10	267	4,782	—	43	76,400	10,250	5,700	9,540
Dist. 15, Sunnyside.....	6	7,208	1,240	22	88	18	—	5,648	—	117	126,200	9,800	4,500	14,800
Dist. 16, Warren.....	10	6,108	638	42	78	75	525	4,748	—	—	69,000	9,200	4,925	5,050
Dist. 18, Wilson.....	23	8,393	1,795	10	895	10	—	5,521	—	162	144,100	34,800	20,600	13,950
Dist. 19, Selma.....	27	5,413	4,102	42	963	530	622	3,222	—	382	249,770	42,350	23,150	15,475
Dist. 20, Silesia.....	36	10,737	4,102	152	674	639	366	4,532	25	369	428,130	53,925	29,075	50,395
Dist. 21, Draper.....	19	9,978	2,184	30	296	213	773	2,348	280	332	426,250	49,250	19,675	24,250
Dist. 22, Fox.....	43	6,801	4,069	168	274	1,360	606	1,782	7	816	435,700	93,160	46,250	50,600
Dist. 23, Roberts.....	25	16,513	7,315	180	1,612	395	497	5,766	—	848	559,650	105,050	59,550	50,155
Dist. 24, North Willow Creek.....	53	10,221	2,790	80	968	30	265	5,617	10	541	166,900	49,300	23,000	14,900
Dist. 25, New Prospect.....	18	4,029	1,339	75	41	695	187	1,521	10	161	163,120	32,100	16,150	13,495
Dist. 26, Carbonado.....	21	4,953	2,639	63	236	675	232	1,056	120	532	292,600	63,700	45,400	17,375
Dist. 29, Plainview.....	18	6,608	2,718	236	632	425	25	2,373	67	132	288,360	53,600	26,700	29,100
Dist. 30.....	95	19,691	7,443	63	1,499	1,062	169	8,478	7	960	888,820	193,350	119,150	90,427
Dist. 31, Bearcreek.....	3	1,555	240	—	585	—	—	725	—	1	42,000	15,000	5,000	10,600
Dist. 32, Rockvale.....	20	5,319	1,716	5	207	395	—	2,945	—	181	232,980	29,750	16,375	29,285
Dist. 33, Edgar.....	32	8,671	3,706	52	900	570	50	3,135	—	263	609,055	92,000	53,550	65,600
Dist. 34, Belfry.....	54	13,179	3,614	70	995	571	2,950	4,568	—	1	642,200	133,900	80,750	69,150
Dist. 35, Golden.....	18	6,334	1,937	17	145	122	—	3,760	—	353	276,230	48,900	28,400	27,575
Dist. 36, Roscoe.....	24	28,138	3,540	—	571	845	—	22,966	13	231	478,720	57,800	35,775	32,900
Dist. 37, Elbow.....	22	3,927	1,972	10	604	363	—	859	—	179	289,300	43,350	23,200	20,475
Dist. 38, Balley.....	14	6,745	1,738	—	782	231	340	3,389	20	245	151,430	24,170	13,975	9,900
Dist. 39, Dryhead.....	18	14,180	579	—	10	4,666	—	8,990	—	35	92,880	10,030	4,255	4,350
Dist. 40, Stewart.....	9	6,668	809	—	156	492	10	5,034	—	70	62,960	17,000	9,710	4,500
Dist. 41, Clear Creek.....	25	8,183	3,102	6	43	205	60	4,642	—	125	315,125	55,850	20,000	31,600
Dist. 43, Tucker.....	14	3,440	785	87	190	290	20	1,854	—	184	92,900	10,675	10,050	7,040
Dist. 45, North Willow Creek.....	20	6,708	2,281	—	530	747	12	2,810	—	322	233,000	39,100	17,800	26,725
Dist. 46, Round Butte.....	24	4,657	1,905	7	35	186	31	1,942	—	551	311,000	75,600	39,825	32,385
Dist. 47, Cow Creek.....	10	7,780	1,559	—	413	734	3,104	1,140	—	1,336	104,000	16,550	8,400	16,280
Dist. 48, Tony.....	19	6,415	2,230	—	271	206	313	3,050	25	320	166,450	25,600	13,500	11,990
Dist. 50, West.....	21	11,162	1,396	—	234	550	—	8,153	710	119	163,805	17,900	7,850	10,800
Dist. 51, Isom.....	17	3,827	948	—	20	55	466	1,806	—	32	65,300	18,350	11,800	7,585
Dist. 52, Four Buttes.....	9	2,369	1,234	—	60	591	—	4,009	—	76	104,200	11,200	8,250	8,390
Dist. 53, Shriver.....	9	2,824	460	—	—	2,287	—	87	—	—	51,400	5,600	1,590	4,755
Dist. 54, Washoe.....	3	3,112	71	—	—	—	—	225	—	16	2,900	9,000	1,160	3,100
Dist. 55, Bluewater.....	6	3,400	404	—	720	—	—	2,896	—	180	51,000	9,800	5,100	3,100
Dist. 56, Sunnyside.....	13	8,612	1,681	10	720	120	10	5,964	—	107	105,000	17,800	8,900	8,550
Dist. 59, Shams Ridge.....	10	6,006	1,657	54	451	59	—	3,457	32	265	64,400	15,440	6,150	7,768
Dist. 62, Mountain View.....	10	14,824	2,742	—	2,732	580	—	8,671	—	179	161,150	47,900	11,250	28,690
Dist. 64, Chappell.....	13	15,467	3,023	392	1,179	639	65	6,068	650	3,431	146,150	21,550	8,800	27,860
Dist. 65, Rudd.....	13	14,555	1,253	40	257	1,325	115	11,347	—	213	165,700	16,400	8,175	10,200
Dist. 66, Victory.....	14	5,690	1,358	200	308	465	415	2,736	—	295	110,600	14,600	8,400	10,475
Dist. 67, Five Mile.....	6	5,020	1,052	—	598	300	—	3,090	—	70	33,085	8,500	3,425	4,475
Dist. 68, Loyalton.....	12	6,538	1,671	—	594	408	—	3,753	—	110	107,000	29,300	11,800	12,430
Dist. 69, Monahan.....	8	5,615	1,415	91	654	24	175	2,700	—	556	87,250	16,600	2,950	13,760
<b>Cartier County</b>	<b>848</b>	<b>1,099,247</b>	<b>108,771</b>	<b>2,637</b>	<b>6,178</b>	<b>109,880</b>	<b>14,935</b>	<b>339,346</b>	<b>3,427</b>	<b>26,065</b>	<b>6,884,696</b>	<b>1,018,721</b>	<b>592,690</b>	<b>620,309</b>
District 1.....	16	17,579	1,949	—	378	3,959	390	15,518	—	112	82,680	18,800	7,050	10,400
District 2.....	15	10,773	2,473	—	389	3,043	—	3,043	—	151	105,240	11,450	5,225	21,000
District 3.....	23	34,927	4,285	35	380	1,225	—	28,905	—	97	133,540	15,730	6,295	19,900
District 4.....	25	20,060	2,495	39	35									

NUMBER OF FARMS, FARM ACREAGE, AND SPECIFIED FARM VALUES, BY COUNTIES AND MINOR CIVIL DIVISIONS: 1930—Continued

COUNTY AND MINOR CIVIL DIVISION	Number of farms April 1, 1930	ALL LAND IN FARMS, APRIL 1, 1930, CLASSIFIED ACCORDING TO USE IN 1929								SPECIFIED FARM VALUES, APRIL 1, 1930					
		Crop land				Pasture land				Wood-land not used for pasture	All other land in farms	Farm land and buildings	All farm buildings	Farmers' dwellings	Farm implements and machinery
		All land in farms	Crops harvested	Crop failure	Idle or fallow	Plow-able	Wood-land	All other	(acres)						
(acres)	(acres)	(acres)	(acres)	(acres)	(acres)	(acres)	(acres)	(acres)	(acres)	(dollars)	(dollars)	(dollars)	(dollars)		
<b>Carter County—Continued.</b>															
District 20	7	4,940	1,034			271		3,619		16	30,850	5,450	2,800	5,550	
District 21	16	10,864	2,429		145	344		6,300		1,746	49,830	10,050	5,050	13,810	
District 22	34	51,761	3,848	247	120	4,463	4,364	37,319	667	793	252,575	32,350	12,700	23,680	
District 23	8	18,975	1,024	62		703		16,000		1,189	86,130	15,100	7,350	19,417	
District 24	15	11,162	1,249	290	25	20		9,599		69	90,780	25,100	9,050	12,900	
District 25	15	11,162	1,249	290	25	20		9,599		69	90,780	25,100	9,050	12,900	
District 26	14	14,601	1,435	43	115			10,999			53,300	5,650	2,450	7,980	
District 27	49	99,159	7,018			1,419	590	10,999		3,477	536,050	87,350	47,750	41,025	
District 28	14	12,612	2,321	291	280	1,578	1,310	6,368	140	124	94,501	24,350	12,150	13,050	
District 29	20	7,520	1,696			605		6,000		10	56,890	9,400	5,015	8,865	
District 30	40	29,590	3,631	116	689	5,454	105	18,498		707	236,250	38,300	21,450	27,450	
District 31	40	37,349	5,706	152	536	4,945	80	25,618		332	203,166	42,485	22,825	28,010	
District 32	36	55,308	3,448			8,216		38,048		5,596	298,525	68,030	26,600	26,875	
District 33	28	54,298	2,752	12	10	2,120	690	47,982		642	199,893	29,275	16,650	16,700	
District 34	19	27,135	4,090	85	114	2,961		19,758		126	116,522	20,525	8,675	11,288	
Joint district 24	14	23,281	1,968	20	55	1,590		19,618		30	74,900	12,470	6,250	9,983	
Joint district 51	7	7,200	1,220	159	103	515		5,179		24	34,900	4,600	2,000	5,900	
<b>Cascade County</b>	<b>1,404</b>	<b>1,261,181</b>	<b>231,101</b>	<b>13,688</b>	<b>100,323</b>	<b>102,560</b>	<b>22,029</b>	<b>764,417</b>	<b>1,498</b>	<b>25,565</b>	<b>21,688,529</b>	<b>3,367,849</b>	<b>1,671,105</b>	<b>2,064,982</b>	
Dist. 1, Great Falls	168	38,044	10,645	296	8,015	9,596	226	8,270	11	985	1,725,025	455,965	262,820	193,950	
Dist. 2, Sun River	33	18,880	2,727	112	699	953	450	13,260	20	659	300,130	64,050	28,350	22,760	
Dist. 3, Cascade	73	242,598	17,988	2,011	4,254	11,944	875	203,383		2,143	2,197,504	230,636	96,825	104,135	
Dist. 4, McCumber	20	13,572	2,868	29	948	1,697		7,836		194	279,070	41,625	22,550	23,875	
Dist. 5, Stockett-Sand Coulee	42	26,420	6,645	450	2,192	485		16,530		128	568,135	65,900	32,600	37,750	
Dist. 6, Truly	8	13,460	1,613	58	184	1,021	300	9,914		307	206,617	43,850	17,000	17,075	
Dist. 7, Gibbons	7	6,109	2,751	55	1,435	280		1,108		490	106,976	9,900	6,525	18,550	
Dist. 8, Fife	46	37,196	12,575	445	11,219	1,190	5	10,200		582	1,403,840	101,225	58,580	153,850	
Dist. 9, Little Belt	12	12,051	2,462	32	318	1,118	35	7,870		216	267,575	64,500	10,650	17,275	
Dist. 10, Arrington	30	16,064	3,795	148	1,703	1,159	65	8,987		207	379,155	80,775	45,100	26,785	
Dist. 11, Brigman Coulee	8	20,728	2,218	48	584	1,350		16,488		40	313,935	53,000	28,400	18,835	
Dist. 12, Willow Bend	8	9,628	1,194			757	405	7,200		72	142,455	26,500	8,450	11,690	
Dist. 13, Schranmbeck Lake	7	4,994	1,581	55	889	470		1,251		58	90,821	14,700	6,250	15,400	
Dist. 14, Evans	10	10,214	1,864		175	110		185		685	127,780	16,700	9,100	7,200	
Dist. 15, Millegan	9	19,139	1,985			700	130	16,960		255	163,225	14,485	5,075	7,865	
Dist. 17, Corner	15	11,431	3,501	279	1,033	1,945	30	4,452		201	243,361	40,600	21,450	27,320	
Dist. 18, Nason	10	8,760	1,596	167	423	140	445	5,946		63	125,466	30,600	18,500	10,590	
Dist. 19, Red Butte	7	4,030	1,012		185	350		2,768		65	98,000	23,200	7,300	5,600	
Dist. 21, Houskin	8	4,990	585		7	68		3,342		35	63,930	12,580	7,330	3,600	
Dist. 22, Betts	13	7,088	1,317	67	290	182		5,085		44	80,900	15,850	8,550	4,250	
Dist. 23, Monarch	14	5,249	1,025		218	275		2,058		163	76,492	28,500	9,000	6,950	
Dist. 24, Swift	39	34,568	12,095	1,276	9,994	3,706		5,856		761	1,299,444	82,132	39,885	142,320	
Dist. 25, Ross	26	16,799	3,550	298	1,069	656	30	11,113		83	342,825	51,450	20,110	26,220	
Dist. 26, Misenbach	12	8,285	1,135		330	45	187	6,568		20	136,940	30,800	16,900	9,000	
Dist. 27, Neal Creek	12	12,354	2,665	120	1,225	140		8,150		54	285,325	57,000	18,900	19,900	
Dist. 28, Bird Creek	11	30,590	2,733	120	785	1,110	1,060	24,581		181	281,280	55,100	25,175	28,240	
Dist. 29, Belt	44	27,869	8,949	129	4,339	2,969	276	10,498		619	857,660	112,750	53,925	106,250	
Dist. 31, Fleming	12	4,730	1,315	40	406	95		2,864			104,400	22,800	10,550	15,300	
Dist. 32, Hardy	11	7,412	564	183	7	50	110	5,180	120	1,258	98,000	32,900	18,700	5,070	
Dist. 33, Spanish Coulee	14	49,376	2,492	20	557	4,545	20	41,438		298	515,115	48,550	14,275	26,100	
Dist. 34, Black Butte	5	8,760	650		49	70	1,010	6,676		314	67,080	9,400	3,400	3,500	
Dist. 36, Belt Park	18	7,393	2,561		471	515	2,523	5,967	250	106	105,640	18,750	6,780	8,000	
Dist. 37, Roosevelt	9	8,282	1,473	25	280	900	20	5,609		75	155,055	19,625	10,400	8,800	
Dist. 39, Blinn	72	27,117	5,539	485	1,235	1,365	414	17,140	95	844	627,920	129,490	73,000	60,020	
Dist. 40, Gibson	6	3,565	1,024		564	159		1,782		36	111,080	9,850	5,800	12,345	
Dist. 41, Swan	8	9,718	2,416		555	1,010	218	5,483		36	112,880	17,950	7,650	19,100	
Dist. 42, Boston Coulee	17	10,110	1,603	41	531	496		5,334		105	184,000	39,700	20,050	14,000	
Dist. 43, Big Willow	9	3,819	1,679	10	405	132	180	2,379		34	61,915	8,650	5,250	4,800	
Dist. 45, Cooney	16	7,989	2,013	230	591	828		4,137		140	221,330	55,350	33,580	22,980	
Dist. 46, Burlingame	9	5,748	1,062	30	173	50	1,025	3,372		66	78,234	14,000	6,000	2,985	
Dist. 47, New Century	10	10,280	1,831	25	500	2,309		5,294		60	211,270	24,150	13,700	11,400	
Dist. 48, Wilson	17	13,069	2,677	74	733	593	85	8,773		134	247,600	48,575	19,810	28,089	
Dist. 49, Ferguson	12	9,873	3,580	210	1,140	1,491	25	2,108	310	1,009	217,627	30,200	16,750	20,125	
Dist. 50, Travis	6	4,770	1,581	205	530	120		1,626		8	60,400	16,900	7,100	8,800	
Dist. 51, Castner Falls	17	13,441	5,746	288	1,472	1,065		4,855		75	262,420	42,100	22,150	41,135	
Dist. 52, Kearns Bench	21	13,870	5,276	210	2,474	3,028	100	1,913		269	321,040	70,900	28,250	44,645	
Dist. 53, Calvert	6	2,889	818	39	80	98		1,798		10	25,200	7,125	4,360	3,400	
Dist. 54, Goodman	13	8,671	1,131	100	335	530		6,326		22	182,195	22,800	8,400	8,050	
Dist. 55, Nelson	13	10,954	2,501	135	632	593	1,165	5,743	50	136	204,360	36,200	16,200	14,825	
Dist. 57, St. Peters Mission	48	83,023	5,826	863	1,765	189	3,767	1,425	10	2,449	854,800	112,725	49,450	61,240	
Dist. 58, Tiger Butte	19	7,889	1,087		527	547		5,007		49	85,660	16,775	8,100	5,200	
Dist. 59, Square Butte	4	8,856	2,481		527	547		4,764		547	178,700	43,060	28,600	30,825	
Dist. 60, Lochray	4	4,450	1,456	523	855	540	20	1,410		76	109,400	19,000	10,500	20,115	
Dist. 61, Manchester	10	15,316	3,076	157	420	1,208	100	540		72	87,900	11,700	6,000	8,550	
Dist. 62, Riverdale	10	15,316	3,076	157	420	1,208	100	540		72	87,900	11,700	6,000	8,550	
Dist. 63, Blackfoot Coulee	17	6,290	1,849	312	720	292		2,718		399	81,81				

# AGRICULTURE—MONTANA

NUMBER OF FARMS, FARM ACREAGE, AND SPECIFIED FARM VALUES, BY COUNTIES AND MINOR CIVIL DIVISIONS: 1930—Continued

COUNTY AND MINOR CIVIL DIVISION	Number of farms April 1 1930	ALL LAND IN FARMS, APRIL 1, 1930, CLASSIFIED ACCORDING TO USE IN 1929								SPECIFIED FARM VALUES, APRIL 1, 1930				
		All land in farms (acres)	Crop land			Pasture land			Wood-land not used for pasture (acres)	All other land in farms (acres)	Farm land and buildings (dollars)	All farm buildings (dollars)	Farmers' dwellings (dollars)	Farm implements and machinery (dollars)
			Crops harvested (acres)	Crop failure (acres)	Idle or fallow (acres)	Plow-able (acres)	Wood-land (acres)	All other (acres)						
Chouteau County.....	1,587	1,841,085	409,131	17,237	201,118	319,352	13,618	778,689	4,195	96,775	21,484,960	2,541,876	1,245,378	3,136,841
Dist. 1, Fort Benton.....	42	37,226	8,890	436	3,689	4,307	340	19,062		502	441,426	70,600	36,725	68,600
Dist. 2, Upper Highwood.....	19	24,948	3,197	15	423	1,410	3,228	7,283	42	9,350	565,825	104,300	72,900	20,800
Dist. 3, Clear Lake.....	29	20,701	6,888	308	2,781	3,330		5,987		1,347	257,062	37,000	18,500	64,600
Dist. 4, Big Sag.....	22	19,505	5,058	110	3,207	1,215	20	3,719		6,185	390,736	40,550	23,150	62,624
Dist. 5, Teton.....	8	5,407	1,101		500	545	80	2,930		191	52,960	8,425	5,500	9,950
Dist. 6.....	8	4,600	982	95	502	440		2,423		215	41,880	5,050	5,525	6,810
Dist. 7, Loma.....	24	17,825	3,332		2,442	1,799		6,241	40	3,906	165,460	24,215	15,573	44,280
Dist. 8, Upper Shonkin.....	10	23,102	1,832		38	678	150	19,996	50	108	317,677	46,950	22,175	16,960
Dist. 9, Norbert.....	21	18,474	4,706	335	4,748	645	80	4,309		3,657	402,008	68,875	29,060	71,795
Dist. 10, North Loma.....	30	37,470	10,182	200	6,549	6,313		13,485		741	398,825	28,350	15,575	59,175
Dist. 11, Big Sandy.....	99	92,729	21,114	1,153	6,090	9,797	300	51,855	40	1,780	901,480	145,895	88,316	138,075
Dist. 12, Graceville.....	29	20,365	4,186	90	1,705	1,490		11,575		1,319	162,230	26,300	12,600	26,210
Dist. 13, Box Elder.....	35	34,502	5,802	719	5,755	3,758	300	23,082		86	357,495	42,715	19,820	27,785
Dist. 14, Eagle Butte.....	13	17,606	4,552	50	1,228	4,399		6,642		735	192,700	17,000	9,700	30,600
Dist. 15, Hopp.....	20	22,479	4,233	28	1,101	6,725		16,199	2	251	189,020	19,410	8,355	38,480
Dist. 16, Kenilworth.....	31	21,640	10,597	315	5,000	4,751		5,545		432	301,800	41,375	19,125	48,460
Dist. 17, Samples Flat.....	10	17,166	2,563	327	1,848	2,690		9,687		41	119,800	11,800	6,800	21,700
Dist. 18, Nelson.....	39	37,933	13,228	578	5,952	2,119	252	13,616	7	1,682	765,905	106,065	44,400	111,873
Dist. 20, Upper Teton.....	39	56,029	10,949	670	8,980	16,443		15,009		3,078	432,750	43,065	17,853	95,145
Dist. 21, Clearwater.....	14	13,767	3,473		2,290	1,019		6,990		5	287,730	38,060	18,750	27,700
Dist. 22, Prairie View.....	10	9,797	1,142	65	710	3,273	180	3,907		520	86,122	12,800	5,975	12,500
Dist. 23, Virgelle.....	15	14,211	2,959	565	724	3,790		5,817		356	176,120	18,850	9,200	18,620
Dist. 24, Ashmoor.....	13	25,886	4,186	345	3,269	7,940		9,859	2	766	275,540	43,860	11,475	38,210
Dist. 25, Grand View.....	8	9,230	2,769		1,732	920		3,649		158	143,700	17,900	9,250	27,920
Dist. 26, Warrick.....	24	30,413	2,070	100	25			27,958		280	161,400	36,200	18,400	13,550
Dist. 27, Tunis.....	14	13,606	3,185	288	1,775	2,250	1,255	4,062		791	92,828	8,700	5,325	24,000
Dist. 28, Highwood.....	23	34,640	6,080	160	5,038	2,725	100	15,892		4,639	520,665	68,150	27,900	67,644
Dist. 29, Mountain View.....	17	11,096	5,021	270	2,130	2,618		7,735		322	145,300	18,900	4,875	34,260
Dist. 30, Goosehill.....	30	44,618	7,231	232	4,501	13,716	300	18,441	20	1,777	439,630	39,375	19,200	67,785
Dist. 31, La Barre.....	3	14,923	510	18	3,340	2,603		6,000		13,867	65,100	3,200	650	1,825
Dist. 32, Colony Bay.....	23	19,783	6,177	438	2,750	2,005		2,320		3,906	189,370	30,020	12,200	53,250
Dist. 33, Nuff.....	11	11,180	5,160	50	2,750	225		2,364		611	328,050	41,190	22,900	46,773
Dist. 34, Hill.....	23	13,833	3,555	142	426	1,969		7,051	8	152	101,886	16,513	9,275	25,735
Dist. 37, Bakay.....	9	20,419	701	110	463	2,846	912	14,569		818	70,775	7,415	4,165	4,260
Dist. 38, Mountain View.....	11	12,520	2,750	110	1,083	1,740		6,225		12	161,580	12,000	7,500	25,100
Dist. 39, Judith.....	10	24,584	3,375	265	495	5,450	102	14,746	15	135	189,130	27,250	12,750	19,195
Dist. 40, Flat Creek.....	15	14,127	3,490	200	940	915		7,878		704	164,380	27,800	9,860	19,000
Dist. 41, Benton Lake.....	17	13,085	3,124	70	2,043	7,696	45	4,502		197	183,195	19,050	11,900	32,300
Dist. 42, Fairfeld.....	9	20,741	4,880	400	2,305	8,391		4,502		263	207,855	17,325	9,100	31,260
Dist. 43, Shonkin.....	14	26,987	2,922	100	80	9,480		14,199		206	307,100	31,960	9,950	11,800
Dist. 44, Geraldine.....	41	61,007	14,244	2,072	4,771	8,697	630	28,468		1,625	900,580	113,113	42,725	125,777
Dist. 45, Newhall.....	15	12,791	3,781	100	1,755	5,558		1,380		217	116,640	22,875	7,550	22,250
Dist. 46, Matheson.....	18	47,350	9,396	600	4,897	6,169		24,660		1,628	623,700	69,050	17,825	56,150
Dist. 48, Russell.....	7	14,315	768	20	793	3,823		8,893		18	89,405	12,100	7,300	6,440
Dist. 49, Ellim.....	12	9,648	3,313	48	1,791	460		2,857		979	180,720	14,250	6,075	26,360
Dist. 50, Harwood Lake.....	10	11,086	3,106	100	1,052	2,965	470	2,942		161	114,700	11,350	6,450	28,325
Dist. 51, Dog Creek.....	11	14,573	1,987		578	2,598	110	9,467	2	134	65,484	12,950	5,650	9,425
Dist. 52, Flowerce.....	36	33,370	13,129	340	6,498	12,865		5,068		508	594,850	54,900	20,050	65,060
Dist. 53, Lonesome Prairie.....	34	24,740	10,590	389	3,019	4,282	430	5,227		54	228,240	45,480	27,850	67,850
Dist. 54, Aznoe.....	13	15,840	5,053	150	2,245	4,732		2,940		198	217,960	20,740	11,675	47,650
Dist. 55, Chip Creek.....	6	5,671	1,367		1,213	198		1,578		1,315	34,200	3,150	1,125	7,850
Dist. 56, Carter.....	47	42,039	14,371	220	9,907	8,610	100	7,823		1,009	562,690	64,500	28,375	111,080
Dist. 57, Prairie City.....	14	15,680	5,070		1,783	4,400		1,315		10	158,400	16,350	6,450	22,060
Dist. 58, Nine Mile.....	13	11,306	3,693		3,750	870		1,466		1,862	388,670	26,550	16,200	45,450
Dist. 59, The Knobs.....	18	19,128	5,673		3,954	3,673		5,628		300	175,580	26,630	12,000	44,475
Dist. 61, Square Butte.....	19	60,102	5,233	295	1,120	5,661	225	73,797	10	656	540,700	57,325	25,100	64,775
Dist. 62, North Enterprise.....	21	26,415	5,017	289	2,644	4,770	88	12,677		939	249,340	21,200	11,490	36,325
Dist. 63, Pleasant Valley.....	21	20,184	7,250	410	4,342	2,138	2,055	3,814		175	178,340	16,675	3,275	42,440
Dist. 64, Giltspur.....	8	13,620	1,415	0	1,425	499	1,100	8,178		872	87,960	8,000	3,275	11,455
Dist. 65, Arbonne.....	7	5,510	1,624	180	970	30		896		1,810	117,985	12,200	6,677	12,315
Dist. 67, Montague.....	14	33,240	5,433	37	1,427	4,540		19,323	1,910	270	340,600	41,850	17,320	35,675
Dist. 68, Hawarden.....	21	24,166	5,070	250	2,245	425		15,462		648	265,750	26,865	9,525	38,150
Dist. 69, The Ridge.....	17	14,725	4,378	20	2,860	2,123		5,312		32	242,790	27,350	13,750	32,250
Dist. 70, Dog Creek.....	7	30,460	1,465		80	5,000		22,600	1,000	315	202,160	21,700	9,800	9,290
Dist. 71, Black Coulee.....	11	11,775	2,352	55	1,295	5,174		2,820		79	110,880	7,900	3,100	19,290
Dist. 73, Olson.....	11	13,793	2,518		1,906	895		8,396		78	103,890	7,680	3,750	14,375
Dist. 75, Lower Highwood.....	20	14,282	6,332	345	4,551	457		5,905		2,062	509,580	60,950	34,790	68,395
Dist. 76, Sheep Coulee.....	11	24,120	1,890		1,190	5,200		14,800		1,040	134,260	12,630	5,675	15,360
Dist. 77, Fair View.....	7	9,106	2,705	45	1,043	2,545		2,763		5	164,820	18,630	8,575	18,225
Dist. 78, Enterprise.....	15	13,663	4,336	60	1,907	3,098		3,694		568	174,950	14,100	7,700	26,850
Dist. 79, Cherry Coulee.....	14	0,573	2,935	300	2,500	20		545		3,273	265,372	35,460</		

AGRICULTURE—MONTANA

NUMBER OF FARMS, FARM ACREAGE, AND SPECIFIED FARM VALUES, BY COUNTIES AND MINOR CIVIL DIVISIONS: 1930—Continued

COUNTY AND MINOR CIVIL DIVISION	Number of farms April 1, 1930	ALL LAND IN FARMS, APRIL 1, 1930, CLASSIFIED ACCORDING TO USE IN 1929									SPECIFIED FARM VALUES, APRIL 1, 1930				
		All land in farms (acres)	Crop land				Pasture land			Wood-land not used for pasture (acres)	All other land in farms (acres)	Farm land and buildings (dollars)	All farm buildings (dollars)	Farmers' dwellings (dollars)	Farm implements and machinery (dollars)
			Crops harvested (acres)	Crop failure (acres)	Idle or fallow (acres)	Flowable (acres)	Wood-land (acres)	All other (acres)							
<b>Custer County</b>	<b>715</b>	<b>1,966,565</b>	<b>102,629</b>	<b>4,739</b>	<b>14,550</b>	<b>106,910</b>	<b>37,144</b>	<b>1,077,877</b>	<b>7,688</b>	<b>15,098</b>	<b>6,923,313</b>	<b>1,027,134</b>	<b>555,450</b>	<b>707,958</b>	
Dist. 1, Miles City	50	69,701	3,174		579	3,806	336	60,188		1,018	753,774	178,265	102,100	41,880	
Dist. 2, Kircher	56	17,997	4,957	80	77	1,845	373	10,340		325	119,900	111,350	57,825	42,985	
Dist. 3, Ismay	17	14,632	3,446	72	650	1,877		8,459		128	118,700	16,900	8,700	21,150	
Dist. 9, Mizpah	33	104,568	4,553		70	10,335	550	88,003		1,057	396,610	36,715	14,550	38,080	
Dist. 10, Pine Hill	10	20,028	1,049		27	385		18,515		52	75,444	14,350	5,925	6,450	
Dist. 11, Garland	26	68,179	1,944	190	263	2,420	2,114	59,729	371	1,148	172,135	17,275	9,325	11,940	
Dist. 12, Dragage	35	46,106	5,642	30	888	2,748	3,631	32,945		222	200,313	24,175	12,860	25,440	
Dist. 13, Trail Creek	11	21,520	1,047	76	40	1,890	70	18,407			53,820	7,050	4,750	6,550	
Dist. 14, Tongue River	24	67,095	3,078	85	69	5,463		57,395	280	734	292,074	61,309	34,000	24,655	
Dist. 16, Kimball	46	159,886	7,130	58	1,019	16,507	200	132,315		2,657	495,240	39,309	21,350	50,800	
Dist. 17, Paragon	11	37,730	1,522	172	1,200	4,034	275	30,325		202	224,625	22,650	10,490	31,700	
Dist. 18	13	10,740	3,370	40	795	1,469	500	4,620		33	78,400	12,250	6,200	14,300	
Dist. 31, Knowlton	34	41,242	3,684	113	651	4,085	10,945	21,684		80	259,339	33,965	18,350	20,600	
Dist. 43, Moon Creek	23	33,378	2,417	74	2,290	3,465		24,388		104	159,290	18,000	9,375	15,850	
Dist. 52, Meadowbrook	22	38,762	1,493	60	298	1,474	4,925	30,243	280	149	153,781	24,700	14,200	10,200	
Dist. 61, Horton	11	18,807	1,102	70	325	995		16,198		119	121,414	10,750	8,325	3,325	
Dist. 62, Weaver	13	17,322	1,395	25	99			15,794		39	242,500	52,300	36,300	10,400	
Dist. 63, Kinsey	23	44,693	2,444	144	185	1,552	97	39,873		308	166,251	30,975	20,840	20,210	
Dist. 71, Sunday Creek	11	10,589	1,075	149		1,335	51	25,146		263	95,600	21,575	13,300	19,825	
Dist. 72, Five Mile	7	21,116	2,382	537	365	2,920		14,704		56	49,404	9,949	3,250	7,144	
Dist. 75, Hillcrest	7	64,405	7,524	776	891	7,935		45,468		112	79,270	4,800	2,275	14,175	
Dist. 82, Meredith	26	64,405	7,524	776	891	7,935		45,468		1,811	283,990	36,075	18,040	48,165	
Dist. 83, Beebe Volborg	32	78,627	3,211	91	141	5,560	7,182	55,562	6,757	103	284,605	22,900	10,850	19,965	
Dist. 86, Lay Creek	26	84,995	3,503	4	109	2,077	1,070	78,166		75	511,501	46,450	21,375	24,789	
Dist. 92	17	37,730	3,184	82	163	3,066	2,981	28,210		44	108,128	15,925	9,425	20,710	
Joint dist. 2, Powderville	8	11,038	693	130	190	2,047	100	7,835		63	53,880	7,650	4,800	5,800	
Joint dist. 5, Terry	6	17,614	1,425	24	500			15,647		18	88,790	12,200	4,450	8,900	
Joint dist. 25, Calabar	28	61,976	4,325	473	561	3,689	630	47,621		655	200,755	27,965	16,430	35,900	
Joint dist. 38, North Cottonwood	23	53,531	6,874	263	1,311	3,438	544	39,542		1,557	293,718	46,100	23,535	48,630	
Joint dist. 42, Whitney Creek	19	23,737	4,903	139	796	2,807		14,885		207	167,964	25,050	14,400	30,500	
Joint dist. 74, Willson	17	18,560	2,733	84	715	2,368		13,500		180	87,100	14,200	8,400	11,850	
Joint dist. 77, Bob Cat	9	10,797	1,017	132	132	1,063		7,604		891	61,325	11,100	5,875	7,410	
All other minor civil divs. (2) 1	7	10,897	1,372		152	3,215	440	5,400		18	65,703	6,925	3,575	9,705	
<b>Daniels County</b>	<b>906</b>	<b>644,822</b>	<b>216,130</b>	<b>91,814</b>	<b>89,291</b>	<b>59,671</b>	<b>654</b>	<b>147,234</b>	<b>899</b>	<b>45,909</b>	<b>10,272,683</b>	<b>1,435,810</b>	<b>766,286</b>	<b>1,660,407</b>	
Dist. 1, Scobey	191	137,398	42,733	21,952	14,497	13,601	100	39,041		510	2,139,060	312,200	158,175	344,255	
Dist. 2, Peerless	90	76,128	22,029	13,554	10,451	7,216		19,293		12	1,209,240	163,065	79,150	195,600	
Dist. 3, West Fork	69	52,505	15,979	8,279	4,327	5,251		10,801			703,899	97,265	55,865	155,685	
Dist. 4, Line Coulee	43	24,927	11,425	1,792	4,047	1,437		3,686	150		438,217	68,150	35,475	85,056	
Dist. 5, Smoke Creek	24	24,064	10,693	2,811	4,655	1,879		2,376			1,650	470,960	65,950	30,275	67,450
Dist. 6, Whitetail	72	47,930	16,295	4,323	7,139	2,567	2	10,660		6,774	531,632	78,400	42,098	112,880	
Dist. 7, Flaxville	56	31,803	14,144	4,496	6,131	2,596	52	3,380		2	653,086	118,950	68,225	99,532	
Dist. 8, Navajo	28	14,973	3,636	941	1,297	2,195		4,536		70	170,888	33,645	21,300	20,005	
Dist. 9, Madoc	47	23,619	10,852	3,207	4,288	1,188		4,134		30	492,330	87,300	53,250	74,634	
Dist. 10, Gilchrist	37	17,245	5,476	3,046	1,688	2,238		4,127		55	349,293	33,985	22,225	35,385	
Dist. 11, Rosebud	15	19,521	6,897	2,440	1,145	3,070		10,175		996	211,800	21,300	11,900	22,700	
Dist. 12, Eagle Creek	33	15,222	6,897	2,344	3,284	1,097	85	3,024		1,831	344,200	52,550	31,000	44,660	
Dist. 13, Washby	37	18,100	6,806	1,365	1,526	1,970	130	1,585		926	277,400	29,710	14,600	52,735	
Dist. 14, Middle Fork	21	17,668	7,660	2,064	3,020	1,532		2,814		578	344,650	48,300	32,400	37,300	
Dist. 15, Gebhardt	39	18,837	4,155	5,158	2,240	2,255	118	3,703		1,228	293,200	25,400	12,875	52,040	
Dist. 16, Julian	35	26,328	8,962	2,884	3,023	1,869		4,761		5,099	369,412	31,200	25,625	51,500	
Dist. 17, Chisnope	25	18,656	6,185	2,510	3,034	1,877	177	4,172		159	269,544	38,800	21,350	38,340	
Dist. 18, Frederick	14	10,009	6,955	405	1,265	715		1,360		200	206,600	36,400	16,200	43,700	
Dist. 19, Humbert	20	15,295	3,152	3,432	1,945	2,121		4,303		441	217,560	21,585	11,350	34,480	
Dist. 20, Carbert	47	53,773	9,672	5,947	4,218	3,030		9,458		1,448	525,012	51,355	23,735	81,610	
<b>Dawson County</b>	<b>1,018</b>	<b>1,061,812</b>	<b>238,149</b>	<b>8,748</b>	<b>58,184</b>	<b>109,712</b>	<b>2,732</b>	<b>600,673</b>	<b>1,777</b>	<b>26,287</b>	<b>10,888,527</b>	<b>1,827,681</b>	<b>892,024</b>	<b>1,446,690</b>	
District 1	86	43,036	2,533	194	1,100	3,412	278	35,143	182	194	325,952	117,497	49,377	27,995	
District 2	6	4,518	786	15	40	50		3,677			18,833	3,900	2,250	6,750	
District 3	10	33,740	2,351	206	275	340	80	28,929		1,559	197,790	25,300	9,925	12,110	
District 4	15	7,380	1,975	45	63	244	204	4,574		285	92,400	20,600	11,550	6,625	
District 5	4	6,860	779		70	300		5,696		35	50,660	6,150	2,800	2,925	
District 6	3	3,860	1,131		20	1,280	1,000	6,429			64,362	7,500	3,800	4,000	
District 7	16	19,293	4,467	160	903	3,120		9,924		710	203,930	33,900	17,240	33,840	
District 10	27	24,068	7,232	198	360	1,721		14,308		849	248,049	32,300	19,025	32,445	
District 11	15	26,252	3,338	12	605	825		21,437		335	146,000	29,400	10,525	16,650	
District 12	11	5,280	1,875	45	297	680	70	2,228		85	87,000	17,600	11,400	11,075	
District 13	11	12,900	2,409	55	610	945		8,717		104	73,900	9,000	5,100	3,380	
District 14	8	3,320	977	43	142	100		2,232		26	36,490	7,075	2,800	12,125	
District 17	2	5,909	1,811	56	270	265		3,568		44	52,215	9,500	4,850	45,127	
District 18	25	37,489	5,006	421	644	2,749		25,254		415	393,946	55,200	30,985	16,650	
District 21	12	17,392	3,621	125	1,150	3,940		16,050		288	166,050	19,850	5,325	16,650	
District 25	21	20,425	5,406	187	1,821	2,215		5,843	198	1,782	327,201	64,945	26,950	67,6	

# AGRICULTURE—MONTANA

355

NUMBER OF FARMS, FARM ACREAGE, AND SPECIFIED FARM VALUES, BY COUNTIES AND MINOR CIVIL DIVISIONS: 1930—Continued

COUNTY AND MINOR CIVIL DIVISION	Number of farms April 1, 1930	ALL LAND IN FARMS, APRIL 1, 1930, CLASSIFIED ACCORDING TO USE IN 1929							SPECIFIED FARM VALUES, APRIL 1, 1930					
		Crop land			Pasture land			Wood-land not used for pasture	All other land in farms	Farm land and buildings	All farm buildings	Farmers' dwellings	Farm implements and machinery	
		Crops harvested (acres)	Crop failure (acres)	Idle or fallow (acres)	Plow-able (acres)	Wood-land (acres)	All other (acres)							(dollars)
<b>Dawson County—Continued.</b>														
District 65.....	13	11,220	4,307	150	310	235	6,121	97	129,280	17,180	9,100	32,010		
District 67.....	25	15,502	6,726	200	1,436	1,845	4,469	2	246,000	37,250	20,175	29,450		
District 68.....	20	18,596	6,420	112	738	1,415	9,755	96	258,900	50,950	21,950	30,855		
District 70.....	15	13,043	3,632	70	1,066	20	8,063	182	167,969	29,989	11,514	17,506		
District 72.....	12	10,378	2,712	12	1,877	1,924	3,645	150	81,900	13,950	8,325	10,800		
District 73.....	9	21,509	3,822	100	1,335	630	16,110	142	175,090	12,500	5,900	22,100		
District 77.....	9	6,905	1,917	8	282	630	3,641	847	72,257	7,250	4,600	13,435		
District 78.....	41	45,008	9,344	510	2,435	7,753	25	1,306	492,032	81,850	42,300	56,160		
District 80.....	6	2,456	351	54	50	176	23,635	70	18,170	3,900	2,275	3,735		
District 82.....	13	15,240	1,480	24	1,015	735	12,784	156	109,870	17,850	10,200	5,900		
District 87.....	11	7,535	2,953	1,015	900	300	3,232	35	151,000	23,630	13,850	21,400		
District 90.....	17	20,610	4,220	53	1,014	1,182	10,362	3,779	185,418	26,280	9,300	20,685		
District 91.....	23	20,990	6,569	885	929	3,324	8,598	585	211,260	26,280	22,800	20,685		
District 95.....	4	3,744	840	50	445	780	1,582	47	36,640	47,250	3,300	42,775		
District 96.....	15	17,320	3,108	560	1,215	6,635	5,541	261	185,060	19,850	3,300	4,800		
District 97.....	7	7,206	747	89	72	873	3,519	1,906	41,825	6,000	3,300	33,025		
District 101.....	21	13,000	5,857	340	1,223	2,109	2,960	96	174,720	37,200	15,625	24,950		
District 106.....	27	31,557	5,955	111	1,586	7,980	15,923	385	308,870	46,080	18,550	33,150		
District 107.....	7	7,017	1,617	17	56	580	5,206	44	75,480	10,675	4,650	10,725		
District 108.....	22	14,806	6,132	85	2,199	1,208	4,286	896	183,255	28,950	13,400	26,930		
District 112.....	11	15,500	2,859	185	592	605	11,259	---	103,300	18,900	7,600	9,800		
District 113.....	13	11,529	4,378	87	1,330	253	5,401	80	211,000	40,700	20,900	28,415		
District 118.....	11	6,560	3,171	432	334	655	1,990	38	78,120	18,200	10,000	15,800		
District 122.....	12	18,241	4,338	45	676	900	12,745	136	170,065	33,350	15,750	27,025		
District 125.....	7	10,990	1,214	70	100	1,901	7,739	276	94,180	21,400	10,000	8,800		
District 130.....	5	2,684	782	60	414	175	2,406	1,028	31,200	7,600	2,900	5,600		
District 131.....	7	5,280	1,390	95	100	535	2,696	664	37,040	4,600	2,400	13,300		
District 132.....	10	10,420	2,672	199	501	1,900	4,913	235	85,000	22,900	10,800	7,980		
District 133.....	9	8,095	1,844	100	32	405	6,307	77	65,000	7,400	4,400	4,550		
Joint district 8.....	26	41,521	5,351	100	1,457	1,805	32,788	20	223,413	45,400	21,750	19,850		
Joint district 9.....	13	26,260	2,498	34	110	771	22,811	1	96,662	10,900	5,400	9,750		
Joint district 29.....	6	5,388	1,652	235	379	120	2,603	319	46,527	7,150	2,550	5,750		
Joint district 42.....	5	3,940	1,800	30	210	1	2,894	5	33,490	9,600	5,100	4,400		
Joint district 62.....	12	9,180	2,013	203	150	150	6,808	4	73,080	11,530	5,600	10,800		
Joint district 100.....	16	13,201	3,463	35	610	1,926	6,922	90	155,800	18,575	11,550	25,050		
<b>Deer Lodge County.....</b>	<b>142</b>	<b>123,649</b>	<b>17,637</b>	<b>728</b>	<b>2,476</b>	<b>2,392</b>	<b>16,755</b>	<b>80,584</b>	<b>133</b>	<b>2,996</b>	<b>2,487,837</b>	<b>468,399</b>	<b>238,974</b>	<b>177,756</b>
Dist. 1, Dry Cottonwood.....	8	4,183	640	2	247	77	3,196	21	74,780	12,800	3,800	8,700		
Dist. 2, Silver Deer.....	3	1,400	107	75	156	90	901	11	19,400	7,000	3,300	4,800		
Dist. 3, Cable.....	5	1,777	230	---	---	320	684	423	27,000	10,300	6,100	4,825		
Dist. 4, Warm Springs.....	4	3,457	658	---	---	820	1,999	310	97,170	34,900	10,300	11,090		
Dist. 5, Lost Creek.....	12	2,920	603	28	84	40	396	491	83,628	12,675	6,550	6,425		
Dist. 6, Modesty.....	13	65,528	7,473	33	921	202	12,000	43,651	1,391,750	150,626	69,124	55,504		
Dist. 8, Blue Eyed Nellie.....	6	1,518	310	40	4	134	830	123	74,378	25,773	7,750	10,306		
Dist. 9, Stuart.....	3	2,200	420	12	200	---	1,563	5	41,500	4,600	2,900	975		
Dist. 10, Anconada.....	45	3,765	1,359	9	402	---	1,704	261	198,635	99,700	57,650	22,730		
Dist. 12, Fish Trap.....	17	17,513	2,430	455	---	---	12,788	---	144,326	38,500	20,150	11,490		
Dist. 13, Ralston.....	6	1,060	1,060	---	---	150	650	---	97,500	20,200	12,450	10,000		
Dist. 15, Spring Gulch.....	10	4,432	453	40	626	788	70	46	77,015	18,125	7,900	7,161		
Joint dist. 16, Strickland.....	4	5,805	902	---	---	30	1,402	58	104,770	14,000	12,000	19,800		
Joint dist. 21, Quinlan.....	6	880	382	32	23	71	327	10	36,035	10,100	6,500	4,750		
<b>Fallon County.....</b>	<b>650</b>	<b>741,398</b>	<b>172,324</b>	<b>2,440</b>	<b>22,514</b>	<b>87,468</b>	<b>3,587</b>	<b>422,288</b>	<b>1,416</b>	<b>23,412</b>	<b>7,118,762</b>	<b>1,033,110</b>	<b>514,769</b>	<b>816,281</b>
Dist. 1, Wills Creek.....	10	9,200	1,031	30	343	902	6,231	663	28,010	5,025	2,625	4,965		
Dist. 2, Pine Hill.....	4	6,060	755	---	200	---	5,105	---	20,900	2,100	1,250	5,100		
Dist. 3, Twin Buttes.....	13	24,870	3,234	170	346	2,998	15,836	30	132,480	20,760	5,010	22,350		
Dist. 4, Selter.....	7	5,449	1,545	---	30	---	3,136	262	64,470	9,500	1,900	6,800		
Dist. 5, Fletchers Creek.....	12	13,558	1,935	---	320	1,340	7,731	2,282	113,246	13,250	6,400	15,100		
Dist. 7, Violette.....	11	11,702	1,840	25	505	1,363	6,332	12	68,285	19,425	13,200	11,675		
Dist. 8, Knobs.....	29	30,317	6,149	85	230	5,201	18,149	483	242,067	46,300	21,450	32,935		
Dist. 9, Tonquin.....	10	6,443	2,390	50	121	730	3,072	110	84,501	22,300	11,204	16,570		
Dist. 10, Lincoln.....	13	10,399	1,784	---	270	1,753	6,509	63	114,531	14,350	9,350	11,150		
Dist. 12, Baker.....	27	23,197	6,816	46	653	3,140	11,628	917	298,220	56,660	34,599	35,080		
Dist. 13, Fullerton.....	12	21,270	4,127	---	395	3,870	12,260	618	175,471	15,415	7,925	27,790		
Dist. 16, Little Beaver.....	19	14,234	7,013	---	437	1,836	4,522	408	178,995	33,590	18,930	24,145		
Dist. 17, O'Donnell.....	15	13,768	3,585	32	513	873	7,835	880	150,454	41,400	10,050	22,100		
Dist. 20, Ollie.....	24	19,221	5,733	160	2,437	787	9,788	321	234,245	33,100	13,500	26,750		
Dist. 21, Wills.....	13	12,357	6,171	60	687	1,560	41	405	163,879	26,665	14,275	18,395		
Dist. 28, Red Hill.....	10	10,980	2,127	31	72	1,955	5,566	---	111,000	5,000	8,827	18,385		
Dist. 29, Crow.....	8	5,320	2,130	---	25	525	2,220	---	63,000	12,700	6,200	7,700		
Dist. 30, Christiansen.....	4	1,345	695	30	45	73	360	240	20,600	2,475	1,975	2,825		
Dist. 31, Cabin Creek.....	6	7,980	946	---	55	43	6,887	49	56,040	6,635	1,775	4,140		
Dist. 33, Dry Forks.....	31	37,389	6,195	225	373	7,109	17,086	5,501	233,220	31,320	15,860	18,975		
Dist. 35, Lame Jones.....	20	21,121	5,014	60	1,153	3,850	736	---	209,064	27,000	14,685	17,515		
Dist. 36, Myhre.....	25	35,900	6,974	---	510	5,885	21,841	690	390,890	53,380	29,475	36,380		
Dist. 37, Willard.....	31	33,230	11,004	230	1,660	3,129	12,170	5,137	411,545	69,050	29,050	45,110		
Dist. 39, Spring Creek.....	8	11,200	2,121	26	34	---	8,799	220	68,900	11,300	4,900	11,900		
Dist. 40, Hay Creek.....	10	38,829	1,485	50	400	---	36,894	---	149,600	16,800	8,450	10,775		
Dist. 41, Chimney Creek.....	24	26,678	7,935	110	400	3,630	13,718	885	230,529	39,100	19,350	41,675		
Dist. 44, Preston.....	20	20,274	4,126	90	1,497	6,645	13,767	149	222,940	27,260	14,250	15,400		
Dist. 45, Pleasant Prairie.....	16	36,740	3,131	36	300	185	33,068	---	183,560	17,850	8,290	14,250		
Dist. 48, Coal Springs.....	10	10,280	2,253	---	845	583	6,243	266	68,660	7,205	3,150	11,920		
Dist. 50, Fertile Prairie.....	29	21,070	7,175	100	608	2,065	10							

NUMBER OF FARMS, FARM ACREAGE, AND SPECIFIED FARM VALUES, BY COUNTIES AND MINOR CIVIL DIVISIONS: 1930—Continued

COUNTY AND MINOR CIVIL DIVISION	Number of farms April 1, 1930	ALL LAND IN FARMS, APRIL 1, 1930, CLASSIFIED ACCORDING TO USE IN 1929									SPECIFIED FARM VALUES, APRIL 1, 1930				
		All land in farms (acres)	Crop land				Pasture land			Wood-land not used for pasture (acres)	All other land in farms (acres)	Farm land and buildings (dollars)	All farm buildings (dollars)	Farmers' dwellings (dollars)	Farm implements and machinery (dollars)
			Crops harvested (acres)	Crop failure (acres)	Idle or fallow (acres)	Plow-able (acres)	Wood-land (acres)	All other (acres)							
<b>Fergus County</b>	<b>2, 073</b>	<b>1, 672, 897</b>	<b>984, 987</b>	<b>25, 798</b>	<b>198, 718</b>	<b>143, 172</b>	<b>103, 166</b>	<b>755, 173</b>	<b>9, 646</b>	<b>52, 999</b>	<b>27, 066, 212</b>	<b>3, 365, 511</b>	<b>1, 616, 840</b>	<b>2, 748, 491</b>	
Dist. 1, Lewistown	124	84, 708	17, 367	546	6, 708	4, 140	10, 564	42, 128	1, 752	1, 503	1, 972, 190	340, 950	163, 100	134, 422	
Dist. 2, Brooks	11	5, 957	1, 282	190	209	310	3, 437	622		66	114, 249	13, 700	6, 225	10, 485	
Dist. 3, Grass Range	21	26, 207	2, 810	744	2, 612	7, 372	765	12, 282	120	102	157, 334	25, 675	12, 375	27, 460	
Dist. 4, Garnett	42	28, 951	11, 250	435	4, 880	4, 933	1, 660	12, 107		3, 216	602, 514	90, 000	39, 800	65, 848	
Dist. 5, Moore	10	5, 799	1, 473	567	1, 967	1, 291	30	7, 688		172	154, 490	23, 100	10, 950	10, 185	
Dist. 6, Moore	18	16, 638	4, 869	47	1, 580	868	320	6, 278	320	413	418, 776	80, 950	44, 550	38, 850	
Dist. 7, Denton	20	13, 144	3, 228	8	1, 852	420		1, 593		503	319, 543	34, 750	18, 350	29, 390	
Dist. 8, Rosfork	13	7, 563	2, 583	8	1, 548	164	170	577	243	107	257, 100	21, 500	8, 400	14, 415	
Dist. 9, Hanover	8	5, 266	1, 878	490	1, 965	1, 418	2, 583	4, 942		306	147, 900	35, 800	18, 350	13, 400	
Dist. 10, Danvers	19	16, 975	4, 736	106	1, 555	1, 371	1, 070	12, 392		265	387, 325	47, 850	23, 675	50, 435	
Dist. 11, Danvers	20	22, 637	4, 935	150	1, 555	1, 371	1, 070	12, 392		684	407, 545	38, 900	17, 550	40, 400	
Dist. 12, Winifred	13	9, 515	1, 242	120	1, 564	855	2, 435	2, 965	740	994	60, 050	9, 250	5, 675	7, 625	
Dist. 13, Roy	7	6, 549	1, 305	314	730	2, 429		1, 490		281	61, 090	6, 600	2, 750	8, 200	
Dist. 14, Lewistown	14	11, 897	2, 904	100	587	1, 749	1, 074	4, 593	480	410	219, 480	21, 850	10, 700	19, 425	
Dist. 15, Natal	11	7, 641	1, 523	90	255	720	2, 597	2, 597	270	49	117, 000	10, 300	8, 250	6, 400	
Dist. 16, Forest Grove	24	20, 655	2, 677	747	637	270	1, 773	14, 403		128	159, 525	28, 175	17, 100	11, 785	
Dist. 17, Moore	11	19, 529	3, 434		950	240	3, 101	11, 670		124	239, 830	50, 800	19, 400	23, 950	
Dist. 18, Winifred	18	14, 980	2, 650	115	1, 550	2, 030		8, 630		25	133, 340	16, 000	6, 000	24, 150	
Dist. 19, Gilt Edge	18	12, 151	1, 108	678	397	2, 102	754	7, 025		87	129, 880	19, 625	9, 675	8, 140	
Dist. 20, Winifred	16	8, 510	1, 620	140	605	165		5, 915		65	79, 740	9, 450	4, 100	13, 550	
Dist. 21, Plum Creek	15	20, 280	2, 495		1, 817	360	5, 405	9, 489	500	214	214, 490	19, 500	4, 050	17, 077	
Dist. 22, Winifred	22	22, 680	4, 737	560	2, 738	2, 245		11, 641	8	102	221, 480	23, 850	12, 550	38, 030	
Dist. 23, Denton	14	8, 519	4, 411		2, 144	397		1, 075		1, 042	324, 797	27, 500	11, 150	27, 900	
Dist. 24, Glengarry	21	20, 271	8, 755	190	3, 337	1, 022	65	5, 851		1, 491	585, 900	73, 650	38, 150	35, 870	
Dist. 25, Coffee Creek	14	12, 296	4, 061	10	3, 197	215		3, 937	1	765	349, 000	45, 100	20, 500	36, 465	
Dist. 26, Moore	17	10, 799	5, 986	25	2, 533	610	80	1, 130		398	441, 200	50, 265	24, 600	40, 365	
Dist. 27, Moore	9	3, 673	445	2	105	165	1, 317	1, 271	438	97	42, 865	4, 550	9, 025	8, 380	
Dist. 28, Battick	23	22, 795	1, 730	122	1, 375	632	900	17, 696	80	150	131, 320	17, 600	4, 775	9, 213	
Dist. 29, Lewistown	15	9, 943	1, 629	85	2, 333	855		1, 317	77	742	341, 600	48, 700	28, 550	27, 680	
Dist. 30, Battick	14	10, 643	1, 029	243	591	65	163	8, 169	25	356	73, 230	9, 325	3, 420	4, 350	
Dist. 31, Brooks	4	2, 420	736	125	438	296		3, 455		180	46, 400	1, 425	6, 100	4, 100	
Dist. 32, Plum Creek	9	6, 220	1, 445	237	436	540		1, 479		107	61, 300	2, 680	1, 325	3, 495	
Dist. 33, Moore	38	30, 435	13, 133	2, 187	5, 776	6, 882		1, 479		990	899, 245	100, 605	49, 875	93, 655	
Dist. 34, Straw	13	14, 643	4, 517	719	2, 807	1, 335	269	4, 824		484	425, 375	32, 200	15, 550	34, 500	
Dist. 35, Piper	17	11, 619	2, 049	260	820	695	911	6, 789	100	95	138, 000	14, 200	7, 725	8, 280	
Dist. 36, Lewistown	11	4, 740	866	104	296	959	820	1, 427	230	38	64, 540	13, 800	9, 950	6, 600	
Dist. 37, Grass Range	13	11, 017	1, 635	125	1, 645	735	676	5, 727	40	119	107, 810	13, 490	7, 580	6, 575	
Dist. 38, Roy	6	4, 981	1, 090	21	295	878		3, 027		41	19, 664	1, 850	900	4, 200	
Dist. 39, Winifred	14	8, 802	1, 954	45	768	530	650	4, 597		348	54, 000	8, 100	3, 715	10, 050	
Dist. 40, Hilger	22	20, 195	5, 129	405	2, 515	1, 390	345	9, 898		513	365, 800	45, 365	19, 185	23, 280	
Dist. 41, Piper	12	9, 346	2, 241	100	440	300	792	5, 257	118	98	74, 270	9, 375	3, 800	10, 020	
Dist. 42, Lewistown	9	7, 417	1, 426	86	292	2, 070		3, 303	185	45	121, 941	24, 150	12, 200	8, 895	
Dist. 43, Tyler	10	5, 200	383	208	110	225		3, 790		284	55, 340	2, 950	1, 400	5, 175	
Dist. 44, Hilger	17	14, 433	3, 204	456	1, 636	810	160	7, 850		317	291, 805	22, 100	7, 050	12, 770	
Dist. 45, Straw	11	6, 323	1, 748	95	1, 261	1, 363		1, 683		173	169, 395	20, 500	10, 550	14, 350	
Dist. 46, Heath	7	5, 080	1, 059	19	40	319	1, 690	1, 823	20	128	34, 060	4, 700	1, 900	5, 400	
Dist. 47, Lewistown	8	6, 448	1, 342		90	3, 296		1, 622		98	62, 370	9, 800	4, 150	6, 100	
Dist. 48, Rosfork	11	7, 020	3, 464	335	2, 465	35		62		656	174, 500	19, 600	12, 850	20, 725	
Dist. 49, Lewistown	8	5, 083	1, 611		265	165	1, 020	1, 997	25	25	90, 010	21, 550	13, 200	8, 400	
Dist. 50, Forest Grove	4	7, 280	670	30	100	1, 855		4, 671	40	14	53, 847	6, 600	4, 725	6, 800	
Dist. 51, Roy	8	5, 221	984	60	649	1, 285	100	2, 105		38	24, 110	3, 160	1, 400	4, 367	
Dist. 52, Roy	51	25, 516	4, 868	937	3, 374	2, 655	20	12, 719		943	255, 800	29, 020	15, 990	26, 515	
Dist. 53, Rosfork	7	7, 430	2, 400		1, 245	1, 560		1, 860		2, 125	195, 200	56, 400	29, 900	12, 025	
Dist. 54, Kohn	13	11, 507	4, 220		2, 234	301	721	3, 864		167	255, 629	23, 700	10, 800	68, 020	
Dist. 55, Grass Range	16	13, 635	2, 569	180	1, 112	1, 473	140	7, 389	7	765	231, 000	23, 500	10, 100	13, 175	
Dist. 56, Denton	58	59, 863	23, 211	60	15, 132	1, 234		18, 624		1, 282	1, 753, 820	164, 130	73, 425	182, 514	
Dist. 57, Denton	31	24, 119	7, 119		4, 344	1, 029	10	11, 075	305	246	438, 216	51, 380	23, 475	65, 207	
Dist. 58, Pine Grove	8	11, 220	740	262	350	19	4, 401	5, 116	45	350	49, 730	6, 100	2, 150	8, 650	
Dist. 59, Danvers	15	8, 593	2, 921	95	515	29	190	4, 293		192	178, 595	19, 150	8, 750	1, 875	
Dist. 60, Pine Grove	6	4, 830	745	40		230	3, 742	45		20	21, 190	2, 500	1, 150	1, 375	
Dist. 61, Grass Range	16	11, 796	1, 644	110	1, 579	1, 767		5, 002		1, 314	130, 280	32, 000	15, 800	22, 700	
Dist. 62, Lewistown	9	5, 696	972		1, 00	1, 959		2, 635		40	36, 920	4, 550	1, 750	1, 650	
Dist. 63, Coffee Creek	29	19, 526	8, 470	232	5, 147	90	7	9, 866		802	611, 194	68, 740	43, 550	75, 184	
Dist. 64, Gilt Edge	8	17, 556	2, 147	45	4, 170	1, 122		2, 696		43	159, 020	17, 150	9, 230	11, 315	
Dist. 65, Winifred	17	12, 456	3, 328	126	2, 667	913		2, 696		76	155, 630	19, 150	7, 750	16, 025	
Dist. 66, Little Crooked	20	12, 456	3, 328	126	3, 85	822	101	9, 203	400	407	41, 780	4, 630	1, 740	4, 220	
Dist. 67, Forest Grove	4	7, 780	648	260	185	230	850	5, 089	645	16	44, 700	6, 800	2, 350	2, 840	
Dist. 68, Christina	20	22, 554	6, 225	361	2, 834	1, 167		11, 391		585	341, 080	54, 100	28, 225	23, 050	
Dist. 69, Hanover	4														



AGRICULTURE—MONTANA

357

NUMBER OF FARMS, FARM ACREAGE, AND SPECIFIED FARM VALUES, BY COUNTIES AND MINOR CIVIL DIVISIONS: 1930—Continued

COUNTY AND MINOR CIVIL DIVISION	Number of farms April 1, 1930	ALL LAND IN FARMS, APRIL 1, 1930, CLASSIFIED ACCORDING TO USE IN 1929							SPECIFIED FARM VALUES, APRIL 1, 1930					
		All land in farms (acres)	Crop land			Pasture land			Wood-land not used for pasture (acres)	All other land in farms (acres)	Farm land and buildings (dollars)	All farm buildings (dollars)	Farmers' dwellings (dollars)	Farm implements and machinery (dollars)
			Crops harvested (acres)	Crop failure (acres)	Idle or fallow (acres)	Plow-able (acres)	Wood-land (acres)	All other (acres)						
<b>Fergus County—Continued.</b>														
Dist. 151, Acushnet.....	11	9,758	3,487	45	2,202	125	60	3,675	164	227,495	16,200	8,800	25,750	
Dist. 156, Suffolk.....	14	11,761	3,132	170	1,717	760	1,964	3,867	141	174,300	20,700	8,700	19,700	
Dist. 160, Winifred.....	25	16,892	4,253	555	2,307	2,301	1,225	6,136	115	175,720	15,320	9,000	26,630	
Dist. 161, Suffolk.....	6	5,375	1,889	100	965	315	41	2,013	52	76,900	11,900	5,640	8,580	
Dist. 162, Roy.....	6	4,436	288	161	135	110	220	3,394	148	14,160	2,700	925	3,988	
Dist. 163, Hilger.....	10	4,638	1,095	55	663	145	—	2,596	84	68,160	8,010	4,325	7,075	
Dist. 165, Roy.....	16	7,068	1,894	50	1,252	860	—	2,932	90	68,400	8,900	4,300	14,485	
Dist. 170, Bear Springs.....	5	8,476	1,860	—	1,340	240	—	4,200	836	114,002	10,200	6,000	13,500	
Dist. 171, Danvers.....	10	5,497	1,612	110	834	240	585	1,577	539	96,055	7,350	3,790	14,085	
Dist. 172, Roy.....	11	8,638	1,174	186	517	4,034	—	2,655	72	61,095	8,425	5,640	5,275	
Dist. 177, Winifred.....	11	8,881	1,980	135	964	645	3,730	1,353	54	105,205	10,000	5,155	12,850	
Dist. 180, Tyler.....	6	3,060	339	195	455	135	50	1,781	15	31,000	4,500	2,900	3,050	
Dist. 184, Oilt Edge.....	17	21,660	1,711	184	681	2,619	2,290	14,066	107	217,708	14,900	7,250	10,670	
Dist. 185, Becket.....	15	14,237	1,842	70	1,620	2,629	1,280	5,472	109	231,052	27,550	15,300	6,950	
Dist. 187, Brooks.....	8	4,557	999	10	633	300	330	1,996	40	111,695	33,150	15,800	18,050	
Dist. 193, Suffolk.....	7	12,020	1,064	90	975	350	—	8,872	75	118,116	15,000	7,000	18,900	
Dist. 194, Grass Range.....	4	4,098	1,010	170	395	137	496	1,858	53	39,910	2,400	1,000	4,550	
Dist. 196, Rossvork.....	17	6,680	2,440	30	1,675	7	150	690	146	1,902	23,940	5,775	8,560	
Dist. 199, Winifred.....	17	28,590	3,224	172	1,161	835	1,505	19,479	—	1,908	173,370	16,800	6,400	
Dist. 201, Novary.....	10	19,636	2,180	400	1,095	5,141	1,185	9,384	51	542	295,960	15,350	11,900	
Dist. 202, Denton.....	28	20,266	4,711	40	6,348	818	131	2,485	70	542	789,875	79,980	39,200	
Dist. 203, Grass Range.....	18	9,768	2,332	230	1,541	1,025	1,280	1,989	—	1,321	147,145	31,300	16,325	
Dist. 203, Roy.....	11	17,163	1,377	245	470	743	—	14,208	120	134,405	16,200	8,250	10,735	
Dist. 205, Brooks.....	9	4,714	1,256	217	1,027	70	683	1,315	146	108,230	10,400	3,700	8,375	
Dist. 206, Brooks.....	29	19,607	2,003	393	1,162	2,055	350	12,839	20	785	80,340	9,675	9,225	
Dist. 208, Hilger.....	12	6,893	1,370	12	770	152	166	4,083	340	99,020	12,175	6,575	5,950	
Dist. 209, Danvers.....	13	6,441	2,132	20	1,149	240	—	2,657	91	152	172,000	20,045	8,550	
Joint dist. 27, Grass Range.....	23	20,576	3,236	245	2,370	2,850	1,730	8,982	1,163	391,300	48,475	21,700	29,500	
Joint dist. 70, Buffalo.....	7	3,940	1,605	200	683	1,033	—	245	—	82,200	6,950	4,650	10,120	
Joint dist. 90, Valentine.....	15	11,915	1,697	159	1,507	5,050	—	3,377	125	89,600	8,600	3,325	19,325	
Joint dist. 108, Coffee Creek.....	7	5,180	2,070	—	1,425	140	—	851	694	179,470	21,600	10,050	20,300	
Joint dist. 120, Kolin.....	6	4,005	1,848	90	963	97	—	660	347	119,620	14,625	4,725	8,190	
Joint dist. 130, Auburn.....	5	2,930	430	177	348	280	—	1,050	45	16,000	3,250	2,200	3,100	
Joint dist. 134, Teigen.....	6	6,084	885	60	595	240	15	4,024	265	68,840	7,650	2,350	5,050	
Joint dist. 1'9, Dovetail.....	10	8,420	752	87	430	1,455	2,203	3,415	78	48,410	7,850	3,500	5,115	
Joint dist. 200, Coffee Creek.....	6	5,780	2,715	120	1,434	1,096	—	378	37	139,040	24,800	11,600	20,675	
Joint dist. 204, Little Crooked.....	7	3,477	540	75	155	200	60	2,400	47	67,350	7,650	4,175	5,325	
All other minor civil divs. (3).....	5	2,480	446	—	136	205	40	1,489	164	34,756	3,200	1,450	1,240	
<b>Flathead County.....</b>	<b>1,349</b>	<b>282,258</b>	<b>75,363</b>	<b>4,568</b>	<b>14,703</b>	<b>9,679</b>	<b>101,234</b>	<b>31,673</b>	<b>16,448</b>	<b>8,591</b>	<b>10,810,041</b>	<b>2,656,500</b>	<b>1,507,275</b>	<b>790,839</b>
Belton township.....	70	9,084	624	179	132	418	2,018	440	5,154	119	187,567	54,545	35,345	10,250
Columbia township.....	104	14,940	3,671	132	329	850	9,068	43	802	105	329,940	156,450	93,940	29,479
Flathead township.....	130	21,863	9,396	405	3,010	2,033	5,024	616	452	927	1,530,840	378,140	192,185	128,881
Joeko township.....	379	64,561	25,708	1,145	3,886	2,430	29,064	2,573	3,044	2,711	3,610,350	874,745	487,425	285,560
Kalspell township.....	532	140,992	33,883	2,587	7,139	3,780	57,399	27,942	4,384	4,384	4,251,921	1,034,580	601,805	294,169
Whitefish township.....	132	10,818	2,081	114	207	168	4,751	64	3,038	395	499,525	157,040	86,975	44,600
<b>Gallatin County.....</b>	<b>1,336</b>	<b>722,667</b>	<b>172,208</b>	<b>6,956</b>	<b>85,246</b>	<b>45,373</b>	<b>51,968</b>	<b>319,013</b>	<b>4,335</b>	<b>87,659</b>	<b>22,685,140</b>	<b>3,767,450</b>	<b>2,058,285</b>	<b>1,658,774</b>
Prec. 1.....	5	141	35	26	4	26	32	18	—	—	35,500	15,200	7,350	4,175
Prec. 3.....	7	2,148	603	86	80	80	325	800	11	—	60,640	8,600	3,600	3,275
Prec. 8.....	5	10,454	1,833	551	2,783	50	9,334	40	1,345	390,380	67,600	11,750	19,925	
Prec. 9, Montfort.....	67	13,160	7,343	98	1,420	1,059	907	1,799	22	512	1,152,650	231,800	133,875	90,525
Prec. 10, Middle Creek.....	62	16,171	8,261	20	1,288	1,975	1,915	2,021	85	586	1,256,510	186,600	102,900	122,060
Prec. 11, Sedan.....	38	25,374	3,050	88	1,486	3,255	1,252	15,509	778	371,030	50,225	24,150	26,455	
Prec. 12, Gallatin Gateway.....	80	135,951	14,694	281	4,728	3,480	23,683	85,865	1,265	6,005	2,264,984	330,650	168,175	170,273
Prec. 13, Chestnut.....	22	8,627	1,964	16	415	40	2,081	2,422	1,055	34	234,800	29,050	10,650	8,560
Prec. 14, Basin.....	13	3,100	622	—	178	165	70	1,892	50	123	133,400	32,200	10,150	7,325
Prec. 15, Bridger.....	46	18,017	3,792	42	747	190	6,305	6,422	426	153	425,670	56,500	34,080	25,125
Prec. 16, Yellowstone.....	8	2,348	650	40	400	65	1,113	80	80	69,000	19,580	11,850	5,500	
Prec. 17, Belgrade.....	111	34,970	14,192	584	5,869	2,817	993	8,431	33	2,051	1,827,405	308,130	153,410	112,180
Prec. 18, Central Park.....	46	21,237	5,119	211	468	1,271	1,814	11,742	612	670,940	137,800	68,450	36,400	
Prec. 19, Hilldale.....	35	17,640	5,371	300	3,886	7	1,062	6,140	80	784	403,090	82,700	38,600	25,875
Prec. 20, Nelson.....	67	17,587	6,842	129	2,767	786	605	5,267	102	1,189	1,058,186	198,095	119,025	71,043
Prec. 21, Mauldow.....	28	48,464	2,558	195	2,387	2,485	510	40,190	139	377,769	41,600	18,025	24,300	
Prec. 22, Gordon.....	54	11,369	3,528	78	1,084	633	2,076	3,608	61	303	549,775	144,790	74,100	40,020
Prec. 23, Menard.....	51	48,365	10,522	240	9,101	2,758	732	22,924	100	1,988	1,001,220	137,750	69,720	71,720
Prec. 24, Reese Creek.....	29	11,648	3,780	15	2,700	163	260	4,191	10	629	453,910	66,000	33,660	22,715
Prec. 25, Springhill.....	36	14,651	5,488	100	3,350	162	1,522	3,348	160	651	754,595	140,000	74,100	53,710
Prec. 26, Manhattan.....	118	37,630	14,990	1,057	7,182	3,988	773	5,515	431	4,184	1,839,610	292,900	182,000	130,025
Prec. 27, West Gallatin.....	67	20,319	9,000	50	3,638	1,433	1,522	3,225	13	1,438	1,284,445	184,450	110,550	105,775
Prec. 28, Holland.....	73	42,434	16,856	349	11,646	1,908	1,25	4,154	431	8,065	1,602,214	230,650	126,610	137,750
Prec. 29, Logan.....	22	12,812	1,520	153	961	625	693	7,624	—	1,216	194,390	37,200	12,175	17,725
Prec. 30, Madison.....	29	22,596	4,571	355	2,963	692	25	13,384	129	296	495,660	62,950	35,040	45,010
Prec. 31, Willow Creek.....	66	43,740	10,182	1,026	6,047	2,450	1,293	22,017	170	555	772,211	145,160	90,550	65,035
Prec. 32, Three Forks.....	14													

NUMBER OF FARMS, FARM ACREAGE, AND SPECIFIED FARM VALUES, BY COUNTIES AND MINOR CIVIL DIVISIONS: 1930—Continued

COUNTY AND MINOR CIVIL DIVISION	Number of farms April 1, 1930	ALL LAND IN FARMS, APRIL 1, 1930, CLASSIFIED ACCORDING TO USE IN 1929								SPECIFIED FARM VALUES, APRIL 1, 1930				
		All land in farms (acres)	Crop land			Pasture land			Wood-land not used for pasture (acres)	All other land in farms (acres)	Farm land and buildings (dollars)	All farm buildings (dollars)	Farmers' dwellings (dollars)	Farm implements and machinery (dollars)
			Crops harvested (acres)	Crop failure (acres)	Idle or fallow (acres)	Plow-able (acres)	Wood-land (acres)	All other (acres)						
<b>Garfield County—Continued</b>														
Dist. 11, Edwards.....	18	45,613	1,493	854	396	13,200	.....	.....	29,515	155	193,000	23,400	9,300	11,200
Dist. 12, Swanser.....	29	19,293	3,878	40	1,292	4,195	.....	9,558	330	203,915	22,000	12,825	36,800	
Dist. 13, Big Dry.....	16	54,108	840	632	120	18,120	.....	34,296	160	185,440	14,000	5,650	15,650	
Dist. 14, Mitchell.....	17	13,087	996	390	227	2,543	.....	7,995	936	71,880	4,025	2,800	6,010	
Dist. 15, Van Norman.....	8	9,121	93	262	.....	1,595	.....	6,680	581	47,500	3,350	2,800	4,800	
Dist. 16, Purewater.....	18	34,911	4,293	635	315	2,645	.....	25,767	1,286	281,135	26,850	16,500	25,900	
Dist. 17, Gilbert Creek.....	20	6,502	1,440	202	81	895	646	3,303	235	125,520	16,725	8,075	17,595	
Dist. 18, Timber Creek.....	14	17,745	2,428	991	145	1,262	.....	12,559	450	123,600	16,120	9,400	27,985	
Dist. 19, Blackfoot.....	40	45,323	3,422	74	622	3,945	1,136	32,802	90	334,020	30,650	14,325	39,745	
Dist. 20, Adam.....	9	4,759	427	165	.....	918	20	2,997	.....	30,550	2,910	1,335	2,020	
Dist. 21, Pettit.....	7	33,980	184	140	.....	1,065	.....	31,915	.....	190,940	16,600	11,900	18,950	
Dist. 22, Mosby.....	9	4,438	340	35	.....	1,025	462	2,540	.....	22,850	2,425	925	4,125	
Dist. 23, Vance.....	28	26,752	2,747	593	40	3,331	.....	18,646	1,195	148,930	27,750	14,200	20,575	
Dist. 24, Milroy.....	21	14,825	676	48	135	2,622	.....	10,360	984	54,000	9,675	4,475	4,045	
Dist. 25, Mecabs.....	23	8,885	995	93	246	1,246	.....	5,474	214	37,200	4,810	2,675	4,710	
Dist. 27, Cohagen.....	71	97,599	9,221	3,134	1,349	12,284	.....	6,405	3	568,103	71,730	37,480	70,227	
Dist. 28, Billing.....	19	9,780	840	925	100	980	.....	4,824	.....	41,500	3,800	3,800	11,500	
Dist. 29, Dilo.....	10	8,910	964	.....	449	1,696	.....	4,358	10	30,650	3,095	2,025	4,580	
Dist. 30, Benzine.....	13	11,988	845	127	445	963	470	8,358	.....	58,650	3,900	1,925	4,550	
Dist. 31, Phon.....	53	56,190	3,738	2,016	779	3,090	.....	45,445	1,132	209,600	24,130	13,785	35,270	
Dist. 32, Her.....	18	11,838	1,883	82	1,063	2,025	.....	6,318	445	112,900	11,050	6,800	20,500	
Dist. 33, Watson Flats.....	23	16,968	3,718	930	1,178	2,460	.....	8,594	60	154,010	24,930	14,105	26,350	
Dist. 34, Bartwell.....	17	16,019	4,161	708	630	10,159	.....	200	10	159,600	26,500	6,730	28,850	
Dist. 35, Haxby.....	26	21,695	1,861	1,146	576	3,125	180	15,338	469	120,940	22,000	9,300	24,900	
Dist. 36, Shook.....	28	25,272	3,009	643	567	2,428	1,474	15,411	680	187,265	13,250	5,525	16,775	
Dist. 37, Broadview.....	11	9,280	855	677	130	1,185	.....	5,061	772	37,700	4,625	2,700	5,180	
Dist. 38, Knapville.....	10	11,980	365	405	280	1,580	.....	9,019	361	64,780	8,610	4,000	7,525	
Dist. 39, Snowbelt.....	10	21,392	529	85	157	8,485	120	11,988	538	69,420	6,800	2,900	6,990	
Dist. 41, Sheldon.....	15	10,890	1,529	542	423	7,423	.....	700	273	74,280	6,420	3,050	18,470	
Dist. 42, Sand Springs.....	13	12,555	1,796	265	365	1,519	.....	8,507	103	71,440	9,100	4,300	11,950	
Dist. 43, Goll Heights.....	10	66,260	2,013	300	220	6,205	.....	56,800	720	329,600	15,200	4,600	16,000	
Dist. 44, Hill.....	10	10,380	791	127	78	884	320	7,283	897	42,980	3,250	1,450	3,160	
Dist. 45, Hillside.....	26	29,918	9,120	1,550	1,860	4,680	.....	11,437	1,261	190,205	29,900	17,350	38,190	
Dist. 48, Tindall.....	9	14,667	1,739	124	475	2,528	.....	9,749	62	92,200	11,000	4,850	13,680	
Dist. 49, Anad.....	12	6,820	1,257	245	225	5,097	.....	.....	16	51,000	7,900	5,350	8,025	
Dist. 50, Lone Tree.....	38	39,682	4,885	682	1,853	7,372	.....	24,083	807	259,000	38,800	18,705	64,200	
Dist. 51, Snow Creek.....	34	38,686	2,854	482	1,226	6,425	465	26,764	140	199,533	24,450	11,850	44,550	
Dist. 52, Musselshell.....	9	4,107	461	53	.....	638	280	2,595	80	49,200	3,300	1,250	4,150	
Dist. 53, Alice.....	14	15,520	1,060	150	82	3,065	.....	11,075	108	45,630	7,655	3,445	9,615	
Dist. 54, Listmas.....	20	16,532	1,545	676	557	890	1,084	11,216	564	187,450	26,750	8,900	24,450	
Dist. 55, Cat Creek.....	21	15,836	868	772	141	904	.....	12,710	501	89,550	14,100	4,475	13,850	
All other minor civil divs. (2)	5	8,729	282	66	180	1,960	.....	6,212	46	30,815	3,075	1,350	1,800	
<b>Glacier County</b>														
Dist. 1, Blackfoot.....	29	40,678	2,976	160	166	479	207	35,824	47	879	237,750	52,600	25,450	13,545
Dist. 3, Marius.....	9	9,080	1,780	30	2,249	1,965	.....	2,380	670	85,500	15,700	7,350	21,900	
Dist. 9, Browning.....	218	506,226	26,604	1,724	3,549	20,005	2,916	447,804	50	4,174	2,238,567	250,235	143,620	129,890
Dist. 15, Cut Bank.....	70	449,860	13,718	1,505	6,039	22,462	800	402,561	2,785	1,841,465	117,250	52,460	130,998	
Dist. 25, Meadowbrook.....	13	10,450	3,435	.....	2,155	3,330	.....	2,600	630	100,200	19,300	8,500	31,895	
Dist. 48, Red River.....	10	10,940	2,255	.....	1,755	3,215	.....	6,800	885	132,800	18,300	8,850	24,650	
Dist. 50, Glacier Park.....	42	48,586	2,746	92	417	2,580	245	41,601	80	335,920	117,075	27,295	32,732	
Dist. 53, Hay Lake.....	20	19,539	4,727	.....	2,800	4,727	.....	7,175	1,332	195,960	27,440	13,010	39,115	
Dist. 58, Winkler.....	13	9,123	2,322	.....	2,047	3,555	.....	570	629	92,700	15,250	8,650	22,425	
Dist. 67, Lezing.....	17	11,961	2,679	.....	3,961	2,430	.....	670	2,231	132,900	13,850	7,650	28,925	
Joint district 55.....	9	8,806	2,700	.....	1,413	1,739	.....	1,880	1,015	91,700	10,600	5,300	28,900	
All other minor civil divs. (2)	5	5,840	859	.....	550	2,320	.....	1,900	220	69,600	8,250	3,050	8,900	
<b>Golden Valley County</b>														
Dist. 5, Pine View.....	12	7,842	1,595	326	1,313	480	940	2,729	137	75,950	10,500	5,800	9,900	
Dist. 6, Ryegate.....	22	18,327	4,029	647	840	5,010	30	7,398	403	112,595	36,100	18,650	9,815	
Dist. 13, East Bench.....	8	6,645	1,824	479	155	2,302	46	1,761	84	51,625	9,850	5,550	4,260	
Dist. 20, Belmont.....	31	21,847	5,446	1,771	2,729	1,410	350	9,853	288	233,725	54,150	26,900	15,800	
Dist. 21, Clara.....	19	29,899	823	1,163	634	1,200	1,120	25,066	274	82,680	20,050	10,925	10,140	
Dist. 25, Emery.....	6	7,032	173	323	113	.....	.....	6,337	82	19,040	3,900	875	980	
Dist. 26 Y, Cushman.....	14	15,355	1,445	490	1,055	4,295	70	10,692	198	172,520	25,300	12,550	12,800	
Dist. 29, Swimming Woman.....	8	9,490	692	240	265	1,070	.....	5,953	20	60,820	12,750	4,700	4,650	
Dist. 32, Irene.....	8	4,820	643	75	80	.....	185	3,487	350	26,700	4,725	1,675	3,100	
Dist. 35, Lory.....	8	7,810	1,720	475	980	200	.....	4,334	101	44,600	6,575	3,285	9,425	
Dist. 38, Lory.....	10	10,109	1,542	925	1,823	109	.....	5,545	165	83,015	13,600	4,600	6,525	
Dist. 40, Gugler.....	6	11,425	1,731	1,327	580	385	.....	7,384	18	63,990	9,625	6,050	3,660	
Dist. 41 M, Lavina.....	18	28,108	1,629	306	73	698	491	25,455	50	167,900	45,650	29,225	10,980	
Dist. 45B, O'Brien.....	11	7,693	1,242	243	768	430	11	4,490	603	59,541	10,230	5,825	7,061	
Dist. 45M, Spring Valley.....	7	5,280	432	437	593	1,165	.....	2,622	16	15,980	2,825	1,266	1,266	
Dist. 46 M, Twin Buttes.....	5	7,590	78	445	80	590	.....	6,332	145	23,040	6,900	2,050	2,000	
Dist. 48, Wernass Pocket.....	6	5,951	228	311	263	1,100	.....	3,110	139	26,880	3,550	1,075	1,870	
Dist. 49, Kuehn.....	5	9,462	981	440	400	1,408	.....	6,254	29	44,789	3,600	1,700	5,800	
Dist. 51, Utopia.....	16	13,270	2,650	480	1,668	555	80	7,772	165	118,120	30,300	17,600	8,575	
Dist. 52, Pine Island.....	16	13,478	3,443	395	1,711	720	100	6,772	36	112,475	21,750	11,500	18,910	
Dist. 53 M, Twin Buttes.....	5	6,496	1,220	575	680	55	.....	3,705	245	32,440	4,825	2,800	5,100	
Dist. 54, Franklin.....	4	11,390	1,141	260	40	4,08								

# AGRICULTURE—MONTANA

359

NUMBER OF FARMS, FARM ACREAGE, AND SPECIFIED FARM VALUES, BY COUNTIES AND MINOR CIVIL DIVISIONS: 1930—Continued

COUNTY AND MINOR CIVIL DIVISION	Number of farms April 1, 1930	ALL LAND IN FARMS, APRIL 1, 1930, CLASSIFIED ACCORDING TO USE IN 1929								SPECIFIED FARM VALUES, APRIL 1, 1930				
		All land in farms (acres)	Crop land			Pasture land			Wood-land not used for pasture (acres)	All other land in farms (acres)	Farm land and buildings (dollars)	All farm buildings (dollars)	Farmers' dwellings (dollars)	Farm implements and machinery (dollars)
			Crops harvested (acres)	Crop failure (acres)	Idle or fallow (acres)	Plow-able (acres)	Wood-land (acres)	All other (acres)						
<b>Golden Valley County—Continued.</b>														
Joint dist. 17.....	3	6,320	95	30	5	20	650	5,500	20	17,260	2,900	2,640	1,025	
Joint dist. 27, Seventy-nine.....	21	19,034	5,352	836	3,128	441	14,685	8,546	731	179,670	22,200	12,375	23,625	
Joint dist. 44, Hillsdale.....	10	19,725	444	781	390	3,197	14,685	228	228	56,310	8,435	3,175	7,792	
Joint dist. 40S, Cherry Creek.....	10	18,072	975	835	715	565	1,445	13,508	26	55,456	10,700	5,750	7,515	
Joint dist. 53S, Tacy.....	4	4,004	206	17	12	363	3,400	3,400	7	14,500	1,900	1,375	450	
Joint dist. 64.....	3	5,113	251	320	300	1,100	3,135	3,135	7	27,765	4,200	1,900	1,875	
Joint dist. 82, Mountain View.....	10	13,064	1,501	700	360	1,315	1,850	7,273	65	45,770	9,450	5,650	4,750	
Joint dist. 85, Rocky Ridge.....	4	8,740	1,565	375	890	-----	-----	5,855	55	37,650	8,300	3,100	4,700	
Joint dist. 89, Timber Butte.....	4	8,802	120	290	75	-----	-----	8,287	30	38,150	3,150	500	850	
All other minor civil divs. (7).....	6	35,001	1,528	69	65	1,603	-----	30,163	1,543	157,320	23,550	7,285	12,410	
<b>Granite County</b>														
.....	247	251,238	30,102	2,192	5,098	21,507	31,742	155,095	746	4,756	2,514,529	611,935	304,325	263,561
.....	12	9,349	1,605	275	145	769	1,430	4,865	290	166,516	28,200	15,600	16,700	
.....	40	43,821	3,924	139	685	8,066	4,713	24,254	1,820	526,440	89,335	47,655	30,808	
.....	11	1,580	358	-----	194	184	260	614	70	91,300	12,000	5,556	4,200	
.....	28	20,736	3,321	40	100	1,497	2,070	19,507	201	266,360	67,200	31,990	27,600	
.....	25	17,241	2,720	89	630	950	1,510	11,005	198	398,000	69,100	31,350	28,705	
.....	20	25,145	3,908	80	808	249	715	19,200	225	511,480	77,610	36,550	32,615	
.....	46	62,106	8,683	664	1,345	3,819	8,751	37,719	200	926,181	151,890	75,260	77,600	
.....	27	25,372	1,447	538	375	293	4,705	17,748	50	222,626	51,600	27,255	18,990	
.....	20	19,073	1,317	307	576	310	6,814	9,542	60	198,172	36,150	18,850	11,250	
.....	18	20,775	2,819	60	240	5,390	774	10,741	18	294,460	28,150	14,165	15,635	
<b>Hill County</b>														
.....	1,423	1,289,588	384,309	32,240	150,087	247,563	1,383	316,367	180	57,487	12,170,897	1,710,349	685,888	2,892,279
.....	54	33,913	9,247	727	4,180	9,206	-----	5,642	4,941	283,710	49,550	28,425	86,765	
.....	25	26,023	9,357	289	3,598	10,969	-----	1,142	638	261,956	45,320	18,690	63,851	
.....	6	7,170	2,680	110	740	2,188	-----	1,160	294	54,500	7,250	1,350	10,025	
.....	19	14,002	1,131	25	-----	-----	-----	-----	410	99,990	14,260	7,150	6,625	
.....	7	10,400	1,925	50	1,700	4,260	272	11,618	360	71,000	5,900	3,600	18,900	
.....	7	11,354	2,180	-----	1,535	3,580	-----	2,675	83	53,290	11,200	6,675	14,815	
.....	11	7,735	1,424	80	-----	1,420	-----	4,801	10	77,699	19,800	12,005	11,125	
.....	21	25,823	4,244	522	1,953	5,090	70	13,638	206	24,750	12,450	31,196	37,620	
.....	27	17,403	5,636	1,130	2,752	3,625	-----	4,631	60	159,762	28,200	13,700	64,880	
.....	27	25,355	8,692	2,640	3,720	5,540	-----	-----	4,793	222,550	27,950	15,625	24,000	
.....	15	24,440	2,918	65	910	400	-----	20,192	15	241,730	32,025	15,625	34,000	
.....	19	28,950	3,764	938	1,525	12,439	160	9,392	20	320,800	53,325	29,575	36,150	
.....	10	5,943	932	176	409	1,050	-----	4,390	46	47,520	10,300	6,650	12,500	
.....	8	13,695	1,050	-----	110	1,050	-----	12,432	163	91,383	10,200	4,650	9,200	
.....	175	78,379	15,361	2,280	6,042	10,663	63	42,154	90	1,087,936	192,824	103,779	149,139	
.....	18	19,028	1,159	-----	72	161	300	16,517	819	144,100	16,850	8,200	8,550	
.....	26	22,784	7,153	2,376	2,849	9,088	-----	898	421	211,970	22,220	11,450	50,900	
.....	68	54,849	24,308	1,341	9,326	18,191	180	120	1,383	70,445	84,675	42,125	159,770	
.....	37	38,832	13,635	755	4,100	10,642	-----	8,357	1,143	423,905	37,750	21,215	88,550	
.....	14	11,748	5,192	80	1,266	2,746	-----	1,540	923	128,670	17,400	8,325	37,350	
.....	13	9,220	4,675	535	840	1,865	-----	620	745	96,000	9,200	3,800	26,600	
.....	25	26,210	8,715	420	3,440	6,470	-----	6,240	725	237,900	35,500	20,700	82,850	
.....	24	48,090	22,385	915	6,097	10,957	-----	3,448	4,288	506,854	67,600	40,100	155,795	
.....	24	24,329	7,463	235	3,192	5,287	-----	7,089	1,063	188,220	21,925	11,325	42,900	
.....	84	86,611	36,511	1,821	13,320	25,066	-----	6,704	2,349	987,290	141,980	76,350	215,935	
.....	87	74,655	26,039	688	12,257	31,840	-----	1,885	1,946	782,926	137,550	77,975	204,715	
.....	5	15,613	1,215	-----	705	6,390	-----	6,928	375	78,500	6,700	3,400	11,800	
.....	13	12,790	4,632	665	1,960	3,955	-----	1,138	280	107,400	13,800	6,700	33,300	
.....	21	19,030	9,301	200	2,420	4,254	170	1,325	10	184,560	18,080	8,600	54,685	
.....	11	9,330	2,792	490	917	3,591	-----	950	590	89,380	5,900	3,300	17,500	
.....	13	6,283	2,011	-----	625	3,004	-----	3,004	645	60,640	12,550	6,650	19,200	
.....	37	32,378	7,192	725	6,483	10,437	-----	5,635	1,894	212,385	38,640	14,230	63,275	
.....	11	9,900	3,750	60	1,265	3,335	-----	1,450	20	90,400	8,400	5,150	22,800	
.....	32	27,501	11,639	687	4,286	5,460	-----	4,848	581	246,680	36,445	17,675	74,690	
.....	17	15,540	4,894	357	2,598	5,098	-----	4,225	422	131,068	27,480	8,700	31,996	
.....	16	17,497	3,361	295	2,027	6,480	-----	1,142	4,792	127,418	9,200	5,480	28,570	
.....	14	16,927	3,430	100	2,592	9,665	-----	770	370	154,375	21,800	11,000	32,900	
.....	21	17,750	5,241	305	2,996	6,425	148	2,150	515	179,000	34,600	7,225	66,800	
.....	17	16,900	4,695	80	1,985	6,310	-----	2,850	980	139,740	14,700	8,300	39,845	
.....	23	5,840	2,031	186	660	1,901	-----	895	167	52,200	8,800	3,850	16,850	
.....	9	19,842	6,370	510	2,730	2,857	-----	1,590	3,495	203,350	33,025	18,625	42,175	
.....	16	17,250	4,431	1,662	3,105	5,517	-----	976	1,265	133,100	16,850	10,180	33,450	
.....	20	17,635	4,663	506	1,318	3,315	-----	7,504	239	189,740	16,150	7,125	35,575	
.....	16	16,890	5,717	1,086	855	4,653	-----	3,390	610	134,100	9,200	2,975	27,600	
.....	7	6,400	2,647	100	1,300	1,633	-----	655	65	70,920	8,740	3,430	24,415	
.....	13	15,045	4,733	214	1,798	5,225	-----	2,731	244	189,900	17,500	9,660	20,545	
.....	18	16,740	5,042	130	1,400	3,760	-----	5,849	553	115,200	14,600	8,250	37,900	
.....	11	13,317	5,480	150	2,280	2,805	-----	2,150	452	106,300	7,500	3,300	32,900	
.....	15	16,785	4,544	-----	1,460	4,280	-----	5,777	724	107,800	18,500	11,800	41,400	
.....	33	34,940	9,295	450	4,703	9,112	-----	10,550	491	316,440	36,590	17,470	66,158	
.....	13	15,020	2,531	725	1,035	2,005	-----	9,069	255	71,080	9,675	5,210	18,550	
.....	18	17,910	7,610	331	1,765	6,510	30	180	2,114	162,360	20,550	11,285	41,285	
.....	8	6,760	2,556	60	699	1,190	-----	1,635	620	65,400	5,050	2,500	15,280	
.....	4	5,440	1,765	150	870	2,415	-----	100	140	53,800	1,650	350	12,500	

AGRICULTURE—MONTANA

NUMBER OF FARMS, FARM ACREAGE, AND SPECIFIED FARM VALUES, BY COUNTIES AND MINOR CIVIL DIVISIONS: 1930—Continued

COUNTY AND MINOR CIVIL DIVISION	Number of farms April 1, 1930	ALL LAND IN FARMS, APRIL 1, 1930, CLASSIFIED ACCORDING TO USE IN 1929								SPECIFIED FARM VALUES, APRIL 1, 1930				
		All land in farms (acres)	Crop land			Pasture land			Wood-land not used for pasture (acres)	All other land in farms (acres)	Farm land and buildings (dollars)	All farm buildings (dollars)	Farmers' dwellings (dollars)	Farm implements and machinery (dollars)
			Crops harvested (acres)	Crop failure (acres)	Idle or fallow (acres)	Plow-able (acres)	Wood-land (acres)	All other (acres)						
<b>Jefferson County</b>	<b>355</b>	<b>226,525</b>	<b>32,064</b>	<b>3,911</b>	<b>11,965</b>	<b>15,006</b>	<b>6,624</b>	<b>142,230</b>	<b>1,616</b>	<b>12,497</b>	<b>3,691,300</b>	<b>980,976</b>	<b>504,130</b>	<b>334,969</b>
Dist. 1, Clancy	19	13,065	982	61	171	290	599	9,944	453	765	132,150	43,200	23,480	10,260
Dist. 2, Jefferson City	10	9,910	693		296	200		8,776		35	132,700	35,300	17,350	8,120
Dist. 6, Bernice	8	3,193	690		45	20		2,093		35	67,880	29,200	10,850	10,100
Dist. 7, Boulder	45	33,577	5,943	402	809	2,987	1,491	19,637	167	2,141	626,745	167,211	61,000	45,496
Dist. 10, Weber	9	22,020	2,621	79	417			18,713		190	226,000	45,550	29,950	13,215
Dist. 11, Cold Spring	4	7,620	1,395	35	230	500	50	5,340		70	100,000	15,300	5,300	5,850
Dist. 13, Mitchell Gulch	18	8,441	1,551	162	1,446	549	260	3,437		1,036	217,600	50,700	27,960	24,560
Dist. 14, Elk Park	8	3,628	950	75	1,550	240	284	1,684	13	292	74,000	33,200	11,250	13,400
Dist. 17, Willow Creek	13	9,422	622	319	211	2,195	195	5,599		291	85,300	18,650	12,550	5,080
Dist. 19, Laram Gulch	13	6,183	519	29	30	242	260	4,190	290	602	61,600	25,600	8,650	6,990
Dist. 21, Trask	16	5,588	1,111	130	168	745	337	2,853	25	219	139,800	57,350	25,650	20,050
Dist. 22, Travis	14	3,619	636	30	57	360	560	820	420	736	54,600	17,375	10,200	5,800
Dist. 25, Amazon	5	1,544	125	58	40	120	475	625		100	11,000	3,650	2,200	8,800
Dist. 26, Euroka	12	8,480	2,090	265	2,253	1,267		2,589		5	114,000	18,300	11,550	18,525
Dist. 27, Carter	18	5,936	666	18	180	299	485	3,099	10	1,179	78,200	18,000	10,050	8,250
Dist. 28, Wheatland	8	7,080	848	450	1,164	380		4,193		39	69,100	17,600	11,050	17,600
Dist. 30, Nigger Hollow	3	3,040	370	75	510	320		1,765			27,750	3,750	2,250	2,250
Joint dist. 4, Whitehall	128	48,925	7,684	851	2,316	2,752	748	31,105	288	3,831	1,124,790	308,965	178,910	82,122
Joint dist. 16, Cardwell	19	9,487	1,645	485	382	1,615	860	4,792		408	173,300	51,100	38,550	15,000
Joint dist. 43, Louisville	3	1,747	675	125	430					507	45,000	8,800	8,800	10,500
All other minor civil divs. (7)	12	14,661	948	245	770	1,117		10,965		16	121,785	19,225	8,300	10,500
<b>Judith Basin County</b>	<b>776</b>	<b>792,718</b>	<b>194,061</b>	<b>21,187</b>	<b>97,589</b>	<b>51,126</b>	<b>6,144</b>	<b>407,476</b>	<b>1,850</b>	<b>13,285</b>	<b>14,961,277</b>	<b>1,929,546</b>	<b>687,824</b>	<b>1,399,933</b>
Dist. 1, Deegan	7	7,120	1,562		1,066	610		3,942			98,000	14,000	9,400	18,900
Dist. 2, Bellview	10	7,100	1,462	1,301	1,465	1,350		1,217		305	92,000	6,850	2,550	11,900
Dist. 3, Victory	8	16,055	1,665	520	1,442	1,320		11,031		177	116,700	18,500	10,900	10,800
Dist. 4, Phillbrook	20	11,345	5,279	274	2,053	1,624	28	1,894		193	421,880	79,900	37,250	30,600
Dist. 5, Moctasin	34	24,456	11,425	349	6,172	863	430	4,595		231	567,150	122,995	53,863	90,137
Dist. 6, Last Chance	14	13,060	2,799	222	1,277	385	59	8,227		90	200,000	26,050	13,900	17,620
Dist. 7, White City	12	8,465	2,427	285	1,628	767		3,156		194	188,225	25,050	15,400	24,600
Dist. 8, Bell	11	10,887	4,763	80	3,014	463		5,713		847	340,190	38,430	23,750	29,278
Dist. 10, Willow Creek	15	11,737	3,293	310	1,275	585		3,425		278	193,990	26,600	17,300	27,663
Dist. 11, Metcalf	11	9,656	3,750	85	2,084	310		3,425		56	254,300	21,200	10,100	30,900
Dist. 12, Stamford	77	84,798	23,212	1,377	9,189	2,342	1,174	44,076	1,042	2,135	1,508,895	199,951	113,176	106,130
Dist. 13, Merino	15	14,140	3,452	810	2,490	478		6,845		65	226,480	32,850	20,700	26,900
Dist. 15, Lilleberg	4	8,845	1,640	215	1,237			5,511		242	98,885	4,700	2,900	23,285
Dist. 16, Sour Dough	8	7,530	2,562	410	1,576			2,338	525	125	73,900	11,760	5,250	20,751
Dist. 17, Lower Braun Creek	8	7,072	1,100	471	806			4,015		92	60,185	6,400	4,200	7,175
Dist. 18, Indian Creek	18	8,826	3,486	112	1,385	1,339		2,478		20	202,700	19,500	9,300	23,798
Dist. 20, Running Wolf	5	6,579	3,350	60	822	299		5,819		80	66,930	7,500	2,425	3,600
Dist. 21, Lehigh	19	18,816	2,327	893	3,481	5,142		13,252		296	277,054	19,950	11,300	14,550
Dist. 22, Windham	30	40,256	6,526	1,649	3,481	5,142		22,635	160	663	691,945	71,600	36,425	48,065
Dist. 23, Basin Center	13	13,070	5,759	310	2,625	1,685		2,533		158	315,005	32,300	11,400	31,060
Dist. 24, Benchland	42	26,689	13,917	580	7,758	609	35	2,649		402	964,207	109,750	60,400	118,600
Dist. 25, Hobson	45	36,692	16,632	1,264	8,088	2,054	12	6,927	2	2,213	977,370	147,500	69,400	89,391
Dist. 27, Pleasant Valley	22	19,810	3,247	646	1,498	618	323	13,310		168	343,710	55,950	28,600	20,550
Dist. 28, Utica	34	65,195	10,517	1,322	3,349	5,227	365	44,111	10	264	1,330,025	100,175	61,525	89,006
Dist. 31, Pigeon	16	21,445	1,243	596	3,533	1,297	1,252	16,422	9	83	162,022	22,550	6,500	11,200
Dist. 34, Sippie	7	5,820	3,580	50	915	175		1,085		15	168,850	12,800	5,250	18,060
Dist. 36, Dawes School	14	12,542	2,663	95	1,488	1,546		6,534		210	200,605	85,200	23,650	17,025
Dist. 37, Little Belt	14	12,541	3,047	225	1,135	2,010		6,018		106	243,794	33,270	16,150	12,664
Dist. 38, Plain View	9	7,390	2,938	145	1,900	370		1,894		143	160,172	19,050	6,350	16,810
Dist. 39, New Liberty	4	3,400	427	387	277	40		2,216		53	52,200	6,800	6,300	2,832
Dist. 40, Coal Mine	7	7,719	2,026	155	1,221	75	60	4,014		159	146,200	23,200	11,450	16,025
Dist. 42, Twin Butte	6	8,903	853	1,060	320	547	116	5,921		66	109,556	15,000	5,000	4,170
Dist. 45, Taylor	4	4,175	603	100	237	1,030	130	2,166		146	42,400	7,900	3,050	5,700
Dist. 47, Cora Creek	3	3,600	710	215	46	250		2,374		5	68,400	19,000	9,000	4,500
Dist. 48, Chatterton	10	6,460	1,326	25	789	4,122		4,122		28	139,780	22,500	8,900	14,210
Dist. 49, Raynesford	22	20,596	4,557	180	2,067	1,756		11,839		237	465,690	74,550	27,800	34,958
Dist. 50, Hay	10	16,828	2,021	180	812	1,722		12,064		59	226,836	25,800	9,400	21,950
Dist. 51, Lone Tree	7	10,040	1,319	355	778	770		6,749		74	107,125	7,900	2,400	19,518
Dist. 52, Rose Lawn	11	16,932	2,362	540	1,785	3,990		8,153		122	140,220	15,500	8,700	12,760
Dist. 53, White School	11	10,632	1,945	495	140	340		7,616		96	190,684	28,500	11,950	15,690
Dist. 54, Wolf Butte	8	8,074	695	170	220	290	50	6,484	100	115	77,400	12,150	6,450	7,525
Dist. 55, Kibbey	10	16,427	2,223	249	533	85		12,807		520	237,990	36,100	14,800	24,487
Dist. 56, Spion Kop	38	28,748	5,725	1,146	1,695	898	260	18,574		450	410,898	69,900	32,850	15,074
Dist. 57, Mansfield	8	33,969	3,045	690	1,065			29,187		52	317,276	27,450	12,500	23,515
Dist. 58, Geysers	27	21,708	7,049	170	4,021	954		9,272		242	333,523	53,650	31,575	35,460
Joint dist. 14, Arrow Creek	18	11,362	3,203	180	2,911	684		4,380	2	202	310,140	32,115	14,685	12,565
Joint dist. 19, Kolin	6	3,616	1,267	140	908	102		1,071		52	126,240	15,000	6,800	12,565
Joint dist. 35, Buffalo	21	17,960	5,042	471	5,067	2,604		4,176		540	510,270	48,050	29,250	41,750
Joint dist. 200, Dorman	3	2,200	1,570	16	870			540		210	99,800	4,150	1,850	6,300
<b>Lake County</b>	<b>1,197</b>	<b>404,543</b>	<b>76,809</b>	<b>3,992</b>	<b>30,096</b>	<b>23,411</b>	<b>56,927</b>	<b>198,693</b>	<b>4,807</b>					

# AGRICULTURE—MONTANA

361

## NUMBER OF FARMS, FARM ACREAGE, AND SPECIFIED FARM VALUES, BY COUNTIES AND MINOR CIVIL DIVISIONS: 1930—Continued

COUNTY AND MINOR CIVIL DIVISION	Number of farms April 1, 1930	ALL LAND IN FARMS, APRIL 1, 1930, CLASSIFIED ACCORDING TO USE IN 1929									SPECIFIED FARM VALUES, APRIL 1, 1930				
		All land in farms (acres)	Crop land			Pasture land			Wood-land not used for pasture (acres)	All other land in farms (acres)	Farm land and buildings (dollars)	All farm buildings (dollars)	Farmers' dwellings (dollars)	Farm implements and machinery (dollars)	
			Crops harvested (acres)	Crop failure (acres)	Idle or fallow (acres)	Plow-able (acres)	Wood-land (acres)	All other (acres)							
<b>Lewis and Clark County.</b>	<b>612</b>	<b>947,245</b>	<b>69,016</b>	<b>5,781</b>	<b>15,061</b>	<b>54,233</b>	<b>110,948</b>	<b>660,696</b>	<b>7,638</b>	<b>24,572</b>	<b>10,048,108</b>	<b>1,825,910</b>	<b>763,520</b>	<b>772,258</b>	
Dist. 1, Helena.....	16	13,151	1,505		63	1,153		10,332		58	541,250	153,700	22,100	26,615	
Dist. 2, Kessler.....	17	18,069	741		10	47	236	15,186		34	222,430	108,050	34,200	18,000	
Dist. 3, Prickley Pear Valley.....	34	10,864	3,179	45	726	2,151	23	4,353		287	584,995	178,250	63,300	66,350	
Dist. 4, Trinity.....	18	42,174	2,979	145	155	756		3,045		235	417,120	79,350	42,100	31,250	
Dist. 5, Harmony.....	17	8,852	2,782	55	138	765		3,817		749	223,000	39,750	20,975	13,485	
Dist. 6, College Place.....	34	7,083	3,501	43	108	765		2,500		262	472,600	139,075	73,550	54,254	
Dist. 8, Middle Fork.....	9	32,710	1,148	85	197	2,180		4,630		52	281,865	62,850	33,675	10,400	
Dist. 9, East Helena.....	32	9,676	2,256	351	1,521	1,393		2,749		1,309	260,845	64,600	26,075	37,650	
Dist. 12, Marysville.....	4	858	75	6	72	65	10	159		458	14,160	1,450	700	550	
Dist. 13, Wolf Creek.....	14	67,970	1,663	129	267	2,540	31,798	30,807		746	457,060	82,475	12,800	20,400	
Dist. 14, Seven Mile Post.....	15	32,255	1,695	170	395	3,540	1,655	24,814		656	176,650	21,950	11,050	9,275	
Dist. 15, Upper Silver.....	8	3,860	460	10	340	260	245	2,500		45	65,400	27,150	13,400	14,200	
Dist. 16, Spokane Creek.....	29	12,135	3,014	80	2,734	638	1,708	3,533		369	222,150	31,700	18,050	45,505	
Dist. 17, Silver.....	13	11,239	524	190	120	365	304	8,148		200	1,388	95,890	25,315	10,510	10,510
Dist. 18, Fulton.....	7	15,463	1,425	110	258	1,405	3,512	8,669		84	165,956	24,725	9,750	13,350	
Dist. 21, Mitchell.....	23	23,853	680	99	244	948	7,616	13,816		451	107,600	21,875	11,025	11,070	
Dist. 22, Dearborn.....	10	43,804	2,632		528	1,018	6,080	31,384	1,160	1,002	398,570	42,800	17,350	21,820	
Dist. 24, Baxendale.....	16	8,627	1,365	280	165	194	1,485	4,501		137	130,800	40,100	17,450	13,400	
Dist. 25, Craig.....	24	117,447	5,066	345	276	1,512	8,114	100,058	1,832	224	682,780	56,300	23,300	30,220	
Dist. 26, Hogan.....	7	39,610	2,168	285	632	4,110		31,658		157	268,628	41,700	10,100	10,540	
Dist. 27, Aurchard Creek.....	4	10,885	342	35	125	275		10,103		5	69,020	9,250	6,350	3,310	
Dist. 28, Butler.....	7	1,329	148		26			1,064	10	11	22,740	7,100	3,000	3,500	
Dist. 30, Longview.....	23	5,153	2,262	60	117	310		2,231		173	198,850	37,530	24,150	27,675	
Dist. 31, Gillman.....	15	14,314	1,700	212	514	300	140	11,338			152,000	27,825	18,400	14,750	
Dist. 32, Clough.....	11	6,022	465	80	194			3,938		1,085	53,020	10,250	4,900	8,350	
Dist. 33, York.....	9	5,779	447	124	45	715	1,505	2,841		102	51,600	11,500	5,800	4,800	
Dist. 34, Canyon Ferry.....	7	4,835	379	35	129	776	1,723	1,120	663	10	97,800	8,050	5,650	7,100	
Dist. 36, Little Prickley Pear.....	14	7,862	686	262	18	1,240	1,448	2,350	642	1,246	129,000	29,500	18,075	9,850	
Dist. 38, Lincoln.....	19	24,072	2,015	165	255	3,683	1,529	14,509	40	1,865	306,020	68,700	28,500	19,400	
Dist. 39, Fletcher.....	7	57,420	1,013	85	330	1,395	10,325	42,260	2,005	7	361,600	25,350	7,500	6,625	
Dist. 40, Beaver Creek.....	7	4,586	392		150	285	264	2,207	20	1,298	66,635	10,850	5,850	3,106	
Dist. 41, Barrett.....	3	42,338	2,590			3,540	1,920	34,200		88	623,400	118,700	12,500	33,100	
Dist. 42, Lakeside.....	12	2,232			472	830		1,827		259	154,300	17,700	10,050	18,550	
Dist. 44, Wilburn.....	13	30,342	634	3	195	340	11,848	16,679	275	368	195,800	36,600	12,485	12,490	
Dist. 45, Augusta.....	60	195,614	13,174	2,167	2,222	13,640	618	153,760	507	8,926	1,720,334	231,990	94,260	98,620	
Joint dist. 43, Claxoil.....	13	3,906	1,143	85	547	630	670	820		401	142,700	47,140	17,090	31,750	
All other minor civil divs. (3).....	5	7,690	526		16	1,100	4,250	1,790		8	72,160	10,700	6,200	3,750	
<b>Liberty County.....</b>	<b>402</b>	<b>622,896</b>	<b>100,360</b>	<b>5,639</b>	<b>62,475</b>	<b>202,718</b>	<b>790</b>	<b>238,715</b>	<b>894</b>	<b>11,811</b>	<b>4,668,757</b>	<b>572,560</b>	<b>300,586</b>	<b>879,856</b>	
Dist. 6, Fairview.....	19	27,268	5,009	200	2,230	11,848		7,539		437	233,660	17,800	9,060	36,200	
Dist. 7, Hill.....	7	18,910	662		6	1,233		16,618	10	281	155,140	18,750	8,800	7,125	
Dist. 8, Bear Gulch.....	6	25,620	570		68	1,150		24,408		424	154,640	22,600	9,600	4,800	
Dist. 9, Joplin.....	77	70,134	21,019	1,044	12,706	29,810	50	4,251		1,254	732,107	62,075	56,600	202,650	
Dist. 20, Tingdoh.....	20	23,219	6,231	220	3,195	11,206		1,927		440	242,490	16,915	16,100	69,850	
Dist. 31, Trommer.....	13	15,780	2,742		1,970	3,830		6,451		767	110,060	31,550	7,780	15,915	
Dist. 32, Polish.....	15	25,880	3,960	344	1,550	15,540	250	4,000		226	215,900	16,550	7,600	33,700	
Dist. 33, Chester.....	67	89,933	19,782	1,311	19,043	40,604	365	6,315		1,513	694,102	81,085	53,756	152,214	
Dist. 34, Marias.....	11	22,637	3,768	20	1,690	8,217		6,670		2,362	150,830	17,895	4,535	46,000	
Dist. 35, Selma.....	10	15,192	1,654		874	5,087		7,279	269	23	107,910	11,100	3,660	10,375	
Dist. 37, Roke.....	9	16,140	1,975	20	1,125	4,845		7,922		262	129,102	13,600	6,600	15,400	
Dist. 38, Alma.....	13	15,580	3,010	291	1,756	9,300		9,662		241	117,500	16,800	12,050	23,650	
Dist. 40, Lohbair.....	33	37,151	7,533	665	5,355	10,358		12,967	115	158	380,701	56,540	31,260	80,976	
Dist. 51, Burke.....	13	18,081	3,899	375	1,835	8,192		4,080		310	126,140	11,150	6,050	20,500	
Dist. 59, Timber Coulee.....	12	23,960	2,317	135	828	1,953		18,696		31	206,450	22,300	8,800	22,950	
Dist. 64, Plainview.....	19	29,182	4,929	218	3,715	11,082	25	9,047		166	217,374	18,040	8,280	34,910	
Dist. 76, Eagle Creek.....	3	8,440	760	30	575	1,045		5,100		930	97,200	16,250	5,600	13,200	
Dist. 77, Laird.....	12	30,899	1,507		200	7,885		20,971		306	151,626	10,800	6,100	9,500	
Dist. 78, Corral Creek.....	11	43,190	3,300	95	895	11,793		26,436		671	206,000	34,750	10,550	28,150	
Dist. 80, Lytle.....	7	8,680	1,326	180	845	1,000		5,284		25	86,820	9,340	4,400	11,300	
Dist. 95, Wolf.....	4	6,372	910	50	194	1,800		3,480		235	28,235	2,730	2,480	10,500	
Joint dist. 5, South Whitlash.....	5	8,440	624	52	155	1,594		5,800		315	58,688	2,450	1,200	4,600	
Joint dist. 27, Whitlash.....	11	16,679	1,082		210	2,750	100	12,127		316	172,682	20,000	12,200	5,110	
All other minor civil divs. (2).....	5	26,120	1,911	389	1,485	1,890		20,585		69	104,800	11,500	7,825	11,100	
<b>Lincoln County.....</b>	<b>503</b>	<b>91,387</b>	<b>14,030</b>	<b>854</b>	<b>2,346</b>	<b>4,699</b>	<b>39,970</b>	<b>12,096</b>	<b>18,275</b>	<b>4,117</b>	<b>1,963,690</b>	<b>604,270</b>	<b>365,480</b>	<b>286,619</b>	
Dist. 1, Troy.....	35	4,864	561	4	113	91	1,864		1,735	483	121,300	43,875	24,100	14,422	
Dist. 2, Fall Creek.....	10	1,852	216	20	40	48	784		717	27	38,900	12,250	7,500	2,635	
Dist. 3, Bull Lake.....	10	1,966	216		20	8	892		617	213	42,500	9,150	3,900	4,875	
Dist. 4, Libby.....	153	16,915	2,211	270	173	24	9,882		1,011	3,845	460	194,250	134,373	91,425	
Dist. 5, Phillips Creek.....	18	10,355	1,693	150	374	1,188	1,870	4,623		184	173,270	36,720	23,400	16,025	
Dist. 6, Jennings.....	3	349	83	4			262				10,000	2,325	1,200	1,600	
Dist. 7, Warland.....	33	4,710	378	39	48	103	3,761	10	299	132	96,500	20,150	10,000	10,315	
Dist. 8, Rexford.....	15	3,392	495	72	80	394	1,746	293	253	29					

AGRICULTURE—MONTANA

NUMBER OF FARMS, FARM ACREAGE, AND SPECIFIED FARM VALUES, BY COUNTIES AND MINOR CIVIL DIVISIONS: 1930—Continued

COUNTY AND MINOR CIVIL DIVISION	Number of farms April 1, 1930	ALL LAND IN FARMS, APRIL 1, 1930, CLASSIFIED ACCORDING TO USE IN 1929								SPECIFIED FARM VALUES, APRIL 1, 1930				
		All land in farms (acres)	Crop land			Pasture land			Wood-land not used for pasture (acres)	All other land in farms (acres)	Farm land and buildings (dollars)	All farm buildings (dollars)	Farmers' dwellings (dollars)	Farm implements and machinery (dollars)
			Crops harvested (acres)	Crop failure (acres)	Idle or fallow (acres)	Plow-able (acres)	Wood-land (acres)	All other (acres)						
<b>McCone County</b>	<b>1,641</b>	<b>858,707</b>	<b>204,453</b>	<b>31,267</b>	<b>54,882</b>	<b>182,202</b>	<b>5,375</b>	<b>330,427</b>	<b>2,006</b>	<b>48,115</b>	<b>9,008,975</b>	<b>1,240,533</b>	<b>644,345</b>	<b>1,494,713</b>
District 1	81	46,428	14,159	1,413	2,928	9,665	153	16,349	130	1,021	526,986	54,320	29,425	74,390
District 2	12	9,197	2,865	324	500	950	1,280	5,102	160	90	76,165	5,550	2,450	7,450
District 3	12	24,363	2,772	4,060	1,902	3,651	40	20,203		5,735	202,400	25,975	10,535	24,470
District 4	12	8,642	2,750	422	649	1,195		4,987		648	42,400	5,300	2,600	7,500
District 5	11	15,080	1,360	798	660	1,454		9,528		1,880	105,000	9,900	3,925	7,300
District 6	15	17,960	1,318	633	1,095	1,031	10	13,490		403	79,890	9,800	3,860	11,755
District 7	20	16,380	3,779	80	509	10,641		946		425	177,000	16,575	8,110	25,380
District 8	18	10,329	3,087	98	1,307	2,002	100	3,017		118	136,990	31,600	17,750	14,575
District 9	15	10,268	4,165	78	460	3,621		1,672		452	152,420	22,000	10,650	23,000
District 10	25	26,850	3,214	1,499	1,416	531	225	19,416	285	264	275,142	38,440	18,075	24,640
District 12	8	4,300	4,450	422	230	230		3,003		25	27,320	1,750	850	3,300
District 14	12	15,205	3,498	70	273	1,789		9,353		220	164,655	22,050	11,600	30,718
District 15	29	19,604	6,259	1,965	1,248	2,279	423	5,781		1,079	196,590	30,075	18,625	58,610
District 16	16	12,780	4,789	30	1,174	4,114		2,282		411	192,000	32,200	16,500	33,990
District 17	12	11,235	2,794	105	95	3,075		5,079		87	116,870	20,700	13,500	28,495
District 18	20	10,720	3,625	135	690	5,853		210		267	160,400	20,585	9,305	30,280
District 19	12	16,075	2,520	927	1,098	830		10,583		147	113,470	21,625	10,100	24,500
District 20	14	6,880	1,459	371	690	3,719		540		101	81,900	7,300	3,350	9,200
District 21	26	25,948	1,349	1,300	653	4,155	2,405	15,955		131	177,435	26,050	12,175	26,500
District 22	58	39,690	7,812	1,386	2,626	2,576	805	23,395	1,360	86	439,170	78,175	40,480	65,875
District 23	34	19,080	6,791	352	3,117	1,359		7,375		340	138,500	23,800	14,600	25,800
District 24	10	8,523	3,337	90	739	3,231		805		425	140,220	18,200	12,050	19,970
District 25	11	13,386	4,467	173	883	3,228		2,885		674	223,090	31,950	14,200	40,685
District 26	27	17,140	4,809	39	1,446	7,366		2,885		303	214,690	32,900	11,350	20,050
District 30	12	14,320	2,954	39	1,551	4,045	30	5,397	10	8,157	106,820	7,285	4,415	8,710
District 34	15	21,365	1,296	517	464	1,750		4,772		387	113,340	17,600	12,750	28,090
District 44	14	11,740	3,900	210	1,186	1,165	90	4,077		135	282,262	24,200	12,700	50,700
District 47	21	21,007	8,090	1,531	509	6,665		4,772		673	204,000	17,700	10,075	49,800
District 49	27	17,736	7,878	934	2,235	2,869		3,702	55	136	204,000	17,700	10,075	49,800
District 56	27	12,636	4,681	470	1,157	4,451	44	5,63		1,270	163,480	22,150	13,550	27,675
District 58	13	15,044	5,090	175	1,140	1,795		4,417		2,427	176,600	33,775	15,400	39,407
District 59	19	12,241	4,693	925	1,447	1,775		1,114		2,287	155,270	14,650	6,775	37,300
District 61	16	14,085	3,237	45	499	2,896		7,162		246	169,175	20,600	11,700	30,500
District 67	6	12,700	910	1,206	391	1,450		6,595		238	61,440	7,800	3,950	12,480
District 71	16	20,770	5,103	545	245	7,517		8,980		360	279,890	24,200	11,950	22,500
District 81	44	34,835	10,274	708	1,373	8,794		12,615		1,011	449,863	49,075	30,210	78,386
District 84	26	18,698	7,698	67	2,417	3,497		4,678		1,011	256,952	53,550	28,800	56,660
District 91	28	20,343	7,942	60	2,151	6,905		2,575		710	327,900	49,000	24,200	65,960
District 92	28	30,490	6,144	988	2,515	3,281		13,154		4,318	278,440	32,400	10,460	50,080
District 93	17	24,850	4,885	1,290	1,465	7,503		8,580		1,127	221,740	21,500	8,975	32,000
District 94	32	19,090	5,931	323	906	9,453		1,877		600	233,240	52,300	21,700	40,650
District 95	13	10,595	1,653	203	917	3,178		3,729		825	89,940	13,200	4,400	13,400
District 99	21	14,750	3,591	255	2,102	7,497		1,90		1,115	175,000	24,700	12,350	26,900
District 102	11	8,060	3,805	275	880	1,420	70	1,465		165	105,160	7,975	4,275	23,500
District 103	11	13,666	1,033	949	620	1,191		9,776		97	72,930	6,765	3,700	15,200
District 111	18	12,960	3,280	305	837	1,765		4,780		1,884	110,830	27,450	16,650	25,600
District 115	6	8,360	1,575	570		3,330		3,425		60	63,450	10,100	2,550	12,900
District 121	10	9,320	1,203	160	138	1,330		6,107		362	104,420	13,700	7,000	13,445
District 128	8	3,841	1,865	40	145	1,465		251		75	45,305	3,750	1,465	15,280
District 133	22	21,092	3,742	1,277	940	2,370		10,443		2,320	189,025	28,975	13,530	30,575
Joint district 33	9	3,360	2,080	43	400	2,790		8,791		248	85,000	13,400	8,150	11,800
All other minor civil divs. (3) <sup>1</sup>	5	4,000	1,363	135	430	1,442		485		145	65,000	10,500	4,750	8,400
<b>Madison County</b>	<b>748</b>	<b>669,098</b>	<b>96,784</b>	<b>3,854</b>	<b>15,784</b>	<b>21,245</b>	<b>13,495</b>	<b>507,417</b>	<b>2,765</b>	<b>8,264</b>	<b>10,986,297</b>	<b>2,182,955</b>	<b>1,048,900</b>	<b>898,099</b>
Brandon township	106	58,856	12,456	440	441	974	2,135	41,126	103	1,142	1,360,955	273,292	140,650	105,175
Hef Springs township	162	143,105	24,349	1,955	10,734	12,224	1,274	90,635	30	2,004	2,608,808	459,455	226,090	244,235
Jefferson township	198	119,104	22,632	759	1,899	4,040	6,260	78,219	2,516	2,770	2,568,995	468,050	241,945	183,368
Madison township	180	208,918	20,197	162	2,299	3,219	3,507	178,440		1,034	2,068,211	660,720	297,265	241,520
Union township	102	130,115	17,111	38	411	758		119,097	116	1,295	1,624,328	321,438	133,950	123,804
<b>Meagher County</b>	<b>276</b>	<b>793,430</b>	<b>54,898</b>	<b>9,500</b>	<b>6,676</b>	<b>101,465</b>	<b>58,344</b>	<b>553,597</b>	<b>3,158</b>	<b>5,863</b>	<b>6,811,239</b>	<b>749,845</b>	<b>278,920</b>	<b>368,775</b>
Dist. 1, West Copper	5	16,186	1,415	90	49	405	245	13,940		42	126,769	11,550	7,600	5,260
Dist. 2, Billy Creek	4	1,559	168	15		160	110	1,060		46	11,450	4,200	2,700	950
Dist. 4, Leansap	14	60,281	2,571	778	282	1,405	1,145	53,838		262	561,336	72,167	27,260	85,301
Dist. 5, Castle	6	13,498	925	50		25	1,000	11,352		146	107,176	16,200	6,100	7,175
Dist. 6, Loweth	9	34,960	2,602	134	680	3,923		27,332		299	244,455	30,425	13,300	21,440
Dist. 7, Sixteen Springs	5	11,298	460	125		190		10,493		30	87,894	7,250	3,450	3,685
Dist. 8, White Sulphur Springs	61	147,473	14,377	4,483	2,008	29,106	1,905	93,921	140	1,539	1,653,937	184,201	61,650	107,320
Dist. 9, Newlan	17	18,483	1,745	525	173	5,990	355	9,095			236,265	14,750	5,775	10,475
Dist. 10, Fort Logan	20	62,702	5,054	285	198	13,485	2,180	41,475		75	476,016	58,475	16,700	14,950
Dist. 11, Sheep Creek	8	35,623	3,345	1,035	740	3,509	858	24,136	2,000		225,182	27,900	5,950	6,350
Dist. 12, Lingshire	7	28,735	571	30	98	5,650	1,040	21,329		37	200,520	25,850	23,900	8,300
Dist. 14, Camas Creek	18	21,718	1,793	272	253	3,296	40	15,939		537	180,109	21,210	15,020	18,265
Dist. 17, East Copper	11	5,925	318	73	29	310	242	4,784	11					

# AGRICULTURE—MONTANA

363

NUMBER OF FARMS, FARM ACREAGE, AND SPECIFIED FARM VALUES, BY COUNTIES AND MINOR CIVIL DIVISIONS: 1930—Continued

COUNTY AND MINOR CIVIL DIVISION	Number of farms April 1, 1930	ALL LAND IN FARMS, APRIL 1, 1930, CLASSIFIED ACCORDING TO USE IN 1929								SPECIFIED FARM VALUES, APRIL 1, 1930				
		All land in farms (acres)	Crop land			Pasture land			Wood-land not used for pasture (acres)	All other land in farms (acres)	Farm land and buildings (dollars)	All farm buildings (dollars)	Farmers' dwellings (dollars)	Farm implements and machinery (dollars)
			Crops harvested (acres)	Crop failure (acres)	Idle or fallow (acres)	Plow-able (acres)	Wood-land (acres)	All other (acres)						
<b>Mineral County</b> .....	<b>96</b>	<b>22,146</b>	<b>3,487</b>	<b>122</b>	<b>596</b>	<b>992</b>	<b>8,568</b>	<b>5,802</b>	<b>1,218</b>	<b>1,261</b>	<b>514,255</b>	<b>161,875</b>	<b>74,710</b>	<b>50,825</b>
Cedar township.....	10	3,172	486	-----	100	83	995	1,431	-----	77	90,000	29,100	11,500	5,260
Frenchtown township.....	16	4,202	776	-----	112	179	1,546	1,432	-----	67	81,500	24,750	14,040	9,300
Saltese township.....	15	2,984	450	-----	49	14	1,725	477	-----	207	82,500	40,750	9,400	9,625
Superior township.....	55	11,788	1,775	122	335	716	4,302	2,562	921	1,055	260,255	67,275	39,770	26,750
<b>Missoula County</b> .....	<b>688</b>	<b>228,464</b>	<b>38,015</b>	<b>2,736</b>	<b>15,194</b>	<b>10,863</b>	<b>66,646</b>	<b>57,924</b>	<b>9,389</b>	<b>8,597</b>	<b>6,690,122</b>	<b>1,865,525</b>	<b>1,080,840</b>	<b>404,317</b>
Prec. 13, Bonner.....	22	4,259	323	1	11	16	2,510	685	467	246	60,938	19,800	13,000	5,100
Prec. 14, Clinton.....	21	3,732	867	11	11	635	1,694	249	163	111	146,920	24,880	16,530	8,435
Prec. 15, Bonita.....	14	7,561	1,044	-----	44	175	3,470	436	2,260	132	161,250	58,625	20,135	11,920
Prec. 16, Potomac.....	26	18,967	3,696	96	279	2,638	11,667	338	55	198	391,150	71,900	38,950	20,675
Prec. 17, Seeley Lake.....	16	14,015	794	70	510	250	12,334	-----	57	121,300	22,450	9,900	10,300	
Prec. 18, Sunset.....	18	23,797	2,018	426	1,291	518	6,063	12,374	940	167	430,970	106,675	48,050	24,980
Prec. 19, Orchard Homes.....	44	3,364	432	42	34	55	386	2,233	8	179	324,680	131,795	92,350	17,727
Prec. 20, Rattlesnake.....	11	4,888	830	-----	1	125	2,105	735	1,375	217	85,230	21,375	12,800	4,645
Prec. 21, East Missoula.....	174	2,929	1,459	35	16	259	557	373	15	215	1,180,420	582,600	379,900	77,133
Prec. 22, East Missoula.....	8	451	88	15	35	19	60	168	50	16	44,800	15,050	9,650	4,202
Prec. 23, Glenwood Park.....	4	16	13	-----	-----	-----	-----	-----	-----	3	14,700	8,400	5,950	1,900
Prec. 24, Flynn.....	27	12,264	2,890	260	1,098	397	2,476	4,255	484	409	453,550	93,900	52,500	26,125
Prec. 25, De Smit.....	25	12,934	2,793	185	1,670	213	270	6,985	592	226	290,500	52,200	23,850	12,655
Prec. 26, Grass Valley.....	20	8,647	2,193	123	1,163	881	798	3,020	30	439	352,900	59,095	29,925	17,530
Prec. 27, Frenchtown.....	42	21,789	6,362	232	5,077	633	4,880	3,345	240	1,020	594,934	101,465	54,260	46,385
Prec. 28, Huson.....	11	8,015	1,413	30	508	-----	5,301	728	-----	35	224,000	34,500	23,200	7,400
Prec. 29, Stark.....	14	5,166	755	-----	-----	319	3,735	1	300	56	129,300	21,500	10,900	4,500
Prec. 30, Lothrop.....	13	4,202	511	35	273	90	2,936	220	-----	137	91,505	15,300	6,700	4,900
Prec. 31, Cold Springs.....	51	16,061	2,464	704	1,403	1,610	3,838	1,817	997	3,468	451,050	148,500	85,640	22,620
Prec. 32, Lolo.....	27	10,077	1,985	275	769	658	6,890	5,102	91	507	396,815	100,690	52,820	21,355
Prec. 33, Woodman.....	10	3,700	444	-----	7	35	2,614	120	249	121	70,980	25,000	11,550	7,200
Prec. 34, Carlton.....	25	19,362	1,477	178	250	722	3,680	12,476	138	441	244,850	44,700	24,655	8,465
Prec. 35, Arlee.....	18	3,065	1,636	-----	5	220	4	1,077	-----	82	153,750	27,725	14,800	9,400
Prec. 36, Milltown.....	14	3,020	676	-----	793	7	1,393	242	-----	69	89,690	16,690	11,750	4,350
Prec. 37, Swan River.....	35	7,113	620	18	11	188	6,249	-----	-----	27	119,900	27,030	11,425	11,425
Prec. 38, Evaro.....	5	3,036	630	-----	-----	-----	595	354	940	17	39,000	4,160	4,160	5,550
All other minor civil divs. (17).....	3	4	2	-----	-----	-----	-----	-----	-----	2	33,500	20,800	7,000	1,300
<b>Musselshell County</b> .....	<b>525</b>	<b>665,970</b>	<b>61,691</b>	<b>17,679</b>	<b>27,319</b>	<b>85,916</b>	<b>171,149</b>	<b>266,395</b>	<b>3,879</b>	<b>21,842</b>	<b>3,563,751</b>	<b>494,987</b>	<b>323,730</b>	<b>427,340</b>
District 1.....	20	23,825	3,148	1,107	1,120	5,820	3,415	8,265	-----	950	182,040	16,705	5,725	28,000
District 2.....	4	9,600	420	20	245	2,400	6,477	-----	-----	38	26,240	5,525	2,365	2,080
District 4.....	32	46,969	3,889	499	2,100	4,465	24,646	11,051	123	196	246,361	28,650	9,855	31,245
District 9.....	20	31,530	2,184	752	736	2,796	16,466	8,206	100	290	170,800	32,650	16,850	18,330
District 11.....	28	29,596	3,225	1,335	3,577	4,088	6,184	6,842	1,800	2,545	155,508	13,400	6,195	14,355
District 12.....	26	21,945	745	245	317	2,585	8,420	9,566	67	67	93,400	21,350	10,750	6,100
District 13.....	16	43,020	2,766	854	778	630	27,508	10,287	120	107	196,330	21,625	13,035	22,020
District 14.....	10	7,811	406	130	510	145	1,290	5,145	90	95	43,505	5,250	2,325	6,765
District 15.....	8	7,247	250	25	33	190	6,749	-----	-----	-----	34,500	2,700	1,425	2,030
District 16.....	8	6,912	824	246	519	1,997	1,883	1,463	40	40	19,140	3,500	2,110	5,115
District 18.....	5	3,180	990	210	125	735	1,028	92	-----	92	16,700	6,000	3,360	1,450
District 23.....	8	9,896	1,274	306	140	3,195	860	3,466	-----	655	88,720	10,900	5,100	10,200
District 24.....	15	12,333	2,498	155	1,429	2,452	4,411	8,411	-----	388	70,110	13,700	10,480	16,555
District 26.....	10	8,240	366	272	415	645	1,200	5,442	-----	-----	35,740	8,950	3,775	5,150
District 30.....	11	12,487	698	226	1,076	440	6,719	1,736	-----	1,693	73,000	14,845	4,635	4,350
District 31.....	25	25,608	6,431	1,195	4,116	965	5,308	4,814	1	2,878	126,160	18,525	7,155	24,400
District 33.....	5	4,330	541	110	500	1,180	1,865	-----	-----	114	21,440	6,700	4,100	6,900
District 34.....	5	4,220	585	223	640	867	325	1,205	-----	369	12,240	2,080	1,345	2,135
District 36.....	5	14,617	400	165	508	849	4,297	8,253	-----	162	54,500	6,000	2,580	3,350
District 37.....	23	10,000	1,015	520	850	530	2,810	3,653	15	665	54,340	4,700	6,950	6,950
District 40.....	7	30,352	1,631	372	552	2,333	3,045	29,195	700	1,484	199,268	15,965	8,725	10,075
District 42.....	3	19,600	640	230	292	8,960	1,040	9,006	-----	60	161,700	49,700	2,950	8,500
District 43.....	8	5,270	469	389	364	133	2,430	1,273	-----	161	53,800	10,650	6,260	5,265
District 47.....	9	11,920	2,469	180	1,734	1,135	-----	5,765	-----	646	112,567	15,100	7,430	15,370
District 49.....	11	18,170	1,673	59	353	2,049	2,631	11,873	-----	539	147,930	10,800	4,950	9,550
District 50.....	6	10,636	280	25	900	890	7,400	61	-----	1,060	29,160	2,350	900	1,525
District 55.....	23	7,881	641	487	367	943	1,078	3,309	640	416	82,531	19,827	12,959	7,850
District 56.....	10	9,415	1,747	1,543	1,069	1,130	403	3,107	-----	417	44,099	7,380	6,425	6,425
District 57.....	9	10,238	1,025	624	710	1,128	-----	6,459	-----	262	23,020	5,225	2,550	6,535
District 61.....	6	5,135	674	206	148	405	2,370	1,392	-----	40	30,800	3,600	1,600	2,400
District 64.....	13	14,648	890	675	305	4,145	200	8,215	-----	218	85,700	9,675	4,750	9,650
District 65.....	5	3,265	255	15	170	308	473	1,812	-----	232	12,200	2,650	1,375	1,975
District 68.....	9	7,719	1,019	20	363	970	3,987	1,066	50	244	45,400	6,250	2,950	11,580
District 70.....	7	6,959	671	339	235	610	-----	5,038	-----	66	26,587	3,300	1,615	3,030
District 76.....	13	21,886	3,518	247	1,164	2,766	12,158	1,030	-----	1,063	155,920	10,300	4,975	23,280
District 77.....	8	3,215	324	55	51	30	643	2,037	-----	75	15,180	4,350	2,200	2,100
District 77.....	7	5,506	358	492	218	1,190	-----	2,543	-----	705	12,158	1,900		

AGRICULTURE—MONTANA

NUMBER OF FARMS, FARM ACREAGE, AND SPECIFIED FARM VALUES, BY COUNTIES AND MINOR CIVIL DIVISIONS: 1930—Continued

COUNTY AND MINOR CIVIL DIVISION	Number of farms April 1, 1930	ALL LAND IN FARMS, APRIL 1, 1930, CLASSIFIED ACCORDING TO USE IN 1929								SPECIFIED FARM VALUES, APRIL 1, 1930				
		All land in farms (acres)	Crop land			Pasture land			Wood-land not used for pasture (acres)	All other land in farms (acres)	Farm land and buildings (dollars)	All farm buildings (dollars)	Farmers' dwellings (dollars)	Farm implements and machinery (dollars)
			Crops harvested (acres)	Crop failure (acres)	Idle or fallow (acres)	Plow-able (acres)	Wood-land (acres)	All other (acres)						
<b>Park County</b> .....	<b>656</b>	<b>701,373</b>	<b>55,779</b>	<b>5,899</b>	<b>27,175</b>	<b>24,437</b>	<b>41,075</b>	<b>508,298</b>	<b>2,275</b>	<b>8,394</b>	<b>10,210,500</b>	<b>1,752,135</b>	<b>878,995</b>	<b>703,374</b>
Dist. 1, Miner.....	13	14,392	1,835	5	65	143	1,835	10,607	50	46	190,215	29,950	16,975	8,487
Dist. 2, Richland.....	18	24,209	2,147	60	524	143	1,176	19,925	80	184	297,120	54,890	80,905	14,855
Dist. 4, Livingston.....	61	42,479	2,267	79	54	1,312	290	38,296	181	181	601,102	169,085	104,590	29,282
Dist. 5, Pine Ridge.....	3	1,841	195	78	215	100	421	2,000	7	7	26,000	6,300	1,300	1,690
Dist. 6, Snake Creek.....	12	5,650	1,042	182	162	55	1,074	3,074	61	61	145,900	24,400	10,850	19,725
Dist. 7, Gardiner.....	7	2,790	382	2	109	100	2,263	5,598	13	13	52,740	10,440	5,100	1,875
Dist. 8, Chico.....	9	10,504	698	4	20	324	9,103	5,598	355	355	174,100	25,750	9,800	9,100
Dist. 10, Rosedale.....	12	8,148	1,720	91	46	10	521	5,598	162	162	181,000	54,600	26,810	19,450
Dist. 11, Hawkwood.....	6	814	178	1	40	110	430	56	25	25	25,205	8,900	4,100	3,000
Dist. 12, Elton.....	7	16,573	995	100	160	160	14,900	13,800	4	4	138,070	43,200	19,200	13,000
Dist. 13, Aldridge.....	3	1,040	84	100	100	100	832	100	4	4	12,300	1,400	900	60
Dist. 14, Willow Creek.....	13	13,567	1,182	55	70	400	3,250	8,491	119	119	150,640	16,320	7,215	6,875
Dist. 15, Elk Creek.....	18	17,762	3,890	519	3,903	1,249	2,540	8,195	236	117	365,890	28,880	13,735	25,130
Dist. 16, Cowan.....	27	21,387	4,211	100	732	1,608	1,035	13,255	109	336	405,815	67,000	29,150	20,305
Dist. 17, Vink.....	5	25,243	532	25	113	230	24,341	3,880	12	12	124,684	30,400	18,550	11,290
Dist. 18, Hunters.....	5	4,630	649	20	200	20	3,880	5,394	137	137	131,350	57,000	47,450	4,900
Dist. 19, Pine Creek.....	15	8,674	1,647	40	204	29	1,153	5,394	137	137	253,500	52,800	31,400	23,275
Dist. 20, Cokedale.....	4	4,368	295	52	45	760	3,204	63	13	13	67,755	12,450	5,950	4,725
Dist. 21, Lat.....	4	11,189	1,920	256	1,705	2,000	5,237	18	68	68	198,460	21,600	10,000	13,600
Dist. 22, Summit.....	7	4,212	1,334	17	799	476	179	1,136	277	277	98,700	12,400	6,050	13,800
Dist. 23, Brackett Creek.....	10	24,552	3,204	60	632	560	1,920	27,729	127	127	305,700	66,800	19,300	21,700
Dist. 24, Hoffman.....	5	9,851	1,830	110	110	6,446	2,135	40	90	90	78,050	9,950	5,150	8,050
Dist. 25, Electric.....	5	5,367	578	25	25	100	4,648	16	16	16	77,430	18,930	8,700	4,810
Dist. 26, Palmer.....	11	19,788	1,728	3	140	1,120	2,223	5,260	135	169	169,000	34,700	12,800	10,590
Dist. 27, Courow.....	3	15,272	1,733	6	40	230	13,263	135	169	169	229,300	50,700	12,250	30,600
Dist. 28, Nesbit.....	12	26,154	1,281	30	205	23	129	23	1,500	1,500	200,245	24,550	11,350	16,810
Dist. 30, Elbow Creek.....	7	4,321	813	20	27	25	20	3,067	80	259	114,400	19,600	10,300	10,580
Dist. 31, Cottonwood.....	14	9,594	2,652	65	1,364	40	1,706	3,596	46	125	257,500	51,000	31,900	12,607
Dist. 32, Porcupine.....	9	5,098	1,647	185	1,543	33	1,630	4,068	20	194	139,800	17,250	9,875	17,890
Dist. 33, Gordon.....	13	6,783	1,111	10	395	984	4,068	20	194	194	79,455	13,740	6,550	7,850
Dist. 34, Beaver Creek.....	15	5,905	797	55	469	1,201	3,294	194	144	144	92,400	23,800	14,090	8,125
Dist. 35, Upper Rock Creek.....	8	10,207	2,062	115	1,185	152	758	5,911	60	84	221,950	16,900	8,300	13,700
Dist. 37, Myersburg.....	9	7,613	1,225	57	1,082	650	270	4,096	73	73	137,200	28,000	13,500	6,233
Dist. 39, Mill Creek Flat.....	23	7,528	1,585	94	53	510	30	5,058	198	198	191,540	40,450	23,900	13,760
Dist. 41, Clyde Park.....	29	18,121	5,178	295	3,183	513	2,388	5,320	69	1,045	490,310	79,080	44,050	38,220
Dist. 42, Upper Mill Creek.....	10	9,787	793	267	65	240	8,492	720	27	27	123,500	25,800	10,000	6,580
Dist. 44, Canyon Creek.....	5	2,080	485	83	180	35	1,180	720	27	27	45,000	6,100	2,100	1,300
Dist. 45, Urbach.....	10	5,754	802	40	110	45	4,724	33	33	33	51,500	24,150	11,600	4,845
Dist. 46, Potter Basin.....	8	24,480	943	242	666	500	1,706	21,917	52	52	129,500	17,100	7,900	3,535
Dist. 47, Dalley.....	18	24,443	1,119	17	330	150	280	22,443	84	84	255,200	28,650	12,850	5,125
Dist. 48, Horse Creek.....	14	12,899	2,834	172	1,217	1,657	595	6,242	83	83	250,106	41,950	25,400	18,355
Dist. 49, Mission.....	6	7,543	1,097	2,184	366	1,545	310	355	6,063	141	121,250	30,000	14,300	7,450
Dist. 50, Pleasant View.....	13	7,966	2,284	366	1,545	310	80	3,120	79	79	202,450	12,100	5,400	5,040
Dist. 51, Fall Creek.....	8	12,866	881	100	151	115	115	11,415	125	125	114,680	17,100	5,400	5,040
Dist. 53, Wilsall.....	36	41,478	7,390	1,196	3,043	1,051	1,505	26,467	326	326	642,100	77,050	38,350	57,200
Dist. 54, Emigrant.....	4	2,843	330	16	30	65	1,060	14,225	463	463	119,900	13,400	6,150	8,050
Dist. 56, West Boulder.....	10	17,808	1,355	16	39	230	435	1,060	14,225	463	119,900	13,400	6,150	8,050
Dist. 57, Crazy Mountain.....	5	18,389	1,091	23	411	3,323	920	12,812	70	70	156,820	15,100	8,550	11,275
Dist. 58, Caribou.....	4	5,953	245	40	85	40	4,480	10	13	13	65,200	7,000	2,200	5,600
Dist. 59, Haymond.....	8	12,964	723	84	365	10	11,133	60	60	60	162,312	21,380	12,300	8,100
Dist. 60, Chinaber Basin.....	7	4,669	455	40	40	40	4,174	20	20	20	74,280	10,350	3,625	6,850
Dist. 61, Locke Creek.....	6	3,400	429	22	45	122	2,647	5	130	130	26,000	4,200	2,400	8,945
Dist. 62, Antelope.....	5	14,060	1,902	430	758	470	11,047	53	53	53	181,300	15,900	5,400	4,325
Dist. 65, Deep Creek.....	10	2,711	633	113	23	99	467	1,208	25	143	95,500	23,300	8,550	10,600
Dist. 67, Cedar Creek.....	4	5,416	483	200	40	6	4,646	41	41	41	149,200	54,800	10,850	7,600
Dist. 68, Green.....	7	5,097	1,563	370	592	135	450	1,816	131	40	153,545	12,950	9,000	9,775
Dist. 69, Pepper.....	8	8,203	2,125	132	593	635	466	4,145	107	107	155,600	16,500	8,050	15,650
Dist. 70, Upper Mission.....	11	5,611	561	85	389	57	4,805	57	14	14	92,025	21,450	14,750	10,630
Unorganized territory.....	4	543	111	1	50	377	104	1	1	1	13,650	3,800	1,100	1,100
All other minor civil divs. (3).....	13	27,687	1,718	223	140	360	480	24,327	330	109	137,730	20,350	9,125	13,210
<b>Petroleum County</b> .....	<b>363</b>	<b>375,149</b>	<b>50,181</b>	<b>10,104</b>	<b>22,313</b>	<b>60,484</b>	<b>7,786</b>	<b>215,061</b>	<b>169</b>	<b>9,081</b>	<b>3,051,230</b>	<b>418,011</b>	<b>188,475</b>	<b>370,075</b>
District 4.....	8	6,784	1,220	207	665	1,270	3,880	42	42	42	58,904	9,100	4,325	12,600
District 26.....	31	30,732	5,857	961	1,382	6,719	15,753	490	490	490	310,525	45,975	15,115	35,633
District 36.....	9	12,015	1,534	540	269	875	7,229	85	143	143	103,015	10,960	5,550	9,000
District 78.....	7	5,255	847	200	684	374	3,112	38	38	38	38,875	6,800	3,900	5,700
District 89.....	9	9,529	2,261	175	573	2,205	4,182	113	113	113	75,630	16,400	7,550	13,317
District 106.....	9	11,398	1,337	610	299	939	7,067	1,046	1,046	1,046	93,300	12,250	6,700	16,260
District 107.....	6	4,698	219	140	110	340	180	3,067	46	46	39,450	2,800	1,575	3,800
District 121.....	25	20,850	3,064	748	2,992	4,085	215	7,742	20	1,354	237,080	20,720	10,050	31,925
District 122.....	6	7,290	1,358	43	1,010	748	3,807	3,807	20	20	50,980	3,700	1,850	6,675
District 124.....	14	10,439	1,273	110	15	226	1,667	6,978	169	169	64,871	8,800	4,000	7,045
District 128.....	6</													



# AGRICULTURE—MONTANA

365

NUMBER OF FARMS, FARM ACREAGE, AND SPECIFIED FARM VALUES, BY COUNTIES AND MINOR CIVIL DIVISIONS: 1930—Continued

COUNTY AND MINOR CIVIL DIVISION	Number of farms April 1, 1930	ALL LAND IN FARMS, APRIL 1, 1930, CLASSIFIED ACCORDING TO USE IN 1929							SPECIFIED FARM VALUES, APRIL 1, 1930					
		All land in farms (acres)	Crop land			Pasture land			Wood-land not used for pasture (acres)	All other land in farms (acres)	Farm land and buildings (dollars)	All farm buildings (dollars)	Farmers' dwellings (dollars)	Farm implements and machinery (dollars)
			Crops harvested (acres)	Crop failure (acres)	Idle or fallow (acres)	Plow-able (acres)	Wood-land (acres)	All other (acres)						
<b>Phillips County</b> .....	<b>1,476</b>	<b>1,515,119</b>	<b>195,797</b>	<b>29,256</b>	<b>78,935</b>	<b>109,190</b>	<b>15,648</b>	<b>1,017,575</b>	<b>3,938</b>	<b>61,780</b>	<b>10,999,512</b>	<b>1,560,651</b>	<b>750,970</b>	<b>1,846,55</b>
Dist. 1, Little Jewel.....	13	14,280	1,380	525	1,980	1,210		8,955		230	93,880	11,600	6,100	8,025
Dist. 2, Dodson.....	80	79,595	15,033	2,641	5,768	7,715	220	45,265		2,263	785,290	110,950	60,900	133,445
Dist. 3, Wagner.....	30	15,677	4,184	800	1,520	2,090	40	1,417	40	8,577	165,320	25,985	14,800	41,600
Dist. 4, South Wagner.....	62	29,028	8,397	374	2,890	3,679	930	2,576	130	10,082	368,600	59,225	33,325	68,675
Dist. 5, Zortman.....	82	258,522	18,731	377	3,228	16,676		217,439		2,071	1,445,851	109,745	37,680	111,050
Dist. 6, Grouse Gulch.....	59	89,628	4,630	420	1,353	2,894	2,484	76,787		1,080	475,975	89,838	22,975	54,135
Dist. 7, Landusky.....	21	22,406	3,376	214	90	2,175	1,483	16,567		500	89,482	14,050	5,700	17,000
Dist. 8, Wilson.....	16	15,134	3,193	20	1,445	1,620		8,562		354	128,500	16,300	9,050	22,900
Dist. 9, Cowan.....	41	40,320	2,517	688	473	5,987	824	28,861		984	229,002	33,980	20,665	21,600
Dist. 10, Whitewater.....	25	24,817	3,017	478	1,243	2,876	216	16,443		50	200,050	29,730	13,550	47,000
Dist. 11, North Saco.....	70	65,562	7,424	2,151	3,401	5,224		63,431		898	508,900	59,125	28,900	121,725
Dist. 12, Saco.....	80	86,952	10,609	2,232	4,819	3,548	1,703	48,995	280	611	698,045	103,140	59,175	87,405
Dist. 13, Leedy.....	33	34,314	1,811	392	360	698		25,088		71	151,270	6,365	3,040	19,265
Dist. 14, Malta.....	76	54,938	10,237	1,408	2,451	398		37,384		1,770	628,760	97,795	45,330	89,261
Dist. 15, Lafond.....	6	4,244	769		145			3,167		193	56,650	12,608	9,600	10,800
Dist. 16, Black Coulee.....	15	14,696	2,913	403	1,550	4,171		793		4,896	160,438	41,750	13,625	36,675
Dist. 17, Strater.....	37	19,219	2,959	964	1,613	5,224	10	3,183		5,256	261,496	55,650	26,900	30,485
Dist. 18, South Malta.....	31	25,485	4,458	845	2,295	4,009	910	12,130		848	224,140	41,460	23,985	51,000
Dist. 19, Woody Island.....	18	32,039	2,193	318	450	3,000		28,542		1,654	109,390	11,050	5,150	18,790
Dist. 20, Austin.....	35	38,856	8,102	473	2,900	4,399		30,193	10	4,767	409,446	47,005	17,900	82,665
Dist. 21, Circle Diamond.....	16	13,077	1,615	260	285	4,616		1,594		101,770	17,110	7,290	13,925	
Dist. 22, Neilson.....	60	31,218	5,717	80	1,972	910		22,932		4,597	173,205	22,850	11,550	27,475
Dist. 23, Beaver Creek.....	31	35,472	3,478	1,624	1,721	252	692	26,036	728	51	242,080	24,825	13,025	34,129
Dist. 24.....	23	24,691	1,828	110	610			21,601		242	85,500	17,050	8,275	25,550
Dist. 25, Caldwell.....	15	11,923	2,337	53	1,336	90		7,990		277	90,785	9,530	4,185	25,650
Dist. 26, Brookside.....	29	21,192	1,988	526	2,201	2,004		13,424		1,989	119,335	12,850	8,025	25,670
Dist. 27, Content.....	28	32,677	4,462	837	1,023	4,281		30,311		761	204,319	33,020	14,865	32,810
Dist. 28, Raymond.....	11	6,812	1,055	342	304	1,622		2,536		53	59,652	7,675	3,900	16,370
Dist. 29, Bowdoin.....	34	25,240	4,230	2,361	1,496	2,311	250	9,880	1,678	3,634	229,780	35,755	17,215	35,835
Dist. 30, Lovejoy.....	7	14,517	1,001	523	400	40		12,481		72	82,985	11,600	5,900	12,300
Dist. 31, Lost Lake.....	16	14,400	1,711	652	969	3,156		7,612	335	565	77,600	14,800	8,100	19,160
Dist. 32, West Wagner.....	15	16,346	2,246	405	1,330	1,635		10,329		404	109,400	19,325	10,120	13,180
Dist. 33, Grove Coulee.....	12	11,440	1,243	196	868	2,938		7,023		82	56,400	9,375	4,200	14,950
Dist. 34, Lenoir.....	8	6,840	875	115	159	1,120		4,286		185	46,700	2,700	1,200	4,660
Dist. 35.....	12	16,811	1,720	212	1,740	1,260		12,728		151	113,705	18,500	8,100	10,700
Dist. 36, Greve.....	71	55,209	7,022	251	3,846	270		39,931	560	2,740	238,656	61,000	29,995	60,130
Dist. 37, Whitewater.....	27	18,719	3,588	276	3,588	806		11,651	350	226	185,135	34,800	17,525	37,775
Dist. 38, Harb.....	32	20,700	4,293	968	3,562	250		17,196		434	261,200	44,625	27,975	58,965
Dist. 39, Cottonwood.....	12	17,820	2,488	553	1,690	2,570		9,715		404	143,700	17,300	9,900	23,950
Dist. 40, Hartmanson.....	20	32,608	5,872	536	1,445	5,022		19,324		201	247,500	43,175	19,425	54,890
Dist. 41, Sun Prairie.....	21	23,329	2,432	697	1,438	598		18,912	202	50	109,505	16,000	9,940	24,600
Dist. 42, Whitewater.....	17	11,080	2,275	101	1,359	310		6,837		138	109,810	10,950	4,200	22,095
Dist. 43, Tucker.....	5	3,070	792	50	432			1,729		17	25,100	4,360	2,060	15,550
Dist. 44, Waleston.....	80	22,079	4,437	822	2,540	2,600		11,116		563	151,890	21,880	11,575	42,050
Dist. 45, Nelson.....	29	15,633	3,860	181	2,118	130		8,374	214	739	106,175	14,775	7,475	23,000
Dist. 46, Mount Hope.....	40	27,173	5,843	699	2,061	521		17,670	5	374	281,600	49,250	26,490	84,400
Dist. 47, Donovan.....	14	11,428	1,482	9	358	365		9,012		201	86,650	8,480	5,410	14,975
<b>Pondera County</b> .....	<b>819</b>	<b>688,410</b>	<b>177,604</b>	<b>5,582</b>	<b>193,337</b>	<b>101,871</b>	<b>568</b>	<b>259,568</b>	<b>87</b>	<b>17,787</b>	<b>13,551,684</b>	<b>1,567,210</b>	<b>795,980</b>	<b>1,713,857</b>
Dist. 2, Dupuyer.....	61	54,780	9,009		5,757	7,184		31,329		601	652,325	93,050	46,065	59,800
Dist. 3, Rowekamp.....	15	8,370	3,081		1,902	1,559		1,653		175	234,300	26,900	14,200	38,570
Dist. 4, Farris.....	30	23,902	7,567	470	5,067	7,065		3,168		505	377,940	48,320	24,520	63,225
Dist. 5, Munyon.....	15	5,731	2,166	20	1,304	390		1,618		233	170,180	14,325	8,100	23,535
Dist. 6, Ewchart.....	12	9,510	2,950		2,185	765		3,447		133	140,910	22,400	13,300	31,850
Dist. 7, Lone Tree.....	17	9,611	2,254	12	1,959	2,142		2,426	80	738	153,140	20,460	8,600	15,385
Dist. 8, Manson.....	20	8,674	3,036	178	1,723	2,066		2,666		665	285,100	37,275	18,800	33,100
Dist. 10, Conrad.....	163	84,359	26,845	1,257	17,557	13,976	12	22,313		2,395	2,578,660	318,590	163,150	268,383
Dist. 11, Fish Lake.....	49	24,356	2,383	146	141	808	245	808		203	204,909	40,140	20,925	18,822
Dist. 12, Pioneer.....	14	7,712	2,475		1,940	594		2,496		207	295,040	32,060	14,175	32,750
Dist. 13, Birch Creek.....	61	111,419	10,587	250	5,692	8,186		85,995		735	810,416	82,600	34,625	81,611
Dist. 18, Valler.....	119	56,160	22,359	748	14,641	4,404	200	11,421		2,377	1,837,285	228,475	113,975	226,398
Dist. 19, Brady.....	19	51,396	15,564	235	14,271	4,731		15,735		860	1,331,650	91,355	55,860	149,945
Dist. 24, Moulton.....	12	13,240	6,137		4,166	1,105		1,626		406	208,581	20,580	7,975	68,105
Dist. 31, Brownell.....	19	19,857	4,970	80	4,232	1,340		8,663		572	342,750	30,500	13,300	45,350
Dist. 34, Ledger.....	19	15,380	3,740	67	2,716	4,914		3,723		220	337,520	44,800	18,075	36,645
Dist. 36, Erickson.....	15	12,890	2,697	8	2,681	2,658		4,674		172	329,900	49,450	26,050	34,378
Dist. 42, Midway.....	25	22,007	7,461	552	7,001	1,127		5,416		450	509,575	51,230	31,450	77,189
Dist. 43, Berland.....	38	22,012	7,551	141	5,360	6,759		5,673		528	526,010	62,225	33,150	80,748
Dist. 52, Red Bridge.....	10	6,683	2,046		1,360	887		1,643		147	110,610	18,000	6,600	22,150
Dist. 54, Fowler.....	10	6,247	1,765		909	224		2,924		425	128,920	8,100	4,725	18,150
Dist. 57, Abbot Lake.....	25	10,949	4,255	141	2,726	1,513		1,580		794	295,170	28,470	14,235	33,460
Dist. 64, Christenson.....	9	14,780	2,446											

NUMBER OF FARMS, FARM ACREAGE, AND SPECIFIED FARM VALUES, BY COUNTIES AND MINOR CIVIL DIVISIONS: 1930—Continued

COUNTY AND MINOR CIVIL DIVISION	Number of farms April 1, 1930	ALL LAND IN FARMS, APRIL 1, 1930, CLASSIFIED ACCORDING TO USE IN 1929									SPECIFIED FARM VALUES, APRIL 1, 1930				
		All land in farms (acres)	Crop land				Pasture land			Wood-land not used for pasture (acres)	All other land in farms (acres)	Farm land and buildings (dollars)	All farm buildings (dollars)	Farmers' dwellings (dollars)	Farm implements and machinery (dollars)
			Crops harvested (acres)	Crop failure (acres)	Idle or fallow (acres)	Flow-able (acres)	Wood-land (acres)	All other (acres)							
<b>Powder River County—Continued.</b>															
Dist. 28, Mizpah	61	74,581	10,913	688	472	22,317		39,858		338	750,647	48,000	34,615	85,450	
Dist. 29, Stacy	34	39,682	4,532	20	306	5,302	1,358	24,724	450	2,990	450,010	39,040	21,140	33,475	
Dist. 30	11	7,696	1,286			145	1,711	4,430		64	79,110	12,850	6,250	8,000	
Dist. 32, Willow Crossing	34	23,158	4,236	90	17	4,074	592	23,845	5	270	298,330	31,900	18,000	22,826	
Dist. 60, Billup	23	27,858	1,878	10	60	979		24,034		157	85,322	18,925	10,850	14,715	
Dist. 65	28	35,292	1,948	179	110	4,482	2,978	25,383		212	187,318	19,800	7,725	18,985	
Dist. 73, Indian Creek	25	22,535	2,791	62	45	3,680	2,634	15,106		448	217,230	30,250	24,950	23,125	
Dist. 78, Alfred Roe	31	30,702	5,535	450	320	8,984	691	21,304		90	334,500	39,650	28,850	29,220	
Dist. 79, Broadus	45	37,185	4,745	90	195	8,804	125	25,101		184	277,860	37,400	21,800	40,817	
Dist. 81, Broadus	23	40,816	2,658	221	709	6,296	1,417	29,541	40	626	289,837	24,575	11,075	15,875	
Dist. 84, Mitchell	35	37,829	5,971	183	394	3,259	18,607	10,280	500	626	289,837	24,575	11,075	15,875	
Dist. 85, Bowers Creek	9	16,918	3,794	74		3,516		12,406		128	71,879	17,300	12,650	37,825	
Dist. 87, Anderson	21	21,124	3,118	10	217	1,222		16,266		291	187,700	31,650	14,050	26,745	
Dist. 88, Reder	24	51,495	1,897	216		4,385	5,366	39,626		89	211,880	32,750	16,345	17,855	
Dist. 89, Bottles	20	14,077	1,628	25		644	952	10,718		39	89,910	13,205	6,165	10,275	
Dist. 90, Little Pumpkin	13	36,514	4,081		222	4,875	2,945	24,209		92	273,955	38,700	20,150	16,875	
Dist. 91	50	47,132	5,337	239	385	9,609	1,682	25,881	100	3,879	383,560	38,620	10,560	49,250	
Dist. 92, Pinto	13	20,956	1,171	15		405		19,343		22	87,336	19,445	10,840	6,080	
Dist. 93	14	21,371	1,739	30	20	2,548	325	16,524		195	187,720	17,950	11,630	18,127	
Dist. 94	32	61,822	6,707	429	329	11,117	717	41,578		945	461,605	38,060	21,205	60,245	
Joint dist. 2, Powderville	24	26,803	1,679		40	4,173	280	30,631			141,540	17,875	7,900	16,165	
Joint dist. 76, Coalwood	25	27,722	5,983	395	307	5,562		15,333		172	295,030	30,780	24,425	43,112	
Joint dist. 77, Cross	25	17,287	5,603	43	412	2,781		8,112		286	173,100	10,705	5,170	26,950	
<b>Powell County</b>	<b>343</b>	<b>736,698</b>	<b>75,522</b>	<b>2,774</b>	<b>8,480</b>	<b>33,601</b>	<b>163,802</b>	<b>438,440</b>	<b>1,556</b>	<b>11,543</b>	<b>7,556,408</b>	<b>1,208,472</b>	<b>567,135</b>	<b>519,783</b>	
Golden Creek township	124	174,944	23,898	353	2,533	13,562	9,441	123,159	16	2,072	2,651,797	474,110	214,650	183,373	
Lincoln township	58	121,478	7,898	868	1,743	6,872	21,414	79,592	375	2,756	1,046,314	158,150	74,350	76,869	
Monture township	56	249,276	23,037	674	1,733	10,004	78,618	131,443	153	3,594	2,002,040	260,000	121,010	125,996	
Ophir township	55	90,971	7,362	740	839	2,703	35,355	32,288	1,012	672	788,880	97,900	48,050	60,390	
<b>Prairie County</b>	<b>559</b>	<b>722,187</b>	<b>141,736</b>	<b>7,111</b>	<b>14,373</b>	<b>128,281</b>	<b>1,210</b>	<b>418,564</b>	<b>2,216</b>	<b>17,678</b>	<b>5,953,249</b>	<b>829,707</b>	<b>420,895</b>	<b>684,008</b>	
Dist. 2, Blatchford	4	4,591	740	40	170	840		2,683		28	33,886	3,000	1,800	2,620	
Dist. 3, Zero	6	11,853	1,948	280	120	440		8,770		295	81,620	12,000	6,300	8,300	
Dist. 4, Sheep Mountain	10	8,320	2,397	177	727			5,154		65	69,060	11,600	8,050	13,113	
Dist. 6, Olanda	16	20,026	4,532	165	815	2,930		11,232	7	345	191,450	18,850	9,100	22,950	
Dist. 7, Washington	17	15,269	3,851	601	114	3,089		6,133	705	776	119,988	11,748	6,188	16,600	
Dist. 8, Rundel	7	16,800	1,577		125	4,272		10,816		10	99,190	11,850	7,150	5,530	
Dist. 9	9	13,597	1,131	138	65	2,475		9,730		55	74,430	4,800	2,375	2,760	
Dist. 10, Cottonwood	16	12,917	3,072	30	41	1,050		8,204	100	120	121,200	13,750	9,000	11,880	
Dist. 12, X. I. T.	7	26,978	2,800	506	280	2,025		21,342		25	110,510	11,945	3,150	8,040	
Dist. 13, Cabin Creek	15	35,176	4,304	40	260	8,336		10,803		108	270,050	16,850	9,775	19,450	
Dist. 20, Fallon	29	50,329	14,227	68	1,534	4,177	32	29,817	247	407	615,028	59,325	34,200	51,357	
Dist. 21, Midred	28	28,524	6,396	123	265	5,596		16,378	10	1,784	245,000	36,900	22,075	26,050	
Dist. 44, Bad Route	26	22,888	6,364	105	636	2,515		12,855	3	360	236,905	29,785	12,475	34,450	
Dist. 47, Spring Creek	58	68,396	18,695	219	3,233	9,297		36,445	8	498	659,825	107,425	48,725	91,960	
Dist. 54, Cedar Creek	10	23,263	1,365	80	55	3,126		18,486		121	117,266	9,790	5,950	5,850	
Dist. 58, Pine Hills	11	13,989	2,845		561	1,565	285	5,169		2,945	85,300	10,000	7,125	19,425	
Dist. 59, Saugus	16	14,884	499		162	4,179		10,028		106	83,328	9,650	6,885	6,025	
Dist. 64, Hazel	12	15,234	2,392		62	5,240		7,470		70	88,820	13,380	4,490	7,325	
Dist. 93, Three Buttes	17	28,949	5,951	262	210	5,295	435	16,410		377	233,600	23,950	12,000	19,560	
Dist. 94, Goodview	11	10,563	2,288	45	435	420		7,306		69	88,920	17,650	11,350	12,255	
Dist. 108, Hedstrum	16	16,269	5,227	117	362	3,719		6,698		146	197,504	40,759	18,150	22,540	
Dist. 109, Graber	8	26,567	2,175	65	122	4,755		19,450			179,550	20,220	9,350	11,325	
Dist. 114, Brackett	7	5,789	730	159	75	769		3,976		60	41,480	6,325	3,775	2,787	
Dist. 117, Cherry Creek	27	61,487	9,739	1,109	525	19,619		29,916		591	398,355	60,910	20,620	60,040	
Dist. 118, Crow Rock	13	21,134	2,826	1,136	1,912	4,790	105	10,364		1	163,724	13,900	7,350	15,830	
Dist. 119	18	24,360	4,581	248	1,012	5,295	210	12,319	150	445	205,900	27,300	13,650	23,325	
Dist. 120	10	31,626	3,495	305	240	6,310		16,427	548	4,598	187,640	20,500	14,750	15,115	
Joint dist. 3, Terry	09	81,110	22,202	916	952	5,851	123	44,910	8	3,148	853,215	184,825	102,210	112,996	
Joint dist. 42, Whitney Creek	4	4,360	1,600	60	810			1,860		30	39,400	3,950	6,800	6,800	
Joint dist. 74, Fallon Creek	11	8,954	1,800	90	10	810		5,724		430	61,830	10,400	4,000	6,950	
<b>Ravalli County</b>	<b>1,286</b>	<b>292,172</b>	<b>69,584</b>	<b>1,559</b>	<b>6,538</b>	<b>28,663</b>	<b>34,291</b>	<b>136,242</b>	<b>4,602</b>	<b>10,508</b>	<b>11,778,434</b>	<b>3,245,847</b>	<b>1,795,580</b>	<b>808,334</b>	
Township 1, Edwards	129	51,203	9,759	109	67	3,548	9,055	25,472	1,490	1,676	1,702,607	451,707	147,150	140,388	
Township 2, Ward	363	78,932	13,498	71	929	10,310	3,959	45,863	792	1,818	2,779,890	749,040	441,640	128,280	
Township 3, Corvallis	434	69,533	22,827	194	2,221	7,309	13,149	20,193	1,136	2,504	3,601,397	1,117,495	651,795	261,796	
Township 4, Stevens	369	94,504	23,499	1,179	3,600	7,696	8,128	44,714	1,184	4,504	3,334,540	927,005	554,995	278,870	
<b>Richland County</b>	<b>1,341</b>	<b>965,782</b>	<b>279,275</b>	<b>9,999</b>	<b>74,904</b>	<b>92,605</b>	<b>9,166</b>	<b>409,894</b>	<b>1,579</b>	<b>28,348</b>	<b>11,957,470</b>	<b>2,323,855</b>	<b>1,236,680</b>	<b>1,921,078</b>	
District 1	22	14,830	5,509	210	1,642	4,268		2,854		216	190,390	36,750	19,605	32,525	
District 2	6	12,336	1,190	870	442			9,772		56	117,080	9,100	6,250	8,250	
District 3	8	4,865	2,060		516	370		1,710		79	70,150	15,850	9,400	16,650	
District 4	18	4,478	1,999	434		142		1,548		257	138,020	29,200	18,450	23,585	
District 5	71	26,350	6,419	90	433	1,250	98	16,735	30	374	823,650	168,875	90,105	87,530	
District 6	9	9,288	2,095		802	250		6,119	290	100	114,740	14,900	7,075	11,100	
D															

# AGRICULTURE—MONTANA

367

NUMBER OF FARMS, FARM ACREAGE, AND SPECIFIED FARM VALUES, BY COUNTIES AND MINOR CIVIL DIVISIONS: 1930—Continued

COUNTY AND MINOR CIVIL DIVISION	Number of farms April 1, 1930	ALL LAND IN FARMS, APRIL 1, 1930, CLASSIFIED ACCORDING TO USE IN 1929							SPECIFIED FARM VALUES, APRIL 1, 1930				
		Crop land			Pasture land			Wood-land not used for pasture	All other land in farms	Farm land and buildings	All farm buildings	Farmers' dwellings	Farm implements and machinery
		All land in farms	Crops harvested	Crop failure	Idle or fallow	Plow-able	Wood-land						
(acres)	(acres)	(acres)	(acres)	(acres)	(acres)	(acres)	(acres)	(acres)	(dollars)	(dollars)	(dollars)	(dollars)	
<b>Richland County—Continued.</b>													
District 17	16	8,433	1,762	422	192	2,045	349	5,361	347	68,180	12,725	8,700	12,555
District 18	19	9,545	2,277	179	785	2,045		4,088	173	88,530	16,075	7,125	17,450
District 19	9	5,280	1,620		364	1,317		1,853	120	38,100	13,200	9,150	12,127
District 20	8	5,608	2,341		440	341		1,280	791	51,920	9,300	6,700	21,175
District 21	35	32,243	4,533	265	618	7,950	1,757	14,721	165	295,635	56,700	30,135	33,175
District 22	22	11,640	4,899	82	1,820	695	80	2,099	496	225,000	65,500	28,000	24,510
District 23	11	6,637	1,950	12	814	1,614		2,069	159	80,500	25,500	13,390	6,045
District 24	11	8,898	3,999		1,215	1,000		2,482	197	137,670	37,800	18,700	29,223
District 25	11	8,898	3,999		1,215	1,000		2,482	197	137,670	37,800	18,700	29,223
District 26	11	8,898	3,999		1,215	1,000		2,482	197	137,670	37,800	18,700	29,223
District 27	12	9,770	2,577		1,215	1,000		2,482	197	137,670	37,800	18,700	29,223
District 28	10	9,280	4,269		1,680	1,000	51	4,433	359	101,708	24,300	13,600	23,930
District 29	18	14,638	3,612	90	1,480	1,035		3,377	918	153,980	30,400	14,400	30,300
District 30	24	7,484	2,460	91	1,480	2,002	410	5,834	535	208,610	33,810	16,350	37,980
District 31	19	9,905	4,182	15	1,241	619	105	4,150	69	176,197	47,350	28,565	20,220
District 32	12	12,020	3,584	14	779	895		3,717	131	172,420	36,500	18,985	34,700
District 33	13	12,409	3,297	52	892	250		6,297	460	90,840	10,300	4,300	15,100
District 34	16	8,250	2,529	127	654	1,080		6,117	1,661	140,820	14,650	6,700	24,050
District 35	28	6,813	2,747	162	347	196	150	3,143	142	81,850	13,050	6,300	19,390
District 36	9	11,310	2,160	18	600	120		8,302	140	182,765	26,350	11,000	19,235
District 37	9	6,908	2,935	15	824	1,063		1,853	218	117,658	30,100	5,500	11,000
District 38	8	5,204	1,724	220	298	20		2,601	41	55,000	14,850	14,850	19,329
District 39	14	7,410	3,048	52	1,632	557		1,833	95	109,350	36,100	7,150	28,125
District 40	13	6,000	2,391		890	1,049		1,597	73	75,000	12,050	7,910	9,522
District 41	12	7,880	3,740	65	1,415	1,235		1,237	188	109,900	18,750	8,950	32,250
District 42	12	10,910	2,054	157	637	1,410	795	5,304	553	82,795	14,400	7,150	16,400
District 43	6	2,880	1,014	40	509	245		4,490	582	39,530	9,200	5,600	8,700
District 44	11	9,870	3,548	461	818	1,459		3,210	574	107,450	26,500	9,450	22,575
District 45	11	6,869	2,199		1,141	498		2,870	461	98,620	17,225	6,750	14,920
District 46	13	9,183	4,359	70	1,000	2,021		1,347	386	143,800	21,250	13,550	37,365
District 47	20	4,221	2,553	46	84	125	140	1,133	60	146,540	29,200	14,500	24,125
District 48	7	5,700	1,678		398	1,160		2,069	455	62,700	12,300	6,050	8,950
District 49	13	17,486	5,322	77	950	1,150		9,770	17	210,910	11,900	7,950	33,790
District 50	8	6,975	1,563		522	1,150		3,810	105	49,150	4,500	3,750	9,290
District 51	11	7,800	2,237	90	290	580		4,232	271	90,100	32,800	19,700	13,025
District 52	12	6,986	2,491	70	373	100		3,382	20	85,904	16,500	7,250	18,900
District 53	7	5,670	2,564		881	435		1,677	113	85,260	18,000	8,150	23,750
District 54	9	3,840	1,572	50	500	483		1,229	106	57,180	14,200	8,400	14,050
District 55	9	4,818	2,469		370			1,851	126	72,600	14,700	8,400	13,100
District 56	14	7,928	3,461	80	610	830		1,879	151	95,400	17,300	8,350	15,900
District 57	14	12,000	3,172	99	1,179	455		3,153	3	106,660	27,350	15,400	14,690
District 58	20	10,640	3,643	225	496	1,080		6,457	13	137,400	23,450	14,700	21,835
District 59	5	8,164	3,790		861	685		3,696	35	147,940	12,950	8,450	15,750
District 60	21	16,898	3,167	149	2,167	5,044	750	9,286	127	95,098	24,000	14,800	22,625
District 61	14	14,901	3,458	10	770	883		4,282	439	183,490	32,200	17,400	34,200
District 62	17	13,467	4,758	203	1,062	1,124		5,543	212	127,510	20,200	11,800	20,700
District 63	8	6,070	1,501		845	686		3,841	777	129,290	25,815	13,500	32,025
District 64	8	8,106	1,806	50	505	68	240	5,172	347	53,250	22,200	10,300	20,450
District 65	13	9,640	3,085	160	713	1,775		3,667	240	72,930	22,100	14,600	15,000
District 66	9	5,960	967	240	257	450		3,005	241	48,330	16,600	9,350	22,757
District 67	11	6,440	2,689	80	1,149	965		1,357	200	97,900	26,800	10,000	6,680
District 68	13	21,081	4,875	35	744	1,671	498	12,940	137	181,156	27,450	10,475	21,890
District 69	11	8,411	2,460	60	1,122	496	64	3,969	4	146,133	29,075	14,000	32,210
District 70	18	9,289	3,994	55	1,118	334		3,750	38	145,200	24,825	13,825	19,335
District 71	17	17,712	2,715	134	619	1,684	3	11,421	1,134	123,340	22,000	10,700	21,650
District 72	15	9,800	3,463	96	1,640	256		4,225	26	153,470	29,300	16,150	21,650
District 73	8	10,911	2,475	200	1,025	2,517		4,484	212	97,380	13,000	6,300	19,575
District 74	5	6,718	2,069	28	450	245		3,870	56	84,540	13,500	8,200	13,200
District 75	15	12,714	5,161	203	1,140	28		5,378	806	175,970	38,300	19,100	36,800
District 76	12	7,042	2,151	37	675	752		3,945	82	92,870	11,665	4,300	14,985
District 77	11	8,640	1,317	90	545	995		5,529	164	76,800	10,000	5,075	8,305
District 78	11	7,989	4,307	110	1,100	618	20	964	870	151,410	30,900	16,400	23,816
District 79	11	9,681	4,383	140	1,065	1,350		3,886	157	104,855	22,850	12,400	34,779
District 80	18	13,862	3,808	30	1,035	310		8,335	339	126,500	16,450	10,350	15,100
District 81	8	12,477	2,144	75	480	350	10	9,328	80	100,935	11,950	6,400	8,225
District 82	5	3,760	804	70	100			2,620	156	38,200	4,600	2,600	3,000
District 83	17	17,467	5,610		1,440	922		8,916	579	236,390	30,900	15,350	30,100
District 84	12	11,090	5,072	45	2,108	767		2,820	248	141,160	29,050	13,050	28,275
District 85	12	11,950	2,428	30	1,572	685		7,110	125	113,685	12,550	6,450	14,225
District 86	13	9,788	3,651	351	1,672	610		3,174	330	132,810	12,600	6,900	17,825
District 87	14	17,327	3,548	110	1,385	250		11,844	199	140,880	19,850	11,000	20,775
District 88	7	11,100	1,732	10	293	230	164	8,618	3	92,123	21,975	8,600	8,825
District 89	15	18,781	5,482	250	1,260	35		11,680	154	172,580	13,950	7,500	26,600
District 90	3	8,006	244	30	30			4,230	42	13,460	6,625	3,400	1,100
Joint district 21	10	8,245	2,929	20	911			4,325	60	89,090	19,000	7,550	21,100
Joint district 29	16	8,272	1,394	165	475	165	484	5,344	65	64,545	10,675	5,800	11,970
<b>Roosevelt County</b>													
District 1	54	32,598	14,066	1,317	4,075	2,064		3,654	6,817	412,500	63,450	34,750	79,215
District 2	11	7,400	3,819		1,245	98		1,940	298	172,800	30,000	13,800	22,500
District 3	120	69,488	23,497	5,457	11,305	4,522	50	13,187	435	10,735	998,033	100,165	60,280
District 4	8	8,205	6,323	515	595	815		40	15	402	219,900	48,300	22,960
District 5	15	8,740	5,197	169	1,165	572		833	804	293,000	47,200	22,800	46,400
District 6	16	8,451	5,890		923	357		813	401	219,400	53,000	30,100	31,750
District 7	30	33,252	21,566	212	3,730	1,170	45	4,377		2,152	461,356	47,152	29,725
District 8	346	216,734	108,160	12,537	30,834	24,781	114	43,042	380	6,936	2,928,600	344,610	189,450
District 9	23	26,409	6,082	25	1,428	180	60	15,623	160	2,851	273,680	43,870	22,845
District 10	58	43,431	12,734	2,362	2,224	480	187	16,783	8,700	405,866	92,585	48,880	67,525
District 11	16	13,582	4,785	209	1,458	841	790	5,053	977	212,640	42,150	16,800	30,950
District 12	30	21,456	9,017	612	1,563	2,649	1,322	5,511	119	663	365,076	49,600	34,800
District 13	40	27,577											

AGRICULTURE—MONTANA

NUMBER OF FARMS, FARM ACREAGE, AND SPECIFIED FARM VALUES, BY COUNTIES AND MINOR CIVIL DIVISIONS: 1930—Continued

COUNTY AND MINOR CIVIL DIVISION	Number of farms April 1, 1930	ALL LAND IN FARMS, APRIL 1, 1930, CLASSIFIED ACCORDING TO USE IN 1929								SPECIFIED FARM VALUES, APRIL 1, 1930				
		All land in farms (acres)	Crop land			Pasture land			Wood-land not used for pasture (acres)	All other land in farms (acres)	Farm land and buildings (dollars)	All farm buildings (dollars)	Farmers' dwellings (dollars)	Farm implements and machinery (dollars)
			Crops harvested (acres)	Crop failure (acres)	Idle or fallow (acres)	Plow-able (acres)	Wood-land (acres)	All other (acres)						
<b>Roosevelt County—Continued.</b>														
District 18.....	55	27,094	12,063	1,315	2,581	9,051	2,061	23	384,200	48,370	24,500	57,575		
District 25.....	48	28,190	13,367	180	4,730	1,007	7,752	1,164	658,100	128,950	51,025	58,575		
District 26.....	15	9,016	4,671	200	1,414	1,594	100	376	691	215,000	41,090	21,200		
District 45.....	174	104,066	39,441	4,916	16,321	14,753	20,084	190	8,796	1,468,200	209,925	119,225		
District 55.....	6	2,020	1,319	190	395	512	20	484	81	31,185	8,300	2,250		
District 60.....	20	10,507	5,464	898	974	2,451	641	20	100	190,100	50,300	15,600		
District 62.....	21	10,018	6,511	157	1,675	843	171	661	338,200	86,500	50,600	61,248		
Joint district 24.....	6	3,570	2,398	299	200	673	60	120	49,900	17,000	9,000	12,350		
Joint district 63.....	13	7,059	3,682	55	1,532	1,377	70	109	184,075	43,600	26,500	21,450		
<b>Rosebud County</b>	<b>940</b>	<b>1,536,001</b>	<b>180,270</b>	<b>8,067</b>	<b>17,376</b>	<b>69,947</b>	<b>30,496</b>	<b>1,947,173</b>	<b>1,654</b>	<b>11,008</b>	<b>8,771,951</b>	<b>1,337,300</b>	<b>711,480</b>	<b>1,113,171</b>
Dist. 1, Rock Springs.....	36	39,254	9,846	140	1,673	9,071	16,874	1,650	195,100	20,950	15,075	47,415		
Dist. 2, Maudlin.....	29	23,316	5,681	126	684	5,305	11,294	172	176,980	23,585	8,225	24,275		
Dist. 3, Birney.....	36	77,005	5,378	60	16	4,716	66,380	455	675,173	147,950	78,900	62,524		
Dist. 4, East Fork.....	4	3,210	280	690	690	2,232	28	28	14,900	3,200	1,700	2,550		
Dist. 4, Forsyth.....	68	45,600	9,699	545	1,429	1,094	1,318	814	552,645	119,050	73,475	83,280		
Dist. 4, Salra.....	47	5,995	1,445	498	335	1,123	30	1,174	99,700	24,965	12,180	18,785		
Dist. 5, Lame Deer.....	15	84,494	4,386	70	35	1,795	1,540	1,135	449,990	44,050	22,850	30,625		
Dist. 6, Davidson.....	43	10,841	1,685	217	841	1,518	2,066	1,130	119,775	28,995	15,130	23,517		
Dist. 8, Little Porcupine.....	7	23,976	632	35	50	173	23,062	24	113,930	12,100	7,200	7,200		
Dist. 9, Anderson.....	50	42,254	4,081	216	685	1,026	35,631	438	337,700	52,175	29,425	41,270		
Dist. 10, Pleasant Hill.....	11	5,451	1,296	99	99	569	1,780	106	89,310	22,825	11,900	14,090		
Dist. 11, Rosebud.....	14	36,268	1,541	405	760	30	33,530	30	185,700	26,150	10,850	14,900		
Dist. 12, Howard.....	38	63,355	7,392	79	1,449	1,756	300	202	385,018	47,100	20,750	50,370		
Dist. 13, Salverson.....	23	12,179	3,098	300	700	688	331	311	210,770	40,950	22,250	48,720		
Dist. 14, McKay.....	14	43,413	1,344	5	282	673	41,623	179	288,580	43,900	33,150	11,105		
Dist. 15, Lee.....	22	44,139	2,757	235	326	914	20	120	320,920	28,500	18,000	32,975		
Dist. 16, Brandenburg.....	40	82,760	5,058	442	706	7,033	32	134	340,502	34,450	17,500	36,800		
Dist. 22, Bascom.....	32	40,967	3,180	465	615	6,179	2,006	236	278,245	32,475	17,100	32,380		
Dist. 23, Big Porcupine.....	21	11,961	1,911	190	345	597	143	220	134,322	18,855	13,350	23,650		
Dist. 26, Brandenburg.....	31	75,802	3,865	103	50	3,390	2,090	66	466,146	46,750	17,700	39,410		
Dist. 27, Gould.....	6	8,199	746	139	342	80	6,872	50	516,675	46,750	4,150	5,850		
Dist. 31, Sumatra.....	56	61,307	8,486	1,073	1,394	9,688	20	376	403,370	64,000	34,150	59,510		
Dist. 32, Ashland.....	10	12,243	1,650	230	2,032	1,550	6,981	10	120	105,025	13,900	6,700	18,700	
Dist. 33, Ingomar.....	40	270,626	2,535	345	230	8,015	145	157	534,910	64,310	40,350	45,815		
Dist. 34, Hathaway.....	12	11,638	1,443	50	125	547	820	52	145,700	14,250	9,375	18,320		
Dist. 35, Schulenberg.....	4	2,400	365	35	25	200	4,345	29	8,369	1,225	675	1,850		
Dist. 36, Bradbury.....	5	4,890	136	40	50	565	23,850	7	101,215	20,700	8,325	8,000		
Dist. 37, Lincoln.....	15	26,890	825	25	100	265	2	64	53,300	9,355	5,225	6,500		
Dist. 38, Sweetwater.....	10	29,943	4,661	207	430	2,026	800	139	172,960	18,875	6,575	10,675		
Dist. 42, Vanstiel.....	5	3,826	1,145	130	25	655	1,821	50	29,200	7,950	2,600	8,545		
Dist. 43, Armella Creek.....	16	20,533	1,270	39	40	40	19,116	77	123,012	21,100	13,700	14,950		
Dist. 44, Thurlow.....	27	58,264	3,348	3	313	2,162	51,943	515	389,450	49,700	22,450	35,125		
Dist. 45, Castle Rock.....	5	5,920	1,201	60	15	15	4,618	26	52,500	4,850	2,400	5,250		
Dist. 46, Hibbard.....	19	25,706	1,642	122	498	4,322	530	125	121,250	24,550	12,150	18,045		
Dist. 47, Cauble.....	9	13,600	826	49	116	466	17,147	24	71,480	5,750	2,250	5,450		
Dist. 48, West Fork.....	8	5,120	1,164	240	321	2,683	670	42	36,380	5,600	3,850	6,200		
Dist. 49, Ivanell.....	8	15,680	667	15	3,275	10	11,688	25	42,428	4,800	2,475	4,250		
Dist. 51, Martin.....	4	5,944	290	72	150	150	5,419	13	20,576	-1,900	500	1,800		
Dist. 53, Elmer.....	10	23,947	3,197	160	215	1,540	17,908	27	78,414	13,200	4,650	20,100		
Dist. 54, Finch.....	12	9,057	3,168	222	795	2,205	170	897	115,670	11,275	4,750	26,800		
Joint dist. 15, Vananda.....	50	79,314	7,399	1,613	407	12,067	1,798	152	341,389	68,410	31,050	52,925		
Joint dist. 24, Trail Creek.....	20	30,823	4,792	115	577	708	2,035	131	284,390	62,700	40,325	33,750		
Joint dist. 25, Calabar.....	5	6,855	397	100	520	1,000	5,038	200	43,570	4,500	2,200	10,150		
Joint dist. 30, Marcy.....	7	21,890	1,780	84	105	1,000	18,685	36	87,250	10,600	4,250	28,300		
<b>Sanders County</b>	<b>663</b>	<b>394,405</b>	<b>30,130</b>	<b>2,137</b>	<b>8,170</b>	<b>11,772</b>	<b>38,473</b>	<b>216,785</b>	<b>8,995</b>	<b>9,143</b>	<b>4,393,561</b>	<b>937,690</b>	<b>516,335</b>	<b>364,029</b>
District 1.....	49	13,159	2,142	67	1,081	416	6,313	1,816	372	418,500	114,650	71,550	32,095	
District 2.....	34	14,585	1,678	232	437	185	5,217	1,193	376,600	72,000	42,430	33,655		
District 3.....	35	7,876	886	49	79	100	4,486	867	108,550	47,900	25,420	14,625		
District 4.....	35	15,876	2,181	82	71	1,446	3,940	1,018	348,802	93,150	54,410	23,650		
District 5.....	19	10,698	1,777	24	591	252	2,847	463	207,150	41,200	17,350	9,890		
District 6.....	35	8,337	1,629	40	97	406	3,636	1,062	184,750	50,375	24,000	17,800		
District 7.....	11	4,244	375	20	147	263	1,674	350	78,180	12,885	5,625	6,000		
District 8.....	21	6,422	709	192	469	512	3,798	275	162,000	38,500	25,000	13,315		
District 9.....	87	68,020	3,265	75	1,130	2,304	7,810	575	514,100	95,225	53,660	45,024		
District 10.....	21	3,635	725	71	237	569	1,687	27	108,200	26,200	14,325	5,880		
District 11.....	84	89,042	6,494	774	2,835	1,720	3,335	766	811,750	106,600	46,175	73,650		
District 12.....	91	31,452	3,463	437	572	743	685	24	517,030	118,290	70,125	44,440		
District 13.....	8	2,556	419	110	57	755	1,133	23	53,100	14,100	6,000	7,100		
District 14.....	71	20,066	2,772	38	290	2,304	1,243	2,281	310,800	78,425	46,515	28,525		
Joint district 70.....	5	2,780	193	147	100	224	2,440	1	22,600	5,200	3,250	1,600		
Joint district 71.....	19	26,374	991	61	10	785	23,113	1,474	113,400	19,900	10,800	7,080		
<b>Sheridan County</b>	<b>1,493</b>	<b>864,396</b>	<b>392,975</b>	<b>33,193</b>	<b>99,580</b>	<b>47,925</b>	<b>1,944</b>	<b>245,090</b>	<b>1,129</b>	<b>82,489</b>	<b>13,754,121</b>	<b>2,526,998</b>	<b>1,276,903</b>	<b>2,540,360</b>
District 1.....	22	9,258	4,185	2,761	367	330	1,879	1,745	98,250	17,200	7,625	22,600		
District 2.....	48	28,749	9,732	2,241	4,472	4,195	17,717	344	474,630	76,900	43,600	70,590		
District 3.....	19	11,143	4,633	1,075	830	205	1,932	100	122,730	15,800	7,875	33,370		
District 4.....	62	34,737	19,678	1,155	2,120	1,693	5,965	4,126	456,960	111,490	50,975	69,055		
District 5.....	24	12,323	7,498	390	1,378	321	2,318	618	292,440	43,100	29,625	32,170		
District 6.....	15	8,728	4,391	1,326	494	494	3,985	676	106,773	14,850	6,610	29,040		
District 7.....	98	38,377	16,929	1,										

# AGRICULTURE—MONTANA

369

## NUMBER OF FARMS, FARM ACREAGE, AND SPECIFIED FARM VALUES, BY COUNTIES AND MINOR CIVIL DIVISIONS: 1930—Continued

COUNTY AND MINOR CIVIL DIVISION	Number of farms April 1, 1930	ALL LAND IN FARMS, APRIL 1, 1930, CLASSIFIED ACCORDING TO USE IN 1929								SPECIFIED FARM VALUES, APRIL 1, 1930				
		All land in farms (acres)	Crop land			Pasture land			Wood-land not used for pasture (acres)	All other land in farms (acres)	Farm land and buildings (dollars)	All farm buildings (dollars)	Farmers' dwellings (dollars)	Farm implements and machinery (dollars)
			Crops harvested (acres)	Crop failure (acres)	Idle or fallow (acres)	Plow-able (acres)	Wood-land (acres)	All other (acres)						
<b>Sheridan County—Continued.</b>														
District 19	44	26,193	11,032	773	2,882	644	250	9,350	1,262	468,765	84,560	47,380	95,668	
District 20	41	35,562	10,946	1,285	3,110	1,848	15	18,491	497	441,826	71,659	43,250	67,220	
District 21	62	35,352	15,115	775	5,500	1,203	120	10,345	308	639,420	116,856	53,850	109,171	
District 22	23	10,851	5,995	250	2,160	984	180	980	430	228,900	53,950	29,650	29,800	
District 23	16	12,498	4,267	335	1,430	498	120	855	5	1,008	185,090	32,450	11,700	
District 24	26	18,671	4,735	825	1,916	2,211	210	8,159	535	202,330	29,325	13,175	37,915	
District 25	73	42,694	21,537	1,138	4,332	1,789	15	8,754	45	1,061,660	228,056	108,886	184,000	
District 26	32	29,577	11,348	915	3,523	312	150	12,754	15	809	457,300	80,280	41,550	
District 27	28	14,367	5,660	461	1,909	129	450	2,658	3,530	322,800	29,380	15,550	29,977	
District 28	26	13,990	4,070	332	1,269	202	202	6,997	1,120	172,000	41,160	19,585	16,835	
District 29	62	31,837	15,852	1,206	4,015	767	150	6,283	3,714	527,900	113,230	63,710	114,406	
District 30	7	4,667	1,745	45	430	211	211	2,020	216	88,750	17,500	11,450	5,150	
District 31	6	5,888	1,760	55	560	340	340	2,792	389	89,300	16,100	6,150	10,200	
District 32	22	12,367	5,811	70	1,604	683	324	2,999	1,110	171,998	23,050	12,140	30,835	
District 33	58	27,181	13,919	459	4,515	1,218	2	2,910	296	402,013	112,938	59,700	96,965	
District 34	28	19,347	6,021	986	2,185	324	324	5,028	4,803	251,300	51,800	28,200	30,275	
District 35	5	9,050	1,275	860	450	90	90	6,245	130	61,940	4,700	2,150	5,885	
District 36	28	22,087	9,692	165	2,976	959	959	4,432	3,863	406,560	53,040	29,690	62,693	
District 37	35	17,299	7,379	1,108	1,832	290	290	3,041	3,619	284,484	57,200	29,550	50,809	
District 38	28	16,457	4,254	612	1,106	428	428	4,551	5,506	163,380	41,850	21,900	21,702	
District 39	27	22,001	8,238	2,165	1,991	1,873	100	7,249	385	338,415	52,550	22,870	82,325	
District 40	26	12,615	9,158	150	957	402	402	842	5	225,840	51,100	24,100	46,655	
District 41	16	11,927	6,776	48	2,075	1,067	1,067	1,258	5	205,300	29,750	13,350	44,725	
District 42	32	12,474	8,115	310	1,460	654	50	1,030	4	295,200	75,900	35,900	37,885	
District 43	5	1,860	943	107	40	125	125	438	207	28,500	7,550	4,650	6,940	
District 44	14	9,015	3,299	411	536	207	207	3,688	784	118,220	28,200	17,400	22,992	
District 45	28	12,550	7,694	382	1,061	159	159	1,973	1,281	225,605	47,245	19,900	32,510	
District 46	30	16,705	7,740	1,115	2,019	230	230	3,088	1,513	278,335	37,190	20,750	44,100	
District 47	14	6,735	2,631	40	1,218	730	50	1,740	60	106,645	17,325	6,330	13,461	
District 48	47	29,910	9,703	972	3,266	975	13,698	788	1,926	312,200	52,140	22,365	45,005	
District 49	13	17,504	10,792	145	2,683	1,682	60	2,785	10	419,355	96,460	50,960	76,939	
District 50	12	5,294	2,679	220	1,264	487	487	8,002	36	112,790	22,900	11,675	16,945	
District 51	31	20,745	7,941	712	1,042	1,995	1,995	2,270	168	222,210	39,960	23,650	75,455	
District 52	22	10,375	3,660	660	1,091	1,091	1,091	2,670	2,598	127,600	31,475	17,600	29,825	
District 53	25	13,942	6,572	1,060	1,060	3,132	3,132	2,170	354	184,120	18,600	9,445	44,835	
District 54	16	13,723	6,378	1,002	1,002	1,180	1,180	7,186	2	160,400	28,600	13,760	21,495	
District 55	37	18,920	9,675	600	1,072	20	20	2,252	3,681	255,540	29,695	16,470	82,335	
District 56	10	5,233	2,538	236	838	26	26	1,387	208	108,975	22,800	12,900	23,000	
District 57	17	11,472	2,959	1,736	723	1,822	260	3,315	657	132,160	14,660	8,935	19,585	
District 58	7	3,880	1,784	123	496	212	212	1,269	26	68,755	14,755	6,500	4,640	
District 59	17	9,598	5,123	222	903	37	37	1,689	1,624	141,760	24,700	11,250	42,600	
All other minor civil divs. (2) 1	6	5,110	2,020	394	620	720	720	666	566	73,500	18,100	7,950	8,795	
<b>Silver Bow County</b>	<b>212</b>	<b>81,903</b>	<b>9,007</b>	<b>1,014</b>	<b>2,776</b>	<b>3,171</b>	<b>3,337</b>	<b>59,830</b>	<b>414</b>	<b>2,334</b>	<b>1,536,765</b>	<b>504,864</b>	<b>211,425</b>	<b>141,985</b>
Prec. 47, Pittsmt.	5	82	55	—	—	15	—	2	—	10	26,000	28,500	2,400	2,200
Prec. 55, Lake Avoca	12	105	—	—	—	20	—	5	—	30	54,300	34,400	16,650	11,675
Prec. 57, Williamsburg	17	3,611	250	27	94	—	—	2,850	389	10	67,200	30,500	8,900	11,830
Prec. 59, Browns Gulch	38	11,841	1,561	95	230	725	1,167	7,479	2	642	230,280	105,150	52,250	46,850
Prec. 60, Silver Bow	36	13,180	1,178	472	531	348	155	10,029	467	390,070	132,324	28,500	13,655	
Prec. 61	56	13,729	1,187	368	1,301	883	1,493	8,045	32	420	245,750	63,490	36,200	19,115
Prec. 62	32	29,403	2,366	45	287	75	360	26,230	130	307,790	63,350	33,275	22,840	
Prec. 63	13	9,334	2,410	7	333	1,055	200	4,099	640	196,915	42,300	29,400	13,790	
All other minor civil divs. (55)	3	528	—	—	—	50	22	451	5	8,500	4,850	3,850	700	
<b>Stillwater County</b>	<b>962</b>	<b>862,893</b>	<b>163,342</b>	<b>17,439</b>	<b>75,138</b>	<b>48,436</b>	<b>36,194</b>	<b>476,385</b>	<b>9,170</b>	<b>38,869</b>	<b>10,683,349</b>	<b>1,661,180</b>	<b>858,915</b>	<b>1,003,659</b>
Dist. 2, Misko	7	4,308	713	25	716	—	—	2,817	—	32	64,180	14,700	11,100	7,600
Dist. 4, Countryman Creek	11	9,240	1,622	—	633	310	220	6,445	—	10	82,900	12,650	8,600	16,700
Dist. 5, Park City	52	19,635	3,926	181	854	494	27	13,923	—	230	696,400	135,000	75,700	53,765
Dist. 6, Columbus	24	20,042	1,884	145	590	3,183	1,743	12,175	50	272	221,600	62,650	34,250	18,480
Dist. 7, Twin Buttes	13	10,800	1,498	—	95	280	462	7,915	—	550	126,400	18,600	7,960	9,675
Dist. 10, Youngs Point	11	7,753	2,200	—	519	680	680	4,225	—	129	237,300	53,200	23,260	26,040
Dist. 12, Molt	24	16,998	6,403	630	3,475	504	—	5,026	—	860	300,910	38,200	22,500	27,550
Dist. 13, Fishtail	18	10,718	2,131	154	1,140	1,116	78	6,051	28	1,170	261,750	27,525	14,550	21,430
Dist. 14, Rapids	9	5,850	1,018	—	336	—	—	3,987	—	36	134,500	14,750	8,300	5,750
Dist. 15, Beaver Creek	18	10,394	1,596	30	395	607	135	4,999	32	2,609	250,685	40,600	22,490	14,100
Dist. 16, East Rosebud	14	7,505	1,175	80	319	790	700	2,206	67	2,168	252,400	38,700	21,200	18,850
Dist. 17, Pershing	8	6,751	2,105	250	880	40	—	56,970	—	1,081	12,000	5,100	8,300	—
Dist. 18, Dean	17	9,489	1,890	33	195	586	116	6,461	—	208	188,520	24,200	14,500	16,450
Dist. 19, Springtime	7	20,841	1,317	70	223	363	6,885	11,999	—	44	211,510	26,600	12,800	15,480
Dist. 20, Beehive	14	9,390	636	—	160	355	—	8,033	—	196	101,000	23,580	8,250	5,525
Dist. 21, Hudson	14	6,319	1,284	27	145	1,100	—	1,643	—	1,643	91,540	10,600	7,700	8,750
Dist. 22, Yellowstone	18	14,303	5,543	295	1,881	1,255	—	4,485	—	814	201,400	29,005	14,375	24,675
Dist. 23, Upper White Bird	16	7,887	1,621	—	926	—	—	116,600	—	65	116,600	19,600	12,500	9,450
Dist. 24, Slough	6	7,641	1,117	250	345	40	—	5,634	—	255	40,305	3,700	2,500	4,130
Dist. 26, Yellowstone	12	18,580	3,095	1,315	3,360	805	550	18,580	—	129	101,000	20,175	10,225	12,775
Dist. 27, Spring Creek	23	19,096	3,087	—	264	573	117	14,719	—	336	294,750	36,650	15,000	13,957
Dist. 29	5	5												

NUMBER OF FARMS, FARM ACREAGE, AND SPECIFIED FARM VALUES, BY COUNTIES AND MINOR CIVIL DIVISIONS: 1930—Continued

COUNTY AND MINOR CIVIL DIVISION	Number of farms April 1, 1930	ALL LAND IN FARMS, APRIL 1, 1930, CLASSIFIED ACCORDING TO USE IN 1929								SPECIFIED FARM VALUES, APRIL 1, 1930				
		All land in farms (acres)	Crop land			Pasture land			Wood-land not used for pasture (acres)	All other land in farms (acres)	Farm land and buildings (dollars)	All farm buildings (dollars)	Farmers' dwellings (dollars)	Farm implements and machinery (dollars)
			Crops harvested (acres)	Crop failure (acres)	Idle or fallow (acres)	Flow-able (acres)	Wood-land (acres)	All other (acres)						
<b>Stillwater County—Continued</b>														
Dist. 44, Cedar Creek	11	11,560	1,653	655	910	1,300	10	6,908	124	88,460	9,950	4,850	8,950	
Dist. 46, Mountain View	7	4,880	940		300	225		2,730	665	30,900	6,300	3,000	4,525	
Dist. 47, East White Beaver	6	19,925	980	290	445	155		18,090	55	115,425	13,600	5,000	4,500	
Dist. 49, Yaney	5	4,800	1,135		100	1,145	250	1,900	5	190,800	35,050	18,900	11,300	
Dist. 50, Spring Valley	9	10,040	1,685	945	1,760	860	1,740	3,515	20	113,420	21,300	12,000	8,450	
Dist. 51, Fairview	12	11,970	2,944	695	1,975	875		5,561		118,060	12,650	6,250	13,907	
Dist. 52, Absarokee	33	21,094	2,256	66	639	1,202	3,092	11,690	10	409,725	63,050	39,125	14,925	
Dist. 53, Independence	14	10,090	810	571	750	2,540	585	3,795	1,695	80,000	15,800	8,900	5,450	
Dist. 54, Humbley Butte	9	6,920	1,727		530	775		3,588		68,600	12,085	7,050	3,375	
Dist. 56	3	2,767	440	100	290	105		1,500		29,500	3,200	1,500	3,900	
Dist. 58	21	17,919	5,901	785	4,663	1,614		4,435		250,650	43,200	25,175	32,220	
Dist. 59, Grandview	5	3,931	1,069		272	146	40	1,620		41,424	6,500	3,700	2,500	
Dist. 62, Vander Pol	13	13,780	2,387	305	860	650	20	8,499	1,050	105,360	10,150	5,350	14,120	
Dist. 63, Battle Butte	7	8,060	1,184	325	680	328		5,258		44,250	3,800	2,350	2,950	
Dist. 65, Prairie Belle	18	13,245	3,148	1,050	1,055	1,885		5,728		114,700	18,655	11,260	14,875	
Dist. 67, Buck Creek	16	8,160	1,765		516	791		5,043	40	74,600	13,950	7,700	16,210	
Dist. 69, Wheat Basin	13	11,273	3,830	280	2,113	115		4,496	272	118,030	21,350	9,000	25,625	
Dist. 71, Wolterman	7	6,500	1,955	30	604	325		1,580		84,000	15,680	8,700	8,250	
Dist. 73, Upper Beaver Creek	9	5,994	913	20	269	150		3,955		72,100	5,800	4,050	4,400	
Dist. 75, Lower White Beaver	5	6,920	1,020	450	950	830		3,450	160	64,900	9,000	5,650	3,400	
Dist. 76, Hailstone	2	5,565	965	60	625	190	1,600	1,330		40,450	1,900	5,450	6,050	
Dist. 78, Holder	6	12,494	823		559	130	500	10,482		81,319	14,200	5,325	7,900	
Dist. 80, Highland Center	3	4,880		130	40	550		3,765		22,400	3,500	2,300	4,650	
Dist. 81, Liberty Valley	15	20,013	5,619	799	3,289	3,008		6,182		146,261	15,515	8,575	27,685	
Dist. 82, Fishtail	8	3,004			205	365		3,690	25	88,100	22,300	10,700	12,400	
Joint dist. 9, Reed Point	21	18,006	1,838	144	886	634	1,130	12,764	590	134,620	31,610	23,455	9,470	
Joint dist. 11, Trewin	14	2,461	1,084	20			240	1,030		46,500	3,250	1,400	6,600	
Joint dist. 25, Seventy-nine	4	4,542	969	118	990	280		1,352	438	96,000	8,200	3,700	5,225	
Joint dist. 28, Homestead	4	14,240	616	455	540	349	800	11,417		937,700	110,040	38,725	111,865	
Joint dist. 30	62	113,556	20,734	1,108	12,508	4,357	1,000	59,648	100	80,600	8,590	6,025	7,150	
Joint dist. 45, Tracy	11	12,856	1,493		765	564		8,754		80,600	10,000	4,500	4,000	
Joint dist. 48, Kent	9	3,920	1,357		230	408		3,826		66,500	10,000	4,500	4,865	
Joint dist. 55, Mountain View	9	6,320	926	186	330	700		4,144		36,960	9,600	4,350	4,865	
Joint dist. 57, Stockade	9	7,717	1,213	60	255	109		6,537		65,100	12,600	4,200	4,900	
Joint dist. 68, Cedar Creek	7	5,619	610	185	1,584	350		2,836		58,300	9,200	3,750	3,400	
Joint dist. 72, Upper Spring Creek	12	10,280	1,142		60	280	420	7,985		78,100	12,950	5,675	3,375	
All other minor civil divs. (7)	5	4,844	885		540	40		3,310		24,200	2,800	1,370	2,600	
<b>Sweet Grass County</b>														
Dist. 1, Big Timber	37	11,180	2,297	2	279	789	250	7,306	11	246	364,140	94,650	43,160	19,432
Dist. 3, Settlement	9	35,148	2,099	612	195	4,221	3,080	23,642		1,299	373,063	33,598	15,350	31,948
Dist. 4, Basin	5	19,225	1,151	120	99	4,513	227	11,671		1,444	171,000	16,150	9,100	6,900
Dist. 5, Melville	15	33,856	2,337	681	685	2,986	200	26,082		335	416,313	55,650	23,950	19,514
Dist. 6, Glasston	17	11,935	2,051	608	499	2,042	190	6,290		195	168,830	25,150	10,200	9,115
Dist. 7, Howie	21	34,822	2,083	459	553	1,039	8,287	21,194	1,100	128	275,720	56,600	23,760	24,800
Dist. 10, Kent	27	35,084	2,080	135	151	687	440	28,699	1,915	1,007	268,170	46,850	26,000	10,100
Dist. 11, Upper Deer Creek	7	4,760	2,222	28	95	210	245	3,055		965	22,500	3,700	1,850	1,800
Dist. 12, Otter Creek	10	10,990	1,268	100	75	200	660	8,603		54	122,951	15,700	8,840	6,770
Dist. 13, McLeod	7	8,082	1,755		115	740	200	4,967		315	130,200	21,300	9,800	17,200
Dist. 14, Boulder	6	3,212	803			14	35	2,320		40	64,035	17,500	5,450	5,900
Dist. 16, Grey Cliff	14	17,117	1,711	490	522	695	95	13,216	180	383	208,450	42,950	18,300	12,500
Dist. 17, Lower Deer Creek	12	11,901	1,316	80	155	2,216	320	7,616		228	180,100	39,200	17,750	13,865
Dist. 18, Duck Creek	7	14,182	1,450	20	310	48	10	12,224	20	116	198,520	34,050	15,200	12,900
Dist. 20, Cremer	10	41,076	853	1,188	1,575	4,352		32,905		200	180,795	27,850	13,150	19,125
Dist. 21, Cook	8	19,499	1,026	90	725	13,770	509	2,646		134	137,210	15,850	7,280	12,700
Dist. 22, Fry Creek	19	11,696	1,984	23	213	270	60	8,979		117	218,740	60,650	31,950	20,850
Dist. 23, East Boulder	20	12,877	1,799		690	1,090	215	8,501	152	460	163,740	20,450	7,175	13,345
Dist. 25, Worman	9	13,161	1,118	395	245	1,150		10,173		60	149,300	22,200	11,800	10,835
Dist. 26, Hannah	8	7,270	360		65	400		6,195		20	80,000	6,000	1,200	6,775
Dist. 27, Sioux Crossing	6	11,640	760		310	123	11	10,443		31	69,510	7,400	3,700	4,785
Dist. 28, Medley	6	6,450	418	425	311	3,193		1,755		378	48,150	6,950	3,700	2,013
Dist. 29, Loahy	13	25,955	2,197	12	365			20,392		171	270,370	28,300	10,600	10,675
Dist. 30, Rapstad	20	25,882	3,155	182		1,632	228	27,599	5	98	450,375	57,375	45,600	13,330
Dist. 32, Morris	5	31,525	810	33	173	100	1,083	2,200		1,770	154,600	5,225	2,750	3,454
Dist. 33, Hamilton Creek	5	4,626	372	70	162			4,096	30	16	20,400	6,875	3,675	2,750
Dist. 36, Fish Creek	6	5,626	600	169	530	1,210		2,721		16	55,300	9,600	6,125	6,615
Dist. 37, Cox Creek	10	5,448	906		412	10		4,086		24	55,720	13,570	7,750	7,675
Dist. 38, Harper	7	4,890	850	241	651	825		2,200		114	49,200	7,600	3,100	5,150
Dist. 39, Dutton	12	9,822	1,069		25	100	20	8,385	40	273	118,500	27,760	10,350	9,070
Dist. 40, Big Coulee	10	7,759	1,245	1,048	1,370	475		3,458	95	68	59,630	11,250	5,700	8,550
Dist. 42, Carney	40	11,865	696	40	144	373		10,361		155	123,240	34,600	21,600	8,535
Dist. 43, Sour Dough	7	8,480	143	89	160	600	50	7,345		90	59,340	2,100	1,185	1,470
Dist. 44, Boddy	9	9,519	1,852	1,206	1,244	520		4,535		162	109,060	15,950	8,400	5,650
Dist. 45, Wild Rose	8	19,821	1,250		135	100	150	18,021		85	210,800	22,300	11,950	14,650
Dist. 51, Headley	10	10,401	1,085	510	1,380	1,270		5,194		262	105,500	15,150	10,200	15,475
Dist. 52, Wheeler Butte	5	16,240	1,801	110	148	640		13,477		364	219,200	16,800	6,100	10,200
Dist. 61, Wilard	5	5,720	1,222	690	390	1,088		3,311		49	66,200	10,650	5,400	4,650
Dist. 62, Fairview	4	2,088						1,831		27	24,500	7,950	3,400	5,100
Dist. 63, Sharks Basin	3	4,687	91	50	54	555		3,887		80	20,500	3,500	2,200	7,800

# AGRICULTURE—MONTANA

371

## NUMBER OF FARMS, FARM ACREAGE, AND SPECIFIED FARM VALUES, BY COUNTIES AND MINOR CIVIL DIVISIONS: 1930—Continued

COUNTY AND MINOR CIVIL DIVISION	Number of farms April 1, 1930	ALL LAND IN FARMS, APRIL 1, 1930, CLASSIFIED ACCORDING TO USE IN 1929								SPECIFIED FARM VALUES, APRIL 1, 1930				
		All land in farms (acres)	Crop land			Pasture land			Wood-land not used for pasture (acres)	All other land in farms (acres)	Farm land and buildings (dollars)	All farm buildings (dollars)	Farmers' dwellings (dollars)	Farm implements and machinery (dollars)
			Crops harvested (acres)	Crop failure (acres)	Idle or fallow (acres)	Plow-able (acres)	Wood-land (acres)	All other (acres)						
<b>Teton County</b> .....	<b>1,023</b>	<b>976,637</b>	<b>219,650</b>	<b>5,875</b>	<b>131,665</b>	<b>124,634</b>	<b>2,532</b>	<b>467,904</b>	<b>107</b>	<b>23,570</b>	<b>15,059,639</b>	<b>1,813,695</b>	<b>942,220</b>	<b>2,071,819</b>
Dist. 1, Choteau.....	53	62,601	7,725	375	4,855	8,564	235	39,352	-----	1,495	662,555	88,900	45,300	60,035
Dist. 2, Dupuyer.....	15	22,017	2,162	-----	60	1,240	-----	17,047	-----	1,508	180,910	24,200	11,950	9,375
Dist. 3, Malone.....	6	10,144	5,950	-----	1,600	1,608	-----	880	-----	106	233,400	25,100	8,260	21,100
Dist. 4, Blackleaf.....	14	22,102	3,92	-----	392	520	360	18,500	-----	100	139,290	20,350	6,040	6,950
Dist. 5, Burton.....	14	6,708	2,142	-----	2,023	1,696	-----	560	-----	281	109,135	31,400	16,275	22,750
Dist. 6, Maurer.....	21	38,457	5,966	70	5,938	5,310	-----	20,992	-----	261	422,250	29,950	12,425	70,015
Dist. 7, South Liberty and Caskey.....	29	20,400	5,907	95	4,998	5,623	-----	2,845	-----	932	452,740	53,900	24,300	67,912
Dist. 8, Farmington.....	21	14,241	5,772	234	3,794	782	-----	3,023	-----	636	444,670	68,360	36,350	46,165
Dist. 11, Fairview.....	13	21,640	3,030	-----	2,405	4,468	-----	11,631	-----	106	254,735	22,375	8,850	39,405
Dist. 12, Bynum and Mountain View.....	62	33,066	10,526	251	2,653	3,617	25	15,044	-----	950	701,853	102,000	52,710	100,315
Dist. 14, Koyla.....	9	34,520	3,750	15	180	575	-----	29,591	-----	409	329,200	39,930	15,160	12,085
Dist. 16, Belleview.....	14	20,999	1,862	-----	140	515	1,420	16,893	-----	169	86,260	14,630	8,400	7,625
Dist. 17, Bole, Dale, and Johnson.....	57	34,094	11,490	752	5,269	9,061	97	6,336	-----	1,079	688,490	95,800	48,200	100,875
Dist. 20, White T. L. Gap.....	25	15,581	5,672	267	5,636	1,408	-----	2,284	-----	314	319,640	55,150	29,000	79,005
Dist. 21, Fairfield and Greenfield schools.....	87	63,487	15,324	166	5,561	7,387	-----	33,446	-----	1,403	966,631	193,075	92,555	141,510
Dist. 22, Plainview.....	15	9,143	2,898	-----	2,065	1,300	-----	2,190	-----	340	198,060	39,450	19,850	30,810
Dist. 23, Porter.....	24	14,540	4,535	52	2,852	850	-----	2,620	-----	2,631	343,900	56,900	25,960	49,290
Dist. 26, Collins.....	55	43,688	11,038	570	9,455	10,279	-----	11,984	-----	361	790,620	83,475	47,500	132,813
Dist. 28, Dutton.....	60	38,479	13,725	30	13,638	4,487	-----	6,188	-----	411	957,240	99,750	59,375	179,196
Dist. 29, Kalma.....	6	15,327	1,020	35	58	-----	-----	14,027	-----	187	107,352	10,000	2,250	3,500
Dist. 30, Power.....	47	32,206	10,865	250	6,488	2,773	-----	11,215	-----	615	567,420	91,650	53,575	109,675
Dist. 32, Savik.....	7	5,985	1,865	-----	1,800	595	-----	1,677	-----	58	135,590	16,300	5,150	11,900
Dist. 33, Claude.....	6	11,678	1,537	20	507	240	100	7,987	100	1,237	120,600	21,290	7,550	13,890
Dist. 36, Lincoln.....	10	10,790	3,702	100	2,367	905	-----	3,490	-----	226	318,500	20,700	10,500	66,250
Dist. 37, Fousek.....	9	44,900	2,015	-----	300	-----	-----	41,480	-----	1,105	178,960	13,960	5,400	3,800
Dist. 38, Cook.....	9	19,830	1,009	65	415	-----	-----	17,451	-----	890	131,050	14,750	4,900	6,050
Dist. 42, East Farmington.....	23	9,939	3,828	188	1,882	1,177	-----	2,666	-----	198	346,350	62,255	32,150	47,490
Dist. 44, Beck.....	28	18,968	5,390	285	5,037	2,377	-----	5,361	-----	518	319,102	48,650	22,750	52,275
Dist. 45, Spring Valley.....	7	6,520	1,935	170	650	2,014	100	1,530	-----	121	75,080	11,400	6,675	11,325
Dist. 46, Saterlie and Teton View.....	12	10,200	1,892	80	20	2,335	-----	11,725	-----	148	86,960	13,800	7,350	5,825
Dist. 47, Middleton and Snider.....	30	18,262	7,439	8	5,808	1,889	-----	2,902	-----	216	486,120	49,000	29,085	82,334
Dist. 51, Agawam.....	17	7,220	3,134	-----	1,738	1,033	-----	1,155	-----	160	201,200	17,700	10,100	19,400
Dist. 59, Fairview.....	19	7,557	3,331	190	925	998	-----	1,826	-----	287	148,920	21,125	9,900	32,999
Dist. 60, Spring Coulee.....	15	12,924	4,335	95	3,070	1,478	5	3,622	6	314	236,000	26,675	12,100	53,390
Dist. 61, Pendroy and Highview.....	26	20,028	6,614	150	3,933	2,646	-----	5,004	-----	1,681	505,370	68,800	27,800	53,550
Dist. 62, Pleasant Valley.....	12	17,609	2,156	50	2,695	-----	-----	11,883	1	133	116,440	13,050	5,100	12,800
Dist. 63, Weist.....	13	8,580	2,590	-----	1,904	589	160	2,950	-----	137	104,500	18,900	8,100	23,600
Dist. 64, Lowry.....	14	61,802	4,033	148	3,118	20,534	30	23,939	-----	290	546,490	33,950	10,600	18,700
Dist. 65, Deep Creek.....	4	8,460	504	69	20	1,885	-----	5,590	-----	172	226,480	11,900	4,500	6,760
Dist. 66, Diamond Valley.....	30	24,943	9,712	128	7,624	2,813	-----	4,474	-----	152	337,500	60,160	26,225	104,929
Dist. 68, Crawford and Baker.....	19	15,293	5,724	75	4,447	1,618	-----	3,201	-----	326	375,670	49,100	31,629	60,590
Dist. 69, Harmony.....	13	20,893	2,925	160	1,260	1,605	-----	14,663	-----	230	195,100	23,150	10,200	19,155
Dist. 70, Graves.....	11	4,363	1,517	18	1,112	454	-----	1,027	-----	285	107,620	26,400	12,150	12,250
Dist. 74, Pleasant Ridge.....	25	16,239	5,118	-----	2,807	2,279	-----	5,745	-----	290	299,500	26,625	13,050	50,170
Joint dist. 41, Deaver.....	7	13,244	1,476	50	210	120	-----	11,318	-----	70	75,606	10,490	3,390	4,800
All other minor civil divs. (2).....	4	9,950	1,220	90	220	40	-----	8,300	-----	-----	72,500	3,820	1,100	7,100
<b>Toole County</b> .....	<b>597</b>	<b>769,240</b>	<b>106,179</b>	<b>5,251</b>	<b>77,441</b>	<b>160,554</b>	<b>180</b>	<b>355,321</b>	<b>-----</b>	<b>53,284</b>	<b>6,633,217</b>	<b>833,465</b>	<b>337,730</b>	<b>1,114,782</b>
Dist. 1, Sweet Grass.....	18	20,902	4,703	-----	2,656	6,000	-----	9,494	-----	7,049	308,270	30,500	20,850	50,960
Dist. 2, Sunburst.....	7	3,564	720	-----	485	655	-----	1,050	-----	664	30,630	8,100	5,450	4,750
Dist. 3, West Butte.....	17	31,628	3,719	590	1,117	5,028	-----	20,631	-----	543	409,955	40,150	24,525	25,500
Dist. 4, North and Johnson.....	9	14,271	1,515	40	270	-----	-----	12,138	-----	306	91,191	14,855	7,415	10,010
Dist. 6, Kippen.....	21	39,720	3,061	160	2,210	880	-----	32,328	-----	1,061	232,200	24,620	10,960	24,235
Dist. 7, Ferdig.....	7	6,460	810	-----	185	920	-----	4,430	-----	115	52,250	6,900	3,870	4,500
Dist. 9, Telstad.....	20	18,977	4,590	243	3,705	8,807	-----	1,67	-----	1,465	190,570	26,600	7,825	42,425
Dist. 10, Grandview.....	13	21,860	2,002	30	1,350	2,425	-----	14,360	-----	1,783	196,920	10,025	18,875	18,875
Dist. 11, Ethridge.....	25	25,576	4,365	180	2,690	8,299	-----	9,107	-----	935	186,790	27,075	12,075	48,305
Dist. 12, Aloe.....	9	11,897	715	30	540	1,132	-----	5,521	-----	3,959	93,900	11,200	4,325	15,890
Dist. 13, Oakes and Fairview.....	17	12,140	2,333	20	2,278	5,879	-----	1,643	-----	87	121,200	14,090	4,290	93,950
Dist. 14, Shelby.....	56	60,474	5,650	845	9,009	9,779	-----	29,474	-----	5,717	476,815	78,525	39,575	89,915
Dist. 16, Dunkirk.....	23	17,472	4,022	2	2,956	7,204	-----	815	-----	2,773	198,320	21,875	9,425	29,760
Dist. 17, Clubhouse.....	9	7,200	1,305	-----	160	5,040	-----	235	-----	460	63,955	14,005	7,150	5,650
Dist. 18, Hawthorne.....	12	15,505	2,418	-----	2,024	2,305	-----	7,991	-----	807	131,220	8,800	3,750	28,290
Dist. 19, Devon.....	42	51,235	10,528	460	9,551	9,786	-----	15,400	-----	5,510	511,190	63,975	17,875	100,835
Dist. 20, Hatina.....	7	12,860	2,660	-----	2,360	5,000	-----	2,490	-----	349	87,700	15,200	6,775	21,460
Dist. 21, Galena.....	20	28,081	2,951	1,030	2,270	9,661	-----	10,069	-----	360	188,590	22,250	11,450	43,200
Dist. 22, Central.....	17	15,540	5,990	375	5,334	2,013	-----	1,469	-----	161	141,400	12,000	4,700	22,300
Dist. 23, Omholt.....	15	11,600	2,529	30	2,309	4,755	-----	1,816	-----	62	103,620	10,500	5,150	23,600
Dist. 24, Prospect.....	13	12,900	1,960	155	1,470	5,365	-----	15,695	-----	299	201,310	20,760	14,075	31,475
Dist. 25, Toole.....	17	24,408	3,277	-----	1,975	3,520	-----	2,110	-----	2,400	135,770	15,150	7,700	17,000
Dist. 26, Seewald.....	12	16,507	2,224	100	1,260	1,660	-----	4,48	-----					

AGRICULTURE—MONTANA

NUMBER OF FARMS, FARM ACREAGE, AND SPECIFIED FARM VALUES, BY COUNTIES AND MINOR CIVIL DIVISIONS: 1930—Continued

COUNTY AND MINOR CIVIL DIVISION	Number of farms April 1, 1930	ALL LAND IN FARMS, APRIL 1, 1930, CLASSIFIED ACCORDING TO USE IN 1929									SPECIFIED FARM VALUES, APRIL 1, 1930			
		All land in farms (acres)	Crop land			Pasture land			Wood-land not used for pasture (acres)	All other land in farms (acres)	Farm land and buildings (dollars)	All farm buildings (dollars)	Farmers' dwellings (dollars)	Farm implements and machinery (dollars)
			Crops harvested (acres)	Crop failure (acres)	Idle or fallow (acres)	Plow-able (acres)	Wood-land (acres)	All other (acres)						
<b>Tools County--</b>														
Continued.														
Dist. 46, Pondera.....	12	12,226	1,542	41	1,115	6,924	-----	-----	2,558	46	148,830	13,650	8,250	19,375
Dist. 47, Beatrix.....	5	19,681	1,208	100	645	6,880	-----	-----	10,816	32	125,770	12,000	5,700	18,375
Dist. 53, Denvers.....	22	31,011	5,321	200	2,007	6,245	-----	-----	9,000	8,038	270,097	51,150	26,725	47,960
Dist. 54, Fowler.....	6	3,920	682	32	436	370	-----	-----	7,755	1,645	32,840	7,700	3,500	18,050
Joint dist. 5, Carroll.....	3	7,880	677	-----	-----	-----	-----	-----	7,157	46	36,980	3,800	2,050	2,000
Joint dist. 33, Union.....	7	5,960	1,109	88	1,107	1,831	-----	-----	1,755	70	96,790	16,200	5,600	15,700
Joint dist. 39, Pleasant Valley.....	5	14,000	142	40	20	870	-----	-----	12,628	-----	70,469	7,250	3,175	2,200
All other minor civil divs. (5) <sup>1</sup> .....	6	6,044	380	58	110	1,460	-----	-----	4,021	15	27,860	6,175	3,415	3,450
<b>Treasure County.....</b>	<b>266</b>	<b>304,840</b>	<b>41,785</b>	<b>6,184</b>	<b>11,840</b>	<b>23,425</b>	<b>32,955</b>	<b>176,558</b>	<b>580</b>	<b>11,504</b>	<b>2,622,469</b>	<b>375,091</b>	<b>196,642</b>	<b>396,114</b>
District 1.....	14	20,655	3,409	555	204	1,607	170	14,085	-----	25	112,920	17,264	9,000	27,995
District 2.....	27	42,224	3,655	219	724	4,217	2,442	30,506	-----	461	438,728	66,500	41,050	49,025
District 3.....	16	39,075	3,261	262	960	1,981	3,307	29,108	-----	116	241,829	23,342	12,048	40,349
District 4.....	17	12,526	2,397	94	566	614	1,115	4,456	10	3,274	110,725	19,200	10,750	17,000
District 5.....	7	15,860	2,531	740	795	1,265	7,079	2,690	160	600	121,500	15,400	3,875	29,247
District 6.....	7	7,980	660	60	1,580	290	940	4,300	-----	210	38,460	4,850	2,300	11,761
District 7.....	40	22,446	5,731	400	1,833	2,396	3,138	4,944	220	3,784	324,245	55,100	34,050	45,680
District 8.....	8	14,313	1,709	288	430	940	7,390	3,550	-----	6	153,450	49,390	3,450	18,200
District 16.....	34	18,140	4,347	958	2,675	490	838	8,657	10	235	326,900	42,300	28,690	58,500
District 20.....	16	21,877	2,637	895	399	227	164	17,555	-----	-----	185,150	23,200	10,425	17,447
District 21.....	13	8,090	1,984	176	390	112	-----	-----	-----	60	101,485	24,475	7,270	16,471
District 28.....	6	16,180	1,988	260	190	2,275	-----	11,932	-----	145	71,600	9,000	4,800	8,360
District 29.....	5	5,120	294	30	110	175	-----	2,775	-----	386	20,600	2,600	750	4,550
District 50.....	16	21,474	2,666	537	863	1,465	4,965	10,973	165	-----	140,992	13,132	7,064	15,087
District 55.....	7	14,306	1,143	22	80	2,800	-----	8,711	-----	550	44,400	7,900	3,200	9,100
Joint district 15.....	8	4,377	1,220	215	-----	240	262	1,909	-----	481	53,955	12,800	6,075	6,800
Joint district 24.....	4	1,164	-----	-----	20	121	175	730	-----	-----	11,100	1,300	600	1,967
Joint district 30.....	10	10,962	1,367	148	188	380	275	8,584	-----	20	54,090	5,888	3,795	6,585
Joint district 40.....	11	9,715	1,222	295	252	1,420	695	4,665	15	1,151	70,960	11,450	6,860	11,000
<b>Valley County.....</b>	<b>1,833</b>	<b>1,535,490</b>	<b>320,432</b>	<b>125,685</b>	<b>179,996</b>	<b>149,682</b>	<b>13,816</b>	<b>657,581</b>	<b>3,348</b>	<b>88,640</b>	<b>18,194,656</b>	<b>2,372,255</b>	<b>1,222,538</b>	<b>3,127,656</b>
Dist. 1, Glasgow.....	387	279,028	77,687	22,312	45,166	29,370	3,461	69,074	1,304	24,714	4,256,871	496,270	265,590	704,591
Dist. 2, Fraser.....	78	39,575	10,450	4,364	7,203	7,370	80	6,732	-----	3,396	519,585	73,800	42,875	98,040
Dist. 3, Tiger Butte.....	24	15,572	4,218	1,849	4,670	1,282	124	3,118	-----	341	298,050	31,900	17,575	47,660
Dist. 4, Hinsdale Rural.....	185	202,908	24,054	11,589	12,571	14,536	2,275	133,861	-----	4,023	1,661,604	229,065	126,125	259,980
Dist. 5, Beaverton.....	34	20,722	4,628	3,120	2,087	1,879	60	8,365	60	513	346,645	51,705	29,800	57,000
Dist. 6, Barton.....	12	6,364	1,492	1,237	1,425	927	60	1,127	-----	96	99,274	15,825	10,700	18,200
Dist. 7, Hinsdale.....	65	42,052	3,924	4,977	3,696	3,162	1,114	23,878	150	1,841	479,401	75,000	41,905	88,372
Dist. 8, Rose Hill.....	20	35,890	2,268	1,531	1,599	915	-----	15,791	-----	3,753	208,160	30,150	12,775	21,035
Dist. 9, Opheim.....	376	311,282	98,893	40,735	37,916	36,617	36	77,635	92	10,969	4,045,504	574,177	274,613	798,741
Dist. 10, Gibson.....	17	14,927	64	621	380	617	40	10,637	-----	-----	84,555	8,860	3,710	12,825
Dist. 11, Lerb Creek.....	15	18,687	1,450	362	436	2,271	-----	13,948	-----	318	65,125	8,860	10,870	15,835
Dist. 12, Victory.....	13	9,030	2,478	725	2,958	2,810	-----	40,582	-----	1,593	133,520	14,970	8,300	31,900
Dist. 13, Nashua.....	198	129,887	28,652	9,417	24,432	16,451	1,155	50,491	507	6,851	1,433,100	193,065	110,675	206,921
Dist. 14, Tampico.....	85	168,154	10,918	6,440	7,964	10,571	484	124,806	802	6,220	1,444,723	152,805	75,470	155,440
Dist. 15, South Bench.....	18	20,910	1,977	1,284	1,093	3,370	-----	15,296	-----	1,827	106,180	19,355	8,895	12,000
Dist. 16, Barnard.....	23	18,120	1,874	1,637	1,275	1,110	-----	10,982	-----	242	109,150	17,825	8,075	24,645
Dist. 17, Vandavia.....	26	20,967	3,419	1,252	2,859	1,120	365	10,280	-----	1,682	381,848	39,975	20,850	54,145
Dist. 18, Thoeny.....	30	28,758	2,485	2,711	2,007	2,956	649	17,864	-----	6	157,850	25,375	10,965	34,530
Dist. 19, Nott.....	16	7,798	695	1,075	560	1,260	-----	3,982	-----	6	87,550	5,450	2,125	5,750
Dist. 20, Galpin.....	38	51,502	8,432	2,855	6,602	2,177	496	31,117	181	242	736,102	65,750	28,710	72,885
Dist. 21, South Galpin.....	14	7,990	916	1,773	1,977	605	395	3,108	30	66	135,033	14,150	8,000	16,700
Dist. 22, Lone Pine.....	19	13,366	649	140	25	2,587	87	7,280	-----	2,598	42,735	5,855	2,955	10,575
Dist. 23, Lestre.....	11	67,112	25,890	2,820	9,314	7,638	30	17,485	167	3,792	1,211,043	189,579	84,000	245,922
Dist. 24, Oswego.....	31	23,299	3,044	1,229	2,877	3,042	1,925	10,719	55	408	236,188	24,064	16,680	43,414
<b>Headland County.....</b>	<b>324</b>	<b>818,426</b>	<b>54,938</b>	<b>14,882</b>	<b>26,051</b>	<b>143,904</b>	<b>21,392</b>	<b>551,812</b>	<b>35</b>	<b>6,594</b>	<b>6,224,375</b>	<b>829,532</b>	<b>329,735</b>	<b>429,810</b>
Dist. 1, Big Elk.....	3	44,640	3,140	200	200	4,000	-----	37,000	-----	100	394,800	34,000	7,800	10,075
Dist. 2.....	13	34,296	2,675	237	376	5,145	1,745	23,858	5	255	433,268	74,770	31,410	20,450
Dist. 4, Francisco.....	8	6,563	2,246	29	1,262	950	-----	1,754	-----	341	92,725	20,500	7,200	15,055
Dist. 6, Living Springs.....	6	5,985	913	170	375	2,776	-----	4,729	-----	122	62,800	8,400	2,560	4,350
Dist. 8.....	6	6,240	396	530	860	2,280	-----	2,290	-----	210	29,980	4,000	2,050	4,300
Dist. 9, Pleasant Valley.....	9	7,820	1,427	963	360	895	60	4,075	-----	40	53,240	6,500	3,800	7,300
Dist. 10, Mountain View.....	12	27,777	586	269	349	904	1,795	23,716	-----	158	160,090	22,100	10,725	8,900
Dist. 11, Two Dot.....	6	16,414	998	60	60	1,345	-----	13,896	-----	55	167,690	27,500	13,000	8,450
Dist. 16, Harlowton.....	50	190,290	5,342	2,673	2,694	54,751	10,700	113,263	-----	807	1,077,628	120,550	60,400	56,680
Dist. 19, Labrie.....	17	39,728	3,698	710	1,517	7,716	-----	25,805	-----	294	369,904	43,100	13,160	39,470
Dist. 20, Shawmut.....	15	101,090	2,937	648	2,605	2,360	2,410	92,358	-----	150	654,916	56,192	20,600	29,435
Dist. 21, Judith Gap.....	41	49,405	10,074	1,190	8,798	10,796	-----	18,039	-----	688	474,819	76,620	28,900	62,140
Dist. 22, Kent.....	6	5,960	205	513	250	2,320	40	2,510	-----	120	50,300	10,700	3,450	3,575
Dist. 24, Hedgesville.....	16	9,171	707	760	394	4,702	154	2,448	-----	48	51,400	11,850	7,450	9,820
Dist. 25, Nihil.....	9	9,393	1,840	862	819	2,485	-----	4,061	-----	196	46,570	9,650	3,400	8,775
Dist. 26, Oxford.....	8	7,710	1,934	313	1,835	1,965	-----	1,476	-----	185	48,570	9,300	4,700	9,600



# AGRICULTURE—MONTANA

373

NUMBER OF FARMS, FARM ACREAGE, AND SPECIFIED FARM VALUES, BY COUNTIES AND MINOR CIVIL DIVISIONS: 1930—Continued

COUNTY AND MINOR CIVIL DIVISION	Number of farms April 1, 1930	ALL LAND IN FARMS, APRIL 1, 1930, CLASSIFIED ACCORDING TO USE IN 1929							SPECIFIED FARM VALUES, APRIL 1, 1930					
		All land in farms (acres)	Crop land			Pasture land			Wood-land not used for pasture (acres)	All other land in farms (acres)	Farm land and buildings (dollars)	All farm buildings (dollars)	Farmers' dwellings (dollars)	Farm implements and machinery (dollars)
			Crops harvested (acres)	Crop failure (acres)	Idle or fallow (acres)	Flow-able (acres)	Wood-land (acres)	All other (acres)						
<b>Wibaux County</b> .....	<b>469</b>	<b>378,952</b>	<b>109,284</b>	<b>2,640</b>	<b>37,741</b>	<b>25,681</b>	<b>293</b>	<b>179,880</b>	<b>4</b>	<b>21,450</b>	<b>5,190,280</b>	<b>961,080</b>	<b>441,840</b>	<b>692,898</b>
District 1.....	24	17,476	5,319	91	2,811	2,118	6	3,439	2	3,690	244,500	64,940	24,550	47,392
District 2.....	14	7,184	3,491	---	1,303	73	---	2,104	---	153	174,000	26,400	15,000	28,200
District 3.....	10	7,909	2,417	75	1,043	485	---	3,779	---	107	122,800	24,000	10,300	21,430
District 4.....	17	30,494	2,979	---	1,274	2,083	---	21,828	---	2,320	188,000	19,850	11,300	26,100
District 5.....	16	14,552	4,368	68	1,512	2,390	---	2,265	---	3,959	247,476	40,990	15,650	29,400
District 6.....	118	74,315	23,127	813	8,979	4,561	93	35,950	---	792	1,245,455	235,410	118,100	125,135
District 7.....	6	3,200	1,322	62	310	200	---	1,257	---	49	28,500	5,400	2,600	5,950
District 10.....	10	5,878	3,005	---	690	66	---	1,983	---	134	130,000	24,800	9,600	23,085
District 12.....	5	6,235	915	---	290	950	---	4,056	---	54	69,120	9,500	3,900	4,800
District 13.....	23	10,369	5,408	61	1,930	160	---	2,166	---	624	235,020	47,600	24,350	35,160
District 15.....	7	7,038	1,176	17	220	80	---	5,623	---	22	36,860	6,600	3,350	5,400
District 19.....	27	16,784	5,744	125	2,643	1,513	---	2,714	---	4,145	293,012	63,557	22,475	35,705
District 22.....	4	24,304	7,208	175	2,053	1,381	---	13,814	---	173	357,455	62,900	27,650	48,363
District 29.....	20	2,793	300	275	---	---	---	60	---	13	20,600	---	2,300	1,200
District 40.....	14	8,583	4,785	45	1,189	---	---	1,922	---	13	175,560	31,800	18,600	38,800
District 49.....	12	10,240	3,921	20	1,373	460	---	1,739	---	147	187,880	33,600	13,100	42,700
District 58.....	23	14,475	8,402	80	2,258	448	---	3,110	---	177	352,064	60,900	26,125	38,580
District 60.....	10	11,200	1,679	41	602	1,160	---	7,670	---	48	88,490	15,940	5,975	7,000
District 61.....	11	10,842	1,868	132	275	470	---	8,053	---	44	58,360	6,100	8,700	8,700
District 68.....	19	15,960	3,725	20	1,432	545	---	7,500	---	2,798	146,200	27,750	13,540	25,300
District 69.....	8	5,640	1,545	15	488	865	---	2,676	---	---	54,100	9,700	4,850	4,500
District 70.....	9	10,238	2,518	70	865	510	---	6,227	---	---	65,660	6,360	2,950	10,075
District 89.....	10	18,553	1,903	90	320	1,820	---	14,334	---	86	95,230	13,260	7,550	10,250
District 110.....	6	3,310	1,480	95	280	140	---	1,283	---	32	27,980	5,400	2,400	7,850
Joint district 6.....	7	4,960	1,541	60	894	475	---	1,883	---	107	74,600	13,750	6,350	12,897
Joint district 8.....	4	1,880	---	---	60	---	---	1,204	---	13	12,720	---	1,925	1,550
Joint district 16.....	17	9,437	5,083	80	1,892	984	---	4,21	---	2	253,293	72,353	27,650	31,451
Joint district 42.....	6	6,240	1,255	60	306	620	---	3,831	---	168	56,080	12,800	8,400	6,500
Joint district 72.....	6	3,680	814	70	370	300	40	1,835	---	251	47,300	6,781	3,390	5,950
All other minor civil divs. (4).....	6	13,186	1,353	---	75	150	---	11,561	---	47	68,965	5,250	2,300	3,485
<b>Yellowstone County</b> .....	<b>1,748</b>	<b>1,018,795</b>	<b>196,818</b>	<b>19,920</b>	<b>82,018</b>	<b>78,612</b>	<b>13,822</b>	<b>587,043</b>	<b>2,845</b>	<b>37,919</b>	<b>18,484,136</b>	<b>3,433,909</b>	<b>1,956,150</b>	<b>2,027,519</b>
Dist. 1, Pineview.....	16	12,480	1,431	294	699	1,318	280	8,444	---	14	60,525	13,080	8,020	5,100
Dist. 2, Billings.....	186	8,236	4,089	93	318	555	141	2,381	---	689	1,475,015	477,635	325,175	132,359
Dist. 3, Blue Creek.....	55	34,067	6,459	59	2,320	3,043	889	18,213	---	3,084	482,330	92,800	39,100	58,255
Dist. 4, Canyon Creek.....	25	4,809	2,981	17	241	1,310	---	6	---	254	566,700	65,850	39,350	29,277
Dist. 5, Evers.....	22	21,283	3,999	1,067	1,859	3,333	---	10,194	747	84	122,813	21,360	12,175	28,700
Dist. 6, Comanche.....	7	4,425	801	69	340	1,795	---	480	---	940	32,900	8,390	4,800	4,300
Dist. 7, Laurel.....	42	4,536	2,398	92	10	78	---	1,750	---	208	351,575	103,500	52,100	33,665
Dist. 8, Elder Grove.....	52	7,390	4,239	---	936	1,844	---	---	40	331	884,130	124,500	85,175	64,860
Dist. 9, Cold Springs.....	20	10,925	2,026	545	2,572	2,024	1,266	11,427	---	65	86,925	13,354	5,650	12,125
Dist. 10, Scandia.....	36	8,301	3,331	181	1,107	307	640	2,478	---	237	325,330	68,700	42,710	33,850
Dist. 12, Molt Lake Basin.....	22	48,020	9,112	360	3,098	12,002	---	16,045	---	7,403	551,420	75,900	32,150	44,835
Dist. 13, Cushman.....	12	10,420	3,289	761	1,730	486	1,600	2,902	---	242	88,100	13,650	5,800	18,850
Dist. 14, Hoskins Basin.....	16	13,876	2,340	860	2,230	1,570	---	6,788	---	49	108,265	9,550	4,530	17,140
Dist. 15, Custer.....	65	39,180	8,441	929	3,457	3,550	---	690	---	90	528,790	85,335	43,700	60,748
Dist. 16, Hibbard Creek.....	17	16,905	3,076	672	2,532	1,245	30	7,885	---	381	125,945	20,950	9,400	29,150
Dist. 17, Reservation.....	20	232,712	3,742	267	1,252									



AGRICULTURE—NEBRASKA

NUMBER OF FARMS, FARM ACREAGE, AND SPECIFIED FARM VALUES, BY COUNTIES AND MINOR CIVIL DIVISIONS: 1930

COUNTY AND MINOR CIVIL DIVISION	Number of farms April 1, 1930	ALL LAND IN FARMS, APRIL 1, 1930, CLASSIFIED ACCORDING TO USE IN 1929								SPECIFIED FARM VALUES, APRIL 1, 1930				
		All land in farms (acres)	Crop land			Pasture land			Wood-land not used for pasture (acres)	All other land in farms (acres)	Farm land and buildings (dollars)	All farm buildings (dollars)	Farmers' dwellings (dollars)	Farm implements and machinery (dollars)
			Crops harvested (acres)	Crop failure (acres)	Idle or fallow (acres)	Plow-able (acres)	Wood-land (acres)	All other (acres)						
<b>THE STATE</b>	<b>129,458</b>	<b>44,708,665</b>	<b>21,399,340</b>	<b>359,783</b>	<b>584,489</b>	<b>4,180,264</b>	<b>798,141</b>	<b>15,838,636</b>	<b>143,078</b>	<b>1,423,844</b>	<b>2,495,203,071</b>	<b>448,539,222</b>	<b>222,568,739</b>	<b>150,925,108</b>
<b>Adams County</b>	<b>1,715</b>	<b>347,541</b>	<b>269,642</b>	<b>1,989</b>	<b>1,113</b>	<b>21,270</b>	<b>2,618</b>	<b>39,981</b>	<b>602</b>	<b>10,526</b>	<b>28,712,538</b>	<b>5,430,720</b>	<b>2,688,780</b>	<b>1,774,762</b>
Ayr township	115	22,610	17,622	15	4	631	323	3,210	35	750	1,730,765	357,350	174,400	109,300
Blaine township	160	20,690	17,637	111	142	1,543	109	366	782	2,470,800	624,750	342,525	137,385	
Cottonwood township	86	20,717	12,676	223	12	1,174	236	5,723	41	632	1,340,935	408,140	163,650	92,110
Denver township	110	18,894	14,984	152	92	1,677	53	989	20	906	2,088,425	487,550	283,600	126,085
Highover township	107	21,134	16,837	5	20	1,384	36	2,307	446	602	1,798,542	266,470	133,380	87,810
Hlanland township	101	22,993	20,240	67	39	1,574	27	446	7	546	1,823,900	323,530	159,050	106,858
Juniata township	111	21,948	18,674	110	35	1,827	43	3,064	86	728	1,952,250	322,800	171,675	140,551
Kenesaw township	112	21,949	16,438	35	132	1,343	93	4,936	11	410	1,430,615	259,950	129,100	84,445
Little Blue township	102	20,960	14,090	12	20	1,396	96	8,942	2	577	1,325,410	177,500	85,250	73,275
Logan township	87	22,549	15,098	15	83	597	235	2,520	74	526	1,772,550	479,800	202,630	110,335
Roseland township	106	22,392	17,705	71	142	1,318	98	3,863	218	578	1,315,230	179,550	82,200	77,665
Silver Lake township	90	21,010	15,045	20	39	681	894	1,882	27	902	2,001,875	299,950	135,170	150,800
Verona township	118	23,870	19,776	549	98	933	59	1,551	1	551	1,850,400	277,700	147,300	122,450
Wanda township	96	22,147	17,987	372	69	2,921	50	1,098	10	565	1,713,850	224,105	121,850	97,093
West Blue township	98	19,693	16,612	152	77	1,681	48	3,374	69	728	1,836,039	372,875	178,050	123,865
Zero township	116	24,059	18,220	100	106	1,210	294							
<b>Antelope County</b>	<b>2,154</b>	<b>584,703</b>	<b>344,870</b>	<b>3,368</b>	<b>5,430</b>	<b>66,356</b>	<b>12,390</b>	<b>73,784</b>	<b>5,838</b>	<b>23,717</b>	<b>35,043,872</b>	<b>7,153,840</b>	<b>3,321,270</b>	<b>2,076,681</b>
Bazile township	114	22,329	16,049	22	108	4,649	110	341	66	994	1,782,135	351,600	153,000	94,306
Blaine township	85	21,764	14,360	550	754	2,056	493	2,520	53	978	1,086,600	197,900	87,650	78,125
Burnett township	100	22,596	14,743	33	130	2,306	512	3,884	1,121	1,121	2,310,616	439,220	219,050	114,390
Cedar township	130	23,781	17,762	33	173	4,415	415	2,642	3	1,388	2,332,558	392,050	211,700	110,710
Clearwater township	75	21,516	13,802	44	70	4,748	482	1,743	129	792	1,226,720	322,650	154,700	68,760
Crawford township	113	24,875	19,179	80	223	2,724	164	1,144	210	1,161	2,087,418	456,225	200,400	136,865
Custer township	85	22,430	14,787	465	528	728	145	4,287	261	1,171	1,229,660	253,100	127,530	118,360
Eden township	89	21,803	15,862	184	61	4,174	90	305	338	759	1,298,500	249,775	99,950	68,105
Elgin township	76	21,392	13,257	28	163	5,240	560	238	62	1,854	1,438,806	274,300	146,000	77,650
Ellsworth township	103	21,318	15,090	235	434	4,010	165	498	266	620	1,253,065	314,790	138,450	75,635
Elm township	91	20,438	12,680	20	137	1,531	108	5,098	45	819	1,586,000	255,750	136,250	90,740
Frenchtown township	73	23,393	14,469	151	245	2,798	1,538	3,593	20	579	861,220	307,350	151,250	72,125
Garfield township	97	23,438	16,730	178	165	3,875	170	1,037	166	1,097	1,237,395	359,800	158,550	96,600
Grant township	116	23,223	18,743	15	216	2,186	183	855	65	970	2,536,400	402,700	218,150	150,180
Lincoln township	73	24,133	14,492	180	173	3,529	211	4,213	195	1,170	1,226,100	231,100	96,700	77,450
Logan township	124	24,479	17,780	64	416	3,702	76	1,570	112	759	2,581,610	602,300	332,600	125,296
Neligh township	100	27,854	13,215	29	68	5,750	3,883	6,435	3,030	1,144	1,915,985	395,500	196,200	97,865
Oakdale township	89	18,143	11,907	172	31	1,870	930	3,417	159	66	1,372,250	272,400	136,600	76,230
Orad township	53	17,580	8,516	39	179	3,194	364	3,549	69	1,158	926,810	135,150	61,350	49,475
Royal township	83	22,574	15,552	305	281	1,803	495	4,329	139	700	1,182,600	267,600	117,600	65,700
Sherman township	66	23,024	10,388	60	280	4,453	335	6,863	99	544	1,003,650	191,400	68,800	63,235
Stanton township	61	20,655	13,173	253	300	4,513	107	6,890	96	1,323	713,130	227,500	104,800	45,030
Verdigris township	83	20,437	11,433	290	108	1,629	190	6,634	177	576	863,945	160,150	71,900	51,760
Willow township	75	21,224	11,751	40	176	3,303	254	7,539	88	1,073	1,066,940	192,780	90,090	72,350
<b>Arthur County</b>	<b>238</b>	<b>428,664</b>	<b>22,315</b>	<b>2,330</b>	<b>2,495</b>	<b>5,890</b>		<b>333,081</b>		<b>2,855</b>	<b>3,761,730</b>	<b>412,700</b>	<b>192,150</b>	<b>205,409</b>
Arthur precinct	61	86,435	13,801	415	600	1,670		69,924		25	636,490	125,000	65,800	54,300
Braden precinct	40	57,046	5,898	205	90	370		50,379		114	396,675	35,700	20,450	23,950
Edward precinct	38	73,043	7,826	75	420	1,255		63,223		112	482,490	48,700	17,250	19,150
Fora precinct	13	28,700	3,541	250	300	10		24,579		20	280,900	27,000	8,600	16,588
Lena precinct	22	74,288	11,140	20	100			63,038			820,560	60,800	23,650	24,261
Melrose precinct	12	18,371	3,141	375	200	260		14,395			194,850	20,000	10,250	11,200
Spotted Horse precinct	27	48,843	8,091	595	339	925		35,772		130	304,435	58,750	29,700	34,560
Tiuna precinct	25	44,960	8,735	415	535	1,030		31,771		2,454	335,330	33,750	16,450	21,350
<b>Banner County</b>	<b>342</b>	<b>370,737</b>	<b>126,448</b>	<b>5,085</b>	<b>22,706</b>	<b>47,316</b>	<b>400</b>	<b>162,982</b>	<b>849</b>	<b>5,093</b>	<b>6,333,520</b>	<b>808,700</b>	<b>329,635</b>	<b>756,340</b>
Epworth precinct	46	34,121	16,971	508	1,880	4,667		9,922		181	803,200	113,800	49,700	103,050
Flowerfield precinct	44	52,220	23,115	1,855	8,960	6,552		11,810		328	1,321,900	130,200	55,255	178,725
Hull precinct	42	47,010	12,227	286	430	11,211		22,518		324	733,300	74,050	33,710	67,550
Lone Pine precinct	38	55,345	12,869	349	1,350	6,878	100	32,148	25	1,635	626,440	126,350	42,550	72,800
Long Springs precinct	63	74,626	21,440	835	2,718	3,335		44,996	24	1,278	1,240,880	131,100	52,650	112,950
Lorraine precinct	43	35,169	17,170	371	6,121	1,802		9,293		212	825,200	86,200	35,200	107,205
Wright precinct	66	72,246	22,637	654	1,627	12,771	300	32,302	800	1,135	782,600	138,400	60,520	113,700
<b>Blaine County</b>	<b>278</b>	<b>356,601</b>	<b>72,794</b>	<b>868</b>	<b>4,736</b>	<b>13,576</b>	<b>2,862</b>	<b>245,077</b>	<b>319</b>	<b>16,349</b>	<b>3,010,309</b>	<b>567,927</b>	<b>302,300</b>	<b>218,173</b>
Brewster precinct	60	72,363	16,239	10	329	1,632	162	51,665	165	2,161	619,490	151,732	83,725	48,885
Dunn precinct	9	14,420	2,325	70	100	855	16	10,985	10	55	132,100	23,600	10,950	11,300
Dunning precinct	74	114,392	20,754	182	1,980	5,675	225	77,776	17	7,683	1,014,280	160,570	96,375	59,895
Edith precinct	40	41,809	10,120	70	1,000	1,290	1,729	27,662	8	774	324,820	59,750	20,725	18,520
Hardscrabble precinct	13	16,647	4,109	117	484	1,889	20	9,426	56	546	96,760	19,850	9,235	6,545
Hawley precinct	48	48,745	9,712	337	1,050	2,612	220	31,953	11	3,450	401,839	74,725	36,990	39,130
Hudson precinct	8	14,700	2,287		173			12,185		55	62,900	12,200	6,800	4,900
Purdum precinct	26	33,615	7,230	100	618	40	505	23,425	52	1,625	358,120	65,500	31,500	28,998
<b>Boone County</b>	<b>1,955</b>	<b>430,401</b>	<											

# AGRICULTURE—NEBRASKA

377

NUMBER OF FARMS, FARM ACREAGE, AND SPECIFIED FARM VALUES, BY COUNTIES AND MINOR CIVIL DIVISIONS: 1930—Continued

COUNTY AND MINOR CIVIL DIVISION	Number of farms April 1, 1930	ALL LAND IN FARMS, APRIL 1, 1930, CLASSIFIED ACCORDING TO USE IN 1929								SPECIFIED FARM VALUES, APRIL 1, 1930				
		All land in farms (acres)	Crop land			Pasture land			Wood-land not used for pasture (acres)	All other land in farms (acres)	Farm land and buildings (dollars)	All farm buildings (dollars)	Farmers' dwellings (dollars)	Farm implements and machinery (dollars)
			Crops harvested (acres)	Crop failure (acres)	Idle or fallow (acres)	Plow-able (acres)	Wood-land (acres)	All other (acres)						
<b>Boone County—Continued.</b>														
Midland precinct.....	133	24,353	18,028	180	241	4,121	144	90	649	2,575,360	608,300	313,500	147,704	
North Branch precinct.....	126	24,881	20,405	135	218	3,040	33	13	942	2,288,060	454,250	211,100	188,525	
Oakland precinct.....	209	70,864	35,094	325	60	5,742	567	25,310	2,563	4,446,600	930,300	417,300	217,655	
Plum Creek precinct.....	133	26,843	22,158	78	95	3,130	65	206	57	1,051	2,859,665	445,900	194,375	174,988
Roselma precinct.....	129	27,498	19,288	398	212	3,095	56	3,495	10	944	2,232,195	479,950	210,350	84,080
Shell Creek precinct.....	126	25,906	20,235	47	125	3,093	82	728	17	679	2,743,350	485,210	232,350	129,225
Weitzel precinct.....	123	22,358	17,552	69	254	3,278	147	368	10	680	2,469,185	513,300	239,900	127,525
<b>Box Butte County.....</b>	<b>914</b>	<b>675,210</b>	<b>302,748</b>	<b>14,534</b>	<b>90,548</b>	<b>139,408</b>	<b>1,150</b>	<b>170,128</b>	<b>81</b>	<b>36,617</b>	<b>30,062,425</b>	<b>2,684,350</b>	<b>1,336,625</b>	<b>1,765,592</b>
Alliance precinct.....	4	207	164	5	25	2,791	21,018	9	4	28,200	17,200	6,800	1,675	
Box Butte precinct.....	148	90,870	60,778	500	2,791	21,018	4,331	3,733	15	1,070	3,779,130	449,250	249,000	309,675
Boyd precinct.....	73	61,707	24,014	308	39	4,331	11,237	29,759	8	2,663	2,112,285	350,050	142,550	147,500
Dorsey precinct.....	163	63,273	37,772	2,322	1,068	11,237	413	562	5,789	2,681,320	443,150	219,550	251,950	
Lake precinct.....	113	39,646	24,534	1,627	1,502	6,556	2	3,938	43	1,144	1,795,980	334,300	179,075	164,385
Lawn precinct.....	82	89,952	26,079	535	2,226	23,745	65	36,689	3	613	2,196,765	287,100	153,700	175,246
Liberty precinct.....	50	63,897	17,119	1,263	3,636	15,252	440	24,749	1	1,418	1,271,400	118,600	50,150	124,420
Nonparall precinct.....	110	59,340	36,919	995	2,366	16,002	170	15	1,973	2,234,700	285,735	149,560	254,755	
Running Water precinct.....	45	25,910	15,064	153	1,597	3,510	200	100	5,286	876,740	126,700	56,750	96,900	
Snake Creek precinct.....	20	87,106	23,368	1,205	2,037	13,643	30	45,715	1,208	1,003,960	47,150	16,225	50,586	
Wright precinct.....	106	93,312	36,042	5,443	3,286	22,187	24,611	24,611	1,143	2,111,025	225,115	114,175	191,900	
<b>Boyd County.....</b>	<b>1,048</b>	<b>318,960</b>	<b>176,656</b>	<b>928</b>	<b>648</b>	<b>36,182</b>	<b>8,396</b>	<b>83,307</b>	<b>1,532</b>	<b>11,315</b>	<b>14,765,024</b>	<b>2,875,076</b>	<b>1,534,110</b>	<b>948,325</b>
Basin township.....	102	76,855	33,580	180	20	25,556	2,302	11,428	741	3,048	2,160,935	413,281	169,600	175,033
Bristow township.....	71	18,897	10,055	60	45	225	348	7,641	5	618	913,800	163,975	83,175	62,615
Bush township.....	106	31,133	17,699	289	102	1,400	708	9,191	193	1,701	1,261,030	259,510	122,075	74,435
Butte township.....	116	31,138	19,461	101	37	1,170	813	9,201	45	310	1,881,155	318,050	146,350	106,075
Lynch township.....	88	22,550	12,110	153	55	846	797	7,537	119	933	824,620	161,879	76,600	49,245
McCully township.....	111	31,730	20,273	5	5	2,465	1,119	7,217	54	397	1,617,180	228,935	154,008	110,345
Morton township.....	134	35,309	21,410	85	110	1,441	1,197	6,841	28	1,197	2,284,843	502,145	237,200	137,725
Mullen township.....	60	19,193	9,797	12	94	632	616	6,662	82	1,236	734,624	136,245	50,050	44,430
Spencer township.....	125	32,614	19,868	43	32	1,238	315	10,379	246	899	2,658,297	401,465	188,150	120,422
Wars township.....	75	19,591	13,003	3	146	1,209	181	4,313	19	717	997,540	217,550	106,950	83,610
<b>Brown County.....</b>	<b>706</b>	<b>600,468</b>	<b>165,521</b>	<b>2,371</b>	<b>3,082</b>	<b>52,824</b>	<b>13,850</b>	<b>812,699</b>	<b>4,467</b>	<b>45,654</b>	<b>7,700,625</b>	<b>1,619,965</b>	<b>892,975</b>	<b>555,024</b>
Ainsworth precinct.....	153	59,067	27,136	533	511	25,259	201	1,024	872	4,431	2,106,215	485,600	266,150	128,095
Buffalo precinct.....	53	36,891	13,590	110	110	20,709	115	62	2,305	879,875	165,150	100,350	61,091	
Cakamus precinct.....	28	35,240	8,160	203	684	590	10	21,253	1	4,339	215,140	29,840	14,000	14,488
Chester precinct.....	29	35,418	5,729	66	323	1,985	15	22,502	5	5,293	157,550	19,500	9,100	10,940
Fairfield precinct.....	18	30,460	3,313	160	70	1,020	1,020	22,065	60	772	114,500	22,150	13,550	13,100
Garfield precinct.....	52	34,515	12,793	360	346	830	1,587	17,339	1,095	165	556,600	123,450	60,650	64,200
Johnstown precinct.....	145	101,671	31,952	281	198	150	2,485	65,426	220	959	1,508,465	360,550	223,950	114,300
Lakeland precinct.....	24	54,793	7,258	50	45	2,970	39,920	1,370	3,180	438,465	56,545	24,800	20,282	
Moon Lake precinct.....	21	42,885	9,380	47	47	29,759	2	29,759	2	3,744	204,000	52,800	18,475	25,000
Pine precinct.....	50	19,009	8,371	210	30	686	1,362	6,885	565	900	366,200	71,210	45,700	26,523
Pine Glen precinct.....	44	32,450	10,908	135	220	535	4,085	14,922	205	1,430	403,870	73,390	41,375	27,470
Smith precinct.....	24	40,275	9,095	283	335	800	20	26,954	8,808	204,340	50,250	21,500	16,573	
Valley precinct.....	30	33,571	7,274	80	70	1,230	23,423	72	2,592	246,720	47,405	20,750	19,552	
Wilson precinct.....	37	36,823	10,502	10	140	1,220	18,155	18,155	6,736	243,625	62,825	28,325	22,900	
<b>Buffalo County.....</b>	<b>2,429</b>	<b>581,498</b>	<b>374,045</b>	<b>5,150</b>	<b>6,163</b>	<b>61,113</b>	<b>6,965</b>	<b>107,031</b>	<b>1,396</b>	<b>16,635</b>	<b>38,837,234</b>	<b>6,925,112</b>	<b>3,642,885</b>	<b>2,135,188</b>
Armada township.....	83	24,348	12,897	120	202	2,883	335	6,806	22	1,083	1,142,485	202,565	104,600	61,350
Beaver township.....	89	19,679	11,382	42	296	3,115	138	6,693	25	479	1,184,800	190,550	99,550	63,850
Cedar township.....	107	22,034	14,940	87	296	3,115	288	2,714	6	588	1,413,545	250,200	120,100	71,595
Center township.....	138	27,918	21,037	638	860	1,884	334	2,597	105	463	2,907,500	436,450	242,450	179,425
Cherry Creek township.....	70	23,643	11,088	47	47	356	986	10,040	26	500	1,277,525	231,200	110,200	106,235
Collins township.....	73	14,153	8,398	284	47	2,321	317	2,640	9	753	1,340,122	327,750	162,650	63,110
Divide township.....	110	29,285	20,454	19	35	2,321	317	2,640	9	753	1,616,445	286,850	158,660	90,370
Elm Creek township.....	128	25,677	16,871	381	361	676	312	6,058	243	775	2,308,830	410,342	209,830	131,169
Gardner township.....	106	22,840	15,908	50	188	4,251	10	1,851	8	576	1,535,850	283,500	124,050	94,885
Garfield township.....	70	18,384	9,754	26	107	1,030	750	6,198	89	490	1,263,100	272,500	156,750	75,275
Gibbon township.....	137	23,630	18,661	467	121	2,751	125	412	58	915	2,696,000	452,135	271,250	111,460
Grant township.....	88	21,995	15,335	451	19	2,770	543	2,080	71	726	1,322,365	245,950	134,400	65,525
Harrison township.....	56	22,268	10,883	60	309	1,297	265	8,472	5	977	788,610	122,450	72,625	40,320
Kearney township.....	63	2,501	1,719	402	113	119	8	13	127	499,600	135,925	89,650	15,340	
Levan township.....	68	21,403	11,588	233	704	1,405	535	5,831	10	1,097	931,600	214,000	105,500	57,210
Leup township.....	105	26,674	16,678	85	26	85	26	8,762	5	798	1,438,750	284,250	119,100	84,200
Odessa township.....	102	28,607	17,043	290	565	1,420	71	8,251	5	987	1,918,345	395,040	164,550	100,150
Platte township.....	57	12,036	8,031	273	450	362	85	1,999	71	765	1,037,830	186,400	89,160	57,375
Riverdale township.....	74	17,985	12,591	426	596	555	404	2,677	55	681	1,223,185	290,370	110,950	47,385
Rusco township.....	80	25,686	16,712	52	183	7,974	800	2,677	145	145	1,211,350	199,925	92,900	68,539
Sartoria township.....	58	22,565	11,342	25	220	1,070	200	9,048	57	608	841,162	150,060	77,550	62,325
Schneider township.....	106	24,615	16,331	384	618	2,862	13	3,546	190	665	1,674,255	281,080	153,000	94,325
Scott township.....	66	21,550	13,213	25	282	7,833	388	634	10	298	1,712			

AGRICULTURE—NEBRASKA

NUMBER OF FARMS, FARM ACREAGE, AND SPECIFIED FARM VALUES, BY COUNTIES AND MINOR CIVIL DIVISIONS: 1930—Continued

COUNTY AND MINOR CIVIL DIVISION	Number of farms April 1, 1930	ALL LAND IN FARMS, APRIL 1, 1930, CLASSIFIED ACCORDING TO USE IN 1929								SPECIFIED FARM VALUES, APRIL 1, 1930				
		All land in farms (acres)	Crop land			Pasture land			Wood-land not used for pasture (acres)	All other land in farms (acres)	Farm land and buildings (dollars)	All farm buildings (dollars)	Farmers' dwellings (dollars)	Farm implements and machinery (dollars)
			Crops harvested (acres)	Crop failure (acres)	Idle or fallow (acres)	Plowable (acres)	Wood-land (acres)	All other (acres)						
<b>Burt County</b> .....	<b>1,569</b>	<b>297,184</b>	<b>222,215</b>	<b>918</b>	<b>485</b>	<b>24,722</b>	<b>5,427</b>	<b>17,191</b>	<b>1,563</b>	<b>14,013</b>	<b>40,210,194</b>	<b>6,680,630</b>	<b>3,165,615</b>	<b>2,237,809</b>
Arizona township.....	150	34,917	27,218	512	7	3,166	548	101	271	3,004	3,997,400	550,330	258,705	267,745
Bell Creek township.....	132	23,744	18,797	4	100	2,254	81	1,273	238	997	4,280,840	822,050	381,050	225,310
Craig township.....	211	35,096	25,922	125	81	1,783	317	5,711	75	1,132	5,522,274	754,327	398,835	260,613
Decatur township.....	240	38,710	30,221	45	35	996	1,292	4,025	313	1,773	3,826,597	758,820	362,450	233,483
Everest township.....	99	19,830	15,229	73	23	2,468	197	899	121	820	3,207,110	444,733	232,200	163,671
Logan township.....	155	25,887	21,456	10	58	2,713	122	575	50	903	4,088,515	789,370	375,400	248,585
Oakland township.....	87	15,581	12,020	2	-----	1,553	64	1,020	92	830	2,742,935	510,000	221,650	137,005
Pershing township.....	90	18,261	14,043	10	10	2,235	208	1,114	119	622	3,260,490	580,790	234,550	160,660
Riverside township.....	73	13,144	11,251	24	34	971	166	3	33	662	1,423,692	210,600	113,075	86,990
Silver Creek township.....	119	23,084	17,350	-----	22	1,432	1,395	1,653	194	1,068	2,476,475	362,600	173,650	139,160
Summit township.....	213	38,830	29,398	113	115	5,151	1,067	817	57	2,112	5,375,366	871,010	414,060	323,747
<b>Butler County</b> .....	<b>1,863</b>	<b>362,110</b>	<b>273,844</b>	<b>717</b>	<b>2,535</b>	<b>37,236</b>	<b>7,221</b>	<b>27,763</b>	<b>1,111</b>	<b>11,863</b>	<b>61,729,739</b>	<b>7,294,875</b>	<b>3,395,065</b>	<b>2,646,812</b>
Alexis township.....	94	20,294	14,718	121	145	1,705	1,394	1,625	31	555	2,535,875	352,650	160,650	126,825
Bone Creek township.....	101	22,194	16,507	96	209	2,664	569	1,495	56	698	3,032,210	369,300	154,500	159,641
Center township.....	115	25,038	17,941	64	262	2,065	183	1,924	12	654	3,805,890	583,125	269,500	227,348
David City township.....	4	4	2	-----	-----	-----	-----	-----	-----	-----	29,000	25,000	8,500	2,750
Franklin township.....	136	22,211	14,995	20	162	2,971	110	3,243	45	665	3,155,000	511,000	254,955	200,662
Linwood township.....	118	22,105	14,713	33	171	2,727	379	2,834	100	1,148	2,502,555	238,935	125,730	136,555
Oak Creek township.....	113	20,185	13,645	20	605	2,179	1,899	872	85	980	2,637,740	325,225	154,650	118,980
Olive township.....	106	23,109	17,832	22	59	2,160	164	2,163	35	688	3,405,975	379,850	181,900	150,880
Platte township.....	45	10,833	7,705	-----	20	364	451	1,643	232	313	1,481,225	210,500	98,750	83,875
Plum Creek township.....	99	22,602	17,899	95	42	2,259	46	1,543	17	701	3,100,710	557,500	269,800	196,725
Reading township.....	124	24,419	20,311	11	215	2,047	411	676	44	510	3,180,870	372,480	152,300	178,167
Reading township.....	131	22,577	18,671	9	70	2,526	69	2,381	69	791	3,499,800	510,875	231,800	183,480
Richardson township.....	123	22,693	16,203	24	187	2,343	481	1,982	122	411	2,830,825	420,400	205,150	118,175
Savannah township.....	83	17,400	13,219	71	11	1,339	56	1,820	53	404	3,240,575	462,565	196,750	159,480
Skull Creek township.....	122	21,475	15,225	22	110	3,235	216	1,820	53	404	3,240,575	462,565	196,750	159,480
Summit township.....	116	22,941	18,279	41	20	1,896	209	1,144	46	436	3,103,585	486,325	247,250	166,304
Ulysses township.....	118	23,465	18,243	70	114	2,707	487	1,063	128	653	3,534,575	550,650	235,460	175,918
Union township.....	135	21,455	17,456	9	117	1,990	117	950	26	796	3,409,870	639,730	284,550	156,555
<b>Cass County</b> .....	<b>2,060</b>	<b>339,291</b>	<b>243,323</b>	<b>2,495</b>	<b>3,891</b>	<b>32,743</b>	<b>22,640</b>	<b>20,098</b>	<b>1,951</b>	<b>12,033</b>	<b>44,638,165</b>	<b>8,144,691</b>	<b>4,233,303</b>	<b>2,374,974</b>
Avoos precinct.....	126	17,214	11,439	46	239	1,677	2,484	346	89	794	2,278,585	427,950	237,250	86,776
Center precinct.....	119	21,447	16,267	276	135	1,692	837	1,308	54	658	3,009,815	601,600	285,450	163,674
Eight Mile Grove precinct.....	137	22,909	16,233	80	462	1,490	2,046	1,728	84	786	2,837,400	532,100	289,225	170,000
Elmwood precinct.....	118	22,978	17,976	78	277	1,485	173	2,077	29	883	3,340,015	632,100	297,600	204,955
Greenwood precinct.....	121	22,495	17,249	92	30	3,284	318	818	55	649	3,030,260	470,645	222,800	158,889
Liberty precinct.....	143	19,619	13,145	601	406	1,354	2,366	752	236	729	2,593,044	402,559	225,900	117,157
Louisville precinct.....	73	11,442	7,256	84	229	919	2,225	306	40	383	1,314,005	209,020	164,100	72,162
Mount Pleasant precinct.....	115	23,778	17,531	335	715	3,006	402	1,050	58	672	3,386,125	543,750	245,900	198,812
Nehawka precinct.....	81	16,999	10,627	589	71	1,523	2,487	538	471	663	2,209,365	442,195	224,400	122,282
Plattsmouth precinct.....	246	28,263	18,917	88	292	3,116	2,894	1,848	63	1,045	3,527,050	770,995	478,570	152,070
Rock Bluffs precinct.....	201	22,433	22,899	16	195	2,467	2,779	2,917	436	724	4,049,000	598,500	297,850	212,800
Salt Creek precinct.....	87	14,824	11,576	41	68	1,198	544	498	140	759	2,105,145	359,550	187,400	134,265
South Bend precinct.....	100	17,674	12,193	6	408	1,661	1,987	630	77	732	1,943,920	406,380	214,400	110,068
Stove Creek precinct.....	128	21,899	16,116	3	347	3,792	376	475	55	735	3,185,675	497,675	272,200	164,228
Tipton precinct.....	127	22,783	17,555	45	43	1,582	106	2,497	30	865	2,709,080	532,500	292,450	183,507
Weeping Water precinct.....	138	22,444	16,223	115	74	2,297	546	2,220	34	926	3,114,681	648,172	307,808	186,966
<b>Cedar County</b> .....	<b>2,193</b>	<b>445,413</b>	<b>329,180</b>	<b>1,748</b>	<b>1,083</b>	<b>42,008</b>	<b>8,279</b>	<b>49,914</b>	<b>1,716</b>	<b>17,475</b>	<b>45,032,726</b>	<b>9,712,085</b>	<b>4,467,415</b>	<b>2,749,223</b>
Precinct 1.....	91	21,666	12,566	73	290	2,513	3,182	2,048	94	1,021	1,765,535	480,105	216,550	110,420
Precinct 2.....	69	14,490	9,942	-----	-----	1,393	1,182	1,538	229	506	1,258,190	251,500	124,775	75,190
Precinct 3.....	102	22,422	14,954	-----	50	1,228	127	6,207	81	825	1,735,975	466,600	212,000	112,740
Precinct 4.....	90	21,850	15,413	10	140	3,863	65	1,761	96	538	2,164,890	554,300	305,400	100,190
Precinct 5.....	87	24,771	15,596	660	8	3,803	179	4,258	138	1,129	2,182,585	494,775	221,600	84,105
Precinct 6.....	61	12,721	7,537	163	-----	172	1,383	3,018	140	366	804,900	204,175	93,380	40,500
Precinct 7.....	102	21,724	16,289	57	58	1,045	384	2,777	211	883	1,667,670	400,650	202,050	101,440
Precinct 8.....	111	21,390	15,143	45	179	1,412	448	2,481	71	1,411	2,137,075	486,825	217,210	121,250
Precinct 9.....	88	14,931	11,182	39	1	1,294	361	1,661	14	389	1,415,386	366,300	200,550	85,150
Precinct 9A.....	17	4,094	2,851	-----	47	531	103	438	6	98	390,700	77,900	38,450	20,100
Precinct 10.....	80	21,421	14,162	15	20	1,528	8	5,011	82	655	1,717,240	410,500	184,850	85,260
Precinct 11.....	117	22,914	18,291	-----	94	2,708	122	689	62	948	2,076,650	380,125	162,900	147,260
Precinct 12.....	107	25,086	16,551	227	67	1,194	422	3,663	10	912	2,193,770	500,580	190,400	140,620
Precinct 13.....	110	21,822	17,004	-----	12	2,080	21	1,985	96	724	2,332,075	448,700	193,750	135,945
Precinct 14.....	115	22,142	17,157	-----	45	2,327	114	1,681	116	702	2,432,930	452,000	228,350	189,734
Precinct 15.....	117	22,914	17,950	32	45	2,493	61	1,536	30	767	2,838,650	488,150	223,400	170,220
Precinct 16.....	129	22,594	18,546	20	15	2,112	65	801	79	896	2,825,100	422,750	178,050	167,445
Precinct 17.....	106	21,305	17,062	-----	7	1,042	13	2,514	10	1,110	2,328,450	449,900	172,000	138,680
Precinct 18.....	114	22,827	18,583	-----	79	2,339	32	793	42	959	2,371,600	481,250	182,900	148,275
Precinct 19.....	149	21,980	17,706	7	20	2,357	17	947	29					

# AGRICULTURE—NEBRASKA

379

NUMBER OF FARMS, FARM ACREAGE, AND SPECIFIED FARM VALUES, BY COUNTIES AND MINOR CIVIL DIVISIONS: 1930—Continued

COUNTY AND MINOR CIVIL DIVISION	Number of farms April 1, 1930	ALL LAND IN FARMS, APRIL 1, 1930, CLASSIFIED ACCORDING TO USE IN 1929								SPECIFIED FARM VALUES, APRIL 1, 1930				
		All land in farms (acres)	Crop land			Pasture land			Wood-land not used for pasture (acres)	All other land in farms (acres)	Farm land and buildings (dollars)	All farm buildings (dollars)	Farmers' dwellings (dollars)	Farm implements and machinery (dollars)
			Crops harvested (acres)	Crop failure (acres)	Idle or fallow (acres)	Plow-able (acres)	Wood-land (acres)	All other (acres)						
<b>Chase County—Continued.</b>														
Lamar precinct.....	58	27,732	16,972	2,598	1,615	4,015	1,635	9,852	975	803,067	88,560	45,440	79,990	
Logan precinct.....	37	23,971	12,137	20				9,852	327	781,560	55,800	45,760	55,647	
Macdonia precinct.....	59	39,192	21,808	577	2,650	8,893		4,092	567	1,405,460	168,250	85,150	126,401	
Pearl precinct.....	20	18,667	8,119	235	45	898		9,546	324	356,724	60,500	25,800	15,150	
Pioneer precinct.....	75	50,010	25,875	100	25	1,780		22,295	10	1,765,485	237,860	117,250	137,825	
Valley precinct.....	57	37,878	11,026	463	759	22,310	1	2,135	54	1,130,484	79,400	34,225	45,870	
Wauneta precinct.....	78	45,616	17,064	95	127	1,473	102	25,963	181	1,647,700	270,100	154,450	119,815	
<b>Cherry County.....</b>	<b>1,480</b>	<b>3,419,445</b>	<b>605,076</b>	<b>6,825</b>	<b>5,171</b>	<b>110,091</b>	<b>10,385</b>	<b>2,591,533</b>	<b>3,500</b>	<b>86,864</b>	<b>29,586,517</b>	<b>3,615,210</b>	<b>1,722,840</b>	<b>1,568,115</b>
Barley precinct.....	25	158,807	16,358	70		1,560		135,916	20	4,883	1,081,700	79,500	25,885	32,850
Buffalo Lake precinct.....	22	107,791	13,542					89,559	4,690	700,412	37,850	21,550	24,070	
Calf Creek precinct.....	27	66,260	9,632	120	100			53,938	3,060	561,180	21,950	21,950	35,250	
Cleveland precinct.....	18	97,672	16,020			440	30	80,756	426	893,900	85,600	41,900	37,644	
Cody precinct.....	64	79,728	13,739	260	988	665	1,315	61,956	20	785	575,555	98,000	45,260	61,875
Crookston precinct.....	67	81,591	17,604	275	683	4,005	10	38,363	2	649	807,065	123,695	67,125	63,815
Dewey Lake precinct.....	21	61,204	17,826	80		1,110	50	69,158		3,041	539,556	89,500	32,750	20,525
Elli precinct.....	47	109,850	12,188	8	40	310	940	95,921	8	435	877,060	104,300	53,250	67,125
Elsmere precinct.....	23	34,581	7,865					26,454	20	232	328,800	30,950	28,900	28,900
Enlow precinct.....	24	146,103	17,070			5,580		114,203	10	8,305	1,133,180	53,950	34,200	23,190
Evergreen precinct.....	18	55,879	12,664			1,460	25	32,628		5,202	476,119	58,200	29,700	18,100
Fern precinct.....	10	42,900	5,277	100				36,637		286	344,880	48,300	18,800	13,850
Georgia precinct.....	57	71,755	16,236	446	170	4,799	1,731	45,643	480	2,050	536,207	101,000	55,075	44,245
Gilaspie precinct.....	22	153,830	13,395			300		138,790	10	1,305	1,084,340	69,800	30,500	32,630
Goose Creek precinct.....	37	86,880	19,008					67,435		546	772,460	107,000	35,800	40,000
Irwin precinct.....	47	117,281	20,084	50		2,716	20	94,116		235	1,469,408	184,510	89,200	66,425
Jensen precinct.....	10	42,414	8,759	5	6	3,365		32,965		284	336,960	24,850	9,600	14,025
Kennedy precinct.....	27	143,540	22,754			119,536	646	604		1,198,200	82,545	35,400	55,934	
Kewanee precinct.....	37	25,773	10,326	118	530	1,805	985	11,448	235	523	350,885	60,700	39,100	42,250
King precinct.....	31	69,610	10,260		45	250		57,160		1,865	674,870	45,650	23,250	29,600
Lackey precinct.....	22	43,052	5,409			110		37,207		326	410,890	45,100	26,550	30,325
Lavaca precinct.....	36	77,586	14,007	100	170	4,413	80	58,641	5	170	698,599	80,800	44,476	39,372
Loup precinct.....	58	210,219	45,274	1,200	60	15,210	60	139,604		8,811	1,618,755	197,600	77,900	75,719
Merriman precinct.....	78	138,446	19,366	60	143	8,966	589	98,606	582	10,152	1,020,705	137,425	73,500	44,090
Middle Prong precinct.....	6	29,445	2,390					27,058			262,630	17,705	8,950	10,175
Military precinct.....	37	16,077	7,080	154		1,146	575	6,747	17	358	286,250	47,760	24,400	34,080
Mother Lake precinct.....	43	200,682	23,662	100		21,870		154,530		520	1,990,033	174,700	90,050	72,760
Nenzel precinct.....	41	58,085	12,628	764	390	4,429	810	35,311	10	2,753	522,093	90,975	39,975	37,715
Pershing precinct.....	40	35,664	11,907	323	153	1,023		21,962		296	423,620	102,900	51,650	44,010
Pleasant Hill precinct.....	32	45,636	10,046			4,270		31,041		279	484,840	72,150	34,800	32,965
Reeves precinct.....	45	65,662	20,589	680	778	1,940		40,824		831	430,035	97,650	42,770	49,793
River precinct.....	28	37,545	8,229	125	240	2,105	20	26,055		771	202,267	36,720	18,450	16,500
Russell precinct.....	17	134,820	15,448	20		7,790		116,284	20	1,258	1,207,908	97,100	33,825	44,630
Schlagel precinct.....	20	53,605	9,802	260	60	2,972	230	39,786		486	338,580	16,900	26,900	
Sparks precinct.....	54	31,075	12,929	395	90	1,385	2,304	13,725		247	509,300	101,750	38,900	67,040
Steen precinct.....	29	60,342	10,952	485	105			47,138		1,662	428,320	81,800	45,700	41,900
Table precinct.....	53	22,616	12,820	269	160	1,814	364	6,400	5	784	413,600	82,650	39,250	45,432
Valentine precinct.....	56	44,235	7,669	195	50	4,089	235	20,335	690	10,972	632,070	149,925	83,250	39,645
Wells precinct.....	25	64,193	12,742	90	90	2,034		74,884		4,353	743,470	58,950	25,750	37,875
Wilson precinct.....	27	51,140	11,530					39,380			384,480	53,700	28,030	28,950
Wood Lake precinct.....	84	212,216	53,711	23	120	330		155,193	720	2,119	1,845,455	264,200	122,650	87,425
<b>Cheyenne County.....</b>	<b>1,116</b>	<b>646,466</b>	<b>335,900</b>	<b>21,924</b>	<b>64,981</b>	<b>64,294</b>	<b>1,735</b>	<b>128,814</b>	<b>504</b>	<b>28,314</b>	<b>22,612,817</b>	<b>3,478,070</b>	<b>1,656,178</b>	<b>2,427,898</b>
Bronson precinct.....	32	27,470	8,172	70	855	3,832		13,402	146	993	614,200	83,870	40,918	64,707
Bunker Hill precinct.....	44	19,841	13,182	347	2,519	1,449		1,261	6	1,077	975,310	144,000	60,000	103,600
Chamb rs precinct.....	65	46,971	19,575	2,928	3,791	3,438		14,364		2,877	1,052,507	117,875	57,255	147,098
Colton precinct.....	115	53,610	31,954	185	1,048	4,054	26	12,075	10	4,259	1,600,690	273,850	130,600	189,780
Davison precinct.....	106	58,622	35,556	4,218	8,061	6,192	6	1,978		2,611	2,844,815	403,245	188,800	244,974
Eagle precinct.....	58	30,252	17,374		1,249	1,022		7,234	10	3,263	1,017,565	208,450	89,550	129,100
Gurley precinct.....	100	33,222	1,555	4,157	10,734			1,026	2	1,005	2,368,455	334,550	167,800	207,610
Huntsman precinct.....	41	22,263	11,885	1,710	2,509	2,678		1,796		1,685	969,100	151,200	81,600	128,550
Lodgepole precinct.....	138	78,815	36,248	1,066	2,114	6,857	970	29,229	5	2,656	2,329,200	377,100	158,500	221,941
Lorenzo precinct.....	51	32,989	17,871	3,061	5,667	3,102		2,523		765	1,162,330	170,000	79,200	106,533
Pleasant View precinct.....	33	17,700	10,171	1,155	2,773	1,658	3	1,706		1,284	569,925	86,775	46,025	67,875
Potter precinct.....	68	61,235	24,943	1,027	9,298	3,599	631	19,238	125	2,374	1,796,050	227,280	116,480	190,295
Sidney precinct.....	109	65,191	26,310	4,177	6,341	8,674		17,704		1,985	2,047,020	363,675	186,000	236,722
Trognitz precinct.....	57	28,130	16,443	152	6,297	3,285		834	75	1,044	1,209,440	206,500	95,670	128,293
Union Valley precinct.....	99	51,676	32,994	1,335	8,302	3,990		4,444	125	496	2,026,310	348,550	183,410	202,165
<b>Clay County.....</b>	<b>1,782</b>	<b>359,499</b>	<b>295,002</b>	<b>780</b>	<b>530</b>	<b>24,143</b>	<b>3,199</b>	<b>24,304</b>	<b>611</b>	<b>10,930</b>	<b>31,634,172</b>	<b>4,775,260</b>	<b>2,402,735</b>	<b>1,897,215</b>
Edgar township.....	123	21,815	17,849	29	70	1,190	73	1,950	51	606	1,991,150	280,400	218,200	117,250
Eldorado township.....	103	22,080	18,590	5	44	1,121	121	1,289	28	596	1,935,650	316,350	142,600	136,995
Fairfield township.....	144	24,689	18,723	249	45	4,607	389	3,800	105	659	2,182,210	352,300	164,405	154,660
Glenville township.....	101	21,763	18,184	135	15	1,064	121	1,746	24	484	1,775,120	268,950	104,100	111,380
Harvard township.....	131	28,058	19,100	6	7	726	598	1,613	201	807	2,607,780	440,400	274,550	168,260
Inland township.....	111	21,209	18,515	11	15	1,670	71	1,363		564	1,97			

AGRICULTURE—NEBRASKA

NUMBER OF FARMS, FARM ACREAGE, AND SPECIFIED FARM VALUES, BY COUNTIES AND MINOR CIVIL DIVISIONS: 1930—Continued

COUNTY AND MINOR CIVIL DIVISION	Number of farms April 1, 1930	ALL LAND IN FARMS, APRIL 1, 1930, CLASSIFIED ACCORDING TO USE IN 1929									SPECIFIED FARM VALUES, APRIL 1, 1930				
		All land in farms (acres)	Crop land				Pasture land			Wood-land not used for pasture (acres)	All other land in farms (acres)	Farm land and buildings (dollars)	All farm buildings (dollars)	Farmers' dwellings (dollars)	Farm implements and machinery (dollars)
			Crops harvested (acres)	Crop failure (acres)	Idle or fallow (acres)	Plow-able (acres)	Wood-land (acres)	All other (acres)							
<b>Clay County—Continued.</b>															
Marshall township.....	92	21,205	17,701	54	20	1,956	15	786	673	1,681,660	241,500	104,950	118,000		
School Creek township.....	111	22,762	18,738	9	9	2,141	267	650	926	2,114,160	326,250	150,200	118,545		
Sheridan township.....	100	22,525	17,606	50	70	2,596	25	1,570	678	1,617,900	205,450	87,850	105,745		
Spring Ranch township.....	103	22,533	15,773	50	70	911	1,040	4,004	680	1,743,085	253,750	107,900	91,505		
Sutton township.....	110	21,274	17,444	17	29	2,315	47	564	853	1,840,420	254,485	148,500	71,540		
<b>Colfax County.....</b>	<b>1,393</b>	<b>343,947</b>	<b>189,245</b>	<b>326</b>	<b>549</b>	<b>17,179</b>	<b>2,865</b>	<b>30,700</b>	<b>601</b>	<b>7,482</b>	<b>41,254,101</b>	<b>6,186,748</b>	<b>3,204,315</b>	<b>2,040,315</b>	
Adams precinct.....	184	23,323	17,647	12	12	1,763	207	2,818	280	596	4,027,500	735,850	343,350	168,721	
Colfax precinct.....	81	16,405	13,560	11	32	1,860	175	747	12	488	2,328,475	449,025	251,300	170,565	
Grant precinct.....	112	21,713	17,008	54	45	1,556	172	2,003	42	733	3,529,095	487,350	227,950	184,913	
Lincoln precinct.....	152	23,273	17,949	50	140	1,853	130	2,113	96	942	4,110,866	726,103	358,350	227,686	
Maple Creek precinct.....	119	21,511	16,608	25	81	1,593	217	2,048	39	695	3,625,925	596,200	316,900	183,320	
Midland precinct.....	138	23,412	18,873	42	194	1,200	3,483	5	695	4,087,355	504,300	278,700	210,275		
Riethland precinct.....	87	22,759	15,324	87	51	513	282	5,741	27	784	3,132,975	409,100	177,950	140,265	
Rogers precinct.....	60	11,253	8,818	66	79	1,067	157	868	198	1,760,400	240,000	139,760	82,275		
Schuyler precinct.....	79	16,305	12,178	30	6	2,499	213	1,075	13	291	2,614,400	380,120	206,215	114,110	
Shell Creek precinct.....	99	23,668	16,538	30	6	2,358	774	3,346	37	615	3,498,610	480,800	291,150	134,285	
Stanton precinct.....	152	22,418	17,601	3	61	2,038	417	2,186	681	4,282,025	663,150	348,760	216,025		
Wilson precinct.....	130	23,107	17,721	3	61	2,038	417	2,186	681	3,446,475	514,750	260,950	193,375		
<b>Cuming County.....</b>	<b>1,943</b>	<b>361,160</b>	<b>263,963</b>	<b>1,821</b>	<b>306</b>	<b>29,434</b>	<b>7,131</b>	<b>26,619</b>	<b>2,200</b>	<b>14,666</b>	<b>60,635,570</b>	<b>10,470,840</b>	<b>4,980,650</b>	<b>3,187,688</b>	
Bancroft township.....	115	22,887	17,696	611	55	888	73	2,495	82	907	3,418,320	577,950	203,050	207,940	
Beemer township.....	110	21,276	15,043	3	40	1,934	1,643	1,553	299	991	3,547,250	525,950	238,250	176,402	
Blamack township.....	111	22,818	17,243	14	4	4,214	66	160	1,131	4,040,755	719,450	371,250	227,150		
Blaine township.....	106	22,100	17,226	10	33	2,493	255	1,362	65	756	3,810,170	646,700	289,700	200,850	
Cleveland township.....	116	23,376	16,823	513	50	796	107	3,027	70	730	3,309,085	634,920	289,100	212,745	
Cuming township.....	129	23,683	17,272	27	20	4,462	57	2,542	8	1,015	4,085,925	979,800	521,850	241,605	
Elkhorn township.....	123	23,004	16,703	173	40	1,953	701	2,220	367	855	4,399,325	607,400	389,400	191,456	
Garfield township.....	129	22,999	17,416	2	2	1,953	66	2,582	67	791	4,294,850	750,950	355,650	249,310	
Grant township.....	106	22,569	17,283	19	20	2,493	7	2,358	21	807	3,908,925	537,200	253,900	203,200	
Lincoln township.....	126	22,535	16,998	19	20	4,504	115	1	1	887	3,310,900	460,100	226,000	131,475	
Logan township.....	126	22,530	17,544	30	30	1,687	65	2,420	16	728	4,118,680	616,400	250,350	204,595	
Monterey township.....	116	23,472	17,120	15	15	2,538	71	2,833	74	821	4,604,435	642,570	346,500	162,455	
Neligh township.....	132	22,834	18,095	65	16	3,212	91	388	92	875	3,967,780	773,550	290,650	269,275	
St. Charles township.....	108	20,697	16,007	65	16	1,379	2,200	1,106	199	806	3,549,585	670,250	292,900	146,255	
Sherman township.....	149	24,109	15,756	50	30	3,432	1,119	3,099	135	1,649	3,686,140	662,200	387,500	149,260	
Wisner township.....	121	21,599	15,768	50	30	3,935	825	141	44	797	2,563,545	605,150	274,500	151,765	
<b>Custer County.....</b>	<b>2,725</b>	<b>1,632,939</b>	<b>633,905</b>	<b>5,727</b>	<b>11,335</b>	<b>107,230</b>	<b>8,632</b>	<b>695,573</b>	<b>4,600</b>	<b>46,037</b>	<b>54,131,883</b>	<b>10,319,193</b>	<b>6,300,079</b>	<b>3,680,418</b>	
Algerton township.....	224	59,439	31,100	170	948	6,865	1,095	16,601	244	2,407	2,100,163	488,150	285,500	149,415	
Anselmy township.....	126	29,531	14,244	95	118	2,924	277	9,729	335	1,809	1,842,555	415,900	216,500	90,225	
Arnold township.....	167	89,990	33,063	51	76	6,427	853	47,236	519	1,755	2,756,270	490,025	252,795	157,099	
Berwyn township.....	157	48,591	23,860	44	6	5,055	642	18,379	44	611	1,605,205	203,450	148,205	101,195	
Broken Bow township.....	240	72,281	33,969	27	522	7,824	30	28,508	45	1,350	3,274,075	700,600	437,000	228,991	
Cliff township.....	132	65,354	35,573	195	505	4,070	131	23,510	134	1,236	2,734,375	428,185	199,850	195,579	
Comstock township.....	64	20,144	9,138	32	97	2,355	524	7,586	3	409	1,239,480	219,880	109,475	67,635	
Custer township.....	71	29,671	11,806	105	416	1,447	202	14,741	271	983	1,049,754	162,772	78,355	61,204	
Delight township.....	116	46,517	18,497	284	758	9,988	141	16,054	35	950	1,688,240	302,270	164,250	93,840	
Douglas Grove township.....	125	41,302	21,951	342	393	2,033	264	14,042	179	1,638	2,217,765	393,610	205,900	130,998	
East Custer township.....	44	20,564	8,572	32	309	932	4	19,219	30	446	790,375	94,850	45,150	36,675	
Elm township.....	131	68,853	32,532	50	94	911	30,155	30,155	5,111	2,121,315	371,175	193,390	168,200		
Elk Creek township.....	166	59,190	27,939	20	1,394	3,128	396	23,772	35	486	2,156,794	601,750	216,975	156,703	
Garfield township.....	95	38,621	17,908	865	1,030	1,030	25	17,733	166	894	1,252,350	190,500	94,250	118,425	
Grant township.....	98	46,538	19,647	610	578	1,737	22,696	22,696	1,270	1,848,145	340,460	176,300	144,645		
Hayes township.....	50	74,687	14,298	1,549	730	7,662	750	48,572	4,116	4,116	4,822,207	75,840	36,950	24,970	
Killbuck township.....	192	78,236	37,260	90	694	4,137	899	25,342	138	1,778	3,893,330	564,800	312,675	196,800	
Lillian township.....	126	60,809	21,174	367	286	3,769	59	19,773	612	4,829	1,973,630	351,780	193,780	126,360	
Leup township.....	162	82,812	26,630	364	930	8,517	277	44,116	395	1,783	2,109,075	348,440	167,650	131,263	
Milburn township.....	65	39,786	12,574	94	240	661	65	16,158	373	721	911,125	219,827	101,675	64,559	
Myrtle township.....	112	54,555	19,243	279	279	3,112	196	10,705	148	602	1,096,720	352,100	165,350	148,615	
Ryno township.....	79	30,211	16,544	85	20	1,658	39	14,136	63	646	1,086,590	212,200	114,775	76,208	
Sargent township.....	109	53,690	24,905	697	113	3,526	623	21,111	278	2,950	2,403,005	526,134	253,573	167,490	
Spring Creek township.....	43	15,155	6,281	110	136	6,113	134	7,624	8	849	661,650	114,170	60,800	37,615	
Victoria township.....	84	42,451	15,648	55	43	9,512	118	15,817	17	1,241	1,417,300	231,800	145,050	95,455	
Wayne township.....	153	88,026	32,043	180	26	668	202	54,145	159	802	2,374,185	431,925	243,850	157,150	
West Union township.....	91	55,328	22,066	45	40	4,008	88	28,857	10	779	1,619,400	262,150	119,450	99,510	
West Union township.....	77	25,918	13,466	160	26	1,844	98	9,507	140	703	1,200,660	220,000	101,650	67,270	
Westerville township.....	166	42,794	23,956	50	304	1,853	150	15,349	205	1,337	2,083,280	400,450	198,950	157,610	
Wood River township.....	190	89,375	31,679	65	351	354	445	55,019	14	1,448	2,978,295	581,500	246,906	164,145	
<b>Dakota County.....</b>	<b>844</b>	<b>148,060</b>	<b>106,917</b>	<b>1,908</b>	<b>931</b>	<b>16,111</b>	<b>8,485</b>	<b>5,086</b>	<b>1,646</b>	<b>5,085</b>	<b>16,840,093</b>	<b>3,675,725</b>	<b>1,863,550</b>	<b>988,069</b>	
Covington precinct.....	114	9,607	6,732	150	219	939	425	56	444	622	1,590,638	377,558	233,500	87,540	
Dakota precinct.....	98	15,469	12,508	498	33	1,436	282	32	77						

# AGRICULTURE—NEBRASKA

381

NUMBER OF FARMS, FARM ACREAGE, AND SPECIFIED FARM VALUES, BY COUNTIES AND MINOR CIVIL DIVISIONS: 1930—Continued

COUNTY AND MINOR CIVIL DIVISION	Number of farms April 1, 1930	ALL LAND IN FARMS, APRIL 1, 1930, CLASSIFIED ACCORDING TO USE IN 1929								SPECIFIED FARM VALUES, APRIL 1, 1930				
		All land in farms (acres)	Crop land			Pasture land			Wood-land not used for pasture (acres)	All other land in farms (acres)	Farm land and buildings (dollars)	All farm buildings (dollars)	Farmers' dwellings (dollars)	Farm implements and machinery (dollars)
			Crops harvested (acres)	Crop failure (acres)	Idle or fallow (acres)	Plow-able (acres)	Wood-land (acres)	All other (acres)						
<b>Dawes County</b> .....	<b>870</b>	<b>830,224</b>	<b>194,406</b>	<b>8,137</b>	<b>8,046</b>	<b>183,069</b>	<b>63,610</b>	<b>342,703</b>	<b>9,157</b>	<b>21,096</b>	<b>15,359,472</b>	<b>2,593,772</b>	<b>1,235,184</b>	<b>1,366,130</b>
Antelope precinct.....	102	85,626	26,958	244	1,094	12,943	4,483	34,222	3,267	1,615	1,827,170	299,520	139,945	135,298
Chadron precinct.....	231	245,397	45,373	805	983	40,560	22,702	122,041	3,206	8,824	3,727,874	696,892	368,009	330,020
Craig precinct.....	47	83,933	15,025	1,065	221	13,795		53,384		243	1,267,780	149,200	76,800	92,927
Crawford precinct.....	136	100,877	27,553	2,100	150	30,554	6,107	32,299	764	1,050	2,630,535	444,675	243,525	209,495
Evergreen precinct.....	77	51,322	11,757	1,080	1,071	8,936	13,377	26,744		1,824	936,595	157,600	79,575	98,450
Leonard precinct.....	53	59,057	12,071	471	931	12,410	2,685	9,754		1,745	1,216,967	164,000	79,450	94,395
Orange precinct.....	52	40,397	10,746	830	127	6,100	11,797	9,754		778	760,306	156,885	77,075	88,413
Table precinct.....	49	35,237	11,521	430	1,405	7,827	1,459	8,866	1,028	2,681	738,043	141,550	62,575	70,355
Wayside precinct.....	38	50,545	7,241	214	458	18,779		22,688		1,035	396,515	57,200	33,275	51,425
Whitney precinct.....	85	78,233	26,061	198	973	30,865	1,000	17,833	2	1,301	1,847,885	280,550	162,555	101,352
<b>Dawson County</b> .....	<b>2,086</b>	<b>593,628</b>	<b>337,108</b>	<b>6,150</b>	<b>9,719</b>	<b>53,511</b>	<b>3,792</b>	<b>164,237</b>	<b>1,959</b>	<b>17,180</b>	<b>40,342,548</b>	<b>6,064,184</b>	<b>3,137,044</b>	<b>2,245,109</b>
Antelope precinct.....	69	33,755	15,208	47	98	664	30	17,037	10	661	2,292,080	186,790	99,985	123,009
Blaine precinct.....	88	23,256	16,128	15		1,059		5,554		500	1,384,290	204,700	109,300	72,495
Buffalo precinct.....	41	21,748	6,094	180	396	973		13,555		248	646,470	103,650	45,800	36,750
Coyote precinct.....	150	34,051	22,456	308	620	2,513	50	6,576	29	1,499	3,346,990	550,300	264,500	202,250
Corad precinct.....	53	9,841	7,067	264	137	722	35	2,870	39	806	1,237,550	186,900	90,250	110,530
Fairview precinct.....	64	17,407	11,752	20	119	2,526	15	2,377	25	561	1,826,400	207,600	110,600	97,350
Farnam precinct.....	71	23,232	13,819	35	312	835	5	7,699		477	1,855,383	149,968	75,700	69,575
German precinct.....	94	24,094	16,532	400	27	277	54	5,982	5	817	1,392,503	226,400	119,000	84,895
Gilliam precinct.....	141	34,252	21,590		352	11,257	10	82	87	844	2,615,725	334,100	185,600	156,800
Gothenburg precinct.....	59	12,050	8,750	115	45	417	24	1,991	96	612	1,021,690	161,050	86,300	66,920
Grant precinct.....	103	42,956	27,139	1,138	966	1,388	121	10,858	206	1,140	3,886,095	645,810	319,790	229,150
Hillside precinct.....	46	17,252	7,301	55	253	650	775	7,261	670	787	794,987	122,560	55,150	38,560
Holmes precinct.....	49	20,158	10,815	55	40	8,761	30			457	1,101,300	144,950	63,800	46,250
Kennecob precinct.....	88	32,240	12,827	149	718	2,388	908	14,083	497	746	1,152,065	204,100	99,450	71,300
Lexington precinct.....	188	37,077	22,383	238	1,086	2,401	379	8,634	179	1,157	3,813,410	688,846	408,219	178,509
Lincoln precinct.....	61	20,476	8,882	864	868	1,616	105	7,261		520	734,500	136,100	77,195	48,250
Logan precinct.....	105	32,661	18,094	215	618	3,189	66	9,184		1,285	1,460,235	187,830	106,180	60,833
Overton precinct.....	136	34,515	20,409	1,726	828	4,597	65	5,475	10	1,345	2,599,900	327,825	188,850	91,115
Platte precinct.....	80	22,085	11,453	79	230	1,875	150	7,873	22	403	1,484,400	244,350	94,650	73,895
Ringgold precinct.....	86	30,451	20,441	35	454	1,741	15	7,129	28	608	2,456,218	367,900	177,900	154,120
Willow Island precinct.....	126	22,768	18,054	77	603	1,430	6	1,692	10	896	2,630,135	358,565	184,515	153,650
Wood River precinct.....	159	47,825	19,854	135	317	2,190	949	28,034	25	1,321	1,970,435	358,500	180,300	86,494
<b>Deuel County</b> .....	<b>500</b>	<b>262,035</b>	<b>142,085</b>	<b>6,134</b>	<b>31,872</b>	<b>34,080</b>	<b>409</b>	<b>35,412</b>	<b>69</b>	<b>11,964</b>	<b>10,799,380</b>	<b>1,980,420</b>	<b>856,790</b>	<b>1,099,375</b>
Big Springs precinct.....	181	86,065	47,380	1,828	11,913	13,450	65	8,696	21	2,712	3,201,570	535,195	273,800	261,915
Chappell precinct.....	154	92,315	45,213	2,612	10,378	12,700	260	14,197	20	6,935	3,737,930	753,525	279,090	372,805
Swan precinct.....	165	83,655	49,502	1,694	9,581	7,930	84	12,519	28	2,317	3,859,780	641,700	303,900	304,855
<b>Dixon County</b> .....	<b>1,530</b>	<b>290,642</b>	<b>211,694</b>	<b>5,063</b>	<b>1,585</b>	<b>29,959</b>	<b>13,787</b>	<b>16,379</b>	<b>1,498</b>	<b>10,586</b>	<b>27,844,107</b>	<b>6,277,255</b>	<b>3,179,950</b>	<b>1,602,814</b>
Clark township.....	103	20,712	17,366	20	5	971	354	1,399	69	526	2,056,400	437,200	232,350	107,842
Concord township.....	117	21,604	16,237	448	82	1,360	38	2,529	27	783	2,672,075	498,385	232,430	149,088
Daily township.....	107	23,436	18,578			3,701	83	2,111	78	755	2,321,500	387,250	226,780	140,730
Emerson township.....	94	16,706	12,802	2	25	795	53	2,523	19	457	1,873,175	354,730	130,400	66,725
Galena township.....	120	22,817	16,180	65	263	1,941	1,788	922	927	1,275	1,830,000	444,430	200,190	118,420
Hooker township.....	134	30,138	18,989	20	70	1,827	8,822	2,020	115	1,275	1,981,545	335,570	203,550	85,305
Logan township.....	121	24,189	15,634	3,977		3,190	60	433	28	958	2,445,575	445,100	267,550	177,035
Newcastle township.....	97	22,888	15,162	10	214	2,561	1,907	2,907	166	851	1,332,565	339,350	175,500	99,138
Otter Creek township.....	87	16,898	13,175	15	22	2,360	468	2,204	38	526	1,252,700	280,900	260,750	83,800
Ponca township.....	126	23,444	15,478		355	1,416	2,754	1,873	530	1,028	2,014,045	479,990	260,950	105,681
Ponca City township.....	13	1,225	763	16	190	216	3	3	3	31	197,600	56,300	30,200	12,850
Silver Creek township.....	130	23,626	18,643	14	280	2,525	142	662	167	893	2,012,060	462,515	222,200	131,230
Spring Bank township.....	149	22,697	17,940		49	3,457	208	277	21	745	2,618,482	561,685	298,950	147,090
Wakarusa township.....	132	22,172	16,847	476	30	3,639	38	407	6	729	3,229,265	692,410	354,600	164,595
<b>Dodge County</b> .....	<b>1,878</b>	<b>326,590</b>	<b>255,587</b>	<b>150</b>	<b>392</b>	<b>27,858</b>	<b>10,045</b>	<b>17,664</b>	<b>1,344</b>	<b>13,580</b>	<b>54,689,229</b>	<b>9,041,920</b>	<b>4,280,210</b>	<b>2,374,597</b>
Cottrell township.....	178	32,198	27,284	64	18	2,866	338	674	66	853	5,225,915	759,535	335,100	295,405
Cuming township.....	149	23,646	17,073		10	2,622	211	2,717	65	945	3,738,295	901,945	392,700	252,765
Elkhorn township.....	99	19,940	16,389	16	24	1,484	1,246	692	49	447	3,460,400	580,100	265,100	209,671
Everett township.....	105	21,079	16,636		7	2,165	355	548	59	974	3,639,600	597,100	260,730	153,480
Hooper township.....	116	22,817	15,908	15	60	1,333	2,650	918	117	601	2,922,145	491,450	230,460	152,771
Logan township.....	129	22,484	17,188		11	2,635	399	1,363	98	800	3,843,458	622,450	277,650	162,257
Maple township.....	133	23,104	17,181	5	70	1,404	268	2,423	30	723	2,808,830	563,575	240,800	217,104
Nickerson township.....	114	22,727	18,228		23	2,089	1,434	2,288	244	1,421	3,988,365	683,950	238,550	180,452
Pebble township.....	132	21,601	15,838		2	1,470	560	2,368	40	1,733	3,805,965	881,700	394,000	266,420
Platte township.....	197	20,616	15,609		2	2,801	1,064	41	293	706	4,117,495	999,200	527,600	398,505
Pleasant Valley township.....	135	22,659	18,238		5	2,128	98	1,236	38	916	3,567,821	422,660	229,400	162,890
Ridgeley township.....	128	22,680	18,679		45	1,328	108	1,753	12	755	4,107,985	684,700	263,050	205,090
Union township.....	146	28,445	23,691	50	3	1,518	913	1,157	116	997	4,650,290	888,810	331,260	191,487
Webster township.....	131	22,095	17,245		12	2,015	25	2,005	117	676	4,112,665	683,250	322,880	183,



AGRICULTURE—NEBRASKA

NUMBER OF FARMS, FARM ACREAGE, AND SPECIFIED FARM VALUES, BY COUNTIES AND MINOR CIVIL DIVISIONS: 1930—Continued

COUNTY AND MINOR CIVIL DIVISION	Number of farms April 1, 1930	ALL LAND IN FARMS, APRIL 1, 1930, CLASSIFIED ACCORDING TO USE IN 1929								SPECIFIED FARM VALUES, APRIL 1, 1930				
		All land in farms (acres)	Crop land			Pasture land			Wood-land not used for pasture (acres)	All other land in farms (acres)	Farm land and buildings (dollars)	All farm buildings (dollars)	Farmers' dwellings (dollars)	Farm implements and machinery (dollars)
			Crops harvested (acres)	Crop failure (acres)	Idle or fallow (acres)	Plow-able (acres)	Wood-land (acres)	All other (acres)						
<b>Dundy County</b> .....	<b>709</b>	<b>532,857</b>	<b>182,013</b>	<b>3,941</b>	<b>3,989</b>	<b>80,525</b>	<b>420</b>	<b>256,250</b>	<b>190</b>	<b>0,223</b>	<b>11,836,877</b>	<b>1,947,835</b>	<b>898,240</b>	<b>955,977</b>
Allston township.....	41	36,805	10,462	420	215	2,695	-----	22,133	-----	820	574,800	141,125	55,600	50,958
Bennet township.....	86	39,832	18,635	20	198	20,254	-----	1,715	-----	785	1,085,262	232,275	107,150	80,855
Calvert township.....	53	19,857	14,953	-----	230	2,394	-----	1,715	-----	368	1,146,000	107,750	54,550	77,453
Haigler township.....	106	86,395	22,138	1,377	1,106	4,832	365	55,918	18	621	1,277,200	223,650	115,650	101,525
Harrison township.....	32	54,639	6,169	480	551	3,164	-----	44,107	5	163	375,540	49,100	27,250	20,035
Hoover township.....	24	21,039	8,543	-----	-----	1,245	-----	10,969	-----	271	469,560	83,700	36,750	35,067
Indian Creek township.....	28	22,319	6,762	137	484	119	5	14,357	10	445	556,450	87,800	36,250	38,390
Lutz township.....	54	38,710	16,157	55	200	3,610	20	17,477	-----	681	983,820	198,300	85,200	92,100
Max township.....	25	22,064	7,608	-----	142	433	36	23,664	-----	88	900,165	162,435	95,850	73,725
Muddy township.....	76	38,693	14,367	-----	115	165	-----	13,815	-----	203	547,000	76,150	39,100	51,690
Ough township.....	25	22,064	7,608	71	88	2,638	-----	3,946	-----	521	1,142,750	182,760	74,200	110,970
Parks township.....	46	25,426	16,227	6	-----	165	-----	13,815	-----	497	948,020	180,400	67,300	60,155
Thayer township.....	33	45,632	19,667	-----	-----	34,469	-----	-----	-----	118	408,000	41,000	19,750	23,616
Union township.....	46	20,486	13,677	70	170	2,296	-----	4,010	-----	423	682,890	107,900	51,125	68,300
Township 3, range 36.....	37	21,492	9,048	-----	110	995	-----	11,113	-----	226	648,820	73,490	40,515	50,118
<b>Fillmore County</b> .....	<b>1,872</b>	<b>357,258</b>	<b>282,567</b>	<b>2,400</b>	<b>561</b>	<b>36,140</b>	<b>3,390</b>	<b>16,855</b>	<b>500</b>	<b>12,923</b>	<b>35,534,824</b>	<b>6,212,005</b>	<b>2,865,360</b>	<b>2,168,844</b>
Belle Prairie township.....	114	21,172	16,923	94	40	2,344	32	920	35	784	1,890,800	362,480	184,210	101,640
Bennett township.....	113	23,387	12,506	10	133	1,924	69	719	22	1,001	2,234,850	323,050	175,530	153,662
Bryant township.....	120	22,352	17,769	105	35	2,230	132	828	136	1,127	2,098,500	479,525	262,650	108,866
Chelsen township.....	111	23,242	17,400	1,667	15	3,337	22	218	5	678	2,343,194	308,242	122,624	127,526
Exeter township.....	154	21,721	17,869	25	2	1,760	107	999	11	1,008	2,529,875	453,015	234,659	132,326
Fairmont township.....	125	22,033	17,495	3	32	3,008	136	506	28	825	2,338,335	340,400	166,800	159,010
Franklin township.....	132	22,789	17,257	86	59	3,931	183	181	26	1,036	2,425,650	436,700	228,400	114,450
Geneva township.....	118	22,843	18,829	35	19	3,012	5	78	60	814	2,308,080	387,600	185,000	145,125
Glengary township.....	115	21,411	16,713	120	26	2,131	552	1,612	75	675	2,571,350	283,909	189,498	142,724
Grafton township.....	105	21,253	16,899	101	24	851	590	2,278	39	491	1,820,950	288,948	118,050	112,172
Hamilton township.....	109	23,502	18,324	2	5	2,344	85	2,085	-----	657	2,341,665	356,200	148,950	107,820
Liberty township.....	121	23,225	18,319	6	30	1,039	474	2,690	10	687	2,675,785	488,538	209,289	198,109
Madison township.....	113	22,031	16,903	-----	16	2,962	614	1,083	17	542	2,361,800	368,700	174,250	155,250
Momence township.....	111	22,615	17,906	55	-----	3,788	10	538	-----	238	1,678,300	267,000	128,650	107,450
Stanton township.....	109	21,940	17,599	-----	16	1,706	-----	299	-----	28	1,966,000	693,100	228,700	190,280
West Blue township.....	102	22,150	16,913	91	180	2,267	379	1,831	8	811	2,188,680	298,200	132,500	117,635
<b>Franklin County</b> .....	<b>1,398</b>	<b>344,090</b>	<b>204,582</b>	<b>1,795</b>	<b>604</b>	<b>26,525</b>	<b>4,837</b>	<b>94,855</b>	<b>1,711</b>	<b>11,481</b>	<b>19,820,125</b>	<b>3,676,275</b>	<b>1,913,840</b>	<b>1,123,443</b>
Antelope township.....	107	23,774	17,114	39	106	2,811	23	2,676	11	994	1,963,900	352,450	190,600	100,610
Ash Grove township.....	71	22,201	12,348	20	-----	4,577	-----	8,747	10	499	1,247,500	193,650	89,200	78,250
Bloomington township.....	85	20,360	8,791	538	3	396	643	9,519	34	466	970,140	217,160	131,550	47,075
Buffalo township.....	99	23,784	13,756	51	41	6,181	702	2,172	179	700	1,090,650	202,650	105,890	63,100
Farmers township.....	76	21,177	11,525	235	250	572	494	7,458	25	618	1,160,370	235,600	129,850	74,415
Franklin township.....	72	20,267	11,188	33	-----	830	818	6,869	90	469	949,300	161,750	89,990	54,785
Grant township.....	79	20,723	10,561	190	65	875	229	7,200	233	1,370	756,650	147,850	74,600	45,068
Lincoln township.....	97	23,867	18,133	38	-----	3,806	-----	1,305	11	604	1,820,600	225,300	101,750	104,175
Logan township.....	64	20,260	12,083	30	50	247	5	7,254	20	511	1,005,600	152,970	70,200	57,990
Marion township.....	93	21,244	13,064	5	45	1,369	-----	6,015	5	741	1,711,600	286,700	149,250	98,280
Marion township.....	96	23,278	11,515	98	40	1,04	149	10,535	41	796	1,123,825	270,500	137,650	68,675
North Franklin township.....	106	22,197	16,690	42	75	4,828	10	10	-----	542	1,482,200	317,100	178,250	97,140
Oak Grove township.....	73	19,959	9,651	167	80	1,141	864	7,235	238	583	888,000	198,395	110,450	42,475
Salem township.....	114	20,399	14,496	100	79	1,825	166	3,133	11	589	1,791,450	343,650	183,900	78,385
Turkey Creek township.....	96	21,234	11,132	202	70	674	644	7,496	428	588	1,102,500	247,200	100,700	69,720
Washington township.....	69	21,336	12,533	7	-----	289	100	6,631	365	1,411	755,380	123,350	64,700	48,310
<b>Frontier County</b> .....	<b>1,367</b>	<b>610,569</b>	<b>284,719</b>	<b>7,651</b>	<b>1,642</b>	<b>16,445</b>	<b>2,722</b>	<b>306,036</b>	<b>1,280</b>	<b>80,084</b>	<b>19,777,902</b>	<b>3,534,575</b>	<b>1,847,175</b>	<b>1,388,132</b>
Allen precinct.....	49	23,535	6,561	1,826	120	1,027	57	12,715	216	1,013	670,041	160,100	87,800	45,190
Clearwater precinct.....	50	22,439	10,168	24	10	32	11	11,925	-----	289	850,825	180,900	95,000	46,450
Curtis precinct.....	74	23,913	10,101	57	108	431	197	12,322	173	464	981,251	197,475	124,850	71,188
Earl precinct.....	50	19,765	9,734	70	40	476	255	8,185	15	690	862,500	125,700	69,150	48,225
Fairview precinct.....	68	24,273	11,845	-----	-----	572	-----	9,500	-----	2,356	1,321,000	213,400	127,850	73,600
Garfield precinct.....	45	22,771	10,129	10	-----	948	80	11,056	125	453	710,100	123,600	60,900	55,690
Grant precinct.....	56	24,350	12,283	-----	39	45	45	11,453	127	412	954,900	179,200	88,580	56,241
Harrison precinct.....	65	23,590	10,036	2,344	130	825	10	9,487	75	663	781,285	145,200	74,785	66,900
Horrill precinct.....	52	21,020	10,761	65	-----	814	-----	8,992	-----	868	672,150	143,150	78,200	61,945
Knowles precinct.....	57	22,483	12,880	515	110	162	-----	8,040	110	666	731,150	119,900	65,375	68,900
Laird precinct.....	85	31,396	15,094	256	203	1,067	453	22,745	37	1,491	1,485,800	248,800	127,250	98,445
Laws precinct.....	46	22,546	7,392	216	114	1,067	7	13,273	6	243	614,070	111,830	63,050	33,175
Lincoln precinct.....	44	21,518	9,384	70	70	655	10	10,414	-----	915	495,550	77,300	36,100	48,615
Logan precinct.....	52	21,430	9,785	-----	-----	186	400	10,752	26	277	764,450	103,600	55,800	44,655
Moorefield precinct.....	61	22,087	11,739	4	5	871	-----	9,129	5	347	793,425	151,700	92,200	67,075
Muddy precinct.....	68	24,751	13,855	-----	199	141	360	8,471	145	1,589	1,049,450	181,000	99,050	100,925
North Star precinct.....	47	23,063	8,823	1,185	40	58	5	12,333	44	425	635,460	61,775	33,900	40,855
Orafino precinct.....	53	22,600	10,062	36	-----	200	310	11,346	30	622	683,400	102,300	41,000	28,825
Osborn precinct.....	37	24,930	7,102	112	75	459	160	16,759	77	186	623,425	151,125	62,400	48,538
Pium Creek precinct.....	49	21,783												

AGRICULTURE—NEBRASKA

NUMBER OF FARMS, FARM ACREAGE, AND SPECIFIED FARM VALUES, BY COUNTIES AND MINOR CIVIL DIVISIONS: 1930—Continued

COUNTY AND MINOR CIVIL DIVISION	Number of farms April 1, 1930	ALL LAND IN FARMS, APRIL 1, 1930, CLASSIFIED ACCORDING TO USE IN 1929									SPECIFIED FARM VALUES, APRIL 1, 1930			
		All land in farms (acres)	Crop land			Pasture land			Wood-land not used for pasture (acres)	All other land in farms (acres)	Farm land and buildings (dollars)	All farm buildings (dollars)	Farmers' dwellings (dollars)	Farm implements and machinery (dollars)
			Crops harvested (acres)	Crop failure (acres)	Idle or fallow (acres)	Plow-able (acres)	Wood-land (acres)	All other (acres)						
<b>Furnas County</b> .....	1,549	444,048	265,195	6,158	1,992	9,985	6,528	137,223	3,905	13,062	22,689,606	4,635,965	2,446,599	1,509,623
Arapahoe precinct.....	118	22,365	13,554	59	105	1,243	436	6,063	38	867	1,841,800	423,650	229,500	102,612
Beaver City precinct.....	87	19,403	12,341	624	112	101	183	5,148	35	859	1,219,010	341,600	189,650	104,970
Burtens Bend precinct.....	86	24,280	14,843	60	81	445	681	7,067	463	646	1,636,230	274,150	149,000	107,950
Cambridge precinct.....	103	23,375	12,751	611	99	2,059	1,621	5,547	175	712	1,531,155	410,275	208,750	100,775
Edison precinct.....	86	22,500	14,793	10	-----	662	490	5,593	374	645	1,637,475	259,350	146,250	82,695
Eureka precinct.....	66	21,440	12,518	302	-----	50	120	7,188	249	713	966,100	180,300	100,200	65,550
Lincoln precinct.....	57	22,745	12,927	1,317	180	388	348	4,953	690	544	1,086,950	221,450	114,350	76,995
Lyden precinct.....	85	25,908	16,738	488	402	663	-----	8,018	131	289	1,015,120	177,200	97,180	83,265
Lynden precinct.....	93	21,567	11,062	-----	71	226	113	7,243	173	1,017	1,239,600	311,250	137,800	103,815
New Erie precinct.....	84	23,421	15,831	-----	88	419	200	7,339	318	567	821,375	178,100	107,200	63,291
Orford precinct.....	77	22,448	13,110	31	51	288	313	6,312	126	449	1,298,390	218,700	122,000	83,490
Richmond precinct.....	70	22,445	12,619	675	55	1,204	841	6,728	37	446	1,061,095	228,310	135,990	60,983
Rockton precinct.....	60	21,168	12,421	217	350	130	136	8,164	154	512	923,180	209,650	103,590	70,195
Sherman precinct.....	59	17,090	10,383	-----	-----	281	10	6,603	5	1,271	885,030	166,800	94,700	90,135
Spring Green precinct.....	60	24,530	12,850	571	40	73	80	10,195	35	677	625,100	98,800	42,300	27,637
Union precinct.....	70	20,758	12,561	-----	103	123	370	6,760	287	574	1,041,280	207,150	108,050	94,790
Vincent precinct.....	66	20,641	13,163	33	89	407	244	5,644	518	543	810,700	189,800	70,100	30,530
Weaver precinct.....	63	19,584	11,088	38	20	73	34	7,246	30	453	738,700	137,600	64,810	36,390
Wilsonville precinct.....	85	25,716	14,065	174	146	1,110	61	8,604	97	859	1,448,775	296,200	133,030	74,605
<b>Gage County</b> .....	2,398	634,499	370,859	800	5,497	54,671	21,684	55,224	2,625	23,139	69,584,396	10,864,561	5,229,071	3,171,761
Adams township.....	126	21,721	14,213	10	171	6,407	30	449	310	131	2,278,200	266,000	175,200	80,905
Barneston township.....	128	23,116	15,512	47	252	2,764	512	3,169	121	729	2,367,880	418,900	294,200	102,670
Blakely township.....	120	25,238	17,917	10	114	2,316	1,888	1,422	493	1,078	3,944,750	805,000	561,300	230,747
Blue Springs township.....	63	10,464	7,185	76	107	1,035	309	1,066	126	540	1,147,494	167,789	82,850	49,891
Clatonia township.....	122	22,217	15,099	-----	59	1,926	587	3,546	113	755	3,378,440	616,050	298,800	148,785
Elm township.....	103	21,411	16,131	80	58	1,856	717	1,767	102	710	2,098,800	306,000	142,800	113,790
Filley township.....	116	21,800	15,693	5	235	3,455	455	1,059	1	987	2,539,165	466,078	226,100	116,080
Glenwood township.....	119	22,038	16,991	10	262	420	1,014	2,306	128	907	2,147,800	385,800	178,650	120,670
Grant township.....	112	22,603	14,737	6	41	2,792	1,398	1,941	94	1,494	3,312,800	738,478	260,850	163,260
Hanover township.....	126	24,817	17,775	-----	164	2,232	197	2,259	5	2,185	2,672,450	398,200	202,900	190,800
Highland township.....	131	22,293	15,554	6	281	442	214	4,226	50	1,520	2,658,450	483,650	252,900	135,490
Holt township.....	110	22,399	15,285	6	731	1,863	836	2,883	158	637	2,837,975	525,900	224,500	131,000
Hooker township.....	108	20,367	14,014	10	-----	1,301	806	3,070	25	1,041	1,903,200	205,100	106,450	88,065
Island Grove township.....	110	22,945	14,333	4	574	3,594	577	2,862	143	858	2,084,660	460,400	220,750	121,475
Liberty township.....	133	22,064	15,037	59	59	1,543	674	3,433	125	1,193	2,109,850	457,950	206,160	116,525
Lincoln township.....	123	22,814	16,588	394	90	2,762	363	1,689	29	929	2,342,600	316,400	132,600	149,205
Logan township.....	128	22,776	16,903	55	20	2,958	2,206	-----	80	554	2,944,500	469,400	235,700	160,045
Midland township.....	124	18,954	13,823	-----	142	1,229	1,758	1,049	51	935	2,903,800	663,390	353,200	115,075
Nemaha township.....	110	22,836	15,737	-----	112	4,058	414	1,643	-----	522	2,044,088	173,991	88,140	79,385
Paddock township.....	118	23,470	14,353	25	355	1,778	1,908	3,583	189	1,188	2,177,745	410,245	199,950	105,245
Riverside township.....	172	22,309	14,633	20	77	1,379	764	4,092	43	1,301	2,890,680	612,150	332,060	144,390
Rockford township.....	116	20,988	14,734	21	47	1,704	1,890	1,438	94	1,065	2,460,275	430,696	222,811	150,548
Sherman township.....	67	22,368	15,004	15	226	1,040	308	4,431	68	1,226	2,294,400	331,775	147,400	128,675
Stelly township.....	123	22,626	16,597	-----	619	3,114	1,624	359	27	286	2,632,650	406,750	199,030	154,385
Wymore township.....	60	10,006	6,916	30	169	708	275	1,475	50	888	1,081,734	188,075	116,390	52,625
<b>Garden County</b> .....	710	949,215	186,655	4,142	14,700	79,569	153	653,649	49	8,296	13,998,598	1,929,665	947,065	1,046,409
Alkali precinct.....	13	98,660	11,850	-----	-----	-----	86,788	-----	-----	52	850,200	48,200	17,850	14,305
Blue Creek precinct.....	101	93,212	25,090	366	605	48,509	25	22,027	2	1,588	2,424,606	378,575	193,275	170,894
Kincaid precinct.....	11	58,795	4,825	-----	-----	130	-----	53,772	-----	68	469,970	31,400	16,850	15,380
Lake precinct.....	18	70,180	6,000	-----	-----	-----	64,180	-----	-----	-----	461,600	22,400	13,550	13,700
Lisco precinct.....	99	134,558	21,127	549	518	8,301	68	103,067	5	623	1,759,312	263,820	119,225	143,467
Lost Creek precinct.....	176	127,262	20,471	872	1,206	3,339	59	90,920	42	1,362	2,130,365	412,550	236,075	149,957
Park precinct.....	40	37,218	11,193	1,500	2,085	1,800	-----	19,227	-----	1,353	858,330	115,320	56,535	94,755
Pioneer precinct.....	8	108,826	21,030	-----	-----	-----	147,795	-----	-----	-----	1,464,400	67,000	32,000	29,500
Rush Creek precinct.....	74	40,514	24,393	100	5,397	5,225	30	4,278	-----	1,111	1,581,620	294,700	133,900	201,890
Sughrue precinct.....	69	44,982	24,409	610	4,499	5,074	-----	9,606	-----	724	1,530,485	243,900	166,000	176,235
Valley precinct.....	28	60,972	4,906	85	75	1,342	-----	43,449	-----	1,115	344,120	34,400	17,862	23,300
Warren precinct.....	13	19,037	2,301	-----	315	5,449	-----	10,570	-----	2	123,560	17,100	7,025	13,000
<b>Garfield County</b> .....	445	301,592	92,561	1,459	4,718	9,100	299	178,196	2,014	13,247	5,356,699	1,000,978	471,765	322,233
Bryan precinct.....	35	21,497	5,337	75	230	674	45	14,505	-----	631	270,655	38,100	17,930	12,760
Dry Cedar precinct.....	69	36,953	14,907	-----	374	1,594	17	15,540	427	4,094	697,510	149,290	65,755	44,323
Erma precinct.....	30	55,902	12,436	400	10	1,315	40	40,057	42	1,002	520,194	66,800	36,350	25,425
Highland precinct.....	30	42,823	13,220	70	1,660	3,370	-----	24,248	-----	355	432,580	40,900	19,430	13,075
Kinkaid precinct.....	25	34,393	6,535	-----	1,970	-----	-----	24,279	-----	2,099	264,370	35,300	19,210	14,160
Midvale precinct.....	69	27,972	13,271	20	145	675	20	11,144	514	1,893	335,385	144,225	62,200	44,140
Rockford precinct.....	87	29,825	11,701	654	30	694	74	15,561	636	475	1,350,030	283,678	134,030	75,415
Roosevelt precinct.....	18	19,328	3,692	230	365	380	50	15,933	85	153	119,030	27,920	14,550	9,235
Willow Springs precinct.....	82	32,599	14,062	10	32	398	13	16,929	10	1,445	366,235	213,405	107,270	83,640
<b>Gosper County</b> .....	846	278,385	157,735	353	589	7,973	1,960	101,238	224	8,413	13,914,085	2,266,390	1,166,450	917,040
Bethel precinct.....	58	20,485	11,322</											

NUMBER OF FARMS, FARM ACREAGE, AND SPECIFIED FARM VALUES, BY COUNTIES AND MINOR CIVIL DIVISIONS: 1930—Continued

COUNTY AND MINOR CIVIL DIVISION	Number of farms April 1, 1930	ALL LAND IN FARMS, APRIL 1, 1930, CLASSIFIED ACCORDING TO USE IN 1929								SPECIFIED FARM VALUES, APRIL 1, 1930				
		All land in farms (acres)	Crop land			Pasture land			Wood-land not used for pasture (acres)	All other land in farms (acres)	Farm land and buildings (dollars)	All farm buildings (dollars)	Farmers' dwellings (dollars)	Farm implements and machinery (dollars)
			Crops harvested (acres)	Crop failures (acres)	Idle or fallow (acres)	Plow-able (acres)	Wood-land (acres)	All other (acres)						
<b>Grant County</b> .....	<b>121</b>	<b>604,314</b>	<b>67,596</b>	<b>271</b>	<b>385</b>	<b>7,705</b>	<b>310</b>	<b>612,023</b>	<b>28</b>	<b>6,066</b>	<b>6,514,776</b>	<b>514,700</b>	<b>266,830</b>	<b>182,897</b>
Ashby precinct.....	48	152,491	15,508	171	50	3,385	300	129,967	10	3,390	1,168,419	102,700	40,290	61,710
Hyanis precinct.....	36	262,920	26,755	100	50	2,890	300	230,532	3	2,600	2,665,402	179,750	117,650	64,787
Whitman precinct.....	37	278,903	25,203	335	335	1,740	10	251,524	15	78	2,680,955	192,250	80,890	66,410
<b>Greeley County</b> .....	<b>1,173</b>	<b>351,832</b>	<b>193,008</b>	<b>519</b>	<b>1,690</b>	<b>54,226</b>	<b>1,349</b>	<b>87,086</b>	<b>935</b>	<b>13,077</b>	<b>19,014,879</b>	<b>3,911,245</b>	<b>1,990,590</b>	<b>1,173,279</b>
Bradon precinct.....	80	22,118	12,116	-----	-----	5,982	49	2,946	-----	1,020	1,244,540	301,500	132,750	97,500
Cedar precinct.....	55	22,728	9,687	-----	-----	9,221	20	2,171	452	1,177	1,010,600	167,150	82,950	45,670
Center precinct.....	88	23,409	14,232	35	176	1,677	163	6,216	5	903	1,582,130	371,060	169,900	114,476
Clear Creek precinct.....	20	11,896	3,741	-----	-----	6,098	1	5,650	-----	618	193,000	42,200	19,900	9,575
Fish Creek precinct.....	77	22,713	13,530	26	339	2,576	78	2,036	-----	600	1,242,805	246,410	122,050	94,275
Freeman Valley precinct.....	67	23,825	11,957	-----	-----	6,643	45	7,245	18	958	1,148,700	221,750	111,575	88,045
Homestead precinct.....	37	18,069	7,862	35	40	1,870	20	6,795	228	1,020	1,543,865	295,750	158,250	92,007
Leo Valley precinct.....	83	24,195	14,294	-----	-----	2,595	-----	5,242	-----	1,075	1,572,480	266,700	136,200	80,985
Logan precinct.....	89	23,908	14,816	30	618	7,761	205	998	24	471	687,380	150,700	65,225	38,075
Mount Pleasant precinct.....	61	22,779	12,712	10	20	3,754	20	2,652	112	1,094	1,446,850	318,900	164,200	91,620
O'Connor precinct.....	93	23,229	14,567	-----	-----	50	1,641	40	5,712	5	703,897	135,100	61,930	49,480
Parnell precinct.....	52	19,155	10,504	-----	-----	110	836	30	8,722	14	1,590,400	339,300	211,200	66,065
Scottia precinct.....	90	21,321	11,012	-----	-----	5	2,459	70	9,806	36	1,991,905	375,650	202,450	117,737
Spalding precinct.....	103	22,882	14,118	63	139	3,056	192	4,497	11	806	1,446,835	345,375	199,950	85,095
Spring Creek precinct.....	101	22,882	14,118	63	139	3,056	192	4,497	11	806	1,446,835	345,375	199,950	85,095
Wallace Creek precinct.....	77	20,413	11,129	20	30	1,023	237	7,432	30	512	1,367,620	285,810	145,080	98,045
<b>Hall County</b> .....	<b>1,628</b>	<b>324,551</b>	<b>230,196</b>	<b>4,778</b>	<b>1,994</b>	<b>51,864</b>	<b>3,705</b>	<b>19,857</b>	<b>986</b>	<b>11,901</b>	<b>31,017,516</b>	<b>5,141,655</b>	<b>2,664,696</b>	<b>1,534,366</b>
Alda township.....	97	20,025	13,010	21	186	4,206	282	1,630	147	543	1,632,300	333,750	145,100	98,485
Cameron township.....	126	22,677	17,162	1,023	31	1,568	406	1,226	22	1,239	2,409,910	399,690	197,520	109,311
Center township.....	130	23,171	16,951	150	308	4,565	121	144	43	589	2,024,122	361,865	194,900	133,880
Doniphan township.....	147	29,587	24,983	7	65	3,077	119	3,223	16	867	3,089,180	480,650	226,700	139,725
Harrison township.....	117	22,050	10,465	1,238	8	2,983	114	439	19	1,084	2,725,150	384,350	204,800	136,305
Jackson township.....	155	33,972	28,515	498	399	2,457	189	718	4	1,192	3,255,439	465,720	247,950	155,065
Lake township.....	94	20,538	13,055	281	8	5,656	278	1,077	53	400	1,915,913	346,050	193,050	111,075
Martin township.....	80	21,211	13,788	122	383	671	110	5,288	298	65	1,505,027	166,175	76,395	72,475
Mayfield township.....	101	20,942	12,169	324	65	6,112	104	735	6	592	1,625,800	231,195	117,200	78,070
Prairie Creek township.....	72	24,783	11,345	155	31	12,234	109	811	10	719	1,721,325	259,250	119,900	71,445
South Loup township.....	86	17,020	10,687	74	38	4,731	355	406	10	661	1,373,300	235,800	140,300	53,230
South Platte township.....	87	22,436	18,418	61	92	992	100	1,632	180	661	2,069,985	220,900	124,900	81,885
Washington township.....	186	18,534	12,029	357	225	3,674	794	611	60	794	2,731,270	761,535	409,850	107,375
Wood River township.....	148	27,905	21,619	467	125	2,008	624	2,114	43	905	2,953,795	524,725	267,075	190,340
<b>Hamilton County</b> .....	<b>1,766</b>	<b>338,038</b>	<b>272,091</b>	<b>984</b>	<b>1,091</b>	<b>29,662</b>	<b>5,301</b>	<b>18,441</b>	<b>189</b>	<b>10,279</b>	<b>35,912,068</b>	<b>5,984,916</b>	<b>3,018,310</b>	<b>1,841,068</b>
Aurora precinct.....	121	21,847	18,346	29	99	1,373	91	705	37	677	2,587,700	458,550	259,150	135,870
Beaver precinct.....	118	23,015	17,965	43	16	1,694	56	1,616	15	610	2,515,700	424,050	242,200	127,495
Bluff precinct.....	121	23,611	16,632	19	9	1,794	519	2,910	30	698	2,529,420	536,030	276,750	134,240
City precinct.....	9	363	-----	-----	40	36	-----	-----	-----	-----	88,900	36,200	18,800	8,290
Deep Well precinct.....	107	23,051	19,528	416	22	1,533	-----	256	385	911	2,284,865	378,705	177,880	124,617
Farmers Valley precinct.....	114	23,716	17,817	290	53	1,667	999	1,625	5	530	2,211,911	383,500	145,700	112,972
Grant precinct.....	123	22,198	18,763	47	34	1,968	273	137	10	907	2,095,150	481,200	225,800	118,238
Hamilton precinct.....	115	23,509	19,368	21	102	3,143	58	135	4	678	2,557,545	342,990	169,050	102,890
Monroe precinct.....	127	25,839	19,859	143	2,081	74	2,297	-----	758	585	2,746,342	461,375	227,600	139,749
Orville precinct.....	115	22,599	18,902	196	203	1,747	999	809	-----	786	3,015,435	227,850	107,700	101,665
Otis precinct.....	123	23,211	19,147	28	112	1,585	274	1,089	4	972	2,670,885	573,606	263,610	179,580
Phillips precinct.....	71	13,618	10,493	25	24	2,656	15	93	-----	312	1,479,500	197,350	118,200	75,125
Scovill precinct.....	97	21,576	18,302	26	69	1,632	328	572	5	622	1,843,760	342,850	160,450	100,157
Spring Platte precinct.....	163	27,747	20,732	4	56	2,416	207	3,638	34	660	2,895,015	480,800	247,450	151,666
Union precinct.....	112	22,566	18,134	8	8	2,495	538	860	6	525	2,076,890	248,250	112,800	64,400
Valley precinct.....	130	23,042	18,713	110	111	1,222	614	1,430	30	812	2,713,250	511,810	277,870	138,655
<b>Harlan County</b> .....	<b>1,297</b>	<b>346,406</b>	<b>217,248</b>	<b>2,441</b>	<b>2,373</b>	<b>18,954</b>	<b>6,803</b>	<b>86,654</b>	<b>2,267</b>	<b>9,668</b>	<b>18,902,035</b>	<b>3,668,360</b>	<b>1,992,795</b>	<b>1,154,032</b>
Albany township.....	64	21,932	14,663	55	100	115	285	6,238	27	499	1,084,850	203,150	96,600	59,190
Alma township.....	91	21,547	14,787	40	57	251	399	5,335	87	621	1,283,040	285,050	171,550	55,180
Antelope township.....	97	23,451	17,923	20	272	4,377	40	22	60	737	1,808,235	344,500	142,850	66,480
Eldorado township.....	73	22,182	13,246	60	60	235	299	7,548	30	798	1,148,650	181,050	91,550	51,065
Emerson township.....	73	21,056	13,244	20	90	3,542	2,073	6,336	60	681	1,116,450	213,100	117,650	71,975
Fairfield township.....	76	21,237	13,526	57	28	367	-----	1,330	209	630	866,955	189,200	102,375	77,820
Mullally township.....	70	23,656	13,561	65	55	203	167	9,417	25	223	1,093,500	185,450	102,900	76,500
Orleans township.....	93	21,066	12,978	844	296	1,426	1,274	3,250	856	500	1,672,285	306,900	204,500	105,475
Prairie Dog township.....	62	21,014	11,543	60	34	199	312	8,011	45	940	1,222,950	205,350	101,400	63,700
Republican City township.....	87	21,235	11,328	85	144	811	601	7,849	87	483	1,295,985	268,210	156,900	74,700
Reuben township.....	80	24,668	16,043	-----	-----	246	64	6,076	314	785	1,109,250	216,500	109,120	61,545
Sappa township.....	59	22,396	13,802	182	338	246	64	5,848	298	881	1,471,135	304,000	170,600	93,515
Scandinavia township.....	87	21,183	14,418	57	40	1,323	178	4,373	7	287	1,108,070	232,000	126,500	60,120
Spring Grove township.....	64	19,482	11,329	-----	-----	187	652	5,682	175	573	711,200	193,300	97,400	32,290
Turkey Creek township.....	79	19,786	10,512	39	-----	3,880	30	4,987	-----	310				

# AGRICULTURE—NEBRASKA

385

NUMBER OF FARMS, FARM ACREAGE, AND SPECIFIED FARM VALUES, BY COUNTIES AND MINOR CIVIL DIVISIONS: 1930—Continued

COUNTY AND MINOR CIVIL DIVISION	Number of farms April 1, 1930	ALL LAND IN FARMS, APRIL 1, 1930, CLASSIFIED ACCORDING TO USE IN 1929								SPECIFIED FARM VALUES, APRIL 1, 1930					
		All land in farms (acres)	Crop land			Pasture land			Wood-land not used for pas-ture (acres)	All other land in farms (acres)	Farm land and buildings (dollars)	All farm buildings (dollars)	Farmers' dwellings (dollars)	Farm imple-ments and ma-chinery (dollars)	
			Crops har-vested (acres)	Crop failure (acres)	Idle or fallow (acres)	Plow-able (acres)	Wood-land (acres)	All other (acres)							
<b>Hayes County—Continued.</b>															
Harrison precinct.....	13	14,740	4,530			20	157	9,973		60	385,900	32,275	16,750	20,850	
Hayes Center precinct.....	111	90,957	32,346	270	573	4,254	36	49,844	10	3,624	2,128,147	311,553	139,685	187,115	
Highland precinct.....	31	22,070	7,154	230		5,662		8,172	190	672	382,180	50,490	26,530	44,230	
High Ridge precinct.....	25	18,005	7,456	135	185	2,376		7,380		273	454,400	87,600	35,800	35,555	
Hopewell precinct.....	36	27,144	14,386	80	180	677	15	10,502		1,304	617,463	124,600	68,460	98,270	
Swan Lake precinct.....	37	18,823	11,802	65	506	973		4,937		490	624,250	94,010	32,630	55,126	
Thornburg precinct.....	35	23,764	9,356		110	370		13,191	325	412	549,510	92,835	47,050	42,455	
Valley precinct.....	38	23,605	8,100	10	280	9,416	3	4,180		1,616	512,300	126,250	69,650	36,450	
<b>Hitchcock County.....</b>	<b>942</b>	<b>438,366</b>	<b>214,603</b>	<b>2,067</b>	<b>2,948</b>	<b>22,293</b>	<b>2,910</b>	<b>180,949</b>	<b>914</b>	<b>11,682</b>	<b>16,534,132</b>	<b>2,614,775</b>	<b>1,373,701</b>	<b>1,391,214</b>	
Beverly precinct.....	38	21,432	8,785		177	1,859	30	10,246	11	324	982,790	141,650	67,800	70,260	
Blackwood precinct.....	57	24,381	13,772		155	988	798	8,036	149	492	1,167,800	219,450	110,300	128,570	
Cornell precinct.....	40	21,860	9,335	250	170	2,099	40	9,030	10	436	622,100	97,550	53,760	51,675	
Culbertson precinct.....	90	21,792	11,216	207	117	1,560	176	7,824	10	582	1,447,525	312,725	169,550	104,390	
Driftwood precinct.....	30	19,692	5,520	50	112	1,125	130	11,802		953	431,290	35,925	18,910	24,625	
Eden precinct.....	55	25,725	16,227		289	677		8,145		407	1,291,325	166,450	88,100	123,660	
Freedom precinct.....	43	21,555	12,383	28	205	1,769		6,822	14	334	821,641	133,450	68,450	82,271	
Grant precinct.....	43	22,650	9,949	85	180	755		10,777	50	854	678,020	89,850	45,630	53,260	
Logan precinct.....	35	23,896	11,464	362	288	638	120	9,429	2	1,613	800,030	100,500	49,700	76,800	
Palladine precinct.....	39	20,191	10,203		120	239	7	8,595	432	295	782,290	109,925	56,985	61,391	
Pleasant Hill precinct.....	52	24,322	12,351		39	1,000	1,333	9,134		465	1,046,900	142,400	80,300	79,325	
Pleasant View precinct.....	37	16,804	8,586	108	301	1,142		6,409		256	511,575	76,525	43,100	41,905	
Ridnour precinct.....	51	20,232	10,339	227	250	395	1	8,224		796	807,890	153,250	94,700	63,016	
Riverside precinct.....	68	23,391	13,130	290	146	970	154	7,452	5	1,244	1,050,550	179,890	99,630	96,625	
Starkey precinct.....	36	21,443	9,753	50	25	1,803	1	9,073		738	589,760	84,475	27,300	80,395	
Stratton precinct.....	46	20,051	7,442	136	30	616	20	11,332		475	596,030	114,075	65,790	46,941	
Trenton precinct.....	76	26,011	12,503	30		1,051	55	11,690	240	432	940,876	203,170	103,150	59,230	
Union precinct.....	40	21,396	11,565	26	108	1,395	30	8,032		240	648,356	69,925	47,860	59,190	
Upper Driftwood precinct.....	30	20,752	9,223	153	136	1,950		8,135		555	684,150	103,150	53,200	32,970	
Webster precinct.....	36	21,290	10,157	65	140	252	15	10,462		199	685,730	85,860	39,530	62,515	
<b>Holt County.....</b>	<b>2,410</b>	<b>1,349,702</b>	<b>623,379</b>	<b>12,410</b>	<b>10,898</b>	<b>106,685</b>	<b>26,001</b>	<b>508,974</b>	<b>7,616</b>	<b>51,741</b>	<b>32,037,056</b>	<b>6,008,058</b>	<b>2,999,297</b>	<b>2,013,498</b>	
Antelope township.....	39	14,619	9,056	100	15	4,108	40	485	402	413	459,420	88,575	39,750	35,895	
Atkinson township.....	116	47,426	27,622	104	245	10,004	180	474	16	2,781	1,671,824	385,600	195,350	109,055	
Chambers township.....	117	49,271	25,859	373	98	2,166	316	15,839	1,286	3,236	1,552,565	236,550	134,110	68,945	
Cleveland township.....	40	42,455	12,574	710	435	180		2,232	24,665	25	1,664	733,123	96,450	47,800	49,365
Coleman township.....	46	28,970	12,062	115	131	498		2,541	12,654	90	279	449,080	82,650	44,475	28,075
Conley township.....	56	40,096	16,084	243	165	2,686	162	15,470	313	4,343	644,770	97,025	48,400	42,335	
Deloit township.....	80	32,538	16,185	70	140	460	140	12,865	329	2,399	877,470	226,950	114,750	63,890	
Dustin township.....	33	25,194	7,168		225	65		1,632	12,315	40	326	380,650	56,825	26,275	28,535
Emmet township.....	74	40,644	22,126	2,176	717	1,438	189	12,609	206	1,080	1,078,085	186,325	94,250	64,382	
Ewing township.....	60	25,122	8,186		531	308	1,142	13,974	82	787	583,750	136,250	72,950	38,120	
Fairview township.....	24	38,345	16,930	394	165	74	559	19,125	167	941	624,734	81,050	15,630	28,725	
Francis township.....	28	37,207	11,507	35	125	670	15	23,501	107	1,247	677,185	63,400	24,130	25,102	
Golden township.....	78	33,945	16,740	1,109	367	468	1,090	12,676	124	1,371	936,350	203,250	109,750	59,150	
Grattan township.....	171	75,440	44,005	533	574	7,850	614	16,935	352	3,977	2,269,110	464,565	243,650	126,813	
Green Valley township.....	48	33,905	14,555	160	90	229	184	17,474	229	675	821,736	83,190	41,500	30,290	
Holt Creek township.....	17	36,810	12,641	70	175	55	139	22,515	39	1,170	815,020	29,100	13,300	12,775	
Inman township.....	103	47,830	26,887	627	60	10,720	1,695	4,689	407	2,125	1,267,985	271,500	146,260	88,945	
Iowa township.....	64	17,175	10,824	59	100	2,425	115	2,309	65	592	788,800	138,735	62,500	54,435	
Josie township.....	13	22,635	5,971	64	40			16,398	65	123	122,360	15,975	5,590	8,420	
Lake township.....	46	29,124	12,434	45	40	1,022	80	14,791	210	802	516,790	100,840	49,660	58,065	
McClure township.....	35	26,680	9,449	307	177	1,200	136	14,432	109	570	519,900	79,903	43,800	25,655	
Paddock township.....	91	45,800	19,789	26	271	5,903	1,436	16,728	94	1,533	1,280,866	251,379	114,710	90,915	
Pleasant View township.....	47	23,420	12,794	246	578	3,389	130	5,394	145	744	696,656	142,050	65,650	49,620	
Rock Falls township.....	65	39,463	16,805	337	403	5,236	3,065	11,359	119	2,238	750,056	174,000	81,675	40,950	
Sand Creek township.....	63	52,940	20,136	629	1,277	1,031	1,624	27,614	119	510	842,980	136,150	58,600	40,136	
Saratoga township.....	42	31,962	10,285	25	474	1,809	2,435	16,793	85	374	464,431	106,590	62,475	28,565	
Scott township.....	57	38,533	15,559	50	60	3,938	3,068	14,847	130	944	713,670	149,940	78,200	44,930	
Shamrock township.....	38	21,625	10,697	53	413	763	105	7,170	251	2,173	375,950	71,900	37,800	22,260	
Sheridan township.....	86	39,811	22,103	816	195	713	397	14,124	333	1,136	1,271,355	203,375	103,225	62,433	
Shields township.....	106	44,353	23,560	181	215	3,245	80	15,933	172	967	1,575,730	275,648	141,027	80,215	
Steel Creek township.....	61	32,010	13,939	212	627	6,654	1,353	8,260	196	769	811,685	185,825	71,300	69,814	
Stuart township.....	183	77,502	43,773	637	522	886	305	20,420	71	1,439	206,577	42,080	21,210	13,555	
Swan township.....	34	32,952	8,984	427	434	813	354	3,197	67	1,338	1,964,070	409,320	203,350	137,998	
Verdigris township.....	143	39,267	22,543	620	379	12,290	227	11,199	55	510	608,160	147,200	68,325	29,550	
Willowdale township.....	81	37,230	19,031	95	120	6,078	145	11,199	55	510	702,600	146,525	64,335	50,760	
Wyoming township.....	57	50,956	22,368	525	123	1,345	105	23,342	469	2,677					
<b>Hooker County.....</b>	<b>144</b>	<b>282,091</b>	<b>41,840</b>	<b>814</b>	<b>3,713</b>	<b>5,809</b>		<b>238,869</b>		<b>1,446</b>	<b>1,674,878</b>	<b>311,285</b>	<b>153,275</b>	<b>156,733</b>	
Abby precinct.....	17	56,380	6,282		410	1,974		47,055		659	294,388	47,125	16,660	15,525	
Becla precinct.....	27	63,205	8,342	145	630	1,885		52,069		134	458,588	45,503	17,975	25,705	
Highland precinct.....	15	22,479	5,882	145	110	620		15,627		95	180,132	36,175	18,130	30,211	
Mullen precinct.....	71	119,622	17,233	24											

NUMBER OF FARMS, FARM ACREAGE, AND SPECIFIED FARM VALUES, BY COUNTIES AND MINOR CIVIL DIVISIONS: 1930—Continued

COUNTY AND MINOR CIVIL DIVISION	Number of farms April 1, 1930	ALL LAND IN FARMS, APRIL 1, 1930, CLASSIFIED ACCORDING TO USE IN 1929								SPECIFIED FARM VALUES, APRIL 1, 1930				
		All land in farms (acres)	Crop land			Pasture land			Wood-land not used for pas-ture (acres)	All other land in farms (acres)	Farm land and buildings (dollars)	All farm buildings (dollars)	Farmers' dwellings (dollars)	Farm imple-ments and ma-chinery (dollars)
			Crops har-vested (acres)	Crop failure (acres)	Idle or fallow (acres)	Plow-able (acres)	Wood-land (acres)	All other (acres)						
<b>Howard County—Continued.</b>														
Logan precinct.....	91	20,905	12,488	27	18	1,264	146	6,072	3	887	1,511,550	377,450	167,150	84,030
Loup Fork precinct.....	106	22,940	12,681	10	38	3,448	1,030	5,265	40	408	1,772,950	441,400	196,900	181,818
Posen precinct.....	115	25,286	17,429	39	20	80	64	6,597	20	1,095	2,113,500	377,000	171,600	124,406
St. Libory precinct.....	132	30,489	15,965	65		13,899	169	175	20	1,138	2,004,715	560,335	229,800	123,110
St. Paul precinct.....	149	34,078	18,535	138	371	3,070	4,033	7,003	16	882	2,421,645	592,375	227,875	121,816
Spring Creek precinct.....	144	29,361	16,435		29	3,199	535	8,562	10	870	1,716,685	409,950	200,150	76,015
Warsaw precinct.....	89	19,647	13,604	102	9	144	115	5,039	28	586	1,861,400	373,200	183,250	117,135
<b>Jefferson County.....</b>	<b>1,716</b>	<b>351,890</b>	<b>224,828</b>	<b>8,653</b>	<b>6,639</b>	<b>35,384</b>	<b>15,107</b>	<b>45,625</b>	<b>2,155</b>	<b>13,429</b>	<b>32,562,561</b>	<b>6,109,625</b>	<b>3,073,072</b>	<b>2,104,233</b>
Antelope precinct.....	86	18,893	9,654	55	160	1,769	3,466	3,012	177	1,200	1,207,725	222,050	113,625	69,045
Buckley precinct.....	109	21,942	12,579	136	249	2,079	1,612	4,605	599	624	1,297,511	208,350	136,150	87,460
Cub Creek precinct.....	104	21,494	13,381	2,094	110	2,560	852	1,704	59	583	2,202,950	385,500	176,447	138,923
Endicott precinct.....	90	19,259	8,696	45	130	1,686	243	7,795		664	1,303,575	262,300	142,725	77,453
Eureka precinct.....	163	22,878	15,477	356	1,369	1,742	906	2,106	224	698	2,049,430	370,250	170,025	146,400
Fairbury precinct.....	142	20,670	12,693	13	1,487	3,696	503	1,321	285	672	2,199,000	533,775	285,875	112,798
Gibson precinct.....	96	22,619	17,085	22	909	1,531	58	2,268	19	729	2,758,385	447,115	219,900	173,145
Jefferson precinct.....	91	23,101	14,030	2,446	211	2,260	537	2,856	51	710	2,353,780	390,600	198,950	203,800
Lincoln precinct.....	111	22,898	16,088	105	60	5,413	242	154		835	1,784,500	360,100	198,150	136,900
Meridian precinct.....	101	22,958	12,941	197	131	1,124	1,230	5,453	277	1,605	1,553,435	340,700	194,800	78,270
Newton precinct.....	128	22,616	14,627	114	219	4,047	273	2,254	137	1,045	1,660,180	322,240	176,075	100,566
Pleasant precinct.....	136	22,964	17,603	887	121	1,104	418	1,630	91	1,210	2,348,795	426,490	242,900	160,675
Plymouth precinct.....	95	22,459	16,234	682	205	2,045	516	2,179	2	696	3,227,845	689,880	225,900	158,698
Richland precinct.....	105	22,649	14,508	549	22	2,038	4,111	696	117	618	2,145,310	399,900	196,650	138,666
Rock Creek precinct.....	119	21,380	14,075	715	346	420	19	8,048	10	747	2,060,820	342,475	202,850	150,200
Washington precinct.....	100	23,040	15,967	127	910	1,870	722	2,564	107	793	2,394,350	457,900	193,050	173,178
<b>Johnson County.....</b>	<b>1,303</b>	<b>292,729</b>	<b>144,963</b>	<b>3,914</b>	<b>3,079</b>	<b>30,415</b>	<b>9,895</b>	<b>39,810</b>	<b>1,788</b>	<b>9,565</b>	<b>24,275,681</b>	<b>4,601,485</b>	<b>2,435,600</b>	<b>1,439,860</b>
Helena precinct.....	148	28,835	16,980	356	265	2,953	1,004	4,893	194	2,210	2,608,475	559,600	271,600	175,050
Lincoln precinct.....	162	18,854	12,814	128	250	3,129	611	1,290	66	566	2,091,135	334,765	168,100	178,002
Maple Grove precinct.....	186	21,783	12,192	60	242	3,556	831	4,430	47	705	1,801,945	430,800	221,000	122,345
Nemaha precinct.....	130	20,532	11,662	454	420	4,019	1,553	1,615	134	678	2,266,675	427,510	224,600	130,415
Spring Creek precinct.....	184	32,376	21,298	1,005	247	5,699	946	1,822	303	1,356	4,033,705	787,970	438,700	226,858
Sterling precinct.....	201	33,724	22,690	60	34	2,399	1,771	5,201	451	1,218	3,814,366	629,490	332,800	145,108
Todd Creek precinct.....	157	30,551	16,769	1,048	362	2,904	1,882	6,144	365	1,077	3,044,230	570,600	278,150	191,820
Vesta precinct.....	132	23,224	15,555	323	542	2,504	1,008	2,481	95	716	2,580,690	450,300	227,000	158,960
Western precinct.....	134	22,830	14,403	480	707	3,252	589	2,234	143	1,042	2,034,470	394,750	213,650	102,610
<b>Kearney County.....</b>	<b>1,949</b>	<b>307,345</b>	<b>230,411</b>	<b>1,297</b>	<b>1,013</b>	<b>27,290</b>	<b>967</b>	<b>37,965</b>	<b>220</b>	<b>8,222</b>	<b>23,716,296</b>	<b>3,910,722</b>	<b>1,953,220</b>	<b>1,317,771</b>
Blaine township.....	90	29,602	20,357	98	60	1,874	35	6,010	37	531	1,870,050	270,050	103,800	88,625
Coarno township.....	101	20,277	16,132	212	99	1,995	104	936		686	1,649,205	320,260	164,925	119,978
Eaton township.....	91	21,926	18,640			190	14	2,886	4	098	1,792,350	285,470	155,475	102,347
Grant township.....	90	21,858	16,631	55	2	4,574		89	7	500	1,519,420	261,550	115,720	87,432
Hayes township.....	104	23,501	18,218	81	20	2,298	62	2,045	5	772	2,180,660	339,350	168,250	126,125
Liberty township.....	105	21,998	16,891	19	48	634	134	3,486	10	778	1,713,091	205,420	171,100	104,230
Lincoln township.....	99	23,269	17,751	145	58	1,832	99	2,813		571	1,864,095	323,922	161,190	110,866
Lowell township.....	77	19,064	14,435	80		870	7	3,349	10	343	1,825,730	229,210	94,210	64,225
May township.....	62	19,595	12,227		192	1,428	102	4,991	56	529	1,402,750	307,600	171,000	81,500
Mirage township.....	93	22,753	15,217	10		1,250	214	5,321	32	709	1,470,450	232,500	108,000	92,740
Newark township.....	120	26,161	20,843	171	409	2,822	36	1,173	37	610	2,468,535	366,400	188,500	119,143
Onesida township.....	94	22,729	17,170	180	73	4,212	60	4,815	11	218	944,000	178,400	103,300	51,950
Sherman township.....	88	22,617	18,552	205		3,137	17	426		608	1,803,180	276,190	148,300	85,075
<b>Keith County.....</b>	<b>779</b>	<b>634,329</b>	<b>224,961</b>	<b>3,927</b>	<b>7,997</b>	<b>64,375</b>	<b>944</b>	<b>316,730</b>	<b>158</b>	<b>16,537</b>	<b>18,075,989</b>	<b>2,554,630</b>	<b>1,210,803</b>	<b>1,555,448</b>
Belmar precinct.....	44	44,680	8,927	380	292	764	6	33,766		545	903,396	120,620	56,180	48,350
Birdwood precinct.....	29	37,323	7,844	145	1,185	2,044		25,827		278	937,823	31,850	14,925	10,350
Brule precinct.....	46	28,286	14,011	30	774	456		12,779		236	1,125,220	122,600	61,050	56,214
Chase precinct.....	47	27,116	13,992	54	1,596	3,927	85	6,295		1,267	1,016,550	129,550	67,050	104,555
East Ogallala precinct.....	133	73,151	36,435	285	1,565	15,142		18,444		1,280	3,003,025	489,950	251,650	273,050
Logan precinct.....	72	41,487	22,345	153	465	15,827		2,002		695	1,728,310	260,300	117,575	131,625
Lonegan precinct.....	27	67,363	9,629	296	40	50		56,683		365	1,048,640	110,220	51,645	34,240
Paxton precinct.....	126	65,256	37,335	114	404	11,042	90	13,752	40	2,479	2,447,260	427,655	198,528	273,139
Sarben precinct.....	30	48,481	8,359	144	90	469		37,414		2,015	677,995	101,550	37,800	64,250
Vail precinct.....	87	41,643	22,404	326	333	13,568		18	1,697	30	2,529,550	347,050	154,500	242,100
West Ogallala precinct.....	97	56,944	26,485	1,455	1,219	861	45	23,961		78	2,119,650	257,950	131,100	206,000
Whitetail precinct.....	47	102,499	16,295	545	34	235		84,110		10	1,240,565	155,525	68,600	62,075
<b>Keyapaha County.....</b>	<b>576</b>	<b>458,803</b>	<b>141,275</b>	<b>1,598</b>	<b>1,784</b>	<b>54,914</b>	<b>58,474</b>	<b>182,809</b>	<b>3,118</b>	<b>14,851</b>	<b>6,969,403</b>	<b>1,281,137</b>	<b>613,967</b>	<b>570,771</b>
Burton precinct.....	67	55,719	16,410	391	529	3,977	2,584	20,432	189	2,207	1,025,170	185,000	96,725	85,800
Custer precinct.....	137	89,544	28,526	613	403	4,991	17,352	33,371	442	2,846	1,510,599	289,150	143,880	109,230
Garfield precinct.....	49	24,325	9,703	160	35	3,539	4,793	4,355	121	1,619	296,101	61,232	29,367	24,645
Heit precinct.....	45	66,535	16,609	40	195	2,908	294	37,623	105	2,660	881,370	155,875	70,605	58,350
Keyapaha precinct.....	64	32,772	15,912	60	79	9,741	1,723	6,901		425	612,515	109,000	53,700	44,895
McGuire precinct.....	56	32,635	10,106	60	18	2,019	13,220	4,859	1,435	921	438,390	84,675	34,295	68,230</

# AGRICULTURE—NEBRASKA

387

## NUMBER OF FARMS, FARM ACREAGE, AND SPECIFIED FARM VALUES, BY COUNTIES AND MINOR CIVIL DIVISIONS: 1930—Continued

COUNTY AND MINOR CIVIL DIVISION	Number of farms April 1, 1930	ALL LAND IN FARMS, APRIL 1, 1930, CLASSIFIED ACCORDING TO USE IN 1929								SPECIFIED FARM VALUES, APRIL 1, 1930					
		All land in farms (acres)	Crop land			Pasture land			Wood-land not used for pasture (acres)	All other land in farms (acres)	Farm land and buildings (dollars)	All farm buildings (dollars)	Farmers' dwellings (dollars)	Farm implements and machinery (dollars)	
			Crops harvested (acres)	Crop failure (acres)	Idle or fallow (acres)	Plow-able (acres)	Wood-land (acres)	All other (acres)							
<b>Kimball County</b> .....	<b>600</b>	<b>478,372</b>	<b>205,541</b>	<b>18,608</b>	<b>68,837</b>	<b>53,598</b>	<b>682</b>	<b>117,572</b>	<b>560</b>	<b>10,994</b>	<b>12,396,873</b>	<b>1,401,248</b>	<b>687,430</b>	<b>1,501,168</b>	
Antelope precinct.....	177	115,220	52,912	4,523	14,905	13,447	-----	24,801	135	4,497	2,360,820	498,965	242,915	449,441	
Bushnell precinct.....	131	116,158	41,321	6,645	9,783	18,535	320	37,880	400	1,274	2,753,738	225,750	118,600	279,405	
Dix precinct.....	94	78,558	34,395	2,109	16,184	5,191	2	18,672	-----	2,005	2,075,710	261,250	130,860	270,745	
Johnson precinct.....	118	95,133	40,765	3,837	13,707	11,643	340	22,401	5	2,435	2,349,695	219,815	110,275	264,988	
South Divide precinct.....	26	21,945	10,225	1,954	3,073	2,282	-----	4,053	-----	378	540,230	55,960	21,640	69,250	
Union precinct.....	54	51,338	25,923	540	12,185	2,520	-----	9,765	20	405	1,418,680	139,568	63,200	177,339	
<b>Knox County</b> .....	<b>2,632</b>	<b>679,181</b>	<b>411,775</b>	<b>1,579</b>	<b>3,580</b>	<b>81,118</b>	<b>28,532</b>	<b>120,619</b>	<b>3,984</b>	<b>28,974</b>	<b>40,483,623</b>	<b>7,665,000</b>	<b>3,805,900</b>	<b>2,498,258</b>	
Bohemia township.....	41	15,358	6,987	115	94	506	1,511	5,221	15	909	2,522,740	93,850	38,960	26,875	
Central township.....	91	22,740	15,188	38	170	2,011	255	4,498	50	240,485	1,247,185	102,600	96,705	96,705	
Cleveland township.....	114	23,401	18,388	16	38	1,971	97	2,108	38	746	1,912,160	372,300	186,650	141,310	
Columbia township.....	99	22,947	18,705	23	29	2,546	2	4,527	17	1,173	2,480,725	463,900	197,600	126,915	
Creighton township.....	129	22,932	16,644	30	25	2,835	246	2,169	67	1,016	2,205,590	581,650	275,900	145,415	
Dolphin township.....	105	22,616	16,604	20	187	3,494	33	1,010	12	1,096	2,135,210	433,980	172,150	140,770	
Dowling township.....	106	22,651	18,291	127	51	2,828	13	3,322	7	812	2,352,300	503,900	237,100	168,490	
Eastern township.....	106	22,581	15,773	4	32	787	105	4,736	15	924	1,919,050	359,400	172,950	114,235	
Frankfort township.....	51	13,663	5,077	15	-----	5,836	1,257	2,779	151	548	901,700	175,800	83,350	66,200	
Harrison township.....	84	19,857	13,436	40	-----	5,089	42	3,009	13	928	840,616	94,900	54,900	55,255	
Herrick township.....	103	30,301	18,801	10	425	1,205	1,191	7,989	13	667	1,791,510	348,850	171,425	122,322	
Hill township.....	95	23,875	16,617	60	-----	1,095	2,061	3,296	134	512	1,123,300	129,750	55,010	72,025	
Jefferson township.....	73	20,039	10,028	15	-----	592	3,413	4,862	172	960	715,660	128,600	58,600	25,696	
Lincoln township.....	95	20,713	16,014	44	129	3,079	20	6,114	84	779	2,734,340	487,350	231,900	137,255	
Logan township.....	76	20,501	9,188	10	85	374	347	9,900	-----	857	732,740	126,939	82,800	37,905	
Miffler township.....	94	20,482	14,087	40	-----	421	52	5,151	26	805	1,503,290	318,300	142,700	92,960	
Morton township.....	120	23,373	18,290	22	-----	4,103	-----	5,140	-----	918	2,523,150	556,150	255,500	155,540	
Niobrara township.....	57	12,963	6,938	25	20	835	1,126	4,551	3	465	526,530	114,300	65,495	28,660	
Peoria township.....	109	23,376	18,538	80	-----	3,753	102	8,661	-----	817	1,454,990	180,600	118,450	82,125	
Raymond township.....	216	56,291	31,904	234	689	2,696	1,798	15,798	451	2,721	2,262,160	454,470	232,050	162,460	
Santee township.....	46	11,664	5,379	75	425	45	191	4,898	40	611	286,650	40,750	15,195	19,702	
Spade township.....	71	21,354	9,037	25	40	1,125	3,370	6,317	960	480	697,765	134,095	64,865	41,625	
Sparta township.....	70	22,177	10,691	185	76	638	1,170	7,007	844	1,566	860,635	156,860	69,900	42,713	
Union township.....	74	21,995	10,067	12	15	998	726	7,286	-----	2,391	592,765	81,530	33,610	36,265	
Valley township.....	85	23,505	12,167	25	307	1,238	3,711	5,230	83	754	1,102,275	256,050	107,600	58,425	
Verdigris township.....	94	22,816	12,813	96	103	515	717	7,072	266	1,240	855,730	174,900	81,260	32,195	
Walnut Grove township.....	105	33,070	18,488	177	327	5,772	2,092	5,188	120	936	1,566,075	247,875	114,250	92,350	
Washington township.....	83	37,716	16,688	90	118	18,391	1,251	4,622	224	492	1,528,500	242,400	100,200	82,960	
Western township.....	44	23,998	8,845	2	120	11,340	2,619	498	220	345	888,150	172,825	76,430	83,866	
<b>Lancaster County</b> .....	<b>3,170</b>	<b>501,733</b>	<b>381,200</b>	<b>1,164</b>	<b>6,541</b>	<b>60,491</b>	<b>9,810</b>	<b>41,330</b>	<b>1,576</b>	<b>19,631</b>	<b>62,965,849</b>	<b>12,075,539</b>	<b>6,019,365</b>	<b>3,065,039</b>	
Buda precinct.....	127	21,372	15,428	55	107	3,587	425	874	68	828	2,563,423	567,800	227,900	188,975	
Centerville precinct.....	138	22,601	15,324	634	4,705	664	400	1,121	127	646	2,588,368	646,753	258,100	167,707	
Denton precinct.....	111	22,224	14,830	75	847	1,851	335	3,436	157	693	2,327,730	379,000	192,700	106,735	
Elk precinct.....	126	20,697	15,128	19	121	2,011	416	1,943	121	938	2,474,800	670,650	328,030	164,900	
Garfield precinct.....	104	6,169	4,082	39	23	319	116	2,294	31	265	1,279,000	328,400	203,275	20,206	
Grant precinct.....	119	19,318	14,195	35	108	1,695	212	2,564	24	484	2,463,450	210,200	114,350	30,306	
Highland precinct.....	122	21,158	14,950	40	537	2,417	186	2,329	21	668	2,237,612	423,725	184,450	138,255	
Lancaster precinct.....	224	18,071	13,370	352	238	1,689	234	1,156	121	911	3,858,415	891,450	496,350	122,895	
Little Salt precinct.....	116	22,690	15,134	-----	591	2,049	357	3,024	20	1,435	2,067,900	422,110	210,300	96,775	
Mill precinct.....	180	21,116	15,527	32	137	1,995	267	1,778	91	979	2,596,260	552,760	277,400	110,108	
Namahala precinct.....	90	20,327	15,148	44	378	3,496	357	2,286	41	667	2,594,650	580,800	157,130	119,350	
North Bluff precinct.....	148	21,432	14,688	60	281	2,283	254	2,818	37	1,021	2,684,250	490,480	230,500	129,675	
Oak precinct.....	109	19,154	14,963	60	142	1,469	128	1,555	86	731	2,316,000	426,600	210,390	122,635	
Oliver Branch precinct.....	126	21,608	15,722	28	377	2,403	331	1,988	99	718	2,794,253	466,154	233,550	144,095	
Panama precinct.....	143	23,949	16,583	4	465	2,992	313	1,778	29	718	2,352,642	470,475	208,450	137,425	
Rock Creek precinct.....	165	21,780	15,300	8	297	3,194	261	1,691	42	940	2,865,650	520,650	278,675	184,845	
Saltville precinct.....	137	23,486	17,053	-----	125	465	2,992	313	1,778	29	718	2,352,642	470,475	208,450	137,425
South Pass precinct.....	139	22,034	15,943	3	199	3,854	731	4,456	95	782	2,288,890	471,550	241,650	101,253	
Stevens Creek precinct.....	106	19,482	14,163	25	12	3,009	153	1,582	15	518	2,540,575	438,210	214,950	116,321	
Stockton precinct.....	115	20,352	14,480	25	338	2,122	440	1,890	17	1,123	2,495,980	446,600	205,600	125,665	
Waverly precinct.....	81	18,373	14,285	-----	232	3,583	127	2,04	66	376	2,615,930	435,775	209,215	103,587	
West Lincoln precinct.....	79	8,816	6,984	16	77	979	109	1,300	11	510	1,512,670	286,600	184,450	65,775	
West Oak precinct.....	119	23,332	16,798	34	256	1,629	597	2,391	89	1,338	2,650,410	445,750	212,900	129,530	
Yankee Hill precinct.....	160	20,323	15,215	4	89	2,148	824	1,355	2	686	3,085,070	605,125	331,300	127,706	
<b>Lincoln County</b> .....	<b>2,189</b>	<b>1,931,910</b>	<b>481,361</b>	<b>4,678</b>	<b>28,259</b>	<b>117,823</b>	<b>4,844</b>	<b>744,747</b>	<b>2,580</b>	<b>36,640</b>	<b>33,427,434</b>	<b>5,590,627</b>	<b>2,878,134</b>	<b>2,240,492</b>	
Antelope precinct.....	54	37,815	12,578	200	870	140	-----	23,987	40	40	634,730	141,500	82,750	51,285	
Birdwood precinct.....	40	61,311	10,757	170	993	1,032	-----	46,600	15	1,684	897,635	100,322	59,180	48,000	
Box Elder precinct.....	14	12,985	1,658	-----	115	445	115	10,490	12	150	136,796	12,400	8,390	6,175	
Brady Island precinct.....	31	46,417	9,122	15	653	10,955	1,100	23,952	59	570	929,417	143,075	68,125	42,550	
Buchanan precinct.....	45	31,351	9,522	10	1,149	45	40	20,307	60	218	742,550	136,217	63,284	72,7	

NUMBER OF FARMS, FARM ACREAGE, AND SPECIFIED FARM VALUES, BY COUNTIES AND MINOR CIVIL DIVISIONS: 1930—Continued

COUNTY AND MINOR CIVIL DIVISION	Number of farms April 1, 1930	ALL LAND IN FARMS, APRIL 1, 1930, CLASSIFIED ACCORDING TO USE IN 1929								SPECIFIED FARM VALUES, APRIL 1, 1930				
		All land in farms (acres)	Crop land			Pasture land			Wood-land not used for pas-ture (acres)	All other land in farms (acres)	Farm land and buildings (dollars)	All farm buildings (dollars)	Farmers' dwellings (dollars)	Farm imple-ments and ma-chinery (dollars)
			Crops bar-vested (acres)	Crop failure (acres)	Idle or fallow (acres)	Flow-able (acres)	Wood-land (acres)	All other (acres)						
<b>Lincoln County—Continued.</b>														
Lemon precinct.....	32	33,448	5,102	335	596	.....	.....	27,013	.....	402	254,155	43,755	21,835	12,435
Maxwell precinct.....	58	22,608	6,334	71	311	8,919	216	4,124	521	2,112	122,750	55,685	29,695	29,695
Medicine precinct.....	69	37,964	11,267	.....	310	590	.....	24,833	335	719	197,850	105,100	89,870	89,870
Miller precinct.....	37	25,591	10,444	.....	130	1,341	75	13,389	30	182	745,058	120,750	60,625	51,125
Myrtle precinct.....	30	18,220	6,607	170	150	1,880	25	9,299	.....	80	313,500	54,600	26,000	26,000
North Platte precinct.....	7	33	7	12	.....	9	.....	.....	.....	5	77,300	28,500	19,300	2,125
North Rosedale precinct.....	12	23,049	1,260	392	163	1,255	190	20,275	.....	89	183,885	24,500	12,450	7,725
Nowell precinct.....	65	42,192	19,640	45	1,756	4,307	.....	15,900	15	528	1,054,540	133,850	70,100	66,825
Osgood precinct.....	45	29,911	9,829	110	156	2,435	62	7,556	496	286	880,000	212,620	58,250	37,975
Payne precinct.....	60	29,521	8,318	.....	29	1,422	183	10,728	570	271	926,800	164,200	93,705	83,651
Packham precinct.....	55	29,062	11,169	86	724	2,318	53	14,543	10	268	1,301,680	160,500	78,950	63,880
Plant precinct.....	40	22,981	7,224	29	10	3,908	70	11,261	7	481	486,258	77,200	47,325	67,213
Rosedale precinct.....	33	41,156	10,235	70	894	20	.....	29,480	.....	457	690,905	81,500	45,620	28,841
Sellers precinct.....	67	38,017	15,672	.....	398	137	20	21,695	.....	95	572,078	103,300	64,910	45,750
Somerset precinct.....	44	37,248	10,982	130	230	390	20	25,231	.....	245	378,660	95,700	48,600	42,810
Springdale precinct.....	17	42,400	7,353	110	880	50	.....	33,012	8	987	354,070	33,350	14,000	13,350
Sunshine precinct.....	68	31,330	20,509	104	306	8,963	28	638	.....	782	1,367,275	164,760	79,835	102,455
Sutherland precinct.....	98	27,906	13,163	182	126	959	24	12,846	.....	606	1,559,000	310,100	196,460	84,138
Table precinct.....	20	18,615	7,127	.....	105	908	.....	10,580	.....	.....	333,540	41,300	19,200	23,550
Vroman precinct.....	47	18,677	7,980	.....	579	964	249	8,990	.....	410	584,950	127,250	82,800	47,725
Walker precinct.....	66	36,385	12,890	2	856	501	.....	21,710	5	431	818,550	141,800	81,600	50,510
Wallace precinct.....	135	77,968	38,829	309	3,962	1,736	12	32,525	182	412	2,286,505	332,550	104,200	182,680
Well precinct.....	39	23,250	8,919	10	1,487	.....	.....	12,411	255	168	478,470	73,630	42,535	60,992
Whittier precinct.....	35	19,265	8,656	.....	10	7,254	330	1,988	.....	1,027	689,600	120,400	60,400	45,280
Willow precinct.....	34	39,994	10,695	20	1,007	2,615	215	20,912	.....	4,530	464,080	77,750	39,900	32,130
<b>Logan County.....</b>														
Burt precinct.....	14	48,545	9,848	455	490	126	.....	34,870	15	2,741	386,860	37,900	11,500	21,050
Cody Lake precinct.....	15	28,329	3,401	110	590	1,674	200	20,194	90	1,770	187,395	41,200	17,200	12,125
Dory precinct.....	39	32,095	11,064	342	1,382	3,832	.....	14,810	6	579	640,010	105,850	52,350	51,780
Gandy precinct.....	63	78,482	19,804	225	1,077	1,609	76	51,198	62	4,431	1,559,875	206,900	91,195	73,974
Logan precinct.....	79	56,991	18,589	20	2,799	2,307	60	30,671	499	46	1,469,530	178,550	95,900	96,165
Lone Valley precinct.....	18	23,018	5,250	55	811	980	10	15,067	5	240	112,320	26,950	10,800	6,075
Stapleton precinct.....	60	51,649	10,633	389	1,545	2,192	59	29,632	145	1,084	1,283,105	241,900	102,750	81,995
<b>Loup County.....</b>														
Bloody precinct.....	12	24,663	3,890	40	.....	140	20	19,852	.....	721	128,497	10,045	4,543	7,408
Gracie precinct.....	14	17,680	2,153	28	.....	100	.....	15,189	.....	17	172,025	38,150	10,450	4,350
Kent precinct.....	57	30,491	11,320	3	973	965	423	16,063	43	681	847,570	158,330	78,980	53,710
Little York precinct.....	38	34,473	5,542	170	230	567	2	26,459	150	1,063	364,613	88,660	48,640	16,550
Madison Square precinct.....	46	24,680	9,030	5	319	1,160	1	13,064	10	491	602,325	153,925	62,955	43,130
Maryar precinct.....	41	38,067	8,095	612	579	1,562	65	25,271	24	1,829	555,115	105,325	50,750	32,320
Strohl precinct.....	48	41,184	7,099	189	904	6,425	10	24,928	35	1,594	501,220	104,050	43,550	34,615
Taylor precinct.....	61	36,064	8,778	8	1,967	13,171	355	10,844	213	1,348	801,125	164,550	74,050	50,013
<b>McPherson County.....</b>														
Cottonwood precinct.....	47	50,137	12,825	778	1,085	721	470	38,002	.....	2,246	503,833	66,550	32,300	33,450
Hall precinct.....	64	29,221	8,674	1,721	917	.....	.....	60,620	4	2,174	511,627	111,880	50,340	41,630
Lemley precinct.....	73	64,844	20,015	2,497	2,970	2,980	286	33,133	715	2,848	715,155	122,775	49,300	47,750
Troy precinct.....	28	98,825	19,167	245	480	3,530	.....	62,563	16	1,622	374,045	42,800	23,150	13,021
Whitewater precinct.....	35	73,589	12,555	.....	505	1,075	.....	57,583	15	2,156	495,005	67,800	38,400	19,975
Worden precinct.....	28	65,610	18,564	990	1,405	3,030	.....	49,244	6	131	338,896	49,790	24,440	31,670
<b>Madison County.....</b>														
Battle Creek precinct.....	100	21,673	14,910	49	42	3,660	192	2,165	175	480	2,138,440	521,710	245,600	112,235
Emerick precinct.....	115	22,639	18,090	.....	80	1,979	84	1,738	39	1,179	2,641,900	429,080	220,100	163,275
Enola precinct.....	54	11,420	8,653	82	235	590	91	1,296	30	443	1,328,920	358,080	161,300	61,993
Fairview precinct.....	120	22,465	17,393	52	400	1,994	111	1,716	44	745	3,146,281	600,290	306,675	159,965
Green Garden precinct.....	108	22,811	18,051	169	85	2,208	123	1,444	8	723	3,220,325	676,390	289,250	185,232
Grove precinct.....	138	23,735	19,232	30	23	3,005	164	414	22	865	3,140,900	506,985	274,900	188,010
Highland precinct.....	107	23,901	17,095	68	73	4,404	894	467	118	782	3,226,826	725,019	336,940	181,995
Jefferson precinct.....	91	12,611	7,848	55	.....	860	869	1,914	62	703	1,542,630	392,150	215,800	91,697
Kalamazoo precinct.....	120	22,884	18,419	8	48	2,740	80	815	.....	774	2,935,025	49,150	235,300	178,615
Madison precinct.....	118	21,993	18,364	10	29	2,128	181	829	1	753	2,019,380	503,250	247,550	150,525
Meadow Grove precinct.....	62	10,866	7,221	.....	78	2,145	563	354	2	503	1,251,800	220,415	102,550	64,900
Norfolk precinct.....	230	21,470	14,829	85	32	5,001	809	1,51	132	781	3,045,615	1,090,035	614,400	174,070
North Deer Creek precinct.....	32	13,173	8,817	.....	.....	1,477	1,021	1,257	.....	371	915,435	184,500	74,800	36,575
Schoolcraft precinct.....	101	23,607	17,752	147	104	3,735	177	498	140	6	3,047,010	418,300	217,600	161,130
Shell Creek precinct.....	149	22,449	18,299	12	216	2,384	.....	225	.....	638	2,897,200	455,300	254,700	138,560
South Deer Creek precinct.....	25	5,868	4,351	77	.....	2,056	10	98	13	413	857,075	233,400	122,900	42,500
Union precinct.....	55	11,262	8,338	20	54	3,869	.....	1,417	10	646	1,695,550	392,300	184,800	90,250
Valley precinct.....	167	22,211	14,885	73	97	3,329	913	2,027	86	821	2,215,580	483,450	239,475	118,705
Warnersville precinct.....	113	21,322	13,495	304	196	1,251	1,010	3,910	145	1,011	2,081,540	465,750	254,075	111,136
<b>Merrick County.....</b>														
Central township.....	41	8,290	5,953	164	35	1,776	82	131	6	143	808,000	122,500	64,800	44,260
Chapman township.....	168	13,669	13,572	30	53	3,549	174	1,520	35	736	2,098,415	384,580	203,300	125,550
Clarksville township.....	213	43,199	28,966	589	154	11,940	76	290	42	1,172	4,695,770	859,800	435,650	222,755
Lone Tree township.....	256	49,756	28,260	1,667	142	8,691	907	514	34	571	4,663,150	805,305	455,650	224,270
Loup township.....	148	37,621	26,089	524	195	6,844	999	7,885	181	864	3,124,390	461,825	259,550	110,890
Mead township.....	118	28,098	17,891	121	306	2,692	273	6,441	89	886	3,115,570	451,700	260,600	136,265
Midland township.....	167	27,843												

# AGRICULTURE—NEBRASKA

389

NUMBER OF FARMS, FARM ACREAGE, AND SPECIFIED FARM VALUES, BY COUNTIES AND MINOR CIVIL DIVISIONS: 1930—Continued

COUNTY AND MINOR CIVIL DIVISION	Number of farms April 1, 1930	ALL LAND IN FARMS, APRIL 1, 1930, CLASSIFIED ACCORDING TO USE IN 1929										SPECIFIED FARM VALUES, APRIL 1, 1930			
		All land in farms (acres)	Crop land			Pasture land			Wood-land not used for pas-ture (acres)	All other land in farms (acres)	Farm land and buildings (dollars)	All farm buildings (dollars)	Farmers' dwellings (dollars)	Farm imple-ments and ma-chinery (dollars)	
			Crops har-vested (acres)	Crop failure (acres)	Idle or fallow (acres)	Plow-able (acres)	Wood-land (acres)	All other (acres)							
<b>Morrill County</b> .....	<b>1,081</b>	<b>758,857</b>	<b>196,816</b>	<b>14,215</b>	<b>6,811</b>	<b>54,820</b>	<b>926</b>	<b>468,722</b>	<b>11</b>	<b>15,098</b>	<b>13,367,122</b>	<b>2,242,420</b>	<b>1,207,845</b>	<b>1,167,689</b>	
Bayard precinct.....	252	58,966	23,987	3,243	1,055	1,786	95	24,727	-----	4,043	2,498,700	507,450	293,400	239,875	
Bonner precinct.....	8	53,107	5,490	45	-----	15	-----	47,504	-----	53	387,066	35,650	23,400	6,350	
Broadwater precinct.....	85	40,923	15,102	1,289	542	1,997	485	21,312	-----	196	811,150	150,610	83,300	75,225	
Camp Clark precinct.....	109	37,083	13,471	312	50	10,176	10	11,883	-----	1,178	951,514	166,025	119,400	98,725	
Court House Rock precinct.....	59	41,691	13,077	737	529	4,893	5	20,693	-----	1,787	891,765	149,356	74,700	86,525	
Eastwood precinct.....	71	52,158	15,387	2,076	170	1,368	-----	32,528	-----	629	799,370	117,550	100,450	70,545	
Glouchrist precinct.....	24	67,304	10,189	-----	-----	200	-----	56,443	-----	472	667,837	71,900	35,480	39,625	
Good Streak precinct.....	26	36,140	6,912	1,446	176	2,930	-----	23,753	-----	32	463,360	37,950	22,990	69,845	
Haynes precinct.....	51	42,603	10,834	1,568	183	7,212	-----	22,236	-----	570	721,967	129,107	90,825	49,890	
King precinct.....	51	24,813	6,523	449	212	1,160	-----	16,311	-----	2	488,470	90,825	42,025	34,729	
Kinkaid precinct.....	34	25,160	7,218	230	310	1,950	80	15,040	-----	332	391,130	68,062	39,300	114,170	
Redington precinct.....	81	91,798	18,706	809	1,954	5,612	76	63,598	-----	1,048	1,240,250	246,225	118,000	114,170	
Rally Hill precinct.....	30	31,477	8,623	766	120	1,402	160	19,732	-----	674	441,940	65,350	32,645	42,565	
Storm Lake precinct.....	26	56,895	12,086	-----	-----	2,000	-----	42,681	-----	178	579,918	70,000	23,590	24,695	
Union precinct.....	39	44,882	11,639	463	265	4,055	-----	27,214	-----	1	656,905	95,116	43,200	70,425	
Weir-Lisco precinct.....	44	34,153	7,880	270	413	6,811	-----	18,229	-----	5	485,960	77,900	39,200	36,710	
Yockey precinct.....	91	17,704	9,692	512	302	1,253	15	5,073	-----	837	890,480	143,400	74,800	78,465	
<b>Nance County</b> .....	<b>1,197</b>	<b>271,545</b>	<b>177,901</b>	<b>1,205</b>	<b>1,594</b>	<b>85,801</b>	<b>8,830</b>	<b>37,108</b>	<b>649</b>	<b>9,782</b>	<b>24,477,439</b>	<b>3,939,131</b>	<b>1,846,985</b>	<b>1,896,226</b>	
Beaver township.....	117	26,281	19,893	119	155	2,645	532	1,981	40	916	3,025,425	420,500	201,900	181,760	
Cedar township.....	128	26,886	18,363	42	10	3,679	872	2,043	106	771	2,755,277	357,804	159,550	139,611	
Cottonwood township.....	86	26,015	15,648	27	233	8,440	263	651	-----	753	2,074,600	281,000	134,750	112,520	
Council Creek township.....	105	20,712	12,606	65	197	4,844	1,008	1,172	25	795	2,048,870	351,650	168,450	133,862	
East Newman township.....	77	19,542	12,531	35	75	1,969	405	3,983	30	514	1,344,616	244,050	100,450	45,210	
Fallston township.....	123	18,842	11,049	115	4	1,919	924	3,626	10	738	2,128,580	424,250	233,000	113,225	
Genoa township.....	99	20,001	12,540	-----	-----	1,821	464	3,494	-----	1,678	2,197,124	429,102	197,410	124,955	
Loup Ferry township.....	101	26,573	16,863	30	171	3,574	667	3,897	231	1,200	2,081,675	279,175	130,400	124,458	
Prairie Creek township.....	103	25,246	16,651	435	215	1,396	383	5,449	52	674	2,054,900	366,450	134,175	117,575	
South Branch township.....	84	22,995	15,930	90	-----	1,524	881	3,477	17	689	1,408,856	256,800	126,850	106,980	
Timber Creek township.....	113	24,274	15,703	-----	-----	1,000	2,027	1,670	101	789	2,208,136	412,550	138,650	131,845	
West Newman township.....	58	15,678	9,434	243	50	1,963	161	3,525	37	265	1,153,400	194,100	81,350	64,235	
<b>Nemaha County</b> .....	<b>1,511</b>	<b>244,813</b>	<b>155,255</b>	<b>14,427</b>	<b>3,508</b>	<b>26,060</b>	<b>15,216</b>	<b>18,936</b>	<b>2,162</b>	<b>9,049</b>	<b>30,688,948</b>	<b>5,266,806</b>	<b>2,676,945</b>	<b>1,602,820</b>	
Aspinwall precinct.....	112	18,208	12,384	462	175	2,675	692	259	714	847	2,125,923	326,911	166,900	116,625	
Bedford precinct.....	118	21,954	13,812	1,227	318	1,921	656	2,892	223	905	2,804,900	600,000	272,900	132,440	
Benton precinct.....	202	33,642	20,010	812	402	3,603	3,607	4,079	199	930	3,275,710	640,100	291,220	151,510	
Brownville precinct.....	75	6,321	3,295	879	26	495	1,345	124	61	86	615,300	137,025	96,150	28,386	
Douglas precinct.....	114	20,840	12,141	3,324	333	2,098	599	1,736	50	569	3,001,825	473,900	231,550	149,067	
Glen Rock precinct.....	132	22,118	14,713	1,476	315	2,387	1,487	674	172	894	2,937,545	399,975	201,075	170,266	
Island precinct.....	26	4,865	2,239	1,194	-----	207	90	425	10	200	460,100	51,775	27,775	15,450	
Lafayette precinct.....	184	32,478	23,975	326	665	2,103	1,169	3,164	83	993	4,810,475	795,050	410,100	286,550	
London precinct.....	89	17,893	11,371	1,128	167	2,406	912	526	240	643	2,177,245	328,570	156,950	109,301	
Nemaha precinct.....	101	15,111	8,707	2,067	196	1,826	1,046	416	117	676	1,903,060	330,100	183,200	100,585	
Peru precinct.....	123	14,564	8,194	1,143	103	1,790	1,790	466	212	1,120	1,542,165	242,500	136,300	53,890	
St. Deroin precinct.....	13	1,652	745	7	7	1,530	598	49	15	19	105,500	15,125	7,375	3,225	
Washington precinct.....	222	35,967	23,609	819	801	4,630	1,309	4,096	66	1,137	4,889,200	975,775	495,450	284,995	
<b>Nuckolls County</b> .....	<b>1,587</b>	<b>347,004</b>	<b>240,994</b>	<b>2,597</b>	<b>1,791</b>	<b>22,352</b>	<b>9,617</b>	<b>57,001</b>	<b>1,534</b>	<b>11,115</b>	<b>27,674,397</b>	<b>4,798,987</b>	<b>2,360,420</b>	<b>1,570,413</b>	
Alban precinct.....	83	20,509	14,483	10	-----	504	235	4,594	-----	483	1,342,700	233,950	118,825	90,100	
Beaver precinct.....	124	19,978	14,066	229	31	1,703	394	2,698	488	459	1,733,615	429,677	203,350	100,660	
Blaine precinct.....	103	23,284	15,718	18	36	1,602	1,763	3,211	36	800	1,701,325	264,150	134,750	101,385	
Bostwick precinct.....	74	18,584	11,313	109	230	2,229	544	3,480	249	430	1,273,655	194,885	99,750	58,930	
Elk precinct.....	99	21,897	15,095	178	35	2,690	793	4,235	41	830	1,672,020	264,800	147,150	105,435	
Garfield precinct.....	78	19,979	12,924	613	224	2,344	300	2,910	91	673	1,701,190	301,300	138,400	89,265	
Hammond precinct.....	96	21,393	17,179	-----	-----	558	105	2,329	-----	969	1,854,250	200,490	94,220	82,955	
Hardy precinct.....	117	23,849	16,733	618	130	2,248	82	2,953	3	552	2,065,200	376,450	179,950	114,035	
Highland precinct.....	82	21,857	15,549	241	490	2,372	255	2,438	20	482	1,632,060	328,206	161,800	108,220	
Liberty precinct.....	83	21,427	14,353	202	94	1,557	398	5,172	149	572	1,636,705	305,700	131,300	119,960	
Nelson precinct.....	110	23,071	16,589	150	235	1,756	1,307	2,688	196	714	1,735,867	246,700	130,475	82,615	
Nora precinct.....	110	22,362	16,116	143	114	1,756	325	2,304	8	692	2,018,875	373,850	178,150	115,960	
St. Stephens precinct.....	94	22,579	14,619	20	19	1,878	724	4,900	142	886	1,628,770	284,875	134,650	84,990	
Sherman precinct.....	111	20,840	14,570	22	18	1,801	1,124	3,264	31	994	1,656,050	282,475	137,800	95,465	
Spring Creek precinct.....	104	23,291	16,955	12	8	1,210	-----	4,110	-----	996	2,222,130	367,100	187,750	108,758	
Victor precinct.....	119	22,514	14,729	22	189	1,310	1,365	4,265	80	585	1,929,985	338,975	182,500	111,020	
<b>Otoe County</b> .....	<b>2,280</b>	<b>377,406</b>	<b>267,684</b>	<b>2,356</b>	<b>8,065</b>	<b>40,443</b>	<b>17,649</b>	<b>21,643</b>	<b>2,400</b>	<b>17,166</b>	<b>49,635,968</b>	<b>9,478,187</b>	<b>4,944,040</b>	<b>2,876,849</b>	
Beimont precinct.....	122	22,256	16,391	135	225	4,149	129	302	91	834	3,760,770	708,650	401,200	263,055	
Berlin precinct.....	126	21,934	16,325	64	284	1,878	945	1,241	179	727	3,061,225	587,650	281,350	156,150	
Delaware precinct.....	103	20,093	14,560	131	781	2,033	450	1,058	100	980	2,872,100	591,600	264,050	173,850	
Four Mile precinct.....	177	16,783	10,684	742	80	1,182	2,269	522	321	986	2,775,530	677,030	426,000	153,021	
Henricks precinct.....	146	23,223	16,712	48	703	2,022	1,632	1,468	48	989	2,380,660	44			



AGRICULTURE—NEBRASKA

NUMBER OF FARMS, FARM ACREAGE, AND SPECIFIED FARM VALUES, BY COUNTIES AND MINOR CIVIL DIVISIONS: 1930—Continued

COUNTY AND MINOR CIVIL DIVISION	Number of farms April 1, 1930	ALL LAND IN FARMS, APRIL 1, 1930, CLASSIFIED ACCORDING TO USE IN 1929								SPECIFIED FARM VALUES, APRIL 1, 1930					
		All land in farms (acres)	Crop land				Pasture land			Wood-land not used for pasture (acres)	All other land in farms (acres)	Farm land and buildings (dollars)	All farm buildings (dollars)	Farmers' dwellings (dollars)	Farm implements and machinery (dollars)
			Crops harvested (acres)	Crop failure (acres)	Idle or fallow (acres)	Plow-able (acres)	Wood-land (acres)	All other (acres)							
									Crop land						
<b>Pawnee County</b> .....	<b>1,409</b>	<b>257,224</b>	<b>147,368</b>	<b>2,135</b>	<b>3,289</b>	<b>27,099</b>	<b>13,326</b>	<b>50,352</b>	<b>2,201</b>	<b>10,604</b>	<b>23,519,345</b>	<b>5,285,105</b>	<b>2,657,675</b>	<b>1,240,421</b>	
Clay precinct.....	115	21,082	13,279	157	112	2,004	1,591	3,730	272	837	2,026,030	383,350	193,600	90,375	
Clear Creek precinct.....	94	19,156	9,799	157	167	1,256	442	5,437	306	1,502	1,449,010	406,425	109,425	76,800	
Miles precinct.....	106	21,471	11,643	90	38	732	330	8,128	45	475	1,908,350	391,550	211,350	105,225	
Mission Creek precinct.....	169	21,311	14,341	422	2,013	621	3,098	5	611	1,869,975	294,200	136,900	81,426		
Pawnee Creek precinct.....	174	21,223	11,202	218	50	2,116	1,128	5,613	87	819	2,327,500	719,550	426,600	131,330	
Sherridan precinct.....	110	22,207	13,314	35	258	5,379	632	1,895	63	631	1,753,640	364,700	188,500	107,700	
Sheridan precinct.....	130	21,916	11,805	102	92	2,983	1,422	4,450	233	819	2,299,970	553,850	283,600	132,375	
South Fork precinct.....	152	22,546	13,640	75	279	894	258	5,857	387	1,156	2,376,755	481,300	243,650	143,380	
Steinauer precinct.....	78	20,629	10,297	451	651	3,000	1,167	3,302	252	739	1,479,475	413,780	208,400	93,981	
Table Rock precinct.....	139	21,603	12,712	364	489	2,951	961	2,945	256	925	2,111,930	438,000	224,400	96,210	
Turkey Creek precinct.....	107	23,200	14,228	341	149	2,162	111	4,919	95	1,195	2,314,800	545,000	220,450	112,330	
West Branch precinct.....	92	19,970	10,908	145	532	1,769	4,633	978	110	895	1,513,280	293,400	150,900	66,990	
<b>Perkins County</b> .....	<b>1,034</b>	<b>544,300</b>	<b>369,233</b>	<b>4,012</b>	<b>22,782</b>	<b>71,347</b>	<b>290</b>	<b>52,032</b>	<b>2,150</b>	<b>17,104</b>	<b>21,709,530</b>	<b>2,509,251</b>	<b>1,244,300</b>	<b>2,423,067</b>	
Eckery precinct.....	73	41,440	31,338	200	1,687	3,822	2,301	2,092	2,092	2,061,550	192,600	98,950	193,945		
Grace precinct.....	66	44,272	28,581	1,252	9,629	3,013	259	1,538	1,538	1,723,820	202,850	112,400	260,065		
Highland precinct.....	142	71,385	54,756	163	7,738	5,771	415	2,542	2,542	3,024,285	221,700	116,900	302,565		
Liberty precinct.....	115	46,683	33,602	205	879	5,029	53	5,230	119	1,486	2,162,210	337,401	151,900	264,635	
Lisbon precinct.....	44	43,190	23,426	337	2,170	3,806	12,829	622	622	1,338,730	106,200	90,460	241,275		
Madrid precinct.....	163	73,420	48,299	1,120	866	20,295	87	87	2,723	2,678,710	317,555	176,640	249,941		
Marvin precinct.....	74	37,485	26,349	30	880	4,661	4,826	30	719	1,479,875	159,250	80,900	140,336		
Sawyer precinct.....	81	38,291	26,817	8	1,328	2,856	40	2,626	40	1,578	1,661,130	137,240	67,550	161,870	
Valley precinct.....	77	43,788	24,165	160	785	6,937	9	8,277	1,840	1,615	1,300,555	230,060	86,550	178,080	
Woodson precinct.....	114	67,410	46,578	85	2,060	9,817	85	7,471	86	1,208	2,775,685	331,800	171,500	282,367	
Yankee precinct.....	85	40,436	25,252	452	742	5,240	33	7,721	15	981	1,503,980	182,595	90,500	147,368	
<b>Phelps County</b> .....	<b>1,196</b>	<b>326,235</b>	<b>241,823</b>	<b>2,227</b>	<b>1,815</b>	<b>40,881</b>	<b>2,515</b>	<b>28,897</b>	<b>389</b>	<b>7,988</b>	<b>23,943,055</b>	<b>3,758,273</b>	<b>2,038,525</b>	<b>1,378,128</b>	
Anderson township.....	77	23,240	16,028	145	237	1,643	442	4,285	33	407	1,528,075	194,400	121,950	85,180	
Center township.....	91	24,802	19,138	255	50	2,536	5	2,080	83	614	1,865,080	345,450	201,400	109,750	
Cottonwood township.....	49	15,479	9,753	78	78	2,276	476	1,872	1	223	919,980	105,050	65,050	47,455	
Divide township.....	90	24,715	18,688	591	111	4,459	41	260	15	550	1,872,840	271,400	148,550	109,204	
Garfield township.....	95	22,450	17,668	300	3,042	16	442	2	890	2,008,980	341,700	106,000	123,085		
Holdrege township.....	26	686	452	49	12	70	26	1	78	189,532	76,907	49,100	13,560		
Industry township.....	82	25,403	19,006	80	318	1,937	708	2,790	30	624	1,730,090	248,550	133,150	84,643	
Laird township.....	92	22,471	18,193	57	40	2,161	47	1,427	11	535	1,717,585	279,150	159,000	93,803	
Lake township.....	90	28,099	21,192	135	3,696	43	431	10	562	1,969,225	237,060	120,050	112,512		
Prairie township.....	79	21,132	16,417	248	128	3,409	25	404	46	445	1,580,700	248,300	129,900	99,812	
Rock Falls township.....	49	18,042	9,370	166	190	221	543	6,897	18	607	527,155	109,680	50,925	30,160	
Sheridan township.....	80	20,925	16,965	302	68	2,726	50	125	22	647	1,625,250	249,100	136,950	103,244	
Union township.....	90	20,201	13,605	27	106	129	5,802	42	490	1,390,060	215,300	110,500	64,675		
Westmark township.....	89	24,367	17,833	34	80	4,181	19	1,634	20	566	1,985,972	325,870	190,000	121,975	
Westside township.....	64	15,974	12,523	60	2,891	29	38	60	373	1,375,085	211,400	114,000	80,115		
Williamsburg township.....	80	20,079	14,972	125	4,444	61	168	20	289	1,657,531	301,950	151,900	98,125		
<b>Pierce County</b> .....	<b>1,602</b>	<b>342,687</b>	<b>243,785</b>	<b>3,116</b>	<b>2,008</b>	<b>49,500</b>	<b>1,133</b>	<b>36,441</b>	<b>1,316</b>	<b>11,408</b>	<b>31,250,753</b>	<b>6,080,891</b>	<b>2,918,150</b>	<b>1,634,873</b>	
Allen precinct.....	111	22,896	17,815	49	24	2,357	1,587	1,064	1,064	2,688,000	449,000	208,250	144,135		
Blaine precinct.....	51	14,142	7,819	40	622	1,530	3,579	18	476	606,110	146,450	71,030	44,700		
Cleveland precinct.....	97	22,694	15,707	214	163	4,413	93	1,000	60	1,044	1,918,020	377,030	170,100	114,665	
Clover Valley precinct.....	132	21,577	14,719	198	35	2,940	65	2,701	45	874	1,685,175	315,700	160,550	73,066	
Eastern precinct.....	66	23,713	18,283	181	2,807	1,131	79	1,132	79	1,132	2,918,058	541,655	240,250	165,845	
Foster precinct.....	89	20,230	14,520	133	203	980	8	3,889	29	408	1,609,745	292,550	139,450	64,190	
Logan precinct.....	101	22,387	17,693	13	1,790	2	2,362	25	514	2,345,070	358,800	143,900	143,870		
Mills precinct.....	60	17,210	9,708	1,757	231	1,865	15	2,942	108	584	705,790	133,985	51,800	39,340	
North Dry Creek precinct.....	125	22,800	17,996	110	2,846	149	546	82	771	2,190,175	450,700	208,650	90,680		
Pierce precinct.....	111	20,963	14,939	75	60	1,824	123	3,148	72	752	2,641,600	501,275	256,700	126,178	
Rum (Grove) precinct.....	106	22,111	17,484	12	1,317	48	2,547	66	637	2,209,810	381,626	151,500	126,178		
Slough precinct.....	116	22,403	16,981	329	100	3,614	99	1,678	155	537	2,292,400	626,250	280,000	121,047	
South Branch precinct.....	101	22,670	13,249	79	89	5,448	158	2,795	204	497	2,869,175	592,580	330,950	133,900	
South Dry Creek precinct.....	107	21,812	14,938	10	55	1,881	225	3,582	233	568	1,765,230	323,300	167,950	98,440	
Thompson precinct.....	119	23,182	18,775	9	77	1,464	41	2,036	65	715	2,683,525	459,400	204,800	133,578	
Willow Creek precinct.....	80	22,087	13,919	50	237	6,424	49	618	15	775	1,422,270	230,380	118,160	60,060	
<b>Platte County</b> .....	<b>2,174</b>	<b>415,166</b>	<b>287,304</b>	<b>5,749</b>	<b>7,147</b>	<b>87,071</b>	<b>5,734</b>	<b>28,507</b>	<b>1,011</b>	<b>14,583</b>	<b>55,401,541</b>	<b>10,264,210</b>	<b>5,172,120</b>	<b>2,874,373</b>	
Bismarck township.....	121	22,911	15,335	45	214	4,108	568	1,552	89	890	3,642,300	712,000	318,300	205,580	
Burrows township.....	115	23,026	18,295	41	196	3,342	96	484	48	627	2,988,420	469,800	256,650	122,910	
Butler township.....	84	18,186	10,610	191	181	3,068	737	2,905	148	746	1,684,311	301,300	143,445	91,444	
Columbus township.....	204	34,988	22,749	230	1,799	7,791	431	1,133	45	810	5,767,725	1,032,550	594,725	270,233	
Columbus City township.....	7	3,135	1,788	151	330	89	13	764	13	764	177,600	18,800	8,050	7,800	
Creston township.....	124	22,483	15,324	622	3,424	148	1,494	25	794	4,401,502	729,550	374,100	103,193		
Grand Prairie township.....	126	23,212	18,148	110	393	2,189	92	1,263	91	926	3,841,790	826,500	409,075	227,961	
Granville township.....	113	21,670	17,194	326	555	2,983	225	590	5	698	3,137,140	500,750	240,050	160,225	
Humphrey township.....	119	23,286	14,788	2,623	560	3,063	56	818	37	1,341					

# AGRICULTURE—NEBRASKA

391

NUMBER OF FARMS, FARM ACREAGE, AND SPECIFIED FARM VALUES, BY COUNTIES AND MINOR CIVIL DIVISIONS: 1930—Continued

COUNTY AND MINOR CIVIL DIVISION	Number of farms April 1, 1930	ALL LAND IN FARMS, APRIL 1, 1930, CLASSIFIED ACCORDING TO USE IN 1929								SPECIFIED FARM VALUES, APRIL 1, 1930				
		All land in farms (acres)	Crop land			Pasture land			Wood-land not used for pasture (acres)	All other land in farms (acres)	Farm land and buildings (dollars)	All farm buildings (dollars)	Farmers' dwellings (dollars)	Farm implements and machinery (dollars)
			Crops harvested (acres)	Crop failure (acres)	Idle or fallow (acres)	Plow-able (acres)	Wood-land (acres)	All other (acres)						
<b>Polk County</b> .....	<b>1,507</b>	<b>270,709</b>	<b>210,592</b>	<b>908</b>	<b>2,283</b>	<b>21,060</b>	<b>2,417</b>	<b>24,350</b>	<b>474</b>	<b>7,925</b>	<b>33,236,145</b>	<b>5,845,400</b>	<b>2,996,345</b>	<b>1,792,847</b>
Canada precinct.....	182	31,583	26,413	33	116	3,131	134	1,031	11	714	4,413,195	803,500	398,500	223,883
Clear Creek precinct.....	119	25,804	16,658	142	519	990	175	5,636	8	676	2,446,100	419,775	224,270	143,330
Hackberry precinct.....	206	35,318	25,965	18	35	4,343	564	9,279	4	1,110	4,808,912	790,400	394,950	251,445
Island precinct.....	39	8,985	5,625	75	10	257	118	2,381	18	201	948,970	157,000	78,825	51,868
Oseola precinct.....	201	29,418	24,076	40	95	3,088	108	6,699	61	1,251	4,085,810	759,075	417,550	230,075
Platte precinct.....	188	36,939	26,466	118	467	3,123	182	5,554	127	902	3,810,149	790,465	362,425	235,265
Pleasant Home precinct.....	223	39,638	33,358	289	289	2,465	325	1,774	23	1,402	4,954,648	806,695	392,750	256,001
Stromsburg precinct.....	227	35,948	30,398	1	245	2,362	322	1,400	94	524	4,909,985	834,920	490,050	233,265
Valley precinct.....	122	29,080	19,333	481	607	1,901	289	5,996	128	745	2,858,385	481,600	237,225	177,095
<b>Redwillow County</b> .....	<b>1,189</b>	<b>429,839</b>	<b>346,859</b>	<b>3,068</b>	<b>1,642</b>	<b>15,236</b>	<b>4,856</b>	<b>147,113</b>	<b>1,833</b>	<b>9,732</b>	<b>19,427,445</b>	<b>3,485,590</b>	<b>1,828,097</b>	<b>1,406,981</b>
Alliance precinct.....	64	21,811	13,095	40	25	683	20	6,890	152	906	912,980	140,600	85,710	63,255
Beaver precinct.....	74	22,707	13,610	177	140	2,330	260	5,418	53	813	1,178,610	262,060	132,160	84,795
Bondville precinct.....	62	25,129	15,217	57	23	720	80	9,745	55	35	908,235	143,600	77,775	62,578
Box Elder precinct.....	46	20,541	8,876	1,190	85	850	720	6,142	92	712,420	136,800	84,700	47,080	
Calaman precinct.....	34	18,010	11,073	60	60	720	80	9,745	15	634,060	99,800	56,250	58,910	
Danbury precinct.....	69	24,822	16,122	199	54	845	84	6,077	184	1,297	1,299,385	198,010	110,300	99,800
Driftwood precinct.....	39	20,038	11,242	68	72	1,391	266	6,655	69	275	998,500	112,250	63,402	94,395
East Valley precinct.....	78	22,835	13,711	52	158	451	328	7,705	69	439	1,131,065	207,500	109,550	60,875
Fritch precinct.....	56	21,201	13,336	20	20	397	323	7,030	20	55	945,820	175,800	99,150	53,790
Gerwer precinct.....	46	21,050	13,259	134	23	780	18	5,790	145	901	837,505	176,000	86,425	92,900
Grant precinct.....	29	17,142	7,020	10	599	31	-----	8,965	255	262	430,500	60,700	32,050	39,275
Indianola precinct.....	75	18,822	11,655	218	67	695	273	6,157	65	792	1,042,675	161,600	95,550	60,285
Lebanon precinct.....	75	25,161	15,022	185	-----	1,303	205	7,569	85	792	1,244,340	227,800	118,650	70,310
Missouri Ridge precinct.....	51	21,495	11,724	58	-----	875	90	8,509	-----	241	786,520	104,000	47,400	73,470
North Valley precinct.....	62	20,920	11,643	75	136	410	280	7,438	275	663	1,052,600	194,000	98,450	83,330
Perry precinct.....	66	22,827	13,825	120	15	532	545	7,413	15	362	1,126,110	219,400	120,860	72,115
Redwillow precinct.....	77	22,744	14,268	204	39	1,318	440	5,412	150	915	1,386,900	290,350	163,290	86,243
Tyrone precinct.....	48	18,568	10,065	9	53	115	-----	7,986	-----	336	600,290	111,500	64,875	53,795
Valley Grange precinct.....	63	20,136	8,945	126	69	303	929	9,180	338	240	978,520	202,800	108,170	65,960
Willow Grove precinct.....	75	22,850	13,247	125	30	1,284	215	7,635	27	287	1,285,430	260,900	129,480	75,130
<b>Richardson County</b> .....	<b>1,984</b>	<b>526,130</b>	<b>191,384</b>	<b>24,146</b>	<b>4,788</b>	<b>34,485</b>	<b>18,740</b>	<b>28,662</b>	<b>6,015</b>	<b>17,912</b>	<b>40,042,845</b>	<b>7,680,780</b>	<b>3,777,540</b>	<b>2,024,418</b>
Arago precinct.....	148	21,377	13,325	459	907	2,140	2,995	197	499	855	2,210,450	442,600	214,325	117,850
Barada precinct.....	260	34,635	19,736	975	918	3,233	3,198	1,630	1,673	2,872	3,635,060	643,935	329,675	195,167
East Muddy precinct.....	72	10,935	7,653	406	145	1,705	265	333	35	398	1,569,350	242,500	90,820	86,120
Falls City precinct.....	164	21,786	11,228	4,234	55	2,600	972	1,975	230	882	3,611,120	694,100	392,375	182,011
Franklin precinct.....	124	21,891	13,660	715	165	4,395	1,072	1,670	54	850	2,640,460	618,350	296,700	128,805
Grant precinct.....	132	22,301	12,322	1,357	135	3,453	333	2,838	435	1,428	2,709,900	562,790	304,900	124,856
Humboldt precinct.....	98	21,560	12,929	1,180	249	1,256	1,083	3,171	363	1,341	3,267,840	678,250	368,740	178,290
Jefferson precinct.....	138	16,718	9,392	3,161	65	590	798	689	470	1,153	2,004,615	426,750	241,875	83,060
Liberty precinct.....	126	21,800	12,971	1,907	25	2,508	636	2,031	363	1,459	2,067,780	530,500	222,650	108,000
Nemaha precinct.....	107	23,170	14,065	1,374	285	2,012	1,045	2,904	479	1,068	2,780,575	586,800	303,200	171,695
Ohio precinct.....	126	20,581	14,505	862	-----	1,403	491	2,842	78	668	2,639,210	587,700	254,500	132,925
Porter precinct.....	116	22,172	13,475	773	17	3,212	1,889	1,658	31	1,122	2,948,965	371,915	199,350	139,872
Rulo precinct.....	86	15,684	7,399	2,442	26	1,668	1,692	3,442	477	1,038	1,437,180	272,580	129,580	75,825
Salem precinct.....	110	20,091	11,684	2,044	5	2,278	1,337	2,820	321	812	2,452,400	390,350	194,500	144,705
Speiser precinct.....	82	19,845	10,697	610	1,163	1,116	873	4,472	379	515	1,937,055	398,450	177,350	115,180
West Muddy precinct.....	77	11,665	6,403	1,327	609	1,306	163	1,273	128	456	1,480,975	223,380	119,950	72,037
<b>Rock County</b> .....	<b>531</b>	<b>533,417</b>	<b>177,601</b>	<b>4,401</b>	<b>5,069</b>	<b>34,012</b>	<b>6,844</b>	<b>248,035</b>	<b>1,713</b>	<b>55,742</b>	<b>6,983,001</b>	<b>980,565</b>	<b>466,815</b>	<b>347,828</b>
Bassett precinct.....	54	24,729	13,951	511	384	1,282	14	7,844	93	646	681,645	111,250	57,400	24,115
Blaine precinct.....	41	70,335	17,827	120	90	40	22	41,836	5	10,399	773,743	124,600	52,125	45,425
Brinkerhoff precinct.....	26	26,769	9,115	140	1,300	574	3,091	11,699	561	379	318,031	61,140	18,150	19,610
Center precinct.....	31	29,637	17,840	250	-----	10,442	-----	9,284	20	1,105	576,105	49,280	33,450	23,450
Gracy precinct.....	27	40,512	7,579	155	865	3,405	2	23,451	20	5,035	181,310	21,450	12,100	12,010
Harrison precinct.....	41	26,585	13,898	918	310	451	422	9,284	415	887	434,902	66,485	36,050	20,960
Kinkaid precinct.....	38	42,188	12,226	480	864	1,311	-----	25,121	46	2,140	335,635	36,825	18,575	23,415
Kirkwood precinct.....	66	41,237	15,815	671	325	3,015	2,246	15,614	102	3,449	777,000	132,760	61,550	50,440
Lay precinct.....	21	26,832	8,859	-----	-----	-----	-----	14,962	50	2,991	422,500	49,050	21,100	21,300
Long Pine precinct.....	37	18,563	6,503	400	163	978	1,015	7,593	128	1,783	329,850	68,250	39,300	12,060
Newport precinct.....	36	31,150	18,665	-----	-----	8,797	18	1,540	90	2,050	670,760	78,100	37,150	22,200
Pewaukee precinct.....	47	75,441	17,949	253	490	1,660	10	52,925	178	1,976	582,860	70,425	33,215	31,145
Seiden precinct.....	22	36,460	3,916	123	63	115	4	17,128	-----	15,111	249,430	36,450	10,995	
Thurman precinct.....	44	42,960	13,468	380	215	1,942	-----	19,168	5	7,791	508,830	84,500	32,300	30,194
<b>Saline County</b> .....	<b>2,087</b>	<b>364,832</b>	<b>265,006</b>	<b>1,332</b>	<b>2,359</b>	<b>59,428</b>	<b>13,323</b>	<b>27,327</b>	<b>1,307</b>	<b>14,752</b>	<b>44,604,217</b>	<b>7,949,310</b>	<b>3,900,225</b>	<b>2,701,542</b>
Atlanta precinct.....	126	23,873	17,210	8	166	5,374	324	56	14	721	2,333,300	455,700	224,950	142,290
Big Blue precinct.....	140	23,537	17,173	5	246	2,665	729	1,345	117	1,057	2,991,775	581,100	270,030	181,635
Brush Creek precinct.....	127	22,668	17,497	20	78	1,696	743	1,870	104	718	2,731,000	609,285	231,800	154,100
Crete precinct.....	165	23,745	17,105	2	30	1,094	1,089	2,332	69	1,404	3,247,860	729,350	430,475	180,085
De Witt precinct														

AGRICULTURE—NEBRASKA

NUMBER OF FARMS, FARM ACREAGE, AND SPECIFIED FARM VALUES, BY COUNTIES AND MINOR CIVIL DIVISIONS: 1930—Continued

COUNTY AND MINOR CIVIL DIVISION	ALL LAND IN FARMS, APRIL 1, 1930, CLASSIFIED ACCORDING TO USE IN 1929										SPECIFIED FARM VALUES, APRIL 1, 1930				
	Number of farms April 1, 1930	All land in farms (acres)	Crop land				Pasture land			Wood-land not used for pasture (acres)	All other land in farms (acres)	Farm land and buildings (dollars)	All farm buildings (dollars)	Farmers' dwellings (dollars)	Farm implements and machinery (dollars)
			Crops harvested (acres)	Crop failure (acres)	Idle or fallow (acres)	Plow-able (acres)	Wood-land (acres)	All other (acres)							
<b>Sarpy County</b> .....	<b>1,092</b>	<b>198,740</b>	<b>100,919</b>	<b>2,702</b>	<b>2,304</b>	<b>11,939</b>	<b>10,871</b>	<b>3,195</b>	<b>938</b>	<b>5,982</b>	<b>22,010,313</b>	<b>4,767,158</b>	<b>2,360,925</b>	<b>1,180,469</b>	
Bellevue precinct.....	72	7,290	5,244	455	71	478	555	224	27	236	1,254,400	302,550	162,950	72,182	
Fairview precinct.....	97	12,860	9,694	68	228	797	1,250	77	39	607	2,327,139	488,600	228,600	141,203	
Forest City precinct.....	118	17,172	12,650	105	504	1,464	1,638	52	85	674	2,358,189	471,040	212,015	118,112	
Highmore precinct.....	127	4,654	3,163	185	55	644	104	58	24	421	1,473,200	508,200	343,900	54,890	
La Platte precinct.....	127	5,153	2,629	-----	9	594	1,335	87	6	293	1,163,050	334,850	198,900	45,350	
Highland precinct.....	75	12,691	8,383	325	127	401	2,039	201	517	698	1,437,740	364,200	167,700	90,017	
Mapia precinct.....	83	16,929	13,117	643	175	1,168	539	621	108	558	2,164,660	682,800	348,200	119,995	
Patillion precinct.....	112	14,544	11,436	84	257	2,059	98	201	33	676	2,931,795	947,525	118,350	79,901	
Plattford precinct.....	85	14,337	8,903	102	353	1,682	2,495	321	43	538	1,551,950	247,625	118,350	79,901	
Richland precinct.....	88	13,561	10,855	159	361	960	154	481	25	512	2,163,075	448,378	178,840	116,928	
Springfield precinct.....	119	17,987	14,243	51	144	1,438	464	869	31	747	3,123,555	658,990	277,950	185,045	
Hobo Island.....	6	1,262	602	491	-----	144	-----	3	-----	22	62,200	20,125	12,400	6,641	
<b>Saunders County</b> .....	<b>2,699</b>	<b>462,326</b>	<b>339,700</b>	<b>3,629</b>	<b>5,405</b>	<b>56,596</b>	<b>9,781</b>	<b>28,616</b>	<b>1,745</b>	<b>16,864</b>	<b>70,564,118</b>	<b>12,840,838</b>	<b>6,233,725</b>	<b>3,581,802</b>	
Ashland precinct.....	76	8,554	6,462	100	30	845	217	595	42	350	1,218,645	278,235	171,580	75,891	
Bohemia precinct.....	82	16,180	10,283	32	158	1,414	1,915	1,099	106	483	1,963,080	328,400	141,400	95,082	
Cedar precinct.....	185	31,343	24,227	66	-----	3,787	575	1,062	119	996	6,222,150	970,450	473,250	270,824	
Center precinct.....	125	22,705	18,565	94	60	1,896	140	1,152	17	749	4,336,875	838,751	410,100	244,353	
Chapman precinct.....	119	20,918	15,037	25	278	3,178	824	742	45	709	3,259,425	619,310	296,950	185,297	
Chester precinct.....	129	19,381	13,628	130	278	4,080	176	1,544	47	701	2,547,760	491,700	231,000	147,564	
Clear Creek precinct.....	125	22,326	15,379	713	436	3,721	116	1,214	47	592	2,781,090	532,700	230,050	167,510	
Douglas precinct.....	108	18,516	14,713	60	295	2,144	116	1,549	47	592	3,511,000	524,200	268,400	149,946	
Elk precinct.....	123	23,280	16,508	118	624	2,369	545	2,311	108	757	2,931,490	422,410	183,800	166,446	
Greene precinct.....	114	19,359	14,957	117	453	1,173	353	1,509	48	749	2,839,588	498,543	268,644	150,310	
Leshara precinct.....	78	13,523	9,761	225	129	1,952	137	1,455	214	620	2,038,600	391,270	202,100	110,355	
Marble precinct.....	143	25,451	18,834	683	628	2,594	72	2,001	33	604	3,935,115	810,925	380,850	181,440	
Marietta precinct.....	108	18,675	14,537	196	61	1,914	60	3,356	33	1,041	3,483,755	660,360	332,750	164,785	
Mariposa precinct.....	134	22,731	16,780	61	168	3,235	363	1,428	19	687	3,878,280	704,640	327,100	194,876	
Morse Bluff precinct.....	70	14,472	10,353	345	371	1,939	206	678	36	539	2,464,280	386,160	199,500	115,825	
Newman precinct.....	117	21,211	14,386	84	66	3,060	572	2,200	77	816	2,032,490	348,400	128,500	131,761	
Oak Creek precinct.....	131	22,676	14,634	87	272	3,629	775	1,887	805	1,087	2,275,259	332,259	198,800	87,120	
Pohocco precinct.....	195	18,669	14,169	52	170	1,935	379	302	33	1,029	3,291,655	537,550	292,850	169,235	
Richland precinct.....	151	22,801	17,205	10	181	2,495	98	1,818	75	919	3,268,190	848,025	468,636	187,644	
Rock Creek precinct.....	124	22,086	15,303	-----	22	3,459	1,034	1,084	41	1,053	2,599,545	470,850	238,250	127,765	
Stocking precinct.....	116	20,573	15,068	22	110	4,223	214	395	52	490	3,626,605	705,600	348,900	182,120	
Union precinct.....	90	16,072	12,354	423	66	931	466	1,311	27	494	2,365,491	448,240	179,800	125,205	
Wahoo precinct.....	146	20,424	16,515	61	13	1,638	428	1,037	53	679	3,693,760	701,870	357,515	170,600	
<b>Scotts Bluff County</b> .....	<b>1,799</b>	<b>378,693</b>	<b>193,428</b>	<b>2,134</b>	<b>6,134</b>	<b>34,486</b>	<b>6,329</b>	<b>113,548</b>	<b>803</b>	<b>21,831</b>	<b>23,496,180</b>	<b>4,512,470</b>	<b>2,585,015</b>	<b>2,584,896</b>	
Castle Rock precinct.....	130	39,487	22,647	23	177	4,562	4,290	6,955	10	1,423	1,876,860	367,950	209,600	218,068	
Dewey precinct.....	82	18,103	7,556	224	-----	2,153	-----	7,067	-----	1,103	622,225	129,520	76,170	53,350	
Fanning precinct.....	250	28,474	16,810	133	368	1,694	5	7,473	52	1,999	2,308,650	568,000	352,200	310,400	
Field precinct.....	48	17,763	4,901	149	192	2,492	99	9,433	-----	497	295,300	79,600	44,675	38,325	
Ford precinct.....	115	19,641	9,901	309	84	866	455	4,146	300	3,580	1,503,370	349,200	228,200	163,804	
Funston precinct.....	113	19,875	11,403	136	149	3,387	-----	4,041	-----	759	1,276,405	232,600	134,360	144,175	
Gering precinct.....	174	27,590	18,725	76	1,099	4,020	640	1,388	73	1,859	2,761,055	510,375	277,725	265,060	
Highland precinct.....	123	16,298	12,863	187	207	298	-----	1,765	-----	968	2,618,050	255,300	170,550	130,850	
Kiowa precinct.....	213	58,701	26,626	415	2,679	3,372	135	21,690	150	3,794	2,648,100	428,325	236,105	310,290	
Mitchell precinct.....	150	27,254	16,879	-----	58	2,688	-----	5,710	-----	1,914	2,08,540	35,500	18,900	29,871	
Rose precinct.....	15	24,420	5,739	-----	700	3,897	-----	13,618	-----	474	208,540	152,150	88,395	127,595	
Roubidoux precinct.....	73	32,391	9,186	99	105	3,276	380	18,443	-----	1,824	1,833,000	362,100	178,325	195,425	
Taber precinct.....	125	28,653	15,201	169	17	227	-----	11,115	-----	1,824	1,833,000	362,100	178,325	195,425	
Winters Creek precinct.....	182	20,769	15,591	214	289	1,644	325	837	218	1,565	3,043,410	488,750	257,550	217,825	
<b>Seward County</b> .....	<b>2,139</b>	<b>366,963</b>	<b>265,635</b>	<b>734</b>	<b>8,432</b>	<b>31,998</b>	<b>7,679</b>	<b>23,232</b>	<b>1,506</b>	<b>12,547</b>	<b>46,841,739</b>	<b>7,377,053</b>	<b>3,656,875</b>	<b>2,440,787</b>	
Township A.....	100	19,836	12,849	50	670	1,125	382	3,921	289	550	1,760,700	327,550	181,700	82,490	
Township B.....	120	23,321	18,335	-----	421	1,469	105	2,466	-----	525	3,216,525	415,250	238,950	162,985	
Township C.....	141	28,032	17,800	13	165	1,822	754	1,003	82	793	3,283,151	637,600	319,550	169,675	
Township D.....	146	22,927	18,641	-----	59	2,493	648	364	117	637	2,839,156	442,600	209,550	156,625	
Township E.....	129	22,927	18,641	188	417	2,772	63	349	44	360	2,945,330	367,475	174,700	141,595	
Township F.....	127	22,927	18,641	13	431	2,921	210	771	63	669	3,070,635	495,950	255,550	194,430	
Township G.....	146	26,762	15,746	62	1,145	755	490	1,531	71	962	3,328,100	630,300	346,800	161,690	
Township H.....	135	23,114	14,860	7	831	1,480	399	3,992	199	1,336	2,168,490	364,100	186,220	129,825	
Township I.....	129	22,025	15,361	2	381	1,087	322	3,338	119	875	2,604,350	621,200	283,500	153,176	
Township J.....	136	28,120	17,411	32	603	2,982	846	130	1	1,115	3,260,190	539,900	293,350	215,075	
Township K.....	117	22,621	18,347	2	632	2,163	48	610	13	806	3,254,600	472,350	265,550	140,222	
Township L.....	124	22,275	16,975	10	635	2,133	330	1,082	136	974	2,922,084	346,090	162,750	111,222	
Township M.....	175	22,645	16,421	8	217	1,605	719	3,162	186	427	2,847,580	505,925	250,175	101,855	
Township N.....	129	22,527	16,261	111	277	2,123	1,124	1,534	149	948	2,394,720	305,500	112,560	124,600	
Township O.....	158	22,338	16,640	25	1,034	2,756	600	522	22	739	3,269,905	608,730	306,100	159,893	
Township P.....	120	21,872	14,951	211	814	1,792	64								

# AGRICULTURE—NEBRASKA

## NUMBER OF FARMS, FARM ACREAGE, AND SPECIFIED FARM VALUES, BY COUNTIES AND MINOR CIVIL DIVISIONS: 1930—Continued

COUNTY AND MINOR CIVIL DIVISION	Number of farms April 1, 1930	ALL LAND IN FARMS, APRIL 1, 1930, CLASSIFIED ACCORDING TO USE IN 1929							SPECIFIED FARM VALUES, APRIL 1, 1930					
		All land in farms (acres)	Crop land			Pasture land			Wood-land not used for pasture (acres)	All other land in farms (acres)	Farm land and buildings (dollars)	All farm buildings (dollars)	Farmers' dwellings (dollars)	Farm implements and machinery (dollars)
			Crops harvested (acres)	Crop failure (acres)	Idle or fallow (acres)	Plow-able (acres)	Wood-land (acres)	All other (acres)						
<b>Sheridan County—Continued.</b>														
Kinkaid precinct.....	45	77,911	9,899	515	50	2,271	59,411	5,765	629,237	65,800	33,375	42,815		
Lakeside precinct.....	5	39,300	5,909				33,460		394,000	16,500	8,000	9,200		
Milan precinct.....	41	23,159	12,229		455	3,387	50	534	693,621	117,250	60,425	82,600		
Minnetonka precinct.....	33	48,998	8,427			280	49,009	682	482,275	97,375	46,985	34,660		
Mirage precinct.....	49	31,985	17,437		180	859	1,190	392	990,530	122,000	62,500	113,808		
Niobrara precinct.....	27	21,291	9,441	60	60	4,138	370	534	630,690	109,330	51,730	60,000		
Pine Creek precinct.....	48	190,010	23,258	232	437	966	162,937	2,180	1,794,172	161,940	55,380	89,865		
Reno precinct.....	20	50,040	10,147	57	10	6,258	125	113	551,746	48,400	23,190	33,950		
Running Water precinct.....	23	28,600	8,146			829	248	290	608,340	82,200	35,750	43,575		
Rushville precinct.....	177	120,491	47,688	390	400	14,261	795	1,187	3,140,670	598,975	296,920	287,975		
Shrap precinct.....	29	77,375	10,098	50	40	5,330	248	3,751	741,420	91,000	40,800	48,250		
Spring Lake precinct.....	24	63,162	8,065	205	58	1,500		2,000	558,540	27,500	15,300	25,650		
White Clay precinct.....	45	36,576	7,476	135	24	2,133	10,276	1,243	536,015	101,530	51,570	44,010		
Wolf Creek precinct.....	30	37,948	9,646	27	22	4,050	1,205	441	677,840	66,020	35,850	54,085		
Wounded Knee precinct.....	57	64,642	18,246	135	265	6,854	805	724	1,111,170	163,200	87,750	96,450		
<b>Sherman County.....</b>	<b>1,488</b>	<b>358,915</b>	<b>201,497</b>	<b>1,415</b>	<b>3,604</b>	<b>56,174</b>	<b>5,581</b>	<b>74,229</b>	<b>1,332</b>	<b>13,063</b>	<b>19,692,350</b>	<b>4,306,885</b>	<b>2,117,140</b>	<b>1,204,506</b>
Ashton township.....	113	22,309	13,876	45	283	2,487	25	4,844	35	804	1,086,690	285,500	214,650	114,900
Bristol township.....	155	33,119	20,320	20	495	5,482	206	5,770	90	736	2,182,135	523,580	275,900	122,855
Clay township.....	122	36,183	20,394	80	91	5,804	1,505	7,137	210	962	1,637,850	338,200	160,950	91,725
Elm township.....	74	21,952	12,322	130	645	2,248	89	5,909	79	520	1,023,810	190,845	94,475	68,720
Harrison township.....	114	23,754	13,410	40	266	2,557	583	5,649	245	1,004	1,344,545	336,225	167,000	68,390
Hazard township.....	93	21,637	13,975	106	120	5,878	123	648	27	560	1,402,490	306,000	149,600	94,135
Logan township.....	140	39,953	20,365	293	139	3,755	965	12,823	159	1,454	1,877,240	318,650	151,400	107,620
Loup City township.....	143	32,598	17,573	149	116	6,565	236	6,800	170	950	1,897,335	416,350	218,060	95,498
Oak Creek township.....	78	20,391	11,666			2,752	30	5,205	40	698	1,171,150	264,200	130,900	100,585
Rockville township.....	149	32,921	18,197	310	326	8,176	384	1,656	104	2,868	2,112,760	504,785	214,280	144,825
Scott township.....	97	22,133	12,899	118	341	6,660	716	872	24	503	1,065,100	229,330	106,850	69,090
Washington township.....	100	27,956	13,761	60	727	1,428	386	10,308	39	1,247	1,045,410	222,600	99,285	58,540
Webster township.....	88	22,849	12,829	64	55	2,382	333	6,408	10	768	1,245,635	263,660	133,850	69,985
<b>Sioux County.....</b>	<b>785</b>	<b>1,024,915</b>	<b>113,253</b>	<b>5,874</b>	<b>7,474</b>	<b>177,998</b>	<b>56,971</b>	<b>649,563</b>	<b>181</b>	<b>13,621</b>	<b>10,796,420</b>	<b>1,643,284</b>	<b>815,090</b>	<b>988,018</b>
Andrews precinct.....	48	47,490	5,232		54	8,009	8,092	26,285		658	482,335	73,780	35,650	31,495
Antelope precinct.....	12	57,387	3,623	10	3	10,702	3,270	42,432		241	374,080	42,150	21,425	32,725
Bowen precinct.....	66	117,745	10,007	103	899	26,263	3,597	76,852		854	1,151,175	198,900	84,660	50,645
Cottonwood precinct.....	34	26,989	5,428		140	1,860	10,638	6,944		124	338,700	61,950	32,875	40,485
Hat Creek precinct.....	31	30,705	6,244	340	100	9,539	7,800	26,485		697	456,460	60,430	31,690	48,255
Highland precinct.....	37	30,127	2,354	155	30	3,121	5,500	13,949	148	1,670	297,190	64,700	25,235	35,240
Lowell precinct.....	17	33,408	3,015		50	1,505		28,603		1,195	235,160	15,000	7,500	9,850
Montross precinct.....	26	50,478	3,619	1,861	100	10,860		32,728		1,280	453,269	67,800	48,250	62,060
Pan-Handle precinct.....	26	141,533	5,260		650	29,850		105,606		1,257	1,026,680	38,150	48,250	47,325
Roosevelt precinct.....	100	23,501	10,585	550	585	927		9,597		1,257	1,169,126	260,350	138,550	147,865
Running Water precinct.....	20	34,490	2,676	10	625	8,790		21,858	5	556	395,540	30,750	15,400	17,600
Sheep Creek precinct.....	32	109,739	3,912	83	166	16,473		88,080		1,025	864,840	62,820	19,125	32,475
Snake Creek precinct.....	26	58,634	7,045	465	2,465	8,700		39,738		1,011	597,790	87,700	49,880	49,880
Spotted Tail precinct.....	75	19,745	7,102	234	260	3,900	67	7,315	8	859	677,850	167,274	33,100	108,828
Sugar Loaf precinct.....	20	37,177	4,385		609	10,818	409	20,874		82	329,520	50,900	30,180	34,675
Townsend precinct.....	100	25,905	8,201	562	638	909	30	14,950		615	580,790	133,200	67,600	81,075
Warbonnet precinct.....	17	33,619	3,849	10	25	5,788	1,820	20,427		1,850	352,875	59,300	35,850	25,675
Whistle Creek precinct.....	57	87,761	12,916	493	63	19,878		53,138		1,123	838,760	128,300	65,760	80,025
White River precinct.....	42	38,582	4,894	968	12	1,661	17,728	13,182		137	443,320	57,200	32,025	44,780
<b>Stanton County.....</b>	<b>1,225</b>	<b>264,033</b>	<b>186,106</b>	<b>426</b>	<b>470</b>	<b>48,691</b>	<b>3,888</b>	<b>16,170</b>	<b>887</b>	<b>8,995</b>	<b>34,459,627</b>	<b>6,308,615</b>	<b>3,064,235</b>	<b>2,182,870</b>
Butterfly precinct.....	95	18,319	13,398		63	4,259	33	55	29	482	2,083,790	379,800	178,400	148,800
Dewey precinct.....	108	22,938	17,725		23	2,967	27	1,350	62	764	2,544,320	551,700	257,650	140,430
Dimick precinct.....	101	21,847	16,054	5	30	2,04	40	4,060	45	719	3,436,660	682,600	311,400	188,575
Elkhorn precinct.....	89	20,193	13,162	117	88	3,673	594	1,762	133	664	2,452,375	446,025	201,200	129,472
Haymow precinct.....	108	22,847	16,504	31	15	5,014	47	462	102	672	3,231,125	528,000	267,000	182,596
Kingsburg precinct.....	63	15,021	10,426	46	198	2,965	285	318	30	783	1,419,450	301,500	146,550	99,215
Maple Creek precinct.....	117	23,516	17,261			8,223		20	70	542	3,632,635	822,750	264,590	286,200
Pilgrimage precinct.....	148	30,661	23,634	108	3	4,545	877	656	50	1,088	4,916,900	806,015	360,900	363,885
Ramshorn precinct.....	116	23,084	16,964	9		5,852	28	5	24	692	3,723,600	695,000	370,075	326,800
Spring Branch precinct.....	94	22,169	14,283	25	70	6,432	128	359	175	697	2,175,002	498,535	237,850	125,877
Stanton precinct.....	102	23,721	13,785	70		2,785	1,296	4,016	88	1,131	2,983,405	568,450	299,280	141,020
Union Creek precinct.....	84	19,717	12,910	15	10	4,752	333	907	129	761	1,911,375	358,240	149,300	99,500
<b>Thayer County.....</b>	<b>1,718</b>	<b>353,193</b>	<b>233,572</b>	<b>12,747</b>	<b>3,514</b>	<b>39,635</b>	<b>9,160</b>	<b>41,958</b>	<b>1,366</b>	<b>11,850</b>	<b>30,648,355</b>	<b>5,678,076</b>	<b>2,879,405</b>	<b>1,778,844</b>
Alexandria precinct.....	111	22,594	13,808	198	193	1,218	1,243	4,275	16	1,553	1,727,400	402,600	219,900	98,870
Belvidere precinct.....	114	19,521	14,342	424	10	1,139	708	2,220	62	621	1,826,050	298,750	148,675	108,510
Bruning precinct.....	102	19,071	15,027	230	226	585	39	2,322	75	567	2,028,725	385,800	201,100	115,180
Byron precinct.....	119	27,298	15,161	5,088	176	5,182	820	388	5	478	2,567,550	488,700	263,200	188,225
Carlton precinct.....	159	28,358	22,270	1,013	96	2,097	734	1,328	149	731	2,741,950	516,950	282,500	183,195
Chester precinct.....	77	14,932	8,439	2,173	190	2,516	84	1,060		470	1,278,820	240,105	110,400	78,580
Davenport precinct.....	77	16,228	12,589	60	333	2,492		254	78	422	1,491,875	197,900	106,900	68,645
Friedensau precinct.....	61	15,615	10,105	95	269	3,862	120	798	10	356	1,468,000	264,000	121,075	87,960
Gilead precinct.....														

AGRICULTURE—NEBRASKA

NUMBER OF FARMS, FARM ACREAGE, AND SPECIFIED FARM VALUES, BY COUNTIES AND MINOR CIVIL DIVISIONS: 1930—Continued

COUNTY AND MINOR CIVIL DIVISION	Number of farms April 1, 1930	ALL LAND IN FARMS, APRIL 1, 1930, CLASSIFIED ACCORDING TO USE IN 1929								SPECIFIED FARM VALUES, APRIL 1, 1930				
		All land in farms (acres)	Crop land			Pasture land			Wood-land not used for pasture (acres)	All other land in farms (acres)	Farm land and buildings (dollars)	All farm buildings (dollars)	Farmers' dwellings (dollars)	Farm implements and machinery (dollars)
			Crops harvested (acres)	Crop failure (acres)	Idle or fallow (acres)	Plow-able (acres)	Wood-land (acres)	All other (acres)						
<b>Thomas County</b>	<b>174</b>	<b>290,409</b>	<b>56,276</b>	<b>657</b>	<b>2,147</b>	<b>7,250</b>	<b>243</b>	<b>186,455</b>	<b>175</b>	<b>6,206</b>	<b>1,644,304</b>	<b>361,200</b>	<b>178,125</b>	<b>130,410</b>
Banner precinct	19	27,519	4,339	70	170	590	35	22,175	150	134,490	14,350	7,059	9,700	
Natick precinct	29	42,983	13,344	15	568	710	15	27,451	880	329,060	55,100	27,775	27,500	
Norway precinct	27	33,517	6,489	75	540	762	-----	25,431	220	201,620	30,600	18,100	15,500	
Seneca precinct	32	33,075	9,025	-----	649	1,535	-----	21,519	347	272,720	65,450	38,960	20,100	
Theford precinct	67	123,315	23,079	497	1,220	3,663	193	89,879	175	706,414	195,700	87,250	67,980	
<b>Thurston County</b>	<b>1,234</b>	<b>220,502</b>	<b>170,475</b>	<b>1,768</b>	<b>1,331</b>	<b>17,833</b>	<b>7,079</b>	<b>12,611</b>	<b>690</b>	<b>8,775</b>	<b>22,877,148</b>	<b>3,715,943</b>	<b>1,909,990</b>	<b>1,180,633</b>
Anderson precinct	111	18,398	12,788	64	-----	412	1,262	2,610	44	1,218	1,314,500	229,200	131,960	65,340
Blackbird precinct	83	11,666	7,698	80	15	337	2,397	433	75	671	689,328	113,900	60,560	29,760
Bryan precinct	55	12,454	10,069	178	60	730	-----	1,036	-----	351	1,517,360	221,400	99,860	61,980
Dawes precinct	165	29,306	24,692	-----	-----	2,460	115	976	5	1,057	3,590,350	657,800	343,060	169,655
Flournoy precinct	122	22,426	17,626	78	2,648	1	1,212	5	856	2,502,078	427,925	217,276	143,800	
Merry precinct	93	18,366	13,914	-----	974	507	21	2,243	5	792	1,663,600	301,500	166,860	87,600
Omaha precinct	145	26,083	20,893	49	23	2,560	179	41	50	892	2,241,265	301,450	168,585	117,980
Pender precinct	92	18,168	13,303	1,196	6	1,825	4	1,134	66	574	2,744,672	478,743	238,675	119,317
Perry precinct	97	20,365	16,610	79	145	2,738	-----	368	7	418	2,302,625	344,560	162,825	121,000
Thayer precinct	74	15,387	11,910	-----	-----	1,281	180	1,417	-----	599	2,040,070	290,550	145,560	117,408
Winnabago precinct	197	28,944	20,922	122	30	2,309	2,920	771	433	1,437	2,150,700	288,625	157,630	110,806
<b>Valley County</b>	<b>1,900</b>	<b>348,312</b>	<b>193,604</b>	<b>993</b>	<b>2,429</b>	<b>38,938</b>	<b>2,754</b>	<b>64,049</b>	<b>1,569</b>	<b>14,476</b>	<b>21,250,785</b>	<b>4,261,150</b>	<b>2,202,775</b>	<b>1,333,566</b>
Arcadia township	103	22,316	12,983	15	60	1,009	370	7,153	234	492	1,373,460	345,600	165,250	94,800
Davis Creek township	71	21,462	12,714	15	60	1,184	35	6,240	7	1,209	1,310,300	247,000	129,700	88,010
Elyria township	102	29,481	14,282	88	158	1,125	473	10,837	77	2,441	1,756,335	286,200	153,600	91,850
Enterprise township	79	22,195	14,019	-----	144	1,742	142	5,614	146	388	1,793,890	297,400	174,650	94,250
Eureka township	94	22,044	9,542	2	118	1,581	547	7,093	82	3,079	922,860	181,275	96,850	65,140
Geranium township	79	22,692	12,746	15	41	2,076	102	6,379	51	382	1,395,540	259,850	121,675	88,605
Independent township	98	22,271	13,897	-----	70	2,439	282	4,639	-----	944	1,310,650	262,500	127,050	104,235
Liberty township	69	22,485	11,624	20	62	3,303	43	7,358	-----	687	1,043,265	177,650	78,200	54,885
Michigan township	89	22,268	13,269	-----	99	8,381	100	636	-----	803	1,419,710	336,600	182,000	99,910
Noble township	87	23,456	16,550	43	493	1,784	55	13,718	5	618	1,414,560	385,175	196,950	118,800
North Loup township	130	27,161	14,690	25	293	1,112	229	9,360	816	875	1,967,600	356,900	184,850	86,905
Ord township	107	20,193	12,422	20	64	6,790	55	184	7	651	1,737,700	433,600	259,350	106,895
Springdale township	69	15,445	8,051	30	134	839	231	6,043	55	362	995,610	208,350	107,200	63,900
Vinton township	76	20,972	13,692	20	333	2,731	81	3,539	55	621	1,534,010	263,500	123,400	87,700
Yale township	71	22,819	13,923	-----	320	2,242	20	5,256	34	1,024	1,276,325	216,850	102,050	87,700
<b>Washington County</b>	<b>1,612</b>	<b>296,679</b>	<b>178,756</b>	<b>1,451</b>	<b>992</b>	<b>16,353</b>	<b>11,616</b>	<b>12,548</b>	<b>1,189</b>	<b>10,374</b>	<b>37,913,745</b>	<b>7,371,673</b>	<b>3,634,980</b>	<b>2,203,757</b>
Arlington township	149	24,043	17,700	40	5	2,233	2,189	465	121	1,300	4,343,272	968,167	447,900	260,026
Blair township	208	23,069	17,643	97	377	2,842	434	1,004	88	1,104	3,617,820	848,125	424,125	204,876
Blair City township	18	710	627	3	-----	42	-----	2	-----	36	210,600	87,450	38,100	11,825
Cuming City township	111	19,786	15,626	312	67	1,339	814	598	91	949	2,606,560	431,985	196,100	160,870
De Soto township	54	7,553	5,092	90	-----	329	1,335	88	197	422	767,225	155,410	87,650	64,206
Fontanelle township	133	20,827	17,454	-----	69	1,315	1,500	2,468	118	903	4,411,365	604,600	337,200	212,272
Fort Calhoun township	232	30,279	10,502	894	265	3,296	4,225	438	349	1,310	4,472,100	958,600	698,400	220,080
Grant township	152	23,246	18,323	-----	131	1,071	131	2,272	28	1,421	3,692,853	610,670	283,800	160,804
Herman township	124	15,576	14,197	-----	136	1,841	552	901	65	804	2,620,505	459,620	205,820	100,236
Lincoln township	151	22,897	18,815	-----	-----	1,710	76	1,526	42	723	4,102,090	799,295	365,950	313,677
Richland township	184	23,769	20,004	-----	51	1,270	143	1,571	7	723	3,879,280	673,600	447,900	228,975
Sheridan township	96	18,704	13,773	15	32	2,545	447	1,125	93	674	3,285,195	414,251	209,435	180,166
<b>Wayne County</b>	<b>1,492</b>	<b>294,190</b>	<b>222,637</b>	<b>1,162</b>	<b>602</b>	<b>33,279</b>	<b>863</b>	<b>15,210</b>	<b>722</b>	<b>8,645</b>	<b>39,171,978</b>	<b>7,556,135</b>	<b>3,574,550</b>	<b>2,117,207</b>
Brenna precinct	123	23,615	19,638	67	5	3,022	10	168	169	536	3,022,600	440,850	220,850	178,685
Chapin precinct	138	23,074	18,338	-----	25	3,747	5	192	30	737	3,129,000	723,300	320,600	171,140
Deer Creek precinct	136	22,989	17,662	137	41	4,077	-----	93	11	729	2,692,700	566,980	268,700	146,750
Garfield precinct	124	22,790	18,733	47	140	4,341	277	2,112	135	985	2,865,225	570,920	270,850	142,055
Hancock precinct	119	22,877	17,425	50	-----	4,218	183	2,04	103	694	3,241,715	719,800	325,700	177,600
Hoskins precinct	105	21,172	14,874	82	80	2,241	211	2,027	132	825	2,476,025	594,800	297,250	149,015
Hunter precinct	125	23,013	17,536	277	198	1,690	26	2,529	34	723	3,730,958	654,900	320,800	176,840
Leslie precinct	75	15,596	12,480	33	-----	1,277	20	1,296	1	469	2,060,075	353,315	150,800	114,877
Logan precinct	75	16,024	12,603	33	90	2,560	4	51	7	556	2,720,850	520,800	250,900	118,835
Plum Creek precinct	114	23,687	18,474	28	5	1,770	18	2,452	7	943	3,474,890	581,350	257,650	171,245
Sherman precinct	119	22,916	18,372	36	-----	3,476	38	140	73	731	3,063,450	579,950	180,720	108,720
Strahan precinct	111	22,500	17,571	170	25	2,510	35	1,311	18	850	3,372,330	743,320	305,700	199,225
Wilbur precinct	116	22,847	18,566	132	30	1,202	36	2,034	2	855	3,203,530	533,500	251,250	192,890
All other minor civil divisions (2) <sup>1</sup>	11	90	55	-----	4	18	-----	-----	-----	12	118,600	39,050	25,100	3,790
<b>Webster County</b>	<b>1,535</b>	<b>254,764</b>	<b>223,377</b>	<b>1,387</b>	<b>2,106</b>	<b>18,914</b>	<b>8,646</b>	<b>77,787</b>	<b>1,861</b>	<b>11,009</b>	<b>20,904,818</b>	<b>3,974,110</b>	<b>2,080,565</b>	<b>1,349,918</b>
Batin precinct	90	22,473	15,393	64	201	1,256	409	4,644	-----	506	1,164,500	231,250	121,550	82,175
Beaver Creek precinct	98	22,551	15,833	55	334	1,718	206	3,318	123	964	1,334,575	244,100	131,550	92,615
Catherton precinct	77	21,769	14,462	35	81	1,855	84	4,713	25	514	1,170,920	213,250	102,050	61,965
Cowles precinct	39	9,879	6,264	18	76	788	660	1,738	88	297	1,546,920	110,090	55,700	33,678
Elm Creek precinct	92	22,284	15,330	422	25	1,203	868	3,354	160	622	1,313,335	262,300	118,325	62,075
Garfield precinct	82	17,970	16,399	183	62	1,121	166	4,993	50	497	980,230	205,300	123,150	109,835
Glenwood precinct	113	23,844	17,363	149	121	886								

AGRICULTURE—NEBRASKA

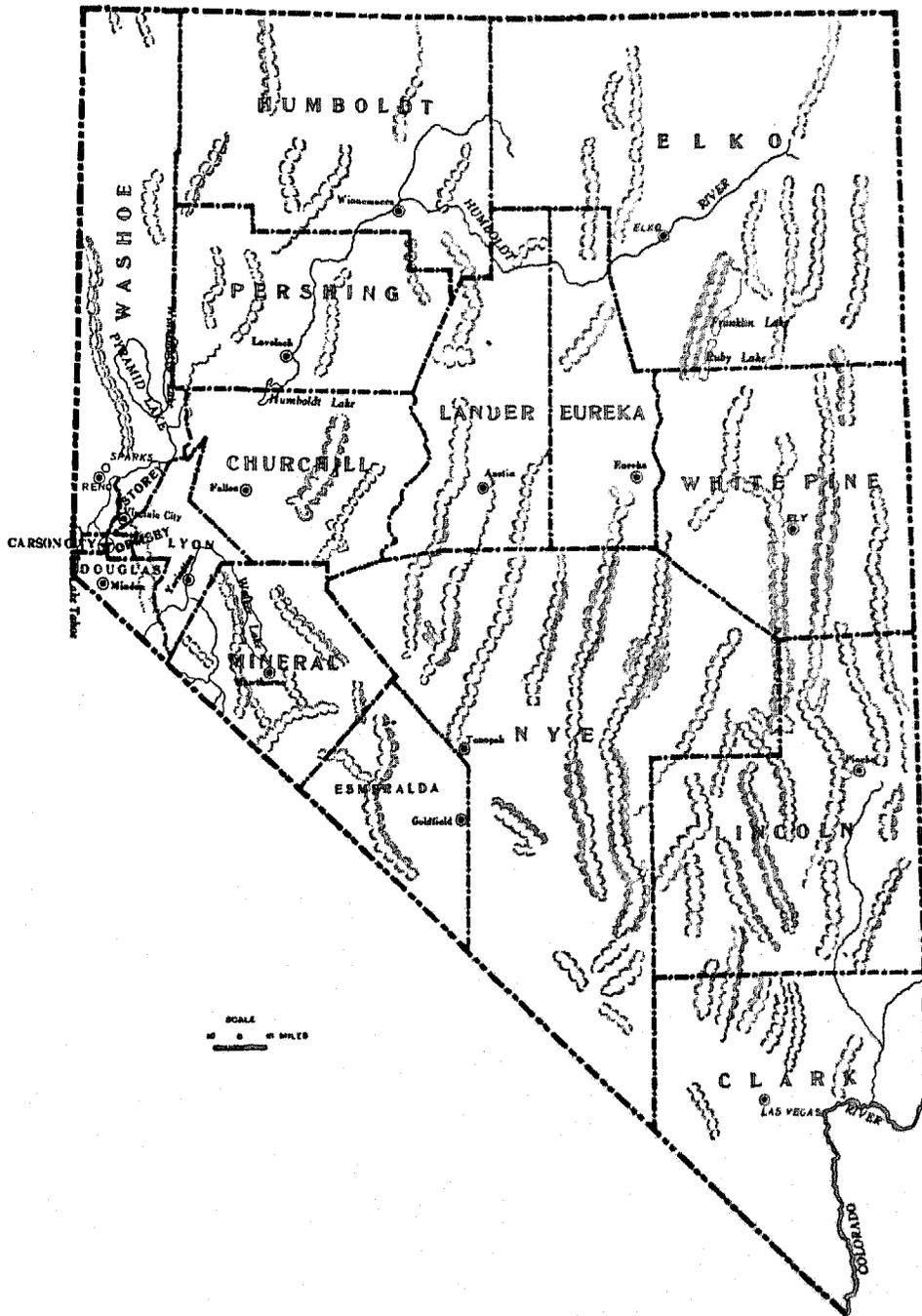
395

NUMBER OF FARMS, FARM ACREAGE, AND SPECIFIED FARM VALUES, BY COUNTIES AND MINOR CIVIL DIVISIONS: 1930—Continued

COUNTY AND MINOR CIVIL DIVISION	Number of farms April 1, 1930	ALL LAND IN FARMS, APRIL 1, 1930, CLASSIFIED ACCORDING TO USE IN 1929							SPECIFIED FARM VALUES, APRIL 1, 1930					
		All land in farms (acres)	Crop land			Pasture land			Wood-land not used for pas-ture (acres)	All other land in farms (acres)	Farm land and buildings (dollars)	All farm buildings (dollars)	Farmers' dwellings (dollars)	Farm imple-ments and ma-chinery (dollars)
			Crops har-vested (acres)	Crop failure (acres)	Idle or fallow (acres)	Flow-able (acres)	Wood-land (acres)	All other (acres)						
<b>Webster County—Continued.</b>														
Oak Creek precinct.....	112	22,244	14,783	54	283	1,294	1,020	4,221	42	547	1,478,450	207,925	113,050	106,485
Pleasant Hill precinct.....	45	11,017	6,574	15	83	680	618	2,769	82	256	615,225	139,150	64,550	32,325
Potsdam precinct.....	111	22,137	16,568	40	100	1,117	107	3,488	5	703	1,600,255	364,775	178,400	111,889
Red Cloud precinct.....	130	32,843	20,768	-----	124	765	219	10,211	25	731	1,990,340	351,260	183,750	62,345
Stillwater precinct.....	106	25,013	15,922	258	271	2,200	74	3,591	118	579	1,558,775	286,220	152,000	109,201
Walnut Creek precinct.....	79	21,162	10,984	202	100	272	836	7,540	226	992	1,140,670	197,950	108,690	77,525
<b>Wheeler County.....</b>	<b>371</b>	<b>288,545</b>	<b>91,549</b>	<b>2,624</b>	<b>3,912</b>	<b>10,978</b>	<b>964</b>	<b>141,895</b>	<b>800</b>	<b>18,823</b>	<b>4,071,808</b>	<b>541,415</b>	<b>401,035</b>	<b>274,502</b>
Bartlett precinct.....	48	22,158	7,599	548	452	340	120	9,220	211	3,668	272,745	82,980	49,200	19,840
Buffalo precinct.....	19	33,770	6,095	305	230	100	-----	26,460	-----	580	263,000	43,500	17,150	12,750
Caldwell precinct.....	40	33,909	12,514	310	255	47	30	20,044	10	699	526,909	74,490	37,600	30,850
Clear Creek precinct.....	43	20,608	10,017	173	70	328	127	9,057	74	762	426,043	94,960	43,425	27,250
Clearwater precinct.....	28	30,104	9,835	100	514	7,500	415	10,807	40	892	536,630	105,390	48,400	36,525
Erierson precinct.....	29	18,154	3,931	237	374	215	5	12,477	27	888	199,465	55,690	36,500	8,882
Francois precinct.....	9	9,214	2,946	120	395	648	-----	4,939	15	151	136,829	15,590	8,950	5,615
Fremont precinct.....	20	21,905	7,912	124	377	320	55	12,936	35	146	307,659	52,090	19,455	23,900
Griffa Ridge precinct.....	18	13,690	3,987	511	345	50	10	6,615	113	2,659	113,700	27,190	14,225	10,550
Kouka precinct.....	42	17,610	8,638	75	156	280	111	6,946	110	1,294	339,720	96,700	44,600	22,975
Mud Creek precinct.....	55	21,424	11,021	60	649	650	71	7,690	81	1,802	540,510	124,375	61,650	48,785
Valley precinct.....	20	23,999	7,054	61	95	500	29	15,304	84	881	447,700	59,000	19,900	16,180
<b>York County.....</b>	<b>1,989</b>	<b>381,073</b>	<b>278,017</b>	<b>1,164</b>	<b>1,059</b>	<b>45,542</b>	<b>6,048</b>	<b>17,998</b>	<b>694</b>	<b>10,611</b>	<b>42,409,615</b>	<b>7,396,955</b>	<b>3,557,810</b>	<b>2,418,575</b>
Arberville township.....	117	22,138	17,036	-----	291	2,578	435	1,095	3	702	2,513,130	395,700	196,050	97,772
Baker township.....	118	22,180	16,910	162	12	3,480	281	725	4	606	2,662,875	433,830	215,600	146,384
Beaver township.....	133	23,554	17,095	6	133	1,599	628	3,241	195	667	2,952,675	529,100	217,600	158,605
Bradshaw township.....	111	22,431	17,553	16	15	3,180	258	818	72	520	2,562,760	506,295	266,300	138,145
Brown township.....	118	22,333	17,650	661	52	1,954	595	868	8	635	2,663,490	460,575	233,700	143,390
Hays township.....	121	22,605	17,662	55	34	1,575	200	2,493	32	554	2,261,325	369,850	162,650	133,365
Henderson township.....	122	23,280	18,300	42	-----	2,425	924	926	16	647	2,769,435	437,550	227,360	133,540
Leroy township.....	158	22,620	16,797	11	83	4,496	119	307	27	780	2,928,615	595,450	310,350	178,453
Lockridge township.....	128	21,913	17,140	6	118	2,808	225	967	19	630	2,686,705	490,800	253,350	145,787
McFadden township.....	115	22,789	16,479	-----	31	3,470	635	1,351	3	820	2,261,590	407,975	203,250	135,080
Morton township.....	111	22,690	18,365	5	82	2,444	53	975	25	741	2,899,835	389,100	173,250	145,926
New York township.....	115	21,573	16,805	25	38	3,380	229	385	25	686	2,730,300	477,700	248,550	162,780
Stewart township.....	140	22,656	17,409	40	32	3,364	769	378	22	642	3,132,810	502,620	263,000	160,130
Thayer township.....	122	22,867	17,894	106	62	2,974	263	868	9	691	2,769,280	446,525	219,000	179,155
Waco township.....	131	22,644	18,006	-----	24	2,901	14	1,091	17	691	2,870,230	372,285	184,610	177,880
West Blue township.....	139	22,800	16,916	30	62	3,014	510	1,452	217	699	2,753,900	438,600	171,900	149,043

# NEVADA

COUNTIES, PRINCIPAL CITIES, RIVERS, AND MOUNTAINS



AGRICULTURE—NEVADA

NUMBER OF FARMS, FARM ACREAGE, AND SPECIFIED FARM VALUES, BY COUNTIES AND MINOR CIVIL DIVISIONS: 1930

COUNTY AND MINOR CIVIL DIVISION	Number of farms April 1, 1930	ALL LAND IN FARMS, APRIL 1, 1930, CLASSIFIED ACCORDING TO USE IN 1929								SPECIFIED FARM VALUES, APRIL 1, 1930				
		All land in farms (acres)	Crop land			Pasture land			Wood-land not used for pasture (acres)	All other land in farms (acres)	Farm land and buildings (dollars)	All farm buildings (dollars)	Farmers' dwellings (dollars)	Farm implements and machinery (dollars)
			Crops harvested (acres)	Crop failure (acres)	Idle or fallow (acres)	Flowable (acres)	Wood-land (acres)	All other (acres)						
<b>THE STATE</b>	<b>3,442</b>	<b>4,080,906</b>	<b>997,504</b>	<b>52,156</b>	<b>44,647</b>	<b>78,111</b>	<b>56,252</b>	<b>3,176,252</b>	<b>10,121</b>	<b>285,863</b>	<b>64,111,000</b>	<b>10,445,523</b>	<b>5,588,740</b>	<b>4,218,555</b>
<b>Churchill County</b>	<b>614</b>	<b>88,621</b>	<b>37,582</b>	<b>971</b>	<b>3,438</b>	<b>2,217</b>	<b>1,594</b>	<b>17,836</b>	<b>114</b>	<b>24,869</b>	<b>7,100,642</b>	<b>1,208,713</b>	<b>713,155</b>	<b>539,853</b>
Dixie precinct	15	3,786	134	66	128	96	77	1,375	2,083	43,180	15,270	10,125	3,410	
Harmon precinct	53	5,196	3,025	27	290	96	305	1,483	1,483	513,258	106,552	65,250	35,248	
Hazen precinct	33	3,569	1,858	62	86	62	225	1,179	371,900	63,885	35,075	25,525		
New River precinct 1	87	10,325	4,345	98	274	355	323	1,529	896,200	200,970	117,880	67,153		
New River precinct 2	49	8,047	2,692	3	68	18	736	1,482	615,255	116,857	64,700	39,290		
New River precinct 3	19	1,400	663	11	88	127	75	436	140,650	32,600	25,050	9,900		
New River precinct 4	57	6,058	3,191	89	171	333	13	110	719,450	146,430	77,870	41,940		
St. Clair precinct	134	24,687	13,012	88	599	701	292	5,537	2,322,955	307,985	185,300	107,786		
Stillwater precinct	86	17,704	5,368	191	1,170	48	80	4,061	874,890	98,924	54,575	96,753		
West Side precinct	75	5,409	2,999	296	392	179	73	207	585,904	103,240	67,500	50,500		
White Rock precinct	6	1,840	293	40	130	170	205	1,000	377,000	14,000	9,850	2,250		
<b>Clark County</b>	<b>294</b>	<b>40,641</b>	<b>5,075</b>	<b>349</b>	<b>2,385</b>	<b>2,465</b>	<b>380</b>	<b>16,800</b>	<b>183</b>	<b>12,454</b>	<b>2,441,720</b>	<b>346,580</b>	<b>250,940</b>	<b>168,059</b>
Twp. 4, Goodsprings	7	1,130	69	30	414	222	105	299	50,470	4,900	3,850	4,250		
Twp. 5, Las Vegas	62	9,799	933	156	805	234	75	115	772,810	116,675	80,075	48,400		
Twp. 6, Moapa	35	6,246	384	478	1,087	205	1,094	2,998	366,065	24,070	8,220	19,420		
Twp. 7, Logan	23	1,579	727	39	155	191	64	403	267,295	33,590	23,015	26,710		
Twp. 8, Overton	43	3,081	873	37	384	286	18	1,287	415,905	56,700	45,390	30,660		
Twp. 9, St. Thomas	34	15,131	671	27	228	245	57	810	280,750	42,035	34,150	13,634		
Twp. 10, Bunkerville	34	1,141	612	14	65	123	5	253	90,330	37,550	29,600	11,780		
Twp. 11, Mesquite	47	1,503	763	46	196	69	20	188	148,495	20,060	25,310	13,065		
All other minor civil divs. (31)	5	1,040	112	410	8	8	510	63,600	2,000	1,530	7,200			
<b>Douglas County</b>	<b>185</b>	<b>146,338</b>	<b>18,160</b>	<b>786</b>	<b>557</b>	<b>2,334</b>	<b>40,125</b>	<b>70,555</b>	<b>7,179</b>	<b>6,702</b>	<b>6,028,880</b>	<b>1,146,032</b>	<b>578,300</b>	<b>398,843</b>
Centerville precinct	56	47,625	6,759	262	120	861	25,088	8,432	4,427	1,736	2,124,045	464,031	235,250	165,060
Gardnerville precinct	27	16,199	2,670	294	25	679	4,557	5,183	2,220	2,656	1,086,565	222,401	125,800	78,343
Genoa precinct	26	24,837	2,563	369	212	659	8,860	7,992	2,446	1,796	755,400	157,100	87,500	61,685
Minden precinct	26	57,677	6,168	11	200	155	1,620	48,948	80	515	2,062,850	302,500	129,750	93,745
<b>Elko County</b>	<b>518</b>	<b>2,004,716</b>	<b>159,906</b>	<b>8,776</b>	<b>6,172</b>	<b>14,041</b>	<b>1,300</b>	<b>1,780,081</b>	<b>134</b>	<b>84,406</b>	<b>14,057,831</b>	<b>1,878,408</b>	<b>1,007,687</b>	<b>854,900</b>
Bryan precinct	6	2,109	382	12	1,705	22	36,480	9,700	4,840	6,075				
Butte Valley precinct	5	2,742	313	12	2,020	397	58,910	5,400	1,900	4,100				
Carlin precinct	10	12,575	750	95	20	145	11,270	295	61,800	13,150	8,800	8,900		
Cloverdale precinct	7	6,641	327	40	4,190	2,084	108,000	19,900	14,700	5,500				
Clover Valley precinct	35	96,116	11,940	176	444	78,281	8,275	916,150	168,175	105,850	70,265	78,343		
Contact precinct	31	84,284	11,327	822	50	69,155	3,130	893,920	85,395	41,250	41,927			
Elko precinct	13	58,022	5,892	100	86	253	51,336	114	241	482,175	45,000	28,400	18,145	
Fort Halleck precinct	5	3,168	592	100	100	2,553	31,590	17,000	11,500	7,750				
Halleck Station precinct	8	38,490	6,887	40	31,590	123	394,130	58,350	26,100	20,531				
Huntington precinct	13	13,394	1,046	24	190	10,877	655	231,175	32,650	18,400	6,900	7,750		
Island Mountain precinct	6	9,518	1,850	20	10	7,662	46	150,420	18,850	10,500	7,100			
Jack Creek precinct	7	4,898	6,265	300	20	40,703	1,500	310,000	27,760	11,750	16,100			
Jarvis precinct	9	4,898	635	20	30	8,987	46	48,200	6,550	4,000	8,800			
Lamelle precinct	40	75,582	8,667	593	810	691	113	64,187	521	745,400	147,015	69,700	58,685	
Mardis precinct	15	17,906	1,687	20	16,159	40	186,000	33,025	25,275	15,400				
Metropolis precinct	28	21,086	4,243	450	539	25	9,399	6,430	278,417	73,500	52,200	32,599		
Midas precinct	6	48,260	3,288	435	457	300	43,725	55	385,600	31,300	17,800	10,800		
Montello precinct	23	583,298	2,842	147	150	20	579,707	422	1,298,568	43,300	18,175	25,400		
Mount Valley precinct	16	78,215	7,992	340	230	100	90	69,291	182	578,610	94,300	59,600	58,080	
Mountain City precinct	14	12,220	1,844	160	220	10,163	53	247,075	43	47,700	24,800	17,610		
North Fork precinct	16	134,938	11,821	966	2,000	86	119,955	710	948,741	125,449	66,804	53,341		
North Ruby precinct	12	36,165	8,191	172	272	2,000	21,440	4,090	654,725	127,100	51,700	47,100		
Owyhee precinct	74	5,990	3,647	128	37	215	1,378	585	1,378	126,598	17,038	12,798	17,040	
Railroad precinct	5	7,306	423	1,021	1,517	3,556	456	95,602	31	58,500	8,100	5,200	4,300	
South Fork precinct	35	118,675	15,677	1,021	1,517	3,556	456	95,602	246	1,105,640	222,725	103,250	89,539	
South Ruby precinct	8	25,799	6,556	584	580	253	82	18,852	391	411,800	36,700	20,600	25,230	
Starr Valley precinct	23	164,045	14,482	584	580	253	82	146,502	20	1,316,184	211,760	117,475	59,793	
Toano precinct	3	4,240	119	9	5	150	3,966	150	20,200	5,410	2,750	2,695		
Tuscarora precinct	17	71,573	5,769	500	540	540	64,784	540	678,850	60,115	31,550	30,515		
Wells precinct	9	13,205	2,099	275	710	20	9,968	133	261,960	45,000	24,900	21,530		
White Rock precinct	4	87,612	8,930	4,500	73,482	700	645,903	29,911	12,900	30,985				
All other minor civil divisions (6) <sup>2</sup> and remainder of county, not in precincts	5	119,514	3,383	2,035	114,096	367,900	16,700	5,000	33,895					
<b>Esmeralda County</b>	<b>24</b>	<b>18,473</b>	<b>1,366</b>	<b>791</b>	<b>107</b>	<b>79</b>	<b>8,859</b>	<b>3,271</b>	<b>380,850</b>	<b>67,335</b>	<b>26,750</b>	<b>27,210</b>		
Fish Lake Valley precinct	13	12,394	1,233	747	96	8,241	2,078	358,975	52,335	23,925	22,700			
Goldfield precinct	5	5	132	44	12	79	618	2,225	2,800	1,425	900			
All other minor civil divs. (5) <sup>4</sup>	6	1,074	132	44	12	79	618	21,650	2,800	1,400	3,610			
<b>Eureka County</b>	<b>76</b>	<b>260,439</b>	<b>13,480</b>	<b>1,369</b>	<b>3,414</b>	<b>6,578</b>	<b>288</b>	<b>223,131</b>	<b>12,186</b>	<b>1,898,430</b>	<b>249,025</b>	<b>132,510</b>	<b>140,596</b>	
Beowawa precinct	12	108,940	4,570	590	525	4,770	89,720	8,855	750,600	32,725	9,700	19,950		
Diamond Valley precinct	10	14,523	3,288	45	150	50	10,827	153	198,200	47,500	26,800	30,715		
Eureka precinct	83	120,485	3,093	325	2,535	288	113,807	737	650,630	122,700	71,700	66,890		
Garrison precinct	3	3,027	170	92	2,748	17	2,748	17	40,000	4,550	5,400	3,700		
Mineral Hill precinct	8	2,784	180	57	64	364	35,000	364	35,000	4,550	1,960	5,341		
Palisade precinct	10	10,680	2,169	343	140	1,758	4,210	2,060	218,000	32,050	16,950	14,000		

<sup>1</sup> No farms in New River precinct 5.  
<sup>2</sup> Townships: 1, Nelson; 2, Searchlight; and 3, Crescent.  
<sup>3</sup> Columbia, Deep Creek, Shafter, Tecoma, Tohar, and West Wendover precincts.  
<sup>4</sup> Gilbert, Horansilver, Lida, Millers, and Silver Peak precincts.



AGRICULTURE—NEVADA

NUMBER OF FARMS, FARM ACREAGE, AND SPECIFIED FARM VALUES, BY COUNTIES AND MINOR CIVIL DIVISIONS: 1930—Continued

COUNTY AND MINOR CIVIL DIVISION	Number of farms April 1, 1930	ALL LAND IN FARMS, APRIL 1, 1930, CLASSIFIED ACCORDING TO USE IN 1929								SPECIFIED FARM VALUES, APRIL 1, 1930				
		All land in farms (acres)	Crop land			Pasture land			Wood-land not used for pasture (acres)	All other land in farms (acres)	Farm land and buildings (dollars)	All farm buildings (dollars)	Farmers' dwellings (dollars)	Farm implements and machinery (dollars)
			Crops harvested (acres)	Crop failure (acres)	Idle or fallow (acres)	Plow-able (acres)	Wood-land (acres)	All other (acres)						
<b>Humboldt County</b> .....	195	391,327	31,079	20,458	3,094	14,464	30	297,772		24,929	3,841,891	515,190	224,600	271,565
Gold Run township.....	27	79,259	7,222	2,858	675	6,790		58,630		3,083	878,605	72,750	21,475	43,950
McDermitt township.....	43	38,033	5,534	750				31,577		172	260,705	46,260	30,375	27,025
Paradise township.....	43	115,210	9,524	13,428	1,450	5,100	30	83,631		2,047	1,225,991	163,150	71,950	86,845
Rebel Creek township.....	28	50,526	2,255	786	337			49,738		6,410	379,115	63,100	29,400	30,615
Summit Lake township.....	30	84,673	4,885	60	224			69,555		9,549	520,305	73,100	40,550	26,875
Union township.....	14	17,196	532	2,406	408	2,574		9,987		1,369	334,675	66,600	23,800	30,310
All other minor civil divs. (4) 1..	10	7,030	1,127	170				3,454		2,279	243,605	33,200	17,050	15,945
<b>Lander County</b> .....	44	118,855	10,728	5,922	5,848	2,037		83,168	847	10,109	1,131,909	178,515	92,350	55,500
Argenta township.....	19	80,403	7,254	3,877	3,677	1,718		61,971		1,906	612,215	95,075	53,650	27,300
Austin township.....	25	38,252	3,474	2,045	2,169	319		21,195	847	8,203	519,694	83,440	28,700	28,200
<b>Lincoln County</b> .....	155	31,278	5,235	308	911	1,348	393	9,261		13,822	1,045,310	219,925	146,640	98,205
Atlanta precinct.....	5	1,600	81		30	5	280	422		782	34,000	8,500	6,475	3,950
Precinct 1, Caliente.....	5	1,632	302					189		1,150	43,000	4,700	3,450	3,500
Precinct 2, Panaca.....	30	2,715	741	44	263	93		625		1,009	154,850	55,610	45,200	17,505
Precinct 3, Pioche.....	7	1,712	330	6	22	155	73	579		547	49,700	13,490	7,100	5,740
Precinct 4, Alamo.....	48	9,075	1,195	34	20	329		2,194		3,203	246,395	31,895	18,890	16,336
Precinct 5, Hiko.....	13	5,032	618	16	55	255	10	1,473		2,576	181,755	40,750	22,100	21,210
Precinct 7, Eagle Valley.....	16	1,897	573	30	63	79	30	221		901	85,823	25,100	16,000	12,550
Precinct 8, Elgin.....	5	864	132	12	44			549		1,138	26,700	8,030	6,475	3,700
Precinct 9, Carp.....	9	2,123	81	77	167	230		430		606	37,000	10,700	6,400	5,000
Precinct 11, Tunnell.....	6	1,116	248	18	37			205		1,339	158,500	10,500	6,100	5,200
All other minor civil divs. (4) 2..	5	5,639	934	71	270	200		2,805						
<b>Lyon County</b> 3.....	339	187,732	31,303	1,804	1,771	12,731	2,756	95,463	241	41,683	7,421,050	1,264,606	708,285	459,913
Canal precinct.....	48	4,832	2,937	217	224	57		37		1,360	604,460	126,850	80,500	40,825
Dayton precinct.....	25	61,431	3,208	158	737	640	1,954	45,067	220	9,437	929,916	100,300	42,375	54,573
East Mason Valley precinct.....	35	10,145	3,608	65	321	490	250	4,559		552	583,168	101,950	60,950	39,770
Ludwig-Artesia precinct.....	5	1,800	140					540		620	20,100	5,900	3,600	1,795
Plummer precinct.....	29	11,271	3,901	95		2,528		699		4,048	946,998	142,180	87,850	64,276
Simpson precinct.....	34	24,104	2,832	590	156	2,560	166	11,652		6,148	899,775	179,495	85,850	39,747
Smith Valley precinct.....	63	28,460	6,339	300	218	5,061	355	11,319		4,857	1,634,628	306,131	162,970	102,977
Sprague precinct.....	38	8,799	2,853	379	80	1,255	5	679		3,548	676,750	114,550	73,450	52,100
Wabuska-Thompson precinct.....	29	11,569	3,205	45	70			2,932		5,317	466,200	63,050	38,100	31,150
West Mason Valley precinct.....	33	25,812	2,280		50	26		17,659	21	5,776	676,025	114,200	72,650	32,700
<b>Mineral County</b> .....	88	25,666	4,940	366	1,769	675	652	14,496	156	2,512	548,269	75,820	39,150	61,889
Cambridge precinct.....	10	9,439	1,747	78	225	40		6,960		389	221,800	33,100	17,800	35,200
Hawthorne precinct.....	4	571	63		118	20				379	26,000	1,500	800	1,250
Mina precinct.....	3	482	3	57	90	50		280		2	2,155		380	200
Schurz precinct.....	02	2,254	1,130	131	9	25	12	77	156	714	139,344	8,630	6,495	12,489
Sweetwater precinct.....	6	11,140	1,966	100	287	540	640	7,179		428	148,100	29,000	13,000	8,750
All other minor civil divs. (6) 4..	3	1,680	31		1,040			609		609	11,870	1,900	675	3,000
<b>Nye County</b> .....	142	83,062	11,315	1,029	1,431	7,095	300	42,142	117	19,633	1,821,630	248,705	143,462	110,606
Ash Meadows precinct.....	10	1,985	273	4	77	583		737		311	65,950	16,560	8,570	6,285
Beatty precinct.....	7	1,031	31		68	307		120		505	41,755	6,125	4,425	4,290
Belmont precinct.....	10	7,767	1,000	260	65	2,307		2,287		2,631	139,600	9,650	4,785	7,650
Current precinct.....	9	4,174	1,192	15	104	390		200		2,273	63,795	16,800	9,900	9,935
Duckwater precinct.....	9	6,287	2,917		15	410		2,358		587	130,500	35,800	18,800	9,550
Five Mile precinct.....	12	2,682	173		15	140		280		1,411	40,295	5,600	3,235	2,001
Hot Creek precinct.....	11	5,479	172	11	39			4,150	117	990	64,730	24,585	17,050	9,675
Ione precinct.....	15	10,418	1,638	27				8,224		531	166,348	23,200	14,475	13,600
Pahrump precinct.....	5	12,779	145	190	521	574		10,600		749	156,000	11,200	8,200	950
Round Mountain precinct.....	11	4,207	635	310	217	1,330	5	1,164		546	90,547	15,010	8,847	7,005
Sharp precinct.....	11	1,554	214	92		17				1,231	61,300	11,175	4,950	5,355
Smoky Valley precinct.....	9	9,550	1,401	80		360	15	7,482		212	188,480	18,900	12,725	7,900
Sunnyside precinct.....	7	9,700	1,150	40		520		1,370		6,620	152,680	27,600	15,800	14,525
Tonopah precinct.....	10	4,218	145		961			1,739		1,373	131,965	18,000	7,700	11,085
All other minor civil divs. (6) 5..	6	1,281	181			289		300		511	38,505	8,200	4,000	900
<b>Ormsby County</b> .....	33	14,259	1,728	91	25	65	125	8,109		4,118	435,100	113,350	45,700	39,245
Carson township.....	33	14,259	1,728	91	25	65	125	8,109		4,118	435,100	113,350	45,700	39,245
<b>Pershing County</b> 6.....	119	111,361	15,169	6,179	9,907	7,728		55,740		16,540	3,995,196	547,625	362,181	232,720
Humboldt township.....	36	52,578	3,729	1,549	1,789	4,000		34,036		7,473	751,955	92,325	58,061	55,852
Lake township.....	83	58,685	11,440	4,630	8,118	3,728		21,704		9,067	3,243,241	455,300	224,100	176,868

1 Jackson Creek township, Junco precinct, National township, and Sulphur precinct.  
 2 Precincts: 6, Clover Valley; 9, Geyser; 12, Bristol; and 13, Deerlodge.  
 3 No farms in Silver City precinct.  
 4 Broken Hills, Candelaria, Luning, Mount Montgomery, Rawhide, and Simon precincts.  
 5 Bonnie Clare, Manhattan, Pioneer, Quartz Mountain, Tybo, and Wahmonie precincts.  
 6 No farms in Rochester township.

AGRICULTURE—NEVADA

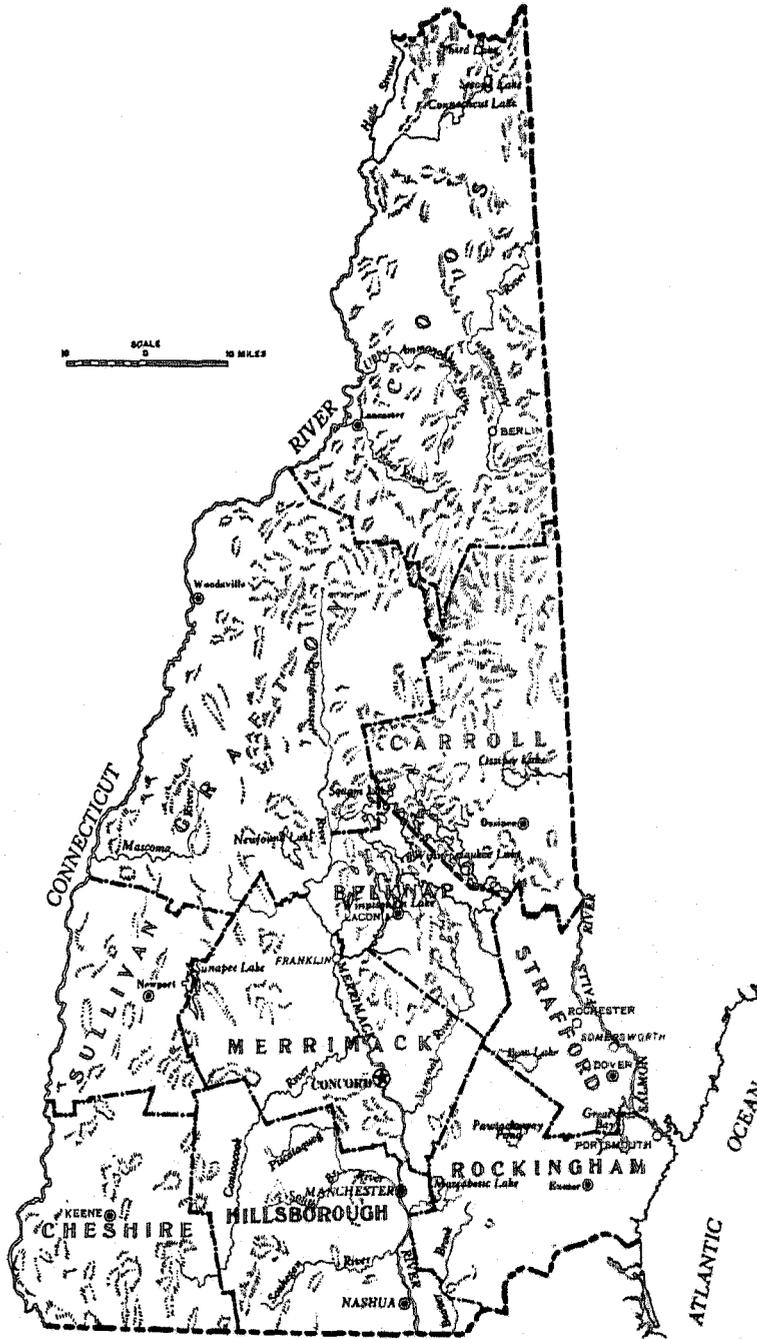
NUMBER OF FARMS, FARM ACREAGE, AND SPECIFIED FARM VALUES, BY COUNTIES AND MINOR CIVIL DIVISIONS: 1930—Continued

COUNTY AND MINOR CIVIL DIVISION	Number of farms April 1, 1930	ALL LAND IN FARMS, APRIL 1, 1930, CLASSIFIED ACCORDING TO USE IN 1929								SPECIFIED FARM VALUES, APRIL 1, 1930				
		All land in farms (acres)	Crop land			Pasture land			Wood-land not used for pasture (acres)	All other land in farms (acres)	Farm land and buildings (dollars)	All farm buildings (dollars)	Farmers' dwellings (dollars)	Farm implements and machinery (dollars)
			Crops harvested (acres)	Crop failure (acres)	Idle or fallow (acres)	Flow-able (acres)	Wood-land (acres)	All other (acres)						
Storey County <sup>1</sup> .....	9	1,504	472	-----	10	-----	5	97	32	888	134,500	32,300	17,600	10,700
Truckee River precinct.....	9	1,504	472	-----	10	-----	5	97	32	888	134,500	32,300	17,600	10,700
<b>Washee County.....</b>	<b>474</b>	<b>434,877</b>	<b>33,420</b>	<b>1,286</b>	<b>1,410</b>	<b>2,867</b>	<b>2,704</b>	<b>380,642</b>	<b>1,058</b>	<b>11,490</b>	<b>9,139,715</b>	<b>1,774,804</b>	<b>908,310</b>	<b>472,813</b>
Bald Mountain township.....	26	20,531	1,210	-----	160	270	-----	18,822	-----	69	116,225	12,675	7,935	12,575
Duck Lake township.....	14	50,734	783	120	245	740	-----	28,813	-----	33	136,779	20,600	7,350	4,390
Gerlach township.....	20	132,886	3,043	-----	-----	-----	-----	129,801	-----	142	554,700	43,200	22,650	24,502
Heno township.....	237	79,233	18,870	774	436	1,554	1,809	49,678	993	5,321	5,545,101	1,113,509	550,775	284,626
Sparks township.....	79	11,371	4,579	217	101	38	-----	4,188	-----	2,248	1,395,980	383,650	205,300	64,480
Verdi township.....	24	9,221	1,379	188	238	240	640	5,654	-----	902	327,530	76,020	35,850	24,700
Wadsworth township.....	74	180,799	3,756	7	230	25	255	143,686	65	2,775	1,063,400	124,950	78,450	57,340
<b>White Pine County.....</b>	<b>183</b>	<b>126,659</b>	<b>16,648</b>	<b>1,737</b>	<b>1,850</b>	<b>1,391</b>	<b>5,600</b>	<b>72,102</b>	<b>80</b>	<b>27,271</b>	<b>2,987,187</b>	<b>590,990</b>	<b>278,150</b>	<b>276,438</b>
Baker precinct.....	30	13,952	2,691	345	65	33	-----	8,886	60	1,872	402,705	70,675	42,050	45,706
Cherry Creek precinct.....	14	14,395	785	270	167	60	-----	10,132	-----	2,981	224,200	39,900	22,000	28,875
Ely precinct.....	22	23,309	2,812	129	108	855	-----	15,518	-----	4,187	347,200	50,220	24,950	16,800
Lund precinct.....	27	4,079	1,363	-----	171	17	-----	1,417	-----	1,111	256,825	51,550	39,550	25,440
McGill precinct.....	7	2,334	600	29	30	100	40	290	-----	1,275	130,000	39,250	9,050	25,280
Melvin precinct.....	9	6,120	642	26	41	89	-----	3,821	-----	1,510	189,500	107,200	6,550	10,600
Muney precinct.....	10	4,125	572	82	50	2	-----	1,849	-----	1,570	67,700	20,120	11,850	11,540
Newark precinct.....	9	11,180	1,945	440	30	12	-----	5,214	-----	3,539	229,000	35,000	20,600	14,415
Parker precinct.....	6	2,817	276	-----	84	-----	260	1,797	-----	400	45,500	8,600	5,000	9,558
Preston precinct.....	24	4,383	1,425	178	223	167	-----	2,293	-----	2,097	179,680	34,100	25,450	10,735
Taft precinct.....	10	20,470	1,543	85	16	30	5,000	10,920	-----	2,876	385,000	35,375	17,700	21,155
Tippets precinct.....	5	2,383	394	-----	4	-----	-----	1,185	-----	800	85,000	21,000	14,400	9,450
U. S. Tungsten precinct.....	6	11,338	1,214	128	301	35	300	8,630	-----	730	303,000	51,500	27,300	26,250
All other minor civil divs. (4) <sup>2</sup> .....	4	5,774	686	25	560	-----	-----	2,180	-----	2,323	191,897	26,500	11,700	14,472

<sup>1</sup> No farms in Virginia City precinct.  
<sup>2</sup> East Ely, Hamilton, Kimberly, and Ruth precincts.

# NEW HAMPSHIRE

COUNTIES, PRINCIPAL CITIES, RIVERS, AND MOUNTAINS



AGRICULTURE—NEW HAMPSHIRE

NUMBER OF FARMS, FARM ACREAGE, AND SPECIFIED FARM VALUES, BY COUNTIES AND MINOR CIVIL DIVISIONS: 1930

COUNTY AND MINOR CIVIL DIVISION	Number of farms April 1, 1930	ALL LAND IN FARMS, APRIL 1, 1930, CLASSIFIED ACCORDING TO USE IN 1929								SPECIFIED FARM VALUES, APRIL 1, 1930				
		All land in farms (acres)	Crop land			Pasture land			Wood-land not used for pasture (acres)	All other land in farms (acres)	Farm land and buildings (dollars)	All farm buildings (dollars)	Farmers' dwellings (dollars)	Farm implements and machinery (dollars)
			Crops harvested (acres)	Crop failure (acres)	Idle or fallow (acres)	Plow-able (acres)	Wood-land (acres)	All other (acres)						
<b>THE STATE</b>	<b>14,906</b>	<b>1,980,061</b>	<b>389,105</b>	<b>4,074</b>	<b>53,003</b>	<b>106,355</b>	<b>578,598</b>	<b>249,871</b>	<b>495,599</b>	<b>109,056</b>	<b>77,355,327</b>	<b>45,176,597</b>	<b>25,901,722</b>	<b>8,911,507</b>
<b>Belknap County</b>	<b>766</b>	<b>105,276</b>	<b>20,096</b>	<b>198</b>	<b>1,416</b>	<b>4,067</b>	<b>41,486</b>	<b>12,498</b>	<b>19,989</b>	<b>5,846</b>	<b>3,973,728</b>	<b>2,134,872</b>	<b>1,167,200</b>	<b>481,428</b>
Alton town	56	8,151	1,256	1	25	100	3,645	1,224	2,001	499	266,098	127,400	70,150	19,079
Barnstead town	126	15,451	3,586	7	40	614	6,658	404	3,514	628	434,475	252,275	102,200	77,635
Belmont town	74	10,538	2,181	54	23	701	5,162	964	881	569	340,000	215,300	122,600	65,721
Center Harbor town	34	5,438	988		40	43	1,252	1,417	1,448	250	295,625	129,260	62,800	22,275
Gilford town	81	11,528	2,217		104	261	5,631	1,989	1,688	218	481,200	285,450	146,200	40,438
Gilmanton town	42	10,916	1,829		519	333	4,602	543	2,332	1,567	316,200	142,700	63,550	34,438
Iacona city	49	6,048	1,125	25	143	436	1,278	888	1,304	788	474,950	261,000	121,000	39,888
Meredith town	60	7,833	1,365	15	98	649	2,464	1,326	1,366	610	353,580	171,400	101,450	46,375
New Hampton town	116	13,065	2,284	2	183	353	5,281	1,202	3,297	303	294,900	152,925	117,875	50,330
Sanbornton town	85	12,817	2,342	23	384	413	5,767	1,962	1,772	144	460,800	245,562	100,975	56,701
Tilton town	43	3,351	829		57	164	1,526	579	326	70	255,900	150,800	88,800	28,548
<b>Carroll County</b>	<b>981</b>	<b>144,595</b>	<b>29,418</b>	<b>122</b>	<b>1,700</b>	<b>6,025</b>	<b>42,808</b>	<b>8,456</b>	<b>55,485</b>	<b>9,805</b>	<b>5,280,831</b>	<b>2,952,058</b>	<b>1,734,919</b>	<b>431,394</b>
Albany town	6	815	122		30	35	290	53	55	230	17,100	9,600	6,000	2,025
Bartlett town	39	7,162	1,066	26	55	313	1,709	388	3,150	396	351,700	211,750	130,450	24,400
Brookfield town	21	4,086	639	10	35	201	1,450	56	2,228	67	86,600	37,300	27,200	8,600
Chatham town	30	5,361	845	2	33	389	1,646	394	1,947	105	110,855	40,650	22,350	17,085
Conway town	143	16,443	3,011	45	516	1,239	1,299	702	9,011	620	1,007,800	549,900	370,850	84,550
Eaton town	22	2,367	353			185	587	115	1,068	59	51,200	11,700	9,900	2,275
Eppingham town	37	3,575	534		25	61	1,185	190	798	782	77,800	41,250	26,500	11,880
Freedom town	51	7,886	1,070	18	71	499	2,555	1,157	2,064	452	135,025	83,050	59,050	20,995
Jackson town	38	8,220	989		25	64	3,491	300	3,008	343	336,100	253,950	140,700	27,285
Madison town	27	4,435	504	3	213	184	1,998	90	1,348	95	70,800	35,500	31,100	4,500
Moultonborough town	74	13,031	1,612		322	379	3,679	151	5,132	2,135	618,000	238,700	172,100	37,100
Ossipee town	57	9,230	1,348		10	185	2,512	555	3,417	1,303	215,880	126,500	73,850	17,089
Sandwich town	149	24,192	2,368	2	26	691	7,444	2,045	10,316	1,800	837,020	548,400	298,800	55,446
Tamworth town	54	9,658	1,079	2	63	411	2,001	308	5,690	204	342,551	204,023	89,544	29,842
Tuftsboro town	115	11,991	2,195	10	214	754	4,286	978	2,661	693	282,750	154,685	96,375	34,885
Wakefield town	55	8,439	1,641		147	46	4,807	648	1,191	219	218,100	104,500	73,250	19,675
Wolfeboro town	63	7,063	1,140	4	237	446	1,867	426	2,541	402	502,050	299,400	132,900	33,741
<b>Cheshire County</b>	<b>1,102</b>	<b>180,510</b>	<b>25,431</b>	<b>419</b>	<b>4,688</b>	<b>7,687</b>	<b>45,176</b>	<b>13,971</b>	<b>54,346</b>	<b>8,791</b>	<b>7,170,551</b>	<b>4,225,345</b>	<b>2,055,900</b>	<b>608,008</b>
Alstead town	65	9,505	1,738	15	542	809	3,503	846	1,930	116	244,100	160,950	77,400	27,032
Chesterfield town	92	10,120	2,255		208	137	3,526	1,450	2,095	419	352,250	233,900	180,750	39,371
Dublin town	51	8,516	879	34	239	396	1,135	73	5,374	386	1,027,550	717,750	110,650	22,310
Fitzwilliam town	56	5,098	960		37	56	2,416	329	1,145	155	150,015	94,900	63,750	19,948
Gilsum town	19	1,921	338		140	39	302	196	277	629	44,550	24,925	15,500	10,600
Harrisville town	28	4,405	745	40	34	217	853	221	2,092	203	339,250	233,200	41,050	7,315
Hinsdale town	72	6,912	1,325	72	308	797	1,728	202	2,107	375	319,300	195,450	118,150	33,040
Jaffrey town	65	11,625	1,642	8	187	303	3,130	1,377	4,484	494	634,650	446,875	222,750	56,660
Keene city	97	7,168	1,502	15	467	584	2,020	959	1,558	123	691,450	417,800	264,050	59,775
Marlborough town	26	5,099	569	15	66	217	1,239	75	2,772	146	256,000	131,300	44,500	15,708
Marlow town	17	3,375	331		244	217	1,321	224	863	175	53,300	29,970	18,200	6,779
Nelson town	18	2,788	314		77	30	275	289	986	517	113,400	40,500	29,800	9,760
Richmond town	16	1,228	213		2	8	500		484	21	33,500	15,200	10,300	7,165
Rindge town	111	20,092	2,036	54	267	320	1,593	660	13,803	1,359	848,250	397,450	246,400	46,785
Roxbury town	5	824	69		44	31	300	40	239	1	40,080	22,500	10,000	1,700
Stoddard town	9	8,576	155	12	59	25	7,094	375	127	729	109,815	15,850	8,400	3,300
Sullivan town	28	4,266	601		154	107	1,010	631	1,236	517	102,275	42,600	27,000	13,700
Surry town	26	3,798	895	22	81	115	828	754	816	287	137,300	72,500	46,600	15,575
Swanzy town	69	7,315	1,402	7	255	438	2,077	224	2,114	706	316,830	193,275	115,500	39,496
Troy town	26	2,570	465	4	308	174	774	328	310	197	99,138	44,800	27,300	9,772
Walpole town	90	12,374	3,149	78	469	1,125	3,637	1,463	2,055	378	635,800	340,750	177,950	68,160
Westmoreland town	66	14,099	2,436	17	246	970	3,425	2,566	4,184	235	367,400	198,500	123,900	56,147
Winchester town	50	8,848	1,302	26	317	572	2,470	649	3,189	323	254,150	130,400	70,000	37,490
<b>Cook County</b>	<b>1,914</b>	<b>215,411</b>	<b>48,794</b>	<b>961</b>	<b>1,972</b>	<b>12,704</b>	<b>55,937</b>	<b>44,504</b>	<b>43,611</b>	<b>7,718</b>	<b>6,558,077</b>	<b>3,580,982</b>	<b>1,851,525</b>	<b>915,578</b>
Berlin city	39	5,868	747	3	30	369	1,701	811	440	1,767	336,400	161,750	94,450	21,554
Carroll town	34	4,120	745		479		1,137	1,037	203		214,300	139,700	90,700	13,150
Clarksville town	44	7,552	2,007			74	2,174	2,390	835	72	161,500	77,000	43,500	31,465
Colebrook town	126	24,831	6,447	144	200	1,712	5,288	8,588	2,087	365	751,700	411,500	179,600	121,030
Columbia town	72	15,999	3,360			1,732	3,968	3,438	2,835	628	358,250	200,000	106,100	57,113
Dalton town	63	9,737	2,378		55	243	5,609	649	1,665	38	206,000	123,560	69,000	31,573
Dummer town	36	4,291	846			67	2,273	45	1,102	3	164,000	72,900	48,400	25,400
Erol town	15	2,595	661			26	822	45	896	12	71,500	40,800	28,200	21,300
Gerham town	12	1,095	355		1	100	248	132	210	49	64,650	31,900	18,200	6,350
Jefferson town	98	14,739	3,844	10	110	199	2,754	5,369	2,062	391	456,800	315,600	212,200	67,375
Lancaster town	158	26,158	7,065	26	208	3,365	5,942	5,710	3,478	394	958,600	571,550	255,725	152,570
Milan town	64	8,883	1,926		256	736	2,523	1,356	913	1,173	263,587	127,750	68,050	85,790
Millsfield township	4	866	152				172	116	125	1	23,000	11,000	8,500	1,900
Northumberland town	60	13,020	3,801	5	183	949	5,603	341	2,105	433	359,300	202,500	92,850	61,509
Pittsburg town	56	12,879	2,494		13	126	2,521	3,471	3,931	823	360,815	180,512	94,150	50,743
Randolph town	12	1,517	299		46	100	181	206	646	39	65			

# AGRICULTURE—NEW HAMPSHIRE

403

## NUMBER OF FARMS, FARM ACREAGE, AND SPECIFIED FARM VALUES, BY COUNTIES AND MINOR CIVIL DIVISIONS: 1930—Continued

COUNTY AND MINOR CIVIL DIVISION	Number of farms April 1, 1930	ALL LAND IN FARMS, APRIL 1, 1930, CLASSIFIED ACCORDING TO USE IN 1929								SPECIFIED FARM VALUES, APRIL 1, 1930				
		All land in farms (acres)	Crop land			Pasture land			Wood-land not used for pasture (acres)	All other land in farms (acres)	Farm land and buildings (dollars)	All farm buildings (dollars)	Farmers' dwellings (dollars)	Farm implements and machinery (dollars)
			Crops harvested (acres)	Crop failure (acres)	Idle or fallow (acres)	Plow-able (acres)	Wood-land (acres)	All other (acres)						
<b>Grafton County</b> .....	<b>2,077</b>	<b>347,473</b>	<b>69,050</b>	<b>784</b>	<b>5,957</b>	<b>17,477</b>	<b>115,027</b>	<b>51,232</b>	<b>69,970</b>	<b>17,976</b>	<b>10,500,297</b>	<b>5,738,885</b>	<b>3,219,190</b>	<b>1,423,541</b>
Alexandria town.....	75	10,607	1,400	91	433	873	1,229	1,412	4,799	870	294,000	93,475	39,050	22,755
Ashland town.....	40	4,586	774	50	135	909	680	561	641	526	167,660	102,100	66,300	13,500
Bath town.....	77	20,350	3,873	1	12	2,110	7,629	3,269	2,847	639	565,950	330,100	106,500	63,000
Benton town.....	27	4,421	1,001	-----	02	11	790	543	1,719	295	112,475	75,800	28,150	12,632
Bethlehem town.....	41	8,550	1,739	-----	72	1,125	1,883	402	1,925	1,404	450,200	257,650	153,200	48,175
Bridgewater town.....	29	4,638	763	4	16	30	670	245	2,856	54	180,600	96,250	35,000	12,752
Bristol town.....	20	3,864	592	10	155	440	1,071	250	1,120	26	116,025	60,600	47,000	8,411
Campton town.....	47	9,851	1,712	1	16	204	3,879	230	2,453	1,356	306,600	155,675	79,850	44,170
Canaan town.....	69	11,741	2,475	49	115	200	5,551	722	2,155	474	391,350	187,700	120,000	43,825
Dorchester town.....	21	2,847	518	-----	29	160	780	123	718	549	45,400	24,150	15,650	10,900
Easton town.....	19	2,335	589	17	36	105	445	748	355	40	46,650	28,600	18,500	10,100
Enfield town.....	84	10,040	2,323	35	223	210	1,787	970	1,898	2,624	279,100	147,450	98,550	27,655
Franconia town.....	27	3,857	735	-----	278	259	873	242	1,341	129	171,750	127,700	71,200	24,500
Grafton town.....	97	15,186	2,000	18	455	1,265	5,771	875	4,161	591	288,625	138,200	88,505	34,500
Groton town.....	16	1,771	366	-----	31	155	713	114	325	67	59,675	20,700	15,900	5,960
Hanover town.....	92	17,930	4,032	6	157	492	6,880	2,497	3,344	522	478,050	269,600	164,500	59,420
Haverhill town.....	169	27,181	7,165	21	230	857	10,400	5,873	2,240	395	995,000	588,235	320,960	177,835
Hebron town.....	26	4,747	638	40	47	97	1,428	387	2,091	19	163,200	70,600	49,100	14,050
Holderness town.....	70	9,927	1,815	1	100	358	3,827	602	2,514	710	495,920	259,100	176,000	58,903
Landaff town.....	5	6,012	1,537	11	27	444	1,581	1,895	394	150	161,425	94,150	56,100	31,350
Lebanon town.....	85	19,531	3,312	142	589	2,190	4,129	4,598	3,778	823	653,400	262,150	145,420	68,061
Lincoln town.....	125	21,162	4,453	24	36	1,110	7,069	5,200	1,063	17	167,400	129,400	71,500	4,600
Lisbon town.....	100	17,036	3,448	63	248	641	9,707	1,714	969	346	441,700	220,500	100,300	52,900
Lyman town.....	60	8,836	1,922	19	174	52	3,121	2,560	440	548	188,000	91,650	40,525	11,265
Lyme town.....	102	16,723	3,970	-----	401	337	6,775	3,203	1,406	641	420,250	239,000	140,600	69,495
Monroe town.....	43	10,580	1,974	110	872	428	3,245	3,356	832	249	284,025	118,400	63,500	42,365
Orford town.....	60	11,244	2,298	19	463	453	3,519	2,411	1,593	198	368,550	201,850	115,400	59,915
Piermont town.....	77	12,746	3,156	11	532	111	3,275	4,069	1,249	143	398,050	211,000	104,400	69,264
Plymouth town.....	47	7,822	1,674	30	137	559	2,602	353	1,966	281	229,637	134,100	92,400	42,350
Rumney town.....	90	9,712	2,091	4	31	530	2,989	666	2,280	485	275,965	171,950	111,760	46,605
Thornton town.....	70	11,679	2,035	-----	54	609	3,315	465	1,081	1,485	275,800	140,800	81,950	39,925
Warren town.....	23	4,611	750	-----	51	77	1,688	163	1,697	85	74,000	36,300	19,000	13,025
Wentworth town.....	35	8,617	1,020	2	71	424	2,877	240	9,651	332	112,415	61,160	43,160	19,354
Woodstock town.....	39	4,507	661	5	109	110	457	201	2,636	328	162,950	83,250	66,700	8,475
All other minor civil divisions (4) <sup>1</sup>	7	1,209	107	-----	30	22	386	-----	639	25	19,650	9,400	4,950	3,350
<b>Hillsborough County</b> .....	<b>2,030</b>	<b>238,249</b>	<b>44,918</b>	<b>640</b>	<b>4,664</b>	<b>12,712</b>	<b>60,970</b>	<b>25,990</b>	<b>71,120</b>	<b>17,235</b>	<b>11,774,382</b>	<b>7,024,019</b>	<b>4,017,190</b>	<b>1,344,612</b>
Amherst town.....	84	8,311	1,949	19	132	462	1,610	772	2,397	970	475,054	309,403	179,653	56,929
Antrim town.....	63	10,794	1,682	5	24	244	2,602	1,933	3,087	1,217	453,230	295,350	166,850	49,950
Bedford town.....	135	13,470	2,931	11	168	1,230	4,306	1,487	2,687	650	868,400	557,850	346,600	85,150
Bennington town.....	20	3,666	596	6	1	111	1,764	20	1,060	108	196,700	138,900	87,400	36,550
Brookline town.....	27	1,496	306	9	12	156	1,72	37	800	304	141,900	85,100	45,780	22,365
Deerling town.....	58	9,017	1,765	-----	100	100	3,519	572	2,784	177	192,850	123,700	77,950	27,287
Frauncestown town.....	34	7,264	1,127	8	94	134	2,622	501	1,631	1,147	157,750	103,600	60,490	37,080
Goffstown town.....	104	9,579	1,981	2	131	859	1,735	2,408	1,239	1,224	608,100	389,550	235,400	65,875
Greenfield town.....	26	5,924	716	15	21	40	2,349	163	1,928	682	118,700	76,700	50,800	10,460
Greenville town.....	14	1,438	415	6	-----	173	361	117	118	89	75,700	44,700	27,900	10,800
Hancock town.....	55	14,028	1,833	66	109	414	2,937	1,928	5,947	1,965	512,100	242,800	112,450	41,275
Hillsborough town.....	91	13,066	2,071	39	132	718	6,052	1,263	2,688	103	318,950	212,100	136,300	48,440
Hollis town.....	154	12,010	3,470	85	33	1,287	1,787	1,832	2,668	878	951,250	609,400	343,050	102,442
Hudson town.....	106	8,941	1,975	60	456	917	2,170	903	1,633	827	729,100	457,400	233,050	75,570
Littlefield town.....	28	2,757	602	30	48	213	331	169	913	451	166,625	121,900	64,900	17,884
Lyndeborough town.....	78	8,976	1,595	14	186	132	1,918	1,296	3,617	196	417,900	238,700	148,000	43,091
Manchester city.....	80	3,187	1,192	58	129	795	372	48	239	354	752,750	269,600	148,950	49,840
Mason town.....	30	3,313	570	49	15	490	494	68	1,461	184	114,675	67,650	37,100	11,825
Merrimack town.....	58	6,713	948	-----	260	307	1,622	1,250	1,525	611	210,650	147,000	98,950	17,060
Millford town.....	82	8,908	1,782	26	296	1,043	1,885	752	3,194	290	634,000	368,500	228,550	87,060
Mont Vernon town.....	50	4,940	1,112	-----	66	104	759	805	3,045	49	230,800	144,200	87,500	26,755
Nashua city.....	76	4,959	1,110	18	282	671	837	319	1,028	684	618,505	371,500	235,700	48,465
New Boston town.....	70	15,991	2,234	17	33	487	4,100	1,005	4,540	675	389,400	205,850	101,300	42,350
New Ipswich town.....	98	8,272	2,039	5	99	367	3,841	423	1,888	170	335,466	208,250	117,050	38,500
Pelham town.....	79	7,765	1,853	37	139	256	2,818	663	1,904	490	406,050	273,200	154,125	71,781
Peterborough town.....	33	7,832	843	39	513	541	1,136	650	2,516	1,289	393,010	234,600	104,850	43,242
Temple town.....	37	5,117	860	3	51	59	301	811	2,870	162	131,175	71,900	39,200	24,675
Wears town.....	212	24,809	3,846	7	366	271	7,031	2,559	9,847	891	696,025	421,725	242,105	121,920
Wilton town.....	43	7,611	1,416	7	63	181	731	871	3,246	966	457,732	266,351	114,367	54,735
All other minor civil divisions (2) <sup>2</sup>	5	627	124	-----	1	-----	188	92	180	42	18,000	10,300	6,600	3,100
<b>Merrimack County</b> .....	<b>1,997</b>	<b>270,499</b>	<b>45,810</b>	<b>629</b>	<b>7,113</b>	<b>15,238</b>	<b>87,931</b>	<b>39,934</b>	<b>67,682</b>	<b>16,152</b>	<b>9,534,865</b>	<b>5,658,195</b>	<b>3,468,045</b>	<b>1,094,552</b>
Allenstown town.....	35	2,415	462	3	132	406	1,244	75	60	33	155,700	98,800	65,650	15,260
Andover town.....	74	9,968	1,649	35	441	296	6,282	929	264	72	308,275	175,050	117,250	20,225
Bacavan town.....	37	6,090	1,340	18	163	865	2,171	549	1,062	622	242,010	128,025	68,300	25,825

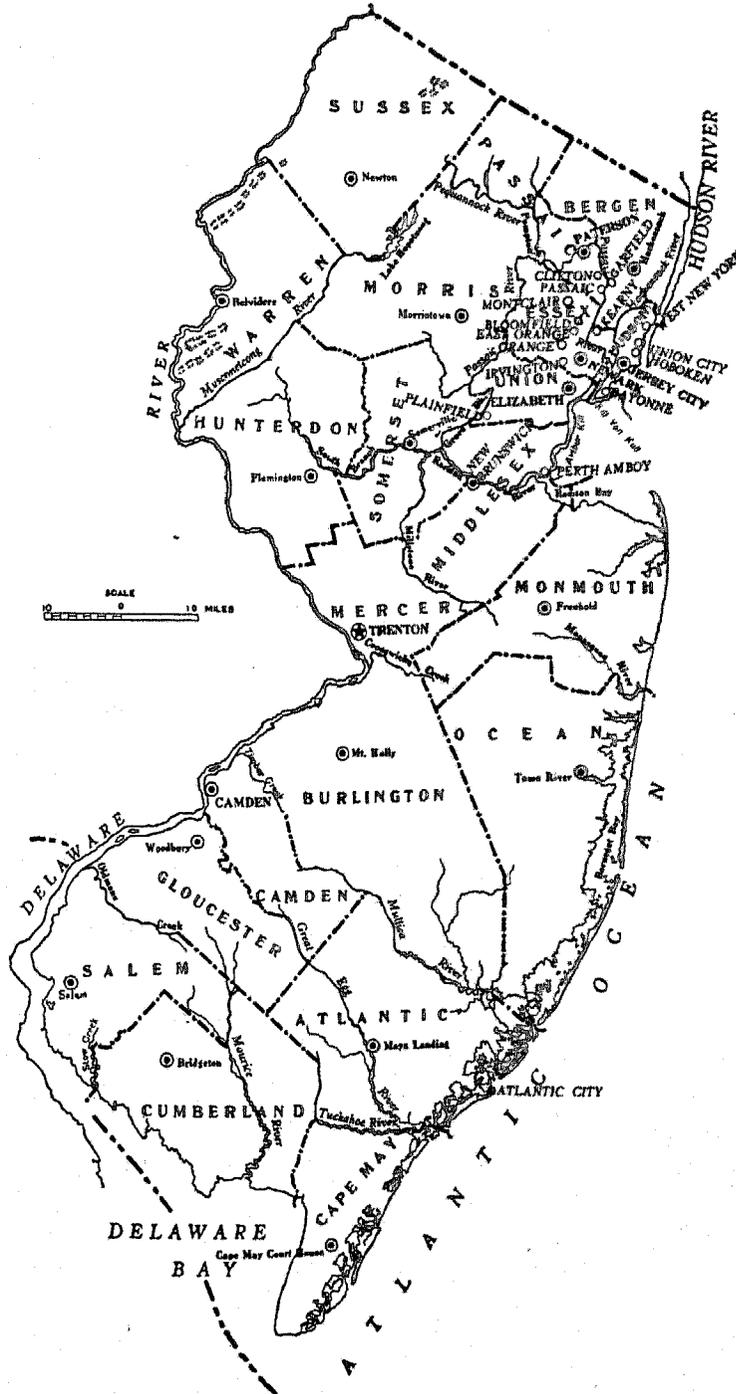
AGRICULTURE—NEW HAMPSHIRE

NUMBER OF FARMS, FARM ACREAGE, AND SPECIFIED FARM VALUES, BY COUNTIES AND MINOR CIVIL DIVISIONS: 1930—Continued

COUNTY AND MINOR CIVIL DIVISION	Number of farms April 1, 1930	ALL LAND IN FARMS, APRIL 1, 1930, CLASSIFIED ACCORDING TO USE IN 1929								SPECIFIED FARM VALUES, APRIL 1, 1930				
		All land in farms (acres)	Crop land			Pasture land			Wood-land not used for pasture (acres)	All other land in farms (acres)	Farm land and buildings (dollars)	All farm buildings (dollars)	Farmers' dwellings (dollars)	Farm implements and machinery (dollars)
			Crops harvested (acres)	Crop failure (acres)	Idle or fallow (acres)	Plow-able (acres)	Wood-land (acres)	All other (acres)						
<b>Merrimack County—</b>														
Continued.														
Pembroke town.....	106	8,671	1,911	11	207	929	2,171	536	2,250	656	741,360	428,635	300,500	48,790
Auburn town.....	86	8,240	1,769	10	341	805	2,601	735	1,833	297	401,500	224,500	149,150	55,840
Salisbury town.....	56	10,244	1,566	21	158	69	2,901	1,525	3,767	237	204,650	99,300	58,000	36,250
Sutton town.....	56	12,811	1,518	23	268	326	3,674	1,278	4,504	1,020	220,980	90,800	54,500	21,735
Warner town.....	69	8,707	1,150	20	65	988	2,716	467	2,740	571	252,000	174,120	124,600	42,000
Webster town.....	64	8,464	1,288	3	3	962	2,453	301	2,827	527	248,450	102,100	63,675	23,185
Wilnot town.....	84	12,211	1,784	2	3	167	7,532	1,150	811	762	243,025	134,950	88,750	34,835
<b>Rockingham County</b> .....	<b>2,458</b>	<b>202,432</b>	<b>48,376</b>	<b>602</b>	<b>4,458</b>	<b>11,358</b>	<b>49,136</b>	<b>18,945</b>	<b>54,498</b>	<b>14,781</b>	<b>12,489,288</b>	<b>7,757,744</b>	<b>4,806,970</b>	<b>1,899,493</b>
Atkinson town.....	26	3,200	643	16	85	146	1,331	100	811	58	209,600	146,950	71,200	17,900
Auburn town.....	42	5,648	620	12	58	330	1,398	287	2,073	900	230,930	192,490	51,000	18,235
Brentwood town.....	68	7,008	1,543	50	73	982	1,860	720	1,045	435	328,850	192,750	93,550	39,547
Candia town.....	191	10,436	2,140	26	198	482	2,387	830	3,508	865	500,650	299,900	198,700	70,182
Chester town.....	139	10,114	2,070	2	340	66	892	383	6,189	193	523,350	339,400	245,700	32,727
Danville town.....	46	4,998	498	1	60	105	257	42	1,528	497	281,850	133,750	100,020	15,850
Deerfield town.....	94	13,108	2,408	19	237	4,640	1,076	1,076	4,134	594	390,070	191,600	104,380	24,625
Derry town.....	172	12,146	3,771	65	340	230	3,755	755	2,591	739	356,150	560,600	362,700	79,835
East Kingston town.....	28	2,663	877	49	262	693	271	417	94	94	173,000	117,100	76,400	17,725
Epping town.....	85	10,090	2,150	20	123	597	2,867	296	4,065	62	434,750	240,500	154,440	43,435
Exeter town.....	54	4,995	1,327	20	107	1,061	1,595	112	562	211	180,700	92,100	54,250	21,490
Fremont town.....	32	3,468	527	120	299	522	361	884	735	155	358,500	230,150	143,400	60,325
Greenland town.....	40	5,659	1,804	12	360	722	2,021	304	1,91	155	367,230	279,050	192,100	27,600
Hampstead town.....	82	4,952	1,109	4	91	152	1,417	567	1,554	68	290,440	188,950	117,350	31,900
Hampton town.....	53	2,975	896	3	195	139	644	298	426	414	367,230	279,050	192,100	27,600
Hampton Falls town.....	78	5,774	1,813	2	171	180	747	2,027	326	508	488,025	349,940	258,880	75,115
Kensington town.....	86	6,410	2,081	22	116	235	2,201	613	360	782	361,900	227,150	127,270	30,350
Kingston town.....	64	5,020	884	5	162	456	555	276	1,046	720	283,150	184,000	114,150	19,710
Londonderry town.....	229	13,726	3,640	9	72	175	1,916	2,756	4,312	846	1,181,881	717,521	459,500	142,720
Newfields town.....	21	1,699	393	2	10	354	595	99	55	265	103,400	69,525	47,800	9,425
Newington town.....	26	2,363	969	1	125	486	2,030	258	222	164	164,725	102,625	66,125	16,590
Newmarket town.....	35	4,387	1,011	1	132	72	863	86	990	273	316,100	206,450	143,450	26,275
Newton town.....	85	5,187	1,922	25	67	309	1,011	1,328	648	302	610,850	421,368	227,500	50,569
North Hampton town.....	75	5,612	970	1	48	407	632	1,030	2,250	192	246,240	163,500	107,300	29,335
Northwood town.....	69	5,593	1,149	1	94	43	1,585	867	1,459	338	133,400	87,900	52,550	25,075
Nottingham town.....	19	674	234	2	34	67	198	50	44	45	89,200	50,000	28,800	8,000
Portsmouth city.....	29	3,241	997	36	32	578	709	343	195	351	318,000	133,100	68,900	21,666
Raymond town.....	38	6,370	674	55	192	1,623	347	2,755	724	190,770	190,770	107,800	55,300	21,400
Rye town.....	26	1,398	445	6	4	58	446	108	134	137	141,272	100,055	61,800	18,575
Salem town.....	104	6,582	1,743	132	217	556	1,651	621	1,065	577	648,550	400,500	232,450	66,779
Sandown town.....	41	4,045	701	13	27	67	877	130	2,093	138	113,275	74,400	44,525	10,313
Seabrook town.....	12	522	154	26	26	146	59	59	57	64	72,030	37,350	20,900	8,785
South Hampton town.....	54	3,743	1,106	14	82	114	1,616	88	543	180	345,800	240,300	166,800	32,538
Stratham town.....	93	7,732	2,904	12	173	292	1,390	1,944	1,098	519	604,350	375,260	224,600	86,175
Windham town.....	86	9,619	1,579	47	381	749	1,489	127	3,703	1,544	464,650	283,000	148,800	32,675
<b>Strafford County</b> .....	<b>951</b>	<b>100,821</b>	<b>22,556</b>	<b>396</b>	<b>2,813</b>	<b>9,243</b>	<b>23,847</b>	<b>10,453</b>	<b>24,623</b>	<b>6,890</b>	<b>5,004,455</b>	<b>3,212,125</b>	<b>1,643,675</b>	<b>553,568</b>
Barrington town.....	91	12,380	2,117	85	174	686	1,721	1,832	4,828	946	367,000	215,400	135,100	62,115
Dover city.....	115	7,946	3,183	18	52	1,656	1,371	469	1,019	178	993,050	737,250	272,150	78,955
Durham town.....	85	8,787	2,561	9	217	650	2,094	1,199	1,595	462	577,850	353,600	186,000	65,655
Farmington town.....	47	7,966	990	7	127	659	2,104	1,271	2,154	674	214,400	135,400	69,850	35,800
Lee town.....	64	7,994	2,219	7	311	777	2,323	884	1,009	404	256,960	155,650	94,850	19,534
Madbury town.....	53	6,783	1,899	68	382	2,094	1,151	629	920	496,500	409,125	118,800	45,585	
Middleton town.....	15	2,115	341	59	129	814	67	508	197	39,890	20,200	12,500	3,175	
Milton town.....	55	5,987	828	5	311	223	1,740	358	1,721	806	189,850	112,700	72,100	14,875
New Durham town.....	60	6,446	960	19	142	169	1,442	844	2,761	409	212,500	119,700	72,200	18,015
Rochester city.....	174	14,612	3,241	81	369	1,667	4,162	949	3,464	689	853,425	490,450	298,150	119,825
Hollisford town.....	44	2,171	1,499	14	48	347	375	551	76	201	287,000	174,250	111,900	39,735
Somersworth city.....	22	1,399	334	4	202	184	654	31	71	9	128,400	64,200	45,550	15,200
Strafford town.....	146	15,076	2,444	147	733	1,714	3,053	1,152	4,798	1,085	387,620	224,200	152,825	35,397
<b>Sullivan County</b> .....	<b>1,330</b>	<b>174,995</b>	<b>34,308</b>	<b>83</b>	<b>3,421</b>	<b>9,854</b>	<b>54,082</b>	<b>33,868</b>	<b>84,297</b>	<b>5,082</b>	<b>5,091,313</b>	<b>2,985,592</b>	<b>1,942,108</b>	<b>759,335</b>
Acworth town.....	90	16,824	2,988	115	696	4,637	4,676	3,122	620	620	250,475	129,350	84,300	45,631
Charleston town.....	81	12,952	2,751	14	210	2,518	3,229	2,333	1,441	456	513,000	311,950	169,400	72,223
Charenton town.....	201	21,218	5,190	22	681	1,884	6,800	4,740	2,164	437	1,177,450	732,950	499,300	146,180
Cornish town.....	116	15,554	3,214	217	627	5,823	2,887	2,378	408	408	385,250	215,440	144,500	78,248
Croyden town.....	40	9,129	1,324	1	2	135	2,448	2,606	146	196,650	96,375	67,530	19,177	
Gosben town.....	49	6,112	1,139	287	144	1,743	806	2,036	167	125,350	78,100	47,300	20,550	
Grantam town.....	50	4,446	990	42	52	1,722	194	1,443	55	55	97,700	55,600	36,725	18,430
Langdon town.....	55	6,296	1,620	1	5	32	1,585	2,192	754	16	169,250	99,550	65,250	25,882
Lampeter town.....	75	10,543	1,886	14	150	117	3,437	1,659	3,115	159	167,100	88,600	72,420	34,045
Newport town.....	187	15,591	3,471	1	503	1,110	4,806	2,582	2,191	837	717,490	434,982	298,683	75,505
Plaistead town.....	126	29,272	3,865	5	296	2,095	7,096	2,959	2,870	1,175	456,893	273,700	161,250	73,264
Springfield town.....	61	7,263	1,236	45	12	3,386	358	2,221	5	5	160,800	105,150	64,700	27,800
Sunape town.....	79	9,289	1,547	18	84	234	2,221	2,879	262	262	338,400	184,600	110,200	37,455
Unity town.....	89	12,905												

# NEW JERSEY

COUNTIES, PRINCIPAL CITIES, RIVERS, AND MOUNTAINS



AGRICULTURE—NEW JERSEY

NUMBER OF FARMS, FARM ACREAGE, AND SPECIFIED FARM VALUES, BY COUNTIES AND MINOR CIVIL DIVISIONS: 1930

COUNTY AND MINOR CIVIL DIVISION	Number of farms April 1, 1930	ALL LAND IN FARMS, APRIL 1, 1930, CLASSIFIED ACCORDING TO USE IN 1929									SPECIFIED FARM VALUES, APRIL 1, 1930				
		All land in farms (acres)	Crop land			Pasture land			Wood-land not used for pasture (acres)	All other land in farms (acres)	Farm land and buildings (dollars)	All farm buildings (dollars)	Farmers' dwellings (dollars)	Farm implements and machinery (dollars)	
			Crops harvested (acres)	Crop failure (acres)	Idle or fallow (acres)	Plow-able (acres)	Wood-land (acres)	All other (acres)							
<b>THE STATE</b>	<b>25,378</b>	<b>1,758,027</b>	<b>778,954</b>	<b>19,851</b>	<b>190,510</b>	<b>187,856</b>	<b>48,576</b>	<b>95,175</b>	<b>232,316</b>	<b>198,789</b>	<b>288,845,113</b>	<b>146,354,585</b>	<b>81,066,478</b>	<b>27,076,085</b>	
<b>Atlantic County</b>	<b>1,572</b>	<b>44,788</b>	<b>14,648</b>	<b>676</b>	<b>5,780</b>	<b>1,338</b>	<b>73</b>	<b>217</b>	<b>14,181</b>	<b>7,877</b>	<b>12,213,194</b>	<b>6,899,410</b>	<b>4,257,200</b>	<b>956,142</b>	
Abecon city	7	150	25	3	57			5	36	24	149,000	50,500	32,500	7,100	
Buena Vista township	339	9,710	4,608	78	1,382	91		12	2,382	1,157	2,547,100	1,450,200	809,900	260,478	
Egg Harbor township	166	5,250	1,666	80	621	162	6	4	1,141	1,570	1,139,550	667,400	440,950	115,030	
Estell Manor city	61	1,804	181		201	93		22	1,027	1,280	466,100	230,950	135,700	49,105	
Galloway township	164	7,726	1,872	168	745	496		129	3,109	1,330	1,306,400	728,450	428,600	124,434	
Hamilton township	262	7,218	1,006	98	734	164		5	3,301	1,999	1,471,850	762,175	561,450	98,387	
Hammon town	318	7,037	3,971	261	962	312		44	5	1,013	469	1,501,855	1,050,900	172,253	27,350
Llwood borough	21	333	157		77				52	62	515,000	239,000	107,500	27,350	
Mullica township	107	2,932	754	27	432	74		7	1,349	277	679,050	393,500	270,000	55,210	
Northfield city	17	166	116	5	6				12	27	292,448	162,750	64,300	5,175	
Pleasantville city	19	184	84	9	55	2			1	33	170,500	75,500	58,100	4,645	
Somers Point city	4	78	33		9	2				34	117,500	51,200	18,500	15,225	
Weymouth township	87	2,180	173	7	499	2		6	30	758	550,010	375,930	222,900	24,850	
<b>Bergen County</b>	<b>811</b>	<b>18,858</b>	<b>6,717</b>	<b>898</b>	<b>2,444</b>	<b>1,454</b>	<b>656</b>	<b>587</b>	<b>3,254</b>	<b>3,280</b>	<b>21,659,535</b>	<b>7,448,226</b>	<b>4,452,850</b>	<b>972,915</b>	
Alendale borough	5	193	104	2	21	43	10			13	77,700	45,800	29,000	6,625	
Carlstadt borough	22	298	124	20	41	14			60	31	360,500	125,500	74,200	51,900	
Clester borough	9	248	84	6	59	8	55	10	20	7	240,000	66,000	49,500	9,800	
Dumont borough	4	71	24	2	16				17	11	74,200	16,500	8,200	7,800	
East Paterson borough	10	114	96	2		2			1	3	251,500	80,100	36,900	18,400	
Emerson borough	3	77	42	7	28						30,400	14,200	11,000	750	
Fairlawn borough	34	585	298	25	59	68	25	4	17	89	1,049,000	273,050	180,900	61,475	
Franklin Lakes borough	29	1,084	285	36	217	151	74	52	143	146	682,300	262,400	153,500	20,165	
Garfield city	8	9							2	7	111,500	38,300	24,000	3,200	
Glen Rock borough	14	293	59	2	53	45			24	47	578,800	225,500	117,300	18,000	
Harrington Park borough	4	126	110	8					8	8	242,000	49,500	30,000	17,500	
Hillsdale borough	14	281	110	4	58				41	68	306,500	116,400	81,000	15,750	
Hobokus township	40	2,232	614	34	80	385	45	72	760	272	1,163,450	449,000	258,000	63,475	
Little Ferry borough	8	54	35	4	2	5			8	8	81,400	33,300	17,750	5,000	
Lodi borough	9	111	80	2	1	6			5	17	105,800	56,800	35,900	7,900	
Lodi township	8	89	40	6	3	1				19	93,000	29,600	23,000	4,650	
Midland Park borough	6	19	2			7			3	7	85,000	36,550	29,000	2,800	
Montvale borough	16	343	144	5	2	6	18	11	83	74	196,000	117,425	79,000	15,075	
Moonachie borough	33	301	185	21	1	10			5	79	417,000	137,300	70,500	35,000	
New Milford borough	19	542	280	36	93	2	14	3	81	33	572,530	114,600	77,900	44,825	
North Arlington borough	13	140	93	5	2	3			2	20	276,150	90,200	56,000	41,343	
Norwood borough	3	138	13	3		7			3	112	203,485	125,781	29,500	40,012	
Oakland borough	9	306	70	1	39	24	52	113	34	33	174,500	77,000	37,900	6,000	
Old Tappan borough	65	1,158	225	29	316	35	2	27	331	193	951,800	364,100	317,500	21,195	
Paramus borough	91	2,125	1,031	138	217	54	27	33	186	439	3,157,000	842,000	545,100	128,503	
Park Ridge borough	9	146	41	3	30	39	14		19	19	388,500	123,000	73,000	13,680	
Ramsey borough	38	783	220	7	65	67	22	86	126	190	838,800	284,800	211,200	19,055	
Riverside borough	5	402	265	20		67			72	72	838,800	66,300	28,000	8,000	
Rivervale township	83	1,317	184	11	872	17			201	322	2,045,350	778,250	604,200	35,167	
Rochelle Park township	3	131	15		50				4	6	200,750	12,200	8,200	7,000	
Saddle River borough	11	618	259		3	133	109	8	23	8	567,500	238,000	92,000	29,938	
Saddle River township	27	272	144	2	40	56			1	29	473,850	181,000	97,500	18,150	
Teaneck township	4	101	23	2	34				6	21	197,000	20,300	14,000	3,000	
Tenafly borough	7	72	11	1	20	36			3	3	618,000	240,500	64,000	6,200	
Upper Saddle River borough	19	811	356	11	47	58	13	14	88	224	485,000	141,900	87,600	20,760	
Waldwick borough	9	163	47	12	8	2			3	76	99,000	49,600	41,500	4,550	
Washington township	11	126	62		8				3	61	284,575	153,500	15,500	21,810	
Westwood borough	13	187	46	1	9				4	41	282,300	198,900	77,500	10,305	
Woodcliff Lake borough	5	28	24			1			1	2	79,000	47,200	41,000	1,555	
Wood Ridge borough	26	672	330	6	31	12			153	115	797,500	354,200	223,000	37,540	
Wyckoff township	3	42	34						6	2	115,000	19,000	13,500	4,200	
All other minor civil divs (28)	42	1,418	370	41	210	127	78	63	362	167	867,900	372,300	238,600	38,538	
	24	627	142	11	17	27	44	4	295	87	1,297,995	380,370	150,000	48,704	
<b>Burlington County</b>	<b>1,948</b>	<b>182,740</b>	<b>66,226</b>	<b>1,264</b>	<b>17,548</b>	<b>17,276</b>	<b>2,280</b>	<b>11,546</b>	<b>17,130</b>	<b>19,490</b>	<b>81,872,949</b>	<b>10,787,581</b>	<b>5,834,412</b>	<b>2,953,012</b>	
Bass River township	23	1,206	204	18	86	10			388	500	84,400	52,320	37,500	5,870	
Bordentown township	43	2,798	1,375	49	259	442	295	84	168	126	580,500	255,150	142,100	64,110	
Burlington township	109	6,730	4,416	71	858	306	49	240	367	423	1,358,510	647,485	391,800	107,170	
Chester township	11	544	342	10	80	9	5	5	39	54	143,500	66,900	32,600	14,690	
Chesterfield township	109	11,997	6,566	73	786	1,342	162	892	1,012	1,164	1,123,530	565,250	273,600	187,570	
Cinnaminson township	35	2,296	72	139	25	3	14	152	265	1,049,185	461,150	180,022	171,058		
Delanco township	21	896	709	37	8	1			14	24	359,500	131,300	77,600	23,458	
Delran township	69	3,038	2,078	42	270	133	23		286	206	515,950	193,500	193,500	63,550	
Easthampton township	50	3,321	2,024	41	434	426	39	26	126	205	310,950	183,100	111,900	66,635	
Edgewater Park township	40	1,425	1,289	5	14	13			35	69	450,650	167,490	107,550	195,835	
Evesham township	151	10,139	6,619	41	134	1,389	313	179	786	786	1,193,850	501,750	299,400	81,105	
Florence township	73	4,229	2,184	48	665	435	71	184	357	385	606,410	313,000	208,975	81,105	
Hainesport township	25	1,618	1,099	2	136	100	28	94	103	56	211,125	116,895	66,500	32,345	
Lumberton township	61	7,492	4,444	33	910	680	85	229	619	492	795,100	470,830	259,900	112,307	
Mansfield township	134	13,524	6,267	113	736	2,690	284	1,786	665	883	1,387,575	841,730	490,840	171,365	
Medford township	73	7,426	4,243	34	1,178	649	143	292	302	490	788,350	385,600	198,900	127,704	
Moorestown township	37	5,681	4,032	113	283	528	13	42	265	350	1,422,176	677,671	381,900	131,200	
Mount Laurel township	139	11,502	7,790	101	1,312	752	99	387	588	800	1,838,855	784,480	435,150	252,723	
New Hanover township	43	3,999	1,931	32	326										



AGRICULTURE—NEW JERSEY

NUMBER OF FARMS, FARM ACREAGE, AND SPECIFIED FARM VALUES, BY COUNTIES AND MINOR CIVIL DIVISIONS: 1930—Continued

COUNTY AND MINOR CIVIL DIVISION	Number of farms April 1, 1930	ALL LAND IN FARMS, APRIL 1, 1930, CLASSIFIED ACCORDING TO USE IN 1929							SPECIFIED FARM VALUES, APRIL 1, 1930					
		All land in farms (acres)	Crop land			Pasture land			Wood-land not used for pasture (acres)	All other land in farms (acres)	Farm land and buildings (dollars)	All farm buildings (dollars)	Farmers' dwellings (dollars)	Farm implements and machinery (dollars)
			Crops harvested (acres)	Crop failure (acres)	Idle or fallow (acres)	Plow-able (acres)	Wood-land (acres)	All other (acres)						
<b>Burlington County—Continued.</b>														
North Hanover township.....	96	10,678	4,319	9	1,858	1,264	106	642	900	1,480	830,700	399,070	224,606	117,630
Pemberton township.....	78	12,705	6,230	26	1,389	416	77	690	1,807	2,070	1,543,370	662,950	368,050	151,740
Riverside township.....	4	45	41	1						3	17,300	12,800	9,800	1,000
Shamong township.....	67	5,675	1,821	61	1,142	198	59	55	1,320	1,019	317,750	162,123	103,100	30,640
Southampton township.....	105	11,317	6,708	33	1,280	1,138	25	1,160	622	351	877,255	462,605	226,780	118,955
Springfield township.....	125	15,519	7,894	39	922	1,496	228	2,664	852	424	1,386,470	966,465	490,980	300,940
Tabernacle township.....	58	6,585	2,302	75	1,001	162	10	43	1,196	1,796	391,195	142,200	80,600	33,990
Washington township.....	37	1,409	189	13	185	60	10	35	743	174	57,150	40,000	29,175	4,240
Westhampton township.....	46	5,796	2,971	43	954	911	81	209	247	380	592,780	216,105	104,300	81,089
Willingboro township.....	47	4,905	2,832	63	59	979	29	103	382	468	947,910	491,150	148,000	124,728
Woodland township.....	16	7,209	654		60	76			2,395	4,024	173,373	56,000	9,400	8,150
<b>Camden County.....</b>	<b>882</b>	<b>33,504</b>	<b>17,475</b>	<b>529</b>	<b>4,539</b>	<b>1,859</b>	<b>328</b>	<b>620</b>	<b>5,084</b>	<b>3,070</b>	<b>8,394,224</b>	<b>4,033,222</b>	<b>2,572,960</b>	<b>688,080</b>
Audubon borough.....	6	248	167	11	18	12	26			14	123,500	31,200	13,500	5,000
Barrington borough.....	5	268	174	9	25	28			20	12	95,000	21,600	14,600	5,300
Bellmawr borough.....	5	230	158		43	12			5	5	124,000	17,000	11,000	4,000
Berlin borough.....	14	444	164	11	149	14	75	8		23	73,800	39,100	29,300	3,350
Berlin township.....	10	237	127		65	5			15	15	58,200	28,700	20,100	3,500
Delaware township.....	84	6,297	3,619	36	532	752	117	239	573	429	1,492,650	680,462	318,725	128,871
Gloucester township.....	101	5,861	3,020	60	766	221	48	258	719	769	1,243,100	432,600	206,525	155,054
Haddon township.....	8	285	86		100	26			31	31	371,253	83,700	45,000	8,773
Lindenwold borough.....	4	26			10	5			1	22	67,400	25,800	7,000	4,550
Mount Ephraim borough.....	4	26			10	5			16	16	63,000	21,000	13,000	1,150
Pensauken township.....	19	1,433	925	12	161	21		6	98	209	804,000	226,900	86,000	51,350
Pine Hill borough.....	6	377	74		65	54	12		141	28	79,800	22,300	16,400	1,850
Runnemede borough.....	7	360	174	1	39	23			14	28	49,000	33,000	7,500	7,550
Somerdale borough.....	4	144	51		62	10			6	15	101,550	49,000	33,000	7,850
Stratford borough.....	5	419	142		37	180			6	15	29,725	16,150	13,000	3,170
Voorhees township.....	27	1,602	668	27	303	307		186	119	186	167,000	33,000	22,000	9,778
Waterford township.....	205	3,759	1,865	79	948		22	8	421	421	1,040,175	730,000	537,500	75,222
Winslow township.....	359	11,130	5,825	286	1,168	179	2	11	2,857	802	2,081,119	1,391,510	1,020,600	184,869
All other minor civil divs. (15).....	5	107	37		47	10			13	13	175,500	43,800	18,300	5,200
<b>Cape May County.....</b>	<b>393</b>	<b>29,897</b>	<b>7,018</b>	<b>574</b>	<b>4,211</b>	<b>1,802</b>	<b>487</b>	<b>712</b>	<b>6,256</b>	<b>3,455</b>	<b>2,649,185</b>	<b>1,436,180</b>	<b>913,197</b>	<b>250,975</b>
Dennis township.....	121	7,009	1,623	247	1,332	257	56	272	2,066	1,196	764,175	444,580	290,347	69,875
Lower township.....	101	7,131	2,375	73	1,454	256	171	114	1,173	1,315	952,300	462,900	278,200	90,975
Middle township.....	113	9,302	2,331	202	1,200	612	190	256	1,645	2,866	672,000	366,000	230,700	66,025
Upper township.....	48	6,455	689	52	225	77	50	70	1,404	3,888	280,710	162,650	112,950	28,500
<b>Cumberland County.....</b>	<b>2,587</b>	<b>197,826</b>	<b>57,970</b>	<b>2,132</b>	<b>11,018</b>	<b>7,151</b>	<b>1,131</b>	<b>2,857</b>	<b>22,121</b>	<b>23,766</b>	<b>20,148,382</b>	<b>11,366,870</b>	<b>6,349,827</b>	<b>2,038,799</b>
Bridgeton city.....	63	1,262	716	34	81	121	6	48	49	207	461,950	231,150	157,630	37,835
Commercial township.....	107	9,502	3,850	66	1,462	34	28	48	2,424	1,590	648,725	334,500	229,250	67,780
Deerfield township.....	118	4,126	2,084	511	221	119	27	81	638	425	650,300	334,050	232,450	85,750
Downs township.....	134	9,193	2,272	157	830	336	46	338	2,132	3,062	443,321	236,775	152,860	56,860
Greenwich township.....	127	12,054	4,851	241	1,626	277	21	126	1,893	3,019	823,509	387,141	325,800	92,136
Hopewell township.....	99	8,190	4,213	17	230	767	164	372	781	1,661	374,800	171,000	92,677	44,695
Landing township.....	211	15,096	9,963	140	598	1,604	219	317	1,194	1,061	1,708,127	911,064	421,800	278,616
Lawrence township.....	907	14,803	4,990	556	1,420	627	91	150	3,055	3,878	9,070,289	5,613,774	3,470,025	681,522
Maurice River township.....	151	10,392	4,331	119	1,558	246	55	131	2,361	1,370	784,700	369,450	235,860	129,650
Millville city.....	125	13,194	4,220	30	913	399	25	75	2,243	5,064	767,285	476,960	325,800	59,490
Stow Creek township.....	145	5,203	1,629	91	605	267	25	75	2,062	621	1,066,600	613,160	363,430	43,822
Stow Creek township.....	145	9,619	4,983	80	753	237	212	390	1,678	789	749,650	407,475	224,125	133,206
Upper Deerfield township.....	187	13,132	9,802	99	723	1,681	84	229	1,450	1,004	2,539,126	1,269,351	333,960	331,027
<b>Essex County.....</b>	<b>247</b>	<b>7,723</b>	<b>2,719</b>	<b>116</b>	<b>478</b>	<b>523</b>	<b>290</b>	<b>319</b>	<b>1,816</b>	<b>1,162</b>	<b>8,662,870</b>	<b>2,605,450</b>	<b>1,696,600</b>	<b>484,653</b>
Belleville town.....	5	65	60		2				1	2	220,000	58,200	13,300	16,600
Bloomfield town.....	22	461	344	15	20	27	4	7	27	17	1,305,000	225,650	147,000	77,091
Caldwell township.....	50	1,903	698	62	113	104	10	118	352	506	1,031,000	358,650	244,100	70,450
Cedar Grove township.....	18	344	195	16	14	34			46	29	564,000	238,500	116,700	30,400
Irington town.....	11	82	34		16				8	24	508,000	156,700	81,000	29,085
Livingston township.....	37	1,253	424	6	112	138	115	80	262	116	1,106,100	311,100	211,000	56,567
Maplewood township.....	5	18	13						5	5	193,000	87,600	33,000	2,100
Millburn township.....	14	1,183	74		10	388	2		590	140	392,500	105,200	72,000	20,475
Montclair town.....	6	66	28		13				15	15	602,000	105,060	45,000	14,000
North Caldwell borough.....	6	563	149		20	13	17		345	16	481,600	155,050	96,500	33,175
Nutley town.....	12	75	54		2				4	15	293,500	114,300	70,700	16,095
Roseland borough.....	11	486	244	7	14	34	88		45	54	343,000	107,700	54,500	5,530
Verona borough.....	4	97	63		5				12	2	147,500	31,600	18,300	2,250
West Caldwell borough.....	18	752	261	10	152	27	54	84	63	71	617,270	222,879	145,000	40,535
West Orange town.....	17	205	67		6	20			65	47	377,000	243,900	153,000	3,590
All other minor civil divs. (7).....	5	110	11		17				2	80	191,400	93,400	37,500	4,700
<b>Gloucester County.....</b>	<b>2,347</b>	<b>121,369</b>	<b>61,858</b>	<b>2,802</b>	<b>12,135</b>	<b>6,421</b>	<b>1,390</b>	<b>3,576</b>	<b>16,550</b>	<b>16,637</b>	<b>16,645,491</b>	<b>8,298,012</b>	<b>5,931,606</b>	<b>2,238,822</b>
Clayton borough.....	76	3,095	1,442	97	132	169	14	51	566	634	860,286	342,136	242,900	59,855
Deptford township.....	137	5,853	2,875	99	878	259	107	329	618	788	1,699,600	786,513	462,350	161,164
East Greenwich township.....	164	8,732	4,778	144	1,084	256	43	403	859	1,180	1,304,400	735,750	461,825	167,337
Elk township.....	167	8,084	4,493	231	901	190	89	29	1,230	841	1,071,300	697,760	514,235	146,330
Franklin township.....	428	14,861	5,779	224	2,092	178	32	31	3,561	2,660	2,463,160	1,458,650	1,106,600	201,860
Glassboro borough.....	61	2,905	1,740	118	169	63	8	46	64	283	995,600	281,450	188,450	72,867
Greenwich township.....	27	1,374	777	92	134									

AGRICULTURE—NEW JERSEY

NUMBER OF FARMS, FARM ACREAGE, AND SPECIFIED FARM VALUES, BY COUNTIES AND MINOR CIVIL DIVISIONS: 1930—Continued

COUNTY AND MINOR CIVIL DIVISION	Number of farms April 1, 1930	ALL LAND IN FARMS, APRIL 1, 1930, CLASSIFIED ACCORDING TO USE IN 1929								SPECIFIED FARM VALUES, APRIL 1, 1930				
		All land in farms (acres)	Crop land			Pasture land			Wood-land not used for pasture (acres)	All other land in farms (acres)	Farm land and buildings (dollars)	All farm buildings (dollars)	Farmers' dwellings (dollars)	Farm implements and machinery (dollars)
			Crops harvested (acres)	Crop failure (acres)	Idle or fallow (acres)	Plow-able (acres)	Wood-land (acres)	All other (acres)						
<b>Gloucester County—Continued.</b>														
Logan township.....	150	10,303	5,406	336	596	610	245	287	410	2,413	1,009,755	505,375	287,200	176,105
Mantua township.....	131	6,063	2,952	177	696	584	114	130	482	928	1,186,240	603,150	366,800	131,110
Monroe township.....	314	11,763	4,794	340	1,260	1,777	200	46	3,477	1,479	1,807,575	1,027,950	701,350	151,370
South Harrison township.....	86	8,069	3,668	127	1,055	1,339	108	283	833	656	685,000	312,650	164,600	121,226
Washington township.....	158	10,272	5,861	78	1,285	390	70	335	1,243	1,010	1,555,100	681,900	382,600	204,327
West Deptford township.....	96	5,652	2,876	109	319	387	16	58	295	1,592	908,525	329,888	206,071	52,603
Woolwich township.....	177	13,049	7,755	206	1,084	518	107	1,036	1,146	1,197	1,691,650	788,075	458,550	294,900
<b>Hudson County.....</b>														
North Bergen township.....	4	29	15	1						13	260,800	49,600	18,000	13,000
Secaucus town.....	69	404	150	7	93				128	24	1,850,850	620,600	341,900	302,825
All other minor civil divs. (10).....	3	22	12			10					63,000	4,700	2,950	2,050
<b>Hunterdon County.....</b>														
Alexandria township.....	155	12,525	5,536	214	1,609	1,018	276	452	855	2,235	980,720	507,020	262,780	171,885
Bethlehem township.....	102	8,027	3,542	6	1,305	920	341	414	1,137	862	624,180	389,850	186,800	84,905
Clinton township.....	180	17,403	8,245	154	1,729	2,951	478	1,584	1,320	989	2,285,960	1,401,880	724,550	228,775
Delaware township.....	329	19,631	7,630	341	3,990	2,528	571	950	2,351	1,130	2,009,150	1,315,050	739,000	252,835
East Amwell township.....	164	13,972	7,793	190	1,312	1,365	515	1,028	1,269	704	1,281,200	632,330	452,400	186,360
Franklin township.....	140	10,805	4,808	71	772	1,155	310	1,042	894	958	893,270	529,775	304,150	159,199
Holland township.....	125	10,855	4,062	60	672	862	295	1,976	1,069	479	758,500	391,525	222,750	106,167
Kingwood township.....	236	18,014	6,972	484	4,477	2,127	789	600	1,416	1,149	1,300,450	920,240	499,550	196,958
Lebanon township.....	138	12,787	3,745	60	2,340	1,926	721	779	2,196	1,012	1,060,960	654,100	374,550	124,004
Raritan township.....	355	20,080	10,460	324	3,719	1,679	397	1,332	1,174	1,005	2,545,300	1,881,235	902,880	321,721
Readington township.....	329	23,350	11,174	491	4,278	3,492	107	1,144	967	1,607	2,511,765	1,558,222	964,394	225,132
Tewksbury township.....	104	13,274	5,657	107	2,679	1,529	247	641	1,578	666	1,090,250	768,350	398,600	138,162
Union township.....	87	10,043	3,346	76	2,460	986	126	1,099	732	1,278	761,000	433,825	226,335	67,000
West Amwell township.....	118	10,198	3,730	54	2,136	748	832	317	1,017	1,374	740,250	437,200	246,200	71,950
<b>Mercer County.....</b>														
East Windsor township.....	102	8,511	5,428	82	755	716	61	324	843	301	1,271,650	540,400	307,300	163,886
Ewing township.....	82	4,261	2,093	22	419	985	110	185	97	350	1,548,000	669,500	247,500	80,007
Hamilton township.....	215	12,829	5,968	456	2,071	2,029	231	340	882	823	2,323,730	1,006,625	604,850	190,390
Hopewell township.....	307	30,089	13,800	244	6,083	2,012	717	2,890	2,936	1,397	3,250,660	1,559,675	955,900	306,345
Lawrence township.....	111	8,983	4,129	46	933	909	222	1,162	605	967	2,388,150	988,800	520,100	146,448
Princeton township.....	46	3,901	1,327	52	491	731	4	181	623	492	1,442,585	667,335	411,185	54,610
Trenton city.....	8	569	225		52	73	2	20	22	175	1,711,125	72,400	18,000	16,000
Washington township.....	150	11,635	7,066	23	1,112	896	66	352	1,324	806	1,479,800	858,100	600,900	152,862
West Windsor township.....	134	12,302	7,624	390	1,235	870	432	321	879	561	1,948,065	782,500	493,000	225,890
<b>Middlesex County.....</b>														
Cranbury township.....	84	6,932	4,921	55	393	591	45	45	456	426	1,280,450	659,810	402,700	128,595
East Brunswick township.....	140	5,268	2,785	65	262	374	72	222	1,035	453	1,531,800	722,250	492,500	120,435
Madison township.....	146	8,621	3,248	67	1,088	687	103	161	2,321	946	1,336,050	650,775	405,500	128,390
Monroe township.....	237	17,933	9,971	154	1,574	1,528	231	252	2,410	1,813	3,011,601	1,574,907	797,927	308,295
New Brunswick city.....	5	774	212		123	69			136	136	1,407,000	81,200	17,000	44,300
North Brunswick township.....	41	1,945	752	64	356	216	79	178	193	107	492,100	222,550	145,300	21,250
Piscataway township.....	92	4,156	2,426	74	651	236	50	203	238	276	1,596,691	807,610	512,050	89,978
Plainsboro township.....	43	6,219	4,173	18	262	713	47	34	778	254	1,351,300	895,900	197,800	226,177
Raritan township.....	60	2,453	995	34	694	210	51	107	174	278	1,454,450	703,750	306,000	121,660
Sayreville borough.....	4	112	54		4	3			32	15	26,200	12,900	11,200	1,400
South Brunswick township.....	195	14,602	8,173	155	1,312	1,325	284	376	1,875	902	2,475,304	1,123,964	708,134	206,760
South Plainfield borough.....	13	409	270	9	80	17	6		11	16	285,500	111,000	60,500	13,725
Woodbridge township.....	32	1,812	713	36	240	385	21	125	168	121	1,263,800	224,500	96,000	47,175
All other minor civil divs. (4).....	4	61	15			42	1			3	43,500	18,800	11,000	2,450
<b>Monmouth County.....</b>														
Atlantic township.....	150	13,072	6,114	149	1,062	1,730	134	783	2,110	990	2,215,700	983,770	646,550	143,800
Brielle borough.....	5	136	46		5	40			25	20	185,450	65,950	26,750	8,000
Eaton town borough.....	38	1,257	413	24	282	173	15	16	293	72	581,700	221,700	128,100	36,900
Freehold township.....	241	16,301	9,168	222	1,281	1,329	724	312	1,811	1,454	2,679,100	1,202,875	724,190	245,892
Holmdel township.....	133	9,862	5,276	44	1,365	567	25	177	1,238	1,170	2,678,828	1,230,660	589,200	236,080
Howell township.....	309	15,274	5,521	190	1,083	1,704	245	174	4,049	1,708	3,066,800	1,707,050	1,114,740	233,905
Little Silver borough.....	16	577	413	3	32	17	3		92	3	579,343	274,543	67,700	19,610
Manasquan township.....	230	14,121	9,502	189	947	456	896	373	672	1,086	2,308,700	1,265,475	831,350	212,672
Manasquan borough.....	3	34	10		2	2			22	22	81,850	36,000	5,000	2,000
Marlboro township.....	178	13,559	6,845	273	1,070	923	28	452	2,097	1,869	2,925,700	1,139,900	653,100	185,160
Matawan township.....	65	1,882	1,008	34	142	105	189	32	165	266	654,600	271,000	203,000	13,800
Middletown township.....	157	16,369	8,117	283	472	787	183	520	885	2,143	4,390,941	2,108,712	646,800	267,501
Milstone township.....	179	17,583	8,204	1	3,240	1,650	83	144	3,214	1,047	1,935,900	985,500	660,500	236,750
Neptune township.....	23	907	327	24	230	53	38	33	62	150	416,600	147,100	112,600	28,525
Ocean township.....	16	1,129	774	35	41	134	11	17	90	27	705,500	340,500	104,200	11,850
Oceanport borough.....	5	353	149		161	19	3	15	55	11	208,000	63,500	47,200	6,060
Raritan township.....	66	2,108	1,329	14	256	26			208	218	841,100	420,700	254,500	49,725
Shrewsbury borough.....	6	1,086	309		16	599			112	112	361,850	136,000	86,000	10,000
Shrewsbury township.....	35	1,539	692	28	274	199	21	36	181	234	513,050	237,900	137,500	39,200

1 Carteret and South River boroughs, and Perth Amboy and South Amboy cities.

# AGRICULTURE—NEW JERSEY

409

## NUMBER OF FARMS, FARM ACREAGE, AND SPECIFIED FARM VALUES, BY COUNTIES AND MINOR CIVIL DIVISIONS: 1930—Continued

COUNTY AND MINOR CIVIL DIVISION	Number of farms April 1, 1930	ALL LAND IN FARMS, APRIL 1, 1930, CLASSIFIED ACCORDING TO USE IN 1929								SPECIFIED FARM VALUES, APRIL 1, 1930				
		All land in farms (acres)	Crop land			Pasture land			Wood-land not used for pasture (acres)	All other land in farms (acres)	Farm land and buildings (dollars)	All farm buildings (dollars)	Farmers' dwellings (dollars)	Farm implements and machinery (dollars)
			Crops harvested (acres)	Crop fallure (acres)	Idle or fallow (acres)	Plow-able (acres)	Wood-land (acres)	All other (acres)						
<b>Monmouth County—Continued</b>														
Spring Lake Heights borough.....	3	36	29		7						20,400	5,700	4,100	450
Upper Freehold township.....	227	26,811	14,067	37	3,045	2,163	208	263	1,631	5,195	2,556,980	1,642,100	974,950	385,545
Wall township.....	106	5,883	1,855	64	325	455	110	340	2,101	633	1,528,850	721,300	421,100	115,782
West Long Branch borough.....	21	416	228		71	72	2	6	10	27	280,650	135,300	72,600	15,200
All other minor civil divs. (17).....	6	83	36						8	39	81,000	38,400	16,000	4,175
<b>Morris County.....</b>	<b>1,128</b>	<b>98,581</b>	<b>27,712</b>	<b>632</b>	<b>10,796</b>	<b>11,306</b>	<b>4,289</b>	<b>5,625</b>	<b>25,691</b>	<b>11,530</b>	<b>21,387,098</b>	<b>10,778,846</b>	<b>5,587,796</b>	<b>1,362,500</b>
Boonton township.....	10	612	268		38	20	157	44	50	37	141,000	65,100	30,500	6,050
Butler borough.....	9	115	34	1	6	13	13	27	19	19	77,600	57,400	41,000	3,350
Chatham township.....	23	1,057	392	55	230	28	21	116	126	89	405,825	231,225	111,116	80,064
Chester township.....	78	10,317	3,146	10	1,404	1,275	326	542	2,310	1,304	1,624,171	891,876	384,500	95,324
Denville township.....	38	1,931	514	13	298	83	62	42	792	167	546,100	321,500	163,300	25,520
East Hanover township.....	41	1,915	524	32	306	253	177	93	168	362	885,700	524,300	253,700	25,770
Florham Park borough.....	15	2,135	494	12	770	247	2	1	205	464	1,143,000	754,750	178,000	40,805
Hanover township.....	20	938	172	9	176	241	22	15	116	187	278,200	117,400	70,250	7,180
Harding township.....	05	6,773	2,075	49	644	988	237	227	1,024	1,529	1,458,270	618,900	283,500	96,299
Jefferson township.....	41	4,000	477	27	268	237	15	243	1,908	825	337,140	235,200	141,600	14,330
Kinnelon borough.....	17	5,691	200	10	43	43	128	192	4,802	266	1,120,400	212,100	90,800	13,835
Lincoln Park borough.....	30	1,371	385	36	167	56	8	3	292	434	493,500	229,400	132,000	32,450
Madison borough.....	8	221	153		32	2	2				165,000	43,000	31,000	1,000
Mendham township.....	50	6,553	1,925	38	869	807	81	244	2,638	551	2,390,570	1,378,570	587,700	129,781
Mine Hill township.....	9	193	35		8	73	41		25	11	82,500	51,500	43,400	5,025
Montville township.....	62	3,657	1,527	33	299	535	41	30	894	298	1,184,000	401,700	210,300	95,675
Morris township.....	37	2,688	866	16	108	339	84	209	839	187	1,490,200	791,900	367,000	74,611
Mount Olive township.....	91	9,244	2,901	10	566	1,513	812	1,456	530	890,300	472,850	275,100	70,850	
Parsippany-Troy Hills township.....	67	5,828	2,215	62	337	468	180	411	1,338	817	1,670,875	702,725	378,900	228,590
Passaic township.....	35	2,281	571	34	465	335	125	25	330	396	698,500	273,000	150,000	29,279
Pequanock township.....	30	1,158	347	29	329	145	69	47	96	96	666,500	248,350	170,500	25,283
Randolph township.....	108	6,124	1,666	38	687	740	655	373	1,545	420	1,816,770	704,100	418,400	86,240
Riverdale borough.....	4	160	36	4	28	70	20		3		33,300	19,500	13,000	2,550
Rockaway township.....	48	4,798	804	10	299	657	773	108	2,119	28	372,500	209,100	126,700	19,600
Roxbury township.....	35	2,815	879	10	244	405	56	234	700	287	396,320	250,300	161,700	42,590
Washington township.....	166	16,101	5,161	94	2,230	1,708	1,192	943	2,618	2,260	1,734,950	1,046,900	544,820	173,620
All other minor civil divs. (6).....	3	5	6								50,400	40,000	10,000	3,200
<b>Ocean County<sup>1</sup>.....</b>	<b>630</b>	<b>30,288</b>	<b>8,154</b>	<b>288</b>	<b>3,799</b>	<b>3,000</b>	<b>502</b>	<b>1,105</b>	<b>8,144</b>	<b>5,316</b>	<b>5,361,285</b>	<b>2,954,540</b>	<b>1,873,875</b>	<b>298,818</b>
Berkeley township.....	10	1,267	160		198	103	20	140	299	247	256,275	84,775	38,500	11,000
Briek township.....	77	2,142	617	67	116	437	35	15	647	206	540,600	331,925	251,100	22,585
Dover township.....	148	2,872	214	25	411	609	57	139	768	649	1,488,850	818,150	490,800	42,103
Eagleswood township.....	3	996	206		328	88	75	75	140	84	64,000	18,000	14,500	4,000
Jackson township.....	174	8,363	2,068	46	954	837	73	58	3,282	1,045	1,294,000	786,900	517,650	95,290
Lacey township.....	8	773	98	3	288	122	52	27	110	73	96,470	45,340	24,550	4,216
Lakewood township.....	69	829	214	23	85	49	9	15	215	219	704,650	422,875	250,100	93,287
Little Egg Harbor township.....	24	1,235	216	44	177	64			256	478	88,700	60,790	25,550	8,627
Manchester township.....	17	1,369	262	3	108	48			328	620	147,800	86,725	45,900	13,225
Ocean township.....	7	191	15	9	15	12	13	46	3	78	36,000	21,000	13,300	550
Plumsted township.....	64	7,925	3,225	23	688	562	161	590	1,424	1,212	418,440	206,800	104,875	51,355
Stafford township.....	20	1,747	659	15	270	39	7		560	197	172,000	77,500	48,500	10,950
Union township.....	9	679	200		161				12	206	44,000	24,450	8,550	650
<b>Passaic County.....</b>	<b>412</b>	<b>12,157</b>	<b>4,048</b>	<b>119</b>	<b>922</b>	<b>1,459</b>	<b>1,124</b>	<b>608</b>	<b>1,488</b>	<b>2,369</b>	<b>8,747,646</b>	<b>3,199,838</b>	<b>1,861,500</b>	<b>512,018</b>
Bloomfield borough.....	18	504	11	3	48	20	85		65	272	141,700	75,100	60,500	3,665
Clifton city.....	105	1,316	814	35	93	127		8	42	197	3,195,600	946,550	522,100	247,412
Little Falls township.....	7	61	44		4	1			4	8	93,000	47,500	36,000	4,230
North Haledon borough.....	40	407	147	4	25	64	60	18	11	80	806,996	237,088	144,400	19,599
Totowa borough.....	23	559	51		48	152	132	64	21	91	355,000	151,100	83,300	18,000
Wayne township.....	169	6,284	2,262	73	486	722	602	306	556	1,277	3,694,350	1,444,100	812,600	182,940
West Milford township.....	39	2,722	566	2	214	304	228	188	778	442	435,500	182,650	112,100	21,372
West Paterson borough.....	5	110	39	2	4	35	9	16	3	3	120,500	46,500	30,500	10,200
All other minor civil divs. (8).....	6	194	114			34	8	10	9	19	205,000	69,250	50,000	4,600
<b>Salem County.....</b>	<b>1,428</b>	<b>128,006</b>	<b>64,186</b>	<b>894</b>	<b>7,123</b>	<b>19,064</b>	<b>1,326</b>	<b>6,062</b>	<b>12,387</b>	<b>16,965</b>	<b>10,845,771</b>	<b>5,394,852</b>	<b>2,848,758</b>	<b>1,665,175</b>
Alloway township.....	146	12,789	5,746	40	1,649	841	156	1,656	1,719	982	846,875	378,750	198,400	150,555
Elmhurst township.....	45	4,724	2,234	12	14	555	19	67	79	1,444	413,250	205,700	123,000	43,280
Lower Alloways Creek township.....	113	10,362	4,800	123	613	1,047	108	852	660	2,659	663,700	329,700	163,150	102,500
Lower Penns Neck township.....	58	6,536	2,644	36	292	652	27	666	121	2,086	409,100	197,300	120,400	37,655
Mannington township.....	151	18,406	9,951	102	867	4,191	163	924	571	2,337	1,631,875	798,825	435,070	265,743
Oldmans township.....	94	8,732	4,354	77	532	305	56	261	1,316	667	667,326	336,700	185,900	118,632
Pilesgrove township.....	219	20,346	10,945	110	1,325	3,643	218	1,768	817	1,523	1,784,700	859,808	406,150	271,170
Pittsgrove township.....	186	11,752	5,373	215	879	1,722	156	145	2,780	502	1,351,050	735,200	393,950	183,540
Quinton township.....	75	6,907	3,220	30	264	1,308	91	232	540	1,122	824,670	271,150	156,100	73,375
Upper Penns Neck township.....	64	5,444	2,417	56	120	624	125	151	419	1,532	305,675	153,680	79,138	3,800
Upper Pittsgrove township.....	277	22,108	12,502	87	565	3,376	207	530	3,385	1,455	2,218,550	1,064,150	597,800	338,042

<sup>1</sup> Chatham, Netcong, Rockaway, and Wharton boroughs; and Dover town.

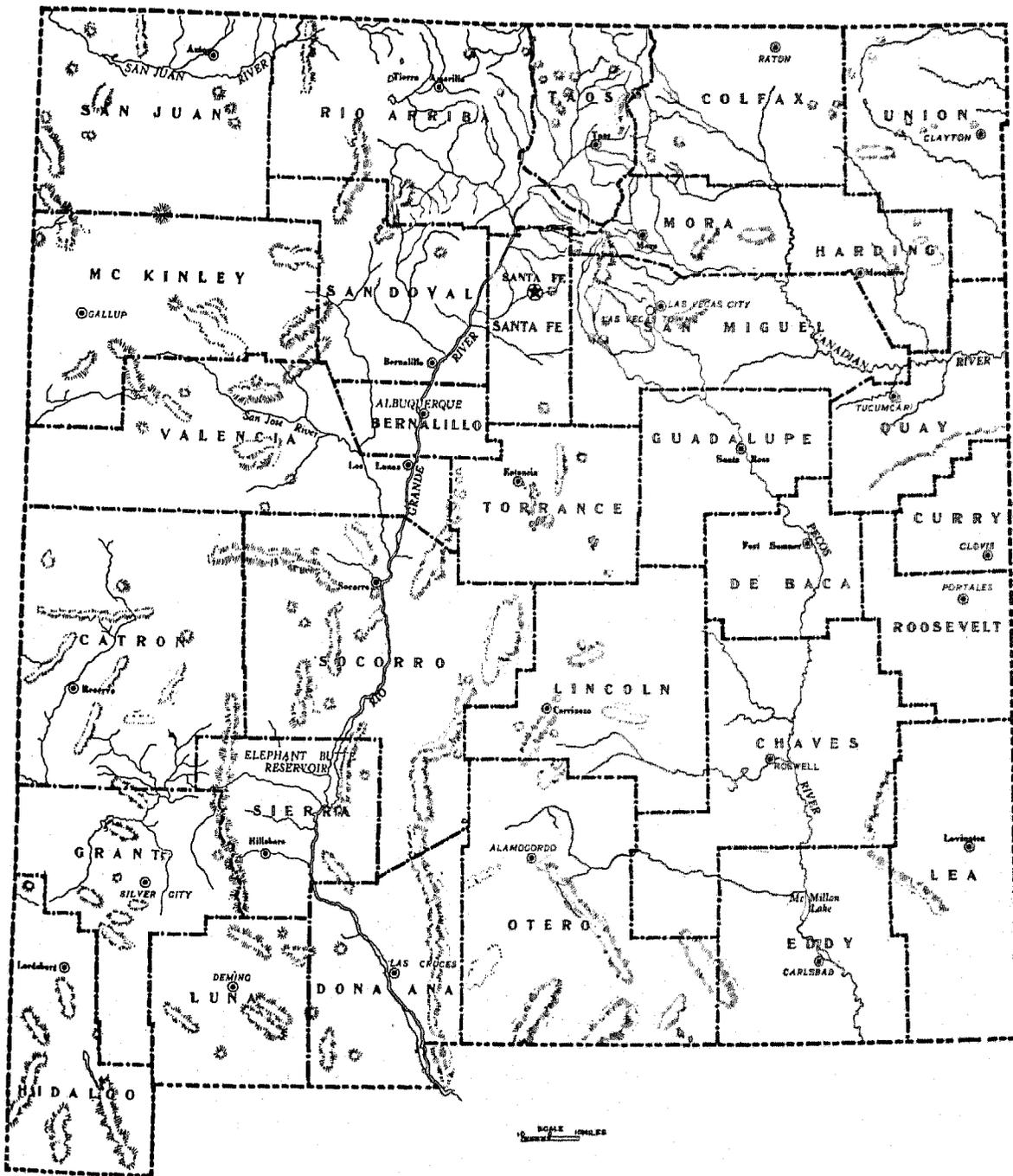
<sup>2</sup> No farms in Long Beach township.

NUMBER OF FARMS, FARM ACREAGE, AND SPECIFIED FARM VALUES, BY COUNTIES AND MINOR CIVIL DIVISIONS: 1930—Continued

COUNTY AND MINOR CIVIL DIVISION	Number of farms April 1, 1930	ALL LAND IN FARMS, APRIL 1, 1930, CLASSIFIED ACCORDING TO USE IN 1929								SPECIFIED FARM VALUES, APRIL 1, 1930				
		All land in farms (acres)	Crop land			Pasture land			Wood-land not used for pasture (acres)	All other land in farms (acres)	Farm land and buildings (dollars)	All farm buildings (dollars)	Farmers' dwellings (dollars)	Farm implements and machinery (dollars)
			Crops harvested (acres)	Crop failure (acres)	Idle or fallow (acres)	Plow-able (acres)	Wood-land (acres)	All other (acres)						
<b>Somerset County</b> .....	<b>1,258</b>	<b>99,187</b>	<b>45,185</b>	<b>1,426</b>	<b>16,812</b>	<b>9,954</b>	<b>1,999</b>	<b>8,942</b>	<b>8,161</b>	<b>8,660</b>	<b>20,348,877</b>	<b>11,189,041</b>	<b>6,109,592</b>	<b>1,521,556</b>
Bedminster township.....	27	3,059	1,491	18	418	487	80	443	91	131	477,100	290,800	179,000	36,949
Bernards township.....	69	6,054	2,388	130	1,045	812	310	268	749	352	1,887,287	872,587	417,833	139,702
Bernardsville borough.....	12	1,456	490	25	112	261	2	10	434	121	680,500	322,450	89,100	26,700
Branchburg township.....	94	9,238	5,176	27	813	1,033	53	1,306	188	612	1,208,100	696,700	348,500	170,225
Bridgewater township.....	139	8,371	3,458	34	888	1,284	161	591	1,125	1,150	2,237,300	1,216,350	704,950	120,530
Far Hills borough.....	12	2,042	706	12	168	385	.....	60	587	144	768,100	348,000	49,000	17,850
Hillsboro township.....	275	19,312	9,592	419	3,433	1,689	322	941	1,170	1,746	4,702,675	2,374,300	1,530,100	311,857
Hillsboro township.....	252	25,660	11,474	194	6,353	1,688	350	2,179	807	2,615	3,589,258	2,197,800	1,046,400	304,337
Montgomery township.....	169	15,370	7,742	479	2,102	1,745	376	742	990	1,194	1,814,927	1,055,854	614,139	183,696
North Plainfield township.....	35	802	205	26	136	72	10	39	206	108	572,100	307,600	109,500	25,216
Peapack-Gladstone borough.....	7	846	413	.....	164	207	29	.....	21	12	113,850	42,000	22,500	9,276
Warren township.....	190	8,957	2,068	62	1,479	361	356	363	1,793	475	2,297,700	1,465,100	926,500	175,220
<b>Sussex County</b> .....	<b>1,155</b>	<b>165,039</b>	<b>53,092</b>	<b>474</b>	<b>11,613</b>	<b>36,582</b>	<b>11,994</b>	<b>18,911</b>	<b>18,897</b>	<b>14,008</b>	<b>11,723,650</b>	<b>7,281,115</b>	<b>3,777,150</b>	<b>1,355,601</b>
Andover township.....	68	11,046	2,935	18	1,581	2,314	670	549	1,504	1,475	885,000	471,900	253,600	98,845
Byram township.....	4	663	40	.....	89	.....	.....	30	483	21	32,000	18,500	11,000	1,700
Frankford township.....	98	14,269	5,379	8	466	2,069	1,096	4,009	789	453	1,181,700	794,070	379,700	129,080
Fredon township.....	44	7,879	2,733	1	136	1,989	649	375	502	1,494	549,000	410,500	215,000	82,737
Green township.....	66	9,503	3,594	11	632	1,070	588	1,726	1,484	1,458	740,700	481,750	232,600	100,440
Hampton township.....	50	8,818	2,832	25	427	1,871	899	1,180	455	1,129	634,000	392,220	190,500	75,497
Hardyston township.....	76	10,462	4,186	9	170	2,404	1,257	964	850	622	803,700	419,000	241,000	129,499
Lafayette township.....	65	8,567	3,605	2	201	2,182	573	1,155	538	221	637,050	403,100	187,550	76,420
Montague township.....	75	8,442	2,183	47	1,135	1,063	635	630	2,106	657	627,200	373,525	234,800	67,660
Newton town.....	13	800	368	.....	15	62	108	205	2	40	189,900	115,050	64,400	29,760
Sandyston township.....	67	8,850	2,283	16	220	2,775	302	650	1,764	840	422,900	285,700	161,700	61,660
Sparta township.....	65	7,547	2,664	.....	316	1,594	1,076	843	670	384	608,350	447,500	252,350	70,429
Stillwater township.....	70	11,411	2,331	43	889	2,484	962	1,256	2,384	1,032	616,100	376,800	184,800	88,300
Vernon township.....	94	15,098	4,941	195	1,614	2,831	1,350	1,543	1,656	968	972,100	621,850	307,050	73,054
Walpack township.....	30	6,194	950	.....	429	639	210	490	1,214	1,343	327,000	203,500	106,000	38,415
Wantage township.....	270	36,490	12,138	99	3,203	11,215	1,619	3,351	1,996	2,869	2,414,950	1,437,850	784,700	232,125
<b>Union County</b> .....	<b>295</b>	<b>6,530</b>	<b>3,108</b>	<b>183</b>	<b>421</b>	<b>1,025</b>	<b>164</b>	<b>90</b>	<b>784</b>	<b>732</b>	<b>10,729,416</b>	<b>4,152,991</b>	<b>1,351,650</b>	<b>446,077</b>
Clark township.....	22	594	290	19	73	71	11	21	47	62	223,700	79,900	57,300	14,525
Cranford township.....	8	72	41	5	1	6	.....	.....	13	6	60,700	17,100	9,500	14,260
Elizabeth city.....	4	15	.....	.....	.....	13	.....	.....	.....	.....	62,000	13,000	9,000	1,660
Hillside township.....	12	417	302	2	.....	103	.....	.....	.....	10	1,097,800	202,200	55,200	82,360
Kenilworth borough.....	3	12	6	.....	.....	.....	.....	4	.....	2	64,400	36,400	12,000	1,500
Linden city.....	10	531	150	17	33	262	.....	100	29	29	236,700	60,600	39,600	5,250
Mountainside borough.....	11	366	186	22	.....	34	3	2	60	49	464,000	248,600	92,000	22,761
New Providence borough.....	22	467	318	.....	21	11	.....	.....	68	49	1,913,341	1,435,091	163,300	22,700
New Providence township.....	13	361	65	.....	19	61	.....	.....	87	129	374,750	148,450	65,200	10,385
Rahway city.....	6	26	11	.....	8	.....	.....	.....	7	52	52,000	20,500	8,000	245
Scotch Plains township.....	35	1,144	469	69	78	186	88	39	101	114	680,800	236,500	142,800	48,700
Springfield township.....	35	768	519	24	23	66	8	2	81	55	1,952,550	485,500	235,000	85,535
Summit city.....	14	162	91	4	21	8	2	3	24	9	673,000	321,200	36,800	67,400
Union township.....	70	1,197	599	16	40	210	72	19	63	188	2,346,675	645,050	312,100	94,210
Westfield town.....	14	387	66	5	104	59	.....	.....	140	13	416,000	147,000	94,850	8,926
All other minor civil divs. (5) <sup>1</sup> .....	6	21	5	.....	.....	8	.....	.....	8	8	112,000	50,000	19,000	11,700
<b>Warren County</b> .....	<b>1,311</b>	<b>181,698</b>	<b>55,069</b>	<b>1,018</b>	<b>9,823</b>	<b>25,745</b>	<b>5,884</b>	<b>11,182</b>	<b>13,751</b>	<b>9,223</b>	<b>9,286,178</b>	<b>5,223,192</b>	<b>2,738,850</b>	<b>1,476,309</b>
Allamuchy township.....	69	6,545	2,616	74	242	1,385	425	695	877	231	491,900	262,250	139,600	53,575
Blairstown township.....	95	11,877	3,978	63	396	2,420	644	1,895	1,109	1,172	596,600	400,700	216,800	92,560
Franklin township.....	66	7,423	3,890	12	882	1,232	180	321	601	325	475,950	246,000	104,660	169,550
Frelighuysen township.....	88	11,766	3,831	5	437	3,067	624	1,865	1,102	815	548,000	338,500	176,450	77,370
Greenwich township.....	46	4,890	3,618	20	216	416	145	37	91	311	532,250	267,400	144,475	136,050
Hardwick township.....	41	4,637	1,207	19	269	1,128	259	533	333	233	174,810	112,100	63,900	22,975
Harmony township.....	97	9,447	4,623	43	163	1,911	408	1,081	885	333	596,300	306,150	158,350	118,500
Hope township.....	81	10,072	3,394	59	1,813	2,232	529	363	1,339	433	569,450	400,150	184,600	75,525
Independence township.....	119	9,908	3,679	8	432	1,625	594	656	2,231	1,283	929,260	424,600	216,450	96,525
Knowlton township.....	57	8,787	3,809	168	729	2,269	455	578	487	292	397,200	259,950	141,000	75,480
Liberty township.....	67	4,144	1,296	60	590	981	191	273	232	528	322,640	162,400	76,200	32,757
Lopatcong township.....	36	3,482	2,190	29	302	547	50	95	99	170	397,000	201,000	122,600	49,300
Mansfield township.....	110	10,999	4,377	80	1,034	1,743	345	1,300	1,666	445	809,400	534,550	313,600	128,500
Oxford township.....	18	1,393	596	9	64	243	32	167	110	232	116,000	63,400	37,100	18,620
Pahaquarry township.....	12	1,735	228	4	437	262	300	85	325	94	80,550	47,300	23,600	7,688
Pohatcong township.....	65	5,811	3,504	115	517	1,522	145	239	395	344	612,525	240,000	121,700	110,520
Washington township.....	83	7,066	3,823	116	263	1,490	363	323	225	463	699,393	394,242	218,675	121,165
White township.....	131	12,675	5,110	124	1,017	2,225	316	696	1,168	1,419	901,450	562,500	279,100	148,699

<sup>1</sup> Fanwood, Garwood, Roselle, and Roselle Park boroughs; and Plainfield city.

NEW MEXICO  
COUNTIES, PRINCIPAL CITIES, RIVERS, AND MOUNTAINS



NUMBER OF FARMS, FARM ACREAGE, AND SPECIFIED FARM VALUES, BY COUNTIES AND MINOR CIVIL DIVISIONS: 1930

COUNTY AND MINOR CIVIL DIVISION	Number of farms April 1, 1930	ALL LAND IN FARMS, APRIL 1, 1930, CLASSIFIED ACCORDING TO USE IN 1929									SPECIFIED FARM VALUES, APRIL 1, 1930			
		All land in farms (acres)	Crop land			Pasture land			Wood-land not used for pas-ture (acres)	All other land in farms (acres)	Farm land and buildings (dollars)	All farm buildings (dollars)	Farmers' dwellings (dollars)	Farm imple-ments and ma-chinery (dollars)
			Crops har-vested (acres)	Crop fail-ure (acres)	Idle or fallow (acres)	Plow-able (acres)	Wood-land (acres)	All other (acres)						
<b>THE STATE</b> .....	<b>31,404</b>	<b>80,822,084</b>	<b>1,493,898</b>	<b>96,108</b>	<b>297,084</b>	<b>3,199,497</b>	<b>1,782,177</b>	<b>23,543,551</b>	<b>65,987</b>	<b>462,682</b>	<b>207,859,492</b>	<b>27,136,284</b>	<b>16,518,597</b>	<b>12,996,787</b>
<b>Bernalillo County</b> .....	<b>1,948</b>	<b>64,876</b>	<b>17,865</b>	<b>1,182</b>	<b>1,993</b>	<b>7,794</b>	<b>90,653</b>	<b>32,110</b>	<b>1,393</b>	<b>1,956</b>	<b>5,155,594</b>	<b>1,254,484</b>	<b>890,388</b>	<b>353,883</b>
Prec. 1, San Jose.....	28	2,210	416	90	107	1,448		88		90	208,920	47,600	35,950	8,745
Prec. 2, Del Rio.....	41	519	310	8	45	20		70		66	158,975	45,600	38,100	8,985
Prec. 3, Alameda.....	153	26,132	1,842	199	382	245	388	22,605	48	363	694,863	86,050	60,720	41,264
Prec. 4, Ranchos de Albuquerque	125	3,012	1,512	137	69	92	656	234	171	141	660,430	176,028	129,475	44,620
Prec. 6, Las Padillas.....	171	2,194	1,285	90	211	25	51	199	53	177	223,363	21,840	13,970	37,922
Prec. 7, San Antonio.....	28	2,186	340		160	299	898		461	38	19,155	4,775	3,300	910
Prec. 8, Los Griegos.....	117	1,675	862	56	33	112	101	289		212	738,350	260,685	198,340	42,355
Prec. 9, Ranchos de Arisoco.....	65	1,327	491	80	241	50		435		30	360,775	77,320	66,285	14,668
Prec. 10, Escobosa.....	60	9,137	2,187		2	639	6,140	19	105	65	77,185	12,175	8,705	12,261
Prec. 11, Pajarito.....	78	2,976	894	76	1	187	114	1,063		41	468,700	89,575	72,205	17,975
Prec. 13, Old Albuquerque.....	8	168	136	2		11				19	83,800	24,500	17,100	18,732
Prec. 14, San Ignacio.....	22	1,678	69	12		109		1,462		26	16,140	9,595	6,325	1,864
Prec. 16, Sadilla.....	53	9,189	1,909	103	455	986	5,106		2	107	121,150	25,480	15,520	16,785
Prec. 17, University Heights.....	8	2,555	50	21		18		2,440		26	58,250	21,178	13,700	4,645
Prec. 18, Rio Grande.....	48	497	335	34	22	7	2	35		62	380,000	146,715	104,125	22,576
Prec. 20.....	11	569	464	20	6	12		20		47	347,578	76,068	29,923	15,015
Prec. 22, La Tijera.....	52	2,974	746	295	209	1,086	1,297	331	49	51	54,490	19,755	9,800	4,228
Prec. 23, San Antonito.....	42	4,430	976	8	25	2,021	652	273	397	84	37,025	11,530	1,300	3,543
Prec. 24, San Jose.....	3	27	12		4	11					6,600	1,900	1,300	1,365
Prec. 26.....	3	391						388		3	12,605	1,800	1,400	200
Prec. 28, Arisoco.....	17	312	154	6	15	106		23		14	73,300	23,650	18,025	7,570
Prec. 24, Chilli.....	52	7,271	2,142			97	4,822		107	66	43,540	2,915	2,710	4,798
Prec. 25, Los Duranes.....	29	1,116	505	25	6	23	407			127	352,000	61,400	40,400	19,550
All other minor civil divs. (5) <sup>1</sup>	4	1,322	101			120		1,000		101	22,800	13,050	8,760	300
<b>Catron County</b> .....	<b>496</b>	<b>643,805</b>	<b>5,554</b>	<b>1,415</b>	<b>1,643</b>	<b>47,335</b>	<b>385,318</b>	<b>248,994</b>	<b>4,502</b>	<b>53,040</b>	<b>2,695,734</b>	<b>287,170</b>	<b>143,830</b>	<b>148,514</b>
Prec. 1, Reserva.....	10	994	221	36				755		2	33,000	7,850	3,175	2,740
Prec. 2, Middle Frisco.....	16	1,063	247			56	10			683	41,100	5,950	3,610	3,525
Prec. 3, Lower Frisco.....	16	1,024	212	3		25		307		477	32,400	6,100	3,065	3,185
Prec. 4, Aragon.....	40	4,245	771	107	23	1,124	73	2,069	32	46	134,850	20,915	12,335	11,662
Prec. 5, Luna.....	26	2,900	871	258	36	372	74	1,262		27	55,450	9,750	6,750	10,265
Prec. 7, Burnum (Horse Spring)	58	54,918	550	294	881	9,445	1,020	25,080		17,708	641,300	28,550	20,600	36,890
Prec. 8, Greens Gap.....	33	43,802	737	10		7,090	32,165	3,800			141,000	12,425	4,310	4,705
Prec. 9, Datal.....	36	120,898	197	250		4,018	96,121	29,279		1,023	478,880	63,147	21,845	25,640
Prec. 10, Quemado.....	35	113,290	219	100	450	4,060		98,865	600	8,496	309,327	19,630	9,710	11,898
Prec. 11, Trinchera.....	19	113,303	19	51	40	2,570	95,781	19,300		542	183,405	19,050	13,350	8,900
Prec. 12, Mangas.....	17	42,307	154			7,538	3,450	26,478	610	4,079	54,291	5,005	2,275	3,557
Prec. 14, Indian Peak.....	9	1,765	132	25	25	240		1,343			17,000	5,060	2,950	4,600
Prec. 16, Alma.....	17	2,484	295	41		10	65	1,875		198	61,542	10,673	6,725	950
Prec. 17, Glenwood.....	21	3,625	341	147	175	59		2,011		892	100,540	12,350	11,550	2,975
Prec. 18, Trechad.....	37	40,400	135	177	10	9,387	25,966	3,840		885	200,440	19,925	8,350	8,465
Prec. 19, Cow Springs.....	23	25,012	111			634		9,329	3,200	12,687	90,074	10,400	6,180	4,787
Prec. 20, Alegre.....	16	31,595	291			55	29,249	1,900			73,100	4,250	1,800	2,575
All other minor civil divs. (3) <sup>2</sup>	9	28,189	51			55	1,344	22,505		5,295	48,035	6,350	4,650	1,295
<b>Chaves County</b> .....	<b>583</b>	<b>2,314,115</b>	<b>48,408</b>	<b>3,364</b>	<b>5,755</b>	<b>718</b>	<b>973</b>	<b>2,243,972</b>	<b>2,420</b>	<b>9,466</b>	<b>11,931,008</b>	<b>1,641,597</b>	<b>983,645</b>	<b>767,126</b>
Prec. 1, Roswell.....	209	651,576	5,811	346	427	494	20	643,059	14	1,425	2,312,900	412,087	282,497	125,220
Prec. 2, Roswell.....	53	104,254	2,623	442	509	32		100,351		316	383,100	123,600	87,350	33,015
Prec. 3, East Grand Plains.....	106	166,548	11,731	130	614	15	51	152,023	16	1,935	2,338,611	337,600	189,925	127,255
Prec. 4, Dexter.....	186	127,463	14,360	738	3,261	115	137	108,130	1,850	3,828	2,531,910	348,870	194,665	185,180
Prec. 5, Hagerman.....	97	16,838	6,851	265	435	72	101	7,308		1,806	551,885	139,105	87,813	82,568
Prec. 6, Lake Arthur.....	62	48,662	4,104	236	337			48,853		112	551,590	55,750	30,815	44,800
Prec. 7, Lower Pecos.....	26	136,391	993	7	81			136,090	540	30	466,734	69,620	42,435	10,928
Prec. 8, Cap Rock.....	30	130,874	32			20	640	130,842			437,615	31,025	18,775	13,575
Prec. 10, Elkins.....	23	207,591	655	90				206,846			494,100	23,350	12,025	15,280
Prec. 11, White Chapel.....	25	184,161	875					183,586			365,580	32,275	14,450	12,375
Prec. 12, Olive.....	27	205,067	687	104	90			204,172		14	322,090	22,225	13,810	11,815
Prec. 13, Dunken.....	27	322,680	40	6				332,632		2	575,191	46,090	22,085	96,015
<b>Colfax County</b> .....	<b>798</b>	<b>1,926,848</b>	<b>68,802</b>	<b>4,264</b>	<b>14,460</b>	<b>354,236</b>	<b>81,689</b>	<b>1,487,964</b>	<b>1,863</b>	<b>13,589</b>	<b>14,376,712</b>	<b>1,393,046</b>	<b>710,493</b>	<b>459,287</b>
Prec. 1, Elizabethtown.....	7	54,494	1,599	30		19,768	24,336	8,707		44	241,700	8,200	7,100	9,500
Prec. 2, Baldy.....	4	16,540	322		50		12,246	2,315		607	165,000	101,100	19,600	2,550
Prec. 3, Cimarron.....	13	637,596	6,038	477	657	4,686	3,152	622,379	4	163	4,609,425	226,975	83,600	24,275
Prec. 6, Raton.....	15	51,260	921	25	80	19,262	14,100	16,872			385,400	35,200	22,250	15,350
Prec. 7, Trinchera.....	21	47,830	1,127	15	126	993		45,365		214	377,500	43,125	21,300	18,700
Prec. 8, Black Lake.....	20	8,618	2,652	49	34	884	3,485	2,559	95	80	58,700	17,400	13,600	3,025
Prec. 9, Chico.....	63	217,446	2,308	76	985	81,527	4,180	157,624	100	678	1,527,055	81,360	41,115	38,126
Prec. 12, Springer.....	55	21,784	4,778	287	957	17,658	15	7,452	5	832	443,636	32,920	57,930	24,378
Prec. 13, Dawson.....	9	54,136	1,405	85	200	31,329		20,290		857	229,450	23,250	6,550	5,200
Prec. 15, Red Lake.....	15	13,745	191	40	115	273	3,133	9,535	425	33	35,000	8,500	7,080	875

<sup>1</sup> Precincts: 5, Baredas; 12, 15, Santa Barbara; 19, and 21.

<sup>2</sup> Precincts: 6, Spur Lake; 12, Salt Lake; and 15, Mogollon.

# AGRICULTURE—NEW MEXICO

413

NUMBER OF FARMS, FARM ACREAGE, AND SPECIFIED FARM VALUES, BY COUNTIES AND MINOR CIVIL DIVISIONS: 1930—Continued

COUNTY AND MINOR CIVIL DIVISION	Number of farms April 1, 1930	ALL LAND IN FARMS, APRIL 1, 1930, CLASSIFIED ACCORDING TO USE IN 1929							SPECIFIED FARM VALUES, APRIL 1, 1930					
		All land in farms (acres)	Crop land			Pasture land			Wood-land not used for pas-ture (acres)	All other land in farms (acres)	Farm land and buildings (dollars)	All farm buildings (dollars)	Farmers' dwellings (dollars)	Farm imple-ments and ma-chinery (dollars)
			Crops har-vested (acres)	Crop fail-ure (acres)	Idle or fallow (acres)	Plow-able (acres)	Wood-land (acres)	All other (acres)						
<b>Colfax County—Continued.</b>														
Prec. 17, TenaJa.....	24	18,201	329	80	92	3,505	13,966	229	68,620	13,115	7,310	3,695		
Prec. 18, Maxwell.....	96	62,297	6,950	547	1,678	3,825	48,937	324	902,250	124,450	86,600	23,365		
Prec. 19, Colmor.....	41	90,494	2,107	171	615	11,252	76,177	4	1,163,210	35,606	23,533	15,063		
Prec. 20, East Baton.....	19	1,840	171	19	1	1,197	200	102	109,575	51,600	36,500	7,075		
Prec. 21, Johnson Mesa.....	43	34,824	4,133	160	1,149	237	28,642	215	388,898	66,450	30,175	42,100		
Prec. 22, Johnson Park.....	9	96,060	831	200	---	---	94,305	724	630,200	31,785	5,160	7,370		
Prec. 24, Gardner.....	3	38,030	290	---	---	---	26,970	16	90,050	2,050	1,500	1,500		
Prec. 25, Yankee.....	15	9,053	877	282	235	800	150	6,274	455	90,915	17,500	6,500		
Prec. 27, French.....	47	11,103	4,105	446	486	2,213	45	5,543	265	190,900	51,050	28,075		
Prec. 28, North Baton.....	9	61,900	780	80	---	---	61,108	2	135,302	20,780	12,600	10,672		
Prec. 30, Kiowa.....	33	82,984	3,130	253	635	15,408	685	62,246	587	274,450	41,750	23,550		
Prec. 31, Miami.....	51	18,113	4,195	368	520	604	346	11,567	10	336,390	81,450	43,475		
Prec. 32, Newton.....	33	22,446	3,056	423	1,943	10,833	5,553	534	152,090	17,850	13,725	15,750		
Prec. 33, Agua Fria.....	29	24,637	3,279	106	1,348	2,179	520	13,031	1,000	186,940	17,995	11,255		
Prec. 34, Gillespie.....	28	94,134	2,026	54	262	18,057	815	72,266	1,094	545,085	60,770	33,150		
Prec. 35, Malpie.....	17	20,079	1,961	341	298	7,274	298	6,786	61	194,230	31,000	14,650		
Prec. 36, Wheatland.....	73	56,115	10,926	795	1,205	32,226	10,699	5	239	716,990	76,115	42,060		
All other minor civil divs. (8).....	7	52,144	365	75	180	1,763	49,615	24	181,071	13,100	7,150	10,540		
<b>Curry County.....</b>	<b>1,283</b>	<b>671,255</b>	<b>305,772</b>	<b>24,447</b>	<b>15,466</b>	<b>205,490</b>	<b>33</b>	<b>98,269</b>	<b>130</b>	<b>21,648</b>	<b>14,065,412</b>	<b>1,604,978</b>	<b>822,082</b>	<b>1,374,264</b>
Prec. 1, Clovis.....	112	28,899	21,009	715	400	6,130	319	8	318	1,318,660	276,750	147,835		
Prec. 2, Texico.....	138	43,814	28,348	19	1,125	11,711	1,927	684	1,265,845	153,210	77,045			
Prec. 3, Blacktown.....	74	39,860	17,185	104	1,193	19,149	1,345	31	853	1,109,985	112,825			
Prec. 4, St. Vrain.....	55	56,889	5,970	1,278	1,222	30,777	16,300	1,242	824,295	25,670	18,145			
Prec. 5, Melrose.....	111	46,601	19,333	923	80	25,373	115	42	735	805,955	108,550			
Prec. 6, Field.....	125	90,324	25,823	2,570	2,358	32,347	21,576	5,650	1,207,120	91,944	61,626			
Prec. 7, Grady.....	122	93,622	39,919	4,581	1,860	23,756	20,175	3,331	1,436,446	139,129	59,466			
Prec. 8, Hollene.....	70	36,935	22,000	2,021	684	5,745	5,714	771	785,145	73,475	33,275			
Prec. 9, Clovis.....	82	20,648	13,181	986	295	5,091	33	5	456	668,600	151,100			
Prec. 10, Ciudad.....	55	50,515	22,591	5,026	960	3,045	18,274	5	614	995,240	80,750			
Prec. 11, Bellview.....	82	43,128	25,652	2,078	2,625	7,334	3,683	1,154	931,220	169,351	53,490			
Prec. 12, Boney.....	45	22,020	13,450	400	3,320	5,593	1,060	2,747	405,072	52,610	25,193			
Prec. 13, Pleasant Hill.....	55	30,189	15,815	557	523	4,252	7,415	1,597	737,975	94,763	53,033			
Prec. 14, Grier.....	58	26,229	13,940	70	420	11,069	---	39	761	662,455	68,975			
Prec. 15, Ranchvale.....	79	41,182	21,636	2,519	1,361	13,488	1,423	735	934,939	70,871	49,590			
<b>De Baca County.....</b>	<b>362</b>	<b>1,524,101</b>	<b>7,588</b>	<b>300</b>	<b>784</b>	<b>14,653</b>	<b>3,063</b>	<b>1,495,791</b>	<b>10</b>	<b>2,108</b>	<b>3,538,175</b>	<b>375,515</b>	<b>162,477</b>	<b>147,608</b>
Prec. 1, Darano.....	9	35,942	455	150	865	---	34,385	57	113,490	8,300	5,800			
Prec. 2, Talnan.....	27	74,109	1,476	40	169	2,767	69,161	172	273,571	34,925	12,550			
Prec. 3, La Lando.....	19	36,494	193	6	80	1,260	34,811	644	140,019	15,235	8,730			
Prec. 4, Canton.....	19	35,686	676	40	28	396	34,373	33	90,748	7,725	4,275			
Prec. 5, Fort Sumner.....	19	83,532	3,178	54	62	859	27,973	10	360	632,390	96,415			
Prec. 6, West Fort Sumner.....	12	78,880	55	---	---	---	73,782	96	157,280	14,240	10,625			
Prec. 7, Locust Grove.....	30	69,599	1,368	165	6,581	---	61,178	112	269,283	13,550	8,090			
Prec. 8, Ricardo.....	14	89,737	95	15	1,824	1,718	86,085	---	112,577	7,910	5,650			
Prec. 9, Chaney Ranch.....	4	19,260	97	---	---	---	46,880	5	55,520	7,425	5,250			
Prec. 10, Anal.....	7	10,360	97	---	---	---	19,255	8	55,360	2,025	1,725			
Prec. 11, Guadalupe.....	11	59,798	---	---	---	---	59,658	140	76,828	2,580	1,025			
Prec. 12, Buchanan.....	10	173,400	---	---	---	---	173,265	135	266,220	21,900	8,700			
Prec. 13, Yeso.....	15	82,720	70	60	---	---	82,493	37	113,128	4,450	3,100			
Prec. 14, Ingleville.....	72	560,054	115	71	---	---	559,589	279	1,135,471	47,110	20,117			
Prec. 15, Walker Ranch.....	4	133,120	---	---	---	---	133,113	7	134,800	2,025	700			
<b>Dona Ana County.....</b>	<b>2,129</b>	<b>426,555</b>	<b>78,733</b>	<b>2,297</b>	<b>3,384</b>	<b>3,187</b>	<b>6,692</b>	<b>308,785</b>	<b>10,293</b>	<b>13,804</b>	<b>20,317,066</b>	<b>2,601,996</b>	<b>1,768,585</b>	<b>1,017,177</b>
Prec. 1, Organ.....	39	176,067	174	10	105	801	160,758	9,179	29	219,443	30,170	19,400		
Prec. 2, Dona Ana.....	89	4,552	3,571	10	292	19	59	70	531	745,910	80,413	70,263		
Prec. 3, Las Cruces.....	43	1,451	636	23	42	42	640	68	387,484	87,175	64,250			
Prec. 4, Mesilla (Upper).....	156	20,414	5,273	12	235	16	12,697	1,181	1,506,597	194,060	146,145			
Prec. 5, Mesilla (Lower).....	85	8,469	6,288	277	127	159	64	121	1,434	1,383,770	157,606			
Prec. 6, Mesilla Park.....	170	73,629	7,407	249	123	285	64,043	5	1,514	2,305,086	411,080			
Prec. 7, Salem.....	55	3,243	1,643	127	208	59	82	95	752	262,585	21,190			
Prec. 8, La Mesa.....	145	13,788	7,126	111	85	672	4,713	1,081	1,785,605	242,725				
Prec. 9, La Union.....	179	9,613	8,596	40	128	---	490	374	2,410,513	275,800				
Prec. 10, Berino.....	112	10,844	6,103	408	680	87	74	86	920	1,314,890	111,302			
Prec. 11, Chamberino.....	408	15,177	8,898	59	55	266	98	21	2,327,682	245,295				
Prec. 12, Hatch.....	74	4,632	2,043	155	103	115	1,547	257	412	345,883	43,225			
Prec. 13, Hill.....	61	5,735	3,385	155	63	59	827	70	1,464	709,075	86,775			
Prec. 14, San Miguel.....	61	2,579	2,140	54	227	20	---	1	137	518,050	74,655			
Prec. 15, Colorado.....	56	4,019	1,838	217	165	129	1,060	75	1,015	258,530	23,825			
Prec. 16, Anthony.....	67	5,336	3,892	333	67	---	181	---	863	1,119,510	108,950			
Prec. 19, Rincon.....	58	55,099	1,874	295	263	8	696	47	747	494,290	35,125			
Prec. 20, Las Cruces.....	82	2,510	2,109	22	62	124	33	2	133	913,825	161,500			
Prec. 21, San Ysidro.....	90	3,486	3,187	7	90	41	35	114	114	785,150	112,855			
Prec. 22, Garfield.....	72	2,903	1,754	66	---	---	---	---	---	318,073	50,650			
All other minor civil divs. (2).....	27	2,109	1,326	8	115	363	100	30	147	353,365	45,860			

† Precincts: 17, Anapra; and 23, Picocho.

AGRICULTURE—NEW MEXICO

NUMBER OF FARMS, FARM ACREAGE, AND SPECIFIED FARM VALUES, BY COUNTIES AND MINOR CIVIL DIVISIONS: 1930—Continued

COUNTY AND MINOR CIVIL DIVISION	Number of farms April 1, 1930	ALL LAND IN FARMS, APRIL 1, 1930, CLASSIFIED ACCORDING TO USE IN 1929									SPECIFIED FARM VALUES, APRIL 1, 1930			
		All land in farms (acres)	Crop land			Pasture land			Wood land not used for pasture (acres)	All other land in farms (acres)	Farm land and buildings (dollars)	All farm buildings (dollars)	Farmers' dwellings (dollars)	Farm implements and machinery (dollars)
			Crops harvested (acres)	Crop failures (acres)	Idle or fallow (acres)	Flowable (acres)	Woodland (acres)	All other (acres)						
<b>Eddy County</b> .....	<b>1,064</b>	<b>1,532,391</b>	<b>49,112</b>	<b>685</b>	<b>3,335</b>	<b>4,860</b>	<b>75</b>	<b>1,463,609</b>	<b>59</b>	<b>10,763</b>	<b>10,343,915</b>	<b>1,226,038</b>	<b>769,355</b>	<b>757,971</b>
Prec. 1, Carlsbad.....	132	453,207	3,080	17	158	671		447,730		1,545	1,508,090	298,400	207,915	85,987
Prec. 2, Malaga.....	152	221,467	6,582		1,666	460		212,629	20	110	1,947,651	163,245	82,725	108,990
Prec. 3, Hope.....	119	525,810	3,018	36				522,343		413	960,415	126,250	93,085	58,790
Prec. 4, Lakewood.....	43	15,518	1,091	81	135	2,499	60	10,853		789	95,400	15,018	9,975	9,695
Prec. 5, Loving.....	137	11,765	8,173	34	136	50		1,704		1,668	1,137,110	114,575	66,075	72,024
Prec. 6, Artesia.....	88	21,282	5,277	391	684	394	15	11,697		2,824	838,400	132,755	67,550	73,235
Prec. 7, Dayton.....	78	7,812	3,288	63	30			4,131	39	261	566,366	50,950	32,500	83,635
Prec. 8, Queen.....	24	40,264	115	18	270	131		39,693		37	1,422,975	16,350	7,430	9,155
Prec. 9, Otis.....	134	11,027	8,932	48	98	15		25		1,889	1,068,788	177,960	120,850	156,710
Prec. 10, Cottonwood.....	142	18,499	9,530		58	640		7,054		1,217	1,243,000	116,075	75,050	97,660
Prec. 11, Oil Field.....	5	205,740						205,740			235,720	14,400	5,300	2,700
<b>Grant County</b> .....	<b>576</b>	<b>1,327,076</b>	<b>10,543</b>	<b>552</b>	<b>1,985</b>	<b>5,565</b>	<b>17,991</b>	<b>1,275,421</b>	<b>378</b>	<b>14,641</b>	<b>6,427,528</b>	<b>1,008,942</b>	<b>478,470</b>	<b>325,830</b>
Prec. 1, Central.....	14	34,963	564	85	416	1,493	2,500	29,075		770	424,725	88,100	21,425	31,081
Prec. 2, Pinos Altos.....	9	1,165	84	5	119	420	445	92		92	61,600	19,100	14,900	5,100
Prec. 3, Silver City.....	23	38,131	338	23	410	1,123	430	31,043	50	4,714	266,800	114,835	80,600	20,960
Prec. 4, Dwyer.....	44	78,577	677	47	78	598	329	77,772		76	441,500	115,975	24,520	16,023
Prec. 5, San Lorenzo.....	42	20,688	638	10	100	453	165	19,292		30	190,349	42,675	25,460	16,751
Prec. 6, Cactus Flat.....	4	5,975	60		40		5,259			616	33,275	1,050	850	1,000
Prec. 7, Olla.....	111	110,982	3,870	54	89	186	650	102,008		4,125	1,182,206	181,357	57,905	39,246
Prec. 8, Buckhorn.....	26	22,840	333		133	285		21,649		440	127,513	20,300	11,825	5,380
Prec. 9, Hachita.....	8	332,070						332,069		1	1,001,095	37,900	9,950	19,160
Prec. 10, Hachita.....	6	1,142	16		9		953	114		50	61,500	16,140	10,800	9,556
Prec. 11, Fierro.....	6	22,541	523	23	38	19		21,933			165,317	38,055	24,575	14,921
Prec. 12, Mimbres.....	3	694	20	12	10			652			11,500	6,205	2,700	1,216
Prec. 13, Santa Rita.....	37	38,102	827	32	145	284		36,649	160	5	240,960	20,200	13,405	12,778
Prec. 14, Redrock.....	20	50,720	81		15	63		50,639			140,860	20,700	15,715	14,200
Prec. 15, Separ.....	6	786	8	15	15	63		641			31,600	11,700	6,000	3,600
Prec. 16, Hanover.....	18	61,590	495		136	115		58,034		2,810	243,450	31,900	18,700	12,060
Prec. 17, Mangas.....	21	84,827	1	34			5,700	78,257		885	246,273	43,055	12,175	8,915
Prec. 18, Steeplecock.....	13	31,265	1,002	37	141	35		29,917	123	10	188,560	29,750	18,125	16,015
Prec. 21, Mule Creek.....	45	46,994	75	27	81	160		45,063			188,720	32,450	18,800	14,640
Prec. 22, Tyronne.....	15	22,174	390	41	161	364		21,085		45	249,505	32,575	24,350	16,270
Prec. 23, San Juan.....	61	149,612	365	62	8	218		149,172		13	432,030	26,770	19,700	18,208
Prec. 24, Whitewater.....	19	104,418	96	50	8	118		108,528		30	424,120	77,150	51,000	28,275
Prec. 25, White Signal.....	3	60,830			10	6,000		54,730			53,300	4,400	1,400	3,400
<b>Guadalupe County</b> .....	<b>596</b>	<b>641,068</b>	<b>3,720</b>	<b>1,690</b>	<b>3,092</b>	<b>88,122</b>	<b>45,956</b>	<b>482,036</b>	<b>6,914</b>	<b>2,978</b>	<b>2,158,380</b>	<b>234,463</b>	<b>128,949</b>	<b>117,808</b>
Prec. 1, Anton Chico Arriba.....	15	654	183	25	26	239		178		3	5,776	1,355	870	690
Prec. 2, Anton Chico.....	33	3,833	464	19	35	560		310		100	35,240	11,550	9,950	2,740
Prec. 3, El Llano.....	35	670	307	24	38	174		440		27	44,795	10,275	5,225	3,620
Prec. 4, Dilla.....	51	13,880	710	26	35	371		40		8	75,700	16,305	8,630	6,550
Prec. 5, Colonias.....	13	1,157	252	3	4	638		260			14,594	1,650	500	400
Prec. 6, Cuervo.....	24	52,413	627		160	2,341		49,485			195,778	18,400	6,450	1,798
Prec. 7, Newkirk.....	26	18,699	240	15	40	1,019		285			101,610	9,600	6,780	2,690
Prec. 8, Santa Rosa.....	32	102,314	407	39		1,019		700		115	454,355	26,255	15,200	7,185
Prec. 9, Puerto de Luna.....	23	13,643	259	109	95	1,526	3,516	7,950	41	147	54,300	10,910	3,525	4,124
Prec. 10, West Puerto de Luna.....	27	3,332	345	73	32	2,720	33	111	16	2	32,563	4,540	2,985	8,050
Prec. 11, Miagra.....	35	22,381	639	313	286	3,013	6,422	9,651	1,867	190	69,063	10,285	6,082	6,082
Prec. 12, Alamo.....	7	9,342	450	73	110	1,284		6,550	680	195	27,220	2,520	2,160	1,630
Prec. 13, Hude.....	21	19,476	1,341	120	33	2,147		15,335			78,920	13,600	8,600	5,715
Prec. 14, San Ignacio.....	23	21,913	458	155	77	1,080	2,658	15,920	817	148	68,972	7,275	6,734	2,608
Prec. 15, Pintada.....	63	46,142	452	209	474	10,467	9,457	23,700	976	407	200,570	17,940	5,845	16,580
Prec. 16, Los Ojitos.....	6	2,882	42	32	85		910	1,588	163	62	5,650	630	625	945
Prec. 18, Vaughn.....	14	39,723	335	35	113	9,385		29,199		118	89,044	11,005	4,950	5,430
Prec. 19, Los Tanos.....	3	4,090	6			66		3,968			9,350	700	640	1,668
Prec. 20, Puerto.....	9	6,193	30	7	262	2,720	1,700	895	535	44	10,550	1,810	900	2,121
Prec. 21, Benavidez.....	5	5,067	215		50	452		4,350			17,191	2,100	1,850	1,650
Prec. 22, East Vaughn.....	17	148,126	111	7	649	26,594		120,131		644	236,481	7,825	3,825	3,825
Prec. 23, Canon Blanco.....	33	18,795	672	92	20	8,765	3,013	8,235	641	357	61,848	9,350	8,850	3,150
Prec. 24, Sanchez.....	13	19,887	97	36	15	2,096	2,598	16,029		16	38,262	5,233	3,725	3,410
Prec. 25, Sombrillo.....	74	66,238	1,078	278	1,053	11,873	13,561	84,881	1,051	461	230,368	32,760	12,760	11,240
<b>Harding County</b> .....	<b>628</b>	<b>960,981</b>	<b>67,312</b>	<b>4,501</b>	<b>18,480</b>	<b>948,173</b>	<b>22,756</b>	<b>590,903</b>	<b>862</b>	<b>8,024</b>	<b>6,288,440</b>	<b>451,972</b>	<b>299,130</b>	<b>357,633</b>
Prec. 1, Mosquero.....	66	29,877	8,465	173	549	6,864	140	13,462		224	390,429	31,195	17,130	20,827
Prec. 2, Solano.....	55	39,143	7,425	1,105	996	13,564	4,115	10,351	124	1,445	350,100	25,975	12,840	34,420
Prec. 3, Roy.....	126	123,193	20,988	610	6,690	42,568		32,090		120	1,152,103	94,320	43,410	67,110
Prec. 4, Mills.....	60	41,081	6,967	786	2,039	15,348		14,778		463	499,014	57,863	17,795	45,745
Prec. 5, Yates.....	20	23,940	3,928	121	735	6,554	3,755	7,695		72	216,000	23,440	13,790	29,825
Prec. 6, DelHaven.....	22	51,948	1,875	140	561	16,455		31,632	28	57	280,190	14,130	8,880	28,225
Prec. 7, Bradley.....	24	32,486	4,162	666	1,688	8,841	1,464	15,563		102	312,650	17,125	7,645	16,866
Prec. 8, Albert.....	5	124,920	420	18	75	1,900		122,337		70	5,727,650	16,400	11,225	5,090
Prec. 9, David.....	14	11,526	759		150	4,468		5,116		1,033	69,380	4,240	2,625	1,640
Prec. 10, Leon.....	6	56,289	115	20	40	30,045		55,887		102	381,445	34,775	9,275	8,890
Prec. 11, Lower Mosquero.....	21	20,731	344	61	15	584	6,388	12,540	150	649	73,599	10,035	4,095	3,372
Prec. 12, Gallegos.....	28	124,131	969	54	425	46,594		76,						



# AGRICULTURE—NEW MEXICO

415

NUMBER OF FARMS, FARM ACREAGE, AND SPECIFIED FARM VALUES, BY COUNTIES AND MINOR CIVIL DIVISIONS: 1930—Continued

COUNTY AND MINOR CIVIL DIVISION	Number of farms April 1, 1930	ALL LAND IN FARMS, APRIL 1, 1930, CLASSIFIED ACCORDING TO USE IN 1929								SPECIFIED FARM VALUES, APRIL 1, 1930				
		All land in farms (acres)	Crop land			Pasture land			Wood land not used for pasture (acres)	All other land in farms (acres)	Farm land and buildings (dollars)	All farm buildings (dollars)	Farmers' dwellings (dollars)	Farm implements and machinery (dollars)
			Crops harvested (acres)	Crop failure (acres)	Idle or fallow (acres)	Plowable (acres)	Wood-land (acres)	All other (acres)						
<b>Hidalgo County</b> .....	<b>385</b>	<b>753,947</b>	<b>4,069</b>	<b>151</b>	<b>353</b>	<b>9,346</b>	<b>2,703</b>	<b>719,235</b>	<b>699</b>	<b>17,491</b>	<b>2,411,475</b>	<b>278,040</b>	<b>167,065</b>	<b>140,870</b>
Prec. 1, Lordsburg.....	38	178,470	201	30	30	-----	-----	176,249	640	1,320	286,590	57,345	32,725	16,225
Prec. 2, Virden.....	85	10,645	2,367	45	84	238	303	6,546	59	1,003	554,885	70,170	48,125	41,515
Prec. 3, Valedon.....	8	15,820	32	10	-----	770	-----	15,008	-----	-----	43,000	6,750	4,150	4,950
Prec. 4, Steins.....	24	50,410	155	-----	-----	-----	-----	50,255	-----	-----	132,800	10,800	6,825	7,955
Prec. 5, Rodeo.....	40	37,438	162	10	-----	-----	1,280	35,966	-----	20	181,140	23,950	14,850	12,400
Prec. 6, Middle Animas.....	41	71,033	351	41	225	3,635	600	64,086	-----	1,445	279,000	40,225	26,150	17,950
Prec. 7, Animas Station.....	23	36,062	462	-----	-----	10	160	29,875	-----	5,555	109,366	15,350	10,025	9,215
Prec. 8, Walnut Wells.....	24	256,016	30	-----	-----	3,953	-----	251,233	-----	800	588,808	32,525	8,075	11,615
Prec. 9, Cloverdale.....	52	98,053	309	15	14	640	360	89,417	-----	7,295	235,896	20,925	16,160	18,545
<b>Lea County</b> .....	<b>610</b>	<b>2,011,573</b>	<b>18,547</b>	<b>2,492</b>	<b>4,293</b>	<b>85,666</b>	<b>28,380</b>	<b>1,871,089</b>	<b>-----</b>	<b>3,106</b>	<b>9,476,896</b>	<b>710,790</b>	<b>413,190</b>	<b>287,015</b>
Prec. 1, Crossroads.....	18	63,298	1,215	85	205	10,263	-----	51,515	-----	15	300,198	20,500	6,700	6,767
Prec. 2, Caprock.....	40	114,927	1,451	-----	220	89	21,977	90,864	-----	226	888,880	64,800	42,250	34,250
Prec. 3, Pitchfork.....	12	12,420	1,020	-----	263	6,837	-----	4,300	-----	-----	105,900	12,050	2,090	4,100
Prec. 4, Harmony.....	54	69,116	8,103	20	633	29,453	-----	35,740	-----	167	553,080	51,265	25,730	19,290
Prec. 5, Tatum.....	38	258,959	2,698	143	318	450	584	253,839	-----	957	1,368,265	100,575	74,400	30,216
Prec. 6, Prairieview.....	35	28,016	943	163	441	22,222	250	13,528	-----	59	343,990	29,290	13,350	15,015
Prec. 7, Plainview.....	76	106,136	3,351	416	242	-----	5,067	96,736	-----	314	843,740	99,875	60,350	43,102
Prec. 8, Lovington.....	80	304,376	1,780	521	275	7,333	-----	293,961	-----	6	2,097,610	101,500	77,465	39,710
Prec. 9, Knowles.....	58	166,044	1,014	568	926	4,335	-----	158,215	-----	955	927,183	68,760	30,666	26,660
Prec. 10, Hobbs.....	30	74,295	841	209	475	650	-----	72,641	-----	79	499,070	23,600	18,070	13,000
Prec. 11, Monument.....	24	80,702	132	103	183	922	-----	79,333	-----	59	340,390	13,970	11,970	9,640
Prec. 12, Pearl.....	26	104,388	212	50	20	582	-----	103,472	-----	52	129,350	15,200	10,800	7,800
Prec. 14, Eunice.....	42	261,556	456	125	122	-----	532	260,204	-----	117	468,420	32,425	21,605	19,575
Prec. 15, Jal.....	25	100,800	305	29	-----	-----	-----	109,486	-----	-----	299,620	18,960	11,310	8,490
Prec. 16, Ochoa.....	15	247,490	26	62	-----	-----	-----	247,402	-----	-----	401,280	58,110	6,275	4,400
<b>Lincoln County</b> .....	<b>569</b>	<b>1,316,403</b>	<b>9,807</b>	<b>616</b>	<b>3,988</b>	<b>23,347</b>	<b>216,320</b>	<b>1,087,161</b>	<b>497</b>	<b>4,757</b>	<b>4,348,495</b>	<b>608,740</b>	<b>281,790</b>	<b>265,065</b>
Prec. 1, Lincoln.....	44	44,553	992	56	45	985	7,100	35,079	-----	296	378,328	48,160	17,900	17,195
Prec. 2, Hondo.....	91	71,100	1,624	104	161	358	-----	67,035	1	1,817	477,434	80,565	42,125	34,895
Prec. 3, Arabela.....	38	54,557	337	-----	5	665	194	53,355	-----	-----	173,351	23,925	7,725	22,185
Prec. 4, Picacho.....	50	102,794	1,117	40	144	36	-----	161,350	-----	107	553,255	51,750	21,500	32,637
Prec. 5, Rabenton.....	26	19,184	164	50	510	10	3,780	14,565	-----	75	88,250	14,950	5,070	4,630
Prec. 6, Encinosa.....	18	177,359	373	-----	30	-----	2,000	171,936	-----	-----	349,800	41,175	10,375	6,445
Prec. 7, Jicarilla.....	10	28,636	42	-----	-----	2,155	1,014	25,425	-----	-----	260,408	7,560	4,975	3,160
Prec. 9, Capitan.....	52	54,840	527	59	615	610	23,383	29,502	-----	144	195,956	42,220	12,290	13,405
Prec. 10, Ruidoso.....	52	13,191	964	186	47	789	826	9,878	-----	501	277,310	69,580	50,280	23,880
Prec. 11, Nogal.....	34	17,276	661	9	583	1,370	6,046	8,607	-----	-----	159,540	25,400	19,135	14,712
Prec. 12, Bonito.....	24	12,731	1,157	5	115	488	2,796	5,130	-----	40	123,400	17,000	7,450	11,760
Prec. 13, Corona.....	46	350,872	1,146	51	21	2,679	58,369	286,675	406	1,525	608,097	72,550	38,365	39,328
Prec. 14, Carrizozo.....	27	73,950	344	-----	-----	12,047	4,690	56,877	-----	-----	356,554	41,800	23,690	21,620
Prec. 15, Oscura.....	4	23,920	30	-----	-----	-----	-----	23,740	-----	160	87,800	2,290	1,630	3,000
Prec. 17, Spindle.....	32	164,054	58	-----	5	5	90,000	74,797	-----	89	236,930	39,750	12,000	8,845
Prec. 18, Joneta.....	17	35,096	251	56	1,685	415	14,747	18,540	-----	2	91,130	7,285	4,285	4,868
All other minor civil divs. (2) 1	4	10,790	30	-----	-----	735	1,385	8,640	-----	-----	23,195	2,900	1,475	3,000
<b>Luna County</b> .....	<b>285</b>	<b>591,782</b>	<b>8,249</b>	<b>649</b>	<b>833</b>	<b>14,743</b>	<b>397</b>	<b>561,980</b>	<b>-----</b>	<b>5,092</b>	<b>2,872,721</b>	<b>410,595</b>	<b>239,735</b>	<b>199,495</b>
Prec. 1, Deming.....	92	191,140	3,725	52	353	3,840	80	181,400	-----	1,600	963,602	159,275	98,640	79,090
Prec. 2, Old Town.....	17	31,161	1,253	223	70	4,609	115	74,917	-----	4	204,960	47,755	21,025	16,950
Prec. 3, Coaks.....	8	12,614	-----	-----	-----	-----	-----	12,614	-----	-----	42,800	6,210	5,060	4,825
Prec. 4, Myndus.....	36	82,243	1,307	184	100	771	-----	78,714	-----	1,167	409,944	60,230	37,875	45,805
Prec. 5, Columbus.....	21	16,311	169	167	85	22	62	13,956	-----	1,850	94,365	24,310	17,360	8,350
Prec. 6, Hermanas.....	0	2,680	20	-----	-----	628	-----	2,060	-----	-----	35,500	8,000	4,000	3,660
Prec. 7, Nutt.....	14	187,315	10	-----	-----	-----	-----	187,305	-----	-----	846,250	40,850	20,500	18,350
Prec. 8, Hondale.....	41	18,258	1,763	23	25	4,872	140	11,054	-----	381	275,300	63,965	35,275	22,495
<b>McKinley County</b> .....	<b>996</b>	<b>857,423</b>	<b>7,928</b>	<b>1,575</b>	<b>1,971</b>	<b>2,877</b>	<b>26,495</b>	<b>801,878</b>	<b>20</b>	<b>14,879</b>	<b>2,186,932</b>	<b>332,275</b>	<b>294,290</b>	<b>131,967</b>
Prec. 1, Mentmore.....	34	34	-----	-----	-----	-----	-----	33	-----	1	170	-----	-----	-----
Prec. 2, Gallup.....	36	1,111	129	6	80	-----	10	684	-----	202	19,555	8,200	5,525	2,990
Prec. 6, Wingate.....	50	118	20	-----	-----	-----	-----	1	-----	97	2,719	8,250	260	1,600
Prec. 7, Thoreau.....	20	604,564	653	6	-----	-----	-----	591,025	-----	12,860	1,164,600	53,445	10,830	7,350
Prec. 8, Ramah.....	137	127,107	1,907	550	574	383	30	123,371	-----	292	354,005	65,775	80,790	23,751
Prec. 10, Zuni.....	240	49,359	1,795	787	933	532	15,626	38,802	-----	864	336,544	127,005	92,915	30,084
Prec. 11, Rehoboth.....	41	48	4	-----	-----	-----	-----	31	-----	13	654	450	310	840
Prec. 12, Navajo.....	22	22	-----	-----	-----	-----	-----	19	-----	1	110	-----	-----	-----
Prec. 13, Tohatchi.....	195	209	73	20	23	-----	-----	68	-----	115	31,627	29,955	27,835	17,257
Prec. 16, Rancho de la Punta.....	17	6,521	90	7	245	160	-----	5,994	20	5	16,425	5,610	4,400	650
Prec. 16, Page.....	92	10,030	2,850	80	-----	1,370	5,200	261	-----	275	107,063	27,700	16,600	20,010
Prec. 20, Cousins.....	63	10,874	271	111	86	332	5,829	4,332	-----	113	56,790	8,960	2,430	2,385
Prec. 22, Gamero.....	10	20	2	-----	-----	-----	-----	17	-----	1	2,340	3,240	1,200	200
Prec. 23, Coal Basin.....	15	62	42	8	-----	-----	-----	-----	-----	12	1,915	1,600	1,555	4,025
All other minor civil divs. (5) 2	15	47,248	90	-----	30	80	-----	47,040	-----	8	91,495	20,450	10,760	11,025
<b>Mora County</b> .....	<b>1,318</b>	<b>917,409</b>	<b>31,768</b>	<b>1,798</b>	<b>5,842</b>	<b>48,185</b>	<b>196,411</b>	<b>685,021</b>	<b>8,960</b>	<b>8,481</b>	<b>5,098,538</b>	<b>671,053</b>	<b>366,840</b>	<b>236,370</b>
Prec. 1, Mora.....	88	22,995	2,383	103	218	1,045	5,133	13,943	112	108	217,532	47,300	40,360	11,679
Prec. 2, Cleveland.....	98	9,969												

AGRICULTURE—NEW MEXICO

NUMBER OF FARMS, FARM ACREAGE, AND SPECIFIED FARM VALUES, BY COUNTIES AND MINOR CIVIL DIVISIONS: 1930—Continued

COUNTY AND MINOR CIVIL DIVISION	Number of farms April 1, 1930	ALL LAND IN FARMS, APRIL 1, 1930, CLASSIFIED ACCORDING TO USE IN 1929								SPECIFIED FARM VALUES, APRIL 1, 1930				
		All land in farms (acres)	Crop land			Pasture land			Wood-land not used for pasture (acres)	All other land in farms (acres)	Farm land and buildings (dollars)	All farm buildings (dollars)	Farmers' dwellings (dollars)	Farm implements and machinery (dollars)
			Crops harvested (acres)	Crop failure (acres)	Idle or fallow (acres)	Plow-able (acres)	Wood-land (acres)	All other (acres)						
<b>Mora County—Continued.</b>														
Prec. 6, San Jose.....	80	5,475	1,600	21	58	128	3,514	10	85	135,965	28,050	21,360	8,425	
Prec. 7, Glondrinas.....	39	7,660	1,226	21	90	36	1,282	4,900	15	107,900	14,700	9,950	5,900	
Prec. 8, Ceate.....	109	43,340	2,478	164	311	7,714	14,989	16,644	168	293,525	48,200	25,350	15,745	
Prec. 9, Agua Negra.....	90	9,113	1,087	9	15	774	6,545	435	134	147,235	29,275	22,915	11,140	
Prec. 10, Lucero.....	37	9,523	448	236	913	2,638	5,188	100	101	101,050	19,245	12,900	7,745	
Prec. 11, Tiptonville.....	14	54,457	1,511	423	203	344	7,083	44,567	321	438,650	41,100	12,150	10,880	
Prec. 12, Wagon Mound.....	70	122,901	2,591	204	554	5,270	38,797	75,139	107	508,363	42,745	28,105	25,028	
Prec. 13, Armenta.....	55	299,273	1,058	60	700	4,424	3,179	287,853	9	680,268	103,110	2,495	13,247	
Prec. 14, Llano del Coyote.....	42	4,084	900	196	65	224	430	2,143	37	71,875	13,000	9,850	8,510	
Prec. 15, El Rito.....	119	13,536	1,925	107	185	952	8,389	1,171	45	246,834	53,950	37,575	22,720	
Prec. 16, Abuelo.....	56	2,915	824	31	78	355	2,386	738	68	80,660	16,400	12,125	3,040	
Prec. 17, Carman.....	61	5,188	1,476	31	78	355	2,386	738	55	95,750	21,315	13,000	9,440	
Prec. 18, Cordillera.....	23	1,425	458	22	14	24	647	204	25	33,957	6,522	5,610	1,610	
Prec. 19, Turquoise.....	60	13,081	1,122	37	228	1,168	6,005	113	4,337	72,645	8,669	5,555	5,226	
Prec. 20, Watrous.....	4	12,157	350	20	95	700	2,112	8,200	680	140,000	15,000	11,000	6,760	
Prec. 21, Gascon.....	19	3,077	534	390	7,672	1,849	558	120	26	64,800	12,880	6,380	5,365	
Prec. 22, Optimo.....	40	41,341	3,488	40	379	7,672	133	23,948	670	174,069	13,815	9,010	13,690	
Prec. 23, Naranjos.....	10	9,771	188	34	258	2,964	5,609	18,363	718	39,320	4,550	3,515	4,915	
Prec. 24, Nelson.....	38	30,490	1,299	175	1,379	6,373	1,372	18,363	5	123,953	10,585	8,160	14,450	
Prec. 25, Ojo Feliz.....	39	8,455	869	15	406	3,008	2,016	1,955	183	38,520	7,410	5,350	5,715	
<b>Otero County</b>	<b>537</b>	<b>213,308</b>	<b>9,872</b>	<b>1,464</b>	<b>2,743</b>	<b>4,906</b>	<b>118,661</b>	<b>73,625</b>	<b>25</b>	<b>2,012</b>	<b>2,711,324</b>	<b>500,970</b>	<b>327,580</b>	<b>232,248</b>
Prec. 1, Alamogordo.....	22	1,090	233	11	56	625	796	165	165	90,000	39,000	25,650	7,810	
Prec. 3, Tularosa.....	65	6,804	1,795	222	551	3,166	796	274	274	452,940	94,945	69,780	19,010	
Prec. 4, Three Rivers.....	35	4,725	613	400	276	282	905	2,245	4	596,575	100,090	60,025	12,715	
Prec. 5, Bent.....	81	8,910	819	28	337	204	621	6,865	15	21,785	46,555	28,000	29,255	
Prec. 6, Highrolls.....	51	14,382	1,202	65	73	12	12,742	288	288	345,266	42,650	23,800	23,735	
Prec. 7, Wesch.....	66	18,348	1,369	218	576	33	15,868	284	284	164,688	25,550	15,875	13,180	
Prec. 8, Mayhill.....	80	33,558	1,414	254	364	168	27,706	3,454	188	285,140	35,935	23,605	20,261	
Prec. 9, Ciudadroft.....	75	17,518	2,061	148	321	285	13,407	1,050	246	228,315	35,595	21,820	38,735	
Prec. 11, Avila.....	11	3,897	130	60	69	8	5,672	66	117	37,775	3,740	2,630	3,467	
Prec. 12, Cienega.....	12	32,580	32	32	32	32	32,453	10	117	74,350	18,000	8,750	13,600	
Prec. 13, Valmont.....	19	14,367	32	32	32	32	14,242	93	93	89,400	24,510	17,850	14,080	
Prec. 14, Lu Lu.....	4	8,960	8,920	8,920	8,920	8,920	8,920	40	40	29,200	14,800	9,400	18,500	
Prec. 15, Pinon.....	21	41,926	194	58	115	140	41,761	165	165	98,635	11,300	6,580	5,575	
Prec. 16, Marcia.....	13	2,603	194	58	115	140	2,059	87	87	21,450	5,200	3,325	3,545	
All other minor civil divs. (2) 1	7	3,640	10	5	5	5	3,600	24	24	32,655	8,100	5,400	3,900	
<b>Quay County</b>	<b>1,176</b>	<b>1,647,291</b>	<b>158,445</b>	<b>9,844</b>	<b>20,205</b>	<b>290,761</b>	<b>9,114</b>	<b>1,122,730</b>	<b>3,784</b>	<b>32,458</b>	<b>12,552,112</b>	<b>1,176,057</b>	<b>674,945</b>	<b>1,031,819</b>
Prec. 1, Tucumcari.....	76	160,427	1,733	667	728	16,127	140,788	388	388	1,092,848	135,766	77,110	34,656	
Prec. 2, Rualto.....	24	13,080	1,638	199	633	2,319	6,807	1,684	1,684	109,650	14,250	9,110	5,245	
Prec. 3, Endee.....	67	142,198	5,012	268	434	26,541	2,966	105,632	98	1,125,630	62,590	34,000	43,680	
Prec. 5, Quay.....	60	107,082	3,081	267	1,064	31,603	68,725	930	782	455,171	37,015	21,650	26,290	
Prec. 6, Montoya.....	7	114,860	110	60	65	6,540	108,085	35	35	1,600,350	14,575	10,925	2,050	
Prec. 7, Nara Visa.....	66	168,687	5,587	190	195	46,620	118,370	70	70	578,150	89,760	53,135	44,795	
Prec. 8, Logan.....	83	93,236	5,099	724	2,103	4,483	80,857	1,101	1,101	259,275	10,890	7,970	9,630	
Prec. 9, Rana.....	25	33,653	1,978	296	165	1,137	48,876	5,540	5,540	492,350	64,100	30,600	26,600	
Prec. 10, Obarr.....	39	85,990	2,780	250	120	24,050	53,210	40	40	378,160	42,450	15,285	15,285	
Prec. 11, Hudson.....	34	38,013	2,670	230	240	20	38,559	1,294	1,294	416,692	42,450	13,050	15,285	
Prec. 12, San Jon.....	64	86,337	6,368	750	557	20,706	38,154	192	192	657,835	46,025	28,575	58,780	
Prec. 13, Lloyd.....	28	31,595	1,226	29	245	5,179	20,635	279	2,422	155,980	11,000	6,180	6,507	
Prec. 16, Ima.....	21	24,228	2,515	350	337	3,372	11,075	300	300	196,900	13,975	11,075	31,145	
Prec. 17, McAllister.....	51	47,123	1,283	130	752	8,775	28,389	729	729	585,450	56,280	27,750	60,185	
Prec. 18, Curry.....	15	38,789	1,580	350	90	14,658	21,325	796	796	178,360	14,425	8,625	14,275	
Prec. 19, Ferrer.....	116	73,565	31,103	357	813	9,074	300	300	1,186	1,103,249	106,425	51,585	136,173	
Prec. 20, House.....	100	56,567	8,644	439	6,123	16,425	2,663	20,456	27	570,059	49,040	33,805	66,980	
Prec. 21, Prairie View.....	50	37,637	23,383	555	380	1,746	601	10,168	336	463	763,445	94,200	61,860	159,230
Prec. 23, Jordan.....	50	44,291	13,077	910	831	17,567	10,892	150	868	430,450	62,690	34,400	95,875	
Prec. 24, Plesano.....	51	38,080	14,344	1,439	1,320	5,825	13,991	621	621	675,410	35,126	28,575	57,080	
Prec. 25, Orton.....	22	28,418	2,446	1,140	9,826	1,140	12,878	429	429	145,920	12,400	8,560	15,875	
Prec. 26, Norton.....	32	61,271	1,598	250	367	6,510	45,381	4,165	4,165	293,000	16,465	9,865	7,935	
Prec. 27, Porter.....	59	28,363	8,306	893	520	11,211	6,228	170	855	438,150	49,600	34,800	49,444	
Prec. 29, Glenrio.....	36	49,037	2,075	230	455	3,330	535	32,217	895	285,373	20,060	12,190	32,560	
<b>Rio Arriba County 1</b>	<b>2,482</b>	<b>732,365</b>	<b>31,900</b>	<b>3,684</b>	<b>8,498</b>	<b>31,854</b>	<b>132,897</b>	<b>497,047</b>	<b>1,604</b>	<b>14,830</b>	<b>6,524,687</b>	<b>1,289,738</b>	<b>947,536</b>	<b>421,233</b>
Prec. 1, Embudo.....	96	2,327	460	18	61	196	56	1,017	200	319	212,210	41,405	23,220	15,416
Prec. 2, Alcalde.....	42	747	389	16	60	47	104	60	65	142,870	43,450	36,660	14,280	
Prec. 3, Rio de Chama.....	61	4,131	632	62	645	222	35	2,438	26	171	124,760	15,330	11,880	6,937
Prec. 4, Chihuahua.....	103	945	547	131	149	46	60	12	12	128,680	40,890	30,640	6,037	
Prec. 5, Las Truchas.....	132	1,376	1,028	26	35	20	10	30	4	223	110,850	23,465	22,265	
Prec. 6, Quemada.....	34	511	342	7	5	77	24	2	8	87,430	28,650	21,525	3,101	
Prec. 8, Chamita.....	283	14,088	2,520	460	137	660	1,197	8,327	287	833,649	239,045	178,425	47,199	
Prec. 9, Ojo Caliente.....	64	3,366	1,194	2	33	827	631	679	679	130,171	44,656	33,720	19,675	
Prec. 10, El Rito.....	124	158,005	889	26	417	221	15,171	141,150	24	107	788,600	75,600	57,650	14,827
Prec. 11, Abiquiu.....	46	3,953	1,379	62	154	640	329	915	175	299	296,550	27,280	13,025	19,675
Prec. 12, Cebolla.....	67	13,400	1,297	259	848	2,914	28	7,921	9	124	245,692	44,010	34,160	8,587
Prec. 13, Pecos.....	35</													

# AGRICULTURE—NEW MEXICO

417

NUMBER OF FARMS, FARM ACREAGE, AND SPECIFIED FARM VALUES, BY COUNTIES AND MINOR CIVIL DIVISIONS: 1930—Continued

COUNTY AND MINOR CIVIL DIVISION	Number of farms April 1, 1930	ALL LAND IN FARMS, APRIL 1, 1930, CLASSIFIED ACCORDING TO USE IN 1929							SPECIFIED FARM VALUES, APRIL 1, 1930					
		Crop land			Pasture land			Wood land not used for pasture	All other land in farms	Farm land and buildings	All farm buildings	Farmers' dwellings	Farm implements and machinery	
		All land in farms	Crops harvested	Crop failure	Idle or fallow	Plow-able	Wood-land							All other
(acres)	(acres)	(acres)	(acres)	(acres)	(acres)	(acres)	(acres)	(acres)	(dollars)	(dollars)	(dollars)	(dollars)		
<b>Rio Arriba County—Continued.</b>														
Prec. 22, Rosa.....	4	363	37	5	19	13	344	289	3,271	1,800	1,200	750		
Prec. 23, Canones.....	38	39,113	371	55	154	275	471	36,809	134	14,505	11,495	10,900		
Prec. 24, Gallinas.....	100	18,188	1,484	583	400	2,216	7,629	5,096	591	121,270	11,525	10,521		
Prec. 25, Velarde.....	102	1,076	604	43	42	71	45	117	242,475	55,150	41,555	17,097		
Prec. 27, Tusas.....	18	3,364	602	20	248	2	2,494	27,220	27,220	9,430	7,100	4,870		
Prec. 28, Espanola.....	88	6,883	731	30	5	34	5	5,784	2	176,153	53,725	42,610		
Prec. 29, El Vado.....	14	13,622	367	115	203	343	11,624	970	37,325	4,100	2,400	1,160		
Prec. 30, Ojo Sarco.....	40	845	523	23	7	5	84	56	184,360	35,443	21,390	11,470		
Prec. 31, La Madera.....	47	1,902	544	12	758	12	275	7	294	70,450	32,010	27,980		
Prec. 32, Monero.....	5	3,470	99	4	1,196	2,184	12	275	2	10,040	2,920	1,750		
Prec. 33, San Pedro.....	77	1,187	708	2	17	23	164	273	163,293	66,238	56,728	9,897		
Prec. 34, Haynes.....	20	19,230	338	20	20	2,192	16,640	29	71,775	33,670	28,125	3,267		
Prec. 35, Gobernador.....	82	32,377	1,172	469	1,148	1,751	4,618	109	495	119,054	16,385	12,119		
Prec. 36, No Agua.....	31	9,190	1,008	305	7,877	15,042	2,935	302,480	47,600	17,200	12,720			
Prec. 37, Tapicetas.....	124	89,522	3,202	542	969	16,108	50,724	15,042	2,935	302,480	44,400	24,725		
Prec. 38, Dulce.....	6	2,520	658	4	70	115	40	502	17,447	7,337	1,100	8,476		
Prec. 39, Rio del Oso.....	13	667	124	4	73	47	70	92	23,900	2,950	2,550	1,075		
Prec. 40, Hill.....	82	34,982	680	6	31,870	481	1,945	2	120,777	6,555	3,840	9,215		
<b>Roosevelt County.....</b>	<b>1,579</b>	<b>1,282,244</b>	<b>180,438</b>	<b>6,430</b>	<b>7,964</b>	<b>500,686</b>	<b>965</b>	<b>568,868</b>	<b>32</b>	<b>18,871</b>	<b>13,568,849</b>	<b>1,460,533</b>	<b>929,621</b>	<b>539,674</b>
Prec. 1, Portales.....	426	97,002	25,257	2,036	1,767	49,589	10	16,617	11	1,815	3,242,025	445,430	301,481	252,883
Prec. 2, Elida.....	158	285,902	16,053	545	1,040	161,194	40	104,721	2,309	1,989,929	193,120	103,655	60,000	
Prec. 3, Dereo.....	9	13,790	1,040	300	300	12,130	1	12,130	320	62,500	2,600	1,450	1,675	
Prec. 4, Floyd.....	126	82,417	12,858	528	30	65,489	1	2,928	583	1,264,465	123,885	97,975	72,200	
Prec. 5, Tolar.....	18	52,410	545	60	3,200	47,935	4,552	10	670	138,300	9,080	5,376	2,550	
Prec. 6, Longs.....	94	25,468	8,324	187	60	11,537	15,194	156	628	407,667	41,350	29,390	32,490	
Prec. 7, Arch.....	44	41,514	3,848	1	22,315	18,194	6,647	2	156	473,080	49,150	30,775	22,615	
Prec. 8, Friendship.....	11	18,423	1,466	289	321	13,933	68,738	2	61	107,615	7,005	4,520	5,060	
Prec. 9, Milnesand.....	44	80,878	3,320	422	410	16,123	64,715	2,461	75	280,232	25,060	13,425	19,692	
Prec. 10, Valley View.....	38	71,043	2,855	180	210	16,123	2,354	277	303,553	30,775	17,975	13,685		
Prec. 11, Rogers.....	79	32,477	13,227	160	563	23,976	3,397	1,465	630,440	86,220	51,515	56,716		
Prec. 12, Dora.....	90	42,880	13,026	463	125	6,462	38,573	98	1,465	698,895	62,475	50,170	57,984	
Prec. 13, Midway.....	36	40,099	4,087	50	2,251	33,573	23,056	5	138	715,670	45,410	32,095	12,153	
Prec. 15, Causey.....	96	49,832	13,360	7,400	14,088	23,056	3	95	668,280	47,690	29,150	42,855		
Prec. 16, Inez.....	38	44,592	7,400	121	125	6,365	94	4,244	806	229,080	16,000	9,950	17,610	
Prec. 17, Red Lake.....	24	15,470	1,198	102	4,401	15,680	15,680	59	59	135,340	15,250	6,250	8,785	
Prec. 18, Upton.....	13	21,440	980	100	35	10,108	13,800	55	144,100	8,850	6,200	7,450		
Prec. 20, Claudell.....	16	39,140	1,895	40	37,632	27,715	1,581	73	212,700	9,725	6,490	8,925		
Prec. 22, Perry.....	43	52,965	6,104	100	200	6,965	37,704	1,581	337,860	34,200	19,625	22,450		
Prec. 24, New Hope.....	44	30,327	4,771	564	745	386	29,704	157	307,135	26,900	16,615	16,950		
Prec. 25, Delphos.....	14	12,796	965	99	106	11,213	1	412	107,760	14,100	10,350	7,665		
Prec. 28, Emey.....	76	43,195	6,962	327	1,265	12,637	21,722	242	288,815	31,169	17,180	26,221		
Prec. 29, Kenna.....	10	13,525	490	75	200	1,865	810	564	97,060	15,900	9,900	7,650		
Prec. 30, Richland.....	31	22,511	4,200	242	321	4,067	13,563	88	235,915	17,950	11,435	12,665		
Prec. 31, Rock Lake.....	20	14,970	2,168	160	3,612	7,145	1,885	106,700	8,450	5,850	4,100			
<b>Sandoval County.....</b>	<b>1,309</b>	<b>238,128</b>	<b>14,270</b>	<b>2,431</b>	<b>2,538</b>	<b>22,753</b>	<b>41,432</b>	<b>149,844</b>	<b>916</b>	<b>3,946</b>	<b>3,195,010</b>	<b>627,783</b>	<b>455,543</b>	<b>215,474</b>
Prec. 1, Bernalillo.....	123	2,784	1,478	100	130	206	97	452	321	332,985	76,285	58,825	32,389	
Prec. 2, Sandoval.....	84	57,384	616	180	13	407	55,759	21	358	596,598	49,174	40,705	24,597	
Prec. 3, Casa Salazar.....	27	3,546	265	279	256	728	100	1,804	114	30,840	5,715	5,715	1,683	
Prec. 4, Cabezon.....	17	6,093	3	31	91	973	2,850	2,701	44	20,990	5,800	3,810	1,410	
Prec. 5, Gonzalitos.....	41	9,211	446	245	190	1,054	3,874	1,340	5	77,075	16,751	11,465	7,247	
Prec. 6, Cuba.....	115	9,029	1,801	276	277	2,019	1,583	2,891	182	175,289	59,687	32,935	3,765	
Prec. 7, La Jara.....	78	36,930	1,148	598	711	14,163	1,964	17,202	445	464,040	30,490	17,542	14,738	
Prec. 8, San Isidro.....	53	1,640	565	143	143	429	429	503	303	92,402	36,970	30,675	11,045	
Prec. 9, Canon de Jemez.....	24	5,839	183	8	240	15	122	1	20	53,040	10,250	8,430	7,045	
Prec. 10, Jemez Springs.....	12	1,991	230	22	44	264	552	663	4	114,800	29,640	8,060	5,450	
Prec. 11, Bland.....	6	3,329	132	50	125	2,350	737	135	135	55,405	26,950	12,180	2,850	
Prec. 12, Pena Blanca.....	118	1,871	1,027	197	84	73	10	224	6	170,115	35,133	31,150	15,870	
Prec. 13, Domingo.....	154	1,259	1,244	18	96	41	5	5	5	136,415	31,645	29,905	23,059	
Prec. 14, Algodones.....	188	1,531	1,371	35	21	235	18,449	1	49,005	6,350	4,400	2,200		
Prec. 15, Hagan.....	20	10,910	169	35	101	269	3,438	18	48,190	9,660	8,075	3,575		
Prec. 16, Placitas.....	6	4,023	586	3	147	15,123	184	289	46,300	19,760	7,700	7,400		
Prec. 17, Los Alamos.....	5	10,332	731	294	325	1,886	6,109	5	427	148,001	15,751	9,550	9,939	
Prec. 18, Regina.....	42	31,363	1,623	2	158	459	16,175	229	233,200	90,690	73,100	25,825		
Prec. 19, Vallecito.....	149	18,553	196	69	150	9	3,270	3,467	429	19,340	4,230	1,065		
Prec. 20, Chulilla.....	11	7,609	303	35	670	4,221	17	17	22,473	6,800	5,670	10		
Prec. 21, La Ventana.....	16	5,246	303	35	670	4,221	17	17	22,473	6,800	5,670	10		
<b>San Juan County 1.....</b>	<b>1,422</b>	<b>131,401</b>	<b>22,389</b>	<b>1,076</b>	<b>4,011</b>	<b>2,382</b>	<b>427</b>	<b>88,066</b>	<b>19</b>	<b>13,151</b>	<b>3,483,492</b>	<b>1,001,123</b>	<b>714,539</b>	<b>406,521</b>
Prec. 1, Pine River.....	33	5,779	370	92	309	48	3,839	621	129,490	22,675	21,300	11,755		
Prec. 2, Aztec.....	99	33,914	2,553	242	198	385	34	29,287	1,215	564,287	153,310	99,530	47,690	
Prec. 3, La Plata.....	70	14,363	2,998	249	1,181	164	30	8,663	1	276,876	49,875	26,480	29,195	
Prec. 4, Fruitland.....	51	4,449	1,253	11	126	52	2,288	719	242,430	69,700	51,475	18,315		
Prec. 5, East Farmington.....	131	10,634	2,487	43	578	101	10	1,254	630,270	272,300	206,950	62,020		
Prec. 6, Bloomfield.....	92	17,711	2,063	87	514	437	40	13,183	1,390	269,434	54,575	41,075	30,090	
Prec. 7, Largo.....	48	4,271	666	83	115	79	2,878	548	80,875	20,390	23,920	11,055		
Prec. 8, Flora Vista.....	77	8,750	1,688	74	350	253	4,390	1,905	313,825	68,750	44,500	28,555		
Prec. 9, Blanco.....	49	8,228	399	18	53	206	2	6,608	852	67,995	19,825	16,070	5,580	
Prec. 10, Cedar Hill.....	64	7,841	1,530	4										

NUMBER OF FARMS, FARM ACREAGE, AND SPECIFIED FARM VALUES, BY COUNTIES AND MINOR CIVIL DIVISIONS: 1930—Continued

COUNTY AND MINOR CIVIL DIVISION	Number of farms April 1, 1930	ALL LAND IN FARMS, APRIL 1, 1930, CLASSIFIED ACCORDING TO USE IN 1929									SPECIFIED FARM VALUES, APRIL 1, 1930				
		All land in farms (acres)	Crop land				Pasture land			Wood-land not used for pasture (acres)	All other land in farms (acres)	Farm land and buildings (dollars)	All farm buildings (dollars)	Farmers' dwellings (dollars)	Farm implements and machinery (dollars)
			Crops harvested (acres)	Crop failure (acres)	Idle or fallow (acres)	Plow-able (acres)	Wood-land (acres)	All other (acres)							
<b>San Miguel County</b> .....	<b>1,670</b>	<b>1,908,788</b>	<b>39,082</b>	<b>3,774</b>	<b>9,320</b>	<b>340,674</b>	<b>252,132</b>	<b>1,230,219</b>	<b>8,315</b>	<b>25,387</b>	<b>8,837,509</b>	<b>1,110,691</b>	<b>654,965</b>	<b>356,379</b>	
Prec. 1, San Miguel.....	22	7,057	342	163	77	1,828	3,504	173	118	552	28,050	1,375	900	4,520	
Prec. 2, La Cuesta.....	43	20,215	386	64	125	531	13,454	5,552	94	9	76,091	9,870	3,255	4,412	
Prec. 3, South Las Vegas.....	18	2,197	353	10	41	562		1,162		89	102,780	41,180	23,750	2,220	
Prec. 4, Tecolote.....	3	1,527	574	3	129			747		83	25,330	10,000	7,730	3,530	
Prec. 5, North Las Vegas.....	10	61	14			45				2	16,000	7,000	5,700	3,300	
Prec. 7, San Antonio.....	3	1,883	66	8	7	12	472	1,200	87	31	32,850	6,450	4,100	1,356	
Prec. 8, Upper Las Vegas.....	10	4,477	939	179	381	2,341	384		253	276,390	86,200	54,950	5,640		
Prec. 9, Pecos.....	32	5,797	671	158	50	672	1,344		100	2,202	308,862	63,060	48,500	11,823	
Prec. 10, Chaperito.....	33	179,087	187		89	304	40	178,427		40	769,921	30,265	13,475	4,770	
Prec. 11, San Geronimo.....	46	18,973	819	10	35	3,410	13,812	5,338	15	4	81,529	15,215	107,800	7,084	
Prec. 12, Rows.....	39	29,199	273	29	107	5,084	18,302	5,281		123	209,568	140,348	23,910	13,181	
Prec. 13, Rociada.....	21	9,219	1,071	260	338	2,741	2,423	1,057	1,285	44	201,200	43,423	23,910	13,181	
Prec. 14, Sapelo.....	27	5,634	835	16		3,659	894	72	2	156	37,820	16,505	10,635	11,720	
Prec. 15, Las Manuelitas.....	37	2,838	836	20	200	1,145	599	5		63	37,530	8,855	6,701	3,432	
Prec. 16, Union.....	45	13,240	664	67	441	3,026	66	8,901	19	56	67,012	19,175	13,110	5,835	
Prec. 17, Storrie Project.....	72	65,347	5,910	41	1,061	3,201		54,165		906	639,368	62,215	31,110	46,075	
Prec. 18, San Lorenzo.....	13	1,475	328	5	59	7	709			18	13,095	3,800	2,750	1,600	
Prec. 19, McKinley.....	34	20,094	637	10	457	1,545	4,474	12,943	100	248	43,348	2,790	1,955	1,975	
Prec. 20, San Juan.....	33	6,298	295	24	593	294	3,767	988		337	27,377	6,983	4,033	2,180	
Prec. 21, Casa Colorado.....	48	18,203	1,639	100	265	2,898	10,586	1,813	648	254	42,957	9,730	7,500	6,345	
Prec. 22, Sabinoso.....	29	47,094	505	100	202	7,508	9,368	20,150	2,005	1,250	226,564	18,475	7,550	8,555	
Prec. 23, San Jose.....	28	5,646	236	23		870	4,116	200	42	159	34,552	1,825	600	7,175	
Prec. 24, La Liendre.....	19	79,546	134	11	32	1,099	1,290	76,948		32	329,634	15,850	7,390	2,051	
Prec. 25, Pena Blanca.....	22	1,782	623	48	17	70		825	5	19	31,784	6,725	4,750	2,970	
Prec. 26, Los Alamos.....	9	54,290	1,078	114	30	1,070		51,784		204	305,142	19,750	10,500	8,450	
Prec. 27, San Pablo.....	26	2,930	611	40	40		2,279			7,126	13,701	5,055	3,805	1,830	
Prec. 28, Chavez.....	69	889,422	1,016	52	361	240,748	46,452	587,027	100	82	2,771,735	134,615	44,160	32,651	
Prec. 29, Canon de Manuelitas.....	31	2,802	554	198	59	538		699		43	39,199	8,380	6,010	5,289	
Prec. 30, Canon de Manuelitas.....	48	7,684	737	87		6,500	317			43	55,560	9,670	3,765	3,675	
Prec. 31, Puertocito.....	36	6,184	531			6,553				43	37,770	6,000	2,825	3,055	
Prec. 32, El Pueblo.....	14	3,895	391	235	110	2,622		106		431	41,766	6,700	4,150	3,077	
Prec. 33, Los Viejos.....	16	1,967	391	19	39	163	1,115			41	7,575	2,020	1,540	410	
Prec. 34, San Isidro.....	24	7,167	429	174	48	71	5,281	941	222	1	68,373	21,297	6,765	4,991	
Prec. 35, Las Gallinas.....	22	5,762	364	81	82	153	2,887	2,090	10	115	15,782	4,670	3,700	1,847	
Prec. 36, San Pedro.....	15	7,590	160	40	85	1,925	2,081	3,057	200	12	16,285	3,435	2,935	1,463	
Prec. 37, El Cerrito.....	3	57	52					3,470		5	1,225	360		622	
Prec. 38, Los Torres.....	6	4,328	184	14		3,151	960			19	18,300	5,400	3,700	1,000	
Prec. 39, Tecolote.....	13	1,177	195	20		218	585	143		106	8,950	1,355	950	1,665	
Prec. 40, Bernal.....	6	28,480	83	12	40	11,708	990	15,485	20	142	117,360	6,565	2,235	1,400	
Prec. 41, Canon Largo.....	24	7,921	450	41	331	67	655	5,829	326	222	48,205	9,330	6,000	3,425	
Prec. 42, Romeroville.....	27	6,211	401	14	71	380	1,660	3,613		72	61,031	11,270	7,455	4,322	
Prec. 43, San Agustín.....	34	13,753	543	198	134	144	6,278	6,057		399	90,840	25,500	18,550	6,590	
Prec. 44, Ojitos Frios.....	24	30,235	722	325	2,195		25,593		1,400	96	96,730	6,880	8,750	6,520	
Prec. 45, Cherryvale.....	14	29,396	1,029	14	323	20	40	27,874		96	210,124	18,190	8,560	8,490	
Prec. 46, Emphrazado.....	116	165,268	1,266	260	794	3,068	47,514	47,814	329	4,203	499,085	50,780	32,570	34,490	
Prec. 48, Trentonita.....	9	4,537	405			4,132				24,038	3,845	2,060	1,575		
Prec. 49, Agua Zarca.....	35	39,804	1,804	69	599	1,681	3,083	32,403	160	15	118,379	13,005	8,405	6,682	
Prec. 50, Guadalupe.....	31	10,113	933	198	81	1,530	6,183	197	1,021		79,430	10,905	5,420	1,692	
Prec. 51, San Ignacio.....	28	4,131	304	38	96	508	2,705	374		106	51,200	8,815	5,420	1,692	
Prec. 52, Las Colonias.....	22	19,194	420	2	20	1,017	2,000	16,374			89,308	7,770	3,725	4,765	
Prec. 53, Encinosa.....	20	10,568	410	20	120	463	4,722	4,833			50,416	1,955	1,475	3,195	
Prec. 55, Ribera.....	47	9,927	1,188	338	37	2,030	4,809	794	523	238	68,010	12,145	7,840	6,265	
Prec. 56, Gonzales.....	38	15,934	909	168	372	1,052	10,227	2,795	411		25,112	7,390	5,175	4,776	
Prec. 57, Trujillo.....	19	7,223	511	117	135	2,189	2,789	789	470	2,740	20,889	3,235	2,140	915	
Prec. 58, Santa Ana.....	11	2,614	159			411	1,590	295	124	36	5,602	1,460	1,140	670	
Prec. 59, Aurora.....	61	18,411	1,790	20	161	709	100	15,591		40	73,783	14,285	9,180	5,555	
Prec. 60, Rio de Mora.....	10	2,265	283	7		1,120	318	357	165	15	62,200	23,050	10,700	5,025	
Prec. 61, Willow Creek.....	9	883	110	32		121	306	285		20	4,678	580	400	345	
Prec. 62, Ojito de Las Montañas.....	4	381	53		90	140		95		3	31,550	9,700	8,150	6,420	
All other minor civil divs. (3) 1.....															
<b>Santa Fe County</b> .....	<b>687</b>	<b>441,895</b>	<b>10,234</b>	<b>623</b>	<b>2,854</b>	<b>31,387</b>	<b>61,511</b>	<b>329,023</b>	<b>490</b>	<b>5,783</b>	<b>2,488,020</b>	<b>638,632</b>	<b>423,431</b>	<b>200,963</b>	
Prec. 1, Pojoaque.....	84	1,449	745	6		7		561		130	215,650	58,600	43,410	22,125	
Prec. 2, Tesuque.....	40	673	277	4	31	6	45	8	40	262	241,315	130,545	89,550	9,205	
Prec. 3, Santa Fe.....	9	2,658	77	15	126		2,288		192		67,200	20,250	14,775	9,050	
Prec. 4, Santa Fe.....	11	115			6	5			15	17	49,600	34,100	7,660	6,850	
Prec. 5, Agua Fria.....	17	1,927	94	64	130	1,374	87	10	108	15	25,850	10,735	7,075	2,835	
Prec. 6, Clensu.....	40	49,213	274	18	171	905	2,064	43,860	1,021	165,628	47,300	36,425	18,375		
Prec. 7, Cerrillos.....	13	8,926	85	10	15	35	40	8,669		72	25,520	13,500	10,100	4,475	
Prec. 8, Galisteo.....	13	147,987	379	47	8	2,402	20,480	124,590	7	74	382,880	28,005	10,350	10,585	
Prec. 9, San Ildefonso.....	77	2,130	770	44	220	41	160	63	832	174,783	53,470	35,265	20,392		
Prec. 10, Stanley.....	43	102,036	2,262	120	1,055	19,850	182	75,708	10	2,839	262,282	25,794	14,318	21,340	
Prec. 11, Glorieta.....	4	1,040	48	2	43	15	717	198		17	5,500	820	215	15,467	
Prec. 14, Chimayo.....	51	773	396	10	87	22	158	29	25	46	105,920	39,580	31,080	5,600	
Prec. 15, Upper Santa Cruz.....	3	39	18	5	4			193	3		8,400	1,500	1,000	31,170	
Prec. 16, Lower Santa Cruz.....	107	1,62													

AGRICULTURE—NEW MEXICO

419

NUMBER OF FARMS, FARM ACREAGE, AND SPECIFIED FARM VALUES, BY COUNTIES AND MINOR CIVIL DIVISIONS: 1930—Continued

COUNTY AND MINOR CIVIL DIVISION	Number of farms April 1, 1930	ALL LAND IN FARMS, APRIL 1, 1930, CLASSIFIED ACCORDING TO USE IN 1929								SPECIFIED FARM VALUES, APRIL 1, 1930				
		All land in farms (acres)	Crop land			Pasture land			Wood land not used for pasture (acres)	All other land in farms (acres)	Farm land and buildings (dollars)	All farm buildings (dollars)	Farmers' dwellings (dollars)	Farm implements and machinery (dollars)
			Crops harvested (acres)	Crop fallure (acres)	Idle or fallow (acres)	Plow-able (acres)	Wood-land (acres)	All other (acres)						
<b>Sierra County—Continued.</b>														
Prec. 5, Cuchillo.....	45	11,014	372	27	33		140	10,055		220	108,500	10,910	8,080	11,432
Prec. 6, Hot Springs.....	22	3,341	24	15		12	1,490	1,369	153	278	48,905	5,850	4,050	4,650
Prec. 7, Monticello.....	54	32,270	331		28	18		31,737		155	214,015	34,200	22,400	23,735
Prec. 9, Hermosa.....	7	2,380			5	10		2,080		285	9,815	840	615	235
Prec. 10, Fairview.....	29	42,130	117	15	4			37,885		4,009	108,367	10,905	6,685	2,540
Prec. 11, Chloride.....	6	10,100	35			10		9,903		152	16,200	1,250	1,150	240
Prec. 12, Engle.....	4	433,394	1					433,393			492,240	11,900	4,375	14,000
Prec. 13, Lake Valley.....	44	92,051	140		6	105		91,787		13	336,340	40,450	21,925	16,319
Prec. 14, Derry.....	33	6,328	791	119	212	256	947	3,501		502	178,816	21,090	13,885	12,195
Prec. 15, Arroyo.....	53	5,994	810	53	120	299	534	4,138		36	200,699	14,975	10,425	10,425
Prec. 16, Faulkner.....	4	100,878	283	2	50			100,338		205	758,000	160,600	4,400	7,100
Prec. 18, Flores.....	19	6,802	788	51	140	24	414	5,061	350	34	118,226	10,800	6,675	6,195
Prec. 19, Placitas.....	39	7,591	242	4	14	18	5	7,050		268	80,410	8,400	7,350	5,170
Prec. 20, Cutter.....	7	44,021	4					44,017			44,004	7,900	4,800	5,470
Prec. 21, Caballo.....	13	1,042	136		36			860		10	22,820	4,500	2,850	2,870
<b>Socorro County.....</b>	<b>849</b>	<b>917,770</b>	<b>9,185</b>	<b>2,185</b>	<b>6,193</b>	<b>8,646</b>	<b>58,980</b>	<b>832,373</b>	<b>441</b>	<b>1,787</b>	<b>2,574,115</b>	<b>422,397</b>	<b>303,090</b>	<b>197,866</b>
Prec. 1, Socorro.....	3	71	61	9		40		217		155	3,605	800		200
Prec. 2, Lemitar.....	64	1,979	528	523	105	51		252		300	108,832	26,763	22,454	6,982
Prec. 3, Polvadera.....	44	1,605	372	301	16	79		69		7	85,500	18,040	13,440	6,145
Prec. 4, Sabinal.....	39	2,614	219	33	58	78		1,539		58	69,248	14,575	12,025	3,030
Prec. 5, La Joya.....	35	2,840	234	13	4	211		2,137		24	63,509	19,615	18,565	8,990
Prec. 7, San Antonio.....	59	2,469	176	416	768	706	30	3,373			70,150	30,695	27,500	1,690
Prec. 12, Magdalena.....	28	368,902	9			131		368,817		5	590,400	34,800	18,575	14,894
Prec. 15, Valverde.....	21	460	117	85	28	20		200			32,150	19,750	17,630	720
Prec. 16, San Juan.....	47	673	355	122	112	256		111		4	67,043	11,625	9,120	3,559
Prec. 18, Water Canon.....	16	3,851	75			114		3,685		7	32,228	4,219	2,820	3,655
Prec. 21, Luis Lopez.....	20	2,299	142	222	476	4		1,048			390	33,600	10,755	8,900
Prec. 24, Socorro.....	7	245	167	5	4	31				32	29,890	15,400	7,900	500
Prec. 25, San Pedro.....	26	925	109	105	146	75		132		16	267	34,125	6,450	3,850
Prec. 28, San Acacia.....	26	2,607	171	28	10	292		58		8	31,837	10,480	6,100	2,020
Prec. 30, Escondida.....	19	1,146	277	62	45	65		106		63	44,537	12,740	9,090	4,610
Prec. 31, Santa Rita.....	52	132,356	134	26	17	632		50,420		10	146,421	10,100	8,325	1,955
Prec. 33, Hansonburg.....	40	42,999	40					1,600		85	109,529	26,750	17,750	28,550
Prec. 36, Ranchos de La Joya.....	10	482	51	53	1	147		116		1	7,621	1,630	1,616	580
Prec. 38, Cherryville.....	25	26,684	29		6			160		1	88,139	12,760	7,740	8,701
Prec. 39, Las Nutrias.....	27	2,037	239	55	35	263		1,815		120	41,960	7,485	7,385	4,950
Prec. 40, Bosquecito.....	26	9,383	28	46	40	86		8,973		195	55,930	20,250	13,400	16,000
Prec. 41, Carthage.....	5	2,120						2,116		4	8,500	600	400	265
Prec. 42, Tokay.....	4	48	2	1	2					43	710	160	100	100
Prec. 43, La Mesa.....	6	36		36							5,200	3,850	2,250	
Prec. 45, Rosedale.....	27	146,330	3					146,325		2	262,755	34,975	22,330	13,285
Prec. 47, Ritoh.....	22	9,869						9,867		2	27,800	6,500	4,500	13,200
Prec. 48, Rayo.....	21	8,757						8,752		5	20,755	4,850	3,350	6,200
Prec. 49, Fairview.....	116	136,157	5,050	84	4,320	5,255	3,319	117,557		22	516,260	45,160	30,250	40,195
All other minor civil divs. (6)	5	7,466	7			144		7,313		2	26,140	10,620	6,220	3,125
<b>Taos County.....</b>	<b>1,423</b>	<b>147,247</b>	<b>22,186</b>	<b>899</b>	<b>4,686</b>	<b>11,218</b>	<b>22,946</b>	<b>48,950</b>	<b>1,308</b>	<b>40,084</b>	<b>2,976,870</b>	<b>700,012</b>	<b>518,310</b>	<b>236,990</b>
Prec. 1, Taos.....	154	2,035	1,544	67	155	21		225		22	84,316	15,720	10,950	13,467
Prec. 2, Cordovas.....	55	12,556	1,258	105	169	1,329		1,141		1,768	215,820	41,005	32,375	10,025
Prec. 3, Ranchos de Taos.....	58	20,552	1,276		3	3,144		5,428		10,700	229,705	48,950	40,710	17,040
Prec. 4, Arroyo.....	79	4,049	987	20	206	231		237		55	219,596	61,290	48,150	12,927
Prec. 5, Arroyo Seco.....	55	4,563	1,033	25	145	188		167		13	137,725	25,250	21,000	10,170
Prec. 6, Arroyo Hondo.....	42	7,389	813	13	57	197		1,024		3	2,345	165,485	29,635	20,110
Prec. 7, Questa.....	69	3,534	1,425	87	764	528		1,623		64	104,707	21,499	13,250	2,625
Prec. 8, Llano.....	79	1,165	864	51	29	139		37		34	11,600	32,560	25,700	8,280
Prec. 9, Charnisal.....	82	2,177	766	167	201	196		358		22	122,885	36,445	30,400	9,312
Prec. 10, Pomasco.....	63	1,112	694	33	312			190			115,140	33,800	26,250	10,730
Prec. 11, Cerro.....	50	5,001	1,616	34	1,745	674		158		47	206,701	26,000	18,700	17,930
Prec. 12, Ostitilla.....	58	3,220	1,255	113	434	441		642		105	193,840	45,855	31,175	13,582
Prec. 13, Ojo Caliente.....	20	7,158	168	30	133	73		3,401		1,267	60,600	19,675	14,650	4,835
Prec. 14, Amalia.....	52	2,145	1,189	4	70	177		11		21	105,670	16,075	12,965	10,222
Prec. 15, Tres Piedras.....	65	2,145	1,189	4	70	177		11		21	105,670	16,075	12,965	10,222
Prec. 16, Cieneguilla.....	52	32,633	1,577	14	20	685		2,360		138	108,630	25,015	18,005	20,580
Prec. 17, Carson.....	24	1,804	127	31	15	3		1,070		153	44,525	10,700	7,370	3,075
Prec. 19, Talpa.....	30	23,216	470	22	127	2,066		2,320		14,175	126,442	25,365	13,150	9,100
Prec. 20, Valdez.....	39	911	372	8	24	24		503		4	32,000	6,950	6,100	1,480
Prec. 21, Rio Pueblo.....	11	1,205	621	5	38	27		373		183	74,610	14,250	10,975	7,125
Prec. 22, Vadito.....	32	358	327	4	3	7		17		1	15,583	2,878	2,425	1,622
Prec. 23, San Cristobal.....	39	3,351	817	6		10		1,980		3	509	112,545	16,340	9,770
Prec. 24, Trampas.....	25	212	194			12				6	33,500	11,085	8,170	2,955
Prec. 25, Torarte.....	88	1,822	968	9	7			442		10	88,075	18,418	12,875	9,035
Prec. 27, El Valle.....	32	482	293	3	14	102				70	52,700	18,450	11,575	3,555
Prec. 28, El Canon.....	40	2,632	789		25	24		680		137	182,700	69,900	49,675	9,735
All other minor civil divs. (2)1	11	1,385	229	18	256	341		266		122	20,093	3,002	2,100	2,245
<b>Torrance County.....</b>	<b>1,055</b>	<b>1,207,071</b>	<b>87,552</b>	<b>3,184</b>	<b>6,694</b>	<b>309,427</b>	<b>64,073</b>	<b>689,509</b>	<b>4,213</b>	<b>42,496</b>	<b>4,634,558</b>	<b>603,604</b>	<b>544,890</b>	<b>543,489</b>
Prec. 1, Tajique.....	42	11,373	2,484	26	118	363		4,052		185	62,312	8,395	6,965	17,188
Prec. 2, Torreon.....	99	9,620	3,203	65	92	65		4,334		30	92,198	7,110	5,095	21,536
Prec. 3, Toranzo.....	92	7,683	3,500	40	148	2,013		1,019		175	127,829	12,330	10,690	14,000
Prec. 4, Cienega.....	26	6,616	2,222	110		7,030		85		195	132,846			

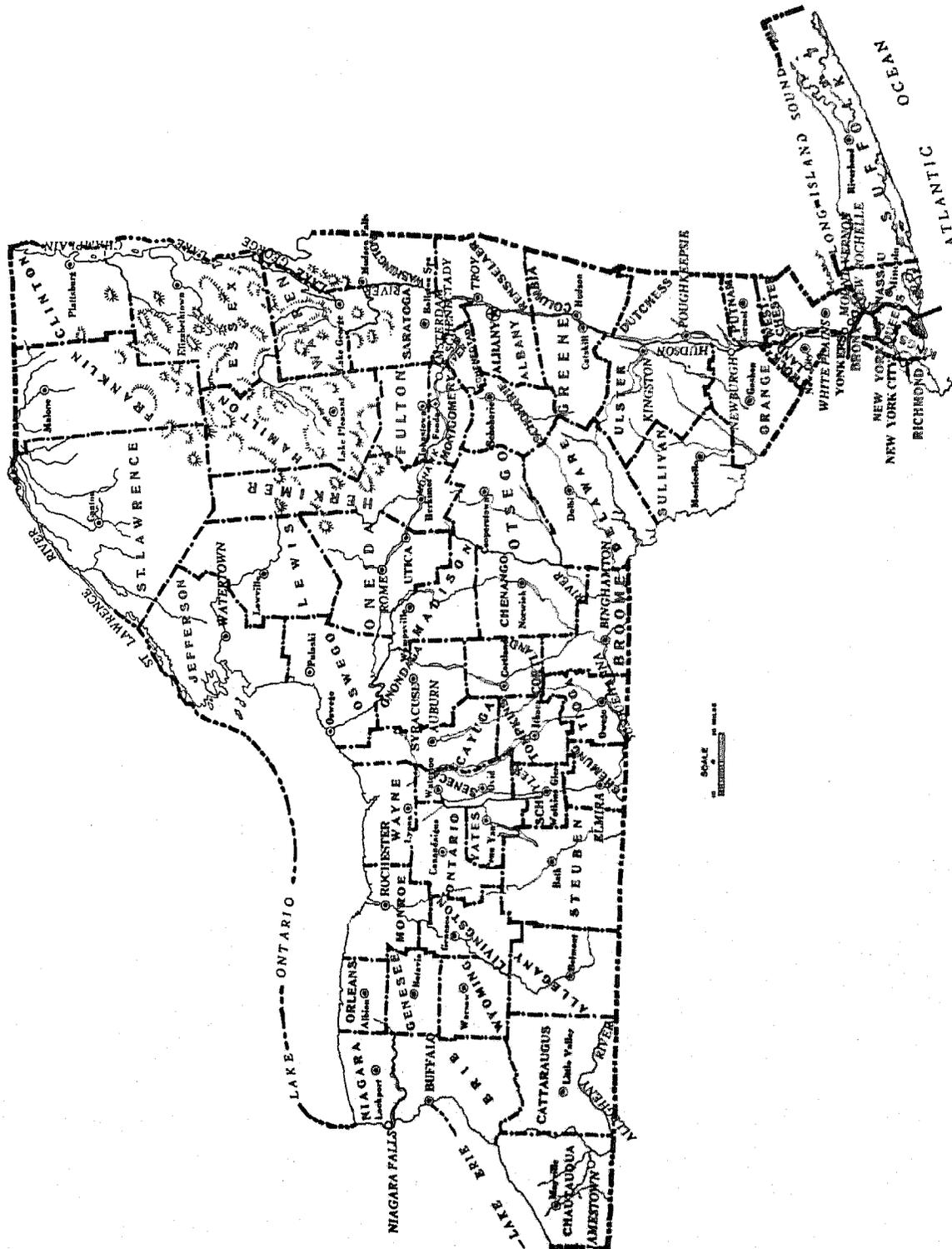
AGRICULTURE—NEW MEXICO

NUMBER OF FARMS, FARM ACREAGE, AND SPECIFIED FARM VALUES, BY COUNTIES AND MINOR CIVIL DIVISIONS: 1930—Continued

COUNTY AND MINOR CIVIL DIVISION	Number of farms April 1, 1930	ALL LAND IN FARMS, APRIL 1, 1930, CLASSIFIED ACCORDING TO USE IN 1920								SPECIFIED FARM VALUES, APRIL 1, 1930				
		All land in farms (acres)	Crop land			Pasture land			Wood-land not used for pasture (acres)	All other land in farms (acres)	Farm land and buildings (dollars)	All farm buildings (dollars)	Farmers' dwellings (dollars)	Farm implements and machinery (dollars)
			Crops harvested (acres)	Crop failure (acres)	Idle or fallow (acres)	Plow-able (acres)	Wood-land (acres)	All other (acres)						
<b>Torrance County—Continued.</b>														
Prec. 11, Pinos Wells.....	14	16,677	231	24	740	11,991	735	3,695	1	43,484	12,404	5,690	5,176	
Prec. 12, Encino.....	25	239,748	435	150	740	15,430	222,942	222,942	1	435,818	89,965	15,520	20,075	
Prec. 13, Abo.....	32	7,731	1,355	49	183	6,101	23	20	38,424	6,475	5,740	1,981		
Prec. 14, Lucy.....	14	49,814	602	40	40	800	47,652	720	331,275	44,925	31,885	5,140		
Prec. 15, Mountainair.....	79	23,050	9,216	10	618	389	10,487	1,824	208,330	17,925	11,476	27,425		
Prec. 16, McIntosh.....	34	21,937	3,326	7	1,360	17,244	14,711	646	332,223	42,370	26,150	53,844		
Prec. 17, Ewing.....	69	32,119	11,558	449	1,229	3,287	14,877	2,170	136,100	17,885	10,155	18,923		
Prec. 18, Cedarvale.....	38	27,085	2,216	32	10	5,274	5,233	7,172	196,146	31,555	20,880	19,290		
Prec. 19, Lucero.....	49	19,329	4,227	10	60	1,726	7,389	3,761	72,740	14,625	10,940	11,730		
Prec. 20, Varney.....	19	14,722	1,575	53	1,320	116	80,850	801	518,315	36,985	26,150	93,655		
Prec. 21, Wilson.....	105	120,653	16,069	1,305	1,012	9,265	23,898	10,711	184,530	20,475	12,785	18,049		
Prec. 22, Progreso.....	30	48,066	3,911	40	42	500	7,757	704	28,500	6,475	5,550	3,540		
Prec. 23, Derramadera.....	17	9,541	451	80	2,420	12,030	28,861	204,040	28,975	13,955	31,690			
Prec. 24, Federal.....	48	47,689	4,170	128	80	2,420	12,030	28,861	204,040	28,975	13,955	31,690		
<b>Union County</b> .....	<b>1,454</b>	<b>1,945,856</b>	<b>157,949</b>	<b>9,099</b>	<b>39,093</b>	<b>559,551</b>	<b>37,303</b>	<b>1,114,535</b>	<b>1,633</b>	<b>26,773</b>	<b>14,140,699</b>	<b>1,549,581</b>	<b>744,934</b>	<b>845,266</b>
Prec. 1, Clayton.....	43	35,110	4,030	770	2,116	10,198	17,593	403	305,360	69,175	18,210	18,780		
Prec. 2, Cimarron.....	25	77,852	1,982	265	630	13,602	1,360	60,023	589,610	48,760	27,700	20,600		
Prec. 3, Folsom.....	31	103,984	2,339	25	80	12,110	19,731	69,034	637,918	83,050	31,000	15,070		
Prec. 4, Sola.....	40	37,712	5,898	196	531	9,464	21,369	254	249,143	27,580	16,625	28,855		
Prec. 5,.....	12	17,200	435	28	28	3,327	475	12,875	79,590	7,550	3,750	1,800		
Prec. 6, Miera.....	12	27,140	380	35	100	5,440	21,000	185	128,560	18,800	4,000	3,490		
Prec. 7, Clapham.....	18	45,292	1,865	125	850	380	42,032	40	230,400	21,650	12,225	8,000		
Prec. 8, Clayton.....	72	45,823	6,955	337	6,130	23,634	3,844	98	543,750	70,600	21,330	37,460		
Prec. 10, Clayton.....	23	113,467	2,063	90	271	12,070	97,738	380	534,475	53,250	18,350	24,020		
Prec. 11, Clayton.....	57	22,626	4,051	63	1,317	12,601	705	3,089	338,860	69,075	15,675	24,745		
Prec. 15, Barney.....	51	45,765	6,250	625	1,096	14,378	22,496	890	320,470	38,650	21,050	24,390		
Prec. 16, Moss.....	25	27,916	1,613	240	24	24,422	1,435	200	169,740	15,650	2,920	5,260		
Prec. 17, Corrupa.....	29	20,777	1,467	170	175	18,668	301	301	180,910	10,865	6,325	7,360		
Prec. 19, Amistad.....	106	92,847	8,580	580	3,010	51,209	3,440	5	855,499	59,195	34,660	62,030		
Prec. 20, Ione.....	13	16,640	1,633	40	10	6,507	80	1,250	123,940	12,125	6,125	12,920		
Prec. 21, Hayden.....	51	81,965	6,323	242	2,090	45,408	26,792	1,110	666,060	51,150	26,400	42,010		
Prec. 23, Mt. Dora.....	61	85,300	6,637	393	944	13,096	802	1,786	522,448	69,052	37,212	34,666		
Prec. 24, Guy.....	29	46,347	2,516	211	368	16,172	26,145	835	224,338	17,350	11,600	8,325		
Prec. 25, Sedan.....	37	41,265	13,633	189	918	21,600	4,051	200	920,595	98,105	43,890	56,375		
Prec. 26, Malpie.....	16	23,440	3,357	395	110	400	19,178	199,180	14,950	7,160	4,330			
Prec. 27, Grenville.....	77	79,916	8,508	813	2,064	14,753	9,890	917	615,565	73,125	33,390	44,520		
Prec. 28, Centerville.....	34	41,775	3,112	30	217	10,283	24,944	3,189	320,995	20,075	14,875	14,775		
Prec. 30, Mount View.....	36	37,184	3,518	40	1,850	31,516	220	40	258,700	32,800	19,300	19,290		
Prec. 31, Lone Star.....	75	54,906	8,455	788	3,242	37,459	80	4,780	530,865	64,875	36,350	56,647		
Prec. 32, New Pasamonte.....	34	78,946	3,568	310	290	13,379	59,688	1,711	299,676	29,960	9,340	16,125		
Prec. 33, Capulin.....	33	53,721	4,198	601	461	6,130	44,230	101	332,870	44,450	24,725	13,960		
Prec. 34, Valley.....	11	142,411	1,662	100	100	4,130	131,032	2,682	558,880	59,600	45,850	13,260		
Prec. 35, Patterson.....	21	90,913	3,462	314	464	12,741	32,766	246	508,196	36,250	15,875	25,473		
Prec. 36, Sampson.....	37	31,443	3,332	130	405	5,307	20,079	143	204,588	20,831	10,098	11,772		
Prec. 37, Tate.....	17	35,130	2,465	125	1,033	9,168	32,281	1,191	417,385	35,845	23,085	34,662		
Prec. 38, Gladstone.....	53	50,329	6,568	128	1,717	17,815	6,265	140	338,550	58,875	25,550	34,715		
Prec. 39, New Home.....	51	34,424	8,294	263	2,960	37,674	1,295	770	596,836	62,055	37,350	54,910		
Prec. 40, Seneca.....	72	50,501	7,295	168	1,710	17,815	8,265	733	789,390	115,680	62,085	41,948		
Prec. 44, Des Moines.....	82	124,174	8,644	415	1,740	30,854	400	8,943	160,750	12,410	4,100	8,495		
Prec. 45, Kephart.....	12	22,170	1,858	85	1,207	9,687	400	290	98,070	11,590	5,950	4,555		
Prec. 46, Atencio.....	18	20,595	663	185	100	1,805	17,742	400	98,070	11,590	5,950	4,555		
<b>Valencia County</b> .....	<b>1,274</b>	<b>626,766</b>	<b>18,276</b>	<b>1,302</b>	<b>3,805</b>	<b>19,796</b>	<b>62,860</b>	<b>506,493</b>	<b>2,702</b>	<b>13,624</b>	<b>3,332,347</b>	<b>737,496</b>	<b>549,937</b>	<b>255,827</b>
Prec. 1, Los Lunas.....	30	20,969	543	83	55	12	24	20,249	1	227,205	41,500	27,990	12,350	
Prec. 2, Belen.....	67	1,814	645	9	60	999	32	12	124,792	61,050	45,450	11,287		
Prec. 3, Jaramas.....	114	2,065	862	26	25	1,121	2	17	146,107	39,895	37,645	12,931		
Prec. 4, Belen.....	31	774	323	41	888	21	1	1	54,490	22,914	20,375	6,803		
Prec. 5, Cubero.....	136	51,988	786	96	398	528	810	46,489	2,881	159,344	44,752	28,567		
Prec. 6, Seboyeta.....	46	670	253	5	8	356	48	36,725	18,900	14,600	2,140			
Prec. 7, Juan Mateo.....	12	161	76	44	2	32	5	2	10,255	4,240	3,125	2,421		
Prec. 8, San Mateo.....	4	13,389	61	12	4	1,681	11,470	26	22,700	3,200	3,000	2,800		
Prec. 9, Los Lentos.....	27	620	449	15	7	30	23	58	73,400	6,700	4,215	5,940		
Prec. 10, Peralta.....	114	4,467	1,939	15	7	2	933	1,404	4	313,740	65,810	41,455		
Prec. 11, Valencia.....	62	1,986	651	24	10	153	676	427	45	94,340	27,360	10,650		
Prec. 12, Adellino.....	26	2,062	778	12	6	113	1,049	22	82	138,110	34,100	28,750		
Prec. 13, Casa Colorado.....	27	1,175	224	30	78	180	219	280	23	141	70,775	16,075	11,160	
Prec. 14, San Lorenzo.....	62	46,357	1,819	239	1,710	6,388	1,780	29,571	9	4,841	132,872	18,935	12,070	
Prec. 16, Bluewater.....	10	2,794	406	94	187	235	1,820	392	120	58,910	9,825	5,175		
Prec. 17, San Rafael.....	39	192,336	810	23	6	179	2,450	189,101	67	363,086	28,210	22,250		
Prec. 18, Luna.....	45	5,841	834	89	845	1,011	60	2,876	126	48,005	17,595	13,600		
Prec. 19, Laguna.....	24	194,426	72	2	2	49,499	142,826	2,028	259,580	23,000	3,000	4,000		
Prec. 20, Rinconada.....	61	8,099	189	17	14	10	7,788	91	28,900	7,070	5,125	5,664		
Prec. 21, Trujillos.....	13	371	168	24	10	20	31	95	36,900	9,840	4,400	3,530		
Prec. 22, El Cerro.....	60	1,692	675	20	152	5	267	718	10	98,290	21,685	16,815		
Prec. 23, Grants.....	5	12,417	460	20	4	1	11,488	307	96,398	6,840	4,150	7,805		
Prec. 24, Jaramas.....	66	35,949	581	291	136	3,801	870	27,592	624	123,326	36,945	29,375		
Prec. 25, Scholle.....	14	30,667	210	10	67	695	4,022	4,099	1,500	56,173	18,025	9,310		
Prec. 27, Los Chavez.....	55	3,079	1,361	100	10	1,570	1	38	318,260	99,790	96,610	6,150		
Prec. 28, El Bosque.....	38	941	418	10	18	14	144	315	64,950	15,990	13,510	8,150		
Prec. 29, Tome.....	41	1,781	760	44	5	398	184	394</						

# NEW YORK

COUNTIES, PRINCIPAL CITIES, RIVERS, AND MOUNTAINS



AGRICULTURE—NEW YORK

NUMBER OF FARMS, FARM ACREAGE, AND SPECIFIED FARM VALUES, BY COUNTIES AND MINOR CIVIL DIVISIONS: 1930

COUNTY AND MINOR CIVIL DIVISION	Number of farms April 1, 1930	ALL LAND IN FARMS, APRIL 1, 1930, CLASSIFIED ACCORDING TO USE IN 1929									SPECIFIED FARM VALUES, APRIL 1, 1930				
		All land in farms (acres)	Crop land				Pasture land			Wood-land not used for pasture (acres)	All other land in farms (acres)	Farm land and buildings (dollars)	All farm buildings (dollars)	Farmers' dwellings (dollars)	Farm implements and machinery (dollars)
			Crops harvested (acres)	Crop failures (acres)	Idle or fallow (acres)	Plow-able (acres)	Wood-land (acres)	All other (acres)							
<b>THE STATE</b>	<b>159,806</b>	<b>17,979,633</b>	<b>8,959,936</b>	<b>169,393</b>	<b>1,025,966</b>	<b>2,375,854</b>	<b>1,949,441</b>	<b>2,974,860</b>	<b>1,684,798</b>	<b>940,375</b>	<b>1,315,904,741</b>	<b>715,819,989</b>	<b>368,893,839</b>	<b>173,608,369</b>	
<b>Albany County</b>	<b>1,927</b>	<b>202,518</b>	<b>80,150</b>	<b>3,551</b>	<b>25,179</b>	<b>26,323</b>	<b>9,652</b>	<b>20,237</b>	<b>21,637</b>	<b>12,763</b>	<b>16,202,890</b>	<b>9,710,055</b>	<b>5,686,705</b>	<b>2,370,058</b>	
Albany city	6	495	337	12	2	10	79	30	17	8	228,400	111,000	74,000	32,200	
Berne town	198	30,152	9,641	178	2,551	6,350	1,711	3,173	3,384	3,164	778,950	477,765	290,850	144,367	
Bethlehem town	250	21,109	10,415	532	2,882	3,062	895	935	1,625	1,163	3,273,550	1,848,130	1,107,000	370,750	
Coeysmans town	119	15,672	4,305	310	3,246	1,408	436	1,571	3,030	1,366	802,000	522,625	299,500	162,822	
Colonia town	369	16,514	7,885	697	2,442	1,896	741	702	1,163	985	4,679,050	2,476,600	1,358,400	536,769	
Guidelerland town	269	23,684	10,983	433	3,533	2,082	963	1,106	2,938	1,341	2,362,980	1,621,400	938,580	366,552	
Knox town	114	16,376	7,401	366	1,741	3,022	397	601	2,060	788	550,980	372,950	195,600	144,579	
New Scotland town	194	20,553	9,300	509	2,165	3,667	560	1,063	2,181	1,118	1,993,150	1,282,900	716,250	296,496	
Rensselaerville town	196	31,303	9,837	341	3,201	5,017	2,224	6,415	2,492	1,676	677,750	447,200	251,200	136,780	
Westerlo town	203	26,660	10,038	173	3,416	2,815	1,546	4,671	2,847	1,154	796,080	549,425	325,525	179,797	
<b>Allegany County</b>	<b>3,375</b>	<b>490,715</b>	<b>187,933</b>	<b>4,652</b>	<b>31,435</b>	<b>50,413</b>	<b>76,794</b>	<b>98,318</b>	<b>32,032</b>	<b>19,208</b>	<b>16,781,889</b>	<b>10,280,195</b>	<b>4,990,465</b>	<b>3,250,895</b>	
Alfred town	144	16,672	5,840	37	737	2,299	3,059	3,607	615	478	620,910	456,265	268,600	112,530	
Allen town	98	18,092	6,177	392	1,254	1,574	3,819	3,302	817	757	369,309	212,330	98,520	91,818	
Alma town	34	5,028	1,626	54	260	816	867	905	355	145	149,400	71,500	36,480	35,903	
Almond town	123	15,949	5,541	218	1,271	2,404	1,483	2,640	1,265	1,127	580,200	349,400	191,300	108,767	
Amity town	124	18,519	6,170	128	1,426	1,681	1,989	5,446	1,440	539	748,075	449,550	212,900	131,766	
Andover town	147	21,094	8,937	228	1,293	1,995	2,878	4,769	585	409	819,245	531,600	256,900	188,226	
Angelica town	123	17,762	6,305	211	999	1,294	2,579	3,990	1,150	1,234	754,650	531,100	173,450	111,569	
Belfast town	123	17,966	6,235	200	816	2,521	2,351	4,237	646	960	609,050	345,830	173,450	125,811	
Birdsall town	79	13,543	4,666	75	1,608	606	4,830	276	1,293	189	281,630	160,400	70,250	62,775	
Bolivar town	50	5,232	1,287	110	356	760	826	1,179	455	229	250,550	144,075	75,380	39,275	
Burns town	123	15,464	6,437	278	1,476	1,419	1,660	2,066	1,542	566	607,070	360,400	172,450	113,230	
Cameadesa town	134	17,391	5,858	94	1,164	1,568	2,167	3,619	1,715	1,275	691,280	421,650	206,680	108,674	
Centerville town	119	20,691	7,057	156	1,208	2,414	4,082	4,815	465	494	519,400	291,125	136,375	117,184	
Clarksville town	112	17,250	4,709	66	897	1,538	2,968	5,852	1,101	1,006	647,000	320,520	147,750	102,580	
Cuba town	152	21,950	6,508	254	1,877	1,879	2,384	4,152	535	533	998,550	633,000	304,800	160,783	
Friendship town	146	17,881	6,364	233	1,801	1,879	3,304	2,228	2,879	367	691,350	384,250	206,300	76,929	
Genesee town	111	14,086	2,165	19	790	1,552	2,240	2,811	1,658	963	376,450	235,820	112,940	108,302	
Granger town	109	15,414	5,310	332	1,451	1,262	2,668	1,560	2,345	834	382,375	215,300	118,500	96,640	
Grove town	127	16,022	6,020	392	1,451	1,262	2,668	1,560	2,345	834	375,320	215,300	118,500	96,640	
Hume town	170	20,809	8,060	185	1,048	1,988	3,274	4,399	528	414	641,975	371,450	171,700	107,242	
Independence town	121	19,982	6,287	98	1,268	2,281	2,150	4,989	782	623	559,550	331,650	155,900	98,504	
New Hudson town	126	18,655	6,713	146	1,014	2,018	3,274	4,399	528	414	641,975	371,450	171,700	107,242	
Rushford town	128	15,922	5,294	77	1,234	2,608	3,531	2,856	2,107	933	626,400	427,125	184,800	126,865	
Seio town	116	18,540	6,623	139	610	1,658	2,767	2,241	1,081	439	280,105	159,125	85,800	58,585	
Ward town	71	13,549	4,667	134	358	1,243	1,729	3,630	1,105	298	816,950	519,550	265,050	162,400	
Wellsville town	121	15,464	6,437	29	1,602	503	1,912	5,693	339	148	326,150	221,950	106,650	83,900	
West Almond town	86	18,409	7,637	101	519	1,512	3,235	2,496	993	1,806	676,600	394,550	204,550	140,745	
Willing town	129	18,409	7,637	101	519	1,512	3,235	2,496	993	1,806	676,600	394,550	204,550	140,745	
Wirt town	119	14,849	4,368	181	2,280	2,014	1,726	2,200	955	1,125	447,570	268,300	159,950	90,820	
<b>Bronx County</b>	<b>15</b>	<b>172</b>	<b>91</b>	<b>24</b>	<b>8</b>	<b>5</b>	<b>4</b>	<b>40</b>	<b>4</b>	<b>40</b>	<b>380,000</b>	<b>79,200</b>	<b>59,500</b>	<b>12,550</b>	
Bronx borough (part of New York city)	15	172	91	24	8	5	4	40	4	40	380,000	79,200	59,500	12,550	
<b>Broome County</b>	<b>3,104</b>	<b>336,035</b>	<b>106,727</b>	<b>2,300</b>	<b>17,443</b>	<b>56,528</b>	<b>36,122</b>	<b>68,111</b>	<b>38,824</b>	<b>9,980</b>	<b>19,718,345</b>	<b>11,197,822</b>	<b>5,915,347</b>	<b>2,644,000</b>	
Barker town	159	21,246	6,555	75	1,144	2,336	2,428	4,924	3,271	513	876,640	487,328	225,750	161,728	
Binghamton town	152	14,802	5,626	148	757	1,806	1,122	3,023	1,734	586	1,432,000	638,650	280,450	133,555	
Chehanggo town	186	16,392	5,437	84	1,191	2,558	907	3,368	1,993	854	1,389,780	836,875	556,595	145,965	
Colesville town	417	43,423	14,031	187	1,762	6,545	4,343	11,990	3,882	683	2,130,624	1,278,019	706,147	410,710	
Conklin town	91	9,225	3,347	138	803	1,412	930	1,890	343	372	819,650	459,700	245,000	92,105	
Dickinson town	12	1,098	423	36	682	1,182	36	273	48	136	422,500	225,000	113,100	24,558	
Fenton town	200	16,996	6,710	36	682	1,182	2,105	4,062	1,304	270	1,494,002	771,015	410,000	148,445	
Kirkwood town	290	16,489	5,607	90	2,299	1,438	550	4,065	1,933	496	1,568,900	602,990	568,560	109,261	
Lisle town	200	24,761	8,914	147	1,082	5,365	3,193	4,504	1,276	280	953,750	581,650	244,950	173,966	
Maine town	292	26,016	8,922	269	2,585	3,335	2,844	5,583	1,816	659	1,267,000	810,550	472,150	206,698	
Nanticoke town	87	12,298	3,120	81	937	2,259	1,278	3,177	1,152	194	237,460	229,075	107,275	75,855	
Sanford town	290	44,565	9,136	174	985	13,089	8,333	4,058	7,260	1,537	1,552,400	812,200	376,400	224,315	
Triangle town	150	21,975	8,201	72	318	3,881	2,227	5,335	1,849	451	1,730,845	928,275	519,200	161,583	
Union town	188	11,919	4,570	243	603	3,155	670	1,317	849	512	1,471,288	887,250	480,300	222,660	
Vestal town	214	19,338	6,304	284	1,081	2,522	1,637	3,624	2,748	1,038	1,471,288	887,250	480,300	222,660	
Windsor town	296	35,292	9,854	272	1,218	4,862	3,399	6,638	7,650	1,399	1,524,150	933,675	511,030	224,662	
<b>Cattaraugus County</b>	<b>3,999</b>	<b>544,704</b>	<b>158,417</b>	<b>3,535</b>	<b>27,016</b>	<b>77,827</b>	<b>98,045</b>	<b>132,738</b>	<b>29,830</b>	<b>17,296</b>	<b>23,848,965</b>	<b>14,187,489</b>	<b>7,058,837</b>	<b>3,885,843</b>	
Allegany town	232	24,609	6,421	96	898	2,984	5,756	4,344	2,944	1,166	1,974,600	1,027,470	534,050	268,135	
Ashford town	223	28,938	8,074	96	3,260	2,839	6,598	6,044	1,664	563	1,276,700	677,585	382,025	176,486	
Carrollton town	52	6,034	1,033	12	478	979	1,063	310	1,506	653	349,400	211,900	114,000	37,844	
Cold Spring town	94	12,121	3,015	129	260	1,076	2,708	2,381	2,360	192	525,985	312,558	148,500	82,737	
Coneango town															



# AGRICULTURE—NEW YORK

NUMBER OF FARMS, FARM ACREAGE, AND SPECIFIED FARM VALUES, BY COUNTIES AND MINOR CIVIL DIVISIONS: 1930—Continued

COUNTY AND MINOR CIVIL DIVISION	Number of farms April 1, 1930	ALL LAND IN FARMS, APRIL 1, 1930, CLASSIFIED ACCORDING TO USE IN 1929								SPECIFIED FARM VALUES, APRIL 1, 1930				
		All land in farms (acres)	Crop land			Pasture land			Wood-land not used for pasture (acres)	All other land in farms (acres)	Farm land and buildings (dollars)	All farm buildings (dollars)	Farmers' dwellings (dollars)	Farm implements and machinery (dollars)
			Crops harvested (acres)	Crop failure (acres)	Idle or fallow (acres)	Flow-able (acres)	Wood-land (acres)	All other (acres)						
<b>Cattaraugus County—Continued.</b>														
Leon town.....	134	19,335	6,417	205	474	3,809	3,480	4,018	468	484	743,206	485,150	222,800	144,875
Little Valley town.....	68	8,806	1,633	224	422	1,219	1,838	1,851	963	716	448,400	237,600	128,900	71,350
Lyndon town.....	101	17,344	5,012	80	146	1,776	2,768	6,417	17	528	497,900	313,400	146,100	135,820
Machias town.....	128	17,801	5,159	128	765	3,269	3,188	4,014	321	957	754,540	497,973	246,000	133,092
Mansfield town.....	124	20,398	5,968	23	696	2,726	3,217	6,285	1,073	416	719,500	404,150	195,525	140,560
Napoli town.....	135	17,743	5,277	22	1,222	3,916	2,770	3,412	859	265	630,750	349,610	176,790	94,595
New Albion town.....	166	22,117	6,995	70	720	3,947	3,742	5,629	504	510	984,525	714,360	354,317	151,038
Olean town.....	71	7,469	1,622	20	1,606	2,000	896	356	550	419	670,400	412,500	164,600	60,810
Otto town.....	106	17,290	4,992	220	745	3,294	2,916	2,799	854	549	707,700	365,820	167,630	108,505
Perryburg town.....	184	17,191	6,503	539	1,996	2,267	1,158	2,517	1,267	644	959,900	630,650	309,900	127,787
Persia town.....	87	10,730	3,368	110	221	1,330	2,066	2,865	155	45	544,250	341,100	209,900	82,685
Portville town.....	45	5,442	1,389	44	380	807	984	915	795	128	433,850	230,325	138,900	55,920
Randolph town.....	137	16,363	5,609	84	320	3,008	2,599	3,287	1,006	450	834,475	493,050	233,750	130,380
Red House town.....	30	2,511	581	-----	177	370	781	303	212	87	154,000	88,700	57,000	14,075
Salamanca town.....	46	4,370	855	11	352	461	828	266	1,047	530	289,750	164,250	104,940	29,846
South Valley town.....	40	5,780	1,176	1	138	221	2,064	565	1,489	96	71,635	38,575	17,525	15,090
Yorkshire town.....	173	10,337	5,903	32	992	2,029	3,499	5,417	617	848	953,280	551,612	282,440	124,681
Allegany Indian Reservation.....	5	990	218	25	145	54	427	100	14	13	65,600	31,500	19,000	3,140
Cattaraugus Indian Reservation (part).....	35	1,741	300	35	179	31	14	966	82	164	41,500	33,200	26,500	3,050
<b>Cayuga County.....</b>	<b>3,865</b>	<b>372,890</b>	<b>184,864</b>	<b>3,748</b>	<b>43,313</b>	<b>40,236</b>	<b>20,473</b>	<b>35,423</b>	<b>22,493</b>	<b>21,442</b>	<b>21,761,367</b>	<b>14,269,023</b>	<b>6,968,177</b>	<b>3,993,037</b>
Auburn city.....	17	794	466	10	56	57	24	79	-----	62	261,800	157,000	82,000	22,225
Aurelius town.....	193	18,409	10,690	137	2,501	2,075	402	1,445	565	594	1,715,500	1,041,618	511,550	214,487
Busti town.....	139	11,495	6,002	06	1,456	1,638	443	847	563	480	1,016,600	668,540	337,050	150,411
Cato town.....	195	17,294	8,412	196	2,425	2,163	565	1,438	823	1,252	1,102,100	916,450	430,650	239,614
Conquest town.....	190	20,073	7,783	197	2,517	1,687	1,602	2,478	2,248	1,591	795,975	487,875	235,875	162,406
Fleming town.....	136	11,845	7,650	183	487	954	422	529	273	1,347	1,092,350	647,700	372,500	165,547
Genoa town.....	220	23,106	13,804	299	1,908	2,101	1,616	855	1,100	1,423	1,187,400	806,050	387,050	280,256
Ira town.....	249	21,636	9,435	150	1,280	1,835	788	2,834	1,761	2,553	1,155,850	638,650	304,500	247,264
Ledyard town.....	169	21,079	11,510	227	3,230	2,372	1,850	705	1,011	1,174	994,932	640,600	299,500	205,654
Locke town.....	107	11,911	4,629	162	1,612	1,838	755	1,716	721	478	509,620	324,625	162,050	93,130
Mentz town.....	119	7,633	3,294	81	2,330	835	171	211	206	505	549,950	288,200	139,850	85,850
Montezuma town.....	101	9,168	4,928	450	726	1,149	302	925	241	447	514,530	306,090	142,525	65,460
Moravia town.....	134	15,510	6,366	81	1,098	2,869	960	3,087	1,472	597	730,000	463,125	227,850	148,584
Niles town.....	262	21,684	11,416	256	3,387	2,296	1,373	929	1,065	970	1,029,310	571,690	344,000	218,985
Owasco town.....	136	10,998	5,607	71	1,960	2,181	468	680	717	577	967,890	618,625	320,650	155,388
Scipio town.....	185	21,247	13,734	194	1,734	1,564	694	862	1,048	1,417	1,352,050	1,084,715	431,177	239,465
Sempronius town.....	114	13,144	4,595	50	1,663	1,093	1,207	2,606	1,461	529	1,393,300	267,100	111,650	96,680
Bennett town.....	176	16,131	8,397	151	1,524	3,010	406	1,200	642	831	1,586,850	1,173,960	566,750	252,076
Springport town.....	111	11,690	6,544	45	1,446	1,516	1,765	3,937	431	802	738,810	566,190	296,675	114,556
Sterling town.....	236	21,187	9,308	154	1,852	2,028	1,403	2,307	1,262	1,143	1,001,920	630,390	317,750	233,231
Summerhill town.....	111	14,040	4,690	78	2,422	1,282	1,256	2,966	847	429	419,020	270,360	152,475	85,992
Throop town.....	112	9,086	4,859	118	1,422	1,147	299	1,013	300	905	687,085	423,535	242,100	116,550
Venice town.....	229	24,387	12,538	290	2,204	2,255	1,297	1,948	2,115	1,686	999,905	598,450	305,400	183,079
Victory town.....	209	19,369	8,207	133	2,893	1,444	1,229	3,126	1,621	716	939,120	646,225	343,700	223,956
<b>Chautauqua County.....</b>	<b>6,410</b>	<b>588,635</b>	<b>190,089</b>	<b>5,635</b>	<b>35,119</b>	<b>61,012</b>	<b>85,980</b>	<b>112,040</b>	<b>32,965</b>	<b>35,815</b>	<b>43,477,826</b>	<b>24,133,561</b>	<b>13,565,163</b>	<b>5,554,016</b>
Arkwright town.....	198	20,524	6,889	133	1,198	2,309	3,024	5,416	927	628	815,800	452,175	228,685	147,965
Busti town.....	275	21,903	7,770	65	2,151	2,054	4,196	3,742	697	1,228	1,060,395	617,095	329,400	226,860
Carroll town.....	154	16,535	5,228	89	360	2,698	2,343	3,666	855	296	915,490	533,855	273,400	143,080
Charlotte town.....	151	17,440	5,601	281	644	4,045	3,318	2,507	355	756	735,790	499,620	260,300	133,281
Chautauqua town.....	305	31,600	9,572	139	1,816	4,256	5,289	7,935	1,022	1,231	1,629,436	938,100	533,720	260,027
Cherry Creek town.....	167	20,420	5,246	223	2,186	3,640	3,171	3,512	1,383	1,039	833,700	507,630	247,150	157,835
Clymer town.....	222	20,612	4,802	12	790	1,888	2,903	7,370	1,819	528	954,800	647,210	325,195	187,090
Dunkirk town.....	90	2,694	1,011	70	270	254	114	149	47	199	687,925	326,410	190,350	99,168
Ellery town.....	313	25,699	8,041	192	2,594	4,599	2,853	3,938	2,128	1,054	1,895,490	1,124,840	658,750	197,397
Ellicott town.....	199	12,916	4,832	32	1,035	1,057	1,527	2,839	647	947	1,885,550	1,030,500	570,000	202,450
Ellington town.....	196	19,212	5,631	32	1,310	2,664	4,058	4,870	256	662	832,932	530,100	281,050	146,295
French Creek town.....	178	19,416	4,843	23	919	2,009	4,403	6,184	425	589	699,550	459,790	210,060	136,922
Gerry town.....	148	10,807	4,436	169	1,024	1,581	2,074	5,128	665	1,552	818,963	486,975	264,300	122,808
Hanover town.....	413	29,063	14,019	860	2,736	1,588	3,370	3,288	1,176	2,016	3,394,307	1,589,138	895,458	400,459
Harmony town.....	233	21,176	6,360	122	1,050	3,296	5,365	3,681	724	578	1,054,002	705,543	366,650	161,414
Kiantona town.....	112	10,633	3,663	49	708	601	1,339	3,369	414	490	858,700	493,450	267,825	112,380
Mina town.....	160	19,283	6,193	110	577	2,421	3,553	5,051	537	541	599,750	362,500	190,900	155,967
North Harmony town.....	175	20,192	4,889	195	1,014	2,409	3,909	5,155	1,203	1,418	941,189	549,065	294,250	165,874
Poland town.....	213	18,155	6,011	52	855	2,361	3,364	4,545	429	538	1,496,435	942,625	495,400	194,193
Pomfret town.....	554	23,915	12,438	378	1,881	1,847	3,107	2,325	671	1,568	5,273,787	2,775,736	1,084,536	455,719
Portland town.....	310	17,992	10,193	220	1,599	930	1,453	1,430	680	1,367	3,291,987	1,690,900	963,000	245,383
Ripley town.....	302	23,705	9,627	558	2,294	2,290	2,816	3,070	1,161	1,889	2,610,450	1,393,540	772,800	246,812
Sheridan town.....	357	20,416	10,409	918	1,604	1,929	1,671	1,574	748	1,420	3,265,810	1,671,700	994,800	449,216

AGRICULTURE—NEW YORK

NUMBER OF FARMS, FARM ACREAGE, AND SPECIFIED FARM VALUES, BY COUNTIES AND MINOR CIVIL DIVISIONS: 1930—Continued

COUNTY AND MINOR CIVIL DIVISION	Number of farms April 1, 1930	ALL LAND IN FARMS, APRIL 1, 1930, CLASSIFIED ACCORDING TO USE IN 1929										SPECIFIED FARM VALUES, APRIL 1, 1930			
		All land in farms (acres)	Crop land				Pasture land			Wood-land not used for pasture (acres)	All other land in farms (acres)	Farm land and buildings (dollars)	All farm buildings (dollars)	Farmers' dwellings (dollars)	Farm implements and machinery (dollars)
			Crops harvested (acres)	Crop failure (acres)	Idle or fallow (acres)	Plow-able (acres)	Wood-land (acres)	All other (acres)							
<b>Chenango County</b> .....	<b>3,333</b>	<b>465,968</b>	<b>147,968</b>	<b>896</b>	<b>18,539</b>	<b>62,890</b>	<b>62,900</b>	<b>129,475</b>	<b>33,999</b>	<b>14,009</b>	<b>17,547,740</b>	<b>10,806,825</b>	<b>5,202,748</b>	<b>3,868,173</b>	
Afton town.....	226	24,022	7,455	41	479	2,978	2,073	6,109	4,055	832	1,450,616	920,950	500,150	194,680	
Bainbridge town.....	160	17,303	5,173	23	1,051	3,943	1,887	2,123	2,104	1,599	1,130,100	734,600	389,300	137,148	
Columbus town.....	145	22,106	6,353	67	1,212	2,477	2,550	8,424	442	581	638,200	445,200	199,200	172,810	
Coventry town.....	186	25,284	7,059	13	814	2,358	3,962	9,493	1,375	244	702,040	442,305	207,575	155,822	
German town.....	63	11,956	3,496	19	439	1,004	3,526	2,307	621	244	190,175	123,960	59,550	52,610	
Greene town.....	311	39,551	13,818	59	871	5,212	3,694	11,045	4,207	363	1,868,910	1,128,310	602,600	335,812	
Guilford town.....	268	34,826	11,278	33	426	3,610	3,575	12,570	2,971	244	1,458,040	906,500	435,000	279,709	
Lincolnton town.....	100	13,935	4,268	60	545	1,894	3,673	2,151	1,120	594	335,470	205,374	105,430	79,182	
McDonough town.....	102	17,932	4,789	9	681	1,353	2,868	6,507	981	834	333,160	210,370	105,205	76,021	
New Berlin town.....	209	25,656	8,515	28	956	4,580	2,976	6,115	1,735	751	1,048,065	636,240	302,600	208,812	
North Norwich town.....	132	15,383	5,422	18	544	1,428	1,872	4,572	1,080	377	700,350	386,550	198,550	114,975	
Norwich town.....	189	23,074	6,890	30	377	6,407	2,367	5,258	1,423	332	1,160,005	636,400	302,900	215,054	
Otselic town.....	113	17,415	5,355	15	590	2,710	2,793	4,573	911	468	413,610	249,400	118,750	100,730	
Oxford town.....	211	31,191	9,787	49	644	3,223	4,892	9,484	2,101	1,111	1,430,044	970,831	473,601	298,919	
Pharsalia town.....	89	15,289	4,992	16	188	830	2,909	4,608	1,002	114	438,044	142,025	63,210	76,720	
Pitcher town.....	103	16,154	5,714	66	365	1,500	1,979	5,439	795	296	395,150	217,740	90,600	112,678	
Plymouth town.....	166	25,016	8,865	173	4	3,921	4,028	6,124	568	703	731,830	396,110	204,400	151,969	
Freshford town.....	98	19,439	6,971	4	276	306	2,094	8,795	525	465	437,150	279,100	104,800	99,281	
Epherburne town.....	189	19,815	6,985	98	1,429	4,498	1,812	2,134	1,384	1,775	1,235,750	694,350	327,850	195,073	
Smithville town.....	172	29,368	8,653	23	853	4,353	4,649	6,739	3,188	910	855,150	538,000	186,575	135,177	
Smyrna town.....	171	21,861	7,190	52	302	4,895	3,031	4,925	821	645	773,200	508,850	224,900	177,912	
<b>Clinton County</b> .....	<b>2,852</b>	<b>429,088</b>	<b>144,415</b>	<b>1,275</b>	<b>2,969</b>	<b>38,022</b>	<b>100,940</b>	<b>98,327</b>	<b>43,183</b>	<b>11,057</b>	<b>19,490,956</b>	<b>10,672,184</b>	<b>5,332,978</b>	<b>2,786,377</b>	
Altona town.....	217	41,393	9,116	107	363	108	10,318	14,837	6,131	410	1,186,650	698,950	294,125	159,960	
Ausable town.....	76	15,039	4,645	28	400	806	3,780	2,719	2,538	380	560,400	343,800	163,250	96,730	
Beekmantown town.....	247	33,163	13,288	254	456	2,636	4,442	7,677	4,060	350	1,066,350	953,300	417,950	271,120	
Black Brook town.....	145	20,640	4,996	1	215	1,454	9,770	886	704	2,632	488,000	329,050	193,300	91,410	
Champlain town.....	215	28,673	13,698	105	44	2,972	6,351	3,236	1,885	412	1,899,900	909,250	421,516	250,865	
Chazy town.....	194	38,418	13,679	129	35	2,335	6,370	10,356	4,115	1,399	2,022,844	1,028,050	438,000	220,400	
Clinton town.....	188	28,522	11,445	14	6	2,265	9,668	7,934	5,760	1,450	1,436,500	720,475	349,550	165,090	
Dannemora town.....	41	7,212	1,683	25	5	920	1,709	1,214	1,630	26	298,842	146,133	67,650	29,533	
Ellenburg town.....	277	44,636	16,666	12	75	1,326	11,419	12,617	1,988	633	2,133,000	1,086,676	478,612	260,071	
Moers town.....	369	48,583	15,412	79	183	2,678	11,545	15,721	2,456	609	1,901,800	1,032,250	528,350	288,611	
Peru town.....	233	33,129	13,375	141	228	3,280	7,805	3,677	3,894	729	2,033,100	1,092,150	494,375	254,542	
Plattsburg town.....	217	20,414	7,970	278	360	2,064	2,434	4,792	2,029	487	1,627,029	977,000	478,750	234,186	
Saranac town.....	290	40,778	12,290	53	226	1,311	9,213	12,258	4,137	1,290	1,423,000	922,200	529,700	297,385	
Schuyler Falls town.....	153	18,468	6,182	49	624	1,867	6,126	1,424	1,746	490	813,550	512,850	287,850	106,111	
<b>Columbia County</b> .....	<b>2,144</b>	<b>276,426</b>	<b>109,398</b>	<b>3,157</b>	<b>85,106</b>	<b>51,268</b>	<b>10,780</b>	<b>29,657</b>	<b>39,589</b>	<b>16,803</b>	<b>22,390,982</b>	<b>12,943,927</b>	<b>7,245,880</b>	<b>2,740,673</b>	
Ancram town.....	79	18,062	5,247	11	602	7,397	742	1,606	1,878	579	997,200	629,250	313,100	116,195	
Annerville town.....	70	15,956	3,825	92	816	2,579	1,813	1,724	4,705	1,452	736,200	463,800	195,900	72,754	
Canaan town.....	141	16,547	4,115	123	21	1,431	2,214	1,443	4,505	1,220	910,900	624,450	341,620	88,112	
Chatham town.....	187	25,796	9,442	241	2,559	5,368	790	1,462	2,454	1,280	1,509,900	1,045,300	577,200	210,617	
Claverack town.....	152	22,531	8,919	339	1,589	4,327	601	3,022	2,323	1,330	1,079,690	1,021,400	553,010	214,688	
Clermont town.....	131	19,956	6,543	180	828	1,647	285	604	948	921	1,557,400	851,050	574,800	181,487	
Copake town.....	80	17,978	5,236	153	1,223	4,156	644	2,911	2,822	833	861,007	491,650	297,700	108,253	
Gallops town.....	116	16,848	4,807	8	3,515	2,193	205	2,668	3,157	268	765,700	528,000	320,800	93,426	
German town.....	197	6,687	4,636	215	450	363	173	346	256	849	2,149,700	1,134,950	711,100	197,026	
Germany town.....	177	22,824	9,286	393	1,505	5,335	881	2,087	2,109	1,248	1,453,480	664,097	533,250	177,745	
Ghent town.....	103	9,301	4,073	236	961	1,096	907	435	924	699	1,529,815	796,230	491,200	172,484	
Hillsdale town.....	95	16,429	4,656	34	355	2,118	279	4,467	3,575	945	914,000	522,200	268,200	129,186	
Kinderhook town.....	107	14,894	7,164	296	2,221	1,453	219	923	1,202	1,420	1,990,170	910,750	495,900	225,880	
Livingston town.....	191	20,322	9,930	329	2,093	3,204	800	1,328	1,527	1,121	2,149,550	1,225,975	680,800	274,888	
New Lebanon town.....	99	15,914	4,225	47	1,709	1,788	596	1,767	4,061	1,721	899,500	533,400	259,100	78,770	
Stockport town.....	68	5,252	2,212	163	413	795	289	559	483	338	667,700	423,475	240,300	65,135	
Stuyvesant town.....	77	10,144	5,026	227	839	1,700	426	726	813	387	967,300	578,300	274,300	189,829	
Taghkanic town.....	74	11,943	2,864	64	1,627	3,365	165	1,538	1,818	502	351,400	196,000	111,000	53,578	
<b>Cortland County</b> .....	<b>1,968</b>	<b>380,387</b>	<b>91,898</b>	<b>1,172</b>	<b>11,627</b>	<b>41,981</b>	<b>31,380</b>	<b>58,641</b>	<b>13,648</b>	<b>9,845</b>	<b>12,045,677</b>	<b>7,098,384</b>	<b>3,275,889</b>	<b>2,187,880</b>	
Cincinnatus town.....	78	12,471	2,831	4	1,038	2,310	1,587	3,106	201	1,304	557,300	214,500	79,750	84,874	
Cortlandville town.....	272	27,099	11,643	23	621	5,774	2,923	4,751	414	950	2,454,334	1,455,500	662,250	344,299	
Cuyler town.....	160	23,460	9,419	24	648	8,841	1,369	1,363	1,329	467	808,964	455,452	198,000	129,552	
Freetown town.....	100	15,353	5,747	213	246	3,922	2,666	1,226	290	1,038	490,075	288,700	131,600	106,187	
Harford town.....	85	10,993	3,638	64	540	1,315	1,245	1,824	1,078	598	388,299	225,796	115,414	100,316	
Hemertown town.....	241	28,514	10,808	106	1,165	2,940	3,067	8,444	736	1,540	2,058,550	1,206,058	537,050	377,166	
Lapeer town.....	90	13,140	4,807	198	1,678	1,088	2,619	946	457	375	875,850	521,950	122,080	95,980	
Marathon town.....	116	14,398	5,222	158	1,015	2,440	1,062	2,759	837	295	757,720	431,450	191,950	97,185	
Preble town.....	87	13,150	4,121	7	797	1,700	989	3,200	1,941	395	694,300	433,380	280,900	74,428	
Scott town.....	88	9,623	3,053	160	784	1,373	672	2,528	827	226					

# AGRICULTURE—NEW YORK

425

NUMBER OF FARMS, FARM ACREAGE, AND SPECIFIED FARM VALUES, BY COUNTIES AND MINOR CIVIL DIVISIONS: 1930—Continued

COUNTY AND MINOR CIVIL DIVISION	Number of farms April 1, 1930	ALL LAND IN FARMS, APRIL 1, 1930, CLASSIFIED ACCORDING TO USE IN 1929							SPECIFIED FARM VALUES, APRIL 1, 1930					
		Crop land			Pasture land			Wood-land not used for pasture	All other land in farms	Farm land and buildings	All farm buildings	Farmers' dwellings	Farm implements and machinery	
		All land in farms (acres)	Crops harvested (acres)	Crop failure (acres)	Idle or fallow (acres)	Plow-able (acres)	Wood-land (acres)							All other (acres)
<b>Delaware County—Continued.</b>														
Kortright town.....	182	36,476	10,795	71	237	4,770	4,240	13,060	2,246	1,057	1,529,550	1,041,050	399,600	229,385
Masonville town.....	180	29,352	8,277	19	164	5,499	4,473	5,365	4,550	1,005	664,520	412,725	206,250	140,276
Merrelltown town.....	190	34,324	11,149	49	222	6,517	2,843	9,000	4,048	496	1,250,857	786,742	305,200	276,084
Middletown town.....	309	51,120	11,073	65	844	3,970	11,722	14,004	7,040	2,462	2,530,325	1,749,475	941,215	301,585
Roxbury town.....	206	45,494	13,473	68	890	11,371	5,167	7,627	5,941	967	1,725,392	1,091,460	610,830	231,176
Sidney town.....	254	26,860	8,892	65	714	6,428	3,065	6,206	2,901	587	1,453,259	970,800	462,960	222,814
Stamford town.....	112	26,068	8,007	16	30	2,394	3,094	8,463	3,151	311	1,240,700	973,817	371,490	175,028
Tompkins town.....	238	41,045	9,508	101	511	5,726	5,065	9,269	9,646	1,219	1,209,559	792,590	396,325	170,428
Walton town.....	324	47,502	11,586	23	312	3,951	6,934	14,819	9,048	829	2,333,200	1,360,205	651,150	352,586
<b>Dutchess County.....</b>	<b>2,190</b>	<b>337,901</b>	<b>106,431</b>	<b>3,870</b>	<b>29,903</b>	<b>67,821</b>	<b>13,740</b>	<b>38,810</b>	<b>44,544</b>	<b>27,782</b>	<b>39,129,071</b>	<b>21,576,207</b>	<b>11,164,166</b>	<b>3,264,833</b>
Amenia town.....	68	19,002	6,016	219	906	3,108	1,215	3,924	2,585	1,029	1,315,850	785,900	363,750	164,341
Beekman town.....	83	12,980	3,930	92	1,768	2,907	1,229	739	1,797	498	1,254,512	893,880	310,500	106,489
Clinton town.....	139	16,414	5,351	140	2,137	4,275	419	1,058	1,551	1,483	1,222,010	787,590	492,590	145,619
Dover town.....	68	16,850	3,478	158	2,355	2,900	1,089	2,563	3,249	1,058	1,196,225	517,260	271,450	86,200
East Fishkill town.....	190	27,456	8,444	180	2,319	4,143	3,476	3,002	4,611	1,881	2,657,742	1,529,775	773,000	198,009
Fishkill town.....	53	7,132	2,482	83	1,069	1,254	396	518	974	586	1,278,402	652,366	262,250	86,093
Hyde Park town.....	133	16,056	4,265	199	1,802	3,371	714	604	4,129	1,282	2,210,450	1,163,400	615,200	174,490
La Grange town.....	142	19,532	6,744	261	2,617	3,871	579	1,869	2,142	1,438	1,950,555	1,086,175	621,350	216,695
Milan town.....	85	12,616	3,596	62	1,499	2,142	622	1,131	2,570	724	696,465	417,900	231,600	100,176
Northeast town.....	85	17,080	6,965	175	2,112	3,988	1,326	3,445	2,225	1,124	1,481,711	817,699	354,066	182,133
Pawling town.....	73	15,730	3,631	8	1,933	2,115	991	2,915	2,996	1,171	3,084,860	1,325,342	407,700	146,297
Pine Plains town.....	75	14,070	5,406	20	744	4,478	669	1,824	1,541	2,398	1,013,612	645,450	287,000	116,424
Pleasant Valley town.....	102	9,263	4,584	135	1,324	3,308	723	1,550	1,355	841	1,365,200	929,375	361,500	156,377
Poughkeepsie town.....	185	19,958	4,408	422	937	1,951	164	197	582	602	2,339,687	1,106,027	618,300	213,269
Red Hook town.....	102	13,197	8,589	750	814	3,240	665	1,254	2,396	2,130	3,881,010	2,095,017	975,150	369,882
Rhinebeck town.....	152	26,332	8,199	69	2,843	1,539	770	506	1,980	2,623	1,821,600	889,200	369,100	127,726
Stamford town.....	102	15,943	4,323	160	608	7,457	867	2,863	2,708	1,206	1,533,580	930,100	566,300	148,645
Union Vale town.....	126	12,103	4,005	248	676	3,031	590	746	2,311	729	1,109,800	651,790	347,650	124,760
Wappinger town.....	155	24,757	7,628	136	411	5,220	899	5,019	2,814	3,030	1,943,970	1,171,951	666,050	140,804
Washington town.....	155	24,757	7,628	136	411	5,220	899	5,019	2,814	3,030	1,943,970	1,171,951	666,050	140,804
<b>Erie County<sup>1</sup>.....</b>	<b>5,942</b>	<b>433,712</b>	<b>214,671</b>	<b>9,359</b>	<b>25,603</b>	<b>51,279</b>	<b>45,478</b>	<b>48,933</b>	<b>17,285</b>	<b>22,016</b>	<b>56,901,157</b>	<b>28,976,767</b>	<b>15,896,397</b>	<b>6,644,868</b>
Alden town.....	283	17,628	9,142	340	1,196	2,983	1,186	1,765	366	650	2,385,750	1,449,050	851,690	282,236
Amherst town.....	270	16,404	11,198	447	1,194	1,886	217	208	487	1,047	3,423,580	1,462,850	891,160	344,006
Aurora town.....	249	15,968	8,033	316	898	1,630	1,327	1,772	836	1,196	2,455,540	1,279,670	713,040	258,772
Boston town.....	250	18,454	8,390	451	410	3,911	1,941	966	1,154	1,291	1,628,050	764,209	377,000	202,390
Brant town.....	211	15,093	8,911	632	752	1,969	1,182	724	434	549	1,855,200	883,950	513,810	201,540
Buffalo city.....	5	29	19	3	6	6	6	6	3	3	60,500	32,000	16,100	300
Cheektowaga town.....	101	3,727	2,005	121	359	448	45	77	60	362	1,175,460	393,565	243,981	96,400
Clarence town.....	374	26,045	15,658	571	2,188	3,158	643	681	1,106	2,040	4,019,860	2,085,241	1,321,046	473,058
Colden town.....	172	14,085	5,621	190	455	2,220	2,244	2,175	627	553	993,290	688,050	342,550	134,845
Collins town.....	268	27,004	9,822	332	1,236	3,579	4,366	5,909	835	935	2,125,347	1,151,690	644,230	296,476
Concord town.....	411	35,841	13,039	372	1,065	5,399	6,632	6,440	1,556	1,318	3,133,565	1,863,875	1,036,250	402,378
East Hamburg town.....	240	19,990	9,094	606	947	1,811	1,607	603	1,423	829	2,521,831	1,377,171	827,350	374,411
Eden town.....	349	19,971	10,234	960	1,209	1,561	1,909	1,447	1,883	1,180	3,950,050	1,768,015	965,505	478,503
Evans town.....	308	16,350	9,336	474	1,246	1,782	921	2,032	449	1,110	3,016,179	1,680,382	842,375	271,928
Grand Island town.....	252	16,216	7,406	379	1,980	1,430	1,690	1,706	757	868	3,104,660	1,573,935	690,250	248,171
Hamburg town.....	79	12,808	7,946	121	1,686	988	850	160	788	364	2,045,470	465,555	123,130	138,775
Holland town.....	225	11,648	6,957	507	1,099	575	1,091	485	408	616	2,763,690	1,160,060	740,650	240,062
Holland town.....	142	16,085	4,737	205	1,593	1,536	2,826	2,493	937	711	999,120	698,150	319,000	142,858
Lancaster town.....	324	16,855	9,541	308	2,094	1,983	780	2,433	469	1,132	3,255,280	1,879,650	1,090,500	348,449
Marilla town.....	188	14,570	8,106	289	369	1,024	1,274	2,599	176	643	1,806,883	788,480	428,955	211,845
Newstead town.....	365	27,284	10,811	706	1,842	2,559	1,718	2,917	980	1,743	2,719,210	1,429,390	753,800	341,163
North Collins town.....	275	24,234	10,915	187	716	5,767	2,939	2,744	467	594	1,981,210	1,138,130	616,825	362,175
Sardinia town.....	213	25,155	9,960	159	137	28	35	33	13	118	1,267,890	690,475	454,150	243,445
Tonawanda town.....	10	938	469	105	137	28	35	33	13	118	1,267,890	690,475	454,150	243,445
Wales town.....	146	17,775	7,380	160	430	1,817	2,085	4,478	598	827	1,287,825	859,350	449,500	228,648
West Seneca town.....	194	5,872	4,147	381	333	261	47	115	126	462	2,928,240	1,335,700	584,800	277,778
Cattaraugus Indian Reservation (part) <sup>1</sup> .....	37	2,935	701	57	77	505	885	453	69	188	220,450	87,580	64,400	20,051
<b>Essex County.....</b>	<b>1,757</b>	<b>284,044</b>	<b>62,674</b>	<b>1,008</b>	<b>5,015</b>	<b>17,604</b>	<b>78,438</b>	<b>36,132</b>	<b>54,805</b>	<b>8,078</b>	<b>11,323,496</b>	<b>6,595,410</b>	<b>3,335,786</b>	<b>1,296,507</b>
Chesterfield town.....	107	20,487	5,109	33	416	835	7,260	2,740	3,685	843	637,900	365,350	172,300	87,858
Crown Point town.....	159	21,858	6,251	152	184	1,740	5,808	5,364	2,137	772	799,300	450,400	257,650	114,224
Elizabethtown town.....	82	12,876	1,800	9	199	901	4,338	234	5,620	300	416,300	285,250	203,350	30,355
Essex town.....	113	18,037	6,871	120	1,368	1,563	4,431	2,391	936	407	998,775	532,700	299,590	119,230
Jay town.....	180	26,442	8,912	14	639	1,468	6,693	2,892	4,669	1,054	398,725	530,700	344,750	92,185
Kettle town.....	85	13,193	2,660	97	312	5,367	1,853	2,679	263	263	604,300	374,450	264,350	74,102
Lewis town.....	100	21,764	3,264	40	97	2,265	10,182	482	4,962	412	422,290	248,840	162,650	74,102
Minerva town.....	68	7,637	1,704	-----	105	1,692	2,331	1,448						

AGRICULTURE—NEW YORK

NUMBER OF FARMS, FARM ACREAGE, AND SPECIFIED FARM VALUES, BY COUNTIES AND MINOR CIVIL DIVISIONS: 1930—Continued

COUNTY AND MINOR CIVIL DIVISION	Number of farms April 1, 1930	ALL LAND IN FARMS, APRIL 1, 1930, CLASSIFIED ACCORDING TO USE IN 1929									SPECIFIED FARM VALUES, APRIL 1, 1930			
		All land in farms (acres)	Crop land			Pasture land			Wood-land not used for pasture (acres)	All other land in farms (acres)	Farm land and buildings (dollars)	All farm buildings (dollars)	Farmers' dwellings (dollars)	Farm implements and machinery (dollars)
			Crops harvested (acres)	Crop failure (acres)	Idle or fallow (acres)	Plow-able (acres)	Wood-land (acres)	All other (acres)						
<b>Franklin County—</b> (Continued)														
Bombay town.....	127	19,549	8,036	59	307	1,233	1,929	4,844	2,529	612	579,920	352,050	170,100	83,770
Brighton town.....	102	10,941	2,966	8	79	266	1,281	3,974	1,777	570	261,100	132,800	71,285	63,618
Burke town.....	22	3,494	964		99	271	734	20	989	417	206,300	100,495	115,950	27,540
Chateaugay town.....	233	28,199	12,250	12	23	1,876	2,490	10,545	714	289	1,480,300	931,950	465,175	220,384
Conestable town.....	227	29,452	13,411		51	3,362	3,155	8,840	806	327	1,840,450	985,550	449,350	245,414
Dickinson town.....	160	19,809	7,518	10	129	1,415	3,317	6,139	1,030	251	743,370	403,227	203,553	127,735
Dunane town.....	161	22,382	6,490	115	405	940	3,753	8,700	1,473	506	777,450	372,900	176,310	118,626
Fort Covington town.....	13	1,479	155		47	190	605	278	168	46	32,800	22,100	15,400	4,800
Franklin town.....	185	21,703	10,923	3	91	1,275	5,097	3,497	488	329	962,820	603,160	276,775	146,390
Harristown town.....	138	15,734	3,112	58	1,725	1,803	4,861	606	2,822	682	520,670	315,725	199,600	68,620
Malone town.....	51	7,385	1,690	13	223	783	2,114	985	1,233	477	517,700	303,400	166,050	79,639
Mohra town.....	465	48,128	18,256	27	1,320	1,980	7,674	11,829	4,888	2,164	2,396,265	1,542,176	805,200	362,650
Santa Clara town.....	172	24,025	8,724	57	42	876	2,168	10,621	1,263	284	998,840	553,200	267,950	122,465
Waverly town.....	5	274	76		9	75	64	17	30	3	10,900	6,600	5,000	3,125
Westville town.....	85	9,863	1,987	54	358	658	1,519	3,103	1,259	955	194,250	125,025	78,825	33,905
St. Regis Indian Reservation.....	152	19,128	6,914	10	62	2,087	3,824	4,778	846	607	631,650	368,300	182,420	111,710
<b>Fulton County.....</b>	<b>1,167</b>	<b>121,767</b>	<b>43,100</b>	<b>793</b>	<b>8,062</b>	<b>8,817</b>	<b>18,956</b>	<b>20,198</b>	<b>16,493</b>	<b>5,418</b>	<b>6,095,945</b>	<b>3,957,505</b>	<b>2,158,065</b>	<b>1,092,599</b>
Bleecker town.....	42	5,906	616		103	150	2,188	84	2,744	21	82,400	37,850	24,550	16,350
Broadalbin town.....	191	15,048	6,090	303	1,313	401	3,456	481	554	861,300	619,800	411,250	189,971	
Caroga town.....	14	1,509	280	1	23	182	277	66	685	25	42,000	25,500	17,100	4,560
Ephratah town.....	190	12,317	3,760	33	1,364	993	1,461	2,836	1,699	151	439,375	302,100	173,450	89,610
Johnstown town.....	279	28,956	11,576	154	1,656	2,081	2,149	4,040	5,797	1,503	1,997,300	1,371,225	790,000	340,373
Mayfield town.....	129	13,454	5,274	15	891	1,387	1,691	1,851	1,293	1,042	800,800	510,150	290,350	131,075
Northampton town.....	46	3,826	863	30	227	465	1,210	413	253	55	241,900	138,300	70,000	15,040
Oppenheim town.....	167	20,782	7,378	1	505	1,271	3,496	6,527	1,021	583	795,950	462,490	215,505	178,040
Perth town.....	120	13,471	5,939	176	1,409	1,709	2,063	936	917	322	726,320	423,400	215,100	156,000
Stratford town.....	49	6,798	1,354	10	831	208	965	965	1,603	1,162	127,700	66,690	38,700	30,380
<b>Genesee County.....</b>	<b>2,555</b>	<b>259,191</b>	<b>131,119</b>	<b>4,578</b>	<b>20,338</b>	<b>31,688</b>	<b>15,056</b>	<b>25,464</b>	<b>13,847</b>	<b>17,901</b>	<b>23,471,479</b>	<b>13,280,197</b>	<b>6,421,943</b>	<b>3,387,599</b>
Alabama town.....	187	23,414	12,365	282	1,707	2,683	1,123	1,651	3,217	1,386	1,588,925	877,140	386,800	225,940
Alexander town.....	186	20,170	8,921	522	1,388	2,393	1,938	2,819	1,116	1,073	1,416,690	795,830	366,300	188,270
Batavia town.....	270	25,780	14,250	655	1,293	2,982	1,206	1,690	1,596	2,208	2,888,762	1,686,227	821,125	409,525
Bergen town.....	159	15,514	8,112	287	1,149	1,676	989	1,186	906	1,209	1,306,825	701,650	376,600	196,559
Bethany town.....	167	20,454	8,561	535	2,155	2,524	1,800	2,628	1,130	1,121	1,407,690	844,105	404,050	223,236
Byron town.....	161	17,726	9,958	447	1,178	1,883	1,265	1,349	875	1,071	1,477,370	882,478	377,010	258,657
Darien town.....	248	24,940	10,513	390	3,036	2,478	2,147	4,267	657	1,252	2,097,520	1,210,900	684,215	321,134
Elba town.....	246	19,503	10,710	303	2,026	1,862	510	1,551	1,090	1,451	2,277,295	984,546	489,080	406,610
Le Roy town.....	187	21,386	11,078	259	1,219	4,649	677	1,414	1,152	938	2,283,650	1,209,150	627,850	293,967
Oakfield town.....	124	11,766	5,906	25	622	1,799	314	1,637	341	1,122	936,680	597,300	280,400	136,399
Pavilion town.....	193	19,367	9,232	264	1,737	2,445	1,239	1,515	1,166	1,779	1,617,010	988,601	523,913	209,174
Pembroke town.....	259	21,637	10,938	812	2,638	1,959	1,023	2,363	1,153	1,811	2,293,810	1,405,770	712,700	246,316
Stafford town.....	162	17,093	10,396	190	653	2,223	792	1,394	683	762	1,775,120	1,031,100	460,800	238,778
Tonawanda Indian Reservation (part).....	6	441	159	7	117	32	33		75	18	44,150	15,500	13,500	2,874
<b>Greene County.....</b>	<b>1,787</b>	<b>227,312</b>	<b>65,074</b>	<b>1,723</b>	<b>14,552</b>	<b>27,789</b>	<b>25,480</b>	<b>44,680</b>	<b>38,738</b>	<b>9,336</b>	<b>13,130,010</b>	<b>8,509,030</b>	<b>5,135,800</b>	<b>1,774,366</b>
Ashland town.....	83	13,308	2,859	70	60	1,889	2,401	3,992	1,042	455	408,725	226,100	127,500	85,376
Athens town.....	183	13,728	5,843	11	633	1,982	1,667	1,343	2,116	273	1,324,500	841,260	499,650	139,466
Cairo town.....	176	21,280	3,816	393	1,533	5,358	1,912	1,318	5,230	1,720	1,486,600	1,022,650	696,500	126,805
Catskill town.....	181	18,669	6,203	276	1,066	2,950	1,909	1,923	4,196	746	1,088,025	1,237,950	747,900	205,659
Coxsackie town.....	130	15,298	6,625	300	1,021	3,007	486	1,057	2,162	637	1,348,200	868,950	435,000	204,832
Durham town.....	179	22,710	7,895	223	1,718	2,902	1,716	5,266	1,885	1,105	1,050,950	702,975	447,850	155,115
Greenville town.....	162	17,808	5,981	65	2,159	2,647	1,022	2,831	2,026	1,137	859,350	636,400	422,400	89,110
Halcott town.....	35	9,890	1,981	32	642	1,471	989	1,873	2,575	327	248,900	147,445	65,850	48,191
Hunter town.....	38	5,827	796	31	461	396	1,680	965	1,226	272	364,515	200,500	123,900	48,440
Jewett town.....	104	17,210	3,142	29	572	793	5,227	2,879	3,763	805	609,700	408,750	215,200	122,357
Lexington town.....	125	21,079	4,969	21	487	618	710	9,110	4,780	394	674,600	432,800	242,850	170,120
New Baltimore town.....	200	18,739	6,804	239	3,884	1,689	677	1,239	3,489	718	1,275,550	925,350	614,100	195,645
Prattsville town.....	65	12,161	3,043	6	62	1,116	1,472	4,848	1,328	288	376,495	212,600	105,300	60,220
Windham town.....	126	19,545	5,224	27	234	971	4,192	6,016	2,320	461	1,109,900	645,400	392,400	123,060
<b>Hamilton County.....</b>	<b>180</b>	<b>32,347</b>	<b>3,749</b>	<b>19</b>	<b>167</b>	<b>1,374</b>	<b>8,285</b>	<b>2,100</b>	<b>15,779</b>	<b>874</b>	<b>1,975,105</b>	<b>965,700</b>	<b>435,375</b>	<b>116,858</b>
Benson town.....	11	852	163		33	94	426	20	29	82	37,000	24,500	13,700	4,350
Hope town.....	19	2,847	492	7	100	86	1,210	108	729	115	101,190	51,900	30,700	10,267
Indian Lake town.....	47	9,579	1,273	1		640	1,670	777	4,888	830	777,500	461,000	192,300	87,189
Lake Pleasant town.....	22	2,533	406	10	7	110	921	282	769	28	248,300	126,100	79,100	18,200
Morehouse town.....	9	1,093	188	1		22	158	396	307	31	39,700	27,100	11,400	4,130
Wells town.....	44	5,535	1,033		17	260	1,609	810	2,009	91	194,415	125,100	72,375	28,456
All other minor civil division (3).....	8	9,908	189		10	156	2,291	17	7,048	197	577,000	150,000	85,800	14,000
<b>Herkimer County.....</b>	<b>2,400</b>	<b>300,638</b>	<b>120,148</b>	<b>676</b>	<b>5,311</b>	<b>51,694</b>	<b>32,555</b>	<b>65,690</b>	<b>15,345</b>	<b>9,289</b>	<b>17,480,725</b>	<b>10,682,787</b>	<b>4,865,545</b>	<b>2,908,633</b>
Columbia town.....	175	19,673	8,005	58	241	4,440	1,732	1,984	1,106	1,107	1,075,950	682,140	284,250	260,173
Danube town.....	131	15,094	7,371	30	225	2,481								

# AGRICULTURE—NEW YORK

427

NUMBER OF FARMS, FARM ACREAGE, AND SPECIFIED FARM VALUES, BY COUNTIES AND MINOR CIVIL DIVISIONS: 1930—Continued

COUNTY AND MINOR CIVIL DIVISION	Number of farms April 1, 1930	ALL LAND IN FARMS, APRIL 1, 1930, CLASSIFIED ACCORDING TO USE IN 1929								SPECIFIED FARM VALUES, APRIL 1, 1930				
		Crop land				Pasture land			Wood-land not used for pasture	All other land in farms	Farm land and buildings	All farm buildings	Farmers' dwellings	Farm implements and machinery
		All land in farms	Crops harvested	Crop failure	Idle or fallow	Plow-able	Wood-land	All other						
									(acres)	(acres)	(acres)	(acres)	(acres)	(acres)
<b>Herkimer County—Continued.</b>														
Manheim town.....	112	15,626	7,105	50	2,757	910	4,045	353	406	1,180,885	734,265	270,000	162,565	
Newport town.....	126	19,587	6,889	20	2,411	2,199	7,011	307	688	1,196,380	611,890	260,450	184,793	
Norway town.....	82	16,427	5,390	4	1,943	2,382	7,049	288	195	518,500	296,100	127,850	94,465	
Ohio town.....	48	8,028	1,867	4	2,668	1,133	862	1,006	79	148,400	89,024	50,075	27,120	
Russia town.....	87	13,708	4,653	1	1,622	1,887	4,466	390	206	693,360	493,100	227,250	96,605	
Salisbury town.....	136	17,344	5,329	63	2,078	1,881	4,631	2,559	382	591,450	381,520	195,650	108,458	
Schuyler town.....	163	21,267	8,621	76	3,790	4,877	1,916	1,060	574	1,356,675	671,900	346,650	166,779	
Stark town.....	108	16,976	7,318	47	2,849	1,023	2,688	1,388	1,071	661,900	437,500	172,550	183,600	
Warren town.....	124	19,398	7,424	34	4,023	2,615	2,280	1,300	920	1,154,790	740,275	402,700	203,255	
Winfield town.....	127	15,134	6,593	5	2,684	1,487	3,875	293	300	948,400	613,500	280,450	175,859	
<b>Jefferson County.....</b>	<b>4,699</b>	<b>673,211</b>	<b>317,481</b>	<b>3,570</b>	<b>19,970</b>	<b>87,134</b>	<b>79,350</b>	<b>193,712</b>	<b>18,939</b>	<b>18,055</b>	<b>22,708,437</b>	<b>16,566,497</b>	<b>8,298,000</b>	<b>5,271,487</b>
Adams town.....	210	22,722	8,794	208	1,945	4,140	1,982	4,027	838	788	1,322,550	728,940	392,685	236,644
Alexandria town.....	232	39,781	15,410	95	425	3,220	5,851	1,272	1,027	1,701,000	1,056,025	483,350	306,570	
Antwerp town.....	274	51,481	21,886	434	627	6,590	7,471	11,767	1,479	2,406,605	1,281,600	527,750	358,596	
Brownville town.....	221	31,259	17,594	299	735	1,896	2,302	7,045	208	1,120	1,365,180	768,850	342,350	228,670
Cape Vincent town.....	233	33,022	20,459	153	1,195	5,577	1,322	3,995	1,048	1,006,042	598,000	299,390	254,178	
Champion town.....	287	47,950	26,517	100	968	4,075	2,360	3,987	658	539	1,275,986	800,450	356,550	199,085
Clayton town.....	427	45,797	26,513	207	455	1,562	10,987	6,582	141	412	2,182,910	1,267,600	528,300	365,843
Ellisburg town.....	147	21,453	7,646	101	742	6,236	5,639	9,532	1,648	1,367	2,707,915	1,636,277	826,860	406,788
Henderson town.....	220	28,344	13,924	153	1,425	4,010	4,200	2,982	679	637	941,585	550,685	244,750	151,861
Hounsfield town.....	254	38,215	18,094	281	1,377	7,990	2,874	3,698	1,743	1,340	2,121,866	1,125,210	464,555	305,282
Lorraine town.....	163	22,214	7,580	150	746	3,686	2,445	5,978	772	857	640,950	346,290	166,750	124,358
Lyme town.....	171	29,500	18,023	188	750	4,075	2,338	2,485	859	782	1,640,553	791,950	285,700	201,769
Orleans town.....	239	41,421	22,487	235	988	4,206	5,295	6,694	1,082	734	1,932,270	1,022,420	419,350	347,145
Pamela town.....	144	20,662	11,576	192	573	3,673	1,469	2,089	259	831	1,313,350	763,500	306,800	177,570
Philadelphia town.....	144	21,209	12,153	140	389	3,212	1,451	3,296	190	375	1,106,310	619,825	269,200	196,629
Rodman town.....	184	25,903	10,282	101	652	4,351	2,485	6,721	626	685	950,810	514,250	268,750	200,669
Rutland town.....	161	24,808	10,439	66	1,049	5,072	2,281	4,710	662	524	1,347,505	796,900	320,600	254,393
Theresa town.....	185	34,689	14,580	168	492	1,987	4,714	11,300	941	507	1,113,550	625,650	258,100	180,710
Watertown town.....	233	21,742	9,947	41	1,000	3,557	1,690	4,340	523	644	1,040,000	1,042,995	513,600	232,460
Wilna town.....	272	34,760	11,727	117	3,051	3,774	5,648	7,817	1,253	1,373	1,344,450	838,200	430,900	210,635
Worth town.....	96	13,871	4,421	5	96	770	2,263	5,028	1,035	253	285,900	156,810	69,480	71,313
<b>Kings County.....</b>	<b>11</b>	<b>87</b>	<b>74</b>	<b>5</b>						<b>8</b>	<b>250,500</b>	<b>73,000</b>	<b>48,250</b>	<b>7,175</b>
Brooklyn borough (part of New York city).....	11	87	74	5						8	250,500	73,000	48,250	7,175
<b>Lewis County.....</b>	<b>2,558</b>	<b>401,363</b>	<b>196,408</b>	<b>1,578</b>	<b>9,660</b>	<b>80,048</b>	<b>64,903</b>	<b>94,243</b>	<b>29,422</b>	<b>15,106</b>	<b>18,855,454</b>	<b>8,909,855</b>	<b>4,167,000</b>	<b>2,836,147</b>
Croghan town.....	304	50,498	14,213	280	1,226	4,785	8,262	16,132	4,174	1,466	2,096,605	1,155,550	597,975	351,349
Denmark town.....	253	29,024	13,889	112	396	4,789	2,227	6,467	722	922	1,749,204	1,065,800	510,500	267,264
Diana town.....	227	38,390	7,612	161	1,687	4,122	10,267	4,818	2,997	542	459,600	266,550	104,556	
Greig town.....	64	10,420	1,916	67	421	1,247	2,015	3,286	924	542	261,050	155,000	61,425	
Harrisburg town.....	124	21,615	8,795	57	818	2,475	3,193	5,719	231	512	804,930	494,950	204,200	155,860
High Market town.....	53	13,313	3,811	130	205	2,245	4,338	5,180	338	294	229,950	116,650	53,300	38,275
Lewis town.....	121	25,995	5,495	16	205	2,126	4,338	7,431	4,092	2,292	467,900	259,400	105,760	107,860
Leyden town.....	121	25,995	5,495	16	205	2,126	4,338	7,431	4,092	2,292	467,900	259,400	105,760	107,860
Lyondale town.....	160	26,887	9,677	31	158	3,549	1,702	5,349	275	849	1,049,810	598,000	215,925	167,568
Lyonsdale town.....	77	19,422	6,516	183	341	5,609	2,023	1,411	396	1,048	1,896,950	939,980	430,640	358,920
Martinsburg town.....	209	34,628	14,303	198	800	5,192	5,087	6,908	1,746	447	1,711,560	956,700	432,800	338,150
Montague town.....	71	14,929	4,107	80	3	4,571	3,158	1,313	1,424	273	259,090	146,450	63,300	56,533
New Bremen town.....	211	33,056	8,005	182	1,136	5,686	4,177	7,690	4,716	1,464	1,236,720	717,050	376,550	256,355
Osceola town.....	54	9,462	1,578	148	1,091	2,269	2,796	2,796	1,108	472	147,550	92,700	52,750	34,315
Pinckney town.....	151	23,538	8,277	1	1,048	2,782	4,118	6,297	539	296	593,480	345,355	161,105	102,945
Turin town.....	129	17,850	7,314	52	86	4,097	2,534	2,756	276	435	1,100,200	610,400	321,900	187,345
Watson town.....	37	6,716	1,324	77	226	1,729	1,237	1,405	412	306	244,650	148,450	77,375	51,646
West Turin town.....	163	22,312	7,790	1	137	3,491	2,942	6,849	674	428	1,088,550	616,250	261,950	149,001
<b>Livingston County.....</b>	<b>2,322</b>	<b>332,782</b>	<b>152,287</b>	<b>5,669</b>	<b>22,123</b>	<b>57,699</b>	<b>23,154</b>	<b>29,264</b>	<b>23,627</b>	<b>18,740</b>	<b>21,968,179</b>	<b>11,218,041</b>	<b>5,351,182</b>	<b>3,102,972</b>
Avon town.....	154	23,074	13,253	363	1,206	3,718	962	2,036	907	1,229	2,409,162	1,189,959	551,400	328,409
Caledonia town.....	158	23,198	11,804	177	1,425	3,749	1,406	1,533	1,607	1,497	1,547,290	794,050	410,600	223,885
Conesus town.....	106	16,013	6,483	267	1,290	2,219	1,271	2,015	1,508	960	727,565	405,700	206,250	90,270
Genesee town.....	134	22,273	10,209	132	923	3,265	1,733	3,988	845	1,158	1,908,770	901,323	435,475	251,615
Groveland town.....	95	23,325	9,070	461	1,221	7,988	1,758	7,991	1,230	839	1,441,921	670,226	317,650	144,954
Lelcester town.....	122	17,090	8,782	604	617	2,844	874	1,443	890	1,036	1,319,735	678,255	314,100	167,868
Lima town.....	171	18,187	9,745	232	1,601	2,829	1,032	1,798	208	842	1,694,110	879,650	436,700	246,736
Livonia town.....	201	20,384	10,723	285	1,197	3,563	1,890	2,073	339	804	1,560,375	821,950	386,125	239,499
Mount Morris town.....	192	26,491	11,530	647	2,588	5,328	1,674	1,736	1,246	1,262	1,538,295	740,800	386,200	195,067
North Dansville town.....	58	6,074	2,385	107	627	804	1,342	261	826	722	399,216	317,900	167,000	74,244
Nunda town.....	151	18,928	7,377	178	1,400	2,373	1,365	3,293	2,005	797	868,750	536,576	269,550	135,561
Ossian town.....	92	18,616	7,009	225	1,285	2,142	2,077	1,933	2,550	1,424	609,380	334,335	125,335	104,863
Portage town.....	90	11,812	5,087	230	295	1,260	1,381	1,004	1,108	1,805	698,880	350,500	161,700	102,025
Sparta town.....	111	16,694	7,563	591	1,443	2,729	1							

AGRICULTURE—NEW YORK

NUMBER OF FARMS, FARM ACREAGE, AND SPECIFIED FARM VALUES, BY COUNTIES AND MINOR CIVIL DIVISIONS: 1930—Continued

COUNTY AND MINOR CIVIL DIVISION	Number of farms April 1, 1930	ALL LAND IN FARMS, APRIL 1, 1930, CLASSIFIED ACCORDING TO USE IN 1929								SPECIFIED FARM VALUES, APRIL 1, 1930				
		All land in farms (acres)	Crop land			Pasture land			Wood-land not used for pasture (acres)	All other land in farms (acres)	Farm land and buildings (dollars)	All farm buildings (dollars)	Farmers' dwellings (dollars)	Farm implements and machinery (dollars)
			Crops harvested (acres)	Crop failure (acres)	Idle or fallow (acres)	Plow-able (acres)	Wood-land (acres)	All other (acres)						
<b>Madison County—Continued.</b>														
Fenner town.....	157	17,658	8,686	169	153	1,670	1,606	3,899	954	521	770,000	491,125	209,900	173,260
Georgetown town.....	85	13,996	4,114	35	1,516	1,024	2,158	3,688	1,114	337	442,200	249,810	104,400	90,221
Hamilton town.....	229	21,797	7,888	111	446	3,926	2,702	5,153	811	760	1,390,238	810,479	379,876	238,969
Lebanon town.....	173	22,381	8,083	213	423	5,295	2,666	4,260	660	781	780,000	481,394	230,329	177,239
Lenox town.....	351	19,486	8,625	233	306	5,861	1,378	1,719	476	658	2,547,539	1,183,773	594,660	296,400
Lincoln town.....	113	13,668	6,016	64	960	2,635	1,521	1,343	454	626	811,150	506,600	274,500	162,903
Madison town.....	199	21,098	8,281	40	366	2,638	1,950	5,988	494	651	1,359,000	899,588	436,900	243,534
Nelson town.....	191	22,343	8,229	45	501	2,752	3,386	5,384	1,064	582	812,510	480,650	243,375	166,119
Oneida city.....	133	9,466	3,897	53	1	2,108	532	846	287	607	1,056,590	609,625	360,800	135,985
Smithfield town.....	136	13,349	5,221	33	501	3,154	1,114	1,696	830	500	641,210	386,550	195,675	120,909
Stockbridge town.....	175	17,933	7,132	31	563	3,714	1,313	3,612	594	974	1,348,650	697,110	363,972	246,610
Sullivan town.....	367	38,257	16,040	843	4,126	7,325	2,884	4,117	1,187	1,735	2,835,901	1,475,200	737,365	458,116
<b>Monroe County.....</b>	<b>4,165</b>	<b>312,569</b>	<b>186,426</b>	<b>6,873</b>	<b>28,527</b>	<b>36,162</b>	<b>10,548</b>	<b>14,491</b>	<b>11,947</b>	<b>18,615</b>	<b>62,583,523</b>	<b>27,380,937</b>	<b>14,685,370</b>	<b>5,988,747</b>
Brighton town.....	78	2,967	1,727	97	151	627	35	112	40	178	1,566,175	613,757	401,500	108,121
Chili town.....	250	21,654	11,963	716	2,746	3,254	421	768	914	872	3,229,900	1,838,150	1,117,200	313,461
Clarkson town.....	209	19,448	11,538	227	2,275	2,279	568	1,083	463	1,029	2,410,894	1,447,645	761,275	278,930
Gates town.....	105	5,327	3,281	231	446	550	242	173	63	341	1,560,060	724,200	411,200	111,925
Greece town.....	332	18,964	10,939	733	3,073	1,576	458	660	585	940	4,507,667	2,001,385	1,161,150	388,231
Hamlin town.....	282	26,292	17,466	409	2,891	2,447	380	493	712	1,494	3,144,513	1,747,200	834,290	431,706
Hearletta town.....	200	16,136	10,116	644	1,947	1,066	364	836	443	782	2,542,855	1,311,500	663,700	385,197
Iroquois town.....	200	4,602	2,952	149	357	450	169	101	72	362	4,278,892	1,977,787	922,800	282,916
Mendon town.....	231	20,228	12,080	142	927	2,589	941	1,409	898	1,242	3,003,485	1,663,875	851,800	389,478
Ogden town.....	270	20,098	12,568	624	1,019	2,455	579	922	718	1,213	3,238,082	1,790,678	937,935	406,564
Parma town.....	285	21,704	13,762	458	1,492	3,013	434	1,006	470	1,074	4,345,520	2,340,710	1,381,950	524,961
Penfield town.....	288	21,326	12,203	540	3,418	1,345	830	765	909	1,153	2,476,520	1,314,550	760,950	288,048
Perinton town.....	249	16,660	8,810	255	1,894	1,511	618	1,538	871	670	2,185,800	986,550	514,700	217,020
Pittsford town.....	108	10,254	6,471	221	514	1,537	257	255	329	1,112	1,931,260	1,238,400	675,400	285,000
Riga town.....	198	19,586	11,054	250	1,241	2,814	876	859	604	1,059	2,006,558	1,006,800	485,935	293,699
Rush town.....	143	16,122	9,656	357	564	1,484	1,038	1,370	804	1,075	2,176,500	1,236,750	632,300	334,005
Sweden town.....	214	19,750	10,665	570	1,323	2,248	987	1,203	904	1,075	4,296,825	2,273,990	1,221,430	419,362
Webster town.....	311	14,616	9,240	124	1,349	1,713	445	601	795	813	1,419,132	725,750	333,725	215,016
Wheatland town.....	112	16,543	8,935	127	910	3,273	908	917						
<b>Montgomery County.....</b>	<b>1,753</b>	<b>212,331</b>	<b>106,420</b>	<b>3,599</b>	<b>11,141</b>	<b>44,110</b>	<b>10,011</b>	<b>16,944</b>	<b>12,817</b>	<b>8,289</b>	<b>13,193,471</b>	<b>7,969,904</b>	<b>3,787,618</b>	<b>2,681,771</b>
Amsterdam town.....	151	14,759	7,195	271	594	1,973	614	1,939	980	1,193	1,350,250	806,125	379,555	195,280
Canajoharie town.....	232	24,989	14,010	219	646	5,230	927	1,391	1,024	1,640	1,675,350	1,031,750	464,550	403,536
Charleston town.....	116	17,228	7,131	706	1,643	2,755	927	1,426	1,968	772	429,005	224,812	108,881	112,600
Florida town.....	235	20,998	15,191	212	1,144	8,087	1,264	1,150	2,066	884	1,859,489	1,101,745	525,200	365,208
Glen town.....	135	21,216	11,684	394	1,037	3,952	1,026	1,258	1,217	698	906,150	557,900	293,300	202,666
Minden town.....	261	26,944	12,363	333	2,364	7,340	1,293	1,307	1,087	857	2,164,650	1,333,275	647,550	394,943
Mohawk town.....	174	18,085	8,980	111	1,073	4,189	993	1,318	839	532	1,219,800	712,750	384,882	244,158
Palatine town.....	192	23,158	11,908	28	700	4,038	891	4,001	1,156	436	1,825,194	1,053,900	525,910	364,712
Root town.....	160	25,511	13,237	334	1,962	3,956	1,457	1,575	1,909	1,001	894,170	551,712	265,990	218,959
St. Johnsville town.....	97	10,493	4,711	51	56	2,590	619	1,579	611	276	869,413	495,875	221,700	119,950
<b>Nassau County<sup>1</sup>.....</b>	<b>579</b>	<b>83,477</b>	<b>46,504</b>	<b>1,847</b>	<b>1,915</b>	<b>881</b>	<b>516</b>	<b>439</b>	<b>1,211</b>	<b>1,364</b>	<b>35,737,228</b>	<b>7,334,344</b>	<b>3,530,318</b>	<b>1,893,361</b>
Glen Cove city.....	7	248	97		55	50			45	1	268,200	107,200	57,000	5,575
Hempstead town.....	285	7,000	5,317	511	297	94	18	107	219	337	14,031,189	3,600,586	1,640,900	855,993
North Hempstead town.....	55	3,839	2,628	311	274	207	1	17	177	224	6,814,518	930,680	459,150	269,044
Oyster Bay town.....	229	12,390	8,462	525	489	530	497	315	770	802	14,623,321	2,689,878	1,374,268	703,049
<b>New York County<sup>2</sup></b>														
<b>Niagara County<sup>3</sup>.....</b>	<b>4,016</b>	<b>282,499</b>	<b>190,142</b>	<b>7,457</b>	<b>19,498</b>	<b>24,954</b>	<b>6,672</b>	<b>7,637</b>	<b>9,182</b>	<b>16,957</b>	<b>39,725,133</b>	<b>22,091,377</b>	<b>11,999,208</b>	<b>5,083,169</b>
Cambria town.....	234	24,619	16,726	761	1,994	1,663	429	617	1,067	1,362	3,248,515	1,898,180	1,041,960	520,262
Hartland town.....	453	30,098	20,176	548	2,121	2,837	531	771	548	2,266	3,552,950	2,108,055	1,184,340	459,497
Lewiston town.....	276	21,066	14,458	835	1,063	1,790	558	440	616	1,396	3,428,363	1,736,768	968,800	417,287
Lockport town.....	401	26,929	17,194	779	2,177	2,626	696	1,037	717	1,222	4,308,960	2,270,221	1,356,518	479,877
Newfane town.....	807	29,560	20,849	682	1,933	2,016	688	1,037	938	1,845	5,413,006	3,011,201	1,715,650	599,240
Niagara town.....	50	4,599	2,761	60	516	664	87	165	200	147	689,661	271,794	88,600	69,725
Pendleton town.....	215	14,208	9,491	384	1,346	1,361	189	245	488	766	1,493,110	778,798	465,590	166,422
Porter town.....	226	18,657	13,367	321	780	1,775	484	383	498	1,049	2,735,880	1,604,510	737,460	367,385
Royalton town.....	499	41,048	27,372	1,122	2,016	4,450	1,176	1,223	1,631	2,058	4,174,037	2,441,455	1,212,404	526,996
Somers town.....	271	22,081	15,698	574	1,781	1,781	362	750	962	903	2,570,233	1,433,596	823,360	404,674
Wheatfield town.....	297	17,694	11,483	701	1,310	1,036	253	715	442	1,052	3,435,778	1,951,332	1,042,990	432,075
Wilson town.....	430	27,948	19,196	662	2,106	2,700	688	866	781	1,229	4,477,205	2,383,052	1,327,910	567,668
Tuscarora Indian Reservation.....	59	4,001	1,348	37	466	345	142	90	324	1,245	202,335	102,425	64,010	47,071
<b>Oneida County.....</b>	<b>4,699</b>	<b>515,760</b>	<b>193,665</b>	<b>2,860</b>	<b>12,721</b>	<b>77,292</b>	<b>54,299</b>	<b>124,878</b>	<b>29,334</b>	<b>20,833</b>	<b>33,597,257</b>	<b>19,123,342</b>	<b>9,462,821</b>	<b>5,292,430</b>
Angevile town.....	167	22,772	6,204	92	1,053	3,722	3,189	4,789	2,068	1,055	695,550	412,270	211,800	144,833
Beaumont town.....	165	15,094	7,063	39	139	2,686	1,637	2,317	987	496	1,003,800	538,550	254,733	177,061
Avia town.....	100	17,694	6,068	65	208	2,556	2,460	5,549	458	174	653,100	376,840	172,900	

# AGRICULTURE—NEW YORK

429

NUMBER OF FARMS, FARM ACREAGE, AND SPECIFIED FARM VALUES, BY COUNTIES AND MINOR CIVIL DIVISIONS: 1930—Continued

COUNTY AND MINOR CIVIL DIVISION	Number of farms April 1, 1930	ALL LAND IN FARMS, APRIL 1, 1930, CLASSIFIED ACCORDING TO USE IN 1929								SPECIFIED FARM VALUES, APRIL 1, 1930				
		All land in farms (acres)	Crop land			Pasture land			Wood-land not used for pasture (acres)	All other land in farms (acres)	Farm land and buildings (dollars)	All farm buildings (dollars)	Farmers' dwellings (dollars)	Farm implements and machinery (dollars)
			Crops harvested (acres)	Crop failure (acres)	Idle or fallow (acres)	Plow-able (acres)	Wood-land (acres)	All other (acres)						
<b>Oneida County—Continued.</b>														
Kirkland town.....	286	19,392	8,501	182	738	2,482	1,434	4,184	497	1,074	2,610,675	1,512,085	805,100	404,210
Lee town.....	204	22,300	8,296	66	709	3,404	2,232	5,756	1,187	350	1,911,186	623,628	292,628	179,099
Marcy town.....	195	18,140	8,030	92	778	3,114	2,019	2,593	806	744	1,740,912	903,575	420,900	200,025
Marshall town.....	181	17,187	7,240	104	174	2,101	1,544	4,938	596	490	1,348,250	692,950	308,530	254,674
New Hartford town.....	129	9,008	4,563	43	231	1,563	631	1,356	196	425	1,782,850	639,820	508,700	180,204
Paris town.....	225	17,679	8,050	155	255	3,373	1,265	3,537	394	650	1,532,650	978,100	456,630	208,940
Rensselaer town.....	86	12,315	5,633	4	76	984	1,111	4,971	946	590	519,800	315,300	149,109	80,340
Rome city.....	251	24,222	8,737	316	816	3,883	1,644	3,782	2,636	2,498	2,465,304	1,297,380	627,400	308,480
Sangerfield town.....	151	17,910	6,967	69	631	3,093	1,849	3,847	1,023	441	1,095,450	687,875	425,600	184,367
Stauben town.....	128	20,191	6,615	61	324	1,363	2,403	7,919	938	568	655,700	388,400	186,300	131,846
Trenton town.....	179	23,841	9,276	11	329	2,210	1,511	8,828	870	806	1,589,830	943,257	462,500	243,204
Utica city.....	94	2,174	1,027	-----	135	427	30	414	25	116	808,975	449,200	182,300	48,973
Vernon town.....	225	21,323	8,892	318	552	3,266	1,879	4,764	493	1,159	1,796,350	1,008,375	527,600	298,305
Verona town.....	385	35,822	16,000	289	709	8,011	2,725	5,633	1,030	766	2,491,200	1,590,865	728,000	439,006
Vienna town.....	183	15,822	4,041	287	592	3,404	1,487	1,490	2,492	2,099	647,425	360,500	178,950	120,851
Western town.....	150	25,232	7,438	79	795	4,032	3,458	5,740	2,157	1,536	861,700	442,500	210,650	168,880
Westmorland town.....	305	24,406	10,880	83	629	4,445	1,683	5,496	256	834	1,814,775	1,013,075	532,775	296,785
Whitestown town.....	142	11,483	5,240	237	464	1,820	620	2,411	141	547	1,191,180	632,575	345,900	144,137
<b>Onondaga County.....</b>	<b>4,529</b>	<b>373,716</b>	<b>187,544</b>	<b>3,600</b>	<b>24,881</b>	<b>56,036</b>	<b>19,818</b>	<b>49,690</b>	<b>20,559</b>	<b>20,588</b>	<b>38,555,392</b>	<b>21,099,577</b>	<b>11,304,518</b>	<b>5,113,287</b>
Camillus town.....	188	15,852	8,411	240	1,210	2,341	481	1,044	1,100	1,025	1,946,300	1,000,400	578,300	191,100
Cleora town.....	209	19,670	10,804	167	1,765	2,822	816	1,698	1,051	747	2,046,340	1,096,200	735,900	267,402
Clay town.....	416	25,467	13,499	231	2,185	2,989	1,005	2,768	885	1,905	3,242,670	1,746,900	1,028,880	428,215
De Witt town.....	145	9,650	5,529	120	414	1,106	373	2,226	569	1,984	900,900	890,132	496,197	205,130
Elbridge town.....	146	15,470	7,988	222	1,262	2,449	661	2,998	1,058	534	1,378,196	733,300	343,500	196,443
Fabius town.....	145	20,725	8,917	78	864	3,381	2,436	3,451	972	426	1,676,800	556,900	242,030	195,121
Geddes town.....	39	1,478	866	21	158	168	20	69	27	149	1,020,000	306,900	187,800	52,817
Lafayette town.....	205	21,443	9,299	227	914	3,727	1,425	3,195	1,622	1,034	1,420,720	808,700	419,300	222,843
Lysander town.....	472	35,202	14,965	392	3,781	4,838	1,405	4,025	2,671	3,145	3,193,280	1,942,800	964,930	493,808
Manlius town.....	270	22,189	12,026	222	1,403	3,624	852	1,500	909	1,059	2,914,608	1,509,708	774,958	342,868
Marcellus town.....	219	17,742	9,401	180	608	2,618	783	2,209	1,112	801	1,505,550	913,262	517,866	301,838
Onondaga town.....	409	32,852	18,092	478	1,454	4,364	1,667	2,750	2,168	1,979	4,238,880	2,138,660	1,146,985	521,895
Otisco town.....	161	16,385	7,340	159	590	3,120	1,267	2,302	1,096	491	847,250	549,700	252,475	163,012
Pompey town.....	346	37,962	18,871	219	3,062	5,369	2,774	5,361	1,088	1,218	2,428,275	1,457,150	774,900	368,016
Salina town.....	144	4,211	2,320	109	475	566	56	114	83	458	1,562,300	732,600	539,175	92,700
Skaneateles town.....	332	24,022	13,967	229	917	3,892	1,461	1,722	710	1,134	3,154,260	1,579,340	1,043,494	435,695
Spafford town.....	141	18,453	8,108	84	1,334	2,152	783	3,374	1,034	984	884,600	498,150	219,900	157,874
Syracuse city.....	44	2,066	1,110	25	104	441	46	22	82	236	1,020,730	509,950	194,788	87,635
Tully town.....	89	13,644	5,811	64	959	2,452	890	1,861	928	1,179	926,450	576,700	191,350	161,130
Van Buren town.....	245	18,784	9,979	133	1,279	3,486	554	977	1,136	1,210	1,841,284	1,172,600	636,600	247,337
Onondaga Indian Reservation.....	5	470	151	-----	163	81	43	27	-----	5	34,000	26,050	16,200	5,460
<b>Ontario County.....</b>	<b>3,322</b>	<b>343,863</b>	<b>174,387</b>	<b>5,856</b>	<b>27,452</b>	<b>43,893</b>	<b>17,705</b>	<b>29,609</b>	<b>25,264</b>	<b>19,707</b>	<b>27,878,718</b>	<b>16,193,796</b>	<b>8,082,609</b>	<b>4,584,782</b>
Bristol town.....	122	16,068	6,449	233	1,481	1,666	891	3,112	1,614	622	632,100	339,900	169,500	122,390
Canadice town.....	70	10,560	3,490	255	1,918	1,689	462	3,949	1,870	613	402,400	263,500	125,475	62,100
Canandigua town.....	310	33,402	16,284	725	2,843	5,790	1,822	2,811	1,255	1,962	2,845,270	1,767,475	861,050	380,445
East Bloomfield town.....	179	19,512	10,003	209	1,449	3,556	1,011	1,936	698	650	1,618,518	962,151	420,700	275,115
Farmington town.....	268	23,414	12,044	279	1,341	2,470	3,129	1,362	1,179	1,778	1,786,530	1,070,575	578,075	360,905
Geneva town.....	126	12,124	7,587	391	1,100	1,634	346	415	382	879	1,788,850	951,600	446,900	220,915
Gorham town.....	257	29,056	17,700	535	1,452	3,314	1,414	2,728	1,414	1,148	2,296,111	1,446,071	730,900	400,375
Hopewell town.....	221	20,305	11,941	769	1,044	2,220	910	1,311	881	1,235	1,973,881	1,138,751	580,300	349,474
Manchester town.....	226	19,051	9,797	468	1,392	2,924	724	1,606	1,602	1,602	1,840,020	1,004,764	529,100	290,614
Naples town.....	215	23,139	8,351	155	1,892	2,564	1,712	1,480	4,256	2,729	940,270	559,600	316,450	139,202
Phelps town.....	435	38,159	22,483	423	3,010	4,933	1,073	2,163	1,820	2,155	3,969,155	2,228,956	1,095,634	714,198
Richmond town.....	149	23,895	9,430	353	2,308	3,331	2,117	2,748	2,044	1,094	982,900	496,300	240,925	155,708
Seneca town.....	293	28,228	17,055	304	1,904	2,337	1,603	1,577	1,658	1,590	3,538,738	2,033,283	988,350	511,145
South Bristol town.....	144	15,059	4,435	381	1,592	1,921	1,198	1,167	3,594	771	677,875	426,725	228,700	89,617
Vletor town.....	197	18,250	9,413	108	1,915	2,375	381	1,682	1,126	1,126	1,503,400	906,035	495,150	248,759
West Bloomfield town.....	110	13,225	7,235	278	1,003	1,959	620	1,396	354	382	1,117,900	596,100	295,400	203,925
<b>Orange County.....</b>	<b>3,115</b>	<b>301,383</b>	<b>116,697</b>	<b>3,025</b>	<b>30,469</b>	<b>50,944</b>	<b>19,766</b>	<b>41,569</b>	<b>24,155</b>	<b>15,798</b>	<b>36,321,581</b>	<b>20,762,704</b>	<b>11,124,045</b>	<b>3,581,008</b>
Bloomfield Grove town.....	115	18,029	6,126	17	1,359	3,345	1,220	3,055	2,130	777	1,767,330	1,001,235	507,400	144,764
Chester town.....	123	17,525	5,149	130	5,271	2,157	1,043	2,431	694	650	1,851,375	1,087,450	505,260	196,942
Cornwall town.....	65	5,501	1,774	41	445	478	250	723	1,382	408	1,267,850	861,150	374,800	83,334
Crawford town.....	211	22,231	10,202	377	1,355	4,096	1,543	2,129	1,491	438	1,681,000	962,225	627,800	209,379
Deepark town.....	111	10,942	1,752	25	1,011	1,072	1,031	859	4,668	624	1,171,935	749,775	407,700	108,565
Goshen town.....	208	17,818	7,072	352	1,581	3,070	966	2,990	1,661	1,651	2,799,430	1,259,871	641,162	267,174
Greenville town.....	103	12,571	3,704	33	1,155	1,187	885	4,179	809	619	683,800	444,000	243,500	124,267
Hamptonburg town.....	116	15,856	7,321	10	729	2,551	846	3,775	352	272	1,608,469	1,117,891	529,733	197,834
Minisk town.....	113	13,743	5,603	33	2,07									

AGRICULTURE—NEW YORK

NUMBER OF FARMS, FARM ACREAGE, AND SPECIFIED FARM VALUES, BY COUNTIES AND MINOR CIVIL DIVISIONS: 1930—Continued

COUNTY AND MINOR CIVIL DIVISION	Number of farms April 1, 1930	ALL LAND IN FARMS, APRIL 1, 1930, CLASSIFIED ACCORDING TO USE IN 1929									SPECIFIED FARM VALUES, APRIL 1, 1930			
		All land in farms (acres)	Crop land			Pasture land			Wood-land not used for pasture (acres)	All other land in farms (acres)	Farm land and buildings (dollars)	All farm buildings (dollars)	Farmers' dwellings (dollars)	Farm implements and machinery (dollars)
			Crops harvested (acres)	Crop failure (acres)	Idle or fallow (acres)	Flow-able (acres)	Wood-land (acres)	All other (acres)						
<b>Orleans County</b>	<b>2,392</b>	<b>213,496</b>	<b>128,007</b>	<b>3,719</b>	<b>16,558</b>	<b>27,784</b>	<b>8,493</b>	<b>10,738</b>	<b>8,349</b>	<b>11,850</b>	<b>22,008,228</b>	<b>11,971,758</b>	<b>5,948,350</b>	<b>3,409,765</b>
Albion town	196	15,438	9,764	249	1,005	1,644	461	574	651	1,090	1,906,540	1,050,390	508,400	265,912
Barre town	289	25,917	14,461	690	1,840	3,146	1,502	1,774	1,184	1,410	2,282,129	1,217,123	677,075	359,528
Carlton town	251	25,646	15,955	437	1,572	3,815	916	1,094	700	1,167	2,002,016	1,327,000	597,050	419,357
Clarendon town	185	17,147	8,717	369	1,266	2,264	1,109	1,150	965	1,187	1,451,890	711,700	352,450	204,495
Gaines town	214	19,447	11,792	301	1,561	2,664	564	631	640	1,294	1,995,355	1,130,250	550,300	318,178
Kendall town	199	18,733	11,530	174	1,717	2,766	636	668	477	765	2,074,325	1,115,300	562,750	321,508
Murray town	186	17,597	8,921	373	2,098	2,640	894	1,447	471	753	1,636,889	841,815	420,500	250,475
Ridgeway town	355	28,278	17,222	635	2,365	3,806	1,044	807	1,120	1,339	3,385,325	1,910,125	1,073,250	527,075
Shelby town	267	23,191	12,959	276	1,645	2,917	805	1,355	1,250	1,894	2,284,350	1,282,400	640,600	302,966
Yates town	250	22,194	14,686	305	1,429	2,122	562	1,248	891	951	2,389,355	1,379,655	665,375	302,213
<b>Oswego County</b>	<b>4,726</b>	<b>388,861</b>	<b>126,942</b>	<b>2,495</b>	<b>29,400</b>	<b>59,641</b>	<b>45,741</b>	<b>71,875</b>	<b>30,057</b>	<b>22,920</b>	<b>20,204,889</b>	<b>12,328,502</b>	<b>6,947,555</b>	<b>3,485,344</b>
Albion town	165	18,678	4,297	28	960	2,712	2,159	5,301	1,521	1,098	520,750	296,100	164,400	96,721
Amboy town	123	17,598	2,862	25	1,324	2,342	3,077	2,850	3,890	1,198	2,282,129	1,176,850	611,600	60,585
Boylston town	79	9,916	2,987	2	1,100	1,644	1,508	3,370	1,091	214	201,500	116,800	61,700	58,599
Constantia town	103	16,630	2,067	104	529	1,339	2,842	1,220	1,965	564	378,300	211,050	122,950	42,499
Granby town	437	26,547	10,604	274	2,628	5,547	1,209	2,708	1,528	2,049	2,293,900	1,457,715	882,905	357,160
Hannibal town	322	23,992	8,598	125	2,266	2,626	2,591	4,413	1,967	1,466	1,132,500	738,725	389,950	210,198
Hastings town	287	20,922	7,275	300	2,834	3,096	2,353	2,548	1,532	1,094	1,519,040	930,627	522,300	221,547
Mexico town	372	26,845	10,968	285	2,027	5,199	1,999	4,203	763	1,401	1,491,250	959,675	620,850	241,103
Minetto town	29	2,161	639	21	145	187	103	401	246	219	202,554	119,500	58,250	16,850
New Haven town	205	14,407	4,664	79	1,201	2,468	1,405	1,486	851	2,253	904,030	395,950	243,150	149,740
Orwell town	90	13,775	2,953	62	2,233	2,774	1,730	2,220	1,158	645	369,750	210,300	102,150	59,760
Oswego town	263	14,163	6,198	195	1,578	1,369	1,401	1,301	1,040	1,081	1,255,455	818,100	485,575	309,800
Palermo town	158	16,549	5,770	173	2,923	2,312	2,065	2,925	1,438	923	636,810	307,410	142,425	128,600
Parish town	222	21,827	4,701	21	2,369	1,570	4,223	5,536	2,291	1,316	668,150	393,100	231,475	111,360
Redfield town	54	9,383	2,224	35	35	943	4,352	839	884	108	161,990	98,650	49,900	16,163
Richland town	301	27,276	11,199	91	1,064	7,537	2,304	3,319	710	1,032	1,774,810	1,176,850	611,600	292,468
Sandy Creek town	213	22,396	7,519	218	994	4,756	2,517	4,647	793	955	1,036,630	632,630	329,175	172,190
Schroepel town	197	19,366	8,828	188	980	4,468	915	1,961	1,009	887	1,351,900	786,420	420,925	224,250
Scriba town	432	20,430	6,797	132	1,115	1,319	1,846	7,720	838	1,273	1,408,125	869,810	675,550	217,982
Volney town	494	26,537	9,184	257	2,295	3,490	1,666	6,101	2,071	1,283	1,642,525	1,051,640	621,625	288,561
West Monroe town	160	15,721	3,863	15	1,671	2,040	2,306	2,428	2,003	1,395	717,150	372,650	204,600	121,370
Williamstown town	80	10,549	3,025	2	523	1,850	1,850	4,058	468	366	279,370	160,300	87,800	48,748
<b>Otsego County</b>	<b>3,960</b>	<b>513,337</b>	<b>175,944</b>	<b>2,423</b>	<b>21,556</b>	<b>87,711</b>	<b>42,758</b>	<b>103,765</b>	<b>62,648</b>	<b>17,232</b>	<b>21,847,815</b>	<b>13,322,696</b>	<b>6,454,540</b>	<b>3,864,458</b>
Burlington town	179	24,698	8,008	15	1,337	2,794	2,955	7,119	1,897	458	666,880	407,450	196,100	188,437
Butternuts town	228	30,415	9,592	24	1,004	4,701	3,005	7,972	3,556	561	1,060,550	646,775	318,075	200,915
Cherry Valley town	132	19,420	9,171	402	4,034	4,034	1,155	1,504	2,281	504	814,950	522,550	262,550	203,262
Decatur town	63	9,227	3,630	57	187	1,226	1,043	1,785	930	169	229,600	120,000	65,450	60,825
Edmeston town	194	25,271	8,190	159	674	4,663	3,431	5,748	1,929	477	951,440	584,490	275,968	185,904
Exeter town	108	16,211	5,513	99	990	1,896	1,726	4,687	983	317	504,350	291,990	135,800	123,876
Hartwick town	163	18,141	5,522	53	1,133	4,812	1,050	1,222	2,679	1,870	777,000	440,525	239,800	123,125
Laurens town	232	22,164	7,534	63	1,050	3,019	1,610	5,139	2,796	953	965,400	627,640	348,850	188,630
Maryland town	191	25,116	8,293	109	1,064	2,502	1,721	5,828	5,044	1,054	1,859,615	1,010,100	544,785	245,705
Middlefield town	204	33,351	10,831	274	2,369	7,128	1,017	3,450	6,294	1,599	2,740,000	1,610,000	845,300	326,464
Milford town	202	24,799	8,080	121	1,495	2,020	1,873	4,489	1,121	1,103,920	695,750	350,100	130,280	
Morris town	159	20,371	6,846	126	838	3,646	1,603	5,108	1,602	937	1,033,857	611,150	299,660	174,258
New Lisbon town	168	21,525	6,673	39	1,171	2,824	2,810	5,230	1,560	768	610,792	385,107	188,283	152,760
Oneonta town	191	17,490	6,040	67	449	2,658	1,711	2,535	3,771	2,520	1,144,700	622,850	327,610	172,661
Otego town	223	23,758	7,810	56	470	2,883	3,016	7,311	1,945	567	1,382,530	708,260	419,400	194,970
Otsego town	176	25,721	8,230	118	936	6,820	1,042	4,000	3,892	633	1,470,300	955,600	558,750	199,961
Pittsfield town	163	19,822	6,630	106	679	4,036	1,834	3,724	2,179	644	729,167	474,727	186,529	159,933
Plainfield town	118	16,228	5,857	57	581	2,220	1,826	4,715	467	515	620,300	339,350	160,650	148,430
Richfield town	123	17,487	7,455	30	209	2,701	1,420	4,078	984	610	843,170	533,000	230,800	162,628
Roseboom town	108	12,908	3,919	24	904	1,569	944	3,122	1,908	458	253,400	165,587	85,000	69,000
Springfield town	163	24,275	9,901	180	1,155	5,076	1,281	3,095	2,282	705	1,003,425	621,275	243,200	215,177
Unadilla town	197	24,120	8,266	11	967	6,515	1,767	6,368	2,386	890	1,358,510	835,650	410,400	238,551
Westford town	133	17,312	6,762	175	464	3,643	967	1,969	2,567	765	538,800	338,000	165,300	123,427
Worcester town	192	23,602	6,531	67	1,107	7,667	1,634	2,151	3,027	818	865,300	490,050	258,850	146,375
<b>Putnam County</b>	<b>993</b>	<b>53,076</b>	<b>12,709</b>	<b>93</b>	<b>3,235</b>	<b>7,504</b>	<b>3,058</b>	<b>9,467</b>	<b>10,542</b>	<b>6,483</b>	<b>8,191,816</b>	<b>3,642,136</b>	<b>1,868,229</b>	<b>492,508</b>
Carmel town	66	8,191	2,876	48	327	1,351	376	2,247	650	286	2,118,416	996,636	431,229	177,107
Kent town	49	11,545	1,818	-----	1,373	2,669	217	1,496	3,584	368	959,550	331,300	220,800	59,275
Patterson town	50	8,268	2,701	-----	255	1,382	793	2,029	548	590	1,216,000	695,500	351,500	78,625
Phillipstown town	32	11,602	1,272	38	583	616	861	725	4,649	2,855	1,091,650	491,100	306,500	47,862
Putnam Valley town	43	3,321	942	7	210	516	306	360	324	658	387,700	285,800	191,000	31,215
Southeast town	53	10,149	3,100	-----	477	910	500	2,620	787	1,755	2,198,500	841,800	301,300	98,295
<b>Queens County</b>	<b>186</b>	<b>2,873</b>	<b>2,002</b>	<b>187</b>	<b>153</b>	<b>120</b>	<b>38</b>	<b>4</b>						



# AGRICULTURE—NEW YORK

431

NUMBER OF FARMS, FARM ACREAGE, AND SPECIFIED FARM VALUES, BY COUNTIES AND MINOR CIVIL DIVISIONS: 1930—Continued

COUNTY AND MINOR CIVIL DIVISION	Number of farms April 1, 1930	ALL LAND IN FARMS, APRIL 1, 1930, CLASSIFIED ACCORDING TO USE IN 1929								SPECIFIED FARM VALUES, APRIL 1, 1930				
		All land in farms (acres)	Crop land			Pasture land			Wood-land not used for pasture (acres)	All other land in farms (acres)	Farm land and buildings (dollars)	All farm buildings (dollars)	Farmers' dwellings (dollars)	Farm implements and machinery (dollars)
			Crops harvested (acres)	Crop failure (acres)	Idle or fallow (acres)	Plow-able (acres)	Wood-land (acres)	All other (acres)						
Richmond County	66	1,181	727	66	263	21		20	23	61	2,076,000	480,400	253,800	163,920
Richmond borough (part of New York city)	66	1,181	727	66	263	21		20	23	61	2,076,000	480,400	253,800	163,920
<b>Rockland County</b>	<b>360</b>	<b>18,857</b>	<b>6,318</b>	<b>523</b>	<b>1,621</b>	<b>2,514</b>	<b>893</b>	<b>897</b>	<b>4,781</b>	<b>1,600</b>	<b>9,082,022</b>	<b>4,244,756</b>	<b>2,038,173</b>	<b>561,274</b>
Clarkstown town	109	4,951	1,527	65	439	1,073	201	270	1,022	324	2,939,400	1,339,965	595,660	154,513
Haverstraw town	17	2,784	553		120	155	137	39	1,503	277	386,532	221,248	86,200	27,667
Orange town	39	1,956	603	60	89	155	100	165	333	151	1,229,730	536,000	240,100	53,525
Ramapo town	189	7,986	3,086	181	973	1,042	163	246	1,403	742	4,253,840	1,999,323	1,087,273	290,919
Stony Point town	6	1,330	249	17		89	202	177	490	106	283,500	148,600	29,000	25,650
<b>St. Lawrence County</b>	<b>6,979</b>	<b>1,001,289</b>	<b>353,840</b>	<b>4,098</b>	<b>11,923</b>	<b>94,664</b>	<b>148,664</b>	<b>300,222</b>	<b>53,748</b>	<b>94,223</b>	<b>44,614,108</b>	<b>26,185,805</b>	<b>11,685,726</b>	<b>6,947,548</b>
Brasher town	233	45,381	15,980	210	835	3,936	8,953	11,915	3,328	1,084	1,325,300	696,950	316,495	159,770
Canton town	500	50,203	25,527	217	237	7,332	4,984	18,080	1,965	861	3,494,625	2,097,430	950,275	561,710
Clare town	29	4,353	1,103		41	558	1,425	423	716	69	180,200	73,500	39,750	17,325
Clifton town	6	420	133			136	55	42	37	17	32,000	14,600	6,100	6,300
Colton town	97	11,065	2,711	7	560	2,722	2,643	4,968	888	196	294,810	173,900	94,400	31,535
De Kalb town	328	48,265	19,722	200	186	4,677	4,737	16,954	868	971	2,843,530	1,582,925	699,775	445,391
De Peyster town	160	24,963	9,554	162	122	3,076	2,680	6,282	1,339	1,741	1,220,370	703,000	294,600	201,080
Edwards town	117	20,816	5,148		243	1,603	6,066	6,471	877	498	756,370	378,800	188,400	97,135
Fine town	108	17,288	2,881	103	583	672	5,370	3,606	2,003	2,070	414,250	269,150	137,650	78,122
Fowler town	202	30,737	9,946	173	332	2,606	4,077	10,267	2,057	1,279	1,363,819	660,600	246,975	183,319
Gouverneur town	266	42,073	17,062	70	175	3,941	5,060	14,589	486	680	2,970,050	1,534,400	649,300	439,394
Hammond town	173	30,934	13,718	60	10	2,251	6,288	5,581	367	2,659	1,398,416	753,325	347,780	248,754
Hermon town	181	28,433	9,269	54	84	2,784	4,663	10,074	803	702	1,136,532	608,950	249,275	164,997
Hopkinton town	172	31,017	6,993	47	496	1,704	5,220	7,912	6,579	2,066	825,900	445,000	226,960	146,810
Lawrence town	199	26,548	10,074	28	53	1,573	3,020	10,065	1,161	544	1,126,350	661,650	341,300	108,255
Lisbon town	564	63,265	27,743	299	657	10,521	5,776	12,840	2,306	3,123	3,489,700	2,023,350	949,325	577,083
Louisville town	213	33,383	11,442	197	26	1,535	5,811	11,767	1,968	737	1,593,690	991,649	477,100	220,900
Macomb town	177	33,636	11,231	219	559	1,780	5,769	11,794	1,232	1,052	1,528,750	727,330	312,225	216,711
Madrid town	212	29,319	9,699	138	645	3,855	5,266	7,803	1,243	700	1,186,700	734,500	338,250	190,970
Masena town	178	26,288	11,313	47	89	1,705	2,117	9,968	370	686	2,108,900	998,725	369,150	194,683
Morristown town	198	20,144	12,327	92	83	3,111	1,331	7,360	1,086	754	1,463,040	809,375	339,800	300,165
Norfolk town	247	32,222	9,974	146	443	2,264	4,895	11,757	1,969	874	1,057,900	674,850	370,325	146,645
Oswegatchie town	368	41,614	19,007	266	1,185	8,010	3,174	7,982	1,028	962	2,621,470	1,577,961	477,406	413,598
Parishville town	240	34,343	7,618	130	462	2,535	7,254	9,371	4,922	2,056	895,285	416,475	297,325	127,397
Pierceton town	9	31,975	9,101	60	66	61	310	1,300	144	18	48,000	34,800	14,700	3,700
Pleasant town	226	17,693	3,013	166	496	1,312	5,709	11,262	2,219	943	858,775	519,425	288,300	177,442
Pleasant town	62	16,883	5,176	461	202	1,252	7,934	1,774	2,305	586	253,400	148,100	81,100	51,155
Potsdam town	453	56,872	22,176	461	451	5,269	5,571	18,337	1,839	2,188	2,726,781	1,780,625	875,550	495,678
Rossie town	131	23,960	7,866	39	89	582	1,465	12,309	379	559	864,970	562,160	222,175	152,450
Russell town	281	44,818	13,037	79	414	2,031	12,452	2,325	825	1,316,020	748,700	362,450	251,139	
Stockholm town	391	52,064	16,078	156	1,692	6,630	6,487	16,696	3,058	1,877	1,799,755	1,021,290	527,000	294,282
Waddington town	233	32,163	12,278	257	366	4,610	3,632	8,828	1,174	1,018	1,538,450	874,050	449,350	243,651
<b>Saratoga County</b>	<b>2,417</b>	<b>269,324</b>	<b>85,485</b>	<b>3,401</b>	<b>21,617</b>	<b>38,215</b>	<b>29,037</b>	<b>23,113</b>	<b>40,378</b>	<b>18,178</b>	<b>13,956,066</b>	<b>6,474,633</b>	<b>4,735,175</b>	<b>2,305,260</b>
Ballston town	200	15,542	6,642	531	1,613	2,277	999	1,574	795	1,108	1,587,580	928,700	585,850	206,362
Charlton town	162	16,801	6,854	194	844	1,248	919	2,543	1,178	3,621	875,050	532,800	325,800	195,936
Clifton Park town	194	20,387	7,752	317	2,321	2,520	1,451	1,633	2,080	1,693	1,220,650	720,575	395,250	263,230
Corinth town	88	8,583	1,611	71	214	1,065	2,761	1,614	614	297	376,750	237,800	143,900	48,185
Day town	23	3,023	356	10	115	794	953	490	299	6	45,300	22,450	12,350	5,050
Edinburg town	55	7,793	1,441	7	25	705	4,057	259	1,113	186	197,000	121,750	85,200	25,210
Galway town	210	22,939	8,218	116	2,477	1,524	2,971	2,426	3,645	1,562	909,850	538,700	277,775	187,235
Greenfield town	249	24,040	5,192	68	3,091	1,879	4,321	3,241	5,580	2,274	1,034,125	665,600	415,450	131,670
Hadley town	45	5,798	594	284	442	1,190	985	722	1,280	292	126,100	62,700	41,600	19,950
Halfmoon town	192	16,683	6,435	923	1,288	3,922	1,298	1,773	1,592	452	1,088,400	647,300	385,000	205,265
Malta town	108	10,542	3,617	72	544	1,306	1,374	1,871	856	762	626,500	386,900	218,525	103,310
Milton town	141	14,579	4,811	16	823	1,942	2,445	1,368	2,353	881	697,475	467,831	267,475	127,280
Moreau town	90	10,645	3,704	118	767	2,365	853	266	1,484	988	633,335	365,198	219,960	94,225
Northumberland town	139	17,288	6,879	62	1,215	3,981	472	835	2,912	632	894,400	608,400	293,600	172,450
Providence town	27	2,822	707	24	199	172	776	347	467	130	92,400	45,906	25,906	19,652
Saratoga town	144	18,431	7,755	165	1,523	3,910	580	1,571	1,805	1,122	832,950	464,825	251,900	174,500
Saratoga Springs city	46	4,826	1,730	39	413	1,117	62	93	686	686	865,500	468,800	146,400	49,980
Stillwater town	186	25,945	7,225	177	2,472	4,813	765	1,262	8,655	576	1,008,250	643,600	356,800	187,125
Waterford town	30	2,814	1,054	168	246	450	436	159	72	229	241,000	87,000	49,200	27,760
Wilton town	88	9,587	2,908	39	985	1,085	559	1,196	1,864	1,041	580,450	382,250	176,290	61,000
<b>Schenectady County</b>	<b>736</b>	<b>71,857</b>	<b>31,532</b>	<b>1,193</b>	<b>8,068</b>	<b>8,817</b>	<b>3,912</b>	<b>6,421</b>	<b>7,364</b>	<b>3,632</b>	<b>6,267,680</b>	<b>3,726,022</b>	<b>2,214,090</b>	<b>862,546</b>
Duanesburg town	217	27,928	11,746	344	2,979	4,169	1,711	2,324	2,924	1,101	1,301,175	910,372	453,510	268,499
Glenville town	268	19,923	8,543	283	3,121	1,649	1,021	1,944	1,306	1,454	2,384,280	1,386,900	650,700	237,225
Niskayuna town	58	4,050	2,010	87	506	439	189	335	375	269	1,092,605	628,500	423,200	116,230
Princeton town	88	12,445	5,614	192	1,317	1,595	694	1,370	1,444	409	656,410	371,450	196,030	106,322
Rotterdam town	105	8,121	3,619	287	1,143	975	437	648	613	399	833,010	456,800		

AGRICULTURE—NEW YORK

NUMBER OF FARMS, FARM ACREAGE, AND SPECIFIED FARM VALUES, BY COUNTIES AND MINOR CIVIL DIVISIONS: 1930—Continued

COUNTY AND MINOR CIVIL DIVISION	Number of farms April 1, 1930	ALL LAND IN FARMS, APRIL 1, 1930, CLASSIFIED ACCORDING TO USE IN 1929									SPECIFIED FARM VALUES, APRIL 1, 1930				
		All land in farms (acres)	Crop land			Pasture land			Wood-land not used for pasture (acres)	All other land in farms (acres)	Farm land and buildings (dollars)	All farm buildings (dollars)	Farmers' dwellings (dollars)	Farm implements and machinery (dollars)	
			Crops harvested (acres)	Crop failure (acres)	Idle or fallow (acres)	Plow-able (acres)	Wood-land (acres)	All other (acres)							
<b>Schoharie County—Continued.</b>															
Middleburg town.....	192	25,546	7,817	139	1,941	3,301	1,721	3,508	6,225	894	876,025	461,500	245,150	150,535	
Richmondville town.....	152	18,669	8,374	28	209	3,728	1,956	2,449	1,427	498	1,006,025	617,400	310,650	167,895	
Schoharie town.....	159	16,892	7,862	73	768	1,880	688	2,523	2,401	697	1,169,040	690,450	370,400	167,155	
Seward town.....	157	19,547	8,205	24	462	5,059	997	1,733	2,415	632	937,400	577,210	314,700	222,494	
Sharon town.....	172	20,793	10,724	182	1,628	2,949	597	1,840	2,359	614	910,100	589,950	306,000	195,213	
Summit town.....	162	19,838	8,343	72	1,772	1,545	1,787	4,317	1,486	516	369,125	184,190	124,300	85,488	
Wright town.....	137	15,267	7,574	88	1,153	2,337	717	540	2,327	551	574,350	378,300	209,300	125,725	
<b>Schuyler County.....</b>															
Catharine town.....	171	14,490	4,839	271	2,052	1,770	692	830	2,653	1,373	961,250	575,300	273,900	119,082	
Cayuta town.....	42	5,104	1,363	80	480	344	228	850	1,226	533	134,450	68,300	39,350	25,006	
Dix town.....	174	18,290	8,012	399	1,761	2,853	777	1,609	1,602	1,317	958,950	585,540	288,530	135,504	
Hector town.....	456	54,829	23,227	1,334	6,988	6,945	2,803	3,803	6,331	3,398	2,541,803	1,629,200	914,075	404,506	
Mentour town.....	118	10,296	3,688	317	1,240	1,896	761	468	1,401	465	595,490	350,400	204,150	82,810	
Orange town.....	139	20,543	6,763	199	2,322	3,015	1,669	2,747	2,911	927	545,610	289,340	151,050	104,446	
Reading town.....	119	12,766	5,833	421	1,787	1,642	407	904	1,023	729	702,000	441,295	229,760	118,700	
Tyrons town.....	142	19,726	8,440	806	1,798	2,392	1,736	1,417	1,872	1,265	801,850	612,725	226,105	147,275	
<b>Seneca County.....</b>															
Covert town.....	178	18,207	11,012	109	857	2,042	682	1,277	988	1,240	1,296,291	807,075	436,575	242,449	
Fayette town.....	212	21,873	19,488	735	1,868	5,930	1,081	999	434	1,308	2,410,375	1,337,775	711,350	480,553	
Junius town.....	140	14,883	8,044	407	975	2,509	402	654	788	804	923,265	640,600	279,800	201,065	
Lodi town.....	148	18,681	10,968	158	722	2,965	838	418	1,249	1,363	1,087,825	627,050	329,050	208,984	
Ovid town.....	139	17,296	10,316	215	1,296	1,718	718	559	1,006	1,408	1,088,090	607,100	261,700	190,879	
Romulus town.....	170	20,360	12,520	354	1,218	2,135	861	372	1,343	1,557	1,320,295	748,920	324,210	263,780	
Seneca Falls town.....	81	8,290	4,145	220	2,443	179	255	155	402	402	668,800	315,470	169,000	106,582	
Tyrs town.....	132	14,306	6,753	269	1,345	1,987	767	1,120	990	1,075	782,190	456,700	231,450	149,425	
Varick town.....	209	19,155	10,081	185	963	3,854	673	280	780	1,739	1,699,800	931,440	445,000	241,922	
Waterloo town.....	159	10,009	4,368	211	2,098	1,186	495	739	845	367	693,795	618,850	331,300	150,034	
<b>Steuben County.....</b>															
Addison town.....	91	14,621	5,960	178	566	1,695	1,663	1,502	2,151	906	513,250	270,875	105,200	103,063	
Avoca town.....	154	21,621	8,578	107	3,320	2,615	878	2,015	2,496	1,704	950,990	581,400	250,500	207,231	
Bath town.....	351	48,899	17,432	983	5,411	7,654	3,283	3,547	7,265	3,324	2,228,028	1,254,450	556,450	314,068	
Bradford town.....	74	10,272	3,810	289	1,793	812	676	826	1,271	785	378,150	176,200	87,050	65,721	
Cameron town.....	132	17,884	8,311	455	447	3,277	1,215	1,825	2,184	690	439,450	252,000	108,400	132,600	
Campbell town.....	110	16,908	5,153	291	1,391	1,782	2,107	1,508	3,605	501	722,450	391,550	206,100	97,235	
Camillus town.....	145	25,198	7,530	127	2,242	3,842	3,030	2,611	5,253	803	882,750	508,650	283,700	142,150	
Caton town.....	173	19,248	8,398	165	1,251	2,652	1,933	3,367	1,317	768	664,850	427,590	213,915	149,695	
Cohocton town.....	247	30,814	13,508	369	3,254	3,866	1,170	1,903	4,011	2,334	1,453,650	825,200	430,900	323,800	
Corning town.....	115	11,714	3,648	367	864	1,482	977	1,271	1,884	1,221	646,800	405,050	238,100	98,900	
Dansville town.....	203	25,741	12,067	653	2,718	1,925	2,703	927	6,082	828	920,700	489,150	261,300	106,490	
Erwin town.....	190	17,619	4,492	144	2,113	2,601	1,850	1,101	1,200	1,363	686,000	385,125	192,770	136,625	
Fremont town.....	131	18,179	7,389	368	2,471	1,999	3,772	2,997	1,771	525	624,020	411,730	187,050	138,132	
Greenwood town.....	119	21,571	7,245	291	1,799	2,402	4,308	3,151	1,943	472	373,050	260,650	119,750	85,785	
Hartsville town.....	90	18,794	6,033	86	1,799	1,499	2,092	3,772	2,997	1,771	525	624,020	411,730	187,050	138,132
Hornby town.....	147	18,045	6,374	191	2,775	1,327	3,072	3,557	3,172	577	400,200	283,000	189,400	122,730	
Hornellville town.....	141	18,101	7,019	231	1,726	2,240	2,381	2,342	1,438	774	1,128,950	728,325	323,050	170,808	
Howard town.....	220	32,677	13,122	642	4,167	4,370	2,705	2,262	3,795	1,614	1,066,490	620,799	301,095	241,430	
Jasper town.....	161	27,423	10,676	295	2,989	3,221	3,627	3,221	1,805	1,589	1,173,220	631,955	204,615	160,166	
Jasper town.....	139	20,822	6,319	236	440	2,783	3,775	2,794	3,803	672	747,200	442,800	206,000	115,749	
Prattsburg town.....	206	26,806	11,644	257	2,987	3,331	990	1,718	4,325	1,554	954,670	526,175	244,225	199,244	
Pulteney town.....	219	18,642	9,015	223	1,816	1,515	1,188	854	1,796	2,235	1,042,375	572,895	327,800	145,345	
Rathbone town.....	115	21,157	6,948	268	2,943	2,571	1,658	1,762	3,891	1,116	872,935	258,875	107,675	163,412	
Thurston town.....	109	17,701	7,390	163	1,605	1,525	1,727	2,073	1,712	467	438,467	260,345	126,360	115,318	
Troutburg town.....	259	38,095	16,455	562	1,140	4,264	5,446	8,659	901	707	1,077,670	606,600	266,925	123,780	
Tuscarora town.....	161	21,836	7,720	483	918	2,904	2,614	3,263	1,633	2,301	617,934	326,200	145,750	160,367	
Urbana town.....	228	19,563	8,022	329	2,240	1,373	920	1,810	2,732	2,137	1,035,885	698,495	337,060	206,666	
Wayland town.....	209	22,132	11,379	429	1,494	3,868	965	1,054	1,430	2,083	1,365,550	752,900	450,400	266,666	
Wayne town.....	83	8,835	4,171	179	460	1,488	529	754	699	654	646,400	338,350	123,260	68,333	
West Union town.....	126	19,478	7,686	92	702	1,719	2,137	6,524	1,601	617	543,110	336,130	151,755	137,635	
Wheeler town.....	142	21,510	9,251	403	1,782	1,802	1,471	2,271	2,836	2,200	702,785	415,205	194,260	161,200	
Woodhull town.....	243	32,962	13,375	783	610	2,111	3,061	8,589	1,700	2,123	971,925	569,955	279,250	208,940	
<b>Suffolk County<sup>1</sup>.....</b>															
Babylon town.....	96	2,263	1,079	82	145	134	68	54	420	284	2,953,838	1,249,943	624,500	153,255	
Brookhaven town.....	327	16,394	6,091	649	2,258	1,056	104	420	4,287	1,629	8,583,517	3,170,897	1,201,125	548,379	
East Hampton town.....	62	4,622	1,887	34	224	413	147	89	1,719	139	3,967,140	599,520	363,100	137,189	
Huntington town.....	232	13,713	6,912	431	749	1,093	276	269	3,355	657	8,472,600	1,882,650	1,032,550	576,660	
Islip town.....	65	5,949	3,011	81	338	479	117	33	2,333	1,097	2,299,101	1,077,656	218,000	87,685	
Riverhead town.....	349	23,411	13,123	546	1,949	391	147	248	3,106	2,491	11,825,850	3,640,000	1,832,700	119,300	
Shelter Island town.....	24	897	412	17	64	133	115	43	32	81	478,750	196,900	101,600	82,761	
Smithtown town.....	54	4,849	1,679	455	876	408	163	67	1,061	410	2,885,950	870,375	289,200	149,550	
Southampton town.....	221	12,298	8,574	125	373	975	259	107	1,296	689	8,643,700	2,755,800	1,671,300	821,915	
Southold town.....	342	15,245	11,789	143	150	361	333	191	1,943	1,889	10,570,925	3,154,900	1,849,000	642,246	
<b>Sullivan County.....</b>															
Bethel town.....	246	27,749	8,431	72	577	2,502	2,731	6,768							

# AGRICULTURE—NEW YORK

433

NUMBER OF FARMS, FARM ACREAGE, AND SPECIFIED FARM VALUES, BY COUNTIES AND MINOR CIVIL DIVISIONS: 1930—Continued

COUNTY AND MINOR CIVIL DIVISION	Number of farms April 1, 1930	ALL LAND IN FARMS, APRIL 1, 1930, CLASSIFIED ACCORDING TO USE IN 1929								SPECIFIED FARM VALUES, APRIL 1, 1930				
		All land in farms (acres)	Crop land			Pasture land			Wood-land not used for pasture (acres)	All other land in farms (acres)	Farm land and buildings (dollars)	All farm buildings (dollars)	Farmers' dwellings (dollars)	Farm implements and machinery (dollars)
			Crops harvested (acres)	Crop failure (acres)	Idle or fallow (acres)	Plow-able (acres)	Wood-land (acres)	All other (acres)						
<b>Sullivan County—Continued.</b>														
Highland town.....	40	2,430	394	75	91	204	646	122	892	91	417,950	322,000	214,000	12,220
Liberty town.....	337	27,027	8,211	78	1,075	2,950	4,853	6,043	2,162	1,058	3,800,375	2,679,456	1,626,611	205,800
Lumberland town.....	9	950	178	80	112	160	253	176	16	16	76,000	44,000	27,900	5,425
Mamakating town.....	226	25,532	4,156	80	2,056	2,614	2,724	2,420	9,872	1,628	2,263,900	1,612,850	1,090,900	120,715
Neversink town.....	209	25,914	6,448	37	423	1,885	8,014	6,820	1,417	909	1,782,100	1,293,900	758,650	145,032
Rockland town.....	220	34,094	5,392	37	1,568	4,904	4,197	2,891	10,317	4,788	2,252,900	1,542,970	732,900	135,443
Thompson town.....	299	23,779	6,152	42	1,461	5,435	1,391	2,227	5,868	1,203	3,674,300	2,786,600	1,884,800	133,560
Tusten town.....	121	11,061	1,063	31	522	856	1,606	227	6,616	740	1,233,400	819,100	493,800	56,280
<b>Tioga County.....</b>	<b>2,273</b>	<b>282,398</b>	<b>84,469</b>	<b>2,098</b>	<b>24,511</b>	<b>38,191</b>	<b>18,569</b>	<b>42,208</b>	<b>37,116</b>	<b>15,225</b>	<b>10,332,618</b>	<b>6,368,310</b>	<b>3,276,025</b>	<b>2,145,758</b>
Barton town.....	303	28,253	8,714	280	2,917	4,008	2,349	4,264	3,952	1,789	1,149,540	701,800	412,950	248,267
Berkshire town.....	128	17,187	5,113	69	1,598	1,385	1,373	5,477	1,699	473	548,500	374,680	186,250	95,902
Candor town.....	365	47,628	14,489	333	2,821	7,770	3,154	7,599	8,278	3,184	1,631,820	950,340	470,350	308,048
Newark Valley town.....	249	29,205	9,903	295	2,560	4,754	3,029	5,153	2,224	1,227	1,138,670	698,780	337,750	139,607
Nichols town.....	151	16,659	5,608	216	1,425	3,377	811	1,387	2,109	1,666	718,940	401,300	193,450	175,960
Owego town.....	502	53,488	19,020	472	7,491	6,714	3,077	6,772	7,186	2,756	2,741,148	1,678,680	866,000	537,931
Richford town.....	121	17,002	4,132	82	1,627	1,637	1,641	4,656	2,568	1,259	941,775	241,150	111,525	82,265
Spencer town.....	219	25,154	7,353	165	1,898	4,079	1,409	3,603	5,492	1,725	886,702	569,900	298,350	180,359
Tioga town.....	235	27,820	10,007	186	2,174	4,467	1,750	4,462	3,608	1,166	1,175,823	758,670	421,400	244,008
<b>Tompkins County.....</b>	<b>2,358</b>	<b>240,632</b>	<b>96,139</b>	<b>3,186</b>	<b>29,785</b>	<b>26,950</b>	<b>14,048</b>	<b>29,190</b>	<b>37,426</b>	<b>13,918</b>	<b>12,784,134</b>	<b>7,931,800</b>	<b>4,151,725</b>	<b>2,106,873</b>
Caroline town.....	218	25,669	8,767	110	3,947	1,732	1,686	4,076	4,143	1,208	908,185	593,040	334,850	177,176
Danby town.....	218	25,301	7,935	187	3,820	2,966	1,282	2,787	4,807	1,517	1,025,060	646,435	353,950	182,007
Dryden town.....	523	49,071	18,041	527	7,114	4,999	2,544	7,226	5,576	3,044	2,615,423	1,669,795	844,560	392,616
Enfield town.....	191	19,877	8,631	254	3,239	1,941	498	1,943	1,893	1,178	829,300	558,025	280,950	175,960
Groton town.....	305	28,800	13,008	240	1,549	4,450	1,984	4,828	1,040	1,201	1,528,490	980,350	527,650	299,365
Ithaca town.....	152	16,844	6,068	204	1,398	2,044	1,034	1,702	2,907	1,407	1,791,775	1,005,025	506,300	193,407
Lansing town.....	310	32,575	16,141	458	3,761	3,397	2,807	2,697	2,043	1,871	1,807,904	1,072,320	580,450	302,880
Newfield town.....	247	25,045	8,412	112	2,921	3,697	1,690	3,044	4,078	1,164	978,055	608,575	320,045	206,561
Olysses town.....	188	18,247	9,136	1,034	2,036	1,724	613	1,477	939	1,388	1,241,950	798,235	402,950	177,291
<b>Ulster County.....</b>	<b>3,690</b>	<b>314,765</b>	<b>90,857</b>	<b>2,927</b>	<b>31,531</b>	<b>30,939</b>	<b>25,234</b>	<b>36,609</b>	<b>88,857</b>	<b>18,511</b>	<b>39,484,781</b>	<b>23,987,116</b>	<b>12,537,185</b>	<b>3,196,543</b>
Denning town.....	56	14,182	949	21	135	1,166	4,041	1,042	6,491	337	278,863	219,959	99,650	32,590
Esopus town.....	228	13,808	3,675	102	1,031	2,424	424	338	4,564	774	2,332,575	1,353,925	741,750	144,810
Gardiner town.....	148	18,847	6,441	78	1,631	3,839	1,070	3,222	2,069	797	1,682,160	960,230	483,160	182,689
Hardenburgh town.....	72	20,334	2,146	60	287	1,603	1,378	2,960	10,605	1,289	1,161,025	677,650	308,550	63,590
Hurley town.....	83	5,821	1,477	31	336	754	598	241	1,616	798	844,300	494,400	260,650	60,265
Kingston town.....	7	432	100	13	24	37	10	136	112	112	56,500	37,700	26,300	5,410
Lloyd town.....	292	14,731	5,713	220	2,033	638	356	617	3,964	1,170	4,184,066	2,367,200	1,204,000	245,205
Marbletown town.....	285	19,664	5,583	158	3,071	1,775	670	2,149	4,169	2,089	2,162,230	1,535,450	859,400	184,759
Marlborough town.....	354	13,739	8,458	309	515	642	208	406	1,895	1,306	4,720,665	2,110,450	1,263,725	341,735
New Paltz town.....	129	15,733	5,643	120	1,008	1,098	771	1,770	3,405	1,918	1,649,560	1,025,427	459,900	201,057
Olive town.....	204	18,359	3,816	36	967	913	1,622	1,823	8,231	951	1,649,800	1,079,450	558,700	75,435
Plattekill town.....	226	15,504	6,386	109	1,298	1,286	1,030	2,541	1,808	1,046	2,188,650	1,282,250	748,000	214,755
Rochester town.....	304	25,595	7,300	49	1,867	3,260	1,803	2,326	8,413	1,033	2,089,600	1,527,555	816,150	216,699
Rosendale town.....	129	5,810	1,643	46	1,105	665	528	182	1,086	555	1,140,910	876,950	538,800	98,035
Saugerties town.....	264	19,312	5,581	332	2,717	2,231	1,896	1,196	4,499	1,191	2,533,500	1,688,450	931,180	199,041
Shandaken town.....	38	6,132	1,372	5	491	532	1,445	271	1,981	35	491,600	323,300	202,050	30,705
Shawangunk town.....	284	29,013	10,438	183	1,424	1,833	1,152	8,739	4,487	737	2,621,812	1,812,985	928,500	351,331
Ulster town.....	144	8,447	3,426	236	529	1,097	595	425	1,314	855	1,621,450	895,375	448,800	147,340
Wawarsing town.....	376	38,738	9,000	118	1,405	4,390	3,989	5,455	13,325	1,111	4,900,534	3,260,240	1,556,900	281,303
Woodstock town.....	67	10,560	1,710	8	138	573	1,962	929	4,839	417	955,650	518,150	283,950	39,548
<b>Warren County.....</b>	<b>889</b>	<b>130,372</b>	<b>21,907</b>	<b>570</b>	<b>5,837</b>	<b>11,197</b>	<b>40,377</b>	<b>12,927</b>	<b>31,765</b>	<b>5,592</b>	<b>4,614,130</b>	<b>2,974,885</b>	<b>1,407,095</b>	<b>501,453</b>
Bolton town.....	51	8,879	756	7	151	788	2,469	28	4,633	47	444,540	212,600	126,000	19,416
Caldwell town.....	26	8,573	241	60	436	718	816	243	5,766	263	334,900	133,100	69,450	12,250
Chester town.....	166	26,055	3,926	26	424	953	14,245	1,366	4,477	638	1,033,650	699,200	360,100	96,755
Hague town.....	40	6,989	947	58	308	308	2,124	1,055	2,249	253	338,800	127,700	89,500	36,150
Horicon town.....	82	13,874	2,403	58	267	1,342	1,916	2,806	246	246	318,840	175,635	114,535	36,475
Johnsburg town.....	171	20,612	4,649	251	1,271	1,534	6,083	2,973	3,299	602	498,650	265,900	176,500	62,274
Luzerne town.....	59	8,044	1,214	28	589	755	2,856	848	1,226	528	344,600	167,900	104,600	29,745
Queensbury town.....	137	13,865	3,967	72	1,420	2,649	904	1,279	2,520	1,053	886,800	370,600	231,000	121,985
Stony Creek town.....	21	3,199	664	321	924	774	100	65	321	321	82,400	42,900	27,200	9,800
Thurman town.....	108	14,607	2,646	41	455	583	3,673	2,493	3,227	1,249	213,250	116,700	67,280	49,580
Warrensburg town.....	28	5,615	494	26	445	648	1,547	626	1,167	662	148,300	62,650	37,850	24,914
<b>Washington County.....</b>	<b>2,889</b>	<b>417,432</b>	<b>157,692</b>	<b>2,479</b>	<b>17,489</b>	<b>74,400</b>	<b>41,998</b>	<b>69,074</b>	<b>49,014</b>	<b>15,286</b>	<b>16,198,462</b>	<b>10,421,071</b>	<b>5,554,174</b>	<b>3,055,591</b>
Argyle town.....	256	30,806	12,524	215	1,477	5,525	1,044	3,946	3,790	2,375	1,095,075	780,900	357,490	238,768
Cambridge town.....	203	22,666	10,064	217	1,549	5,163	729	1,370	2,543	1,060	1,063,250	695,550	292,707	202,707
Dresden town.....	61	13,107	1,822	15	255	706	1,815	2,351	6,061	82	327,200	205,500	127,500	42,552
Easton town.....	290	36,632	16,060	197	2,413	7,149</								

AGRICULTURE—NEW YORK

NUMBER OF FARMS, FARM ACREAGE, AND SPECIFIED FARM VALUES, BY COUNTIES AND MINOR CIVIL DIVISIONS: 1930—Continued

COUNTY AND MINOR CIVIL DIVISION	Number of farms April 1, 1930	ALL LAND IN FARMS, APRIL 1, 1930, CLASSIFIED ACCORDING TO USE IN 1929									SPECIFIED FARM VALUES, APRIL 1, 1930			
		All land in farms (acres)	Crep land			Pasture land			Wood-land not used for pasture (acres)	All other land in farms (acres)	Farm land and buildings (dollars)	All farm buildings (dollars)	Farmers' dwellings (dollars)	Farm implements and machinery (dollars)
			Crops harvested (acres)	Crep failure (acres)	Idle or fallow (acres)	Plow-able (acres)	Wood-land (acres)	All other (acres)						
<b>Wayne County.....</b>	<b>4,498</b>	<b>325,462</b>	<b>178,936</b>	<b>3,963</b>	<b>29,485</b>	<b>34,951</b>	<b>11,807</b>	<b>23,282</b>	<b>20,801</b>	<b>23,157</b>	<b>36,064,530</b>	<b>19,328,656</b>	<b>9,892,868</b>	<b>5,596,844</b>
Arcadia town.....	430	27,195	15,345	185	2,525	1,132	347	792	1,575	2,294	2,883,536	1,629,073	866,476	541,521
Butler town.....	209	20,723	9,401	203	1,734	3,271	1,026	2,255	1,625	1,208	1,194,160	684,876	320,200	227,857
Galen town.....	333	32,339	17,455	275	2,393	3,191	1,456	3,541	1,899	2,099	2,417,610	1,416,105	640,920	462,585
Huron town.....	262	21,489	11,445	400	1,908	2,734	1,153	875	1,655	1,319	1,807,805	1,068,900	581,700	288,460
Lyons town.....	199	17,987	9,795	385	2,403	1,651	439	1,132	1,127	955	1,723,370	1,026,400	406,700	327,110
Macedon town.....	241	20,612	11,270	341	1,909	2,616	642	2,403	802	1,229	1,924,370	1,070,360	529,300	308,907
Marion town.....	303	16,517	9,639	181	1,761	1,314	339	1,334	816	1,143	2,319,600	1,247,925	678,700	361,584
Ontario town.....	348	19,521	11,599	211	2,905	1,179	589	725	808	1,505	3,093,396	1,800,231	960,170	399,141
Palmyra town.....	183	16,158	8,263	118	721	3,285	391	1,630	815	935	1,638,850	922,800	502,600	268,075
Rose town.....	250	18,567	9,979	294	1,665	1,703	656	775	1,414	2,081	1,641,830	848,416	439,955	317,891
Rose town.....	189	17,858	8,238	162	1,994	1,958	993	1,377	1,764	1,412	1,083,200	603,600	281,450	212,805
Savannah town.....	499	35,832	20,333	268	3,333	2,537	916	2,403	3,305	2,717	5,397,698	2,371,076	1,122,150	738,538
Sodus town.....	350	21,096	12,755	160	1,474	1,613	705	2,318	920	1,151	2,573,360	1,431,450	818,300	388,140
Walworth town.....	417	20,811	14,372	182	710	1,507	879	624	1,106	1,431	4,378,025	2,254,695	1,264,807	543,065
Williamson town.....	285	18,857	9,027	578	2,050	1,960	1,306	1,098	1,150	1,678	1,397,720	862,750	473,440	215,065
Wolcott town.....														
<b>Westchester County..</b>	<b>498</b>	<b>41,033</b>	<b>10,961</b>	<b>472</b>	<b>3,253</b>	<b>7,391</b>	<b>2,845</b>	<b>4,434</b>	<b>5,677</b>	<b>6,100</b>	<b>34,364,259</b>	<b>12,572,981</b>	<b>4,279,259</b>	<b>862,866</b>
Bedford town.....	43	5,682	1,301	108	559	539	450	693	1,090	842	5,993,865	1,856,200	494,500	161,001
Cortlandt town.....	52	2,786	752	90	320	563	350	116	279	316	1,583,500	616,550	439,000	30,725
Greenburgh town.....	52	2,748	979	20	250	332	35	265	291	616	4,687,600	1,379,700	593,400	61,233
Harrison town.....	4	782	284		94	45	5	120	233	1	2,820,710	704,920	30,000	15,177
Lewisboro town.....	26	4,530	916	15	341	500	355	834	1,144	421	1,254,600	428,600	146,500	62,500
Mamaroneck town.....	5	24	8		4		2			10	201,000	240,000	140,000	
Mount Pleasant town.....	20	2,279	626	2	92	556	94	155	110	644	1,919,000	603,600	398,000	69,650
Newcastle town.....	26	3,340	732	32	256	419	324	166	586	825	3,489,700	2,033,200	124,500	36,277
New Rochelle city.....	9	98	55	1	6	17				19	493,875	311,500	119,000	55,125
North Cascade town.....	16	1,063	243	4	66	152	2	58	475	63	1,324,569	635,401	135,709	32,766
North Salem town.....	26	4,820	1,117	46	403	1,003	299	692	233	1,077	1,215,000	409,400	119,500	47,916
Ossining town.....	15	738	289	8	33	145	10	8	107	138	1,725,500	551,500	136,700	53,365
Poundridge town.....	34	2,539	562	9	68	486	126	332	577	359	1,465,550	657,000	356,050	31,125
Rye town.....	11	396	143		88	50	12	30	45	17	1,114,600	532,500	208,000	13,075
Somerset town.....	33	4,913	1,531	95	239	1,301	596	657	169	365	1,211,160	426,840	201,700	63,670
White Plains city.....	9	573	107	2	34	200	80	10	5	135	971,000	375,850	126,500	10,418
Yonkers city.....	7	145	123		9	5				8	1,211,900	408,500	154,500	66,000
Yorktown town.....	36	3,560	1,172	40	376	938	165	298	309	262	1,445,400	542,700	267,200	61,534
All other minor civil divisions (4).....	4	83	21			40				2	145,400	37,000	28,500	1,300
<b>Wyoming County.....</b>	<b>2,839</b>	<b>333,115</b>	<b>142,689</b>	<b>3,989</b>	<b>14,464</b>	<b>41,919</b>	<b>42,940</b>	<b>55,671</b>	<b>13,933</b>	<b>18,210</b>	<b>19,106,768</b>	<b>11,330,285</b>	<b>5,195,614</b>	<b>3,237,594</b>
Arcade town.....	194	27,294	10,211	331	942	4,314	4,333	6,210	334	619	1,391,940	829,000	349,750	231,095
Attica town.....	149	18,737	8,287	150	720	1,717	3,277	3,257	408	941	1,433,800	833,600	365,500	216,710
Bennington town.....	276	28,483	12,670	657	1,296	1,577	4,061	6,787	510	955	1,626,995	967,600	440,919	291,258
Castle town.....	190	20,281	10,700	194	719	2,722	1,640	1,249	1,377	1,680	1,099,858	1,012,555	449,080	288,523
Covington town.....	123	15,489	8,571	230	582	2,506	745	1,091	1,007	757	1,000,300	574,835	258,900	160,264
Eagle town.....	151	23,114	8,346	98	1,603	3,147	4,239	4,581	593	507	862,040	517,125	226,150	152,660
Gainesville town.....	171	19,313	8,838	107	1,428	3,092	1,549	1,950	977	1,372	1,007,250	635,550	242,450	181,991
Genesee Falls town.....	63	6,750	2,429	31	363	1,194	433	1,052	914	364	370,195	187,370	99,500	57,546
Java town.....	327	30,584	11,785	327	579	3,565	7,993	923	1,126	1,126	1,667,420	900,340	479,390	332,701
Middlebury town.....	173	21,456	9,553	245	1,318	3,361	1,421	2,610	1,429	1,519	1,303,400	804,400	323,900	162,118
Orangeville town.....	148	17,769	6,370	91	490	1,999	2,987	2,989	658	2,215	786,150	452,750	231,050	163,894
Perry town.....	200	21,419	11,503	778	1,721	2,437	1,344	1,729	1,231	1,225	1,878,540	1,229,460	620,300	299,230
Pike town.....	132	18,722	7,702	80	712	2,193	2,252	3,083	1,399	392	742,160	440,490	212,860	154,703
Sheldon town.....	226	25,651	8,704	257	1,017	4,062	4,462	500	2,255	500	1,248,600	868,940	381,175	203,968
Sarasaw town.....	208	19,882	9,884	333	384	2,247	2,398	2,489	1,029	1,148	1,366,100	845,180	426,830	219,165
Wethersfield town.....	118	18,721	7,136	50	1,160	2,104	3,223	3,239	644	1,135	722,020	411,630	198,300	201,770
<b>Yates County.....</b>	<b>1,739</b>	<b>165,999</b>	<b>93,168</b>	<b>3,923</b>	<b>11,995</b>	<b>24,877</b>	<b>10,383</b>	<b>13,582</b>	<b>17,319</b>	<b>11,102</b>	<b>18,645,930</b>	<b>7,712,905</b>	<b>3,836,425</b>	<b>1,890,495</b>
Barrington town.....	182	20,113	10,106	414	2,384	1,692	770	1,870	1,939	938	1,115,240	630,800	308,500	175,684
Benton town.....	267	23,899	14,084	596	1,183	2,598	1,397	1,531	1,476	1,294	2,271,925	1,340,950	667,900	353,314
Italy town.....	98	19,463	5,352	384	1,651	3,370	1,614	1,557	3,358	1,977	591,150	301,700	126,150	94,693
Jerusalem town.....	357	34,378	16,849	1,057	2,675	4,304	1,488	1,674	4,310	2,021	2,621,110	1,826,680	813,250	296,857
Middlesex town.....	132	15,152	7,249	162	710	2,055	686	2,418	1,157	724	862,050	525,100	253,750	127,290
Milo town.....	244	22,372	12,846	295	1,273	3,021	1,190	1,114	1,927	906	2,351,725	1,197,725	584,300	255,943
Pelton town.....	138	19,199	8,813	411	595	3,649	1,444	1,960	1,327	1,070	1,050,550	597,800	289,125	177,220
Starkey town.....	196	18,691	10,852	205	1,131	1,796	977	860	1,325	1,545	1,729,030	1,015,300	506,800	297,435
Torrey town.....	125	12,532	7,026	229	483	2,122	817	728	500	627	1,052,850	570,850	286,650	172,109

1 Eastchester, Pelham, and Scarsdale towns, and Mount Vernon city.