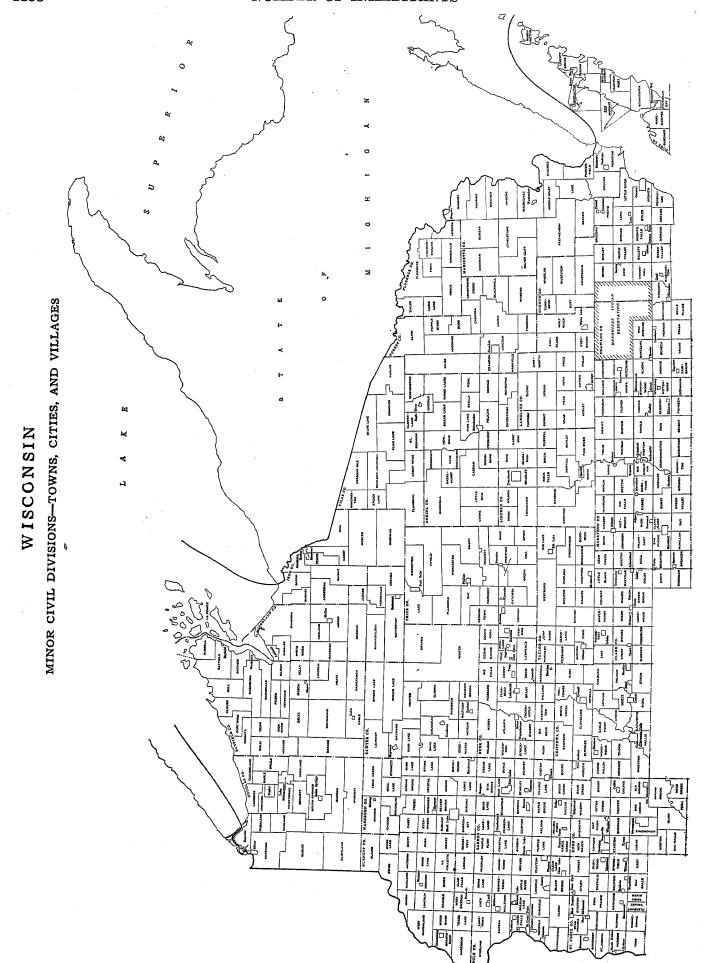
CONTENTS	
M Wissersia by miner sixil districts (0 and in a)	Page
MAP.—Wisconsin by minor civil divisions (2 sections) DIAGRAM.—Urban and rural population of Wisconsin: 1840 to 1940	$\frac{1158}{1162}$
TABLES	
Table 1.—Population of Wisconsin, urban and rural: 1840 to 1940	1161
Table 2.—Population of incorporated places of 10,000 or more from earliest census to 1940	1162
Table 3.—Area and population of counties, urban and rural: 1920 to 1940	1163
Table 4.—Population of counties by minor civil divisions: 1920 to 1940	1165
Table 5.—Population of incorporated places: 1940 and 1930	1172
Table 6.—Population of cities of 5,000 or more by wards: 1940	1174
Table 7.—Population of the Madison metropolitan district: 1940 and 1930	1176
Table 7-A.—Population of the Milwaukee metropolitan district: 1940 and 1930	1176
Table 7-B.—Population of the Racine-Kenosha metropolitan district: 1940 and 1930	1177
Table 8.—Population of Milwaukee by census tracts: 1940	1177
MAPS FOR CENSUS TRACTS AND METORPOLITAN DISTRICTS	
CENSUS TRACTS Page METROPOLITAN DISTRICTS	Page
Milwaukee 1178 Madison	1179
Milwaukee	1179
Racine-Kenosha	1180
1157	



į PAULE NO. 1400 HENNI-HENNI-HENNI-HOGH-1 GRANT GRANT WARH: BURN ğ PI S PAME PAME PAMEN

ONERS MANSON

TILLE MOTON

N. CO. D.Com Val.

HAMBURE COOM 1

NUMBER OF INHABITANTS

Population of the State.—The Territory of Wisconsin, including the area now constituting the States of Wisconsin, Iowa, Minnesota, and parts of North and South Dakota, was organized in 1836 from part of Michigan Territory. In 1838 that part of Wisconsin Territory situated west of the Mississippi River and a line drawn from its source to the Canadian boundary was organized as the Territory of Iowa. In 1848, Wisconsin, with boundaries as at present, was admitted to the Union as the thirtieth State.

The population of Wisconsin on April 1, 1940, according to the Sixteenth Census, was 3,137,587, which represents an increase of 198,581, or 6.8 percent, as compared with the population on April 1, 1930. The total land area of the State, as shown in table 3, is 54,715 square miles. The average number of inhabitants per square mile in 1940 was 57.3, as compared with 53.7 in 1930.

Table 1 shows the population of Wisconsin from 1840, the year in which the Territory of Wisconsin was first separately enumerated, to 1940, together with the increase during each decade. The urban and rural population of the State at each census is presented in this table and is also shown graphically in the accompanying chart. The urban population of Wisconsin consists of those persons living in incorporated places of 2,500 or more, the remainder of the population being classified as rural. The urban and rural areas are not necessarily constant from one census to the next, since new places are added to the urban list from time to time as they attain a population of 2,500 or more. Places are likewise taken off the urban list when, through decline in population, they fall below this limit. For example, Columbus qualified as urban in 1910 and 1930 but not in 1920.

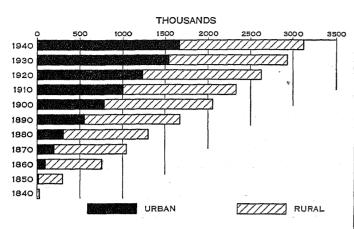
TABLE 1 .- POPULATION OF WISCONSIN, URBAN AND RURAL: 1840 TO 1940

[Urban-rural classification in accordance with 1940 definitions. A minus sign (-) denotes decrease. Percent not shown where base is less than 100]

-												
*		THE STATE			URBAN	PLACES		R	URAL TERR	ITORY	PERCENT	OF TOTAL
CENSUS YEAR	Popula-		over pre- census	Number	ropuia-	Increase ceding	over pre- census	Popula-		over pre- census	Urban	Rural
	tion	Number	Percent	places	tion	Number	Percent	tion	Number	Percent		
1940. 1930. 1920. 1910. 1900.	3, 137, 587 2, 939, 006 2, 632, 067 2, 333, 860 2, 069, 042 1, 693, 330	198, 581 306, 939 298, 207 264, 818 375, 712 377, 833	6. 8 11. 7 12. 8 12. 8 22. 2 28. 7	93 83 82 73 61 48	1, 679, 144 1, 553, 843 1, 244, 858 1, 004, 320 790, 213 562, 286	125, 301 308, 985 240, 538 214, 107 227, 927 245, 082	8. 1 24. 8 24. 0 27. 1 40. 5 77. 3	1,458,443 1,385,163 1,387,209 1,329,540 1,278,829 1,131,044	73, 280 -2, 046 57, 669 50, 711 147, 785 132, 751	5. 3 -0. 1 4. 3 4. 0 13. 1 13. 3	53. 5 52. 9 47. 3 43. 0 38. 2 33. 2	46. 5 47. 1 52. 7 57. 0 61. 8 66. 8
1880 1870 1860 1860 1860	1, 315, 497 1, 054, 670 775, 881 305, 391 1 30, 945	260, 827 278, 789 470, 490 274, 446	24. 7 35. 9 154. 1 886. 9	34 27 15 3	317, 204 207, 099 111, 874 28, 623	110, 105 95, 225 83, 251 28, 623	53. 2 85. 1 290. 9	998, 293 847, 571 664, 007 276, 768 30, 945	150, 722 183, 564 387, 239 245, 823	17. 8 27. 6 139. 9 794. 4	24. 1 19. 6 14. 4 9. 4	75. 9 80. 4 85. 6 90. 6 100. 0

¹ Includes population of area now constituting that part of Minnesota northeast of the Mississippi River.

URBAN AND RURAL POPULATION OF WISCONSIN: 1840 to 1940



Geographic subdivisions.—In tables 2 to 5 the population of Wisconsin is shown by counties, cities, towns, and villages, with some comparative figures from previous censuses. Table 6 gives the population of cities by wards. Data for the metropolitan districts are presented in tables 7, 7-A, and 7-B, and for the census tracts of Milwaukee in table 8.

Incorporated places of 10,000 or more.—There are 33 incorporated places in the State that had a population of 10,000 or more in 1940. Table 2 shows the population of these incorporated places at each census for which figures are available, together with the increase or decrease during each decade. Milwaukee, the largest city, had a population in 1940 of 587,472; and Madison, the capital of the State, had a population of 67,447.

TABLE 2.—POPULATION OF INCORPORATED PLACES OF 10,000 OR MORE FROM EARLIEST CENSUS TO 1940

			[A m	inus sign (—) denotes dec	rease. Pe	rcent not sl	hown where	less than 0.1]			
CITY OR VILLAGE AND	Popula-		SE OVER NG CENSUS	CITY OR VILLAGE AND	Popula-	INCREA PRECEDIN	SE OVER NG CENSUS	CITY OR VILLAGE AND	Popula-		SE OVER IG CENSUS
CENSUS YEAR	tion	Number	Percent	CENSUS YEAR	tion	Number	Percent	CENSUS YEAR	tion	Number	Percent
Appleton city: 1940 1930 1920 1910 1900 1890 1880 1870 1860	28, 436 25, 267 19, 561 16, 773 15, 085 11, 869 8, 005 4, 518 2, 345	3, 169 5, 706 2, 788 1, 688 3, 216 3, 864 3, 487 2, 173	12. 5 29. 2 16. 6 11. 2 27. 1 48. 3 77. 2 92. 7	Fond du Lac city: 1940	27, 209 26, 449 23, 427 18, 797 15, 110 12, 024 13, 094 12, 764 5, 460	760 3,022 4,630 3,687 3,086 —1,070 330 7,304	2. 9 12. 9 24. 6 24. 4 25. 7 -8. 2 2. 6 133. 8	Manitowoc city: 1940. 1930. 1920. 1910. 1900. 1890. 1880. 1870.	24, 404 22, 963 17, 563 13, 027 11, 786 7, 710 6, 867 5, 168 3, 059	1, 441 5, 400 4, 536 1, 241 4, 076 1, 343 1, 199 2, 109	6, 3 30, 7 34, 8 10, 5 52, 9 21, 1 23, 2 68, 9
Ashland city: 1940	11, 101 10, 622 11, 334 11, 594 13, 074 9, 956	479 -712 -260 -1,480 3,118	4. 5 -6. 3 -2. 2 -11. 3 31. 3	Green Bay city: 1940 1930 1920 1910 1900 1890 1880	46, 235 37, 415 31, 017 25, 236 18, 684 9, 069 7, 464	8, 820 6, 398 5, 781 6, 552 9, 615 1, 605 2, 798	23. 6 20. 6 22. 9 35. 1 106. 0 21. 5 60. 0	Marinette city: 1940. 1930. 1920. 1910. 1900. 1890.	14, 183 13, 734 13, 610 14, 610 16, 195 11, 523	449 124 -1,000 -1,585 4,672	3.3 0.9 -6.8 -9.8 40.5
Beaver Dam city: 1940 1930 1920 1910 1900 1880 1880 1870	10,356 9,867 7,992 6,758 5,128 4,222 3,416 3,265	489 1,875 1,234 1,630 906 806 151 500	5. 0 23. 5 18. 3 31. 8 21. 5 23. 6 4. 6 18. 1	1880 1870 1860 Janesville city: 1940 1930 1920 1910 1900	4, 666 2, 275 22, 992 21, 628 18, 293 13, 894 13, 185	2, 391 1, 364 3, 335 4, 399 709 2, 349	105. 1 6. 3 18. 2 31. 7 5. 4 21. 7	Marshfield city: 1940	10; 359 8, 778 7, 394 5, 783 5, 240 3, 450	1,581 1,384 1,611 543 1,790	18. 0 18. 7 27. 9 10. 4 51. 9
1860	25, 765 25, 365 23, 611 21, 284 15, 125 10, 436 6, 315 4, 790	1, 754 2, 327 6, 159 4, 689 4, 121 1, 525 394	7. 4 10. 9 40. 7 44. 9 65. 3 31. 8 9. 0	1890 1880 1870 1800 Kenosha city: 1940 1930 1920	10, 836 9, 018 8, 789 7, 703 48, 765 50, 262 40, 472 21, 371	1, 818 229 1, 086 	20. 2 2. 6 14. 1 -3. 0 24. 2 89. 4	1940 1930 1920 1910 1900 1890 1880 1870 1860	10, 481 9, 062 7, 214 6, 081 5, 589 4, 581 3, 144 2, 484 1, 436	1, 419 1, 848 1, 133 492 1, 008 1, 437 660 1, 048	15. 7 25. 6 18. 6 8. 8 22. 0 45. 7 26. 6 73. 0
1880	10, 368 9, 539 9, 130 8, 893 8, 094	298 829 409 237 799 —576	8. 7 4. 5 2. 7 9. 9 6. 6	1900 1890 1880 1870 1860 1860 La Crosse city:	21, 571 11, 606 6, 532 5, 039 4, 309 3, 990 3, 455	5, 765 5, 074 1, 493 730 319 535	84.1 77.7 29.6 16.9 8.0 15.5	Milwaukee city: 1940. 1930. 1920. 1910. 1900. 1880. 1880. 1870.	587, 472 578, 249 457, 147 373, 857 285, 315 204, 468 115, 587	9, 223 121, 102 83, 290 88, 542 80, 847 88, 881 44, 147 26, 194	1. 6 26. 5 22. 3 31. 0 39. 5 76. 9 61. 8 57. 9
1910	8, 670 3, 982 2, 507 10, 561 10, 631	4, 688 1, 475 70 3, 906	117, 7 58. 8 	1930 1920 1910 1910 1900 1890 1880 1870 1860	39, 614 30, 421 30, 421 28, 895 25, 090 14, 505 7, 785 3, 860	9, 193 4 1, 522 3, 805 10, 585 6, 720 3, 925	7.8 30.2 5.3 15.2 73.0 86.3 101.7	1850 1840	71, 440 45, 246 20, 061 1, 712 10, 645 9, 151 7, 171	25, 185 18, 349 1, 494 1, 980	125. 5 1, 071. 8 16. 3 27. 6
1920 1910 1900 Eau Claire city: 1940 1980 1980	6, 725 3, 691 1, 366 30, 745 26, 287 20, 906	3, 034 2, 325 4, 458 5, 381 2, 596	170. 2 170. 2 17. 0 25. 7 14. 2	Madison city: 1940	3, 860 67, 447 57, 899 38, 378 25, 531 19, 164	9, 548 19, 521 12, 847 6, 367 5, 738	16. 5 50. 9 50. 3 33. 2 42. 7	Neenah city: 1940 1930 1920 1910 1910 1900 1880 1870 1860	7, 171 5, 734 5, 954 5, 083 4, 202 2, 655 1, 296	1,437 -220 871 881 1,547 1,359	25. 1 -3. 7 17. 1 21. 0 58. 3 104. 9
1910 1900 1890 1880 1870	18, 310 17, 517 17, 415 10, 119 2, 293	793 102 7, 296 7, 826	4. 5 0. 6 72. 1 341. 3	1890	13, 426 10, 324 9, 176 6, 611 1, 525	3, 102 1, 148 2, 565 5, 086	30. 0 12. 5 38. 8 333. 5	Oshkosh city: 1940 1930 1920 1910	39, 089 40, 108 33, 162 33, 062	-1, 019 6, 946 100 4, 778	-2.5 20.9 0.3 16.9

TABLE 2.—POPULATION OF INCORPORATED PLACES OF 10,000 OR MORE FROM EARLIEST CENSUS TO 1940—Con.

[A minus sign (-) denotes decrease. Percent not shown where less than 0.1]

CITY OR VILLAGE AND	Popula- tion		SE OVER NG CENSUS	CITY OR VILLAGE AND	Popula- tion		SE OVER NG CENSUS	CITY OR VILLAGE AND	Popula-	INCREAS PRECEDIN	
CENSUS YEAR	tion	Number	Percent	CENSUS YEAR	HOH	Number	Percent	CENSUS YEAR		Number	Percent
Oshkosh city—Con. 1900	28, 284 22, 836 15, 748 12, 663 6, 086	5,448 7,088 3,085 6,577	23. 9 45. 0 24. 4 108. 1	Stevens Point city: 1940 1930 1920 1910 1900 1890 1880 1870	15, 777 13, 623 11, 371 8, 692 9, 524 7, 896 4, 449 1, 810	2, 154 2, 252 2, 679 832 1, 628 3, 447 2, 639 1, 662	15. 8 19. 8 30. 8 -8. 7 20. 6 77. 5 145. 8 1, 123. 0	Waukesha city: 1940	19, 242 17, 176 12, 558 8, 740 7, 419 6, 321 2, 969 2, 633	2, 066 4, 618 3, 818 1, 321 1, 098 3, 352 336 1, 177	12. 0 36. 8 43. 7 17. 8 17. 4 112. 9 12. 8 80. 8
1930 1920 1910 1900 1890 1880 1870 1860 1850 Sheboygan city:	58, 593 38, 002 29, 102 21, 014 16, 031 9, 880 7, 822 5, 107	8, 949 20, 591 8, 900 8, 088 4, 983 6, 151 2, 058 2, 715	15. 3 54. 2 30. 6 38. 5 31. 1 62. 3 26. 3 53. 2	1860	35, 136 36, 113 39, 671 40, 384 31, 091 11, 983	-977 -3, 558 -713 9, 293 19, 108	-2.7 -9.0 -1.8 29.9 159.5	1860 Wausau city: 1940: 1930: 1920: 1910: 1900: 1890: 1880: 1870: 1860:	1, 456 27, 268 23, 758 1 18, 951 16, 560 12, 354 9, 253 4, 277 1, 349	3, 510 4, 807 2, 391 4, 206 3, 101 4, 976 2, 928 806	14. 8 25. 4 14. 4 34. 0 33. 5 116. 3 217. 0 148. 4
1940 1930 1920 1910 1900 1890 1880 1870 1860	40, 638 39, 251 30, 955 26, 398 22, 962 16, 359 7, 314 5, 310 4, 262	1, 387 8, 296 4, 557 3, 436 6, 603 9, 045 2, 004 1, 048	3. 5 26. 8 17. 3 15. 0 40. 4 123. 7 37. 7 24. 6	Two Rivers city: 1940	10, 302 10, 083 7, 305 4, 850 3, 784 2, 870 2, 052 1, 365	219 2,778 2,455 1,066 914 818 687 28	2. 2 38. 0 50. 6 28. 2 31. 8 39. 9 50. 3 2. 1	Wauwatosa city: 1940	27, 769 21, 194 5, 818 3, 346 2, 842	6, 575 15, 376 2, 472 504	31. 0 264. 3 73. 9 17. 7
Shorewood village: 1940	15, 184 13, 479 2, 650	1, 705 10, 829 1, 943	12. 6 408. 6 274. 8	1860 Watertown city: 1940	1, 337 11, 301 10, 613	688 1, 314	6. 5 14. 1	1940 1930 1920 1910 Wisconsin Rapids city:	36, 364 34, 671 13, 745 6, 645	1, 693 20, 926 7, 100	4. 9 152. 2 106. 8
1910	707 11, 134 10, 706 7, 598 6, 092 3, 392	428 3, 108 1, 506 2, 700	4. 0 40. 9 24. 7 79. 6	1920 1910 1900 1890 1880 1870 1860 1850	9, 299 8, 829 8, 437 8, 755 7, 883 7, 550	392 -318 872 333 2, 248 3, 851	5. 3 4. 6 -3. 6 11. 1 4. 4 42. 4 265. 4	1940 1930 1920 1910 1900 1880 1880	11, 416 8, 726 7, 243 6, 521 4, 498 1, 702 1, 350 1, 115	2, 690 1, 483 722 2, 028 2, 791 352 235	30. 8 20. 5 11. 1 45. 1 164. 0 26. 1 21. 1

¹ Corrected since publication of vol. I, 1930.

Counties.—Table 3 shows the population of the 71 counties of Wisconsin from 1920 to 1940, together with the land area of each county and its population per square mile in 1940. The land areas given here are the result of new measurements recently compiled and differ somewhat from those published in earlier census reports.

Of the 69 counties whose boundaries remained unchanged since 1930, 63 increased in population between 1930 and 1940, and 6 decreased. Part of Monroe County was annexed to Vernon County in 1939. This table also presents the urban and rural population of each county for 1940 and 1930.

Table 3.—AREA AND POPULATION OF COUNTIES, URBAN AND RURAL: 1920 TO 1940

[A minus sign (-) denotes decrease. Percent not shown where less than 0.1 or where base is less than 100]

				TOTAL POP	ULATION			URBA	N POPULA	ION	RURA	L POPULAT	HON	PERC URB	
COUNTY	Land area in square miles,	194	Ł0			Perce incr	ent of ease			Percent			Percent		1, W. T.
	1940	Total	Per square mile	1930	1920	1930 to 1940	1920 to 1930	1940	1930	of increase	1940	1930	of increase	1940	1930
Wisconsin	54, 715	3, 137, 587	57. 8	2, 939, 006	2, 632, 067	6, 8	11.7	1, 679, 144	1, 553, 843	8. 1	1, 458, 443	1, 385, 163	5. 8	58. 5	52. 9
AdamsAshland	677 1,037 866 1,474 525	8, 449 21, 801 34, 289 15, 827 83, 109	12. 5 21. 0 39. 6 10. 7 158. 3	8, 003 21, 054 34, 301 15, 006 70, 249	9, 287 24, 538 34, 281 17, 201 61, 889	5. 6 3. 5 5. 5 18. 3	-13.8 -14.2 0.1 -12.8 13.5	11, 101 5, 719 52, 608	10, 622 5, 177 42, 936	4. 5 10. 5 22, 5	8, 449 10, 700 28, 570 15, 827 30, 501	8, 003 10, 432 29, 124 15, 006 27, 313	5.6 2.6 -1.9 5.5 11.7	50. 9 16. 7 63. 3	50. 5 15. 1 61. 1
Buffalo	712 840 315 1, 025 1, 222	16,090 11,382 17,618 40,703 83,972	22. 6 13. 6 55. 9 39. 7 27. 8	15, 330 10, 233 16, 848 37, 342 34, 165	15, 615 10, 735 17, 228 36, 482 35, 120	5.0 11.2 4.6 9.0 —0.6	-1.8 -4.7 -2.2 2.4 -2.7	10, 368 2, 562	9, 539	8.7	16, 090 11, 382 17, 618 80, 335 31, 410	15, 330 10, 233 16, 848 27, 803 34, 165	5.0 11.2 4.6 9.1 -8.1	25. 5 7. 5	25. 5
Columbia Crawford Dane Dodge Door	778 586 1, 197 892 491	32, 517 18, 328 130, 660 54, 280 19, 095	41.8 31.3 109.2 60.9 38.9	30, 503 16, 781 112, 737 52, 092 18, 182	30, 468 16, 772 89, 432 49, 742 19, 073	6. 6 9. 2 15. 9 4. 2 5. 0	0.1 0.1 26.1 4.7 -4.7	9, 776 4, 622 72, 190 20, 752 5, 439	8, 822 3, 943 62, 396 19, 146 4, 983	10.8 17.2 15.7 8.4 9.2	22, 741 13, 706 58, 470 33, 528 13, 656	21, 681 12, 838 50, 341 32, 946 13, 199	4.9 6.8 16.1 1.8 3.5	30. 1 25. 2 55. 3 38. 2 28. 5	28.9 23.5 55.3 36.8 27.4

² Name changed from Grand Rapids between 1910 and 1920.

Table 3.—AREA AND POPULATION OF COUNTIES, URBAN AND RURAL: 1920 TO 1940—Continued

[A minus sign (-) denotes decrease. Percent not shown where less than 0.1 or where base is less than 100]

	T 3			TOTAL POP	ULATION	•		URBA	N POPULA	LION	RURA	L POPULA	non	PERC URB	
COUNTY	Land area in square miles, 1940	19	£0		. ,		ent of ease			Percent		ı	Percent		
	1340	Total	Per square mile	1930	1920	1930 to 1940	1920 to 1930	1940	1930	of increase	1940	1930	of increase	1940	1930
Douglas Dunn Eau Claire Florence Fond du Lac	1, 310 858 649 489 724	47, 119 27, 375 46, 999 4, 177 62, 353	36.0 31.9 72.4 8.5 86.1	46, 583 27, 037 41, 087 3, 768 59, 883	49, 771 26, 970 35, 771 3, 602 56, 119	1.2 1.3 14.4 10.9 4.1	-6.4 0.2 14.9 4.6 6.7	35, 136 6, 582 30, 745 33, 685	36, 113 5, 595 26, 287 32, 083	-2.7 17.6 17.0	11, 983 20, 793 16, 254 4, 177 28, 668	10, 470 21, 442 14, 800 3, 768 27, 800	14.5 -3.0 9.8 10.9 3.1	74.6 24.0 65.4 54.0	77. 5 20. 7 64. 0
Forest	1,010 1,168 586 355 761	11, 805 40, 639 23, 146 14, 092 20, 595	11.7 34.8 39.5 39.7 27.1	11, 118 38, 469 21, 870 13, 913 20, 039	9, 850 39, 044 21, 568 14, 875 21, 504	6. 2 5. 6 5. 8 1. 3 2. 8	12.9 -1.5 1.4 -6.5 -6.8	7, 725 6, 182 4, 215	4,047 5,015 4,082	90. 9 23. 3 3. 3	11, 805 32, 914 16, 964 9, 877 20, 595	11, 118 34, 422 16, 855 9, 831 20, 039	6.2 -4.4 0.6 0.5 2.8	19.0 26.7 29.9	10.5 22.9 29.3
Iron Jaekson Jefferson Juneau Kenosha	748 1,000 564 795 273	10, 049 16, 599 38, 868 18, 708 63, 505	13.4 16.6 68.9 23.5 232.6	9, 933 16, 468 36, 785 17, 264 63, 277	10, 261 17, 746 35, 022 19, 209 51, 284	1.2 0.8 5.7 8.4 0.4	-3.2 -7.2 5.0 -10.1 23.4	3, 375 2, 539 17, 759 2, 621 48, 765	3, 264 16, 405 50, 262	3. 4 	6, 674 14, 060 21, 109 16, 087 14, 740	6, 669 16, 468 20, 380 17, 264 13, 015	0.1 -14.6 3.6 -6.8 13.3	33.6 15.3 45.7 14.0 76.8	32, 9 44. 6 79. 4
Kewaunee La Crosse Lafayette Langlade Lincoln	331 469 643 858 900	16, 680 59, 653 18, 695 23, 227 22, 536	50.4 127.2 29.1 27.1 25.0	16, 037 54, 455 18, 649 21, 544 21, 072	16, 091 44, 355 20, 002 21, 471 21, 084	4.0 9.5 0.2 7.8 6.9	-0.3 22.8 -6.8 0.3 -0.1	5, 185 42, 707 9, 495 12, 076	39, 614 8, 610 11, 377	7.8 10.3 6.1	11, 495 16, 946 18, 695 13, 732 10, 460	16, 037 14, 841 18, 649 12, 934 9, 695	-28.3 14.2 0.2 6.2 7.9	31.1 71.6 40.9 53.6	72.7 40.0 54.0
Manitowoc	589 1, 592 1, 388 457 239	61, 617 75, 915 36, 225 9, 097 766, 885	104.6 47.7 26.1 19.9 3,208.7	58, 674 70, 629 33, 530 9, 388 725, 263	51, 644 65, 259 34, 361 10, 443 539, 449	5.0 7.5 8.0 -3.1 5.7	13.6 8.2 -2.4 -10.1 34.4	34, 706 27, 268 14, 183 705, 672	33, 046 23, 758 13, 734 678, 460	5.0 14.8 3.3 4.0	26, 911 48, 647 22, 042 9, 097 61, 213	25, 628 46, 871 19, 796 9, 388 46, 803	5.0 3.8 11.3 -3.1 30.8	56. 3 35. 9 39. 2 92. 0	56. 3 33. 6 41. 0 93. 5
Monroe 1	915 1, 106 1, 114 634 235	30, 080 27, 075 18, 938 70, 032 18, 985	32.9 24.5 17.0 110.5 80.8	28, 739 26, 386 15, 899 62, 790 17, 394	28, 666 27, 104 13, 996 55, 113 16, 335	4.7 2.6 19.1 11.5 9.1	0.3 -2.6 13.6 13.9 6.5	9, 637 5, 362 8, 501 42, 950 4, 046	8, 303 5, 030 8, 019 35, 815 3, 693	16. 1 6. 6 6. 0 19. 9 9. 6	20, 443 21, 713 10, 437 27, 082 14, 939	20, 436 21, 356 7, 880 26, 975 13, 701	1.7 32.4 0.4 9.0	32.0 19.8 44.9 61.3 21.3	28.9 19.1 50.4 57.0 21.2
Pepin Pierce Polk Portage Price	237 591 934 810 1, 268	7, 897 21, 471 26, 197 35, 800 18, 467	33.3 36.3 28.0 44.2 14.6	7, 450 21, 043 26, 567 33, 827 17, 284	7, 481 21, 663 26, 870 33, 649 18, 517	6.0 2.0 -1.4 5.8 6.8	-0.4 -2.9 -1.1 0.5 -6.7	2, 516 15, 777 3, 252	13, 623 3, 036	15.8	7, 897 18, 955 26, 197 20, 023 15, 215	7, 450 21, 043 26, 567 20, 204 14, 248	6.0 -9.9 -1.4 -0.9 6.8	11.7 44.1 17.6	40.3 17.6
Racine	337 584 721 910 736	94, 047 20, 381 80, 173 17, 737 24, 842	279.1 34.9 111.2 19.5 33.8	90, 217 19, 525 74, 206 16, 081 25, 455	78, 961 19, 823 66, 150 16, 403 26, 106	4. 2 4. 4 8. 0 10. 3 -2. 4	14.3 -1.5 12.2 -2.0 -2.5	71, 609 4, 364 51, 623 3, 671 3, 277	71, 656 3, 632 48, 145 3, 493 2, 725	-0.1 20.2 7.2 5.1 20.3	22, 438 16, 017 28, 550 14, 066 21, 565	18, 561 15, 893 26, 061 12, 588 22, 730	20.9 0.8 10.0 11.7 -5.1	76. 1 21. 4 64. 4 20. 7 13. 2	79. 4 18. 6 64. 9 21. 7 10. 7
Sauk Sawyer Shawano Sheboygan Taylor	1, 273 1, 176 506 979	33, 700 11, 540 35, 378 76, 221 20, 105	40. 1 9. 1 30. 1 150. 6 20. 5	32, 030 8, 878 33, 516 71, 235 17, 685	32, 548 8, 243 33, 975 59, 913 18, 045	5. 2 30. 0 5. 6 7. 0 13. 7	-1.6 7.7 -1.4 18.9 -2.0	10, 023 5, 565 48, 203	8, 512 4, 188 46, 067	17. 8 32. 9 4. 6	23, 677 11, 540 29, 813 28, 018 20, 105	23, 518 8, 878 29, 328 25, 168 17, 685	0.7 30.0 1.7 11.3 13.7	29. 7 15. 7 63. 2	26. 6 12. 5 64. 7
Trempealeau Vernon ¹ . Vilas Walworth Washburn	739 805 867 560 816	24, 381 29, 940 8, 894 33, 103 12, 496	33.0 37.2 10.3 59.1 15.3	23, 910 28, 537 7, 294 31, 058 11, 103	24, 506 29, 252 5, 649 29, 327 11, 377	2. 0 4. 9 21. 9 6. 6 12. 5	$ \begin{array}{r} -2.4 \\ -2.4 \\ 29.1 \\ 5.9 \\ -2.4 \end{array} $	3, 549 10, 371 2, 639	2, 792 9, 839	27. 1 5. 4	24, 381 26, 391 8, 894 22, 732 9, 857	23, 910 25, 745 7, 294 21, 219 11, 103	$\begin{bmatrix} 2.0 \\ 2.5 \\ 21.9 \\ 7.1 \\ -11.2 \end{bmatrix}$	31.3 21.1	9.8
Washington Waukesha. Waupaca. Waushara. Winnebago. Wood.	428 556 751 628 454 812	28, 430 62, 744 34, 614 14, 268 80, 507 44, 465	66.4 112.8 46.1 22.7 177.3 54.8	26, 551 52, 358 33, 513 14, 427 76, 622 37, 865	25, 713 42, 612 34, 200 16, 712 63, 897 34, 643	7.1 19.8 3.3 -1.1 5.1 17.4	3.3 22.9 -2.0 -13.7 19.9 9.3	9, 362 23, 804 11, 263 32 60, 215 21, 775	8, 514 21, 366 10, 230 24 58, 321 17, 504	10. 0 11. 4 10. 1 3. 2 24. 4	19, 068 38, 940 23, 351 14, 236 20, 292 22, 690	18, 037 30, 992 23, 283 14, 403 18, 301 20, 361	5.7 25.6 0.3 -1.2 10.9 11.4	32. 9 37. 9 32. 5 0. 2 74. 8 49. 0	32. 1 40. 8 30. 5 0. 2 76. 1 46. 2

¹ Part of Monroe annexed to Vernon in 1939.

Minor civil divisions.—To the primary political divisions into which the counties are subdivided the Census Bureau applies the general term "minor civil divisions." The primary divisions of the counties in Wisconsin are the towns, cities, and villages. (The Menomonee Indian Reservation, in Oconto and Shawano Counties, is also classified as a primary division.) There are 150 cities and 363 villages. There are no secondary divisions.

Table 4 shows the population of each county by cities, towns, and villages (and the one reservation) for the last three censuses. Where a city or village is located partly in one county and partly in another, the part in a given county is presented in the regular way as a primary division of that county, but, to make the presentation complete, the population is also shown, in *italics*, for the part outside that county and for the city or village as a whole.

Table 4.—POPULATION OF COUNTIES BY MINOR CIVIL DIVISIONS: 1920 TO 1940

[For changes in boundaries, etc., between 1930 and 1940, see footnotes; for those between 1920 and 1930, see Reports of the Fifteenth Census (1930), vol. I, pp. 1184-1199]

MINOR CIVIL DIVISION	1940	1930	1920	MINOR CIVIL DIVISION	1940	1930	1920	MINOR CIVIL DIVISION	1940	1930	1920
Adams County	8, 449	8,003	9, 287	Bayfield County—Con.	010	998	1, 077	Calumet County—Con. New Holstein city	1, 502	1, 274	1, 37
lams city	1,310	1, 231	1, 119	Oulu town Pilsen town	910 320	407	445	New Holstein town	1, 156	1,113	1,18
iams town	447	418	442	Port Wing town	584	541	687	Rantoul town	1, 140	1,065	1, 18 1, 32
g Flats town	328	255	290	Pratt town	579 575	469 409	462 175	Stockbridge townStockbridge village	1, 242	1, 287 377	38
olhurn town	254 410	213 381	328 396	Russell town	226	205	272	Woodville town	1, 137	1, 174	1, 14
aston town	459	411	449	Washburn city	2, 363	2, 238	3, 707		40 800		00.40
iendship village	453	438	442	Washburn town	459	454	454	Chippewa County	40, 703	37, 342	36, 48
ckson town	505 244	491 255	584 315	Brown County	83, 109	70, 249	61, 889	Anson town	1,038	1,017	91
ola town	381	329	419	Blown County				Arthur town	915	875	83
onroe town	279	308	419	Allouez town	3, 561	2, 621	1, 535	Auburn town	546 462	588 357	1,30 29
ew Chester town	523	494	625	Ashwaubenon town Bellevue town	900 842	685 686	534 734	Birch Creek town Bloomer city 4 Bloomer town	2, 204	1, 865	1, 64
ew Haven town	585 279	$\frac{549}{244}$	580 356	Denmark village	864	779	735	Bloomer town	894	980	97
liney town	312	320	404	De Pere city De Pere town	6,373	5, 521	5, 165	Bova village	618	540	47
chfield town	261	240	395	De Pere town	780	736	825	Cadott village Chippewa Falls city	676 10, 368	631 9, 539	72 9, 13
ome town	279	288 367	371 466	Clarmore town	1,040 953	1,040 1,082	1,165 1,190	Cleveland town	735	610	50
ringville townrongs Prairie town	385 755	771	887	Green Bay city 3	46, 235	37, 415	31,017	Colhurn town	1, 137	1,090	1,03
longs I taitle town	100		00.	Eaton town Glenmore town Green Bay city ³ Green Bay town	816	734	880	Cooks Valley town	675	627	
Ashland County	21, 801	21,054	124, 538	Hopart town	1,083	1, 119	1,052	Cornell village	1,759 1,272	1,510 1,351	1, 33 1, 29
=				Holland town	1,068	1,041	1,049 1,387	Delmar town Eagle Point town	1, 762	1, 474	1, 40
genda town	743	844	740	Howard townHumboldt town	1,803 876	1,410 890	908	Edson town	1, 330	1, 379	1, 3
	11, 101	10,622	11, 334	Lawrence town	1, 138	1,062	1, 111	Estella town	600	472	
hland town	995 522	970 517	1,128	Morrison town	1, 264	1, 314	1,397	Goetz town	671	663	6'
itternut village	669	604	618	New Denmark town	1, 254	1, 293	1,312	Hallie townHolcombe town	1,020 659	792 528	7 9
ngles town	442	424		Pittsfield town Preble town 3	1, 181 4, 116	1, 147 4, 074	1, 324 2, 864	Howard town	779	528 728 2, 368	7
rdon town	592	632	528 1,338	Pulaski village	979	839	718	Lafayette town New Auburn village	2,851	2, 368	1,9
obs town	1, 246 236	1, 195 235	1,338	Rockland town	641	639	701	New Auburn village	398	376	3 4
Pointe town	548	514	786	Scott town	1,402	1,005	1, 126	Ruby town	755 865	459 767	7
ellen city	1, 598	1,629	1,981	Suamico town	1,318 1,304	1, 214 1, 291	1, 233 1, 356	Sigel town	750	678	7
orse town	585	557	639	Wrightstown town Wrightstown village	718	612	571	Stanley city	2,021	1,988	2, 5
eksville town	292 1, 310	276 1,061	360 396					Tilden town	855	953	9
nborn town	246	245	168	Buffalo County	16, 090	15, 330	15, 615	Wheaton town	1, 193 895	1, 219 918	1, 2
hite River town	676	729	690	Alma city	1 120	1,009	970	Woodmohr town 4	000	910	ı
			ļ	Alma town	1, 139 533	531	591	Clark County	33, 972	34, 165	35, 1
Barron County	34, 289	34, 301	34, 281	Belvidere town	532	519	505	1			
	1 040	1 000	1 000	Buffalo city Buffalo town	293	261	286	Abbotsford village, in Clark	778	648	6
nena town	1, 243 913	1, 283 960	1, 289 1, 028	Buffalo town	613 608	575 606	675 654	In Marathon Co		133	
and town	2, 059	1,863	1, 623	Canton town Cochrane village	458	418	305	Total	142 920	781	7
rron town	943	967	917	Cross town	486	503	559	Beaver town	905	952	9
ar Lake town	511	551	581	Cross town Dover town Fountain City	739	772	779	Butler town Colby city, in Clark Co In Marathon Co	190 686	198 650	1 5
meron village	807 554	760 478	572 412	Fountain City	985 816	880 749	880 786	In Marathon Co	217	199	1 2
dar Lake townetek city	1, 227	1,076	1, 154	Glencoe town	694	677	702	Total	903	849 906	2
etek town	775	686	1, 278	Lincoln town	503	481	516	Curtiss village	842		9
inton town	1, 104	1, 200	1, 252 1, 163	Maxville town	567	548	517	Curtiss village	171 159	164 100	1
ystal Lake town	956 1, 539	1,070 1,532	1, 528	Milton town Modena town	264 729	275 784	301 888	Dewhurst town Dorchester village	456	400	5
imberland town	1, 121	1, 259	1,342	Mondovi city	2,077	1, 623	1, 554	Eaton town	697	752	7
llas town	807	865	1,356	Mondovi town	588	674	693	Foster town	100	87	1.0
llas village	436	428 716	425 1, 256	Montana town	617	641	663	Fremont town	1,059 1,006	1,079 1,023	1,0
vre townyle town	$\frac{712}{619}$	601	625	Naples town	730 1, 337	724 1, 314	773 1, 325	Grant town	300	310	1,3
ugen village	268	249	426	Nelson town Waumandee town	782	766	693	Green Grove town	804	817	1 7
keland town	702	706	862					Greenwood city	776	651]
aple Grove town	1, 176	1, 313	1,821	Burnett County	11, 382	10, 233	10, 735	Hendren town	701 226	789 181	8
aple Plain town	520 1, 088	527 1, 133	555 993	Anderson town	449	414	512	Hewett town Hixon town	1,075	1, 166	1.5
Grove townirie Farm town	860	932	951	Blaine town	155	169	249	Hoard town	1, 122	1, 119	1 '
irie Farm village	335	301	299	Daniels town	727	753	721.	Levis town	481	520	1 :
irie Lake town	869	928	4, 457	Dewey town	536	526	522	Longwood town	941 957	976 1,029	1
e Lake citye Lake town	5, 719 924	5, 177 816	830	Grantsburg townGrantsburg village	594 874	503 777	509 781	Loyal town Loyal village	921	862	1,
ux Creek town	720	844		Jackson town	197	164	184	Lynn town	679	770	'
nfold town	883	995	982	La Follette town	387	362	407	Mayville town	1,037	1,114	1,
nley town	826	839	832	Lincoln town	345	317	393	Mead town	416 749	334 758	1,
nner town	760 825	643	771 1,077	Meenon town	608	500 345	483 314	Mentor townNeillsville city	2, 562	2, 118	2,
rtle Lake town	616	598	679	Oakland town Roosevelt town	425 309	331	338	Owen city	1,083	1,102	1.
nce Creek town	872	974	945	Rusk town	331	257	250	Pine Valley town	842	924	1,
100 010012 1011 11111111111111111				Sand Lake town	453	288	402	Reseburg town	1,095	1, 273	1,
sayfield County	15, 827	15,006	2 17, 201	Scott town	236	150	152	Seif town	300 771	253 725	
[=		500	450	Siren town	910 708	621 631	643 561	Sherwood town	259	217	1,
rksdale town	566 262	508 213	458 137	Trade Lake town	1,027	1, 123	1, 131	Thorp town	1,347	1,495	1,
rnes townyfield city	1, 212	1, 195	1, 441	Union town	184	139	188	Thorp village	1,052	892	
yfield town	675	468	628	Webh Lake town	132	108	94	Unity town Unity village, in Clark Co	943 113	960 141	1,
yview town	431	383	464	Webster village West Marshland town	524 311	501 263	399 436	In Marathon Co	173	178	
ll town	336 453	296 377	228 566	West Marshland town Wood River town	960	931	1,066	Total	286	319	
ble townble village	314	240	300	I '	ļ	-		Warner town	800	851	
	419	313	292	Calumet County	17,618	16, 848	17, 228	Washburn town	363 777	400 770	
ver town	180	163		,		1 011	1 977	Weston town	1, 154	1,240	1,
over townlta town	776	1, 054	913	Brillion town Brillion village	1,256 1,200	1, 311 1, 167	1, 377 1, 102	Withee village	329	380	1 7
over town		720	806	Brothertown town	1, 282	1,330	1,377	Worden town	967	998	1,
over townlta towneen town	676	912	248		1	1, 112	1, 082	York town	. 001	1,071	1,
over townlta townummond townlta to	676 168	213	248 793	Charlestown town	1,067	1, 112	1,002	101K 00W U	981	1,011	1 '
over town	676 168 912 510	213 787 515	793 511	Charlestown town Chilton city	2, 203	1,945	1,833			1	
over town lits town ummond town leen town ghes town on River town lity town yystone town	676 168 912 510 423	213 787 515 466	793 511 463	Charlestown town Chilton city Chilton town	2, 203 1, 074	1, 945 1, 115	1, 833 1, 121	Columbia County		30, 503	30,
over town olta town ummond town leen town n River town slly town yystone town nooln town	676 168 912 510 423 366	213 787 515 466 367	793 511 463 419	Charlestown town Chilton city Chilton town Harrison town	2, 203 1, 074 2, 177	1, 945 1, 115 1, 871	1, 833 1, 121 1, 937	Columbia County	32, 517	30, 503 808	30,
over town lits town ummond town leen town ghes town on River town lity town yystone town	676 168 912 510 423	213 787 515 466	793 511 463	Charlestown town Chilton city Chilton town	2, 203 1, 074 2, 177 607 189	1, 945 1, 115 1, 871 519 188	1, 833 1, 121 1, 937 614 179	Columbia County	32, 517	30, 503	30,

¹ ASHLAND.—County total for 1920 includes population (2,731) of La Pointe (Bad River) Indian Reservation, returned independently.
2 BAYFIELD.—County total for 1920 includes population (186) of Red Cliff Indian Reservation, returned independently.
3 BROWN.—Parts of Preble town annexed to Green Bay city in 1931, 1933, 1934, 1939, and 1940.
4 Chippewa.—Part of Woodmohr town annexed to Bloomer city since 1930.

TABLE 4.—POPULATION OF COUNTIES BY MINOR CIVIL DIVISIONS: 1920 TO 1940—Continued

Control town	MINOR CIVIL DIVISION	1940	1930	1920	MINOR CIVIL DIVISION	1940	1930	1920	MINOR CIVIL DIVISION	1940	1930	1920
Columbia												
Description					Mount Horeb village	834			Dairyland town	542		281
Section Sect	Dekorra town	787	637	735	Oregon town	675	708	734	Hawthorne town	707	581	725
Sect Principle Section 1.50	Fall River village	425	375	400	Perry town	868			Lake Nebagamon village			138 458
Pangelle town	Fort Winnebago town	535	569	601	Pleasant Springs town	1, 114	1,182	1, 264	Lakeside town	462	549	497
Fawling Norm 1,000	Hampden town	733	836	843	Rockdale village	. 136	135	139	Oakland town	571	509	429
Fig.	Leeds town Lewiston town		1,030 679		Rutland town	888			Oliver village			153
Low-willing forms	Lodi town	625	582	595	Shorewood Hills village	. 1,064	347		Poplar village	462	449	357
Marchet town	Lowville town	607	632	722	Springfield town	. 1, 151						768
Olasjo overn. 751 726 726 727 727 727 727 727 72 72 72 72 72 72 7					Stoughton city	4,743		5, 101	Summit town		664	579
Perlage of Ly 1,00 20 35 Vermout titles 1,00	Otsego town	731	743	858	Sun Prairie village	1,625	1, 337	1, 236	Superior town	1,461	1,369	
Portage city	Pardeeville village							1 377	Wascott town	368	287	363
Bandolph by 1,000	Portage city	7,016	6,308	5, 582	Verona village	. 535	455		Dunn County	27, 375	27, 037	926, 970
## Paper Co. 84 369 367 369	Randolph town	1,262			Waunakee village	. 773			Boyceville village	533	573	
Roy Village	Randolph village, in Co-	244			Westport town	2,689	2, 291	1,653	Colfax town	703	758	825
Second town	In Dodge Co	802	805	836	York town	792	752	798	Downing village		302	905 374
Section Sect	Total	1,146	1, 161	1,183	Dodge County	K4 980			Dunn town		1,222	1, 266
Wysocian Judia (1972) 1,600 1,60	Scott town	688	693	727			<u> </u>		Elk Mound town	573	600	673
Wysocian Judia (1972) 1,600 1,60	West Point town				Ashippun town	1, 225			Grant town			357
Wycene village.	Wisconsin Dells city 4	1,762	1,489	1, 206	Beaver Dam town	. 1. 194	1,159	1, 122	Hay River town	626	676	995
Declaration 18,888 14,781 1.772	Wyocena town			603 425	Calamus town	927			Knapp village			478 770
Design Company Compa				1.	Ohester town 8	.1 705	659	658	Menomonie city	6,582	5. 595	5, 104
Bed Context values 1988 175 201 Bible town 1990 192 1,003 Context values 1990	Crawford County	18, 328	16, 781	16,772	Clyman town	901	868	1,069	New Haven town		1,504 939	1, 542 854
Days Control	Bell Center village				Elba town	.1 980	922	1, 025	Otter Creek town	494	514	572
De Stor Village, in Crawford Off Viron Co. 283 525 456 558 Estimator Dr. Co. 283 525 456 558 Estimator Dr. Co. 283 525 458 558 Estimator Dr. Co. 283 525 5	Clayton town				Fox Lake city \$	987			Red Cedar town		306 1, 217	352 1, 262
## Herricon atty: Application Applicati	De Soto village, in Crawford	119	·		Fox Lake town	707	687	739	Ridgeland village	242	197	
Hillbard town	In Vernon Co	288	246	236	Horicon city	2, 253			Sand Creek town		810	802
Bastman Village		400			Hubbard town	1,071	1,062	1, 155	Sheridan town		690	683
Prefinant Nown	Eastman village	348	271	286	Hustisford village	564			Spring Brook town	1, 261	1,152	1, 124
Cays Mills village.		306 1.170	266 1.079		Iron Ridge village	273		287	Stanton town			873
Marging town 1,000	Gays Mills village	737	579	652	Lebanon town	1, 229			Tiffany town	721	739	1.268
Marietta town	Lynxyille village		230	598 253	Leroy town			1,160	Weston town			819
Prairie du Chien city	Marietta town	836		890	Lomira village	659	603	554	Wilson town			875
Prairie du Chien town	Prairie du Chien city	4,622	3, 943	3, 537	Lowell town	1, 325		1,350	Eau Claire County	46, 999	41.087	85, 771
Senest town — 1,178	Prairie du Chien town	534	438	499	Mayville city	2,754	2, 521	3,011	· 1			
Southing Strike 121	Seneca town	1, 178	1, 122		Oak Grove town			296	Augusta city	1, 239	1, 044	
Uties town			710	653	Portland town			905	Bridge Creek town	945	1, 103	1, 120
Weinscha Uplage	Utica town	1, 255	1,489	1, 474	Co	802	805	836	Clear Creek town			
Dane County	Wauzeka town		532 519	507	In Columbia Co	344		347	Drammen town			
Albion town	,				Reeseville village	407			Fairchild town	437	388	
Albion fown	Dane County	130, 660	112, 737	7 89, 432	Rubicon town			1,121	Fairchild village			
Part December De	Albion town	1,325	1, 334	1, 271	Theresa town	1,085	1, 107		Lincoln town	1,014	1,013	1, 111
Black Earth town	Berry town		830	845	Theresa village	1 266		381	Otter Creek town			
Bille Mounds village. 196 689 689 673 Maupun city, 8 in Dodge Co. 4, 888 4, 118 2, 932 Mashington town. 1, 539 1, 443 1, 389 Brissol town. 1, 067 1, 111 Mestford town. 1, 930 1, 677 4, 117 3, 768 3, 802 Misson town. 1, 144 144 147 Mestford town. 1, 930 1, 677 4, 117 3, 768 3, 802 Misson town. 1, 147 1, 298 1, 419 Mestford town. 1, 215 1, 200 1, 201 1, 2	Black Earth town		316	356	Watertown city, in Dodge Co	2,754	2,640	2, 439	Pleasant Valley town	1,062	1, 109	1, 200
Bille Mounds village. 196 689 689 673 Maupun city, 8 in Dodge Co. 4, 888 4, 118 2, 932 Mashington town. 1, 539 1, 443 1, 389 Brissol town. 1, 067 1, 111 Mestford town. 1, 930 1, 677 4, 111 Mestford town. 1, 930 1, 670 1, 111 Mestford town. 1, 930 1, 670 1, 111 Mestford town. 1, 930 1, 670 1, 111 Mestford town. 1, 930 1, 441 1, 117 1, 111 Mestford town. 1, 930 1, 670 1, 111 Mestford town. 1, 930 1, 670 1, 111 1, 11	Blooming Grove town 7	3,015	2,749		In Jefferson Co	8, 547			Union town			
Prockity village, in Dane Co. 1,073 1,424 134 117 134 117 134 117 134 117 134 117 134 117 135 136	Blue Mounds town		698	873	Waupun city, in Dodge Co.	4, 888	4, 118	2,932	Washington town	1,539	1, 443	1, 389
Brocklyn Yillage, in Dane Co. 144 134 117 117 117 118 117 118 117 118 117 118 11	Bristol town	1,073	1,057	1, 111	Total	6,798	5.768	1,508	wilson town	000	415	380
Burke town	Brooklyn village, in Dane Co.	144 505	134 272	117	Westford town	819	774	7,776	Florence County	4, 177	3, 768	3, 602
Christiana town	Total	449	406	407	•			896	Aurora town			
Christiana town	Cambridge village	3, 003 577	1,844 500	490	Door County	19, 095	18, 182	19, 073	Commonwealth town			
Cottage Grove village	Christiana town	1, 147	1, 298	1, 419	Baileys Harbor town		641	679	Fern town	130	83	115
Cross Plains town	Cottage Grove village	310	261	1, 255	Claybanks town		1,260		Homesteed town	1, 353	1, 341	1,768
Dane town	Cross Plains town	908		1, 241	Egg Harbor town	926	947	1,011	Long Lake town	303	319	184
Dane village	Dane town	796	808	830	Forestville town		1 327		Tipler town	402	330	
Deerfield village	Dane village		280	316	Gardner town	844	839	1,001	Fond du Lac County	62, 353	59, 883	56, 119
Description 1,265	Deerfield village	611	501	594	Jacksonnort town	710			Alto town	1, 153	1. 171	1.132
Dunn town	De Forest village	598 1, 278	540 1 316	493	Liberty Grove town	1,358	1,275	1,410	Ashford town	1, 261	1,358	1, 283
No.	Dunn town	969	828	1, 145		1, 223		1, 202	Brandon village	956 708	1,011	682
Madison town 1	McFarland village	1, 257	1,058	1, 059	Sister Bay village	309	238	190	Byron town	1, 144	1.060	1, 107
Maple Bluff village 447 441 497 Mazomanie town 886 451 Mazomanie village 851 747 756 Medila town 836 859 908 851 Medilaton town 1, 255 1, 064 922 Medidaton village 1, 358 983 791 Medilaton vil	Madison city	67, 447	57, 899	38, 378	Sturgeon Day town	522			Campbellsport village	1, 263 1, 094	1, 216 789	1, 208 730
Marshall village 447 441 497 Douglas County 47, 119 46, 583 49, 771 Eldorado town 1, 152 1, 100 1, 102 Mazomanie town 418 398 451 Douglas County 47, 119 46, 583 49, 771 Eldorado town 1, 152 1, 100 1, 102 Mazomanie village 836 859 908 Amnicon town 611 555 450 Fond du Lac city 27, 209 26, 449 23, 427 Middleton town 1, 255 1, 064 922 Bennett town 488 454 507 Fond du Lac city 27, 209 26, 449 23, 427 Middleton village 1, 358 983 791 Brule town 783 680 851 Forest town 1, 038 1, 055 1, 055 1, 055	Maple Bluff village?	4, 638	3, 355	2, 327	Union town	695	698	691	Eden town	990	984	1,061
Mazomanie village	Marshall village	447	441						Eldorado town	1, 152	1, 100	1, 102
Medina town 836 859 908 Amnicon town 611 555 450 Fond du Lac city 27, 209 20, 449 23, 427 Middleton town 1, 255 1, 064 922 Bennett town 488 464 507 Fond du Lac town 1, 809 1, 602 1, 175 Middleton yillage 1, 358 983 791 Brule town 783 680 851 Forest town 1, 038 1, 055 1, 055	Mazomanie village	418 851	398 747	451 756	Douglas County	47, 119	46, 583	49, 771	Empire town	887	817	770
783 680 851 Forest town 1,038 1,055 1,054	Medina town	838	859	908	Amnicon town				Fond du Lac city	27, 209	26, 449	23, 427
Monona village 7 1,328 1,005 1,005 307 323 1 Forest town 1,038 1,005 307 307 308 1,005 307 307 308 1,005 307 307 307 307 307 307 307 307 307 307	Middleton village	1, 255	983		Brule town	488	454	507	Fond du Lac town	1,809	1,602	1, 175
	Monona village	1, 323			Cloverland town	375	323		Friendship town	1, 176	1,000	894

Columbia.—Name of Wisconsin Dells city changed from Kilbourn in 1931. CRAWFORD.—Mount Sterling village incorporated from part of Utica town in 1936.

Dane.—County total for 1920 is exclusive of population (66) of part of Belleville village, returned incorrectly in 1920 as in Green County. Part of Madison town annexed to Madison city in 1931, and parts of Madison city annexed to Madison town in 1932 and 1938. Monona village incorporated from part of Blooming Grove town in 1938. Maple Bluff village incorporated as Lakewood Bluff village from part of Madison town in 1930; name changed in 1931.

Dodge.—Part of Chester town annexed to Waupun city in 1939. Fox Lake village incorporated as a city since 1930.

Dunn.—County total for 1920 includes population (177) of Weston village, annexed to Weston town in 1920.

Table 4.—POPULATION OF COUNTIES BY MINOR CIVIL DIVISIONS: 1920 TO 1940—Continued

TABLE X.				COUNTIES BY MIN					,		
MINOR CIVIL DIVISION	1940	1930	1920	MINOR CIVIL DIVISION	1940	1930	1920	MINOR CIVIL DIVISION	1940	1930	1920
Fond du Lac County—Con. Lamartine town. Marshfield town. Morth Fond du Lac village. Oakfield town. North Fond du Lac village. Oakfield village. Osceola town. Ripon city. Ripon town. Rosendale town. Rosendale village. St. Cloud village. Springvale town. Taycheedah town. Taycheedah town. Waupun city, in Fond du Lac Co. In Dodge Co. Total.	2,083 813	1, 024 1, 606 834 2, 244 794 577 808 3, 984 923 775 305 840 1, 465 4, 118	1, 057 1, 628 1, 178 2, 150 780 556 895 3, 929 992 844 305 367 367 367 367 367 367 488 1, 280	Green County—Con. Brodhead city Brooklyn town Brooklyn village, in Green Co Total. Browntown village. Cadiz town. Clarno town. Decatur town. Lexter town. Jefferson town. Monroe city. Monroe town. Montroello village. Mount Pleasant town. New Glarus town. New Glarus town.	701 6, 182 1, 035 716 615 539	1, 533 719 272 184 406 291 949 1, 033 552 725 1, 156 177 5, 015 918 644 607 577	1, 600 774 290 117 407 245 877 1, 053 492 666 1, 205 677 688 677 688	Jackson County—Con. Black River Falls city Brockway town. City Point town. City Point town. Curran town Franklin town. Garden Valley town. Garfield town Hixton town. Hixton village Irving town. Konapp town. Komensky town. Manchester town. Melrose town. Melrose village Merrillan village. Millston town. North Bend town.	2, 539 688 350 623 543 724 634 524 646 301 849 208 376 247 465 462 591	1, 950 479 368 763 627 730 611 654 270 798 178 436 493 499 480 554 221	1, 796 459 412 867 707 818 723 715 927 256 457 501 523 445 628
Waupun town	996	1,007	4, 440 975 9, 850	New Glarus village Spring Grove town Sylvester town	813	1,010 811 754	981 828 740	North Bend town Northfield town Springfield town	596 923 711	620 1,039 753	675 1, 106 846
Alvin town	429	650	331	Washington town York town	672	679 786	641 874	Taylor village	314	339	313
Argonne town Armstrong Creek town Blackwell town	738 713 269	885 707 417	706	Green Lake County	14, 092	13, 913	14,875	Jefferson County	38, 868 847	36, 785 862	35, 022 846
Caswell town Crandon city Crandon town Freedom town Hiles town Laona town Lincoln town Nashville town Popple River town Ross town Wabeno town	199 2,000 572 221 462 2,175 593 833 131 401 2,069	244 1, 679 310 208 594 1, 709 324 721 160 342 2, 168	798 1, 632 653 	Berlin city, in Green Lake Co In Waushara Co Berlin town. Brooklyn town. Green Lake town. Green Lake tolllage. Kingston town Kingston village. Mackford town. Manchester town.	4, 215 32 4, 247 650 897 1, 003 661 605 295 708 747	4, 082 \$4 4, 106 711 942 931 569 579 270 716 775	4, 356 4, 400 774 932 999 456 949 	Aztalan town Cold Spring town Concord town Farmington town Fort Atkinson city 12 Hebron town Ixonia town Jefferson city Jefferson town Johnson Creek village Koshkonong town 12 Lake Mills city	491 937 1, 280 6, 153 726 1, 199 3, 059 2, 137 1, 328 2, 219	470 1,000 1,211 5,793 765 1,168 2,639 1,954 457 1,327 2,007	502 1, 015 1, 331 4, 915 817 1, 199 2, 572 1, 813 493 1, 248 1, 754
Grant County		38, 469	39, 044	Markesan village Marquette town	912 573 1,247	872 594 1, 183	959 635 1, 275	Lake Mills town Milford town	928 962 1, 167	870 956 1,125	1, 131 1, 079 1, 110
Bagley village Beetown town Bloomington town Bloomington village Blue River village Boscobel city Boscobel town	293 999 606 677 381 2,008 238	284 907 622 591 346 1,762	315 968 670 657 396 1, 670	Princeton city Princeton town St. Marie town Seneca town Iowa County Arena town	799 380 400	20, 039	21, 504 21, 324	Palmyra town Palmyra village Sullivan town Sullivan village Sumner town Waterloo town Waterloo tillage	604 711 882 286 566 695 1, 474	566 642 832 323 468 723 1, 272	645 685 918 320 463 775 1, 262
Cassville town. Cassville village Castle Rock town Clifton town Cuba City Ellenboro town. Fennimore city.	594 956 626 621 1, 259 671 1, 592	642 875 661 659 1, 157 707 1, 341	587 899 675 667 1, 175 056 1, 383	Arena village Avoca village Barneveld village Brigham town	278 417 358 1,042 622 276	273 342 301 1,022 695 276	432 289 1,068 611 230	Watertown city, in Jefferson Co	8, 547 2, 754 11, 801 1, 159	7,973 2,640 10,613 1,382	6, 860 2, 439 9, 299 1, 269
Fennimore town Glen Haven town Harrison town Hazel Green town Hazel Green village Hickory Grove town Jamestown town Lancaster city Liberty town Lima town	776 784 650 1,040 582 600 1,086 2,963 771 738	742 783 731 1,019 601 580 1,020 2,432 713 843	690 768 712 1, 066 647 621 992 2, 485 758 812	Cobb village. Dodgeville city. Dodgeville town. Eden town. Highland town. Highland village. Hollandale village. Linden town. Linden village. Livingston village, in Iowa Co. In Grant Co.	2, 269 1, 424 570 1, 245 902 290 1, 236 461 12 508	1, 937 1, 451 592 1, 264 739 241 1, 202 498	1, 896 1, 470 590 1, 363 1, 024 236 1, 254 490	Juneau County Armenia town Camp Douglas village Clearfield town Cutler town Elroy city Finley town Fountain town Germantown town	443 445 377 299 1, 850 111 637 194	17, 264 413 438 337 318 1, 546 96 658 274 161	19, 209 652 471 500 369 1, 713 157 700 493 163
Little Grant town. Livingston village, in Grant Co. Total. Marion town. Millville town. Montfort village. Mount Hope town. Mount Hope town. Muscoda town. Muscoda town. Muscoda village.	508 12 520 490 283 615 427 256 738 469 902	498 ⁸ 470 15 485 505 282 554 484 256 729 435 900	393 545 29 574 511 332 598 462 215 708 903	Total. Mifflin town. Mineral Point city. Mineral Point town. Moscow town. Pulaski town. Rewey village. Ridgeway town. Ridgeway town. Waldwick town. Wyoming town.	520 848 2, 275 936 905 661 267 690 431 612 632	485 892 2, 274 940 940 689 249 673 365 578 602	574 1, 257 2, 569 857 1, 004 791 324 677 428 603 688	Hustler village. Kildare town. Kingston town. Lemonweir town. Lindina town. Lisbon town. Lyndon town. Lyndon Station village. Marion town. Mauston city. Necedah town. Necedah village. New Lisbon city.	377 124 1, 076 956 524 419 354 319 2, 621 512 838 1, 215	400 215 882 900 475 454 276 325 2, 107 530 761 1, 076	456 217 999 979 564 441 292 443 1, 966 708 852 994
North Laneaster town	569 850 492 195 4, 762 728 1, 247 506	542 828 571 243 4, 047 709 1, 321 447	525 821 713 4, 353 693 1, 288 501	Iron County	193 292 185 3,375 723 688 936	9,933 196 247 237 3,264 770 762 666	386 363 216 3, 188 672 901 567	Orange town. Plymouth town. Seven Mile Creek town. Summit town Union Center village. Wonewoc town. Wonewoc village.	810 678	448 790 656 878 157 976 717	539 808 786 867 170 1,112 798
Smelser town	1,037 748 385 567 308 108	789 906 759 375 569 304 101	831 917 803 406 579 326 138	Mercer town Montreal city Oma town Pence town Saxon town Sherman town Jackson County	1,700 503 456 809 189	1,819 496 418 948 110	1,890 695 410 790 183	Kenosha County Brighton town Bristol town Kenosha city ¹⁸ Paris town Pleasant Prairie town ¹⁸	827 1, 397 48, 765 1, 006 3, 892	765 1, 299 50, 262 842 3, 457	51, 284 843 1, 198 40, 472 898 2, 030
Wyalusing town	633 23, 146	689 21,870	666 10 21, 568	Adams town 11	651		1,804	Randall town 12 Salem town Silver Lake village	1,772	916 1,555 356	1, 163 1, 796
Adams town Albany town Albany village	732 563	763 571 728	752	Albion town 11Alma townAlma Center villageBear Bluff town	1 703	1, 495 821 383 128	914 461 157	Somers town 18 Twin Lakes village 18 Wheatland town	3, 641 409 877	3, 046 779	2,084 800

¹⁰ GREEN.—County total for 1920 includes population (66) of that part of Belleville village in Dane County, incorrectly returned in 1920 as in Green County.

11 JACKSON.—Adams town organized from part of Albion town in 1938.

12 JEFFERSON.—Part of Koshkonong town annexed to Fort Atkinson city in 1939.

13 KENOSHA.—Parts of Pleasant Prairie town annexed to Kenosha city in 1930, 1931, and 1940; and part of Somers town annexed to Kenosha city in 1936. Twin Lakes village incorporated from part of Randall town in 1937.

Table 4.—POPULATION OF COUNTIES BY MINOR CIVIL DIVISIONS: 1920 TO 1940—Continued

						1	1				
MINOR CIVIL DIVISION	1940	1930	1920	MINOR CIVIL DIVISION	1940	1930	1920	MINOR CIVIL DIVISION	1940	1930	1920
Kewaunee County	16, 680	16, 037	16, 091	Lincoln County-Con.	1,102	991	909	Marathon County-Con.	750	800	801
Ahnapee town	979	952	1,031	Merrill town Pine River town	1,280	1, 268	1, 356	Spencer town Spencer village	506	456	482
Algoma city	2,652	2, 202 1, 133	1,911	Rock Falls town	338	293	404	Stettin town	1,825	1,302	1,352
Carlton town	1,153	1, 133	1, 227 1, 160	Russell town	728 1,024	729 1,027	748 1, 078	Stratford village Texas town	879 1, 196	960 968	1,014 1,205
Casco town Casco village	944 292	246	1, 100	Scott town	1,004	978,	1, 147	Unity village, in Marathon	1 1	300	1, 200
Franklin town	1,043	1,071	1, 342	Skanawan town	293	264	255	Co	173	178	285
Kewaunee city	2,533 1,208	2, 409 1, 140	1,865 1,214	Somo town Tomahawk city	311	247 2,919	549 2, 898	Total	113 286	141 319	120
Lincoln town Luxemburg town	1, 208	1, 299	1, 364	Tomahawk town	426	433	313	Wausau city	27, 268	23, 758	405 18, 951
Luxemburg village	468	475	457	Wilson town	205	170	. 280	Wausau town	1,169	1, 118	1, 131
Montpelier town	1, 214	1, 197 554	1, 360 601	Manitowoo County	61, 617	58, 674	51, 644	Weston town	1,458 944	1,358 898	1, 371 859
Pierce town Red River town	563 1,329	1, 276	1, 315	wanto woc County	01, 017		01, 011	Wien town	011	000	"
West Kewaunee town	1,329 1,063	1, 186	1, 244	Cato town	1,783	1,825	1,967	Marinette County	36, 225	33, 530	17 34, 361
La Crosse County	59,653	54,455	44, 355	Centerville town Cooperstown town	1, 313 1, 239	1,320 1,282	1, 407 1, 400	Amberg town	891	680	1,004
na Crosse County	00,000	04, 400	=======	Eaton town.	1,112	1, 095	1, 209	Athelstane town	377	348	710
Bangor town	679	665	669	Franklin town	1,520	1, 51.5	1, 551	Beaver town		1, 224 255	1,484
Bangor village	847 467	835 523	854 516	Gibson town	1, 156 1, 799	1, 193 1, 615	1, 250 1, 420	Beecher town Coleman village		407	305
Barre town	990	1, 054	1, 022	Kiel city, in Manitowoc Co- In Calumet Co-	189	188	179	Dunbar town	349	317	522
Burns town Campbell town 14	2, 222	1, 503	971	Total	1,898	1,803	1, 599	Goodman town	1,390	1,443 1,679	1, 266
Farmington townGreenfield town	1,643 642	1, 645 648	1, 705 677	Kossuth townLiberty town	1,905 1,270	1,894 1,166	1, 939 1, 506	Grover townLake town	1,751 764	678	1, 967 711
Hamilton town	1, 342	1. 384	1,407	Manitowoc city	24, 404	22, 963	17, 563	Marinette city	14, 183	13,734	13, 610
Holland town La Crosse city 14	1.254	1, 165	1, 141	Manitowoc town Manitowoc Rapids town	558	405	1, 161	Middle Inlet town	547	459 443	478 322
La Crosse city ¹⁴	42,707 1,742	39, 614 1, 408	30, 421 1, 066	Manitowoc Rapids town Maple Grove town	2, 433 966	1,811 967	1, 952 1, 079	Niagara town		2,033	1, 946
Onalaska town	913	881	929	Meeme town	1,393	1,442	1,435	Pembine town	563	429	363
Rockland village	171	190	164	Mishicot town	1,473	1, 349	1.489	Peshtigo city	1,947	1,579 1,510	1, 440 1, 558
Shelby town	2, 006 774	1, 158 771	993 793	Newton town Reedsville village	1, 503 729	1,459 617	1, 515 571	Peshtigo town Porterfield town	1,840 1,094	1,069	1, 015
Washington town	1, 254	1, 011	1, 027	Rockland town		1, 151	1, 227	Pound town	1,464	1,526	1,671
		'		Schleswig town	1,170	1, 179	1, 129	Pound village	310 224	246 176	228
Lafayette County	18,695	18, 649	20, 002	Two Creeks town	525 10, 302	489 10,083	535 7, 305	Silver Cliff town	1,876	1,592	1, 290
Argyle town	715	715	763	Two Rivers city 15 Two Rivers town 15	1, 452	1,350	1,034	Wagner town	593	458	471
Argyle village	735	692	701	Valders village	580	504		Wausaukee town	560 655	582 663	1, 553
Belmont town	580 476	664 452	588 498	Marathon County	75, 915	70 890	16 65, 259	Wausaukee village	000	003	
Belmont village	646	760	846	•	70, 010	10,020	10 00, 200	Marquette County	9,097	9, 388	10, 443
Benton town Benton village	835	869	874	Abbotsford village, in Mara-	110			70	000	646	739
Blanchard town Blanchardville village	371 662	388 651	397 653	thon Co	142 778	133 648	151 631	Buffalo town Crystal Lake town		646 338	475
Darlington city	2,002	1, 764	1, 798	Total	920	781	782	Douglas town	589	609	615
Darlington town	1,029	961	1,030	Athens village	856	935	940	Harris town	418 371	468 484	505 570
Elk Grove town Fayette town	672 663	689 712	802 733	Bergen town	502 856	492 909	627 915	Mecan town Montello city 18 Montello town	1, 138	1, 245	1, 112
Gratiot town	1,026	977	1,028	Bern town	609	457	477	Montello town	404	387	457
Gratiot village	297	287	338	Bevent town	947	953	1,029	Moundville town	037	618 310	689 421
Kendall townLamont town	541 449	573 468	564 519	Brighton town	477	670 514	631 493	Neshkoro town Neshkoro village		342	396
Monticello town	255	254	254	Cassel town	1.074	1,203	1, 182	Newton town	399	441	504
New Diggings town	774	839	1,636	Cleveland town. Colby city, in Marathon Co.	952	893	860	Oxford town	379 404	359 397	417 416
Seymour town Shullsburg city	656 1, 197	678 1, 041	620 1,158	In Clark Co	217 686	199 <i>650</i>	204 594	Packwaukee town	709	720	817
Shullsburg town	596	579	616	Total	903	849	798	Shields town	400	401	457
South Wayne village	331	316	290	Day town	1,025 995	1,063	996	Springfield town		426 428	505 490
Wayne town White Oak Springs town	665 226	704 258	745 241	Easton town Eau Pleine town		983 972	1,070 902	Westfield village		769	858
Willow Springs town	906	934	876	Edgar willage	694	667	723		1	FOE 000	19539,449
Wiota town	1, 390	1, 424	1, 434	Elderon town	617 249	515 181	575 215	Milwaukee County	766, 880	725, 263	10000,440
Langlade County	23, 227	21, 544	21, 471	Elderon village Emmet town	985	954	923	Cudahy city	10, 561	10, 631	6, 725
				Fenwood village	156	136	178	Fox Point village Franklin town 19 Granville town 19	1, 180 2, 304	474 2,012	1,712
Ackley town	795 465	821 420	906 342	Frankfort town	754 726	867 711	923 495	Granville town 19	11, 280	8,000	2, 875
Ainsworth town Antigo city Antigo town	9,495	8,610	8, 451	Franzen town Green Valley town	456	431	508	Greendale village 19 Greenfield town 19 Lake town 19 Milwaukee city 19 Milwaukee town 19 Oak Creek town. River Hills village 19 Shorewood village South Milwaukee city Wauwetee city	2, 527		
Antigo town	1,598	1,478	1,461	Guenther town	437	274		Greenfield town 19	12, 060	7, 435	6, 293 8, 876
		962 843	897 1, 035	Halsey town Hamburg town	771 963	772 960	745 930	Milwaukee city 19	587, 472	578, 249	457, 147
Evergreen town Langlade town Neva town Norwood town	768	561	519	Harrison town	442	480	437	Milwaukee town 19	4, 202	3,868	2,606
Neva town	1,006	1,052	1,059	Hatley village	270	251	290	Oak Creek town	3, 112	2,923	2, 292
Norwood town Parrish town	1, 103 151	1, 075 144	1,073	Hewitt town	1,099	561 1,132	588 1,219	Shorewood village	15, 184	13, 479	2, 650
Peck town	527	472	545	Hull town	991	1,077	1,115	South Milwaukee city	11, 134	10, 706	7, 598
Polar town	963	1, 021	1, 217	Johnson town	1, 137	1,128	1, 136	Wauwatosa city	27, 769 14, 611	21, 194 11, 523	5, 818 15, 082
Price town	446 937	571 1, 021	485 1,128	Knowlton town Kronenwetter town	829 2, 133	892 2, 262	1,992	West Allis city 19	36, 364	34,671	13, 745
Rolling town Summit town Upham town	315	234	356	McMillan town	1,115	1,189	1,130	Wauwatosa city Wauwatosa town 10 West Allis city 19 West Milwaukee village 10	5, 010	4, 168	2, 101
Upham town	536	421	469	Maine town	1,334	1, 269	1, 176	Whitefish Bay village	9,651	5, 362	882
Vilas town White Lake village	393 548	314 530	368	Marathon town	862 823	891 808	899 670	Monroe County 20	30, 080	20 28, 739	20 28, 666
Wolf River town	1, 128	994	1, 160	Mosinee city 18	1,361	1, 229	1,161				
				Mosinee city 16	1.105	1,000	1,022	Adrian town		512 667	476 737
Lincoln County	22, 536	21, 072	21, 084	Norrie town Plover town	825 628	893 641	998 674	Angelo town	857	666	1, 107
Birch town	522	509	583	Reid town	733	749	690	Byron townCashton village	706	680	753
Bradley town	1,172	876	790	Reitbrock town	1,175	1, 222	1, 144	Clifton town	. 836	810 944	891 930
Corning town	967 286	1, 018 148	775	Rib Falls town Rib Mountain town 18	878 1, 291	924 850	1, 075 626	Glendale town	1 424	340	349
Harding town Harrison town King town	504	480	736	Ringle town Rothschild village	702	755	721	Greenfield town	662	673	683
King town	298	264	195	Rothschild village	812	499	413	Jefferson town Kendall village	. 930	904 517	1, 097 506
Merrill city	8,711	8, 458	8, 068	Schofield village	1,536	1, 287	1,049	rendan Amage	410	0+1	. 000

Table 4.—POPULATION OF COUNTIES BY MINOR CIVIL DIVISIONS: 1920 TO 1940—Continued

Marine Cont. 1989		ī				1	ı	ī			ا ا	4000
Ladyusta town. 282 528	MINOR CIVIL DIVISION	1940	1930	1920	MINOR CIVIL DIVISION	1940	1930	1920	MINOR CIVIL DIVISION	1940	1930	1920
Labyrett town	Monroe County-Con.								Polk County-Con.	0.07	041	904:
Table 10078	Lafayette town			322		1, 159	1, 188		Clear Lake town			
Finest 1999 190 177		827	844			968	906	960	Clear Lake village	676	733	689
May 1,000	Lincoln town	966	800	797	Kaukauna city	7,382	6, 581	5, 951				1 609
Nort		1, 144	1, 135		Kaukauna town				Farmington town			955
New Part March 1966 1967 1968 1969 19				256	Liberty town	428	431	494	Frederic village		680	
Carbon C	Norwalk village	551	565	531		3,360		2,017				
Edgewing town				1 129						413	406	
Sacht form		776	753	736	New London city, in Outaga-			7 000				
Special poly.	Scott town		186	219	mie Co		3, 527					503
Spering nown					Total	4,825	4,661	4,667	Luck town	855	850	
Tumah elwir	Sparta town	1,551	1,346	1,525			1,658		Luck village			
Wells form. 950	Tomah city	3,817	3, 354 681	648	Seymour city				Milltown town	927	853	
Welle village. 950 149 150 Crashwa Gounty 15, 556 17, 504 150 150 Crashwa Gounty 15, 556 17, 504 150 150 150 Crashwa Gounty 15, 505 17, 504 150 150 150 Crashwa Gounty 15, 505 17, 504 150 150 150 150 Crashwa Gounty 15, 505 17, 504 150 150 150 150 150 150 150 150 150 150	Wellington town		898	924	Seymour town	1,114	1,159		Milltown village			
Wilson Wilson Wil	Wells town		581		Shiocton village							
Oznake Gunty 1,00					Vandenbroek town	100	001		St, Croix Falls town	817	852	
Abrams town					Ozaukee County	18, 985	17, 394	16, 335				
Abrams town		04 042	00 000	07 104	Balgium town	1 284	1, 300	1, 516	West Sweden town			
Acmetria Town 572 548 889 Selegity from 1,224 1,460 1,281 1,460 1,282 1,460 1,282 1,460 1,282 1,460 1,282 1,460 1,282 1,460 1,282 1,460 1,282 1,460 1,282 1,460 1,282 1,460 1,282 1,460 1,481 1,460 1,461 1,462 1,460 1,461 1,462 1,460 1,461 1,462 1,460 1,461 1,462 1,460 1,461 1,462 1,460 1,462 1,460 1,461 1,462 1,460 1,461 1,462 1,460 1,462 1,460 1,461 1,462 1,460 1,462 1,46	Oconto County	27,070	20, 300	27, 104	Belgium village	356	268			07 000		
Standard Variant 1968 1968 1969 19	Abrams town		834	796	Cedarburg city			1,738	Portage County	30, 800	28 33,827	23 33,649
Braced town				889			1, 149	1, 444	Alban town	956		
Breed town				1, 166	Fredonia village	356	312		Almond town	663		
Dase town	Breed town	537	462	406	Grafton town							
Gillet village. 1, 145 1, 076 785						3, 068	2, 681	2,408	Amherst village	611	577	588
How town			1,080	1,370	Port Washington city	4,046	3, 693	3, 340	Amherst Junction village			
South color 1, 1, 1, 1, 1, 1, 1, 1, 1, 1, 1, 1, 1,	Gillett village		1,076	785	Port Washington town	1.070	986		Buena Vista town	995	1,040	1, 228
Fan village					Saukville village	431	399	330	Carson town		1,559	1,659
Little Silver town		469	413		Thiensville village	645	500	334	Dewey town	1 020		
Maple Valley town	Little River town			1, 198	Penin County	7, 897	7, 450	7, 481	Grant town	619	517	665
Street Norm		934	989	1, 074					Hull town 23		1, 243	1, 435
Control city		813	778	733		1 959			Junction City village			
Control Falls city	Oconto city	5, 362	5,030			293	300	297	Linwood town	676	703	709
Combine September Septem	Oconto Falls city			1, 914	Frankfort town	772	750		Nelsonville village			187
Rivertew town. 9243 271	Oconto Falls town	909	855	829					New Hope town 22 Park Ridge village 22		809	971
Springer town		822	795	901	Pepin village	754	603	555	Pine Grove town	668		751
Silies town			924	1,077	Stockholm town	344			Plover town 28			1,369
String Village	Stiles town		738	836	Weterville town	1.305	1, 293	1. 203	Sharon town	1, 579		2, 257
Under hill town			421 386	294 323	Waubeek town		125	146	Stevens Point city 28	15, 777	13,623	11, 371
Wheeler town			825	960	Ti Ct-	01 471	91 049	91 889	Stockton town	1,584	1,679	1,947
Compact March Ma	Wheeler town	360	411	320	Pierce County	21, 111			Price County	18, 467	17, 284	18, 517
Oneida County	Menominee Indian Reserva-	288	269	328	Bay City village	299			Gata-ha tarm	491	207	596
Cassian town	'		45 000	40.000	Diamond Bluff town		432					020
Cassent town. 662 530 416 Elmwood village. 828 737 682 Emery town. 609 631 738 Crescent town. 662 530 416 Elmwood village. 828 737 682 Emery town. 609 631 738 Enterprise town. 227 193 176 Gilman town. 956 1,002 1,051 Finalbeau town. 957 7713 Crescent town. 147 132 167 Finalbeau town. 310 2772 282 Little Rice town. 193 83 163 Sale town. 147 132 167 Harckett town. 310 2772 282 Little Rice town. 193 83 163 Sale town. 193 83 163 Sale town. 193 83 163 Sale town. 194 194 Sale town. 197 975 997 Harmony town. 365 242 307 Lynne town. 252 192 385 Maiden Rock town. 903 900 1,083 Kennan town. 365 242 307 Marcell town. 194 194 Marcell town. 903 900 1,083 Kennan town. 577 577 518 469 Monico town. 498 368 407 Marcell town. 903 900 1,083 Kennan town. 577 577 518 469 Monico town. 498 368 407 Marcell town. 903 900 1,083 Kennan town. 577 577 518 Marcell town. 903 900 1,083 Kennan town. 577 577 518 Marcell town. 903 900 1,083 Kennan town. 577 577 518 Marcell town. 903 907 Marcell town. 903 907 Marcell town. 903 907 Knox town. 1,070 1,044 Marcell town. 146 88 201 Marcell town. 904 Marcell town. 146 188 Marcell town. 905 Marcell town. 146 Marcell town. 905 Marcell town. 905 Marcell town. 146 Marcell town. 905 Marcell town. 905 Marcell town. 907 Marcell town. 908 Marcell town. 908 Marcell town. 908 Marcell town. 909 Marcell town	Oneida County	18, 938	15, 899	13, 996	Ellsworth town	1, 144	1, 233	1, 139	Eisenstein town	818	771	
Crescent town	Cassian town				Ellsworth village	1,340	1, 124	1, 043	Elk town		631	
Lake Tornahawk town 23	Crescent town		530		El Paso town		946	1,001	Fifield town	958	835	
Lake Tomahawk town 3	Enterprise town	324 227	193	176	Gilman town	956	1,002	1, 051	Flambeau town			
Little Rice town 193 99 987 778 Lynne town 252 192 388 Maiden Rock town 990 960 1, 083 Minocqua town 1, 1, 259 987 778 Minocqua town 988 960 1, 083 Minocqua town 998 967 1, 124 Minocqua town 998 960 1, 083 Minocqua town 998 967 1, 124 Minocqua town 998 960 1, 083 Minocqua town 998 967 1, 125 Minocqua town 998 967 1, 126 Minocqua town 968 987 1, 124 Minocqua town	Lake Tomahawk town 22	345	274		Hartland town	147			Hackett town		242	307
Martical town	Little Rice town			153	Maiden Rock town	917	975	997	Harmony town	361	318	363
Monico town			987	778			311	1 083	Hill town		456 518	481
Pelican town	Monico town			407	Oak Grove town		681	757	Kennan village	256	194	319
Pine Lake town					Plum City village	368			Knox town	903		
Princ Lake town Start	Piehl town	146	188	211	Prescott city Pierce Co	2 516	2 102		Lake town	1,079	1,044	1, 144
Schoepke town 514 515 649 River Falls town 900 977 1, 123 Prentice town 694 554 738 Stella town 508 507 568 Salem town 745 788 919 Spirit town 546 497 636 Woodboro town 169 170 147 Spring Lake town 859 838 853 Worcester town 1, 362 1, 267 1, 374 Woodruff town 686 454 371 Trenton town 1, 011 863 800 Racine County 94, 047 90, 217 78, 961 Outagamie County 70, 032 62, 790 55, 113 Union town 1, 133 1, 183 1, 281 Union town 1, 1257 999 1, 133 Palack Creek village 449 449 441 4, 114 3, 628 Salem town 1, 1, 163 1, 264 Salem town 1, 1, 163 1, 264 Salem town 1, 1, 163 1, 264 Salem town 1, 1, 184 1, 184 1, 184 1, 184 1, 185 Spring Valley village 978 860 988 878 878 Worcester town 1, 1, 362 1, 267 1, 374 Spring Valley village 978 860 978 860 878 Worcester town 1, 1, 362 1, 267 1, 374 Spring Valley village 978 860 978 860 878 Worcester town 1, 1, 362 1, 267 1, 374 Spring Valley village 978 860 878 860 878 860 Worcester town 1, 362 1, 267 1, 374 Spring Valley village 978 1, 1024 1, 1027 Burlington city 4, 414 4, 114 3, 628 Salem County 984, 047 90, 217 78, 961 Union town 1, 1, 183 1, 281 Union town 1, 1, 183 1, 281 Union town 1, 1, 183 1, 281 Union town 1, 1,	Pine Lake town	829	435	333	In St. Croix Co	290	261	216	Park Falls city	3 252	3,036	2,676
Three Lakes town	Rhinelander city	8, 501	515	649	Total	2,800	2,363	2, 273	Phillips city	1,915		1,973
Three Lakes town	Stella town	195	142		River Falls town		979	962	Prentice town	452	437	
Voodruif town		508		568	Salem town	745	788	919	Spirit town	UPU	497	636
Outagamie County 70, 032 62, 790 55, 113 Trenton town 1, 133 1, 1, 133 1, 1, 133 1, 1, 133 1, 1, 133 1, 1, 133 1, 1, 133 1, 1, 133 1, 1, 133 1, 1, 133 1, 1, 1, 133 1, 1, 1, 133 1, 1, 1, 134 1, 1, 1, 1, 1, 1, 1, 1, 1, 1, 1, 1, 1,			170	147	Spring Lake town	859	838	853	Worcester town	1,362	1, 267	1,374
Appleton city 28, 436 25, 267 19, 561 8ear Creek village 409 411 337 Polk County 28, 197 28, 197 28, 567 28, 870 Caledonia town 4, 019 3, 031 3, 479 Black Creek village 542 526 516 Alden town 1, 1, 193 1, 434 1, 474 Mount Pleasant town 24 6, 760 5, 379 4, 070 Bluck Creek village 5572 653 Amery city 1, 461 1, 584 1, 203 Norway town 1, 354 1, 044 888 Bovina town 1, 1, 219 1, 104 1, 875 Apple River town 728 645 677 Racine city 24 67, 195 67, 542 88, 593 Buchanan town 1, 1, 211 1, 213 1, 303 Balsam Lake town 764 759 678 Raymond town 1, 1, 569 1, 568 Center town 1, 1, 68 1, 1, 68 1, 1, 68 1, 1, 68 1, 1, 68 1, 1, 68 1, 1, 68 1, 1, 68 1, 1, 1, 1, 1, 1, 1, 1, 1, 1, 1, 1, 1,			454	371	Trenton town	1. 011	863		Racine County	94, 047	90, 217	78, 961
Appleton city 28, 436 25, 267 19, 561 8ear Creek village 409 411 337 Polk County 28, 197 28, 197 28, 567 28, 870 Caledonia town 4, 019 3, 031 3, 479 Black Creek village 542 526 516 Alden town 1, 1, 193 1, 434 1, 474 Mount Pleasant town 24 6, 760 5, 379 4, 070 Bluck Creek village 5572 653 Amery city 1, 461 1, 584 1, 203 Norway town 1, 354 1, 044 888 Bovina town 1, 1, 219 1, 104 1, 875 Apple River town 728 645 677 Racine city 24 67, 195 67, 542 88, 593 Buchanan town 1, 1, 211 1, 213 1, 303 Balsam Lake town 764 759 678 Raymond town 1, 1, 569 1, 568 Center town 1, 1, 68 1, 1, 68 1, 1, 68 1, 1, 68 1, 1, 68 1, 1, 68 1, 1, 68 1, 1, 68 1, 1, 1, 1, 1, 1, 1, 1, 1, 1, 1, 1, 1,	Outo comio Countr	70 092	62.790	55, 113	Trimbelle town	1, 133	1, 183	1, 281		4 414	4 114	2 606
Appleton city	Outagamie County	10,002			Union town	978	1,024	1,027	Burlington city	1 257	999	1.133
Bear Creek village	Appleton city	28, 436	25, 267	19, 561	Polk County	26, 197	26, 567	26, 870	Caledonia town	4, 019	3,031	3, 479
Black Creek Village -0.042			843	950					Dover town	1,782	1,473	1, 100
$ \begin{array}{c ccccccccccccccccccccccccccccccccccc$		542	526	516	Alden town	1, 193	1, 434	1, 474	Norway town	1.354	1.044	888
Center town	Bovina town	655	572	653	Amery city	728	645	677	Racine city 24	67, 195	67, 542	58, 593
Cicero town 1, 168 1, 088 1, 264 Balsam Lake village 452 315 316 Rochester village 288 246 220 Combined Locks village 625 545	Center town	1, 219	1, 213	1,303	Balsam Lake town	764	759	678	Raymond town	1,549	1,598	1, 458
Combined Locks village	Cicero town	1, 168	1, 098	1, 264	Balsam Lake village	452		743	Rochester village	288	246	220
Date form 1, 108 \$89 1,020 Bone Lake town 649 656 693 Union Grove Village 919 861 862 863 Union Grove Village 919 861 863 864 865 86	Combined Locks village	625	545	1.154	Black Brook town	833	875	991	Sturtevant village		746	564
Ellington town 1, 229 1, 145 1, 231 Centuria village 411 435 388 Wateriord village 786 739 668 Freedom town 1, 493 1, 450 1, 570 Clam Falls town 725 731 640 Wateriord village 786 739 668 Freedom town 748 870 946 Vorkville town 1, 254 1, 182 1, 133	Deer Creek town	1,008	899	1, 020	Bone Lake town	649	656	693	Union Grove village		919	861
Freedom town 1, 485 1, 400 1, 570 Olan Tale William 1, 254 1, 182 1, 183 748 870 946 Yorkville town 1, 254 1, 182 1, 183	Ellington town		1.145	1, 231	Clam Falls town		435 731		Waterford village	786	739	668
	Freedom town	1, 493 3, 814	2 741	1,570 2,018	Clayton town	748	870		Yorkville town	1, 254	1,182	1, 133

²¹ Oconto.—Total for Menominee Indian Reservation, included in Oconto and Shawano Counties: 2,753 in 1940; 2,493 in 1930; 2,335 in 1920.

22 ONEIDA.—Lake Tomahawk town returned in 1930 as Tomahawk Lake.

23 PORTAGE.—County totals for 1830 and 1920 include population (326 in 1930; 316 in 1920) of Plover village, annexed to Plover town in 1931. Parts of Hull town annexed to Stevens Point city in 1935 and 1936; and Park Ridge village incorporated from part of Hull town in 1938.

24 RACINE.—Part of Mount Pleasant town annexed to Racine city in 1931.

TABLE 4.—POPULATION OF COUNTIES BY MINOR CIVIL DIVISIONS: 1920 TO 1940 —Continued

	1	1			verrone I	T				i	
MINOR CIVIL DIVISION	1940	1930	1920	MINOR CIVIL DIVISION	1940	1930	1920	MINOR CIVIL DIVISION	1940	1930	1920
Richland County	20, 381	19, 525	19, 823	St. Croix County—Con. Emerald town	766	869	910	Shawano County—Con. Bowler village	315	318	
Akan town Bloom town	870 993	884 1,055		Erin Prairie town Forest town	447 807	516 841	524 789	Cecil village Eland village	270	356 319	379 344
Boaz village 25	230 1,067			Glenwood city Glenwood town	811 890	771 1,037	779 1,062	Tairdanks town	735	785	953
Buena Vista town Cazenovia village	370	994 466	488	Hammond town	711	744	738	Germania town Grant town	456 1,099	471 1, 155	489 1, 202
Dayton town 25 Eagle town	836 901	1,048 960	1,007 929	Hammond village Hudson city	467 2,987	395 2,725	368 3,014	Green Valley town	1, 183 295	1, 264 310	1, 341 309
Forest town	670 988	710 1, 115	668	Hudson town	426 561	490 617	500 655	Hartland town	939	.943	1,082
Henrietta town 25 Ithaca town	842	901	893	New Richmond city	2,388	2, 112	2,248	Herman town Hutchins town	1,043 699	967 678	1, 010 833
Lone Rock village	502 768	424 794	453 844	North Hudson village Pleasant Valley town	595 343	625 301	586 320	Lessor town Maple Grove town	977 1,376	1, 137 1, 416	1, 308 1, 494
Orion town	756 1, 214	733 1,050	764 1,029	Richmond town	572	602	612	Mattoon village	524	508	666
Richland town	4,364	3,632	3,409	River Falls city, in St. Croix Co	290	261	216	Morris town Navarino town	717 543	673 426	659 398
Richwood town Rockbridge town	1, 045 807	1,087 834	1, 129 901	11 Total	2,516 2,806	2, 102 2, 363	2,057 2,273	Pella town Red Springs town	874 906	937 889	1, 016
Sylvan town Viola village, in Richland	840	803	831	Rush River town	419 718	509 752	524 854	Richmond town	1,061	1,062	1, 050
U0	539	430	- 551	Somerset town	854	1,087	1,102	Seneca town Shawano city	5, 565 794	700 4, 188	3,544
In Vernon Co Total	286 825	269 699	307 858	Somerset village	476 984	480	406 1,158	Washington town	794 827	831 934	748 1,012
Westford town	827 836	696 909	747	Stanton townStar Prairie town	603 917	632 904	618 928	Waukechon town	877 893	956	1,002
Willow town Yuba village ²⁵	116			Star Prairie village	250	250	265	Wittenberg town	971	570 1,014	1,013
Rock County	80, 173	74, 206	86, 150	Troy town Warren town	589 787	677 862	635 847	Wittenberg village Menominee Indian Reser-	900 2,465	863 2, 224	854 2,007
Avon town	583	577	592	Wilson village	188 408	200 403	222 298	vation (part) 18	-,		-100
Beloit city	25, 365	23, 611	21, 284					Sheboygan County	76, 221	71, 235	59, 913
Beloit town Bradford town	3, 369 895	2, 646 835	803	Sauk County	33,700	32, 030	32, 548	Adell village	313	262	246
Center town	874 871	869 927	849 911	Ableman village	395 6,415	470 5, 545	542 5, 538	Cascade village Cedar Grove village	358 907	286 814	362 654
Clinton village	903	902	938	Baraboo city 26	1,416	1, 298	1,263	I KIKhart Lake village	571	571	527
Edgerton city Evansville city Footville village	2, 321	2, 269	2, 688 2, 209	Dellona town	837 508	962	871 528	Glenbeulah village Greenbush town	357 1,152	284 1,238	298 1, 254
Footville village Fulton town	1, 210	358 1, 117	351 1,082	Delton town Excelsior town	996 782	878 694	852 765	Herman town Holland town	1, 932 2, 010	1,798 1,879	1, 804 1, 958
Harmony town		1, 355 21, 628	1, 104	Fairfield town	560	505	606	Kohler village	1,789	1,748	403
Janesville city Janesville town	1,600	1,240	1, 120	Franklin town Freedom town	1,015 660	1,086 721	1,002 741	Lima town	1, 784 1, 032	1,629 930	1, 640 1, 329
Johnstown town La Prairie town	774 833	832 842	861 780	Greenfield town Honey Creek town	675	700 933	769 918	Mitchell town Mosel town	822 830	794 748	893 783
Lima town	873 694	907 725	942 769	Ironton town	880 788	900	935	Oostburg village	742	671	497
Magnolia town Milton town	1.835	1.727	1,761	Ironton village La Valle town	213 880	184 918	109 985	Plymouth city Plymouth town	4, 170 1, 459	3, 882 1, 368	3, 415 1, 328
Milton village Newark town	1, 266 797	1, 128 739	834 810	La Valle village Lime Ridge village	408 197	415	447 256	Random Lake village Rhine town	613 1,169	576 1, 126	479 1, 149
Orfordville village Plymouth town	510 902	502 940	496 970	Loganville village	236 519	230 228	265	Purceall town	126	409	472
Porter town	823	859	937	Merrimac town	234	490 250	512 270	Scott town Sheboygan city ¹⁰ Sheboygan town ²⁰ Sheboygan Falls city Sheboygan Falls city	1, 179 40, 638	1, 223 39, 251	1, 295 30, 955
Rock town Spring Valley town	1, 454 788	1,062 745	787 798	North Freedom village Plain village	547 405	554 331	621 324	Sheboygan town 29 Sheboygan Falls city	4, 328 3, 395	2, 830 2, 934	2, 238 2, 002
Turtle town	1,516 919	1,076 882	1,009 883	Prairie du Sac town	516	487	444	Duedoverh Pans lown	1,660 988	1, 519	1,691
Union town				Prairie du Sac village Reedsburg city	1,001 3,608	949 2,967	866 2,997	Sherman town	324	315	1, 197
Rusk County	17, 737	16, 081	16, 403	Reedsburg town	1, 167 1, 325	1, 149 1, 137	1, 185 1, 162	Wilson town	1, 263	1,062	1,044
Atlanta town Big Bend town	796 583	614 459	747 622	Spring Green town Spring Green village	682	545 779	595	Taylor County		17, 685	18, 045
Big Falls town	583 148 596	459 79 548	90 561	Sumpter town	868 592	623	690 626	Aurora town Browning town	637 709	554 630	484 685
Bruce village Cedar Rapids town	80	74	174	Troy town Washington town	974 1,035	1,002 1,054	934 1,062	Chelsea town Cleveland town	681 511	642 408	634 559
Conrath village Dewey town	128 496	97 526	145 429	Westfield town	808 666	815 770	927 810	Deer Creek town	1,053	986	962
Flambeau town	904 140	900 137	972 174	Woodland town	892	951	1, 041	Ford town Gilman village	440	302 414	265 522
Glen Flora village Grant town	1,049	1,014	954	Sawyer County	11,540	27 8, 878	8, 243	Greenwood town	520 841	454 706	471 627
Grow town Hawkins town	619 344	620 305	521 694	Bass Lake town	736	509	204	Grover town	385	.224	357 483
Hawkins village Hubbard town	496 248	372 167	243	Couderay town	521	599	742	Hammel town Holway town	593 896	502 699	483 528
Ingram village	174	153	124	Couderay village Draper town	189 608	171 579	264	Jump River town Little Black town	623 1, 426	411 1,341	1. 485
Ladysmith city Lawrence town	3, 671 329 891	3, 493 265	3, 581 114	Edgewater town Exeland village	276 194	219 196	162 211	Lublin village	148	159	1, 435 209
Marshall town Murry town	891 542	825 494	616 585	Hayward city Hayward town	1.571	1, 207	1,302	McKinley town Maplehurst town	658 554	471 341	650 349
Richland town	284	155	113	Hunter town	1,345 387 629	690 320	807 213	Medford city	2, 361 1, 593	1, 918 1, 469	1, 881 1, 693
Rusk town Sheldon village	575 199	633 161	700 123	Lenroot town Meadow Brook town	629 316	508 290	544 374	Molitor town	212 472	227	238
South Fork town Strickland town	277 580	318 567	290 573	Meteor town Ojibwa town	294 309	248 293	208	Pershing town Rib Lake town	879	299 876	1, 018
Stubbs town	812	769	831	Radisson town	870	617	} 520	Rib Lake village Roosevelt town	1,042 1,022	1, 180 1, 242	1, 018 1, 020 1, 416
Thornapple town Tony village	694 186	637 160	658 216	Round Lake town	499 675	406 414	407 850	Taft town Westboro town	548 913	447 783	457 1, 104
True town Washington town	480 323	433 205	467 240	Spider Lake town	248 455	208 352	609	Trempealeau County	24, 381	23, 910	24, 506
Weyerhauser village	298	321	368	Winter town 27	1,418	915	826	T			
Wilkinson town Willard town	148 459	85 360	371	Shawano County	35, 378	33, 516	33, 975	Albion town Arcadia city	725 1, 830	779 1, 499	830 1, 418
Wilson town	188	135	107	Almon town	781	857	1, 151	Arcadia town Blair village	2, 302 856	2, 323 702	1, 418 2, 585 657
St. Croix County	24, 842	25, 455	26, 106	Angelica town	1, 463 587	1,573	1,647	Burnside town	894	883	913
Baldwin town	1,057	1,067	1, 175	Aniwa town Aniwa village	283	587 296	644 250	Caledonia town Chimney Rock town	330 860	310 900	981
Baldwin village	918 932	808 981	666 1, 120	Bartelme town	530 1,321	260 1, 197	379 1, 166	Dodge town Eleva village	543 406	592 357	604 379
Cylon town Deer Park village	619	729 187	812	Birnamwood town	822 556	761	848	Ettrick town	1, 991	2, 083 1, 357 1, 069	981 604 379 2, 303 1, 479
Eau Galle town	859	910	233 922	Bonduel village	556 661	557 534	651 504	Gale townGalesville village	1, 450 1, 147	1,069	952
	incorno	rated fr	om nart of	Dayton town in 1939, and Yub							

Table 4.—POPULATION OF COUNTIES BY MINOR CIVIL DIVISIONS: 1920 TO 1940—Continued

											
MINOR CIVIL DIVISION	1940	1930	1920	MINOR CIVIL DIVISION	1940	1930	1920	MINOR CIVII. DIVISION	1940	1930	1920
Trempealeau County-Con.				Walworth County-Con.				Waukesha County-Con.			
Hale town	1, 448 1, 036	1,604 866	1,697 805	Spring Prairie town Sugar Creek town	921 896	980 867	946 876	Wales village	170 19, 242	132 17, 176	12, 558
Independence village Lincoln town	746	755	789	Troy town	842	857	888	Waukesha city 33 Waukesha town 23	1, 540	1, 162	958
Osseo village Pigeon town	1, 105 1, 067	933 1, 132	802 1, 194	Walworth town	917 875	876 920	1, 255 757	Waupaca County	84, 614	#33,513	4 34, 200
Preston town	1,379 672	1, 519 725	1, 583 743	Whitewater city Whitewater town	3,689 661	3, 465 674	3, 215 687	Bear Creek town	986	1,045	1, 158
Sumner town Trempealeau town	1,001	985	982	Williams Bay village	717	630	436	Big Falls village	187 696	178 696	793
Trempealeau village	527 1,031	541 1,081	536 1,099	Washburn County	12,496	11, 103	11, 377	Caledonia townClintonville city	4, 134	3, 572	3, 275 768
Unity town Whitehall village	1, 035	915	851	Barronett town		521	653	Dayton town	716 863	658 919	1,019
Vernon County *0	29, 940	8028,537	29, 252	Bashaw town	681	690	718	Embarrass village	335	256 1,554	296 1,644
Bergen town	707	795	819	Bass Lake town Beaver Brook town	295 513	208 432	252 455	Farmington town	1,819 411	387	434
Chaseburg village	258 1,039	218		Birchwood town	339 531	268 565	643	Fremont village	437 637	416 723	374 763
Christiana townClinton town	1,039	1, 122 1, 204	1, 312 1, 211	Birchwood village Brooklyn town	349	268	267	Helvetia town	515 672	548 752	608 779
Coon town Coon Valley village	995 469	1,050	1, 162 369	Casey town	165 249	134 141	148 184	Iola town	746	763	843
De Soto village, in Vernon				Crystal town	355. 560	315 435	409 430	Larrabee town Lebanon town	1, 142 854	1, 186 864	1, 283 817
In Crawford Co	288 112	246 76	236 63	Evergreen town Frog Creek town	266	299	258	Lind town	843 1,034	835 1,077	867 1,038
Forest town	400 1,029	322 1, 171	299 1, 121	Gull Lake town Long Lake town	179 408	182 402	184 362	Lind town Little Wolf town 34 Manawa village	791	711	727
Franklin town	1, 320	1, 282	1,296	Madge town	283 396	270 225	229 309	Marion village	1,034 852	992 893	875 933
Genoa town 30 Genoa village 30	739 339	912	911	Minong town	308	292	230	Matteson town Mukwa town 34 New London city, in Wau-	814	698	749
Greenwood town Hamburg town	762 727	755 763	851 1,092	Sarona town Shell Lake village	487 872	467 826	534 920	paca Co	3,671	3, 527	3, 568 1, 099
Harmony town	893	840	892	Spooner city	2, 639 358	2, 426 281	2, 293 243	paca Co In Outagamie Co	1,154 4,825	1, 184 4, 661	1,099 4,667
Hillsboro city 30 Hillsboro town	1, 146 946	972 948	950 1,019	Spring Brook town	452	404	520	Ogdensburg village	207	176	237
Jefferson town	1, 256 823	1, 295 845	1,450 853	Stinnett town	266 393	267 267	243 344	Royalton town 34	1, 216 727	925 717	784
Kickapoo town La Farge village	921	756	788	Trego town	637	518	549	Scandinavia town	718 295	761 350	871 373
Liberty townOntario village 30Readstown village	414 533	416 433	431 311	Washington County	28,430	26, 551	25, 713	Union town Waupaca city	962	1,039	1,033
Readstown village	584 823	544 756	546 838	Addison town	1,629	1,616	1, 587	Waupaca city Waupaca town	3,458 758	3, 131 848	2, 839 875
Stark townSterling town	1,085	993	1, 137	Barton town	848	782	1, 336	Weyauwega city 34	1, 173 488	1,067 536	938 541
Stoddard village	368 710	316 715	305 816	Barton village	900 955	811 916	1,081	Waupaca town Weyauwega city 34 Weyauwega town Wyoming town	423	409	765
Union town Viola village, in Vernon Co.	286	269	307 551	Farmington townGermantown town	1,251 1,626	1, 247 1, 544	1, 081 1, 193 1, 844	Waushara County	14, 268	14, 427	16, 712
In Richland Co Total	539 825	430 699	858	Germantown village	292	255			822	851	912
Viroqua city Viroqua town	3, 549 1, 766	2, 792 1, 751	2, 574 1, 774	Hartford city Hartford town	3, 910 1, 239	3, 754 1, 222	4, 515 1, 231	Aurora town Berlin city, in Waushara Co.	82	24	44
Webster town	1,061	1,079	1,095	Jackson town Jackson village	1,244 302	1, 126 227	1, 231	In Green Lake Co Total	4, 215 4, 247	4, 082 4, 106	4, 356 4, 400
Westby city Wheatland town	1, 438	1, 366 631	1, 228 633	Kewaskum town	736	730	765	Bloomfield town	882 387	935 693	1,022
Whitestown town	942	943	925	Kewaskum village	880 1,224	799 1, 294	707 1,162	Coloma town 35 Coloma village 35	308		
Vilas County	8, 894	7, 294	31 5, 649	Richfield town	1,564 775	1,487 760	1, 467 730	Dakota town Deerfield town	894 455	409 541	458 703
Arbor Vitae town	521	295	659	Trenton town	1.499	1,304	1,348	Hancock town	470 481	439 420	559 443
Boulder Junction town Cloverland town	366 210	263 155		Wayne town West Bend city	1,055 5,452	1,066 4,760	1, 150 3, 378 758	Hancock village	592	521	687
Conover town	472	384	362	West Bend town	1,049	851	758	Lohrville village	191 684	262 642	245 772
Eagle River city 31Flambeau town	1, 491 1, 133	1, 386 820	672 59	Waukesha County	62,744	52, 358	42, 612	Mount Morris town	471 448	479 506	607 584
Lincoln townPhelps town	911 1,614	809 1, 238	632 1,131	Big Bend village	298	309		Oasis townPlainfield town	482	520	639
Plum Lake town	302	272	983	Brookfield town Butler village 38	4, 196 778	2, 547 703	1, 973 564	Plainfield village Poysippi town	571 862	537 878	580 1, 019
Presque Isle town St. Germain town 31	344 286 180	539 206	219	Chenequa village	288	339	! !	Redgranite village	857 454	977 436	1,012 521
Spider Lake townState Line town	180 440	107 302	75	Delafield town Dousman village	272	1,890 256	1,672 235	Rose town	494	529	662
Washington town	380	327	345	Eagle townEagle village	742 391	718 392	683 394	Saxeville townSpringwater town	619 387	615 426	743 544
Winchester town	244	191		Genesee town	1 1.484	1,350	1, 296	Warren town	676	697 534	800 657
Walworth County	33, 103	81, 058	29, 327	Hartland village Lac La Belle village 33	998	945	800	Wautoma town Wautoma village	1, 180	1,044	1,046
Bloomfield town	971	735	725	Lannon village	378 1,158	434 1, 104	1 540	Wild Rose village	559	512	576 63, 897
Darien town Delayan city	1, 358 3, 444	1, 220 3, 301	1, 146 3, 016 925	Lisbon town Menomonee town Menomonee Falls village	2, 205 1, 469	1,936	1, 540 2, 175	Winnebago County	80, 507	76,622	00, 887
Delavan town	1,377	1,065	925 838	Marton town	1.426	1, 291	1,019 1,642	Algoma town	. 861	748	666
East Troy townEast Troy village	925	800	773	Merton village Mukwonago town Mukwonago village	1, 426 254 801	1,317 232 833	808	Clayton town Menasha city	. 1, 160	1,068 9,062	7, 214
Elkhorn city	2, 382	2, 340	1, 991	Mukwonago village	855	846	697	Menasha town	. 1, 235	893	902 666 1,084 7,214 676 7,171 587 986
Village 32	461	385	1 152	Muskego town New Berlin town North Prairie village	2, 495 3, 034	1,576 2,197	1, 294 1, 642	Neenah city Neenah town	10, 645 1, 262 977	9, 151 776	587
Geneva townGeneva City village	1, 444 715	683	1, 153 656	North Prairie village	375	292	263	Nekimi town		957 791	986 795
Lafayette town La Grange town	814 757	827 769	851	Oconomowoe city	0.002	4, 190 1, 747	3,301 1,368	Nepeuskun town	1.020	954	966
Lake Geneva city	3, 238	3,073	2, 632 1, 112 1, 229 624	Ottawa town	675 3, 299	683 1,593	709 1,778	Omro village Oshkosh city Oshkosh town	1, 401 39, 089	40, 108	33, 162
Linn town Lyons town	1,150	1, 220 1, 170 710	1, 229	Pewaukee village	1,352	1,067	800	Oshkosh town	3, 449 579	2,919	1,902
Richmond town	751	710 890	1 894	Octonomowo town of Ottawa town Pewaukee town sa Pewaukee village Summit town Sussex village Vernon town	1,617 548	1, 492 496	1, 208	Poygan town Rushford town	1, 355	1,337	966 1,042 33,162 1,902 577 1,384
Sharon village		733	908	Vernon town	1, 201	1, 113	1, 235	Utica town	, pas		

Solution viliage 1. Siz | 755 | 908 | Vernon town | 1,201 | 1,115 | 1,255 | Utica town | 593 | 1,000 | 852 |

10 Vernon.—County total for 1930 is exclusive of population (103) of that part of Ontario village annexed from Monroe County in 1939. Genoa village incorporated from part of Genoa town in 1935, Hillsboro village incorporated as a city in 1939.

10 Villas.—County total for 1920 includes population (512) of part of Laa du Flambeau Indian Reservation, returned independently. Name of St. Germain town changed from Fermington in 1933. Eagle River village incorporated as a city in 1937.

12 Walworth.—Fontana on Geneva Lake village returned in 1930 as Fontana.

13 Walwesha.—Parts of Pewalkee town annexed to Waukesha city in 1932 and 1934; part of Waukesha town annexed to Waukesha city in 1936. Lac La Belle village incorporated from part of Oconomowoc town in 1930. Name of Butler village changed from New Butler in 1930.

14 Walfaca.—County totals for 1930 and 1920 include population (304 in 1930; 334 in 1920) of Royalton village, annexed to Little Wolf, Mukwa, and Royalton towns in 1935. Weyauwega village incorporated as a city in 1939.

18 Waushara.—Coloma village incorporated from part of Coloma town in 1938.

TABLE 4.—POPULATION OF COUNTIES BY MINOR CIVIL DIVISIONS: 1920 TO 1940—Continued

MINOR CIVIL DIVISION	1949	1930	1920	MINOR CIVIL DIVISION	1940	1930	1920	MINOR CIVIL DIVISION	1940	1930	1920
Winnebago County—Con. Vinland town Winchester town Winneconne town Winneconne village. Wolf River town Wood County Arpin town Auburndale town Auburndale village. Biron village Cameron town	944 628 931 744 44,465 1,154 986 342	885 923 578 821 757 37, 865 1, 183 1, 002 294 380 254	866 922 616 745 772 34, 643 1, 144 1, 058 334 286 282	Wood County—Continued. Cary town. Cranmoor town. Dexter town. Grand Rapids town. Hansen town. Hiles town. Lincoln town. Marshfield city. Marshfield town. Milladore town. Milladore town. Milladore village 36. Nekoosa city.	972 202 1, 256 10, 359 767 962 226	362 197 331 1,054 885 181 1,313 8,778 907 1,269 2,005 508	336 121 349 825 1,035 220 1,312 7,394 893 1,296	Wood County—Continued. Port Edwards town. Port Edwards village. Reminpton town Richfield town Rock town. Rudolph town Saratoga town Seneca town Sherry town Sigel town Wisconsin Rapids city Wood town.	1, 192 420 920 771 1, 030 932 472 767 1, 204	592 988 316 1,010 658 1,065 607 433 741 1,205 8,726 621	548 755 398 954 760 1, 092 574 429 719 1, 427 7, 243

³⁶ Wood.—Milladore village incorporated from part of Milladore town in 1933.

Incorporated places.—Table 5 shows the population in 1940 and 1930 of the incorporated places (cities and villages) in Wisconsin. In this table the places are arranged in alphabetical order, each followed by the

name of the county in which it is located. In table 6 the population of the cities of 5,000 or more that are subdivided into wards is shown by wards.

TABLE 5.—POPULATION OF INCORPORATED PLACES: 1940 AND 1930

[The population of these places in 1920 is given in table 4. Places marked with an asterisk (*) were classified as urban in 1940]

CITY OR VILLAGE	County	1940	1930	CITY OR VILLAGE	County	1940	1930	CITY OR VILLAGE	County	1940	1930
AbbotsfordAblemanAdamsAdell.	{Clark {Marathon Sauk Adams Sheboygan	920 395 1,310 313	781 470 1, 231 262	Blue Mounds Blue River Boaz Bonduel Boscobel	Dane Grant Richland Shawano Grant	196 381 230 661 2,008	182 346 	Cottage Grove Couderay Crandon Cross Plains Cuba City	Dane Sawyer Forest Dane Grant	310 189 2,000 374 1,259	261 171 1,679 302 1,157
Algoma*AlmaAlma CenterAlmond	Kewaunee Buffalo Jackson Portage	741 2,652 1,139 431 449	728 2, 202 1, 009 383 449	BowlerBoycevilleBoydBrandonBrillion	ShawanoDunnChippewaFond du LacCalumet	315 533 618 708 1, 200	318 573 540 646 1, 167	Cudahy* Cumberland Curtiss Dallas Dane	Milwaukee Barron Clark Barron Dane	10, 561 1, 539 171 436 301	10, 631 1, 532 164 428 280
Amery	PolkPortageShawanoLanglade	1, 239 1, 461 611 197 283 9, 495	1, 044 1, 354 577 210 296 8, 610	Brodhead Brokaw Brooklyn Browntown Bruce	Green Marathon {Dane Green Green Rusk	1,750 477 } 449 271 596	1, 533 514 406 291 548	Darlington Deerfield Deer Park De Forest Delayan*	Lafayette Dane St. Croix Dane Walworth	2,002 611 203 598 3,444	1, 764 501 187 540 3, 301
Appleton* Arcadia Arena Argyle Ashland*	Outagamie	28, 436 1, 830 278 735 11, 101	25, 267 1, 499 273 692 10, 622	Buffalo Burlington* Butler ¹ Butternut Cable	Buffalo Racine Waukesha Ashland Bayfield	293 4, 414 778 669 314	261 4, 114 703 604 240	Denmark De Pere* De Soto Dodgeville Dorchester.	Brown Brown (Crawford Vernon Lowa Clark	864 6, 373 400 2, 269 456	779 5, 521 322 1, 937 400
AthensAuburndaleAugustaAvocaBagley	Marathon Wood Eau Claire Iowa Grant	856 342 1,519 417 293	935 294 1, 359 342 284	CadottCambriaCambridgeCameronCampbellsport	Chippewa Columbia Dane Barron Fond du Lac	676 688 577 807 1, 094	631 671 500 760 789	Dousman	Waukesha Dunn Columbia Polk Pepin	272 308 253 294 1,858	256 302 238 285 1,590
Baldwin_ Balsam Lake Bangor Baraboo* Barneveld	St. Croix	918 452 847 6, 415 358	808 315 835 5, 545 301	Camp Douglas Cascade Casco Cashton Cassville	Juneau	445 358 292 706 956	438 286 246 680 875	Eagle_ Eagle River Eastman_ East Troy Eau Claire*	Waukesha Vilas Crawford Walworth Eau Claire	391 1,491 348 925 30,745	392 1,386 271 800 26,287
Barron Barton Bay City Bayfield Bear Creek	Barron Washington Pierce Bayfield Outagamie	2, 059 900 299 1, 212 409	1, 863 811 290 1, 195 411	Catawba Cazenovia Cecil Cedarburg Cedar Grove	Price Richland Shawano Ozaukee Sheboygan	290 370 370 2, 245 907	282 466 356 2,055 814	Eden	Fond du Lac Marathon Rock Shawano Marathon	223 694 3, 266 296 249	223 667 2, 906 319 181
Beaver Dam* Belgium Bell Center Belleville Belmont	DodgeOzaukee Crawford Dane Lafayette	10, 356 356 264 594 476	9, 867 268 177 564 452	Centuria Chaseburg Chenequa Chetek Chilton Chippewa Falls*	Polk Vernon Waukesha Barron Calumet Chippewa	411 258 288 1, 227 2, 203 10, 368	435 218 339 1,076 1,945	Eleva_ Elkhart Lake Elkhorn_ Elk Mound Ellsworth	Trempealeau Sheboygan Walworth Dunn Pierce	406 571 2, 382 338 1, 340	357 571 2,340 376 1,124
Beloit*BentonBerlin*Big BendBig Falls	waukesna	25, 365 835 4, 247 298 187	23, 611 869 4, 106 309 178	Clayton Clear Lake Clinton Clintonville* Clyman	Polk Polk Rock Waupaca Dodge	367 676 903 4, 134 230	341 733 902 3, 572 200	Elmwood Elroy Embarrass Ephraim Evansville	Pierce Juneau Waupaca Door Rock	828 1, 850 335 254 2, 321	737 1, 546 256 191 2, 269
Birchwood Birnamwood Biron Black Creek	Washburn Shawano Uodd Outagamie Dane	531 556 475 542 531	565 557 380 526 490	Cobb Cochrane Colby Coleman Colfax	Iowa Buffalo Clark Marathon Marinette Dunn	276 458 903 562 992	276 418 849 407 919	Exeland Fairchild Fairwater Fall Creek Fall River	Sawyer Eau Claire Fond du Lac Eau Claire Columbia	194 639 293 572 425	196 634 301 528 375
Black River Falls* Blair Blanchardville Bloomer Bloomington	Jackson	2, 539 856 662 2, 204 677	1, 950 702 651 1, 865 591	Coloma Columbus* Combined Locks Conrath Coon Valley Cornell	Waushara	308 2,760 625 128 469 1,759	2, 514 545 97 462 1, 510	Fennimore Fenwood Ferryville Fond du Lac* Fontana on Geneva Lake.	Grant	1, 592 156 306 27, 209 461	1, 341 136 266 26, 449 385

¹ Name changed from New Butler in 1930.

Table 5.—POPULATION OF INCORPORATED PLACES: 1940 AND 1930—Continued

[The population of these places in 1920 is given in table 4. Places marked with an asterisk (*) were classified as urban in 1940]

CITY OR VILLAGE	County	1940	1930	CITY OR VILLAGE	County	1940	1930	CITY OR VILLAGE	County	1940	1930
ootville ort Atkinson* ountain City ox Lake ox Point	Rock	459 6, 153 985 1, 016 1, 180	358 5, 793 880 901 474	Livingston Lodi Loganville Lohrville Lomira	Grant Nowa Columbia Sauk Waushara Dodge	520 1,116 236 191 659	485 1,065 228 262 603	Oconto* Oconto Falls Ogdensburg	WaukeshaOconto Oconto Waupaca Douglas	4, 562 5, 362 1, 888 207 201 1, 401	4, 19 5, 03 1, 92 17 16
redericredonia redonia remont riendship alesville	PolkOzaukeeWaupacaAdamsTrempealeau	725 356 437 453 1,147	680 312 416 438 1,069	Lone RockLowellLoyalLublinLuck	RichlandDodge Clark Taylor Polk	502 282 921 148 617	424 288 862 159 560	Omro Onalaska Ontario Oostburg Oregon	La Crosse	1,742 533 742 1,005	1,40 43 67 85
lays Mills	Crawford Vernon Walworth Washington Oconto	737 339 715 292 1,145	579 683 255 1,076	Luxemburg Lyndon Station Lynxville McFarland Madison*	Kewaunee Juneau Crawford Dane Dane	468 354 233 463 67, 447	475 276 230 313 57,899	Osceola Oshkosh* Osseo Owen	Polk Winnebago Trempealeau Clark Marquette	39, 089 1, 105 1, 083 404	40, 10 93 1, 10
ilman Henbeulah Hen Flora Henwood	Taylor Sheboygan Rusk St. Croix Ozaukee	440 357 140 811 1,150	414 284 137 771 1,065	Maiden Rock Manawa Manitowoc* Maple Bluff Marathon	Pierce	291 791 24, 404 862 823	311 711 22, 963 808	PalmyraPardeevillePark Falls*Park Ridge	Jefferson Columbia Price Portage	711 1, 001 3, 252 210	3, 0
Franton Frantsburg Fratiot Fratiot Freen Bay* Freendale* Freen Lake	Clark_ Burnett_ Lafayette Brown Milwaukee Green Lake	874 297 46, 235 2, 527 661	777 287 37, 415	Marinette* Marion Markesan Marshall Marshfield*	Marinette Waupaca Green Lake Dane Wood	14, 183 1, 034 912 447 10, 359	13, 734 992 872 441 8, 778	Pepin Peshtigo Pewaukee Phillips Pittsville	Pepin Marinette Waukesha Price Wood	754 1, 947 1, 352 1, 915 556 405	1, 57 1, 06 1, 90
dreenwood dresham Tammond Tancoek Hartford*	Clark Shawano St. Croix Waushara Washington	776 295 467 481 3, 910	651 310 395 420 3,754	Mason	Bayfield Shawano Juneau Dodge Dane	152 524 2, 621 2, 754 851	153 508 2, 107 2, 521 747	Plain Plainfield Platteville* Plum City Plymouth* Poplar	Sauk	571 4, 762 368 4, 170 462	4, 0 3, 8
Iartland Iatley Haugen Hawkins Hayward	Waukesha Marathon Barron Rusk Sawyer	998 270 268 496 1, 571	945 251 249 372 1, 207	MedfordMellenMelroseMelvinaMenasha*	TaylorAshlandJacksonMonroeWinnebago	2, 361 1, 598 462 135 10, 481	1, 918 1, 629 480 143 9, 062	Portage* Port Edwards Port Washington*_ Potosi	Douglas	7, 016 1, 192 4, 046 506 310	6, 3 9 3, 6
Hazel Green HighlandHilbertHilbertHilsboroHilsboroHilsboroHiston	Grant Iowa Calumet Vernon Jackson	1, 146	601 739 519 972 270	Menomonee Falls Menomonie* Merrill* Merrillan Merrimae	Waukesha Dunn Lincoln Jackson Sauk	1, 469 6, 582 8, 711 591 234	1, 291 5, 595 8, 458 554 250	Pound	Columbia Crawford Sauk	870 4, 622 1, 001 335 452	3, 9
Hollandale Horicon Hortonville Hudson* Hurley*	Iowa Dodge Outagamie St. Croix Iron	290 2, 253 968 2, 987 3, 375	241 2, 214 906 2, 725 3, 264	Merton	Waukesha Dane Wood Polk Rock	254 1, 358 226 469 1, 266	232 983 450 1,128	Prentice	Pierce Green Lake Brown	857 1, 247 979 67, 195	67,
HustisfordHustler	Dodge Juneau Trempealeau Rusk Waupaca	564 167 1, 036 174 746	537 161 866 153 763	Milwaukee* Mineral Point Minong Mondovi Monona	Towa Washburn Buffalo Dane	587, 472 2, 275 308 2, 077 1, 323	578, 249 2, 274 292 1, 623	Randolph Lake Readstown Redgranite	Dodge Sheboygan Vernon Waushara	} 1,146 613 584 857 3,608	1,
ron Ridge ronton ackson anesville* efferson*	Dodge Sauk Washington Rock Jefferson	273 213 302 22, 992 3, 059	260 184 227 21, 628 2, 639	Monroe*	Green Marquette Grant Green Iron	6, 182 1, 138 615 716 1, 700	5, 015 1, 245 554 644 1, 819	Reedsburg* Reedsville Reeseville Rewey Rhinelander*	Dodge Iowa Oneida	729 407 267 8, 501	8,
Johnson Creek Junction City Juneau Kaukauna* Kendall	Outagamie	1,301	457 275 1, 154 6, 581 517	Mosinee	Marathon	1, 361 256 1, 610 264 855	1, 229 256 1, 425 846	Rib Lake	Barron		5, 3,
Kennan Kenosha* Kewaskum Kewaunee* Kiel	Price	48, 765 880 2, 533	194 50, 262 799 2, 409 1, 803	Muscoda Necedah Neenah* Neillsville* Nekoosa	Grant Juneau Winnebago Clark Wood	10, 645 2, 562 2, 212	761 9, 151 2, 118 2, 005	Rio Ripon* River Falls* Rochester	Fond du Lac {Pierce St. Croix Milwaukee	4, 566 2, 806	3,
Kimberly* Kingston Knapp Kohler Lac La Belle	Outagamie Green Lake	2, 618 295 436 1, 789	2, 256 270 424 1, 748	Nelsonville Neosho Neshkoro New Auburn	Portage	255 301 398 1,068	262 342 376 1,010	Rockdale Rockland Rosendale Rosholt Rothschild	Fond du Lac	171 317 523	
La Crosse* La Crosse* Ladysmith* La Farge Lake Geneva* Lake Mills	La Crosse Rusk Vernon Walworth	42,707 3,671 921 3,238	39, 614 3, 493 756 3, 073 2, 007	New Holstein New Lisbon New London*	Calumet Juneau (Outagamie Waupaca	1, 502 1, 215 } 4, 825	1, 274 1, 076 4, 661	St. Cloud St. Croix Falls Sauk City Saukville Scandinavia	_ Sauk	1, 007 1, 325 431 295	1
Lake Wills Lake Nebagamon_ Lancaster* Lannon La Valle	Douglas	357 2, 963 378	367 2, 432 434 415	New Richmond Niagara North Fond du Lac. North Freedom	Sauk	2, 266 2, 083 547	2, 033 2, 244 554	Schofield Seymour Sharon Shawano*	Walworth Shawano	1, 365 812 5, 565	4
Lena Lime Ridge Linden Little Chute*	Oconto	197 461	413 230 498 2, 833	North Hudson North Prairie Norwalk Oakfield	Waukesha Monroe	375 551	292 565	Sheboygan*Sheboygan Falls* SheldonShell Lake	- Rusk	3, 395	5 2

NUMBER OF INHABITANTS

Table 5.—POPULATION OF INCORPORATED PLACES: 1940 AND 1930—Continued

[The population of these places in 1920 is given in table 4. Places marked with an asterisk (*) were classified as urban in 1940]

CITY OR VILLAGE	County	1940	1930	CITY OR VILLAGE	County	1940	1930	CITY OR VILLAGE	County	1940	1980
ShioctonShorewood*Shorewood HillsShullsburgSilver Lake	Outagamie Milwaukee Dane Lafayette Kenosha	592 15, 184 1, 064 1, 197 365	506 13,479 347 1,041 356	Theresa_ Thiensville Thorp Tigerton	DodgeOzaukeeShawano	645 1, 052 794	427 500 892 831	Wautoma Wauwatosa* Wauzeka Webster West Allis*	Waushara Milwaukee Crawford Burnett Milwaukee	1, 180 27, 769 513 524 36, 364	1, 044 21, 194 519 501 34, 671
Sister BaySlinger Soldiers Grove Solon Springs Somerset	Door Washington Crawford Douglas St. Croix	309 775 778 392 476	238 760 710 282 480	Tomah* Tomahawk* Tony Trempealeau Turtle Lake	Monroe Lincoln Rusk Trempealeau	3, 817 3, 365 186 527 616	3, 354 2, 919 160 541 598	West Bend* Westby Westfield West Milwaukee*_ West Salem	Washington Vernon Marquette Milwaukee La Crosse	5, 452 1, 438 851 5, 010 1, 254	4, 760 1, 366 769 4, 168 1, 011
South Milwaukee*. South Wayne Sparta* Spencer Spooner*	MilwaukeeLafayetteMonroeMarathonWashburn	11, 134 331 5, 820 506 2, 639	10,706 316 4,949 456 2,426	Twin Lakes Two Rivers* Union Center Union Grove Unity	Kenosha Manitowoc Juneau Racine {Clark Marathon	973	10, 083 157 755 319	Weyauwega_ Weyerhauser Wheeler Whitefish Bay* Whitehall	Waupaca Rusk Dunn Milwaukee. Trempealeau	1, 173 298 272 9, 651 1, 035	1, 067 321 229 5, 362 915
Spring Green Spring Valley Stanley Star Prairie Steuben	Sauk	868 973 2, 021 250 321	779 896 1, 988 250 262	Valders Verona Viola Viroqua* Waldo	Manitowoc. Dane. {Richland. {Vernon. Vernon. Sheboygan.	580 535 } 825	504 455 699 2, 792 315	White Lake	Langlade	548 3, 689 559 717 188	530 3, 465 512 630 200
Stevens Point* Stockbridge Stockholm Stoddard Stoughton*	Portage Calumet Pepin Vernon Dane	386	13, 623 377 205 316 4, 497	Wales Walworth Washburn Waterford Waterloo	Waukesha Walworth Bayfield Racine Jefferson	170 875 2, 363 786 1, 474	132 920 2, 238 739 1, 272	Wilton	Monroe Winnebago Columbia Wood Clark	486 931 1,762 11,416 329	449 821 1, 489 8, 726 380
Stratford Sturgeon Bay* Sturtevant Sullivan Sun Prairie	Marathon Door Racine Jefferson Dane	5, 439 803 286 1, 625	4, 983 746 323 1, 337	Watertown* Waukesha* Waunakes Waupaca*	{Dodge Jefferson Waukesha Dane Waupaca	773	10, 613 17, 176 640 3, 131	Wittenberg Wonewoc Woodman Woodville	Shawano	900 793 108 408	863 717 101 403
Superior* Suring Sussex Taylor	Douglas Oconto Waukesha Jackson	437	36, 113 421 496 339	Waupun* Wausaukee Wausau*	{Dodge {Fond du Lac Marinette Marathon	655 27, 268	5, 768 663 23, 758	Wrightstown Wyeville Wyocena Yuba	Brown Monroe Columbia Riehland	718 219 706 116	612 140 490

² Name changed from Kilbourn in 1931.

TABLE 6.—POPULATION OF CITIES OF 5,000 OR MORE BY WARDS: 1940

	I ABDE O	1		U 0,000 OIL MOILE I		1	
CITY AND WARD	Popu- lation	CITY AND WARD	Popu- lation	CITY AND WARD	Popu- lation	CITY AND WARD	Popu- lation
Antigo	9, 495	Beaver Dam—Continued. Ward 3	732	De Pere	6, 373	Green Bay	46, 23
Ward 1	1, 168	Ward 4	678	Ward 1	1,666	Ward 1	1,69
Ward 2	1,620	Ward 5	683	Ward 2	1, 609	Ward 2	4 78
Ward 3	1, 438	Ward 6	766	Ward 3	1, 782	Ward 3	2, 25
Ward 4	1, 767	Ward 7	676	Ward 4	1, 316	Ward 4	2,00
Ward 5	1,096	Ward 8	778	,,,,,,,,,,,,,,,,,,,,,,,,,,,,,,,,,,,,,,,	2,020	Ward 5	2, 60
Ward 6	2, 406	Ward 9	694	Eau Claire	30, 745	Ward 6	1.44
71 ata 0	2, 200	Ward 10	693		=====	Ward 7	1, 23
Appleton	28,436	Ward 11	719	Ward 1	1, 515	Ward 8	1,82
71 P P 10 10 10 11 11 11 11 11 11 11 11 11 11		Ward 12	695	Ward 2	2, 302	Ward 9	1, 69
Ward 1	1, 513	Ward 13	830	Ward 3	5, 736	Ward 10	1, 88
Ward 2	1, 962	Ward 14	975	Ward 4	1, 403	Ward 11	2, 97
Ward 3	1, 137			Ward 54	2, 408	Ward 12	1, 37
Ward 4	1,559	Beloit	25, 365	Ward 6	2, 855	Ward 13	2,00
Ward 5	1,636	D01040222222222222		Ward 7	2, 146	Ward 14	2, 32
Ward 6	2,057	Ward 1	1, 393	Ward 8	2, 266	Ward 15	1, 62
Ward 7	1,704	Ward 2	1, 237	Word 0	4, 910	Ward 16	1,71
Ward 8	1, 512	Ward 3	1, 651	Ward 9 Ward 10	5, 204	Ward 17	2, 48
Ward 9	1, 417	Ward 4	1, 382	Wald 10	0, 201	Word 19	1,55
Ward 10	1,714	Ward 5	1, 206	Fond du Lac	27, 209	Ward 18 Ward 19	1,75
Ward 11	1, 714	Ward 6	1, 278	rond du Lac	21, 208	Ward 20	3, 08
Ward II	2, 225	Ward 7	1, 454	Ward 1	792	Word 21	1.82
Ward 12		Ward 8	1, 404	Ward 2	1. 469	Ward 21 Ward 22	2, 09
Ward 13	1, 337					Ward 22	2,00
Ward 14	1,442	Ward 9	1,710	Ward 3	1,653	T	22, 99
Ward 15	1, 161	Ward 10	1,150	Ward 4	1,705	Janesville	22, 98
Ward 16	1,809	Ward 11	1,319	Ward 5	1,447	**** . 7 . 1	0.00
Ward 17	1,532	Ward 12	1,464	Ward 6	1,656	Ward 1	2, 22 1, 82
Ward 18	1, 399	Ward 13	1, 475	Ward 7	1,321	Ward 2	1,82
		Ward 14	1, 194	Ward 8	1,871	Ward 3	1, 18
Ashland	11, 101	Ward 15	1, 353	Ward 9	1,479	Ward 4	1, 23
		Ward 16	1,925	Ward 10	1,430	Ward 5	2, 17
Ward 1	1, 245	Ward 17	1,394	Ward II	967	Ward 6	1, 55
Ward 2	1, 345	Ward 18	1,463	Ward 12	1,036	Ward 7	1, 97
Ward 3	1,310		1	Ward 13	955	Ward 8	1,66
Ward 4	722	Chippewa Falls	10,368	Ward 14	1,029	Ward 9	1, 44
Ward 5	1,035			Ward 15	1, 234	Ward 10	1, 26
Ward 6	1, 166	Ward 1	1, 271	Ward 16	1, 281	Ward 11	1,58
ward 7	1, 143	Ward 2	1, 122	II Ward 17	1,094	Ward 12	1, 37
Ward 8	1, 130	Ward 3	1,077	Ward 18	829	Ward 13	1,76
Ward 9	893	Ward 4	674	II: Ward 19	1,319	Ward 14	1,72
Ward 10	1, 112	Ward 5	1,778	Ward 20	1,300		
Waru 10	1,112	Ward 6	835	Ward 21	1,342	Kaukauna	7, 38
		Ward 7	672				
Baraboo	6,415	Ward 8	972	Fort Atkinson	6, 153	Ward 1	1, 79
. i		Ward 9	921			Ward 2	1,80
Ward 1	2, 263	Ward 10	1,046	Ward 1	739	Ward 3	2, 13
Ward 2	2,751 1,401			Ward 2	1,004	Ward 4 Ward 5	1, 19
Ward 3	1,401	Cudahy	10, 561	Ward 3	694	Ward 5	46
		~ uuuui j	20,001	Ward 4	666		1
Beaver Dam	10, 356	Ward 1	2, 355	Ward 5	646	Kenosha	48, 76
DOUGH DAMISSION	10, 000	Ward 2	2,811	Ward 6	609	ALVANDIIO	
Ward 1	673	Ward 3	2, 938	Ward 7	820	Ward 1	4,034
Ward 2	764	Ward 4		Ward 8	975	Ward 2	3, 100
WALC A	704 1	1 YY MU T	2,407		1 570	II II CM C #	

TABLE 6.—POPULATION OF CITIES OF 5,000 OR MORE BY WARDS: 1940—Continued

Kenosha—Continued. Ward 3. Ward 4. Ward 5. Ward 6. Ward 7. Ward 8.	lation		lation	l			lation
Ward 3	11	Menomonie-Continued.		Racine-Continued.		Two Rivers	10, 302
Ward 4 Ward 5 Ward 6 Ward 7 Ward 8.	3,693	Ward 3	1,904	Ward 3	4,732 3,876	Ward 1	1, 303
Ward 6 Ward 7 Ward 8	3, 952 4, 865	Ward 4	2,394	Ward 4 Ward 5	3, 249	Ward 2	979
Ward 8	3,677	Merrill	8,711	Ward 6	2, 265 5, 460	Ward 3 Ward 4	1, 126 1, 510
	4, 172 3, 883	Ward 1	1, 165	Ward 7 Ward 8	4,931	Ward 5	1, 535
Ward 9	4, 478	Ward 2	694	Ward 9 Ward 10	4, 658 3, 196	Ward 6 Ward 7	1, 429 1, 414
Ward 10 Ward 11	4,320 4,370	Ward 3 Ward 4	1,062 1,037	Ward II	3,887	Ward 8	1, 006
Ward 12	4, 221	Ward 5	665	Ward 12 Ward 13 Ward 14	9, 020 6, 629		11 001
	40 707	Ward 6	1, 478 1, 723	Ward 14	4,041	Waterto wn	11, 301
La Crosse	42, 707	Ward 7 Ward 8	887	Ward 15	7, 700	Ward 1	638 645
Ward 1	1,523	Milwaukee	587, 472	Rhinelander	8, 501	Ward 2 Ward 3	678
Ward 1	1,523 1,157 1,712					Ward 4	793 596
Ward 4	1,875	Ward 1	22, 319 24, 482	Ward 1	1, 547 1, 059	Ward 5 Ward 6	632
Ward 6	1,438 1,704	Ward 2 Ward 3	14,340	Ward 3	652	Ward 6 Ward 7 Ward 8	1,001
Ward 7	2,699	Ward 4	23, 072 23, 593	Ward 4	981 1, 163	I Ward U	584 559
Ward 9	3, 346 1, 614	Ward 5 Ward 6	23, 846	Ward 6	801	Ward 10 Ward 11 Ward 12	1, 195
Ward 9 Ward 10	2, 295 2, 200	Ward 7	26, 535 21, 322	Ward 7	1, 101 1, 197	Ward 12	1, 436 1, 018
Ward 11 Ward 12	672	Ward 8 Ward 9	24, 423	Ward of the second		Ward 13	818
Ward 13	1,267	Ward 10	22, 600 17, 741	Rice Lake	5, 719	Ward 14	708
Ward 14	2,896 1,606	Ward 11 Ward 12	18, 773	Ward 1	799	Waukesha	19, 242
Ward 16	2, 471 2, 116	Ward 13	21, 722 20, 703	Ward 2	549 781		
Ward 17 Ward 18	2, 116	Ward 14 Ward 15	19, 263	Ward 3 Ward 4	936	Ward 1 Ward 2 Ward 8	1, 123 1, 019
Ward 19	1,334	Ward 16	25, 342 16, 467	Ward 5	858 586	Ward 8	1,309 1,272
Ward 20 Ward 21	3, 191 3, 509	Ward 17 Ward 18	22, 232	Ward 6 Ward 7 Ward 8	584	Ward 4 Ward 5	1,383
VV ELIU 21	0,000	Ward 19	20, 571	Ward 8	626	Ward 6	1, 237
Madison	67, 447	Ward 20	23, 752 21, 647	Shawano	5, 565	Ward 7	1,032 1,277
Ward 1	3, 787	Ward 20	23, 984	i I		Ward 6	1,286
	3,743	Ward 23	19,492 21,044	Ward 1 Ward 2 Ward 3	2, 117 1, 009	Ward 10 Ward 11	1, 147 1, 149
Ward 4	3, 424 3, 453	Ward 25	25, 507	Ward 3	2, 439	Ward 12	1,561
Ward 5	3,086	Ward 26	26, 546 16, 154	g	40, 638	Ward 13	1,658 1,222
Ward 2 Ward 3 Ward 4 Ward 5 Ward 6 Ward 7 Ward 8	3,706 2,984			Sheboygan		Ward 14 Ward 15	1, 567
Ward 8	3,302	Monroe	6, 182	Ward 1	5, 058 4, 674	i	0 400
Ward 9 Ward 10	3, 267 2, 750	Ward 1	1, 748 1, 419	Ward 2Ward 3	4.458	Waupun	6,798
Ward 11	3,397	Ward 2	1, 419 1, 582	Ward 3 Ward 4 Ward 5	5, 555 5, 319	Ward 1	773
Ward 12 Ward 13	1, 951 3, 258 2, 647	Ward 3 Ward 4	1, 433	Ward 6	3, 629	Ward 2 Ward 3	2,639 846
Ward 14	2,647			Ward 6 Ward 7 Ward 8	6, 159 5, 786	Ward 4	630
Ward 15	3, 430 4, 145	Neenah	10, 645	ward s	0, 700	Ward 5	691 1, 219
Ward 17	3,011	Ward 1	3, 790	South Milwaukee	11, 134	e e e	
Ward 18 Ward 19	5, 235 2, 938	Ward 2	1, 729 1, 333	Word 1	2, 462	Wausau	27, 268
Ward 20	3, 933	Ward 2 Ward 3 Ward 4 Ward 5	1, 565	Ward 1 Ward 2 Ward 3	3, 100	Ward 1	5, 927
	24, 404	Ward 5	2, 228	Ward 3 Ward 4	3, 972 1, 600	Ward 2 Ward 3	1,556
Manitowoc		Oconto	5, 362	1		Ward 4	1, 202 854
Ward 1	2, 291 2, 374			Sparta	5, 820	Ward 4	3, 274 3, 636
Ward 2 Ward 3	4, 434	Ward 1 Ward 2	1, 032 788	Ward 1	1, 613	Ward 7	5, 373
Ward 4	2,709 4,185	Ward 3	877	Ward 1 Ward 2 Ward 3 Ward 4	1, 317 1, 424	Ward 8	3, 508 1, 938
Ward 5 Ward 6	3, 704	Ward 4 Ward 5	1, 087 1, 578	Ward 4	1, 466	Ward 9	1,000
Ward 7	4, 707					Wauwatosa	27, 769
Marinette	14, 183	Oshkosh	39, 089	Stevens Point	15, 777		
·		Ward 1	1, 326	Ward 1	1,044	Ward 1 Ward 2	6, 351 5, 801
Ward 1	2, 040 2, 656	Ward 2	2, 351 1, 945	Ward 2 Ward 3	2, 347 1, 940	Ward 3	5, 434
Ward 3	3, 182 3, 078	Ward 3 Ward 4	2,778	Ward 4	2,640	Ward 4 Ward 5	5, 17
Ward 4 Ward 5	3, 227	Ward 5	1 3.024	Ward 5 Ward 6	1, 965 1, 868	· · · · · · · · · · · · · · · · · · ·	1
	10, 359	Ward 6 Ward 7	2,660 1,667	Ward 7	1,607	West Allis	36, 36
Marshfield		Ward 7 Ward 8	2, 090 3, 377	Ward 8 Ward 9	1, 495 871	Ward 1	13, 36
Ward 1	1,428 1,407	Ward 9 Ward 10	3, 001	 -		Ward 2 Ward 3	5, 680 6, 650
Ward 2 Ward 3	1,073	Word 11	3, 001 2, 997 3, 192	Sturgeon Bay	5, 439	Ward 4	
Ward 4	1,602 1,389	Ward 12 Ward 13	1 2.715	Ward 1	1,762	W 7 7	E 420
Ward 5 Ward 6	1, 120	Ward 14 Ward 15	2, 177 1, 953	Ward 1	869	West Bend	5, 45
Ward 7	1, 231 1, 109	Ward 16	1, 836	Ward 3 Ward 4	1, 324 1, 484	Ward 1	1, 362 2, 079
Ward 8			P 44-	11	1 1	Ward 2 Ward 3	2,07
Menasha	10, 481	Portage	7,016	Superior	35, 136		
Ward 1	1, 645	Ward 1	659	Ward 1 Ward 2	2, 707 2, 942	Wisconsin Rapids	11, 41
Ward 2	2,408 2,077	Ward 2 Ward 3	1, 536 1, 018	Ward 3	2,575	Ward 1	1, 24
Ward 4	2, 611	Ward 4	1,658	Ward 4	2,699	Ward 2 Ward 3	1, 248 2, 000 1, 070
Ward 5	1,740	Ward 5	2, 145	Ward 5	6, 263 3, 395	Ward 4	2, 15
Menomonie	6, 582	Racine	67, 195	Ward 7	6, 661	Ward 5	2, 154 1, 65 1, 24
menomonie		Ward 1	970	Ward 9	2, 359 3, 446	Ward 6	99
Ward 1 Ward 2	1, 136				2, 089	Ward 8	1,05

Note.—Other places of more than 5,000 (Shorewood, West Milwaukee, and Whitefish Bay villages) have no wards.

Metropolitan districts.—Metropolitan districts have been set up for use in the 1940 Census of Population in connection with each city of 50,000 or more, two or more such cities sometimes being in one district. The general plan is to include in the district, in addition to the central city or cities, all adjacent and contiguous minor civil divisions having a population of 150 or more per square mile. In some metropolitan districts, a few less densely populated contiguous divisions are included on the basis of special qualifications. A metropolitan district is thus not a political unit but rather an area including all the thickly settled territory in and around a city or group of cities. It tends to be a more or less integrated area with common economic, social, and, often, administrative interests. The following tables give data for the three metropolitan districts with the main central city in Wisconsin. One of the central cities of the Duluth-Superior metropolitan district is also situated in Wisconsin; data for this district are presented in the bulletin for Minnesota.

Table 7 shows the population of the Madison metropolitan district and its constituent political units in 1940. This district was defined for the first time in 1940. For comparison the 1930 population of the units comprising the present district is also shown, together with the increase between 1930 and 1940. In 1940 the Madison metropolitan district had 78,349 inhabitants, whereas in 1930 the same area had a population of 64,350.

TABLE 7.—POPULATION OF THE MADISON METROPOLITAN **DISTRICT: 1940 AND 1930**

[This area was not defined as a metropolitan district in 1930; the figures shown in the second column represent the 1930 population of the specified places as defined in 1930.]

	POPUI	LATION	INCR	EASE
AREA	1940	1930	Number	Percent
The metropolitan district	78, 349	64, 350	13, 999	21. 8
Madison city 1Outside city	67, 447 10, 902	57, 899 6, 451	9, 548 4, 451	, 16. 5 69. 0
Incorporated places	3, 249	347	2, 902	836. 3
Maple Bluff village ² Monona village ³ Shorewood Hills village	862 1,323 1,064	347	717	206. 6
Unincorporated areas	7, 653	6, 104	1,549	25. 4
District includes following minor civil divisions (towns, cities, and villages):				
In Dane County	78, 349	64, 350	13, 999	21. 8
Blooming Grove town ⁸	3, 015 1, 323 67, 447 4, 638 862 1, 064	2, 749 57, 899 3, 355	1, 589 9, 548 1, 283	57. 8 16. 5 38. 2

Parts of Madison town annexed in 1931, and parts annexed to Madison town in

Table 7-A shows the population of the Milwaukee metropolitan district and its constituent political units in 1940 and 1930, together with the increase or decrease during the decade. In 1940 the Milwaukee metropolitan district had 790,336 inhabitants, whereas in 1930 the district as then constituted had a population of 743,414. That part of Greendale village that was incorporated from Franklin town, and that part of Waukesha town that was annexed to Waukesha city were included in the metropolitan district in 1940 for the first time. The population of these new areas is not obtainable for either 1940 or 1930.

TABLE 7-A.—POPULATION OF THE MILWAUKEE METROPOLITAN DISTRICT: 1940 AND 1930

[A minus sign (-) denotes decrease]

	POPUI	MOITA	INCR	EASE
AREA	1940	1930	Number	Percent
The metropolitan district	790, 336	743, 414	46, 922	6. 5
Milwaukee city 1Outside city	587, 472 202, 864	578, 249 165, 165	9, 223 37, 699	1. 6 22. 8
Incorporated places	141, 293	119, 631	21,662	18. 1
Butler village ²	778 10, 561 1, 180 2, 527	703 10, 631 474	75 -70 706	10. 7 0. 7 148. 9
Pewaukee village River Hills village 4	1,352 541	1,067	285	26. 7
Shorewood village. South Milwaukee city Waukesha city ⁶ Wauwatosa city West Allis city ⁶ West Milwaukee village ⁶ Whitefish Bay village.	15, 184 11, 134 19, 242 27, 769 36, 364 5, 010 9, 651	13, 479 10, 706 17, 176 21, 194 34, 671 4, 168 5, 362	1,705 428 2,066 6,575 1,693 842 4,289	12. 6 4. 0 12. 0 31. 0 4. 9 20. 2 80. 0
Unincorporated areas	61, 571	45, 534	16, 037	35. 2
District includes following minor civil divisions (towns, cities, and villages):				
In Milwaukee County	761, 469	720, 328	41, 141	5. 7
Cudahy city Fox Point village Granville town ⁴ Greendale village ⁸	10, 561 1, 180 11, 280	10, 631 474 8, 020	-70 706 3, 260	-0.7 148.9 40.6
Greenfield town ⁷ Lake town ¹ Milwaukee city ¹ Milwaukee town ⁸	2, 527 12, 060 11, 923 587, 472 4, 202	7, 435 10, 548 578, 249 3, 868	4, 625 1, 375 9, 223 334	62. 2 13. 0 1. 6 8. 6
River Hills village 4 Shorewood village. South Milwaukee city. Wauwatosa city. Wauwatosa town 1 West Allis city 6 West Milwaukee village 6. Whitefish Bay village.	541 15, 184 11, 134 27, 769 14, 611 36, 364 5, 010 9, 651	13, 479 10, 706 21, 194 11, 523 34, 671 4, 168 5, 362	1, 705 428 6, 575 3, 088 1, 693 842 4, 289	12. 6 4. 0 31. 0 26. 8 4. 9 20. 2 80. 0
In Waukesha County	28, 867	23, 086	5,781	25.0
Brookfield town Butler village ² Pewaukee town ⁶ Pewaukee village Waukesha city ⁶	4, 196 778 3, 299 1, 352 19, 242	2, 547 703 1, 593 1, 067 17, 176	1, 649 75 1, 706 285 2, 066	64. 7 10. 7 107. 1 26. 7 12. 0

¹ Parts of Greenfield, Lake, Milwaukee, and Wauwatosa towns annexed to Milwaukee city at various dates since 1930.

2 Name changed from New Butler in 1930.

Part annexed to Milwaukee city in 1930; part taken to form part of River Hills village in 1930.

¹ Parts of Madison town amount in 1991, and parts of Madison town; name changed in 1931.
2 Maple Bluff village incorporated in 1931.
3 Monona village incorporated in 1931 part of Blooming Grove town.
4 Part annexed to Madison city in 1931, and parts of Madison city annexed in 1932. and 1938; part taken to form Lakewood Bluff village in 1930.

 ³ Greenfeld village incorporated from parts of Franklin and Greenfeld towns in
 1938. That part incorporated from part of Franklin town not in the metropolitan district in 1930 and its 1940 and 1930 population not obtainable.
 4 River Hills village incorporated from parts of Granville and Milwaukee towns in

<sup>1930.

§</sup> Parts of Pewaukee and Waukesha towns annexed to Waukesha city since 1930. That part annexed from Waukesha town not in the metropolitan district in 1930, and its 1940 and 1930 population not obtainable.

§ Part of West Allis city annexed to West Milwaukee village in 1931.

§ Part annexed to Milwaukee city since 1930; part taken to form part of Greendale village in 1939.

village in 1938.

Table 7-B shows the population of the Racine-Kenosha metropolitan district and its constituent political units in 1940 and 1930, together with the increase or decrease during the decade. In 1940 the Racine-Kenosha metropolitan district had 135,075 inhabitants, whereas in 1930 the district had a population of 133,463. The metropolitan district in 1940 had exactly the same area as in 1930.

Census tracts.—Census tracts are small areas into which certain large cities are subdivided through cooperation with a local committee in each case for statistical and local administrative purposes. The tracts are permanently established, so that comparisons may be made from census to census; they are laid out with a view to approximate uniformity in population and with some regard for uniformity in area; and each is designed to include an area fairly homogeneous in population characteristics. In table 8 the 1940 population of Milwaukee is shown by census tracts. Since these tracts were not established until after 1930, there are no comparative figures for earlier censuses. The census tracts for Milwaukee are shown on the accompanying map.

Table 7-B.—Population of the Racine-Kenosha Metropolitan District: 1940 and 1930

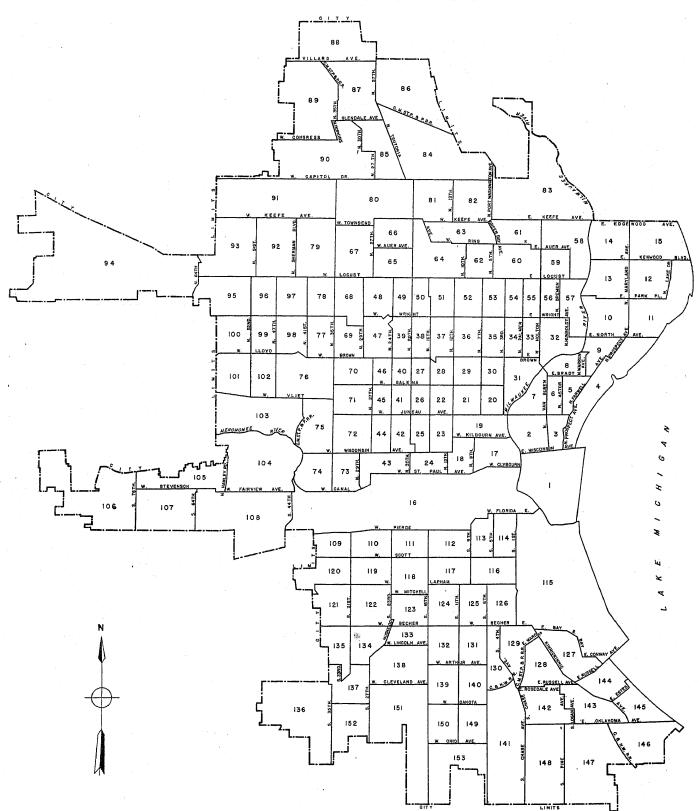
[A minus sign (—	[A minus sign (—) denotes decrease]											
	POPUI	ATION	INCR	EASE								
AREA	1940	1930	Number	Percent								
The metropolitan district	135, 075	133, 463	1, 612	1.2								
In central cities	115,960	117,804	-1,844	-1.6								
Racine city ¹ Kenosha city ²	67, 195 48, 765	67, 542 50, 262	-347 -1, 497	-0.5 -3.0								
Outside central cities	19, 115	15, 659	3, 456	22. 1								
Incorporated places	803	746	57	7.6								
Sturtevant village	803	746	57	7.6								
Unincorporated areas	18, 312	14, 913	3, 399	22. 8								
District includes following minor civil divisions (towns, cities, and villages):												
In Kenosha County	56, 298	56, 765	-467	-0.8								
Kenosha city ² Pleasant Prairie town ² Somers town ²	48, 765 3, 892 3, 641	50, 262 3, 457 3, 046	-1, 497 435 595	-3.0 12.6 19.5								
In Racine County	78,777	76,698	2,079	2.7								
Caledonia town Mount Pleasant town ¹ Racine city ¹ Sturtevant village	4, 019 6, 760 67, 195 803	3, 031 5, 379 67, 542 746	988 1, 381 —347 57	32. 6 25. 7 -0. 5 7. 6								

¹ Part of Mount Pleasant town annexed to Racine city in 1931.
² Parts of Pleasant Prairie and Somers towns annexed to Kenosha city at various dates since 1930.

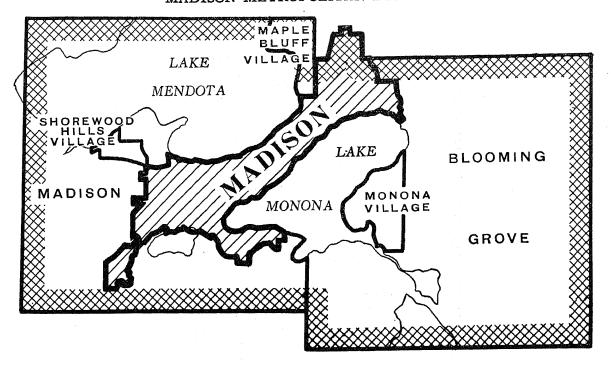
Table 8.—POPULATION OF MILWAUKEE BY CENSUS TRACTS: 1940

TRACT	Popu- lation	TRACT	Popu- lation	TRACT	Popu- lation	TRACT	Popu- lation	TRACT	Popu- lation
The city	587, 472	Tract 30	3, 510 2, 304	Tract 61	4, 663 3, 788	Tract 92	5, 628 3, 978	Tract 123 Tract 124	4, 964 6, 018
Tract 1	2, 613	Tract 32	3, 925	Tract 63	5, 463	Tract 94	2,821	Tract 125	5,003
Tract 2	4,032	Tract 33	3, 421	Tract 64	6,534	Tract 95	4,309	Tract 126	4,875
Tract 3	4,737	Tract 34	2,871	Tract 65	4,750	Tract 96	3, 561	Tract 127	
Tract 4	4, 228	Tract 35	4,603	Tract 66	4,514	Tract 97	3,038	Tract 128	4,854
Tract 5	4,502	Tract 36	8, 648	Tract 67	4,334	Tract 98	3,833	Tract 129	616
Tract 6	3,872	Tract 37	4,560	Tract 68	3,504	Tract 99	2, 295	Tract 130	4, 450
Tract 7	4,723	Tract 38	3,609	Tract 69	4, 127	Tract 100	3,426	Tract 131 Tract 132	4,087
Tract 8	4, 145	Tract 39	4, 024	Tract 70	4,666	Tract 101	3,908 3,102	Tract 132	5,700 4,138
Tract 9	3,812	Tract 40	2,992	Tract 71	4,828 5,241	Tract 103	4, 033	Tract 134	4, 139
Tract 10	4,834	Tract 41	3, 340 4, 629	Tract 73	5, 473	Tract 104	2,601	Tract 135	2, 978
Tract 11	3,851	Tract 42	4,000	Tract 74	2,765	Tract 105	2,869	Tract 136	
Tract 12	3,676 4,353	Tract 44	3,854	Tract 75	2,703	Tract 106	1,059	Tract 137	
Tract 13 Tract 14	3, 651	Tract 45	2, 834	Tract 76	4, 392	Tract 107	3, 133	Tract 138	2, 764
Tract 15	1, 862	Tract 46	3, 009	Tract 77	5, 082	Tract 108	4,721	Tract 139	4, 459
Tract 16	2, 128	Tract 47	5, 790	Tract 78	4, 249	Tract 109	3, 520	Tract 140	3, 859
Tract 17	2, 633	Tract 48	4,820	Tract 79	4, 990	Tract 110	3, 922	Tract 141	1, 341
Tract 18	4, 437	Tract 49	3, 407	Tract 80	5, 788	Tract 111	3, 959	Tract 142	1,778
Tract 19	3, 270	Tract 50	3, 676	Tract 81	4, 463	Tract 112	4, 383	Tract 143	3,576
Tract 20	1,656	Tract 51	3,828	Tract 82	4,720	Tract 113	4, 408	Tract 144	2, 411
Tract 21	3, 395	Tract 52	5, 250	Tract 83	3, 596	Tract 114	3,001	Tract 145	2, 657
Tract 22	3,611	Tract 53	3, 596	Tract 84	5, 757	Tract 115	1, 140	Tract 146	4, 379
Tract 23	7,038	Tract 54	2,608	Tract 85	3, 395	Tract 116	6,063	Tract 147	
Tract 24	3,997	Tract 55	2,892	Tract 86	1,464	Tract 117	5, 318	Tract 148	2,707
Tract 25	4,837	Tract 56	4, 182	Tract 87	2, 480	Tract 118	6, 117	Tract 149	3, 837
Tract 26	3, 539	Tract 57	3, 686	Tract 88	3, 872	Tract 119	4, 139	Tract 150	3,860
Tract 27	3, 186	Tract 58	3,632	Tract 89	4, 412 3, 086	Tract 120	3,810 2,731	Tract 151	1, 581 452
Tract 28	3, 353	Tract 59	3,961		3, 506	Tract 122	6, 653	Tract 153	2,937
Tract 29	4,498	Tract 60	5, 730	Tract 91	5,500	1 ract 122	0,000	T1800 100	4, 901

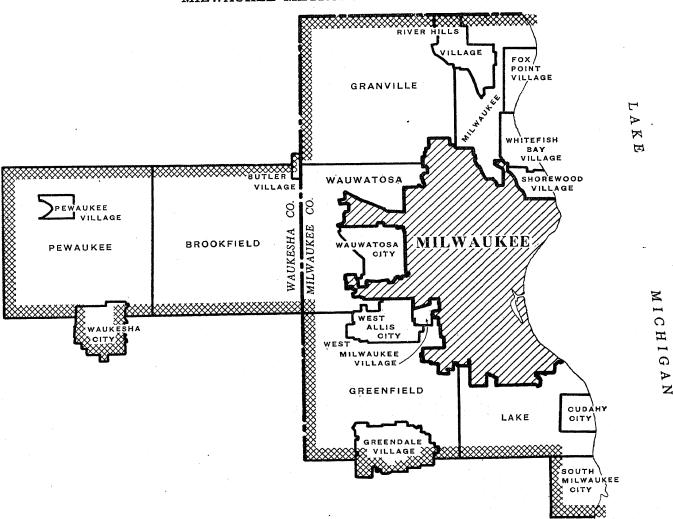
MILWAUKEE BY CENSUS TRACTS



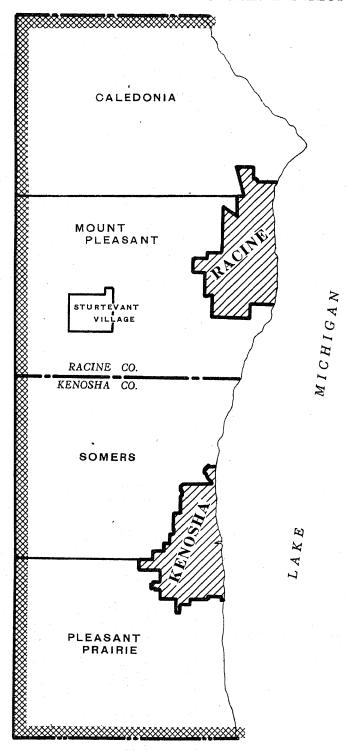
MADISON METROPOLITAN DISTRICT



MILWAUKEE METROPOLITAN DISTRICT



RACINE-KENOSHA METROPOLITAN DISTRICT

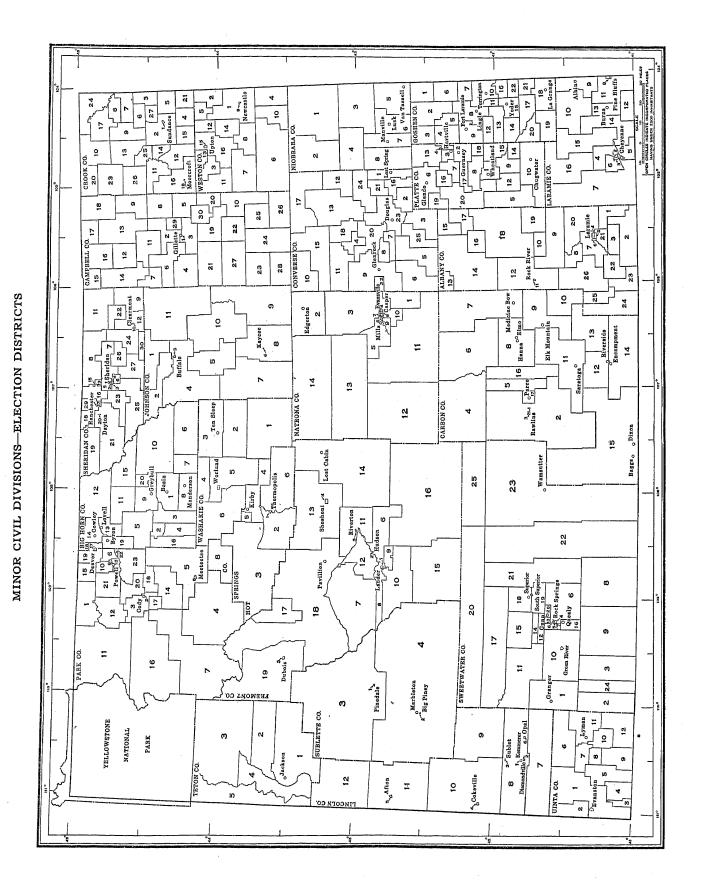


WYOMING

CONTENTS

	Luba
Map.—Wyoming by minor civil divisions	1182
Diagram.—Urban and rural population of Wyoming: 1870 to 1940	1183
Table 1.—Population of Wyoming, urban and rural: 1870 to 1940	1183
Table 2.—Population of cities of 10,000 or more from earliest census to 1940	1184
Table 3.—Area and population of counties, urban and rural: 1920 to 1940	1184
Table 4.—Population of counties by minor civil divisions: 1920 to 1940	1185
Table 5.—Population of incorporated places: 1940 and 1930	1188
Table 6.—Population of cities of 5,000 or more by wards: 1940	1188
1181	

WYOMING



WYOMING

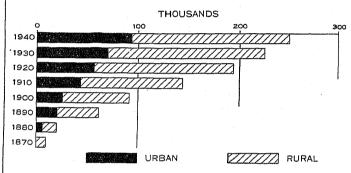
NUMBER OF INHABITANTS

Population of the State.—Wyoming was organized as a Territory in 1868 and was admitted to the Union as the forty-fourth State in 1890. Its population on April 1, 1940, according to the Sixteenth Census, was 250,742, which represents an increase of 25,177, or 11.2 percent, as compared with the population on April 1, 1930. The total land area of the State, as shown in table 3, is 97,506 square miles. The average number of inhabitants per square mile in 1940 was 2.6, as compared with 2.3 in 1930.

Table 1 shows the population of Wyoming from 1870, the year in which its area was first separately enumerated, to 1940, together with the increase during each decade. The urban and rural population of the State at each census is presented in this table and is also shown graphically in the accompanying chart. The urban population of Wyoming consists of all persons living in incorporated places of 2,500 or more, the remainder of the population being classified as rural. The urban and rural areas are not necessarily constant from one census to the next, since new places are added to the urban list from time to time as they attain a

population of 2,500 or more; for example, Cody was classified as urban in 1940 for the first time. Places are likewise taken off the urban list when, through decline in population, they fall below this limit.

URBAN AND RURAL POPULATION OF WYOMING: 1870 TO 1940



Geographic subdivisions.—In tables 2 to 5 the population of Wyoming is shown by counties, election districts, cities, and towns, with some comparative figures from previous censuses. Table 6 gives the population of cities by wards.

Table 1.—POPULATION OF WYOMING, URBAN AND RURAL: 1870 TO 1940

[Urban-rural classification in accordance with 1940 definitions. Percent not shown where base is less than 100]

		THE STATE			URBAN	PLACES		RU	RAL TERRIT	PERCENT OF TOTAL		
CENSUS YEAR	Popula-	Increase over pre- ceding census		Number of places	Popula-	Increase over pre- ceding census		Popula- tion	Increase over pre- ceding census		Urban	Rural
	l tion	Number	Percent	of places		Number	Percent		Number	Percent		
1940. 1930. 1920. 1910.	250, 742 225, 565 194, 402 145, 965	25, 177 31, 163 48, 437 53, 434	11. 2 16. 0 33. 2 57. 7	12 8 8 7	93, 577 70, 097 57, 095 43, 221	23, 480 13, 002 13, 874 16, 564	33. 5 22. 8 32. 1 62. 1	157, 165 155, 468 137, 307 102, 744	1, 697 18, 161 34, 563 36, 870	1. 1 13. 2 33. 6 56. 0	37. 3 31. 1 29. 4 29. 6	62.7 68.9 70.6 70.4
1900	92, 531 62, 555 20, 789 9, 118	29, 976 41, 766 11, 671	47. 9 200. 9 128. 0	3 3 2	26, 657 21, 484 6, 152	5, 173 15, 332 6, 152	24. 1 249. 2	65, 874 41, 071 14, 637 9, 118	24, 803 26, 434 5, 519	60. 4 180. 6 60. 5	28. 8 34. 3 29. 6	71. 2 65. 7 70. 4 100. 0

Cities of 10,000 or more.—There are four cities in the State that had a population of 10,000 or more in 1940. Table 2 shows for these cities the population at each census for which figures are available, together with the increase or decrease during each decade. Cheyenne,

the capital and largest city in the State, had a population in 1940 of 22,474. The other three cities in this size group, in order of population, are Casper, Laramie, and Sheridan. Laramie and Sheridan are included in this size group for the first time.

NUMBER OF INHABITANTS

Table 2.—POPULATION OF CITIES OF 10,000 OR MORE FROM EARLIEST CENSUS TO 1940

[A minus sign (-) denotes decrease]

CITY AND CENSUS	Popula-	INCREASE OVER PRECEDING CENSUS		CITY AND CENSUS	Popula-	INCREASE OVER PRECEDING CENSUS		CITY AND CENSUS YEAR	Popula- tion	INCREASE OVER PRECEDING CENSUS	
YEAR	tion	Number	mber Percent YEAR tion		Number	Percent	1071	bion.	Number	Percent	
Casper: 1940 1930 1920 1910 1900 1890 Cheyenne: 1940 1930 1920	17, 964 16, 619 11, 447 2, 639 883 544 22, 474 17, 361 13, 829	1, 345 5, 172 8, 808 1, 756 339 5, 113 3, 532 2, 509	8. 1 45. 2 333. 8 198. 9 62. 3 20. 5 25. 5 22. 2	Cheyenne—Cont. 1910 1900 1890 1880 1870 Laramie: 1940 1930 1920 1910	11, 320 14, 087 11, 690 3, 456 1, 450 10, 627 8, 609 6, 301 8, 237	-2, 767 2, 397 8, 234 2, 006	-19.6 20.5 238.3 138.3 23.4 36.6 -23.5 0.4	Laramie—Cont. 1900 1890 1880 Sheridan: 1940 1930 1920 1910 1900 1890	8, 207 6, 388 2, 696 10, 529 8, 536 9, 175 8, 408 1, 559 281	1, 819 3, 692 	28. 5 136. 9 23. 3 -7. 0 9. 1 439. 3 454. 8

Counties.—Table 3 shows the population of the 23 counties of Wyoming from 1920 to 1940, together with the land area of each county and its population per square mile in 1940. The land areas given here are the result of new measurements recently compiled and differ somewhat from those published in earlier census reports. Seventeen of these counties increased in population between 1930 and 1940, and six decreased. No new counties have been organized, and there have been no changes in county boundaries since the census of Yellowstone National Park, the greater part of which is located in this State, is independent of any county organization. This table also presents the urban and rural population of each county for 1940 and 1930.

TABLE 3.—AREA AND POPULATION OF COUNTIES, URBAN AND RURAL: 1920 TO 1940

[A minus sign (-) denote s decrease. Percent not shown where base is less than 100]

		[II Minus	31611 / 1				100 110 11	1 11 11 11 11 11		33 611311 100	, 				
·			TO	TAL POP	ULATION			· URB.	AN POPU	LATION	RUR	AL POPU	LATION	PERCENT	URBAN
COUNTY	Land area in	area in				Percen			: .	Percent			Percent		
	square miles,	Total	Per square mile	1930	1920	1930 to 1940	1920 to 1930	1940	1930	of increase	1940	1930	of increase	1940	1930
Wyoming	97, 506	250,742	2, 6	225, 565	194,402	11.2	16.0	93,577	70,097	88. 5	157, 165	155, 468	1.1	37.3	31, 1
AlbanyBig Horn	4,400 3,176 4,755	13, 946 12, 911 6, 048	3. 2 4. 1 1. 3	12, 041 11, 222 6, 720	9, 283 12, 105 5, 233	15.8 15.1 -10.0	29. 7 -7. 3 28. 4	10, 627	8,609	23. 4	3, 319 12, 911 6, 048	3, 432 11, 222 6, 720	-3.3 15.1 -10.0	76. 2	71.5
Big Horn	7, 965 4, 167	12, 644 6, 631	1.6 1.6	11, 391 7, 145	9, 525 7, 871	11.0 -7.2	19. 6 -9. 2	5, 531	4,868	13.6	7, 113 6, 631	6, 523 7, 145	9. 0 -7. 2	43.7	42.7
Crook Fremont ¹ Goshen	2, 897 9, 244 2, 230	5, 463 16, 095 12, 207	1. 9 1. 7 5. 5	5, 333 10, 490 11, 754	5, 524 11, 820 8, 064	2, 4 53, 4 3, 9	-3.5 -11.3 45.8	5, 134			5, 463 10, 961 12, 207	5, 333 10, 490 11, 754	2. 4 4. 5 3. 9	31.9	
Goshen Hot Springs Johnson	2,022 4,175	4, 607 4, 980	2. 3 1. 2	5, 476 4, 816	5, 164 4, 617	-15.9 3.4	6.0 4.3				4, 607 4, 980	5, 476 4, 816	-15.9 3.4		
Laramie Lincoln ² Natrona	2, 703 4, 101 5, 342	33, 651 10, 286 23, 858	12.4 2.5 4.5	26, 845 10, 894 24, 272	20, 699 12, 487 14, 635	25.4 -5.6 -1.7	29. 7 -12. 8 65. 8		17, 361 16, 619	29. 5 8. 1	11, 177 10, 286 5, 894	9, 484 10, 894 7, 653	17.9 -5.6 -23.0	66. 8 75. 3	64. 7 68. 5
Niobrara Park 3	2, 613 5, 217	5, 988 10, 976	2. 3 2. 1	4, 723 8, 207	6, 321 7, 298	26. 8 33. 7	-25. 3 12. 5	2, 536			5, 988 8, 440	4, 723 8, 207	26. 8 2. 8	23. 1	
PlatteSheridan	2, 114 2, 531 4, 876	8, 013 19, 255 2, 778	3.8 7.6	9, 695 16, 875 1, 944	7, 421 18, 182	-17.3 14.1 42.9	30.6 -7.2	10, 529	8, 536	23. 3	8, 013 8, 726 2, 778	9, 695 8, 339 1, 944	-17.3 4.6 42.9	54.7	50. 6
Sheridan Sublette 4 Sweetwater Teton 3	10, 492 2, 815	19, 407 2, 543	1.8 .9	18, 165 2, 003	13, 640	6. 8 27. 0	33. 2	12, 467	11, 029	13. 0	6, 940 2, 543	7, 136 2, 003	-2. 7 27. 0	64. 2	60. 7
Uinta	2, 070 2, 262 2, 408	7, 223 5, 858 4, 958	3. 5 2. 6 2. 1	6, 572 4, 109 4, 673	6, 611 3, 106 4, 631	9. 9 42. 6 6. 1	-0.6 32.3	3, 605 2, 710	3, 075	17. 2	3, 618 3, 148 4, 958	3, 497 4, 109 4, 673	3.5 -23.4 6.1	49. 9 46. 3	46. 8
(part) 6	2, 931	416	0.1	200	165	108.0	21. 2				416	200	108. 0		

Part taken to form part of Sublette in 1923.
Parts taken to form Teton and part of Sublette in 1923.
Parts taken to form Teton and part of Sublette in 1923.
Part annexed to Yellowstone National Park, and part of Yellowstone National Park annexed in 1929.
Organized from parts of Fremont and Lincoln Counties in 1923.
Organized from part of Lincoln County in 1923.
Vellowstone National Park geographically located within limits of Idaho, Montana, and Wyoming. Total population: 459 in 1940, 253 in 1930, and 165 in 1920; reported in 1920 and prior years as in Wyoming only. Part annexed to Park County, and part of Park County annexed, in 1929.

WYOMING

Minor civil divisions.—To the primary political divisions into which counties are subdivided the Census Bureau applies the general term "minor civil divisions." In Wyoming the primary divisions of the counties are called election districts. The incorporated cities and towns form secondary subdivisions of the minor civil divisions in which they are located. There are 8 cities and 80 towns. Ordinarily, each of these secondary divisions, or incoporated places, forms a part of some election district (or districts).

Table 4 shows the population of each county by

election districts, cities, and towns for the last three censuses. The population of the cities and towns is shown in italics under the population of the primary divisions in which the places are respectively located. Where an incorporated place occupies two or more districts or parts of districts, the total population of the place is given in connection with the presentation for the first district. The population of the cities that comprise several entire districts is presented in roman type, followed by the district population in italic

Table 4.—POPULATION OF COUNTIES BY MINOR CIVIL DIVISIONS: 1920 TO 1940

[The "districts" shown in the table are election districts. Counties showing few comparative figures have been organized at some time between the censuses, or have been redistricted. For changes in boundaries, etc., between 1930 and 1940, see footnotes; for those between 1920 and 1930, see Reports of the Fifteenth Census (1930), vol. I, pp. 1211–1215]

pp. 1211-1215j											
MINOR CIVIL DIVISION	1940	1930	1920	MINOR CIVIL DIVISION	1940	1930	1920	MINOR CIVIL DIVISION	1940	1930	1920
Albany County	13, 946	112, 041	1 9, 283	Big Horn County—Cont. Dist. 18, Frannie Dist. 19, Byron		175		Carbon County—Cont. Dist. 7, Medicine Bow Medicine Bow town	491 358	413 264	210
Dist. 1, Sherman Dist. 2, Tie Siding	84 181	117 204	176 135	Byron town Dist. 20, Odessa	588 202	250	326	Dist. 8, Hanna and Elmo	1,365 134	1,328	
Dist. 3, Red Buttes Laramie city, total District 4	48 10, 627 3, 865	8, 609 8, 009	6, 301 1, 974	Campbell County	6, 048	6,720	5, 233	Hanna town 4. Dist. 9, Elk Mountain, Widdowsfield, and Kyle Camp 4.	1,127	208	
District 5	4,755 2,007	3,868 1,732	2,595 1,732	District 1	2.177	1,340 1,340	1, 157 1, 157	Elk Mountain town Dist. 10, McFadden 4	107 284 1, 166	54 430 100	89
Dist. 7, West Laramie ¹ Dist. 8, Wyoming ¹ Dist. 9, Bosler ¹	385 56 244	353 206 150	151 118 75	District 2 3	413 100	295 469 141	202 110 214	Dist. 11, Saratoga 4	810	567	449
Dist 10, Lookout 1 Dist. 11, Rock River Rock River town	6 349 <i>349</i>	33 260 <i>260</i>	34 281 <i>281</i>	District 5	214 93 64	311 36 132	115 56 65	Creek, and Spring Creek 4 Riverside town	367 68	345 <i>34</i>	29
Dist. 12, Rock Creek 1	168 28	168 53	232 61	District 8	80 67	119 184	169 77	French 4. Dist. 14, Encampment and	116	105	
Dist. 14, Toltec ¹ Dist. 15, Laramie Peak Dist. 16, Garrett	130 95 67	157 68 40	61 77 53	District 10 District 11 8 District 12	68 189 172	131 192 207	134 201 129	Collins 4	521 <i>331</i>	387 <i>209</i>	230
Dist. 17, North Laramie 1 Dist. 18, Duck Creek 1 Dist. 19, Sibylee	128 114	109 148	85 200	District 13	152 177 36	138 265 46	105 157 32	Dist. 15, Snake River, Savery, Dixon, Baggs, and Browns Hill 4 Baggs town	882 221	192	200
Dist. 20, Horse Creek 1 Dist. 21, Sanders	72 91 240	79 64 146	86 53 172	District 15 District 16 District 17	134 85	208 181	87 102	Dixon town Dist. 16, Walcott	94 62	145 105	170
Dist. 22, Big Laramie ¹ Dist. 23, Woods ¹ Dist. 24, Keystone	185 80 169	208 50 374	96 37 276	District 18 District 19 3 District 20 3	206 156 59	319 178 103	200 343 140	Dist. 17, Parco 4	628 604	806 727	W 0W4
Dist. 25, Centennial Dist. 26, Mandel	168 231	165 83	100	District 21	174 93 126	221 212	146 314	Converse County 5 Dist. 1, Lost Spring Lost Spring town Lost Spring town	181	7, 145	7, 871
Big Horn County 2	12, 911	11, 222	12, 105	District 23 District 24 District 25	227 65	187 187 120	494	Dist. 2, Orin Dist. 3, La Bonte	204 97	357	121
Dist. 1, Basin Basin town Dist. 2, Burlington	1,609 1,099 575	903	1,088	District 28 District 29 District 26	100 120 64	159 99 189	187	Dist. 4, Hyland Dist. 5, Beaver Dist. 6, Box Elder	19 148 90		
Dist. 3, Otto Dist. 4, St. Joe	372 71	83	106	District 27. District 30 3.	205 88	257 94	183 114	Dist. 7, Lower La Prele Dist. 8, Carcyhurst Dist. 9, Glenrock	169 143 1, 231	164 160	
Dist. 5, Emblem Dist. 6, Hyattville Dist. 7, Bonanza	317 322 111	55	91	Carbon County 4		4 11, 391	9, 525	Glenrock town Dist. 10, Ross	1,014 57	819 70	1,003
Dist. 8, Manderson Manderson town Dist. 9, Greybull	711 <i>130</i> 2, 201	96		Dist. 1, Rawlins Rawlins city, total Dist. 1, entire	1,754 5,531 1,754	1, 919 4, 868 1, 919	3,969	Dist. 11, Theresa	58 30 177		
Dist. 10. Shell	1,828 350		2,692	In Dist. 2 Dist. 3, entire	1,807 1,970 1,970	1, 581 1, 418 1, 568		Dist. 15, Bear Creek	. 181	143	
Dist. 11, Himes	61 452 3,070			Dist. 2, Rawlins Rawlins city (part) Dist. 3, Rawlins	1,807 1,970	1,531 1,418		Dull Center Dist. 18, Skunk Creek	129 30		
Lovell town Dist. 14, Cowley Cowley town	2, 175 965 491	1,857 526	1,686 687	Rawlins city (part) Dist. 4, Whiskey Gap, Lamont, P. and R. Marvin,	1,970	1,418		Dist. 20, Orpha Dist. 21, Twenty Mile Dist. 22, Parkerton	234 64 187	367	
Dist. 15, Cloverly Dist. 16, Avent	88 145	76		and Seminole Dam 4 Dist. 5, Fort Steele	358 71	217 139		Dist. 23, Douglas	2, 915 2, 205 109	1,917	2, 294
Dist. 17, Deaver Deaner town	336 111	85	142	Dist. 6, Leo, Shirley, Cowdin, and Pedro 4	212	241		Dist. 25, Wagon Hound	80		

¹ ALBANY.—County totals for 1930 and 1920 include population (114 in 1930; 137 in 1920) of district 27, Mandel, and population (23 in 1930; 26 in 1920) of district 28, Seven Mile, annexed to district 26, in 1934. Total for 1920 also includes population (121) of old district 22, Soda Lakes, annexed to district 22, and old district 25, Jelms, annexed to district 23, between 1920 and 1930. Other changes in 1934: Part of district 22 annexed to 7; part of district 8 to 20; parts of district 8, 10, and 20 to 9; parts of 12 and 13 to 14; part of 17 to 18; and part of 26 to 22. Name of district 26, Mandel, changed from Sheep Mountain in 1934.

1 BIG HORN.—County redistricted in 1938; comparative figures shown wherever possible. Number of district 18 changed from 27 in 1938.

2 CAMPBELL.—Parts of districts 2, 3, and 4 annexed to 6 since 1930. Part of district 3 annexed to 30; parts of districts 7 and 11 annexed to 14; and parts of district 20 annexed to 10 and 30 in 1938.

to 19 and 30, in 1936.

**CARBON.—County redistricted in 1924 and 1928; comparative figures shown wherever possible. County total for 1930 includes population (767) of old district 12, Saratoga, anexed to 11; population (888) of old district 16, Savery, Dixon, Baggs, Sand Creek, and Browns Hill, part annexed to 14 and part taken to form part of new 15; and population (7) of old district 17, Dad, taken to form part of new district 15, in 1930. Part of district 10 annexed to 9 in 1930. Hanna town incorporated in 1936. Name of district 4 changed from 0il Fields, Marvin, and Lamont; district 6, from Leo, Shirley, Cowdin, Pedro, Difficulty, and Troublesome; district 9, from Elk Mountain; district 10, from McFadden, Morgan, and Widdowfield; and district 11, from Green, in 1930. Number of district 12 changed from 13; 13 from 14; 14 from 15; 16 from 18; and 17 from 19, in 1930.

**CONVERSE.—County redistricted in 1928 and 1932; comparative figures shown wherever possible.

Table 4.—POPULATION OF COUNTIES BY MINOR CIVIL DIVISIONS: 1920 TO 1940—Continued

MINOR CIVIL DIVISION	1940	1930	1920	MINOR CIVIL DIVISION	1940	1930	1920	MINOR CIVIL DIVISION	1940	1930	1920
Crook County	5, 463	6 5, 333	6 5, 524	Hot Springs County	4, 607	5, 476	5, 164	Natrona County-Con.	212	174	
		369	328	District 1 9	2,422	2, 129	2, 095	District 4 13 Evansville town 13	206	174	
Dist. 1, Sundance	685 685	369	<i>52</i> 8	Thermopolis town	2 , 422 429	2, 129	2,095	District 5 18	863 <i>379</i>	821 357	
Dist. 2, Sundance Dist. 3, Beulah	366 187	292 174	392 274	District 2	398			District 6	3, 814 3, 740	3, 260 3, 260	
Dist. 4. Invan Kara	99 93	149 148	145 57	District 4	430 107	173	174	Casper city (part) Casper city (part) Casper city (part)	1,674	1,464	
Dist. 5, Williams 6 Dist. 6, Farrall	88	88	179	District 5	248 416			Casper city (part)	1, 332 6, 656	1, 167 6, 427	
Dist. 7, Hay Creek Dist. 8, Pine Creek	258 132	309 160	263 164	District 8	264	407		District 8	6, 629 5, 041	6, 427 4, 782	
Dist. 9, Alva 6 Dist. 10, Little Missouri 6 Dist. 11, Pine Ridge 6 Dist. 12, Elmore 6	337 147	256 191	218 278	Johnson County 10	4, 980	4, 816	4, 617	Casper city (part)	4.669	4, 425 726	
Dist. 11, Pine Ridge 6	128	237	174	District 1	319			District 10 13 Casper city (part)	1,011 854	570	
Dist. 12, Elmore Lost. 13. Hulett	71 684	44 535	77 654	District 2	216 2,302	1,749		District 11	315 116	424 163	
Dist. 14, Thorn 6	85 96	160 184	61 147	District 3	2, 302 397	1,749	1,772	District 12 District 13	420	504	
Dist. 13, Hulett Dist. 14, Thorn 6. Dist. 15, Jenkins Dist. 16, Moorcroft 6. Dist. 17, Deep Creek	301	276	354	District 4	260			Niobrara County 14	173 5, 988	189 4,723	6, 321
Dist. 17, Deep Creek Dist. 18, Moorcroft	138 387	177 341	188 420		210 210	161 161	217	Niobrara County		1, 120	
Mooreroft toren	387 60	341 141	420 107	District 7	224 364			District 1	414 162		
Dist. 20, Rocky Point Dist. 21, Cold Springs Dist. 23, New Haven 6	277	102	93	District 9	293			District 3	350		
Diet 94 Colony	269 105	199 141	298 169 134	District 10	165 230			District 4	1, 596 376	518	¥ 170
Dist. 25, Tower Dist. 26, Oshoto Dist. 27, Rocky Ford	215 207	122 233	134 143	Laramie County 11	33, 651	26, 845	20, 699	Van Tassell town District 6	2, 192	99	
Dist. 27, Rocky Ford	48	104		District 1	5, 153	- IN POI		Lusk town	1,814	1,218	2,092
Fremont County 7	16,095	10, 490	11,820	Cheyenne city, total 11 District 1, entire	22, 474 5, 153	17,361	13, 829 4, 369 3, 885	District 7	240 240	201	584
	2, 594	1,826	2, 133	District 2, entire In District 3	9,157	5, 679 7, 331	3,885 5,575	District 8	456		
District 1 Lander town	2,594	1,826	2,133	In District 4	942			Park County 15	10,976	8, 207	7, 298
District 2	330 330	328 <i>328</i>	977 977	District 2 11 Cheyenne city (part)	7, 222	6, 010	3, 911	District 1	305	255 1,800	1, 242
District 3	2, 540 2, 540	1,608 1,608	2, 023 2, 023	District 3 11	9, 157 9, 157	7, 331	5,575	Cody town	2, 536 2, 536	1,800	1,848
Riverton town District 4	226	263	561	District 4 II	1,306			District 3	524 302	334 265	
Shoshoni town District 5	226 412	263 177	561 243	Cheyenne city (part) District 5	942 665			District 5	403	300 568	
Dubois town	412 281	177	243	District 6	5, 141 685			District 6	511 418	370	
District 6 District 7	1, 271			District 7	771			District 8	373 373	296 296	300 <i>300</i>
District 8 District 9	859 148			Pine Bluffs town	771 623	670	618	District 9	1,948	1, 156	2, 463 2, 463
District 10	246 1, 593			District 9 Albin town 11 District 10	160 445			Powell town	1,948 722	1,156 1,058	2, 400
District 11 District 12	1,842			District 11	581			District 11 District 12	108 90	82 89	
District 13 District 14.7	569 269	330	450	District 12 District 13	343 474			District 13	607	249	
District 14 7 Lost Cabin town District 157	34 81	34 115	49 126	Burns town	258 466	216	300	District 14	133	168	
District 16 7	208	185	152	District 15	330			District 16	237 119	204 100	
District 17 District 18	2,092			Lincoln County 19	289 10, 286	10, 894		District 18	118	143	
District 18	176 484			District 1	2,026	1, 884	12,401	District 19	316 230	202 165	
	1		*	Kemmerer town		1,884	1,517	District 21 District 22	236 87	310 93	
Goshen County 8	12, 207	11,751	8,064	District 2	586	812 812	726	District 23	560		
Dist. 1, Myers Dist. 2, Jay Em	179 260	260 326		District 3 12		462	408	Platte County 16	8,013	16 9, 695	16 7, 421
Dist. 3, Rawhide Buttes	116 142	133 233		Sublet town 12 District 4 Cokeville town	452 452	431 431			3, 188	3, 204	1, 768
Dist. 4, Frederick Dist. 5, Haynes	120	188		District 5	1, 211	807	430	District 1	2,110	1,997	1,336 552
Dist. 6, Spoon Buttes Dist. 7, Empire	125 46	168 136		Afton town	1,211	807 147	796	District 2	788 603	902 656	372
Dist. 8, Lingle	1, 229	夏1, 299		Dist. 6, Opal Opal town 12 District 7	78 156	№ 856		District 3	202	218 189	186 188
Lingle town Dist. 9, Fort Laramie	428 655	₩ 589	363	District 8	1,181	1, 484		Hartville town	468	624	518
Fort Laramie town Dist. 10, Torrington 8	311 4,725	245 3, 375		District 9	404 515	584 445		District 5 16 District 6 16	124 486	747 543	1,158 555
Torrington town	2,344	1,811	1,501	District 11	2,327	1,943		Clemio torum	169	201 169	163
Dist. 11, Cottler Dist. 12, Doty	481 64	407 152		District 12 Natrona County 13	1,350 23,858	1,039 24,272	14 005	District 7 10	80 177	256	409
Dist. 13, Veteran	598 59	569 123		District 1, Muddy	25, 858	162	14, 635	District 7 ¹⁶ District 8. District 9 ¹⁶ District 16. District 10 ¹⁶	171 125	263 198	517
Dist. 15, Yoder	738	875		District 2	2,526	4, 178		District 10 16	504	585 286	626
Dist. 16, Huntley	<i>201</i> 956	266 1, 169		Edgerton town District 3	232 953	269 998		District 12 16	435		
Dist. 17, Hawk Springs 8	501 450	74 1, 270		District 3	17,964	16, 619	11, 447	District 13 16 District 14 District 16 16	142 106	254 155	262 187
La Grange town	211			In District 6	3,740	3, 260		District 16 16	101	136 171	187 7 80 165
Dist. 20, Iowa Center	110 119			In District 5 In District 6 In District 7 In District 8	1,332 6,629	1, 167 6, 427		District 17 10 District 18	. 89 . 56	98	
Torington town. Dist. 11, Cottler. Dist. 12, Doty. Dist. 13, Veteran. Dist. 14, Notch. Dist. 15, Yoder. Yoder town. Dist. 16, Huntley \$ Dist. 17, Hawk Springs \$ Dist. 18, La Grange \$ La Grange town. Dist. 19, Phillips. Dist. 21, Iowa Center. Dist. 21, Barney Smith \$ Dist. 22, Table Mountain \$ \$ GROOF.—County totals	127 407			In District 9 In District 10	4, 669 834	4, 425 570		District 17 16 District 18 District 19 16 District 20 16	54 717	125 849	
6 CROOK.—County totals	for 1930	and 1920	include	population (67 in 1930; 77 in 19	. 004 20) of dis	strict 19.	Forest. a	nnexed to district 9; population	(134 in 1		strict 28,

in 1934.

18 Park.—County redistricted in 1924 and partially redistricted since 1930; comparative figures shown wherever possible.

18 Park.—County redistricted in 1924 and partially redistricted since 1930; comparative figures shown wherever possible.

18 Park.—County redistricted in 1924 and partially redistricted since 1930; comparative figures shown wherever possible.

18 Park.—Districts returned with names and numbers in 1930 should have shown numbers only. County totals for 1930 and 1920 include population (69 in 1930; 53 in 1920) of district 11, parts annexed to district 5 and 10 in 1935; and population (129 in 1930; 132 in 1920) of old district 12, annexed to district 10 in 1932. New district 12 organized from part of district 5 in 1932. Parts of districts 13 and 19 annexed to 6; part of district 16 annexed to 7; and part of district 20 annexed to 17, in 1932.

Table 4.—POPULATION OF COUNTIES BY MINOR CIVIL DIVISIONS: 1920 TO 1940—Continued

			1		1	1	l		4010	4000	1000
MINOR CIVIL DIVISION	1940	1930	1920	MINOR CIVIL DIVISION	1940	1930	1920	MINOR CIVIL DIVISION	1940	1930	1920
Sheridan County	19, 255	17 16, 875	17 18, 182	Sweetwater County-Con.				Uinta County 21	7, 223	21 6, 572	21 6, 611
Sheridan city, total 17	10, 529	8, 536	9, 175	Dist. 2, Burntfork	223	71 69		Dist. 1, Evanston 11	4, 156 3, 605	3, 075 3, 075	3, 226 3, 226
District I it	2,513	2, 138	2,498	Dist. 3, Washam	70 4. 245	3,720		Dist. 2, Almy	234	239	0, 220
District 2 17	2,820 2,180	2, 286 1, 702	2,715 1,495	Dist. 4	9.827	8, 440	6,456	Dist. 3, Fairview 21	94	107	
District 3 17 District 4 17	3.016	2,410	2,467	District 4, entire	4,245	3,720	0,400	Dist. 4. Hilliard 21	224	229	
District 5 17	1, 590	1, 156	203	District 5, entire	2, 433	2.105		Dist. 5. Piedmont 21	135	. 110	
District 6 17	659	986	757	In District 6	3.149	2.615		Dist. 6, Carter 21	127	193	
District 7	272	199	237	District 5	2, 433	2, 105		Dist. 7, Fort Bridger 21	224	138	
District 8 17	237	188	261	Rock Springs city (part)	2, 433	2, 105		Dist. 8, Millburne 21	161 208	149 263	
District 9	247	341	365	District 6	3, 689	2,615		Dist. 9, Robertson 21	641	463	
District 10	215	214	573	Rock Springs city (part)	3,149	2,615		Dist. 10, Mountain View 21.	916	869	
Clearmont town	215	214		Dist. 7, Blairtown	29 76	54		Luman town	378	377	577
District 11 17	102	239	69	Dist. 8, Coyote Creek Dist. 9, Maxon	106	230		Dist. 12. Lonetree 21	103	120	
District 12	174 88	256 222	282 676	Dist. 9, Maxon Dist. 10. Green River 19	2,843	2,797				1	3, 108
District 13	285	364	550	Green River town 19	2,640	2.589	2,140	Washakie County	5, 858	4, 109	3, 100
District 15 District 16 17	623	543	1, 238	Dist. 11. Big Island	26	56	2,140	District 1	155	168	149
District 17	189	155	424	Dist. 12, Reliance	730	626		District 2	131	142	92
Ranchestertown	189	155	147	Dist. 13. Lionkol	47	299		District 3	714	538	380
District 18	154	244	137	Dist. 14, Dines	213	239		Ten Sleep town 22	345		
District 19	126	90	83	Dist. 15, Winton	702	739		District 4	436	403	324
District 20	240	348	136	Dist. 16, Quealy (Sweet-				District 5	3, 786	2,281	1,680
Dayton town	240	348	136	water)	158	227		Worland town	2,710	1,461	1, 225
District 21 17	352	89	237	Quealy town 19	150 209			District 6	636	577	481
District 22 17	190	125	98	Dist. 17, Eden	1, 380	1.435		Weston County 23	4, 958	4, 673	4, 631
District 23	398	461 131	320 97	Dist. 18, North Superior	1,240	1,156	1,034	Western Country 111111111			
District 24 17	106 1, 279	591	532	Dist. 19. South Superior	1,240	751	2,004	Dist. 1, Newcastle	434		
District 25 17 District 26	1, 279	173	138	South Superior town	885	751	419	Dist. 2. Boyd	377		
District 27 17	634	515	164	Dist. 20. Farson 10	181	367		Dist. 3, Buffalo	129		
District 29 17	241	167	136	Dist. 21. Point of Rocks	77	229		Dist. 4, Clifton	86		
District 30	205	221	267	Dist. 22, Bitter Creek	157	99		Dist. 5, Green Mountain	121 182	387	251
				Dist. 23, Wamsutter	356	347		Dist. 6, Hampshire	81	981	201
Sublette County 18	2,778	18 1, 944		Wamsutter town 19	169	185		Dist. 7, Hay Creek Dist. 8, Howard	99		
				Dist. 24, McKinnon	15 246	257		Dist. 9, Newcastle	1,962	1, 201	1,003
Dist. 1, Pinedale	647	219		Dist. 25, Bairoil	40	201		Newcastle city	1.962	1,201	1,003
Pinedale town	647	219	94	Dist. 26, Gunn	\$6	2	313	Dist. 10, Morrisey	57		
Dist. 2, Big Piney	241 241	184 184	173	Guith town		~	010	Dist. 11. Raven Creek 23	35	131	86
Big Piney town	875	104	110	Teton County 20	2, 543	2,003		Dist. 12, Skull Creek	71		
District 3 18	1. 015	690		1600 County				Dist. 13, Thornton	77		
Marbleton town		26	89	District 1	1, 540	970		Dist. 14, Osage	494		
TATAL DECIDIO DO COLO	40	1 ~0		Jackson town	1,046	535	307	Dist. 15, Upton 23	545	373 373	306 306
Sweetwater County 19	19, 407	18, 165	13, 640	District 2	208	239		Upton town	545	5/3	300
Direct water of day				District 3	171	180		Dist. 16, Soda CreekYellowstone National Park	208		
Dist. 1, Granger	248	180		District 4	392	330		(part) 24	416	200	165
Granger town	163	135	136	District 5	232	284		(herr)	1 410		
=		!		1	<u> </u>	<u> </u>	<u>L</u>	<u> </u>	<u>'</u>		<u> </u>

Incorporated places.—Table 5 shows the population in 1940 and 1930 of the incorporated places (cities and towns) in Wyoming. In this table the places are arranged in alphabetical order, each followed by the name of the county in which it is located. In table 6 the population of the cities having 5,000 inhabitants or more is shown by wards.

¹⁷ Sheridan.—County totals for 1930 and 1920 include population (200 in 1930; 915 in 1920) of district 14, and population (31 in 1930; 112 in 1920) of district 23, annexed to district 16 in 1938. Part of district 1 annexed to 2 in 1931, each comprising part of Sheridan city. Annexations to Sheridan city since 1930, from districts outside: Parts of district 5 annexed to 1 in 1934 and 1940, and parts of 5 annexed to 2, in 1931 and 1932; parts of district 25 annexed to 3, and part of district 6 annexed to 4, in 1940. Part of district 8 annexed to 24 and part of district 11 to 22, in 1938. Part of district 21 annexed to 29, and part of district 25 annexed to 27, in 1932.

18 Sublette.—Organized from parts of Fremont and Lincoln Counties in 1923. County totals for 1930 include population (25) of old district 3, Marbleton, annexed to district 4; and population (825) of district 5, part annexed to district 4 and population (825) of district 5, part annexed to district 4 and population (825) of district 5, part annexed to district 4 and population (825) of district 5, part annexed to district 4 in 1933. County redistricted in 1938 and partially redistricted in 1936; comparative figures shown wherever possible. Part of district 10 annexed to Green River 1930. Quealy town incorporated in 1934. District 20, Farson, returned as Eden Farson in 1930. Wamsutter town not returned separately in 1930 and 1920.

20 TETON.—Organized from part of Lincoln County in 1923.

21 UINTA.—County redistricted in 1926; comparative figures shown wherever possible. County total for 1930 includes population (617) of old district 3, Sulphur Springs, 11 UINTA.—County redistricted in 1926; comparative figures shown wherever possible. Ocunty total for 1930 includes population (617) of old district 3, Sulphur Springs, 11 UINTA.—County redistricted in 1936; annexed to 1, and part of district 11 annexed to 7, in 1936. District numbers changed from 1; 11 changed from 6; 6 changed from 6; 6 changed from 8; 8 changed from 9; 9 changed from 10; 10 changed

NUMBER OF INHABITANTS

TABLE 5.—POPULATION OF INCORPORATED PLACES: 1940 AND 1930

[The population of these places in 1920 is given in table 4. Places marked with an asterisk (*) were classified as urban in 1940]

CITY OF TOWN	County	1940	1930	CITY OF TOWN	County	1940	1930	CITY OR TOWN	County	1940	1930
Afton	Lincoln Laramie Carbon Big Horn Sublette	1, 211 160 221 1, 099 241	807 192 903 184	Glenrock Granger Green River* Greybull Guernsey	Converse Sweetwater Sweetwater Big Horn Platte	1, 014 163 2, 640 1, 828 603	819 135 2, 589 1, 806 656	Opal	Lincoln Carbon Fremont Laramie Sublette	78 604 176 771 647	(1) 72' 67' 21!
Buffalo	Big Horn	253 388 17, 964	1,749 216 250 16,619 17,361	Gunn Hanna Hartville Hudson Jackson	Sweetwater Carbon Platte Fremont Teton	36 1,127 179 330 1,046	189 328 533	Powell Quealy Ranchester Rawlins* Riverside	Park	150 189	1, 15 15 4, 86 3
Chugwater Clearmont Cody* Cokeville Cowley	Sheridan	215	286 214 1,800 431 526	Kaycee_ Kemmerer_ Kirby_ La Grange_ Lander*_	Lincoln Hot Springs	210 2, 026 107 211 2, 594	161 1,884 173 	Riverton* Rock River Rock Springs* Saratoga. Sheridan*	Carbon	2, 540 349 9, 827 810 10, 529	1, 608 260 8, 446 563 8, 536
Dayton Deaver Diamondville Dixon Douglas	Sheridan Big Horn Lincoln Carbon Converse	240 111 586 94 2, 205	348 85 812 145 1, 917	Laramie* Lingle Lost Cabin Lost Spring Lovell	Albany Moshen Fremont Converse Big Horn	428	8, 609 415 34 65 1, 857	Shoshoni South Superior Sublet Sundance Superior	Fremont Sweetwater Lincoln Crook Sweetwater	226 885 (²) 685 1, 240	26: 75: 46: 36: 1, 15:
Dubois Edgerton Elk Mountain Elmo Encampment	Fremont Natrona Carbon Carbon Carbon Carbon	412 232 107 134 331	177 269 54 68 209	Lusk Lyman Manderson Manville Marbleton	Niobrara Uinta Big Horn Niobrara Sublette	378 130	1, 218 377 96 201 26	Ten Sleep Thermopolis Torrington Upton Van Tassell	Hot Springs	345 2, 422 2, 344 545 82	2, 129 1, 81 37 99
Evanston* Evansville Fort Laramie Gillette Glendo	Uinta Natrona Goshen Campbell Platte	206 311	3, 075 174 245 1, 340 201	Medicine Bow	Carbon Park Natrona Crook Weston	338 373 379 387 1, 962	264 296 357 341 1, 201	Wamsutter Wheatland Worland* Yoder	Sweetwater Platte Washakie Goshen	169 2, 114 2, 710 201	(1) 1, 997 1, 461 266

¹ Not returned separately.

² No population: see footnote on Lincoln County, table 4.

Table 6.—POPULATION OF CITIES OF 5,000 OR MORE BY WARDS: 1940

CITY AND WARD	1940	CITY AND WARD	1940	CITY AND WARD	1940
Casper	17,964	Laramie	10, 627	Rock Springs	9, 827
Ward 1 Ward 2 Ward 3	5, 832 5, 318 6, 814	Ward 1 Ward 2 Ward 3	3, 865 4, 755 2, 007	Ward 1 Ward 2 Ward 3	4, 245 2, 433 3, 149
Cheyenne	22, 474	Rawlins	5, 531	Sheridan	10, 529
Ward 1 Ward 2 Ward 3	6, 095 7, 222 9, 157	Ward 1	1, 754 1, 807 1, 970	Ward 1 Ward 2 Ward 3 Ward 4	2, 513 2, 820 2, 180 3, 016